#### **CERTIFICATE OF APPROPRIATENESS**

Application Date: Feb. 1, 2024

Applicant: Valere Costello, owner

Property: 443 Columbia Street, Lot 2, Block 304, Houston Heights Neighborhood

Subdivision. The property includes a historic 780 square foot, one-story wood single-family residence situated on a 6,600 square foot (50' x 132') interior lot. An addition of 851 sq. ft. was constructed in 1998 increasing

the total square footage to 1,631 sq. ft.

Significance: Contributing Cottage style residence, constructed circa 1940, located in the

Houston Heights South Historic District. Applicant received approved COA

Jan. 24, 2020. COA has expired.

Proposal: Alteration: Second-Story Addition

 Second-story addition above a non-original rear addition (1998) and extending past existing rear wall totaling 1,221 sq. ft.

- Max ridge height 29' 7" with composition shingles with a 6:12 roof pitch and a 10:12 roof pitch on the front facing roof pane of second-story addition
- · Smooth, cementitious siding
- Mix of fixed, casement, and DH, 1-over-1 lite pattern, inset & recessed, wood windows
- All windows on original structure to remain unchanged except for one window at the rear on the left (South) elevation that will be removed and sided over.

Public Comment: No public comment received.

Civic Association: No comment received.

Recommendation: Denial - does not satisfy criteria Does not satisfy criteria 10 and Houston Heights

**Design Guidelines** 

HAHC Action: -

ITEM B03 443 Columbia St Houston Heights South

#### **APPROVAL CRITERIA**

#### ALTERATIONS, REHABILITATIONS, RESTORATIONS AND ADDITIONS

Sec. 33-241: HAHC shall issue a certificate of appropriateness for the alteration, rehabilitation, restoration or addition of an exterior feature of (i) any landmark, (ii) protected landmark, (iii) any building, structure or object that is part of an archaeological site, or (iv) contributing building in a historic district upon finding that the application satisfies the following criteria, as applicable:

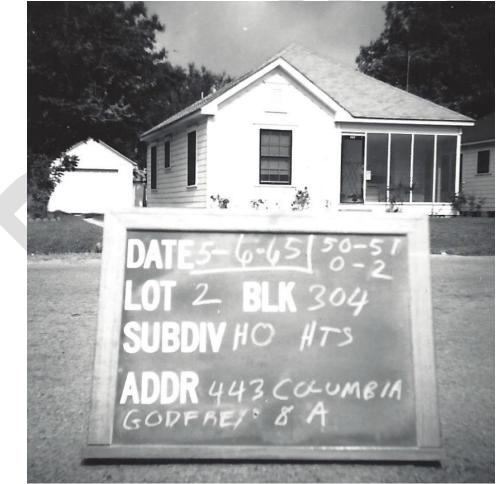
S	D	NA		S - satisfies D - does not satisfy NA - not applicable		
$\boxtimes$			(1)	The proposed activity must retain and preserve the historical character of the property;		
$\boxtimes$			(2)	The proposed activity must contribute to the continued availability of the property for a contemporary use;		
			(3)	The proposed activity must recognize the building, structure, object or site as a product of its own time and avoid alterations that seek to create an earlier or later appearance;		
			(4)	The proposed activity must preserve the distinguishing qualities or character of the building, structure, object or site and its environment;		
			(5)	The proposed activity must maintain or replicate distinctive stylistic exterior features or examples of skilled craftsmanship that characterize the building, structure, object or site;		
			(6)	New materials to be used for any exterior feature excluding what is visible from public alleys must be visually compatible with, but not necessarily the same as, the materials being replaced in form, design, texture, dimension and scale;		
			(7)	The proposed replacement of exterior features, if any, should be based on an accurate duplication of features, substantiated by available historical, physical or pictorial evidence, where that evidence is available, rather than on conjectural designs or the availability of different architectural elements from other structures;		
			(8)	Proposed additions or alterations must be done in a manner that, if removed in the future, would leave unimpaired the essential form and integrity of the building, structure, object or site;		
			(9)	The proposed design for any exterior alterations or addition must not destroy significant historical, architectural, archaeological or cultural material, including but not limited to siding, windows, doors and porch elements;		
			(10)	The proposed alteration or addition must be compatible with the massing, size, scale material and character of the property and the context area; and The proposed addition's massing is incompatible being 1.5 times larger than the original structure prior to the 1998 addition. It is incompatible to the size, scale, and character of the property and the contributing structures in the context area.		
			(11)	The distance from the property line to the front and side walls, porches, and exterior features of any proposed addition or alteration must be compatible with the distance to the property line of similar elements of existing contributing structures in the context area.		
				HEIGHTS DESIGN GUIDELINES		
	$\boxtimes$			In accordance with Sec. 33-276, the proposed activity must comply with the City Council approved Design Guidelines. Second-story conditioned space above porch space that is not a typical porch dimension and is incompatible with the qualitative standards set forth in the design guidelines.		

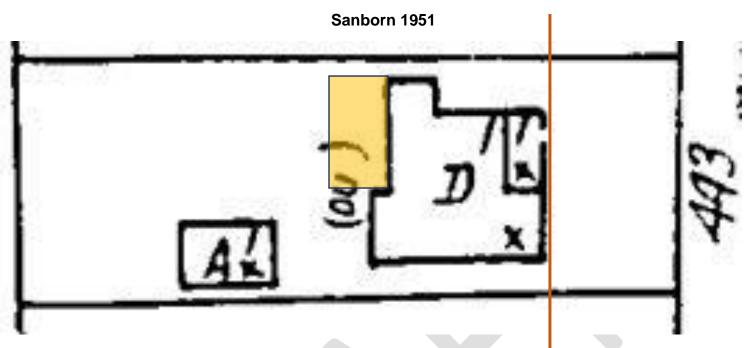
## **District Map**



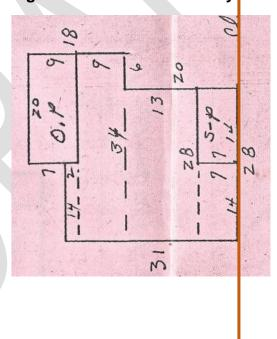
# **Inventory Photo**



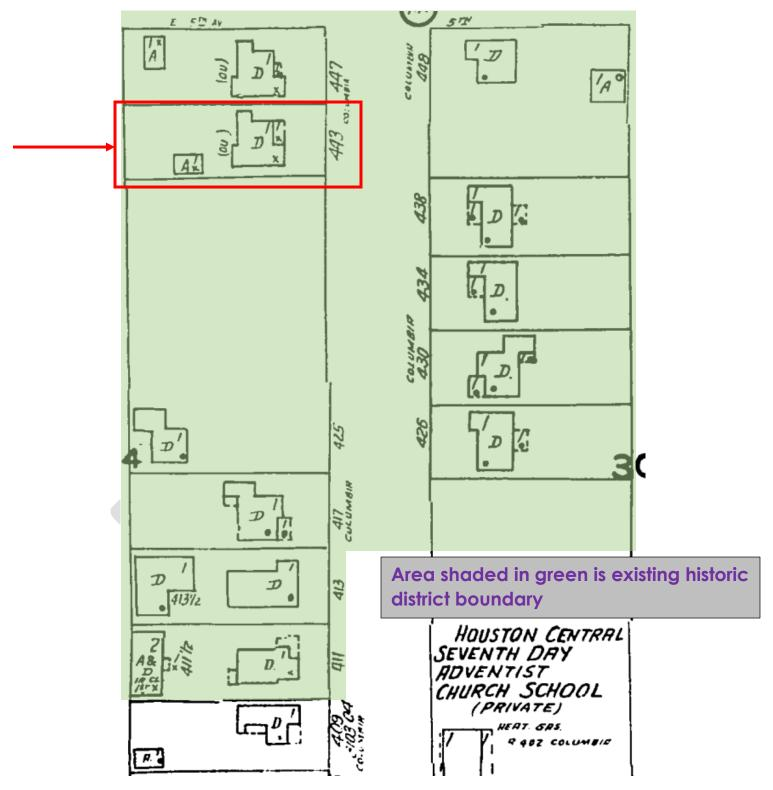




Harris County Building Land Assessment Survey: 11-21-1966



## **Context Area in Period of Significance**



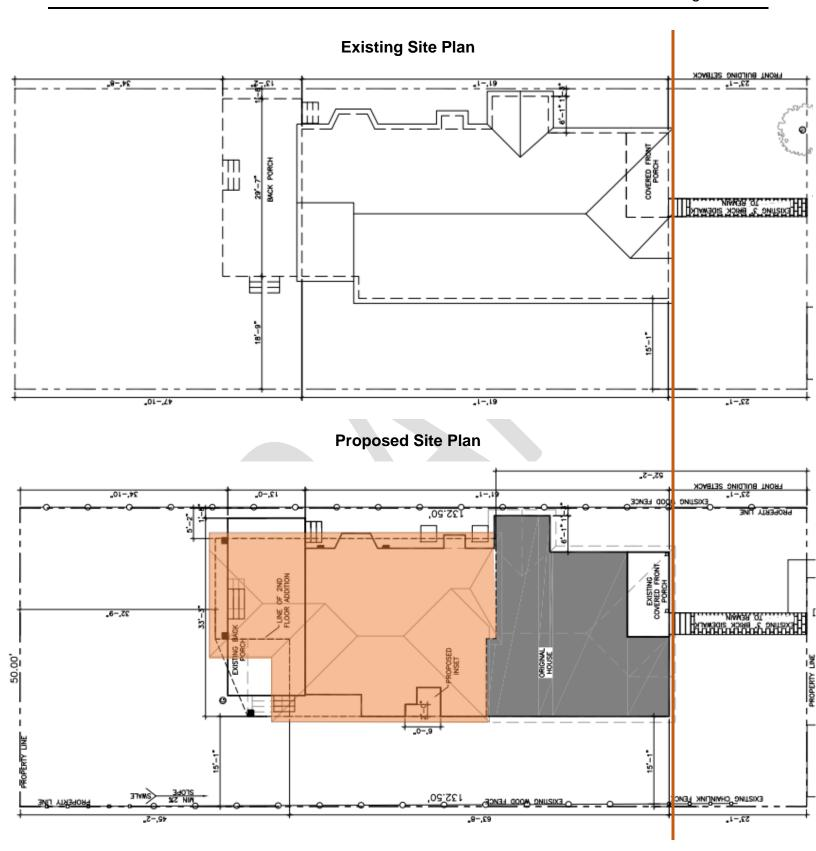
# Context Area As of March 2024 - Google Aerial View



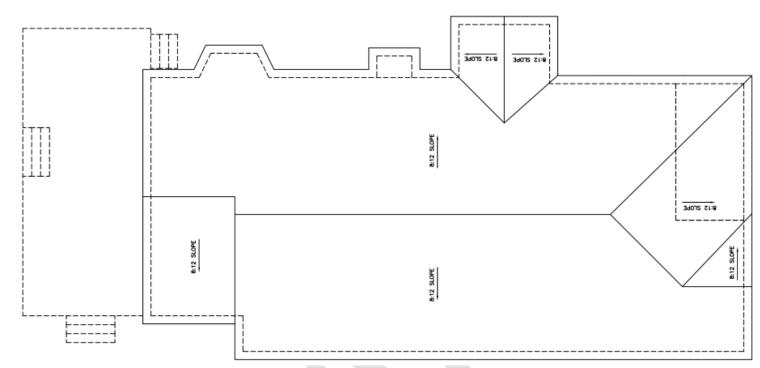
## **Context Area – Contributing Structures**



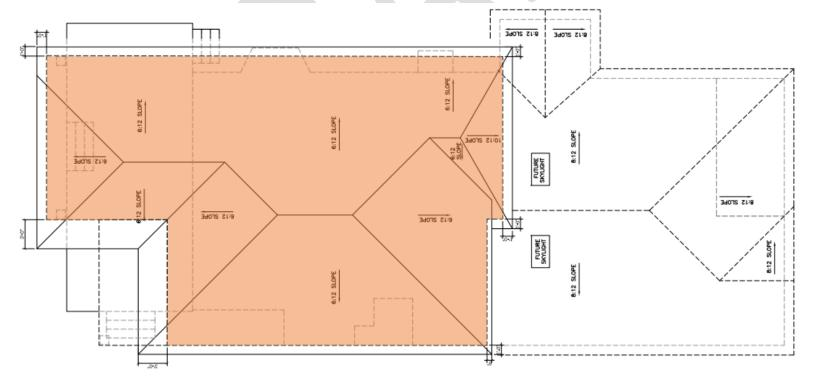


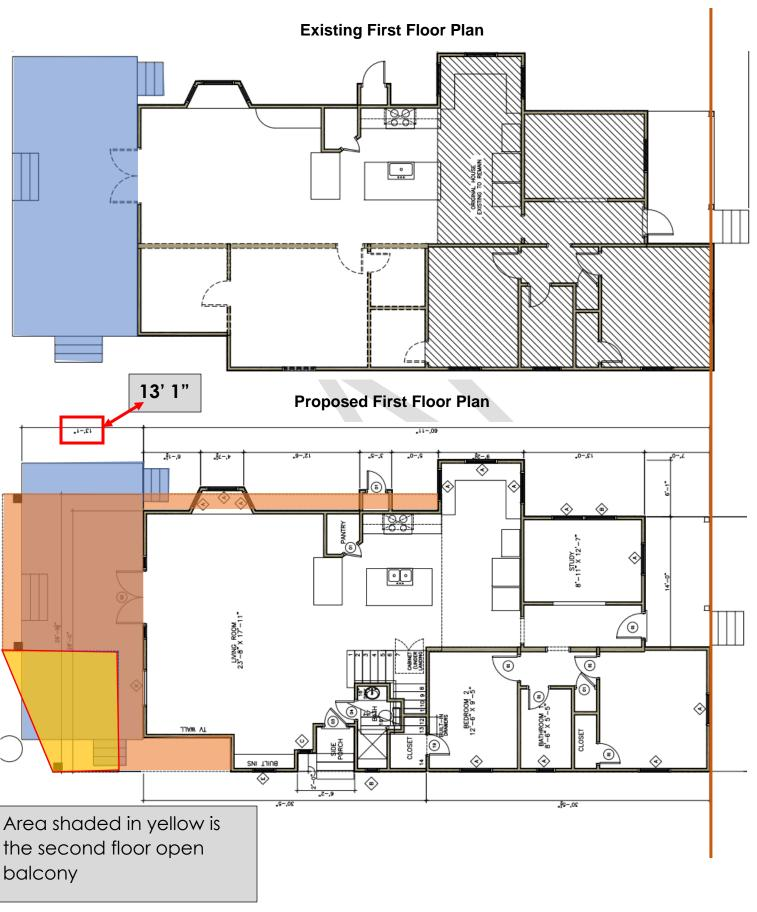


## **Existing Roof Plan**

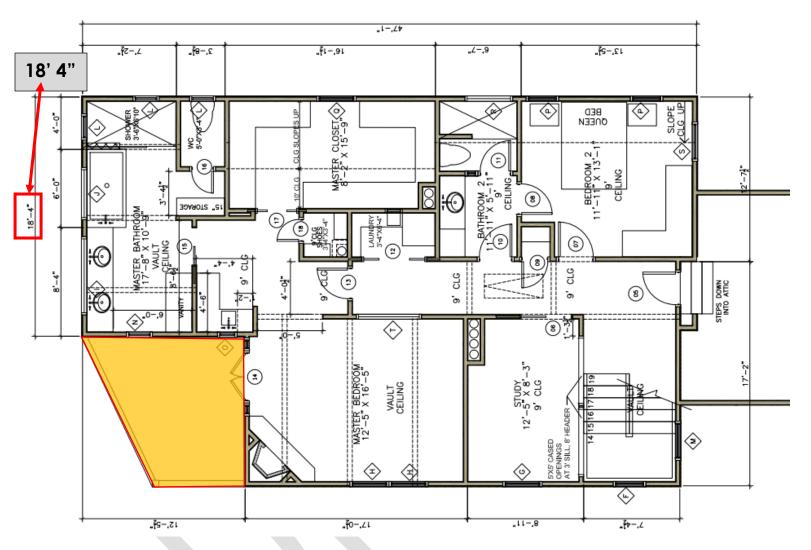


# **Proposed Roof Plan**





### **Proposed Second Floor Plan**

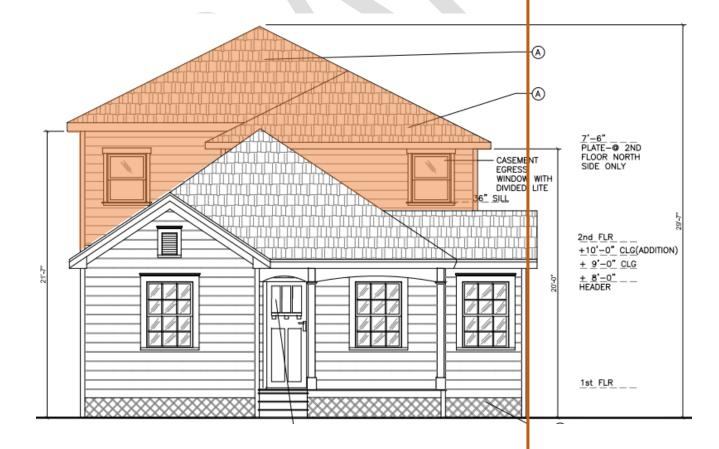


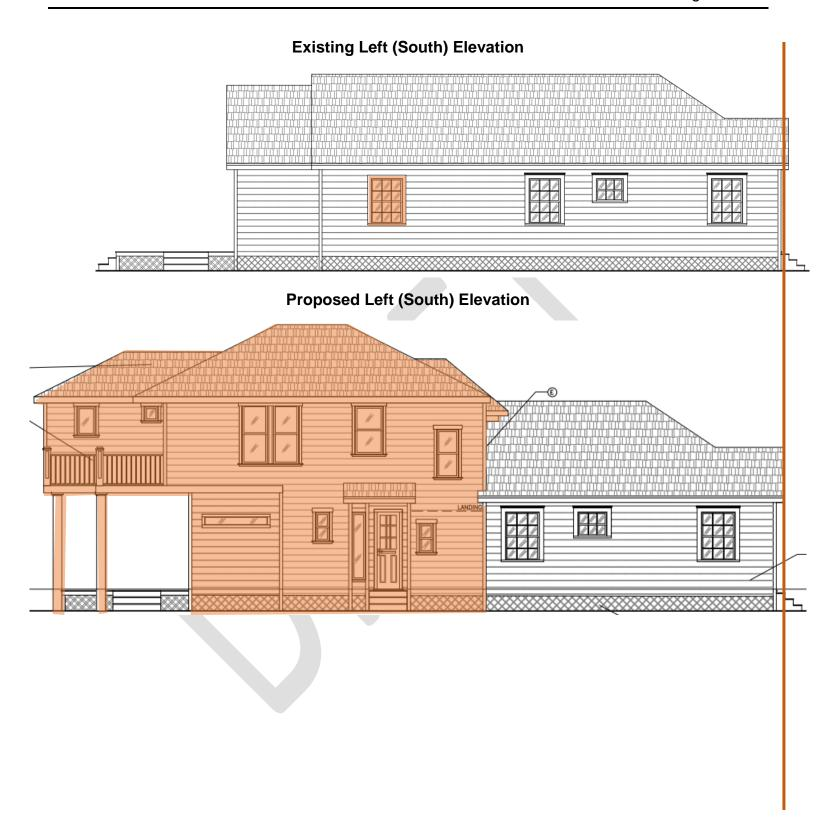
Area shaded in yellow is the second floor open balcony

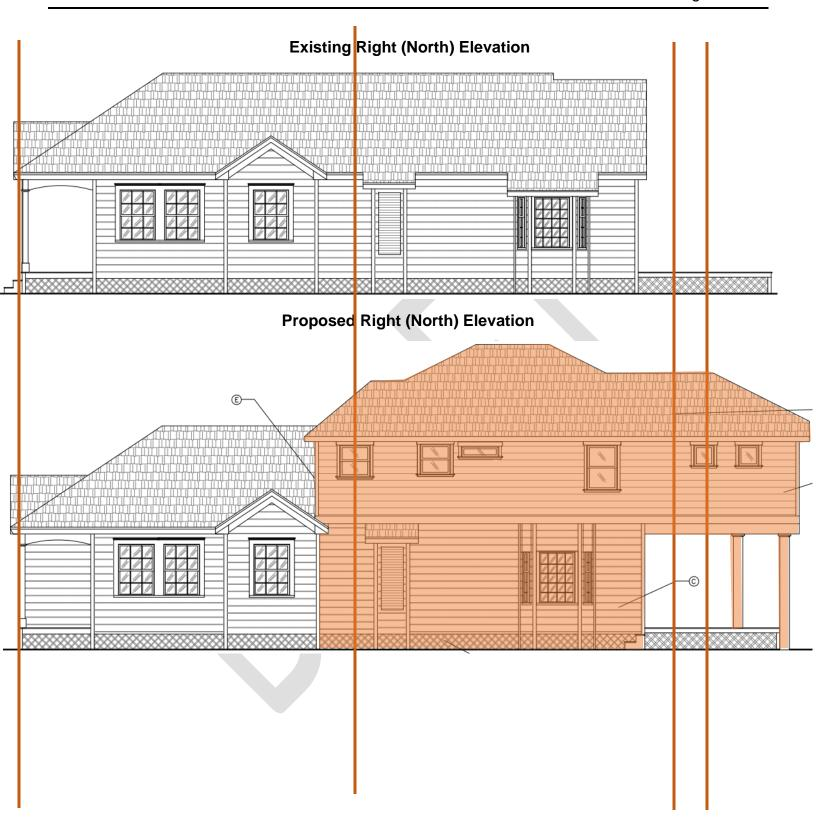
## **Existing Front (East) Elevation**



### **Proposed Front (East) Elevation**







## **Existing Rear (West) Elevation**



# **Proposed Rear (West) Elevation**



ITEM B03

March 14, 2024 HPO File No. 2024\_0029 443 Columbia St Houston Heights South

#### HEIGHTS DESIGN GUIDELINES MEASURABLE STANDARDS

S D NA	S - satisfies	D - does not satisfy	NA - not applicable
	Maximum Lot	Coverage (Addition a	nd New Construction)

LOT SIZE	MAXIMUM LOT COVERAGE		
<4000	.44 (44%)		
4000-4999	.44 (44%)		
5000-5999	.42 (42%)		
6000-6999	.40 (40%)		
7000-7999	.38 (38%)		
8000+	.38 (38%)		

Existing Lot Size: 6,600 Max. Allowed: 2,640

Proposed Lot Coverage: 1,613 \*\*without sq. ft. below conditioned space\*\*
Remaining Amount: 1,027 \*\*without sq. ft. below conditioned space\*\*
Proposed Lot Coverage: 1,813 \*\*with sq. ft. below conditioned space\*\*
Remaining Amount: 827 \*\*with sq. ft. below conditioned space\*\*

Maximum Floor Area Ratio (Addition and New Construction)

LOT SIZE	MAXIMUM FAR
<4000	.48
4000-4999	.48
5000-5999	.46
6000-6999	.44
7000-7999	.42
8000+	.40

Existing Lot Size: 6,600 Max. FAR Allowed: 2,904

Proposed FAR: 2,834 \*\*without sq. ft. below conditioned space\*\*
Remaining Amount: 70 \*\*without sq. ft. below conditioned space\*\*
Proposed FAR: 3,034 \*\*with sq. ft. below conditioned space\*\*
Remaining Amount: -130 \*\*with sq. ft. below conditioned space\*\*

 $\square$   $\square$   $\square$ 

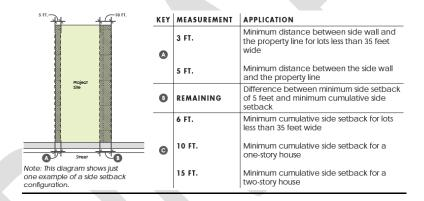
### 

MEASUREMENT	APPLICATION	
50 FT.	Maximum side wall length without inset (1-story)	
40 FT.	Maximum side wall length without inset (2-story)	
1 FT.	Minimum depth of inset section of side wall (1-story)	
2 FT.	Minimum depth of inset section of side wall (2-story)	
6 FT.	Minimum length of inset section of side wall	

Side Wall Length: 39' 1-1/2" Inset Length: 6' 2" Inset on North side: N/A

Inset on South side: 2'

#### Side Setbacks (Addition and New Construction)

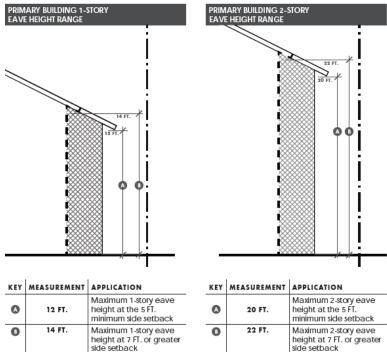


Proposed North side setback (1): 5' 0"
Proposed South side setback (2): 15' 1"

Cumulative side setback: 20' 1"

443 Columbia St Houston Heights South





Proposed eave height on North elevation with a 5' side setback: 20'

Proposed eave height on South elevation with a 15' 1" side setback: 21' 7"

### Rear Setbacks (Addition and New Construction)

The City of Houston requires a minimum setback of three feet from the rear property line for all properties, except under the following circumstances:

- · A front-facing garage which is located with its rear wall at the alley may have a zero-foot setback.
- An alley-loading garage generally must be located to establish a minimum of 20 feet of clearance from an opposing alley-loading garage door, the rear wall of a front-facing garage, or a fence; a 24-foot clearance is preferred.

Proposed rear setback: 34' 10"

### **Houston Archaeological & Historical Commission**

March 14, 2024 HPO File No. 2024\_0029 ITEM B03 443 Columbia St Houston Heights South

	Porch Eave He	eight (Addition and New Construction)
	MEASUREMENT	APPLICATION  Minimum and maximum
	9-11 FT.	1-story porch eave height.
	Proposed porc	ch eave height: 11' 0"
	Building Wall (	Plate) Height (Addition and New Construction)
	MEASUREMENT	APPLICATION
		Maximum finished floor

MEASUREMENT	APPLICATION
36 IN.	Maximum finished floor height (as measured at the front of the structure)
10 FT.	Maximum first floor plate height
9 FT.	Maximum second floor plate height

Proposed finished floor: 2'

Proposed second floor plate height on North elevation: 7' 6"

Proposed second floor plate height on South elevation: 9'