AGENDA - COUNCIL MEETING - TUESDAY - APRIL 3, 2007 - 1:30 P. M. COUNCIL CHAMBER - SECOND FLOOR - CITY HALL 901 BAGBY - HOUSTON, TEXAS

PRAYER AND PLEDGE OF ALLEGIANCE - Council Member Garcia

1:30 P. M. - ROLL CALL

ADOPT MINUTES OF PREVIOUS MEETING

2:00 P. M. - PUBLIC SPEAKERS - Pursuant to City Council Rule 8, City Council will hear from members of the public; the names and subject matters of persons who had requested to speak at the time of posting of this Agenda are attached; the names and subject matters of persons who subsequently request to speak may be obtained in the City Secretary's Office

5:00 P. M. - RECESS

RECONVENE

WEDNESDAY - APRIL 4, 2007 - 9:00 A. M.

DESCRIPTIONS OR CAPTIONS OF AGENDA ITEMS WILL BE READ BY THE CITY SECRETARY PRIOR TO COMMENCEMENT

MAYOR'S REPORT

9:00 A.M. - REPORT FROM CITY CONTROLLER AND THE CITY ADMINISTRATION REGARDING
THE CURRENT FINANCIAL STATUS OF THE CITY including but not limited to, a revenue, expenditure and encumbrance report for the General Fund, all special revenue funds and all enterprise funds, and a report on the status of bond funds

CONSENT AGENDA NUMBERS 1 through 37

MISCELLANEOUS - NUMBERS 1 and 2

- RECOMMENDATION from Director Finance & Administration Department to authorize and grant a waiver of certain requirements under the City of Houston Ordinance No. 97-416 with respect to the terms and conditions of certain refunding bonds to be issued by BEECHNUT MUNICIPAL UTILITY DISTRICT
- 2. RECOMMENDATION from Director Department of Public Works & Engineering for payment of \$1,012,146.00 permit fees to the **HARRIS-GALVESTON SUBSIDENCE DISTRICT** for Permit Year 2007 aggregated Ground Water Withdrawal and accrual of Over-Conversion Credits Enterprise Fund

DAMAGES - NUMBER 3

3. RECOMMENDATION from City Attorney for settlement of lawsuit styled **DAVID FALK** v. City of Houston; in the County Civil Court at Law Number Three (3) of Harris County, Texas; Cause No. 856,583 - \$110,000.00 - Property and Casualty Fund

PROPERTY - NUMBER 4

4. RECOMMENDATION from Director Department of Public Works & Engineering, reviewed and approved by the Joint Referral Committee, on request from Dan Bankhead, Rey De La Reza Architects, Inc, on behalf of Houston Community College, for abandonment and sale of Redwood Street from Palmetto Street to Rustic Lane, in exchange for the conveyance to the City of a full-width utility easement, both located in the Pecan Park Replat and Extension, out of the Jacob Thomas Survey, A-74, Parcels SY7-019 and VY7-031 - APPRAISERS - DISTRICT I - ALVARADO

PURCHASING AND TABULATION OF BIDS - NUMBERS 5 through 11

- 5. **E-ONE, INC** for Automotive, E-One Fire Truck Replacement Parts and Services for Fire Department \$2,000,000.00 General Fund
- 6. **TYLER MOTOR CO., INC d/b/a HALL BUICK, PONTIAC, GMC** for Firefighting Trucks through the Interlocal Agreement for Cooperative Purchasing with Houston-Galveston Area Council for Fire Department \$4,114,828.00 Equipment Acquisition Consolidated Fund
- 7. **SHI GOVERNMENT SOLUTIONS, INC** for Maintenance Agreement and License Renewal of NETIQ Software through the City's Master Agreement with the Texas Department of Information Resources (DIR) for Texas CISV Master Catalog Purchases under Chapter 2157 of the Government Code for Information Technology Department \$112,019.50 Central Service Revolving Fund
- 8. **CHECKFREEPAY CORPORATION** for Automated Bill Collection and Payment Processing Services for the Department of Public Works & Engineering \$162,000.00 Enterprise Fund
- AMEND MOTION #2005-1066, 11/9/05, TO INCREASE spending authority from \$136,184.00 to \$170,230.00, for John Deere Tractor Replacement Parts and Service for Various Departments, awarded to BROOKSIDE EQUIPMENT SALES, INC
- 10. PITTSBURGH PAINT COMPANY (Bid No. 2) \$240,100.00 and SOUTHWESTERN PAINT & WALLPAPER COMPANY \$895,200.00 for Paints, Solvents and Supplies for Various Departments General and Enterprise Funds

PURCHASING AND TABULATION OF BIDS - continued

11. DALLAS DODGE CHRYSLER JEEP - \$184,055.00 and PHILPOTT MOTORS, LTD. - \$39,104.35 for Vans and Pickup Trucks through the Interlocal Agreement for Cooperative Purchasing with Houston-Galveston Area Council for Various Departments - Enterprise and Other Funds

RESOLUTIONS AND ORDINANCES - NUMBERS 12 through 37

- 12. RESOLUTION designating a certain property at 2003 Decatur Street (Davies-Falk House) within the City of Houston as a landmark and a protected landmark **DISTRICT H GARCIA**
- 13. ORDINANCE **AMENDING THE CODE OF ORDINANCES**, **HOUSTON**, **TEXAS**, relating to Parking; containing findings and other provisions relating to the foregoing subject; containing a savings clause; providing for severability
- 14. ORDINANCE AMENDING ARTICLE VII OF CHAPTER 33, OF THE CODE OF ORDINANCES, HOUSTON, TEXAS, relating to Historic Preservation
- 15. ORDINANCE finding and determining that public convenience and necessity no longer require the continued use of 13,681 square feet of land (0.3141 acres), more or less, Parcel LY5-012 of Stassen Street (a/k/a Roosevelt Avenue) right-of-way from Bassett Street to Mariah Street, located in the Benton H. Freeling Survey, A-270 and as shown on the plat of the Grigsby Terrace Subdivision in Houston, Harris County, Texas; vacating and abandoning the parcel to the City of Houston, as abutting owner; in consideration of its agreement to construct a detention basin for the Sunnyside Court Storm Sewer Laterals Project **DISTRICT D EDWARDS**
- 16. ORDINANCE granting the petition of Grogan's Forest, Ltd. to include certain land in Montgomery County, Texas within the extraterritorial jurisdiction of the City of Houston; expanding and extending the extraterritorial jurisdiction of the City of Houston to include all of such land in accordance with section 42.022(b) of the Texas Local Government Code; containing findings and other provisions relating to the foregoing subject; providing for severability
- 17. ORDINANCE releasing certain territory consisting of approximately .4634 acres in Montgomery County in the vicinity of the City of Shenandoah, Texas, from the extraterritorial jurisdiction of the City of Houston; containing findings and other provisions relating to the foregoing subject; providing for severability
- 18. ORDINANCE consenting to the addition of 8.9967 acres of land to **HARRIS COUNTY MUNICIPAL UTILITY DISTRICT NO. 220**, for inclusion in its district
- 19. ORDINANCE consenting to the addition of 16.378 acres of land to **HARRIS-FORT BEND COUNTIES MUNICIPAL UTILITY DISTRICT NO. 5**, for inclusion in its district
- 20. ORDINANCE consenting to the creation of **MONTGOMERY COUNTY MUNICIPAL UTILITY DISTRICT NO. 119**
- 21. ORDINANCE approving and authorizing first amendment to agreement between the City of Houston and the VILLAGE LEARNING CENTER, INC to provide an additional \$300,000.00 grant of Federal Community Development Block Grant ("CDBG") Funds and to make other administrative changes <u>DISTRICT E WISEMAN</u>
- 22. ORDINANCE approving and authorizing amendment to agreement between the City of Houston and AIDS COALITION OF COASTAL TEXAS, INC, providing up to \$384,999.00 in Housing Opportunities For Persons With Aids ("HOPWA") Funds for the Administration of a Tenant-Based Rental Assistance and Short-Term Rent, Mortgage, and Utility Assistance Program

<u> AGENDA - APRIL 4, 2007 - PAGE 4</u>

RESOLUTIONS AND ORDINANCES - continued

- 23. ORDINANCE approving and authorizing second amendment to Development Agreement between the City of Houston and **BUILDERS' COMMUNITY DEVELOPMENT CORPORATION** to Modify Development requirements for Leland Woods Subdivision **DISTRICT B JOHNSON**
- 24. ORDINANCE relating to proposed Citywide Wireless Network; approving and authorizing two contracts between the City and **EARTHLINK**, **INC** for 1) a Wireless Broadband Network License Agreement and 2) a Wireless Services Agreement; providing a maximum contract amount 5 Years \$2,500,000.00 Central Service Revolving Fund
- 25. ORDINANCE amending Ordinance No. 97-543, which authorized contract between the City and **ZUMMO & MIDKIFF, L.L.P. (Formerly ZUMMO & SCHIRRMEISTER)** for Legal Services relating to the defense of the City's Sexually Oriented Businesses Ordinances \$175,000.00 Property and Casualty Fund
- 26. ORDINANCE approving and authorizing Concession Contract between the City of Houston and WALTON GOLF MANAGEMENT for the Operation of Melrose Golf Course 8 Years with 2 two-year options Revenue <u>DISTRICT B JOHNSON</u>
- 27. ORDINANCE amending Ordinance No. 2005-0137 to increase the maximum contract amount for the Interlocal Agreement between the City of Houston and HARRIS COUNTY DEPARTMENT OF EDUCATION for Record Storage and Retrieval Services for Various Departments - \$2,322,169.08 General, Enterprise and Grant Funds
- 28. ORDINANCE appropriating \$1,118,547.00 out of HAS Consolidated 2001 NONAMT Construction Fund; approving and authorizing contract for Professional Consulting Services between the City of Houston and CH2M HILL, INC for Consulting Services relating to an Environmental Impact Statement at William P. Hobby Airport; WBS A-000540-0001-3-01 DISTRICT I ALVARADO
- 29. ORDINANCE appropriating \$99,715.00 out of Public Library Consolidated Construction Fund and approving and authorizing Professional Services Contract between the City of Houston and **ENGLISH + ASSOCIATES ARCHITECTS, INC** for services related to the Kendall Neighborhood Library Replacement (WBS E-000094-0001-3); providing funding for the Civic Art Program **DISTRICT G HOLM**
- 30. ORDINANCE approving and authorizing Sanitary Sewer Service Agreement between the City of Houston and the CITY OF GALENA PARK
- 31. ORDINANCE approving and authorizing Untreated Water Supply Contract between the City of Houston and ROHM AND HAAS COMPANY-BAYPORT PLANT Revenue
- 32. ORDINANCE amending Ordinance No. 2006-1269, which awarded contract to **STANDARD CEMENT MATERIALS, INC** for Wastewater Collection System Rehabilitation and Renewal to correct the engineering and testing services contract number
- 33. ORDINANCE appropriating \$7,385,625.00 out of Street & Bridge Consolidated Construction Fund, \$1,162,375.00 out of Water & Sewer System Consolidated Construction Fund, awarding contract to **JFT CONSTRUCTION**, **INC** for Neighborhood Street Reconstruction Project (NSR) 446, WBS N-000378-0001-4, S-000500-0050-4, R-000500-0050-4; setting a deadline for the bidder's execution of the contract and delivery of all bonds, insurance, and other required contract documents to the City; holding the bidder in default if it fails to meet the deadlines; providing funding for engineering testing, project management, construction management, and contingencies relating to construction of facilities financed by the Street & Bridge Consolidated Construction Fund and Water & Sewer System Consolidated Construction Fund **DISTRICT C CLUTTERBUCK**

RESOLUTIONS AND ORDINANCES - continued

- 34. ORDINANCE appropriating \$4,810,000.00 out of Water & Sewer System Consolidated Construction Fund; awarding contract to **R. K. WHEATON, INC** for Water Line Replacement in Buffalo Speedway Area, WBS S-000035-00E3-4; setting a deadline for the bidder's execution of the contract and delivery of all bonds, insurance, and other required contract documents to the City; holding the bidder in default if it fails to meet the deadlines; providing funding for engineering testing, project management and contingencies relating to construction of facilities financed by the Water & Sewer System Consolidated Construction Fund **DISTRICT C CLUTTERBUCK**
- 35. ORDINANCE appropriating \$2,399,300.00 out of Water & Sewer System Consolidated Construction Fund; awarding contract to **D. L. ELLIOTT ENTERPRISES, INC** for Waterline Replacements in Northwood Manor Area, WBS S-000035-00F4-4; setting a deadline for the bidder's execution of the contract and delivery of all bonds, insurance, and other required contract documents to the City; holding the bidder in default if it fails to meet the deadlines; providing funding for engineering, testing, project management, construction management, and contingencies relating to construction of facilities financed by the Water & Sewer System Consolidated Construction Fund **DISTRICT B JOHNSON**
- 36. ORDINANCE appropriating \$2,185,800.00 out of Water & Sewer System Consolidated Construction Fund; awarding contract to **COLLINS CONSTRUCTION**, **L.L.C**. for Waterline Replacements in Parker Road Area, WBS S-000035-00F5-4; setting a deadline for the bidder's execution of the contract and delivery of all bonds, insurance, and other required contract documents to the City; holding the bidder in default if it fails to meet the deadlines; providing funding for engineering, testing, project management, and contingencies relating to construction of facilities financed by the Water & Sewer System Consolidated Construction Fund **DISTRICT B JOHNSON**
- 37. ORDINANCE appropriating \$4,913,900.00 out of Water & Sewer System Consolidated Construction Fund; awarding contract to **BRH-GARVER CONSTRUCTION**, **L.P**. for 36-Inch Waterline along Eldridge Parkway, WBS S-000900-00AC-4; setting a deadline for the bidder's execution of the contract and delivery of all bonds, insurance, and other required contract documents to the City; holding the bidder in default if it fails to meet the deadlines; providing funding for engineering, testing, project management, construction management, and contingencies relating to construction of facilities financed by the Water & Sewer System Consolidated Construction Fund **DISTRICT G HOLM**

END OF CONSENT AGENDA

CONSIDERATION OF MATTERS REMOVED FROM THE CONSENT AGENDA

NON CONSENT AGENDA - NUMBER 38

PROPERTY

38. RECOMMENDATION from Director Building Services Department that City Council draw lots to determine the successful bidder inasmuch as identical high bids were received from **WASHINGTON 4500**, **LP** and **MATT TABRIZI** in connection with the sealed bid sale of Parcels S98-46A and S98-46B, the 7,750-square foot former Fire Station No. 11 and Center Street Lift Station, located at 4520 Washington Avenue, Lots 6 and 7, portion of abandoned alleyway, all within Block 56, Brunner Addition, John Austin Survey - **DISTRICT H - GARCIA**

MATTERS HELD - NUMBERS 39 through 43

- 39. APPROVE a motion giving the Director of the Houston Airport System the authority to determine which alternative project delivery method for construction projects provides the best value for the City as set forth in Chapter 271, Subchapter H of the Texas Local Government Code, as it may be amended from time to time DISTRICTS B JOHNSON; E WISEMAN and I ALVARADO TAGGED BY COUNCIL MEMBER WISEMAN

 This was Item 3 on Agenda of March 28, 2007
- 40. APPROVE a motion giving the Director Department of Public Works & Engineering the authority to determine which alternative project delivery method for construction projects provides the best value for the City as set forth in Chapter 271, Subchapter H of the Texas Local Government Code, as it may be amended from time to time <u>DISTRICTS B JOHNSON; E WISEMAN and I ALVARADO</u> TAGGED BY COUNCIL MEMBER WISEMAN
 This was Item 4 on Agenda of March 28, 2007
- 41. ORDINANCE consenting to the addition of 28.099 acres of land to HARRIS COUNTY MUNICIPAL UTILITY DISTRICT NO. 460; for inclusion in its district DISTRICT D EDWARDS TAGGED BY COUNCIL MEMBER WISEMAN

 This was Item 26 on Agenda of March 28, 2007
- 42. ORDINANCE approving and authorizing one-year contract between the City of Houston and PATRIOT ADVERTISING, INC for Advertising Services for the Houston Police Department \$300,000.00 General Fund TAGGED BY COUNCIL MEMBERS WISEMAN, LOVELL, KHAN, GREEN and GARCIA This was Item 48 on Agenda of March 28, 2007
- 43. REVIEW on the record and make determination relative to the appeal from the decision of the General Appeals Board, filed by TERESA ARGUETA on the denial of an Application for a Manufactured Home Hardship Extension at 7911 Brays DISTRICT I ALVARADO TAGGED BY COUNCIL MEMBER ALVARADO
 This was Item 58 on Agenda of March 28, 2007

MATTERS TO BE PRESENTED BY COUNCIL MEMBERS - Council Member Brown first

ALL ORDINANCES ARE TO BE CONSIDERED ON AN EMERGENCY BASIS AND TO BE PASSED ON ONE READING UNLESS OTHERWISE NOTED, ARTICLE VII, SECTION 7, CITY CHARTER

NOTE - WHENEVER ANY AGENDA ITEM, WHETHER OR NOT ON THE CONSENT AGENDA, IS NOT READY FOR COUNCIL ACTION AT THE TIME IT IS REACHED ON THE AGENDA, THAT ITEM SHALL BE PLACED AT THE END OF THE AGENDA FOR ACTION BY COUNCIL WHEN ALL OTHER AGENDA ITEMS HAVE BEEN CONSIDERED

CITY COUNCIL RESERVES THE RIGHT TO TAKE UP AGENDA ITEMS OUT OF THE ORDER IN WHICH THEY ARE POSTED IN THIS AGENDA. ALSO, AN ITEM THAT HAS BEEN TAGGED UNDER CITY COUNCIL RULE 4 (HOUSTON CITY CODE §2-2) OR DELAYED TO ANOTHER DAY MAY BE NEVERTHELESS CONSIDERED LATER AT THE SAME CITY COUNCIL MEETING

NOTICE OF MEETING

OF THE

CITY COUNCIL OF THE CITY OF HOUSTON

NOTICE is hereby given that a Regular Meeting of the City Council of the City of Houston will be held **TUESDAY**, **APRIL 3**, **2007** at **1:30** p.m. and **WEDNESDAY**, **APRIL 4**, **2007** at **9:00** a.m. with the reading of the descriptions, captions or titles of the agenda items by the City Secretary to begin not earlier than 60 minutes before the scheduled commencement, in the Council Chamber, Second Floor, City Hall, 901 Bagby, for the purpose of conducting the regular business and affairs of the City of Houston listed on the attached Agenda.

WITNESS my official signature this the 30th day of MARCH, 2007.

City Secretary	

CERTIFICATE

I certify that the attached notice of a	meeting was pos	sted or	n the Bulletin Board of the City Ha	.11
of the City of Houston, Texas, on MARCH	30, 2007 at	:	p.m.	
	by			
	for Anna Russe City Secreta			

CITY COUNCIL CHAMBER – CITY HALL 2nd FLOOR – TUESDAY APRIL 3, 2007 2:00 P.M.

AGENDA

3MIN. 3MIN. 3MIN. **NON-AGENDA** 3MIN. 3MIN. 3MIN. MS. SUSAN STEIN – 3222 Hazy Park Dr. – 77082 – 713-907- 1101 - West Houston Revitalization MS. BRENDA ROUTT – 8404 South Course, No. 302 – 77072 – 832-367-2742 – Religious organization putting micro chips in me (Cyber Crime) MS. SHEILA JORDAN – 6502 W. Montgomery – 77091 – 713-692-5981 – My utilities MS. ROSE GARCIA – 13802 E. Hardy Rd. – 77039 – 832-882-7668 – Denial of a claim MR. KHOA NGUYEN – 14818 Hemlock Bridge Court – Sugarland – TX – 77478 – 832-654-3624 – Storage **Facility** MS. BRANDT MANNCHEN - 5431 Carew - 77096 - 713-664-5962 - Air Pollution MR. MARK EVANS – 8588 Katy Freeway – 77024 – 713-255-4407 – City Pharmacy Spend **PREVIOUS**

1MIN. 1 MIN. 1 MIN.

MS. THIEN AN VO – Post Office Box – 66636 – 832-275-5465 – Taxi Cab Medallions unfair Regulation

-	T FOR COUNCIL	ACTION				
TO: Mayor via City Secretary	Internation and Co			n 1	C 1	1 T.
Subject: Beechnut Municipal Utility District proposed W System Combination Unlimited Tax and Revenue Re			ategory #	Page 1o	[]	Agenda Item
2007 (the "Refunding Bonds").	runding Bonds, S	eries	·			
FROM (Department or other point of origin):		Originatio	on Date:	Agenda	Date	
Department of Finance and Administration		March 19,		-	APR 0	a 2007
DIRECTOR'S SIGNATURE		Council D	istrict(s) af	fected:		·
Jenny Denog Denon			ETJ			
For additional information contact:		Date and l	[dentification	on of prio	r authori	izing
Michael Shamon Phone: 713 221-0201			ction: Ordin			
RECOMMENDATION: (Summary) Approve a motion Houston Ordinance No. 97-416 with respect to the terms at Utility District		f granting a waiver of certain requirements under the City of f certain refunding bonds to be issued by Beechnut Municipa				
Amount of Funding: Not Applicable				F&2	A Budget	:
SOURCE OF FUNDING: [] General	Fund	[] Gra	int Fund		Fntern	rise Fund
[] Other (Specify)	runu	[] Gra	int runu	1 1	Enterp	ise rund
SPECIFIC EXPLANATION:			į.			
Beechnut Municipal Utility District (the "District") has	petitioned the Cit	v to waive	the requir	ements o	f Ordinar	nce 97-416 (the
"Ordinance") in order for the District to refund \$4,935,000						
for the refunding of indebtedness by municipal utility distri	cts located within th	e City's ex	traterritorial	jurisdicti	on.	
The District consists of approximately 261 acres and napproximately twenty miles southwest of the central busin						
Texas. The District is bounded on the east by Eldridge Ro						
Beechnut Road runs east and west through the District.	oud, on the west by	ougariana-	Howell Roa	d, and on	die soudi	T by Reim Road.
Č						
On October 31, 1994, the District filed a voluntary petition						
sought bankruptcy to restructure the payments on its Series						*
growth and development necessary to meet its debt service banking markets in the late 1980's. The District's First A						
United States Bankruptcy Court for the Southern District o		•	•		,	•
the Series 1984 Bonds (the "Amended Bonds") to provide						
are dependent on the District's net revenues and cash flows.		•				1 3
The District's intent is to refund all of the Amended Bonds						
opinion of the District's financial advisor, the Refunding extremely beneficial to its residents and taxpayers (and						
ranging from 10.50-11.25% per annum with debt a						
refunding will also allow the District to terminate its Bankro	-					
in the District.	-			•	•	
T. 1		. 100	C d O	1		
Under section 2.08 of the Ordinance, Council is authorized conditions are inappropriate with respect to a specific ref						
Ordinance. This action will enable the refunding of the high				sting a w	aiver of s	section 3 of the
Oxenimized Time action with enable the returning of the mg.			•			-
Approval is recommended.						
c: Marty Stein, Mayor's Office						
Arturo G. Michel, City Attorney						
P.0.4 D	Odf A . if		04 4 4			
F&A Director:	Other Authorization	11:	Other Auth	iorization	:	

TO: Mayor via City Secretary REQUEST FOR CO	DUNCIL A	CTION		
SUBJECT: Approval to pay Harris-Galveston Subsidence	District	Category	Page	Agenda Item
\$1,012,146.00 for groundwater withdrawal permit fees and	accrual	# 1	1 of 1	# 1
of Over-Conversion Credits.				
FROM (Department or other point of origin):	Origii	nation Date	Agenda	Date
Department of Public Works and Engineering	2/21/0)7	βP	p n a 2007
DIRECTOR'S SIGNATURE	Coun	cil District aff	ected:	
Michael S. Marcotte, P.E., DEE, Director	ALL			
For additional information contact:	Date a	and identifica	tion of pr	ior authorizing
Dannelle H. Belhateche, P.E.		cil action	•	J
Senior Assistant Director	"			
Phone: (713) 837-0847			^	
RECOMMENDATION: (Summary)				
That City Council approve payment of the \$1,012,146.00 p	ermit fees	to the Harris-C	Galveston	Subsidence
District for permit year 2007 aggregated groundwater without	lrawal and	accrual of Ov	er-Conver	sion Credits.
Amount of Funding:			F&AB	Judget:
\$1,012,146.00				
SOURCE OF FUNDING: [] General Fund] Grant	Fund [X] Enterp	rise Fund
[1 Other (Specify) Water & Sewer System Operating Fun	nd No. 830)()	mall war	2holon

Requests Council action to approve payment of the permit fees totaling \$1,012,146.00 to Harris-Galveston Subsidence District (HGSD). These fees cover the period of 2/1/07 through 01/31/08. The City of Houston must pay for an aggregated permit for the City and all co-permittees in City's Groundwater Reduction Plan (GRP). The co-permittees are required by contract to reimburse the City for fees spent for their permits. The amount of the fees is based on a \$17.00 assessment per million gallons for an aggregated 59,538 million gallons. The 59,538 million gallons consists of anticipated groundwater withdrawal of 2,600 million gallons for HGSD Area 2 and 23,685 million gallons for HGSD Area 3; 11,072 million gallons for anticipated groundwater withdrawal by the co-permittees (\$188,224 to be reimbursed to the City), and 22,181 million gallons anticipated surface water use in HGSD's regulatory Area 3. The surface water permitted will allow the City of Houston to accrue over-conversion credits (OCCs) in Area 3. The OCCs can be used in lieu of conversion in the future and will permit the City to postpone major capital projects that will be required for compliance with HGSD's ultimate regulations.

cc: Michael S. Marcotte, P.E., DEE
Jeff Taylor
Marty Stein
Dannelle H. Belhateche, P.E.
Waynette Chan
Gary Norman

SPECIFIC EXPLANATION:

	REQUIRED AUTHORIZATION	20DHB55
F & A Director	Other Authorization: Jeff Taylor, Deputy Director	Other Authorization: Dannelle H. Belhateche, P.E.
	Public Utilities Division	Senior Assistant Director



INVOICE

Harris-Galveston Subsidence District

1660 West Bay Area Blvd Friendswood TX 77546

Houston, TX 77002

Phone: 281-486-1105 Fax: 281-218-3700

DATE:

January 17, 2007

INVOICE#

158101

FOR:

Permit Fee Statement

Bill To:

Houston, City of Attn: Dannelle Belhateche, P.E. 611 Walker Street, 21st Floor, Rm 2152

DESCRIPTION		AMOUNT
Permit Fees Statement for Area 3		\$967,946.00
	TOTAL	\$ 967,946.0

Make all checks payable to Harris-Galveston Subsidence District



INVOICE

Harris-Galveston Subsidence District

1660 West Bay Area Blvd Friendswood TX 77546

Phone: 281-486-1105 Fax: 281-218-3700

DATE:

January 17, 2007

INVOICE # FOR: 158102

Permit Fee Statement

Bill To:

Houston , City of Attn: Dannelle Belhateche, P.E. 611 Walker Street, 21st Floor, Rm 2152 Houston, TX 77002

DESCRIPTION		AMOUNT
Permit Fees Statement for Area 2		\$44,200.00
	TOTAL	\$ 44,200.00

Make all checks payable to Harris-Galveston Subsidence Distric

TO: Mayor via City Secretary:

REQUEST FOR COUNCIL ACTION

SUBJECT: Settlement of Lawsu Houston; In the County Civil Court County, Texas; Cause No. 856,58	• •	Category	Page 1 of 2	Agenda Item
FROM (Department or other point of	origin):	Origination	Agenda [Date
Leç	gal	Date 3/29/07	APR 0	4 2007
DIRECTOR'S SIGNATURE:		Council District	t affected: General	1
For additional information contact: L. Phone	Date and identification of prior authorizing Council action:			-
RECOMMENDATION: (Summary)				
	Approve the referenced settlem	ent		
	• •			
Amount of Funding: \$110,000.00 - Property and Casual	ty Fund	elle Mit	Land.	1
SOURCE OF FUNDING:	[] General Fund [] Grant		,	rprise Fund
	, , , , , , , , , , , , , , , , , , , ,		[] =:::0	.p.i.co i ana
[X] Other (Specify) Fund 1004 SPECIFIC EXPLANATION:				
F	OR SETTLEMENT PURPOSES	ONLY		
This accident occurred on Secity of Houston employee James Roseven. At the time, Mr. Roberson was C-30 van. Mr. Falk was employed Roberson was driving south on Wild intersection. Mr. Roberson had the and he struck three (3) vehicles, one brake problems with his van. Upon side. Mr. Falk was helped out of his All of the statements on the HPD recitation for running the red light. He	as employed as a mechanic with H with Southwestern Bell and was crest, he began to apply the brake red light. However, his brakes fare of them being Mr. Falk's SBC varbeing struck, the SBC van went of a van through the passenger side port verify that Mr. Roberson had does not dispute that he went the	nt, and collided with FD and was driving a SBC Ches of his van as he led, he proceeded n. Mr. Roberson haver a median and window by some a red light. Mr. Rough a red light.	h David Fa g an HFD v evy 2500 v was appro I through th ad previous landed on people at	lk, age fifty- white Chevy an. As Mr. caching the ne red light, sly reported the driver's the scene.
F&A Director:	REQUIRED AUTHORIZATION Other Authorization:	Other Autho	rization:	

Date	Subject:	Originator's	Page
	Settlement of lawsuit styled David Falk v.City of		of
	Houston		

As a result of this accident, Mr. Falk sustained a herniated disc in his neck. He incurred actual medical expenses of 32,661.67. Expert testimony supports the need for additional medical in the future in the amount of \$50,000.00. At the time of the accident, Mr. Falk was employed by Southwestern Bell as a field technician. He is claiming, and has documented, \$28,000.00 in lost wages.

I recommend that this case be settled for \$110,000.00, payable to David Falk, his attorney Mark J. Salvato, tax I.D. # 458-80-9424, Sedgwick CMS, and Linda Falk.

G:\DEFENSE\LAT\FALK\rca1.wpd\ahb

TO: Mayor via City Secretary	REQUEST FOR COUNCIL A	CTION		
Palmetto Street to Rustic Lane, in of a full-width utility easement, b	onment and sale of Redwood Street from exchange for the conveyance to the Cit oth located in the Pecan Park Replat and as Survey, A-74. Parcels SY7-019 and	y # 7 d	Page <u>1</u> of <u>2</u>	Agenda Item #
FROM (Department or other po	oint of origin):	Origination Da	te	Agenda Date
Department of Public Works and I	Engineering	2-2	2-07	APR 0 4 2007
DIRECTOR'S SIGNATURE:		Council District	t affected: I	
Michael S. Marcotte, P.E., DEE, I	/ CV > Director	Key Map 535E	<u>(</u>) 0
For additional information cont Nancy P. Collins Pl Senior Assistant Director-Real Est	none: (713) 837-0881	Date and identi Council Action:		rior authorizing
and sale of Redwood Street from I	ary) It is recommended City Council ap Palmetto Street to Rustic Lane, in exch e Pecan Park Replat and Extension, out	ange for the convey	ance to the C	City of a full-width
Amount and Source of Funding: Not Applicab	ile		F & A Bud	lget:
SPECIFIC EXPLANATION:	,			
of Redwood Street from Palmetto S pedestrian walkways and landscap pending street abandonment applic This transaction is Part One of a t motion acknowledging the conce	chitects, Inc., on behalf of Houston Con- treet to Rustic Lane. Houston Commun- ted areas in the right-of-way being aba- cation were posted for at least thirty day wo-step process in which the applicant pt of the subject request. Upon the herated below, the Department of Publi	ity College plans to endoned and sold. Solds. will first receive a applicant satisfactor	expand its cam Signs notifying City Council Orily completi	pus by constructing g the public of the authorized council ing all transaction
recommendation to City Council r	equesting passage of an ordinance effecthis request subject to the conveyance to	cting the abandonme	ent and sale.	The Joint Referral
	ood Street from Palmetto Street to Rusti located in the Pecan Park Replat and E			
approved by the Traffic and Tra sale so the City can request Cen one to three speed bumps on Pa petition the City, at any time up street, for the placement of speed	liminate the public street appearance of Rasportation Division, b) notify the City terPoint Energy to remove power from almetto Street, between Redwood Street to three years after the effective date of bumps, and the Traffic and Transportationed matters must be accomplished at a	in writing of the con the public street ligh t and Garland Street f the ordinance aban tion Division deems	npletion of the ts, and c) agre t, if residents doning and ac the placement	e abandonment and be to privately fund on Palmetto Street ctual closure of the t of speed bumps is
s:\dob\sy7-019.rc1.doc	REQUIRED AUTHORIZA		UIC #20DOE	38793
F&A Director:	Other Authorization:	Other Authorizatio	on:	
		()	es_	
	· •	Andrew F. Icken, De Planning and Develo		

Date	SUBJECT: Request for the abandonment and sale of Redwood Street from Palmetto Street to Rustic Lane, in exchange for the conveyance to the City of a full-width utility easement, both located in the Pecan Park Replat and Extension, out of the Jacob Thomas Survey, A-74. Parcels	Originator's Initials	Page <u>2</u> of <u>2</u>
	SY7-019 and VY7-031		

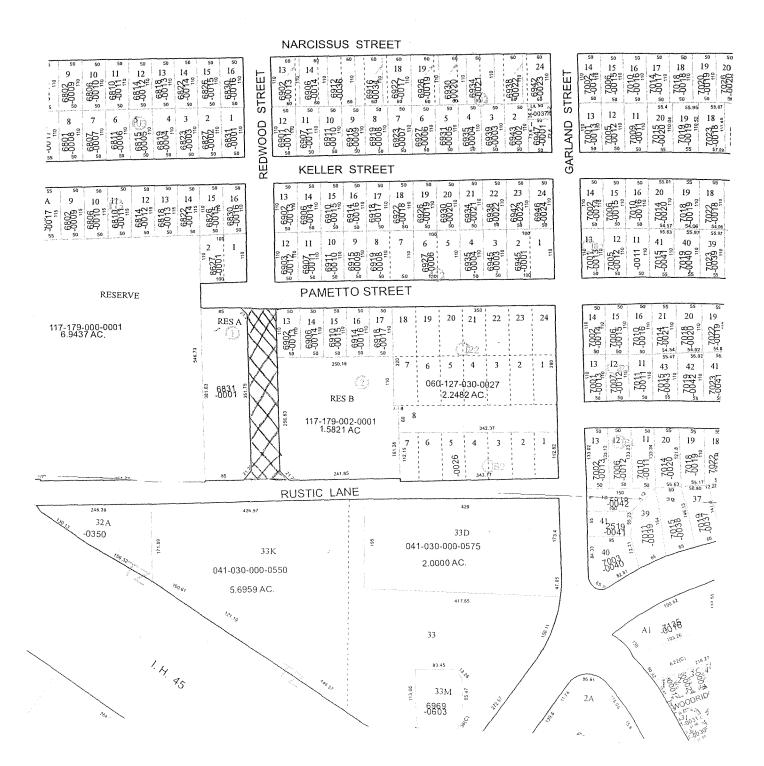
- 3. The applicant be required to obtain a letter of no objection from each of the privately owned utility companies for the street right-of-way being abandoned and sold;
- 4. The applicant be required to furnish the Department of Public Works and Engineering with a durable, reproducible (Mylar) survey plat and field notes of the affected property;
- 5. The Legal Department be authorized to prepare the necessary transaction documents; and,
- 6. Inasmuch as the value of the property interest is expected to exceed \$25,000.00, that the City Council appoint the following two independent real estate appraisers to establish the value Jasmine Quinerly and George Coleman.

MSM:NPC:dob

c: Phil Boriskie
Raymond D. Chong, P.E., P.T.O.E.
Marlene Gafrick
Arturo G. Michel
Reid K. Mrsny, P.E.
Marty Stein
Jeff Taylor

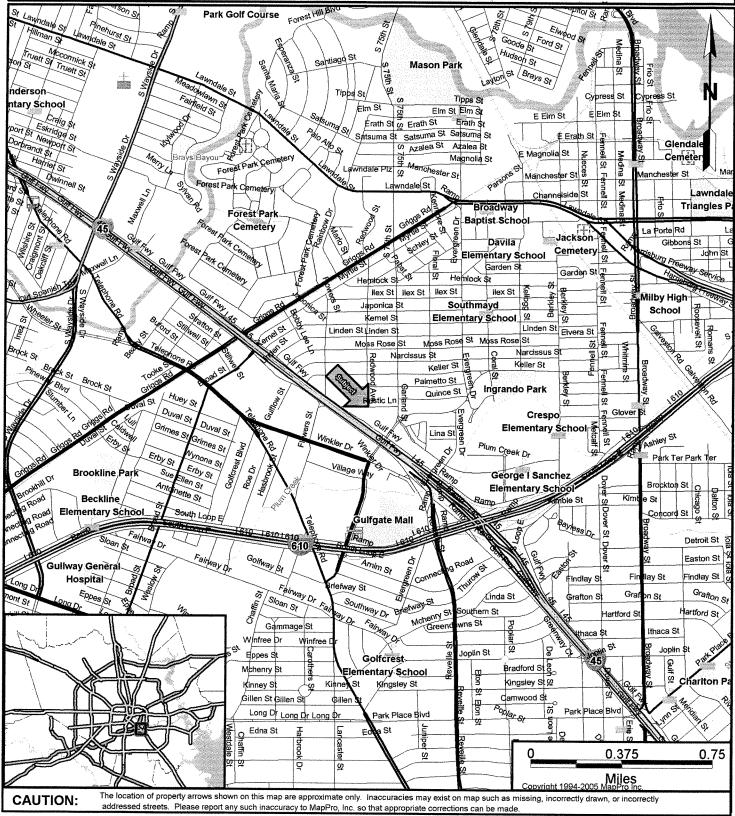


Abandonment and sale of Redwood Street from Palmetto Street to Rustic Lane, in exchange for the conveyance to the City of a full-width utility easement, both located in the Pecan Park Replat and Extension, out of the Jacob Thomas Survey, A-74. Parcels SY7-019 and VY7-031



LOCATION MAP

Abandonment and sale of Redwood Street from Palmetto Street to Rustic Lane, in exchange for the conveyance to the City of a full-width utility easement, both located in the Pecan Park Replat and Extension, out of the Jacob Thomas Survey, A-74. **Parcels SY7-019 and VY7-031**



TO: Mayor via City Secretary	REQUEST FOR COUN	NCIL ACTION		D.C.A	# 72.41
Subject: Sole Bid Received	d for Automotive, E-One Fire Truc Services for the Fire Department	ck	Category #	Page 1 of 1	# 7341 Agenda Item
FROM (Department or other Calvin D. Wells City Purchasing Agent Finance and Administration	point of (origin): Coleman	Origination I		Agenda Date	
DIRECTOR'S SIGNATURE		Council Distr	rict(s) affected		
For additional information co Karen Dupont Desiree Heath	ontact: Phone: (713) 859-4934 Phone: (713) 247-1722	Date and Idea Council Action	ntification of pon:	orior authorizi	ng
RECOMMENDATION: (Sun Approve an award to E-Or	nmary) ne, Inc. on its sole bid in an amou t parts and services for the Fire D	nt not to exce epartment.	ed \$2,000,0	00.00 for auto	omotive E-
One fire truck replacemen					
One fire truck replacement				F & A Budge	ŧ

an amount not to exceed \$2,000,000.00 for automotive E-One fire truck replacement parts and services for the Fire Department. It is further requested that authorization be given to issue purchase orders, as needed, for a 60-month period. The City Purchasing Agent may terminate this contract at any time upon 30-days written notice to the contractor. This award, consisting of one price list for replacement parts, which includes, but is not limited to, plugs, hoses, elbows, valves, bolts, clamps, and nuts, will be used by the Fire Department to maintain and repair the Department's E-One fire trucks. This award also includes a \$96,768.89 labor component to repair those items of equipment that cannot be repaired by City personnel.

This project was advertised in accordance with the requirements of the State of Texas bid laws, and only one bid was received. E-One, Inc. is the sole manufacturer and distributor of E-One fire truck parts within the Greater Houston Area.

M/WBE Subcontracting:

Because these replacement parts are shipped directly from the manufacturer to the City of Houston, the only M/WBE potential for this award is the repair work that cannot be performed by City personnel. This bid was issued with a 3% goal for M/WBE participation, and to the extent possible E-One, Inc. has agreed to subcontract the mechanical repair work to the below-named M/WBE subcontractor.

Type of Service

Amount \$2,903.06

General Truck Body Manufacturing, Inc.

Mechanical Repair

The Affirmative Action Division will monitor this award.

Buyer: Greg Hubbard

Estimated Spending Authority:

DEPARTMENT	FY 2007	OUT YEARS	TOTAL
FIRE	\$100,000.00	\$1,900,000.00	\$2,000,000.00

	REQUIRED AUTHORIZA	ATION	A Tragera
F&A Director:	Other Authorization:	Other Authorization:	f the second

	REQUEST FOR COUN	ICIL ACTION			
TO: Mayor via City Secretary				RCA	# 7296
Subject: Purchase of Firefig	ghting Trucks through the Housto	n-Galveston	Category #	Page 1 of 1	Agenda Item
Area Council for the Fire I	Department		4		
S34-N22333-H					
					0
FROM (Department or other	point of origin):	Origination I	Date	Agenda Date	
Calvin D. Wells					
City Purchasing Agent		February	23, 2007	APR 0	A 2007
Finance and Administratio	n Department			Arn v	<u></u>
DIRECTOR'S SIGNATURE	100	Council Distr	ict(s) affected		
1 Mulin D	Well	All			
For additional information co	ntact:	Date and Ide	ntification of p	orior authorizi	ng
Karen Dupont	Phone: (713) 859-4934	Council Action	on:		
Ray DuRousseau	Phone: (713) 247-1735				
RECOMMENDATION: (Sum	• .				
Approve the purchase of fi	refighting trucks through the Hou	ston-Galvesto	n Area Cou	ncil (H-GAC)	in the total

amount of \$4,114,828.00 for the Fire Department.

Award Amount: \$4,114,828.00 F & A Budget

\$4,114,828.00 - Equipment Acquisition Consolidated Fund (1800)

SPECIFIC EXPLANATION:

The City Purchasing Agent recommends that City Council approve the purchase of six pumpers and two aerial ladder firefighting trucks through the Interlocal Agreement for Cooperative Purchasing with H-GAC in the total amount of \$4,114,828.00 for the Fire Department, and that authorization be given to issue a purchase order to the H-GAC contractor, Tyler Motor Co., Inc., d/b/a Hall Buick, Pontiac, GMC. These firefighting trucks will be used citywide by the Department, 24 hours a day, 7 days a week for fire suppression, high-rise rescues and responding to EMS incidents.

The six pumpers will come with a one-year bumper-to-bumper warranty and additional warranties of five years on the engine, transmission and air-conditioning system; two years on the hydraulic generator and fire pump; four years on paint fading, peeling, or blistering; ten years on the cab/body for surface perforation or corrosion and pump plumbing; a lifetime warranty on the tanks and frame, and will have a life expectancy of twelve years.

The two aerial ladder trucks will come with a one-year bumper-to-bumper warranty and additional warranties of five years on the engine, transmission, air-conditioning system and hydraulic generator; four years on paint fading, peeling, or blistering; ten years on the cab/body for surface perforation or corrosion and aerial waterway and seals; twenty years on the aerial structure; a lifetime warranty on the frame, and will have a life expectancy of fifteen years.

These firefighting trucks will meet the EPA's current emission standards for trucks with diesel engines. Five of the pumpers and the two ladder trucks will replace existing units in the Department's fleet that have reached their useful life and will be sent to auction for disposition. The replacement of these vehicles is budgeted as a part of the Department's annualized fleet replacement schedule. The remaining pumper is an addition to the Department's fleet and will be assigned to a new fire station, Station No. 105. For equipment usage and replacement details, see the attached Equipment Usage Summary.

Buyer: Larry Benka

Attachment: Equipment Usage Summary

	REQUIRED AUTHORIZATION	· · · · · · · · · · · · · · · · · · ·	- NIDT
F&A Director:	Other Authorization:	Other Authorization:	

EQUIPMENT USAGE SUMMARY RCA 7296 FIREFIGHTING APPARATUS FOR FIRE DEPARTMENT S34-N22333-H

Description/ Requisition No.	Qty		New Unit Assignment		Existing Unit Reassignment			Sent Ivage
		Station No./ Assignment	Address	Council District	Shop No./Assignment	Shop No.	Age	Mileage
Ferrara 1500 GPM Extruded Pumper- 1000 Gal Water Tank/10018121	1	E-105* *New Station	14014 W. Lake Houston Parkway	E	Addition to Fleet			
Ferrara 1500 GPM Extruded Pumper- 500 Gal Water Tank/10018121	5	E-33 E-82 E-74 E-73 E-68	7117 Fannin 11250 Braesridge 460 Aldine Bender 9640 Wilcrest 8602 Bissonnet	D C B F C	30181 to Reserves 30579 to Reserves 30179 to Reserves 31175 to Reserves 31575 to Reserves	25146 22760 22761 22764 22743	12 13 13 13 13	99,174 111,329 102,999 111,850 109,954
Ferrara 107' Rear Mounted Quint Aerial Ladder Truck/10018121	1	L-96	7409 Willow Chase Blvd.	A	26664 to Reserves	14520 *Odometer	21 on unit	N/A* inoperable
Ferrara 107'Rear Mounted Aerial Ladder Truck/10018121	1	L-16	1700 Richmond	D	26705 to Reserves	16863	21	70,646

		REQUEST FOR COUN	CIL ACTION			
ŧ	TO: Mayor via City Secretary				RCA	# 7363
	of NetIQ Software through t	tenance Agreement and Licens the City's Master Agreement wit g Purchases Under Chapter 215 ct No. C56844)	h the DIR for	Category # 4 & 5	Page 1 of 1	Agenda Item
Jy y	FROM (Department or other posterior D. Wells) City Purchasing Agent Finance and Administration	3 3 1		Pate 1, 2007	Agenda Date	4 2007
-	DIRECTOR'S SIGNATURE	рерантели	Council Distr	ict(s) affected		
	For additional information cont	tact:	Date and Ider	tification of p	orior authorizi	ng
-	Janis Jefferson	Phone: (832) 393-0004	Council Actio	n:		
	Ray DuRousseau	Phone: (713) 247-1735	Ord.	2005-0322,	passed 3/30	/2005
		nary) maintenance agreement and lice City's Master Agreement with th				

(DIR) for Texas CISV Master Catalog Purchases.

F & A Budget Awarded Amount: \$112,019.50

\$112,019.50 - Central Service Revolving Fund (1002)

SPECIFIC EXPLANATION:

The City Purchasing Agent recommends that City Council approve the purchase of a twelve-month maintenance agreement, as well as a license renewal, for NetlQ software in the total amount of \$112,019.50 through the City's Master Agreement with the DIR for Texas CISV Master Catalog Purchases for the Information Technology (IT) Department and that authorization be given to issue a purchase order to DIR's Go Direct Vendor, SHI Government Solutions, Inc., a certified State of Texas Historically Underutilized Business. This is a reduction in cost from last year.

This renewal will allow the City's IT personnel to continue to receive support, updates and upgrades for the NetIQ software. The NetIQ software is utilized by IT personnel to monitor and manage servers, as well as report their availability, existing trends, and statistics.

Under the terms of this agreement, the vendor will be required to provide:

- Access to the latest version of software, as well as, all service packs and patches
- Telephone, e-mail, and extended website support
- Quarterly visits from a NetIQ System's Engineer

Buyer: Murdock Smith III



REQUIRED AUTHORIZATION				
F&A Director:	Other Authorization:	Other Authorization:		

-	UEST FOR COUNCIL ACT	ION		RCA#	
TO: Mayor via City Secretary Subject: Approval of Interim Purchase Order to C for Automated Bill Collection and Payment Proces Department of Public Works & Engineering.	heckFreePay Corporation ssing Services for the	Category #	Page 1 of 1	Agenda Item	8
FROM (Department or other point of origin): Michael S. Marcotte, P.E., DEE Department of Public Works & Éngineering	Origination	n Date	Agenda Date	R 0 4 2007	
DIRECTOR'S SIGNATURE	Council Di All	strict(s) affecte	d		
For additional information contact: Karen Leback AW Phone: (713) 371-1136 Gary Norman Phone: (713) 837-7425	Date and ic Council Ac	lentification of tion:	prior authoriz	ing	
RECOMMENDATION: (Summary) Approve a motion authorizing a purchase order purchase of automated bill collection and paymer	to CheckFreePay Corpora t processing services for the	ation and the le e Department o	related allocat of Public Work	ion of funds fo s & Engineerin	or the g.
Estimated Spending Authority: \$162,000.00	PLR	3/29/07	F&A Budget		
Water and Sewer System Operating Fund No. 83	300				
to City Council. The computerized bill processing service is used wastewater bills at the customer service counte HEB, Kroger, Rice Epicurean and Randall's k revenues are processed by CheckFreePay Cor Reliant Energy, Center Point Energy and TXL arrangement between these utilities and Check processed by CheckFreePay Corporation. Che processing at area grocery stores.	rs of over 300 Houston are ocations. Approximately 80 poration through local groo I are processed through t FreePay Corporation. The	ea grocery sto 0,000 payment ery stores pe he same area City pays a f	res, including ts representin r month. Oth a grocery stol ee of \$0.31 f	Fiesta, Fooda g \$5,000,000. er utility billing res in an exc or each transa	rama, .00 in gs for lusive action
CheckFreePay Corporation purchased Automated these services since 1997 in 2004. The current cextended via purchase order until April 30, 2007. to indemnification issues and compliance issues This spending authority is expected to cover the and a new contract is in place.	ontract with CheckFreePay Contract negotiations are r with the U.S. Patriot Act, I	Corporation ex equiring longe Bank Secrecy	opired on Marc r than anticipa Act and other	th 11, 2007 and ted to complete federal regula	d was e due itions.
This recommendation is made pursuant to Chap exempted procurement.	ter 252, Section 252.022 (a	a) (2) of the T	exas Local Go	overnment Cod	de for
M/WDBE PARTICIPATION: Due to the unique r Action Division, there will be no MWBE goal for th	nature of the services provid is contract.	ed, and with th	e concurrence	of the Affirma	tive
REQUIRED AUTHORIZ			C 20SB13		
F&A Director: Other A	uthorization://////	Other A	Authorization:		

Susan Bandy, Deputy Director PWE/Resource Management Division

,	a .				
	REQUEST FOR COUN	CIL ACTION			
	TO: Mayor via City Secretary	0.0005			4 7291
	Subject: Amend Council Motion 2005-1066, Passed Novemb		Category #	Page 1 of 1	Agenda Item
	for John Deere Tractor Replacement Parts and Service for Departments	various	4		a
	SC-R-2400-032-20606-A1				9
		O-!-!	<u> </u>	A 3 - 15 4-	
	ROM (Department or other point of origin): All Origination Date Agenda Date				
	City Purchasing Agent	February	28. 2007	APR 0	4 2007
	Finance_and Administration Department			MIN W	
1	DIRECTOR'S SIGNATURE	Council Distr	ict(s) affected		
(U	William Driver	All			
	For additional information contact:			rior authorizi	ng
	Cheryl Johnson Phone: (713) 845-8034 Council Action:				
	Desiree Heath Phone: (713) 247-1722	СМ	2005-1066,	Passed 11/9	/2005
	RECOMMENDATION: (Summary)	OF to incres		:	of the labor
	Amend Council Motion 2005-1066, passed November 9, 2005, to increase the spending authority of the John				
	Deere tractor replacement parts and service contract for various departments from \$136,184.00 to \$170,230.00.				,
	Ψ170,230.00.				
	T (F & A Budge	t
	Estimated Spending Authority: \$34,046.00				
	\$34,046.00 - General Fund (1000)				
	SPECIFIC EXPLANATION:			***************************************	
	The City Purchasing Agent recommends that City Cour	ncil amend (Council Mot	tion 2005-10)66 passed
	November 9, 2005, to increase the spending authority of				
	service contract awarded to Brookside Equipment Sales				
	additional spending is needed to meet the Parks and Re	creation Dep	artment's o	perational ne	eeds for the
	remainder of the contract term.				
	This contract boson November 0, 2005 for a 26 month tors	n with one o	na voor ont	ion to outon	d for a total
	This contract began November 9, 2005 for a 36-month term 48-month term in an amount not to exceed \$136,184.00.				
-	\$135,698.18. All other terms and conditions shall remain				
	Purchasing Agent may terminate this contract at any time up	~ .	, ,	•	•
		-			
	This award consisted of replacement parts, which include				
	assemblies and bearings used by the Solid Waste Manag				lic Works &
	Engineering Departments to repair mowers and tractors utilize	zed for groun	d maintenan	ce citywide.	
	This contract was awarded with a 3% goal for M/WBE pa	articipation	Brookeide 5	Equipment C	aloc Inc ic
	currently exceeding the goal.	articipation.	DIOOKSIGE E	-quipment 3	ales, IIIC. IS
	can charge one country and goal.				
١	Buyer: Angela Dunn				

REQUIRED AUTHORIZATION

F&A Director:

Other Authorization:

Other Authorization:

REQUEST FOR COU	NCIL ACTION			
TO: Mayor via City Secretary			RCA	# 6979
Subject: Formal Bids Received for Paints, Solvents and Sulvarious Departments SC-R-8010-098-20853	oplies for	Category #	Page 1 of 2	Agenda Item
FROM (Department or other point of origin): Calvin D. Wells	Origination	Date	Agenda Date	10
City Purchasing Agent Finance and Administration Department	March 09, 2007		APR 0 4 2007	
DIRECTOR'S SIGNATURE	Council Dist All	rict(s) affected	L.	
For additional information contact:	Date and Ide	entification of p	rior authorizir	ıg
Jacquelyn L. Nisby Phone: (713) 247-1814 Desiree Heath Phone: (713) 247-1722	Council Acti	on:		
RECOMMENDATION: (Summary) Approve various awards, as shown below, in an amount no supplies for various departments.	t to exceed \$	1,135,300.00	for paints, so	olvents and

Estimated Spending Authority: \$1,135,300.00

\$ 644,903.00 General Funding (1000)
\$ 273,500.00 HAS Revenue Fund (8001)
\$ 154,897.00 PW&E Water & Sewer System Operating Fund (8300)
\$ 62,000.00 C&E Civic Center Facility Revenue Fund (8601)

SPECIFIC EXPLANATION:

The City Purchasing Agent recommends that City Council approve various awards, as shown below, in an amount not to exceed \$1,135,300.00 for paints, solvents and supplies for various departments. It is further requested that authorization be given to issue purchase orders, as needed, for a 60-month period. The City Purchasing Agent may terminate these awards at any time upon 30-days written notice to the contractors. These awards, consisting of architectural, industrial, professional and aerosol paint, lacquers and painting tools, will be used by the Building Services, Convention & Entertainment Facilities, Fire, Parks & Recreation, Public Works & Engineering and Solid Waste Management Departments and the Houston Airport System to maintain facilities throughout the City.

These are line item and price list contracts. Relative to a price list contract, the best discount which determines the low bid for a price list contract is the best bid received for quantities of high-use items selected as sample pricing items based on previous purchase history. The bid total for sample pricing items does not represent the total amount estimated to be purchased; rather, the award recommendations are for the total estimated expenditures projected over the life of the contracts based on the low bid submitted for the representative samples.

This project was advertised in accordance with the requirements of the State of Texas bid laws. Twenty-eight prospective bidders viewed the solicitation document on SPD's e-bidding website, and four bids were received as outlined below:

<u>Pittsburgh Paint Company (Bid No. 2)</u>: Award low bid for Price Lists V, VIII, X and XI (Pittsburgh Paint Price List 2007 – 2008; which includes, but is not limited to general paint, painting tools and sundry items) and low bid for Line Item Nos. 3, 9, 12, 15, 16, 18 – 21, and 25 - 29 (55-gallon drums of toluene, mineral spirits, lacquer thinner, acetone, butycellosolve, 1 and 5-gallon pails of butycellosolve, 1-gallon pail of acetone, and fees for the retrieval and disposal of discarded 55-gallon drums) in an amount not to exceed \$240,100.00.

	REQUIRED AUTHORIZATION		NDT
F&A Director:	Other Authorization:	Other Authorization:	

Date:	Subject: Formal Bids Received for Paints, Solvents and Supplies for	Originator's	Page 2 of 2
3/9/2007	Various Departments	Initials	
	SC-R-8010-098-20853	MC	

Company

1. Southwestern Paint & Wallpaper Company

2. Pittsburgh Paint Company (Bid No. 2)

Sample Pricing & Line Item Total

\$ 3,279.40 (Partial/Higher Unit Price)

\$42.128.61

Southwestern Paint & Wallpaper Company: Award low bid meeting specifications for Price Lists I, II, III, IV, VI, VII and IX (Benjamin Moore Price Catalog 2007 – 2008; which includes, but is not limited to architectural. professional, industrial, specialty, Superior Coatings, Sherwin-Williams traffic paint, Reaves Paint Sundry Products), low bid for Line Item Nos. 1, 2, 4, 5, 7, 8, 10, 11, 13, 14, 17 and 22 (1 and 5-gallon pails of toluene, xylene/xylol, mineral spirits, lacquer thinner, acetone and liquid sander/deglosser), and low bid meeting specifications for Line Item Nos. 23 and 24 (ICI Convention blue and red paint) in an amount not to exceed \$895,200.00.

Company

1. Pittsburgh Paint Company (Bid No. 1)

2. Stellar Kwal Paint

3. Pittsburgh Paint Company (Bid No. 2)

4. Southwestern Paint & Wallpaper Company

Sample Pricing & Line Item Total

2.26 (Incomplete Bid)

240.00 (Did Not Meet Specifications)

\$26,030.80 (Did Not Meet Specifications)

\$49,289.90

Line Item No. 6 is not being awarded.

M/WBE Subcontracting: This bid was issued with an 11% goal for M/WBE participation.

Pittsburgh Paint Company has designated the below-named company as its certified M/WBE subcontractor.

Company

Type of Work

Dollar Amount

Dixie Hardware Plumbing & Electrical, Inc. Provide paint & sundry items

\$26,411.00

Southwestern Paint & Wallpaper Company has designated the below-named companies as its certified M/WBE subcontractors.

Company Advantage Wiping Materials

Type of Work Provide industrial rags **Dollar Amount** \$71,616.00

Percentage 8%

Gotcha Kovered

Provide company apparel

\$26,856.00

3%

The Affirmative Action Division will monitor this award.

Buver: M.A. Cruz Goldman

Estimated Spending Authority:

Department	FY 2007	Out Years	Sub-Total
Building Services	\$60,400.00	\$241,900.00	\$302,300.00
Convention & Entertainment Facilities	\$12,400.00	\$49,600.00	\$62,000.00
Fire	\$5,000.00	\$20,000.00	\$25,000.00
Houston Airport System	\$54,700.00	\$218,800.00	\$273,500.00
Parks & Recreation	\$38,000.00	\$152,000.00	\$190,000.00
Police	\$12,200.00	\$48,800.00	\$61,000.00
Public Works & Engineering	\$43,300.00	\$173,200.00	\$216,500.00
Solid Waste Management	\$1,000.00	\$4,000.00	\$5,000.00
Grand Total	\$227,000.00	\$908,300.00	\$1,135,300.00

	REQUEST FOR COUN	CIL ACTION				
TO: Mayor via City Secretary				RCA# 7289		
			Category #	Page 1 of 1	Agenda Item	
Galveston Area Council for Various Departments 4		4				
S27-N22320-H				Letter and the second s	11	
FROM (Department or other point of or Calvin D. Wells City Purchasing Agent (LU) Finance and Administration Department	rigin):	Origination I	ate	Agenda Date		
Calvin D. Wells	M. Coloncer	Manah 1	E 2007	APR 0 4	2007	
City Purchasing Agent		March 1	5, 2007	min U s	E 20 0 7	
Finance and Administration Departr DIRECTOR'S SIGNATURE	ment	Council Distr	iat(s) affaatad			
DIRECTOR'S SIGNATURE		All	ici(s) affecteu			
For additional information contact:			ntification of p	orior authorizi	ng	
Gary Norman P	Phone: (713) 837-7425	Council Actio	_			
	Phone: (713) 247-1735					
RECOMMENDATION: (Summary)				0 "		
Approve the purchase of vans and		Houston-Ga	Iveston Area	a Council (H-	GAC) in the	
amount of \$223,159.35 for various	departments.					
				F & A Budge	t	
Award Amount - \$223,159.35				luc		
\$ 76,052.00 - Mobility Response Te	eam Fund (2304)					
\$ 20,602.00 - Major Accessory Sho						
\$ 19,493.00 - Health/Whole Air Mo						
\$ 13,091.45 - HAS-AIF Capital Out						
\$ 93,920.90 - PWE - Combined Utility System General Purchase Fund (8305)						
\$223,159.35 - Total						
SPECIFIC EXPLANATION:	i				_	
The City Purchasing Agent recomm						
cargo vans, and three pickup trucks in the amount of \$223,159.35 for the						
				•	•	
Human Services and Police Departments, and that authorization be given to issue purchase orders to the H-GAC contractors as shown below. These vehicles will be used by City personnel to conduct City business						
and to provide services to the citize			po. 00,		, 240,,,000	
'					*	
	Approve the purchase		•		•	
passenger vans, and two gasoline-p	powered, 5500-lb. Gross	Vehicle Wei	ght Rating, c	argo vans in	the amount	
of \$184,055.00.						
Dhilpott Motoro td : Approve t	the nurchase of three -	acolina nove	arad aams	not piakus t	unden in the	
Philpott Motors, Ltd.: Approve to amount of \$39,104.35.	the purchase of three g	asome-powe	reu, compa	ici, pickup tr	ucks in the	
amount of \$55, 104.55.						
The vehicles will come with a full th	nree-vear/36.000-mile bu	mper-to-hum	per warranty	v. have a life	expectancy	
of seven years or 100,000 miles, a		•	•			
For vehicle usage and replacement						
will be replaced have reached their						
Buyer: Louis Reznicek						
Attachment: Equipment Justification Summary						
	-					
	REQUIRED AUTHOR	IZATION			NOT	
F&A Director:	Other Authorization:		Other Author	rization:		

3.1.07

EQUIPMENT USAGE SUMMARY VANS AND PICKUP TRUCKS FOR VARIOUS DEPARTMENTS S27-N22320-H RCA NO. 7289

Requisition No.	Qty	Description	Department Usage	Equipment Replacement Age(Yrs.)/Mileage
10010532	4	Series 741B, Small, Extended, Gasoline- Powered, 7- Passenger	Police Department These new vans will be used citywide by the Department's Mobility Response Team to respond to malfunctioning traffic signals, minor traffic accidents, and other acute mobility issues to reduce traffic congestion.	Additions to the Fleet These additional vans are required for the transportation of newly hired civilian Mobility Service Officers assigned to the Mobility Response Team.
10019194	1	Series 741B, Small, Extended, Gasoline- Powered, 7- Passenger	Police Department This new van will be used citywide by the Department's undercover auto theft officers during covert and surveillance operations.	Addition to the Fleet This additional van is required to support surveillance operations to help reduce the overall auto theft rate in the City of Houston and will be purchased through a State grant fund.
10004032	2	Series 741B, Small, Extended, Gasoline- Powered, 7- Passenger	Public Works & Engineering These new vans will be used citywide by the Department's Utility Customer Service for transportation of personnel for job training activities, meter readings, and investigations.	Shop No. Age(Yrs.) Mileage 32840 5 28,012* 32902 5 22,270* *The Department's existing 15- passenger vans have been declared as unsafe due to rollover risk per the National Transportation & Safety Board.
10004081	1	Series 741B, Small, Extended, Gasoline- Powered, 7- Passenger	Health & Human Services This new van will be used citywide for the transportation of employee assigned to air quality monitoring.	Addition to the Fleet This additional van is required for the transportation of a newly hired employee assigned to the TCEQ 105 Air Monitoring Program for the completion of inspection activities mandated by the program.
10004223	2	Series 668B, Small, 5500-lb. GVWR, Gasoline- Powered, Cargo Van	Public Works & Engineering These new vans will be used citywide by the Department's Public Utilities Division for transportation of crews, equipment, tools, and testing instruments for the maintenance of wastewater treatment plants and lift stations.	Shop No. Age(Yrs.) Mileage 19771 17 208,782 27362 12 166,473

EQUIPMENT USAGE SUMMARY VANS AND PICKUP TRUCKS FOR VARIOUS DEPARTMENTS S27-N22320-H RCA NO. 7289

Requisition No.	Qty	Description	Department Usage		oment Repla ge(Yrs.)/Mile	
10003884	1	Series 843B, Gasoline- Powered, Compact, Pickup Truck	Houston Airport System This new pickup truck will be used at the William P. Hobby Airport to transport Electrical Section personnel and equipment for the maintenance of airside runway and taxiway lighting, landside lighting, and other electrical equipment.	Shop No. 19771	Age(Yrs.) 17	<u>Mileage</u> 80,985
10004261	2	Series 843B, Gasoline- Powered, Compact, Pickup Truck	Public Works & Engineering These new pickup trucks will be used citywide by the Department's Public Utilities Division for transportation of crews, equipment, tools, and testing instruments for the maintenance of the City's groundwater plants.	Shop No. 22945 22973	Age(Yrs.) 13 13	<u>Mileage</u> 170,950 171,852

TO: Mayor via City Secretary RE					
SUBJECT: Approval of a resolution designating the Davies-Falk House at Category				Page 1 of 1	Agenda Item
2003 Decatur Street as a Landmark	003 Decatur Street as a Landmark and Protected Landmark #				# 11)
					/ / / / / / / / / / / / / / / / / / /
FROM (Department or other po	int of origin):		ation Date	Ageno	da Date
Planning and Development		2/15/20	007	n Di	R 0 4 20 07
				Bung &	10 2
DIRECTOR'S SIGNATURE:		Counci	l District aff	ected:	
is man & a	Le bridge	м			
Madene R. D	ague	V			
For additional information conta			nd identificat		
Pno	ne:713-837-7963		ll action: Aug 005-0969	gust 16, 2005	i
		Ora. 20	JUS-U909		
RECOMMENDATION: (Summ	arv)				
	,				
Approval of a resolution designa	ting the Davies-Falk House	e at 2003 Decar	tur Street as	a Landmark	k and
Protected Landmark					
Amount and				F & A Bud	lget:
Source of Funding:					
		·			
SPECIFIC EXPLANATION:					
In accordance with Chapter 33 of t	he Code of Ordinances relati	ing to historic r	racaruntion o	nroportu ou	mor may
initiate the application for the design					
may not be issued by the planning			ark for willen	a 20 day wa	iver certificate
Public Hearings were held by the F					
Commission on January 24, 2007 and February 1, 2007 respectively. Both commissions determined that the application satisfied applicable criteria of the ordinance and unanimously recommended approval of a Landmark and					
Protected Landmark designation.	eria of the ordinance and uni	animousiy reco	mmended app	proval of a La	indmark and
Trocord Landinark designation.					
There were no objections to the application.					
MLG: rp tm					
Attachments: Application and Staff Report					
Actaemicins. Application and Star	ι πορυιι				
xc Marty Stein, Agenda Directo	r				
Jill Jewett, Mayor's Liaison for					
Anna Russell, City Secretary					
Arturo G. Michel, City Attorn					
Deborah McAbee, Land Use					
Harold L. Hurtt, Chief, Police Phil Boriskie, Chief, Fire Dep					
I III DOLISKIC, CHIEI, I'lle Del	ai aireit				
	DEVILIBED STATE	ODIZ ATTON			
F & A Director:	REQUIRED AUTH Other Authorization:	URIZATION	Other Autho	orization:	
i wa Dittui.	Omei Aumonizanoni		Outer Aum	vi izauon:	*

F&A 011.A REV. 3/94

Archaeological & Historical Commission

CITY OF HOUSTON

Planning and Development Department

PROTECTED LANDMARK DESIGNATION REPORT

LANDMARK NAME: Davies-Falk House

OWNER: Jerry L. Harper APPLICANT: Same as owner

LOCATION: 2003 Decatur Street - Old Sixth Ward Historic District

30-DAY HEARING NOTICE: N/A

AGENDA ITEM: II

HPO FILE No.: 07PL37

DATE ACCEPTED: Sept-19-06

HAHC HEARING DATE: Jan-24-07

P.C. MEETING DATE: Feb-01-07

SITE INFORMATION:

Lot 7, Block 417, W. R. Baker Addition, NSBB, City of Houston, Harris County, Texas. The site includes a historic one-story, wood-frame residence.

TYPE OF APPROVAL REQUESTED: Landmark and Protected Landmark Designation

HISTORY AND SIGNIFICANCE SUMMARY:

The Davies-Falk House is a late Victorian "L" shaped cottage constructed in 1897. The home was built for Annie E. Davies by August Lebrun Metcalf, a notable Houston builder, who later constructed many houses in the fashionable Westmoreland neighborhood. The home represents one of Metcalf's earliest works in Houston. The property was sold in 1909 after the death of Mrs. Davies. The Davies heirs sold it to Benjamin Riesner, notable Houston businessman, who purchased the property as an investment and consequently sold it to Emil and Rosa Falk in 1910. Emil Falk and his wife Rosa resided in the home until their deaths in the 1950s, but their daughter Adela, lived there until her death in 1987. The home was purchased by the present owner in 1988 and subsequently restored. The house was designated as "contributing" structure in both the National Register and City of Houston Historic Districts. The property qualifies for Landmark and Protected Landmark designation under criteria 1, 4, and 6, and the house was constructed before 1905.

HISTORY AND SIGNIFICANCE:

The Davies-Falk House at 2003 Decatur Street is located within the boundaries of the Old Sixth Ward Historic District, which was listed in the National Register of Historic Places on January 23, 1978 and was designated as a city historic district by City Council on June 25, 1998. The home is a one-story, wood frame cottage constructed in 1897 for Annie E. Davies. The house was constructed next door to her homestead at 2007 Decatur as an income producing property. Both the house at 2003 Decatur and the Davies homestead, located next door at 2007 Decatur, were situated on land purchased by James and Annie Davies prior to 1890.

James B. Davies was a native of England born in 1841. His wife Annie, nee Annie Aurand, was a Pennsylvania native born in 1844. The couple was married in Pennsylvania and had a son, Harry B. Davies, born circa 1863. The Davies family moved to Harris County prior to 1880 as evidenced by their enumeration in the 1880 U.S. census of Harris County, Texas. At that time, Davies' occupation was given as "creosote works". James Davies was later listed in City directories as the superintendent of the Southern Pacific Railway Company's Creosote Works. Creosote is used as a wood preservative on railroad ties, telephone poles, and other utilitarian items made of wood that are subjected to extreme conditions. In his later years, Davies' occupation was given simply as "machinist." Their son Harry Davies' occupation was also listed as "machinist." Harry resided with them until the year of James Davies' death in 1896. There is no record of Harry Davies after 1896.

Archaeological & Historical Commission

Planning and Development Department

The property, which is located at the southwest corner of Decatur and White Streets, was originally a 95' wide by 100' double lot on which the Davies family lived prior to 1890. In 1890 the Davies' address was given simply as 99 Decatur between Henderson and White. The Davies' home was renumbered 2007 Decatur in 1894. The Davies house at 2007 Decatur was situated to the far western edge of the property, which left ample room for another house on the same lot. An 1896 Sanborn fire Insurance Company map depicts a one-story wood frame house with a full-width front porch constructed to the far western edge of the Davies' property. This is the same house used as their residence

In 1897, the year after her husband's death, Annie had a new house constructed next to hers at 2003 Decatur. By this time the double lot had been divided into two 50' x 100' lots fronting on Decatur, which became known as 2003 and 2007 Decatur. A 1920s bungalow style home now occupies the site of the earlier Davies house at 2007 Decatur.

According to a building contract between Annie Davies and August Lebrun Metcalf, dated August 23, 1897, Metcalf was to furnish the materials and labor to construct a one-story wood frame house on Lot 7 Block 417 in the W.R. Baker Addition, more commonly known as 2003 Decatur. The contract stipulated that the house was to have a shingled roof and a perimeter fence with two gates, presumably to access the property from both the Decatur and White Street sides. Metcalf was also contracted to construct a water closet on the property. A 1907 Sanborn Fire Insurance Company map of the property depicts a very small room, with windows, appended to the rear of the home. This room likely represents the bathroom, which is currently located in this approximate area of the house, and is probably a replacement of the freestanding water closet constructed by A. L. Metcalf.

The house at 2003 Decatur represents one of August Lebrun Metcalf's earliest works in Houston as he did not arrive in the city until 1896. Metcalf later constructed many other houses in Houston, especially in Westmoreland and Houston Heights, using plans from George Franklin Barber, a Knoxville, Tennessee, architect, who published several catalogues of house plans, including "Cottage Souvenir No. 2", "Modern Homes", and "New Modern Homes." Metcalf also used plans from Barber and Kluttz, catalogue, "Art and Architecture" in 1902-03. Numerous examples of houses constructed in Westmoreland were taken directly or were adapted from the plans of Barber, whose company revolutionized the sale of plans from catalogues, which were adapted by his firm if requested by the buyer, and then all materials necessary for its construction could be shipped to any city from their factory by railroad. Once the materials arrived, local contractors constructed the houses. Metcalf built a home at 228 Emerson in Westmoreland Addition on speculation in 1906 from a Barber catalogue. Metcalf then sold the house to Dr. Paul Whitfield Horn, who had just come to Houston to head up the Houston School System as its Superintendent. Metcalf also built 428 Westmoreland, as his own home in the Westmoreland Addition. He also built there the houses at 415 Emerson Street, 304 Hawthorne Street, 3604 Garrott Street, 210 Marshall Street, and 217 Marshal Street. Metcalf also constructed the Staiti House at 425 Westmoreland, which was relocated to Sam Houston Park in 1986. Metcalf also constructed the house at 443 Heights Boulevard, which originally was a twin of 304 Hawthorne, but the house on Heights was drastically altered in 1994.

The house at 2003 Decatur was presumably used as a rental property after its construction. However, the house's first tenants are unknown at this time. The first known tenant to inhabit the house was Thomas P. Cronan, who is known to have resided at that address in 1908. Cronan was a clerk for the Magnolia Brewery Company. The Houston Ice and Brewing Company, whose owners dubbed it the Magnolia Brewery, was founded in 1893 and had its factory and ice-making plant at Fourth and Washington streets on the north side of Buffalo Bayou. The company manufactured ice but was largely recognized for its lager beer that sold under the names "Standard," "Richelieu," "Magnolia Pale," and "Southern Select." Prior to renting the house at 203 Decatur, Thomas Cronan had lived in a house at 807 Trinity with other family members. In 1910 and 1911,

Archaeological & Historical Commission

Planning and Development Department

Cronan served as Secretary to the City of Houston Fire Commissioner, W.J. Kohlhauff. Cronan moved out of the Decatur house the following year.

Annie Davies died in 1909. After her death, her surviving heirs, consisting of brothers and sisters living in Colorado and Florida, sold the two lots and houses to Benjamin Riesner for \$2500 in September 1909. Riesner had been involved in the wagon making business in Houston since 1877, first in partnership with John Hoop in the firm of Hoop and Riesner. Riesner left that firm and started his own firm at 13-15 Commerce (now north side of 800 block of Commerce) in 1882 which was called the Benjamin A. Riesner Carriage and Wagon Manufacturing Company. Riesner also was involved in blacksmithing, general bridge and building work, and was agent for the Milburn Wagons of Toledo, Ohio. He built a new building in 1906 at 800 Commerce Street which today is "contributing" to both the National Register and City Main Street/Market Square Historic Districts. Riesner had also been a member of the Houston city council from 1887 to 1893, as well as a director of the Houston Lighting and Power Company. He also had large real estate holdings, including lots in the Sixth Ward, where he also resided. On July 30, 1910, Riesner sold the home at 2003 Decatur to Rosa Falk, wife of Emil G. Falk, for \$1500 payable in six installments. The house would serve as the Falk family residence for the next 75 years. Riesner sold the former Davies homestead, located next door at 2007 Decatur, in November 1910 for \$1225.

Emil Falk, a carpenter by trade, was a German immigrant who was born in Berlin. He moved to Houston in 1905. Rosa Falk was born Rosa Seeburger in Swiss Alp, Texas, a small Fayette County community located midway between Schulenburg and La Grange. The Seeburger family is credited as one of the founding families of the Swiss Alp community.

The Davies-Falk House has received notoriety in recent years. The house was featured in a 2004 episode on the Home and Gardens Television program "If Walls Could Talk", episode number WCT 708. The home was also the subject of an article in the July 2002 "Houston House and Home" magazine, Volume 9 Number 7.

Part of the Fourth Ward until 1876, the Old Sixth Ward Historic District has the largest concentration of Victorian-era buildings in Houston. The majority of the houses standing today were built in the 1870s, 80s, and 90s as modest, one-story frame cottages occupied by a single family. The distinctive Victorian character of these dwellings was enhanced by decorative millwork usually applied to the front porches. As the 20th Century progressed, new housing reflected changes in architectural style. Bungalows were built among the Victorian cottages, but the essential character of the neighborhood did not change. During World War II, many of the houses were converted from single to multi-family dwellings, often owned by absentee landlords. Since achieving recognition as both a nationally and locally designated historic district, the Old Sixth Ward has witnessed the restoration of many homes to single-family occupancy.

ARCHITECTURAL DESCRIPTION AND RESTORATION HISTORY:

The Davies-Falk house is a late Victorian "L" shaped wood frame cottage. The home is five bays in width with a prominent projecting, gable ended, square shaped bay to the western side of the front facade. The house is clad in wood clapboard and features two-over-two pane wood sash windows. An applied porch, supported by square wooden columns, is located along the front façade to the east of the projecting bay, which shelters the central entry. The main body of the house is a gable-ended structure oriented east to west on the lot facing Decatur Street. A double hung two-over-two sash, wood frame window is located in the east facing gable end and a smaller fixed rectangular wood sash window is located in the front facing pedimented gable. Roof eaves are enclosed and an unadorned wide, wooden band is located below, which follows the perimeter of the house.

Archaeological & Historical Commission

Planning and Development Department

During the brief time that the house was not owner occupied, after Adela Falk's death, it was used as a boarding house with multiple tenants. During this time the house was inhabited by eight tenants, which caused a rapid decline in the home's overall condition. The current owner purchased the home in 1988. After the purchase, the home underwent a full restoration. The restoration sought to remove inappropriate alterations, while simultaneously conserving historic materials and increasing the useable floor space.

An inappropriate shed roof addition, constructed to the eastern facade of the home facing White Street, was removed at this time. The pre-1907 water closet addition to the rear of the house originally appeared as a small "ell" to the rear of the house. While the water closet was attached, it was only accessible by exiting the rear of the home. The footprint of the home was slightly increased during the post-1988 renovation. Additional square footage was gained with the construction of a small one-story addition to the rear of the home, which brought the rear of the house southward in line with the southernmost wall of the water closet.

The information and sources provided by the applicant for this application have been reviewed, verified, edited and supplemented with additional research and sources by Thomas McWhorter, Planning and Development Department, City of Houston.

BIBLIOGRAPHY:

City of Houston Directories 1866-1926, Morrison-Fourmy Publishers.

Harris County Contract Records 1890-1910.

Harris County Deed Records 1880-1920.

Harris County, Texas, U. S. Census records 1880.

Johnston, Marguerite, Houston, The Unknown city 1836-1946, Texas A&M Press 1991.

Houghton, Dorothy Knox Howe, Houston's Forgotten Heritage, Landscape, Houses, Interiors, 1824-1914, The Junior League Houston 1991.

Sanborn Fire Insurance Map Company maps 1896-1925.

APPROVAL CRITERIA FOR PROTECTED LANDMARK DESIGNATION:

Sec. 33-224. Criteria for designation of a Protected Landmark.

(a) The HAHC and the commission, in making recommendations with respect to designation, and the city council, in making a designation, shall consider three or more of the following criteria, as appropriate for the Protected Landmark designation. If the HAHC reviews an application for designation of a Protected Landmark initiated after the designation of the Landmark, the HAHC shall review the basis for its initial recommendation for designation and may recommend designation of the landmark as a protected landmark unless the property owner elects to designate and if the landmark has met at least (3) three of the criteria of Section 33-224 of the Historic Preservation Ordinance (HPO) at the time of its designation or, based upon additional information considered by the HAHC, the landmark then meets at least (3) three of criteria of Section 33-224 of the HPO, as follows:

(1) Whether the building, structure, object, site or area possesses character, interest or value as a

S - satisfies

visible reminder of the development, heritage, and cultural and ethnic diversity of the city, state, or nation;

D - does not satisfy NA - not applicable

Archaeological & Historical Commission

Planning and Development Department

		(2)	Whether the building, structure, object, site or area is the location of a significant local, state or national event;
		(3)	Whether the building, structure, object, site or area is identified with a person who, or group or event that, contributed significantly to the cultural or historical development of the city, state, or nation;
Ø		(4)	Whether the building or structure or the buildings or structures within the area exemplify a particular architectural style or building type important to the city;
	Ø	(5)	Whether the building or structure or the buildings or structures within the area are the best remaining examples of an architectural style or building type in a neighborhood;
Ø		(6)	Whether the building, structure, object or site or the buildings, structures, objects or sites within the area are identified as the work of a person or group whose work has influenced the heritage of the city, state, or nation;
	\square	(7)	Whether specific evidence exists that unique archaeological resources are present;
□ OR	Ø	(8)	Whether the building, structure, object or site has value as a significant element of community sentiment or public pride.
☑			The property was constructed before 1905;
OR			
Ø			The property was listed individually in the National Register of Historic Places or designated as
OR			a "contributing structure" in an historic district listed in the National Register of Historic Places;
П	V		The property was designated as a State of Texas Recorded Texas Historical Landmark

STAFF RECOMMENDATION:

Staff recommends that the Houston Planning Commission accepts the recommendation of the Houston Archaeological and Historical Commission and recommends to Houston City Council the Landmark and Protected Landmark Designation of the Davies-Falk House at 2003 Decatur Street.

Public Comments: None

Planning and Development Department

SITE LOCATION MAP DAVIES-FALK HOUSE 2003 DECATUR STREET NOT TO SCALE



	arking related ordinances into a new		NCIL ACTIO	Page	AGENDA ITEM
for the Code of Ordinances.			#	1 of 2	# 13
FROM (DEPARTMENT OR OTHER PO Convention & Entertainment F		ORIGINATION	I DATE 19-07	AGENDA A	DATE PR 0 4 2007
DIRECTOR'S SIGNATURE:		COUNCIL DIS	TRICT AFFECTED		
Dawn Ullrich Dawn	Mulrich	All			
For additional information co Steve Lewis 713/853-8888	NTACT: Liliana Rambo 713/853-8276	DATE AND IDE	ENTIFICATION OF	PRIOR AUTH	HORIZING
	ments to the Code of Ordinances to ates obsolete items and incorporates				
AMOUNT: SOURCE OF FUNDING: N/A					
SPECIFIC EXPLANATIONS:				Personal Control Contr	
OVERVIEW OF PARKING ORDINAL	NCE				
Police Department, undertook a com include creating a more user-friendly known as the "Parking Ordinance," u	pineering Department, the Municipal Couprehensive reorganization of the City's p Code of Ordinances by consolidating or pdating numerous obsolete items, and in apter 26 was presented to and recomme	arking-related on- street and off- nplementing ch	ordinances. The street parking reaning anges recommen	goals of this r gulations into nded by the P	eorganization one chapter to be Public Parking
Generally, this reorganization:					
 Relocates provisions relating Department to Chapter 26, 		m Chapter 12, "	Convention and	Entertainmen	t Facilities
"Off-Street Parking") and re Parking Offenses (Parking Meters (Ci Commercial Vehice Booting and Towin					
 Valet Parking Zone 	es (Ch. 26, Art. VII) ng to the adjudication of parking citations	from Chapter	45, "Traffic" to Ch	apter 16, "Μι	unicipal Courts"
 Updates the Code of Ordina 	ances to reflect the previous transfer of dunicipal Courts Administration Departme				
	of various parts of Chapters 2, 12, 26, 4	5, and 46 of Co	de of Ordinances	, including up	odating obsolete
F&A DIRECTOR:	OTHER AUTHORIZATION:		OTHER AUTHO	RIZATION:	

TO: Mayor via City Secretary REQUEST FOR COUNCIL ACTION SUBJECT: Consolidation of parking related ordinances into a new Chapter 26 for the Code of Ordinances. REQUEST FOR COUNCIL ACTION Category # Page 2 of 2

SPECIFIC EXPLANATION (CONTINUED):

Substantive amendments to the parking regulations include:

- A requirement that delinquent parking citations be resolved before City permits will be issued for:
 - o bagging of parking meter (Sec. 26-183)
 - o commercial vehicle loading zone (Sec. 26-224)
 - o residential parking (Sec. 26-341)
- Authority for the parking official, with the approval of the traffic engineer, to install signage in commercial vehicle loading zones (Sec. 26-221), valet zones (Sec. 26-371), tow away zones (Sec. 45-136), and no parking zones (Secs. 45-117, 45-118, 45-119).
- Updated provisions relating to "commercial vehicle loading zones," previously referred to as "curb loading zones" and "truck loading zones" (Ch. 26, Art. IV).
- New definitions in Chapter 26 including "parking enforcement officer," "parking management division," and "parking meter collector" (Sec. 26-2). Definitions no longer used in Chapters 26 and 45 have been deleted.

• Public Parking Commission:

- o Adds an ex-officio member designated by the Houston Commission on Disabilities.
- o Amends the membership requirements to allow one of the regular members to be a non-resident of the City as long as he/she works full-time or owns a business within the City (Sec. 26-42(d)).

· Parking Meters:

o Authorizes the parking official, with the approval of the traffic engineer, to install on-street parking meters (Sec. 26-152).

• Commercial Vehicle Loading Zones:

- Transfers administration of commercial vehicle loading zone permits from the Public Works and Engineering Department to the parking official, effective May 1, 2007 (Sec. 26-224).
- Adds a provision that net fees and/or revenues generated from the use of commercial vehicle loading zones will first be
 expended to defray all signage and administration costs. The remainder will be divided evenly among the transportation
 special revenue fund and the police special services fund (Sec. 26-231).

. Booting and Towing:

o As recommended by the Parking Commission, amends the definition of "delinquent vehicle" to include a vehicle with a single unresolved parking citation for parking in a disabled parking space. This could result in a vehicle being booted and/or towed if the owner fails to make an appearance after receiving notice from Parking Management that the vehicle will be placed on the delinquent vehicle list (Sec. 26-261).

• Residential Parking Permits:

- o As recommended by the Parking Commission:
 - makes one-day visitor and service provider permits available to residents (Sec. 26-342)
 - allows residents to request residential parking permit areas with or without tow-away zones (Sec. 26-312).
- o Limits consideration of an area for residential parking permits to once every 12 months (Sec. 26-312).
- o Requires a \$50 non-refundable application fee with each request for a residential parking permit area (Sec. 26-312).

Valet Parking Zone:

 Authorizes parking enforcement officers to issue written citations to valet operators who park vehicles in on-street parking spaces in the central business district, a Class C misdemeanor (Sec. 26-371).

• Neighborhood traffic projects:

o Adds the parking official to the interdepartmental review committee (Sec. 45-361).

The Convention & Entertainment Fac Ordinances.	ilities Department recommends that	City Council approve the subject	ct amendments to the Code of
			,
			•

		EQUEST FOR COUNC	IL ACTION		-	· •		
	SUBJECT: Ordinance amending Article VI Houston, Texas, relating to his		e of Ordinar	ices,	Category #	Page 1 of		Agenda Item # 144
	FROM (Department or other por Planning and Development De				ntion Date 28, 2007			la Date / 0 4 2007
Ŋ	DIRECTOR'S SIGNATURE:	grick		Counci All	l District aff	ected:		
•	For additional information cont Pho RECOMMENDATION: (Sumn	one: 713-837-7796		Council Ord. 95	d identificat l action: i-228 3/5/19 i; Ord. 2006	95; O	- rd. 200	05-969,
	Adopt ordinance amending Art preservation.		of the Code	of Ord	inances rela	ting to	histor	ric
	Amount and Source of Funding: NA					F &	A Bud	get:
	SPECIFIC EXPLANATION: To expediting the designation and Development Department recording the section 33-222 (by distict by petition from 67% to 50 ordinances.	preservation of more mmends changes to (1) to reduce the pe	historic site the Historic ercentage re	es and a Preserv quired f	reas in Hou ation Ordina or owner su	ston, t ance a	the Pla as follo to crea	anning and ws: ate a historic
	Second, create Section 33-203 certificate of appropriateness, t years, and a lien on said prope used by other municipalities to	hen the owner may n rty would be filed in tl	ot obtain bu he Deed Re	ilding pe cords of	ermits for the Harris Cou	at site	for a r	period of 5
	Third, amend Section 33-223 a considered by the HAHC, and certificate will not be granted fo of designation, other alternative	if the HAHC determir r a period of 180 day	nes that the l s to protect t	building the site	is worthy of while the H	desig	nation	ı. said
	Fourth, amend Section 33-226 listed on the most recent city ta the HAHC public hearing for a cexpedite the designation process	x roll, which is consis lesignation the date (stent with oth of the public	ner city o hearing	ordinances, before the	and to	anno	unce durina
No.	Public Hearings were held by the Planning Commission on March recommended to City Council the Ordinances, Houston, Texas, research	n 14, 2007 and March ne adoption of Amend	n 15, 2007 re dments to Ai	espectiv	ely. Both co	ommis	sions	
K.	xc: Marty Stein, Agenda Directo Arturo Michel, City Attorney Deborah McAbee, Legal De		Jill Jewett, I Phil Boriskie Harold L. Hi	e, Fire C	Chief	Cultur	al Affa	iirs
		REQUIRED A	UTHORIZA	TION				
	F & A Director:	Other Authorization	1:		Other Autho	orizati	on:	,

APR 0 4 2007

PROPOSED AMENDMENTS TO HISTORIC PRESERVATION ORDINANCE COMPARISON OF AMENDMENTS TO CURRENT CHAPTER 33 SECTIONS AFFECTED

Sec. 33-203. Enforcement and penalties; remedies cumulative; other action not limited.

- (a) The procedures set forth in this article are cumulative of all other remedies available to the city relating to the subject matter hereof. Specifically, the city attorney may institute any legal action necessary to enforce this article or enjoin or otherwise cause the abatement of any violations hereof, including legal action necessary to recover damages or require restoration or reconstruction under section 315.006 of the Texas Local Government Code. The city council finds that alteration, rehabilitation, restoration, construction, relocation or demolition of any building, structure, object or site that is subject to the provisions of this article without a certificate of appropriateness as required under this article adversely affects the structural, physical or visual integrity of the building, structure, object or site.
- (b) The building official shall not issue a building permit for any activity that requires a certificate of appropriateness pursuant to this article unless the applicant for the building permit presents a certificate of appropriateness or a 90-day waiver certificate issued pursuant to section 33-250 of this Code.
- (c) Any person who violates any provision of this article shall be guilty of a misdemeanor, and, upon conviction, shall be punished by a fine of not less than \$50.00 nor more than \$500.00 for each violation. Each day during which any violation of this article continues shall constitute a separate offense.
- <(d) If a landmark or protected landmark or a contributing or potentially contributing structure located in an historic district is demolished without a certificate of appropriateness required by this article or a 90-day waiver certificate issued pursuant to section 33-250 of this Code, the building official shall not issue a building permit, and no other person shall issue any other city permit, for the site where the landmark, protected landmark or structure was formerly located for a period of 5 years after the date of the demolition. The director shall cause notice of suspension of permitting pursuant to this subsection to be recorded in the real property records of the county in which the property is located. The owner of the site may appeal the denial of a permit under this subsection to the HAHC, which shall consider the circumstances under which the demolition occurred and whether the applicant has demonstrated an unreasonable economic hardship or unusual or compelling circumstance. The decision of the HAHC on the appeal shall be final.>

Sec. 33-222. Application.

(a) Application for designation of a landmark or an archaeological site shall be initiated by either:

- (1) The owner of the property for which the application is made or the owner's authorized representative; or
- (2) The HAHC upon instructing the planning official to prepare an application for designation. Within ten working days following the action of the HAHC initiating an application, the planning official shall mail notice to the owner of the property or the owner's agent, as shown on the most recent city tax roll, that the HAHC has initiated an application.
- (b) Application for designation of an historic district shall be initiated by either:
- (1) The owners of at least \$\frac{67}{251}\$ percent of the tracts in the proposed district, which tracts shall constitute 51 percent of the land area within the proposed district exclusive of street, alley and fee simple pipeline or utility rights-of-way and publicly owned land, as determined by the planning official. In case of a dispute over whether the percentage requirements have been satisfied, it shall be the burden of the challenger to establish by a preponderance of the evidence through the real property records of the county or counties in which the proposed historic district is located or other public records that the applicants have not satisfied the percentage requirements; or
- (2) The HAHC upon instructing the planning official to prepare an application for designation.
- (c) Application for designation of a protected landmark shall be initiated by the owner of the property proposed for designation. Application may be made in conjunction with an application for designation of a landmark or at any time after the city council has designated the property as a landmark.
- (d) The application for designation of a landmark, protected landmark, historic district or archaeological site shall be filed with the department in the form prescribed by the planning official. The application shall include a description and photographs of the property or properties and shall address each of the applicable criteria for designation contained in section 33-224 of this Code. The application for designation of an historic district shall also identify with respect to each building, structure, object or site within the proposed historic district whether it is proposed for designation as a contributing structure, a potentially contributing structure or a noncontributing structure. The application for designation of a protected landmark shall include an instrument suitable for recording in the real property records, in a form approved by the city attorney, signed by the owner indicating that the 90-day waiver provision of section 33-250 of this Code shall not apply to the protected landmark and that the property is subject to the demolition by neglect provisions of section 33-254 of this Code.

Sec. 33-223. Property pending designation.

- (a) Upon initiation of an application for designation of a landmark, archaeological site or historic district that satisfies the minimum age criteria of section 33-224(b) <o fercion site or historic district that satisfies the minimum age criteria of section 33-224(b) <o fercion site of section 33-224(b) <o fercion site of section site of section as a landmark or archaeological site and any building, structure, object or site located in an area proposed for designation as an historic district shall be subject to the requirements of division 4 of this article as though the building, structure, object, site or area had been designated by the city council. The protected status provided by the foregoing shall not apply to any building, structure or object that is less than 50 years old or that is located in a proposed historic district in which the majority of buildings, structures and objects are less than 50 years old.
- (b) The protected status provided in subsection (a) above ends on the earliest of the following dates:
 - (1) The day after an action of the city council rejecting an application for designation;
 - (2) In the case of an application initiated by the HAHC, the day after an action of the HAHC recommending against the designation; { or
 - (3) In the case of an application for designation of a landmark or archaeological site initiated by the property owner, the day after the withdrawal of the application by the property owner<; or
 - (4) In the case of the denial of a certificate of non-designation by the HAHC, the 181st day after the decision of the HAHC.>{:}

For purposes of this article, an application for designation is initiated immediately upon the occurrence of either the filing of an application for designation by the requisite owners pursuant to section 33-222 of this Code or, in the case of an application initiated by the HAHC, the date a majority of the HAHC votes to authorize the preparation of an application.

Sec. 33-226. Notice requirements.

}

(a) The planning official shall give notice of a public hearing before the HAHC on the designation of a landmark or archaeological site initiated by the HAHC not less than 30 days before the date of the public hearing to the owner of the property at the name and address {shown on the last deed recorded in the real property records of the county in which the proposed landmark or archaeological site is located} sassayasta.

<u>approved ad valorem tax roll of the city></u>. If the notice address for the owner as shown on the {real property records} <u><most recently approved ad valorem tax roll of the city></u> does not coincide with the street address of the property {or if the last deed shows no address}, then the planning official shall also send a notice addressed {"occupant"} <u><"occupant"> <"occupant"> <"occupant"> <"occupant"> <"occupant"> <"occupant"> <"occupant" > < <"occupant" > <"occupant" > < <"occupant</u>

- (b) The planning director shall provide notice of a public hearing on the designation of a landmark or archaeological site by letter, first class mail, postage paid, by facsimile transmission or by electronic mail no later than the fifth day before the date of the public hearing to:
 - (1) Any civic association registered with the planning official within whose service area the potential landmark or archaeological site is located; and
 - (2) If the owner of the landmark or archaeological site initiated the application for designation, the owner.
- (c) The planning official shall give notice of a public hearing before the HAHC on the designation of an historic district not less than 30 days before the date of the public hearing on designation as follows:
 - (1) Notice shall be given by mail (i) if the owner joined in the application, to the owner or the owner's representative at the notice address shown on the application; (ii) if the owner did not join in the application, {then} to the name and address shown on the {last deed recorded in the real property records of the county in which the historic district is located} <most recently approved ad valorem tax roll of the city>, and, if the notice address for the owner as shown on the {real property records} <most recently approved ad valorem tax roll of the city> does not coincide with the street address of the property {or if the last deed shows no address}, then a notice shall also be sent addressed {"occupant"}
 'occupant'> to the street address for the property proposed to be included in the historic district; and (iii) to any civic associations registered with the planning official within whose service area all or part of the historic district is located;
 - (2) Notice shall be published in a newspaper of general circulation in the city; and
 - (3) Notice shall be posted by sign in at least four locations within the district selected by the planning official at locations reasonably calculated to be seen easily by residents of the district and where each sign will be visible from at least one public right-of-way. In addition, where, in the opinion of the planning official, because of the size, configuration, traffic patterns or other

characteristics of the proposed historic district, additional signs would be beneficial in providing notice, the planning official shall cause an appropriate number of additional signs to be posted. The signs shall conform to specifications prescribed by the planning official.

- (d) At each public hearing conducted under this division before the HAHC, the {planning official shall maintain a register upon which interested persons may place their names and mailing addresses. Notice of a public hearing before the commission under this division shall be given by mail to each person on the register not less than 30 days prior to the date of the hearing} <HAHC, upon making its recommendation to the commission regarding an application for landmark, protected landmark or historic district designation, shall also announce the date of the public hearing at which the commission will consider the application>.
- (e) Written notice that is given by mail shall be deemed given when it is deposited in the United States mail, properly addressed, postage paid. The affidavit of a person who has knowledge of the fact that notice was mailed constitutes prima facia evidence that notice has been given as required by this section.
- (f) Additional notice need not be given if the public hearing is adjourned or continued to another date, provided that the date, time and place to which the public hearing is adjourned or continued are specified in the public hearing.

Sec. 33-228. Certificate of non-designation.

- (a) The {planning official shall issue} <a href="www.eventure and polication for> a certificate of non-designation with respect to any building, structure, object, site, property or area or the owner's agent, if} <a href="www.eventure that has not been designated as a landmark, protected landmark, contributing or potentially contributing structure in an historic district or an archaeological site." Applications shall be filed with> the planning official {finds that }<a href="www.eventure and shall contain the following information:
 - (1) The name, address and daytime telephone number of the owner and the applicant, if different from the owner;
 - (2) The address and general description of the property that is> the subject of the application (:) <;>
- {(1) Has not been designated by the city council as a landmark or archaeological site; and}
 - <u>A current photograph of the property that is the subject of the application; and ></u>
 - {(2) Is not located within the boundaries of}≤
 - (4) Information demonstrating whether the property is eligible for designation as

- a landmark or protected landmark or as a contributing or potentially contributing structure in> an historic district {designated by the city council, or, if located within an historic district, has been withdrawn from the requirements of division 4 of this article pursuant to section 3 of Ord. No. 95-228; and} <or > or an archaeological site. >
- {(3) Is not the subject of an application for designation of a landmark or archaeological site filed with the department or requested by the HAHC to be prepared; and
- (4) Is not located in an area for which application for designation as an historic district has been filed with the department or has been requested by the HAHC to be prepared; and
- (5) Has not been issued or denied a certificate of non-designation within the 12 months preceding the application.
- (b)} The application for a certificate of non-designation shall be accompanied by a nonrefundable fee of \$25.00.
- <(b) The HAHC shall consider an application for certificate of non-designation at a regular meeting within 35 days of the date a complete application for the certificate is filed with the planning official or at a later time mutually agreed upon in writing by the planning official and the applicant. The HAHC may continue its consideration of an application for a certificate of designation to its next regular meeting upon finding that specific information is needed by the HAHC to enable it to reach its decision or upon agreement with the applicant for a continuance. If the HAHC does not act upon an application for a certificate of non-designation within the later of 70 days from the date the application is filed with the planning official or 35 days after the date mutually agreed on by the applicant and planning official for review of the application by the HAHC, the application shall be deemed approved, unless the applicant consents in writing to an extension to a specified date.</p>
- (c) The HAHC shall not grant the certificate of non-designation if it finds any of the following:
 - (1) The building, structure, object, site, property or area is the subject of an pending application for designation as a landmark, protected landmark or archaeological site;
 - (2) The building, structure, object, site, property or area is within an area that is the subject of a pending application for designation of an historic district;
 - (3) The building, structure, object, site, property or area is eligible for designation as a landmark, protected landmark or archaeological site;

- (4) The building, structure, object, site, property or area is located in an area that is eligible for designation as an historic district; or
- (5) The building, structure, object, site, property or area is located in an area that is eligible for designation as an historic district, and meets the criteria for contributing or potentially contributing structure if the area were to be designated as an historic district.

Otherwise, the HAHC shall grant the certificate of non-designation.>

- (c) The certificate of non-designation shall expire six months after the date of its issuance and shall be evidence that the subject of the certificate of non-designation will not be subject to the provisions of this article for a period of six months from the date of issuance of the certificate of non-designation. The certificate of non-designation shall run with the land and may not be transferred to any other building, structure, object, site, property or area.
- (d) If the {planning official} <HAHC> finds that the subject of an application does not qualify for a certificate of non-designation, the {planning official} <HAHC> shall deny the application and shall notify the applicant in writing of the denial. <If the HAHC denies the certificate of non-designation, the property shall be subject to the provisions of section 33-223 of this Code for the time specified therein.>
- (e) Following notice and an opportunity for hearing, the planning official <=HAHC> may revoke a certificate of non-designation that is found to have been issued in error.
- (f) If the city council designates as a landmark or archaeological site a building, structure, object or site that is the subject of an unexpired certificate of non-designation, the designation shall not be effective until the expiration of the certificate of non-designation. If the city council designates an historic district, the designation shall not be effective with respect to an individual building, structure, object or site located within the historic district that is the subject of an unexpired certificate of non-designation until the expiration of the certificate of non-designation with respect to the individual building, structure, object or site.

City of Houston, Texas, Ordinance No. 2007-____

AN ORDINANCE AMENDING ARTICLE VII OF CHAPTER 33 OF THE CODE OF ORDINANCES, HOUSTON, TEXAS, RELATING TO HISTORIC PRESERVATION; CONTAINING FINDINGS AND OTHER PROVISIONS RELATING TO THE FOREGOING SUBJECT; CONTAINING A SAVINGS CLAUSE; PROVIDING FOR SEVERABILITY; AND DECLARING AN EMERGENCY.

* * * * * * *

WHEREAS, the City Council of the City of Houston adopted Ordinance No. 95-228 and subsequent amendments thereto, codified as Article VII of the Code of Ordinances, City of Houston, Texas (the "Historic Preservation Ordinance"), which established a program of historic preservation for landmarks, protected landmarks, historic districts and archaeological sites within the City; and

WHEREAS, the City Council finds that the Historic Preservation Ordinance has been beneficial to the health, safety, and welfare of the public by preserving historic assets within the City; and

WHEREAS, the City Council finds that a committee of members of the HAHC has evaluated the effectiveness of the Historic Preservation Ordinance and recommended certain amendments to improve the effectiveness and administration of the ordinance; and

WHEREAS, the City Council finds that the HAHC conducted a public hearing on and considered the proposed amendments at its regularly scheduled meeting on March 14, 2007, and recommended approval of the proposed amendments; and

WHEREAS, the City Council finds that the Houston Planning Commission conducted a hearing on and considered the proposed amendments at its regularly

scheduled meeting on March 15, 2007, and recommended approval of the proposed amendments; and

WHEREAS, the City Council finds that the adoption of amendments to the Ordinance would further enhance the benefits derived to the public health, safety, and welfare through preservation of historic assets; NOW, THEREFORE;

BE IT ORDAINED BY THE CITY COUNCIL OF THE CITY OF HOUSTON, TEXAS:

Section 1. That the findings contained in the preamble of this Ordinance are determined to be true and correct and are hereby adopted as part of this Ordinance.

Section 2. That Section 33-203 of the Code of Ordinances, Houston, Texas, is hereby amended by adding a new Subsection (d), which shall read as follows:

"(d) If a landmark or protected landmark or a contributing or potentially contributing structure located in an historic district is demolished without a certificate of appropriateness required by this article or a 90-day waiver certificate issued pursuant to section 33-250 of this Code, the building official shall not issue a building permit, and no other person shall issue any other city permit, for the site where the landmark, protected landmark or structure was formerly located for a period of 5 years after the date of the demolition. The director shall cause notice of suspension of permitting pursuant to this subsection to be recorded in the real property records of the county in which the property is located. The owner of the site may appeal the denial of a permit under this subsection to the HAHC, which shall consider the circumstances under which the demolition occurred and whether the applicant has demonstrated an unreasonable economic hardship or unusual or compelling circumstance. The decision of the HAHC on the appeal shall be final."

Section 3. That Item (1) of Subsection (b) of Section 33-222 of the Code of Ordinances, Houston, Texas, is hereby amended to read as follows:

"(1) The owners of at least 51 percent of the tracts in the proposed district, which tracts shall constitute 51 percent of the land area

within the proposed district exclusive of street, alley and fee simple pipeline or utility rights-of-way and publicly owned land, as determined by the planning official. In case of a dispute over whether the percentage requirements have been satisfied, it shall be the burden of the challenger to establish by a preponderance of the evidence through the real property records of the county or counties in which the proposed historic district is located or other public records that the applicants have not satisfied the percentage requirements; or"

Section 4. That Section 33-223 of the Code of Ordinances, Houston, Texas, is hereby amended to read as follows:

"Sec. 33-223. Property pending designation.

- (a) Upon initiation of an application for designation of a landmark, archaeological site or historic district that satisfies the minimum age criteria of section 33-224(b) of this Code, the building, structure, object or site proposed for designation as a landmark or archaeological site and any building, structure, object or site located in an area proposed for designation as an historic district shall be subject to the requirements of division 4 of this article as though the building, structure, object, site or area had been designated by the city council. The protected status provided by the foregoing shall not apply to any building, structure or object that is less than 50 years old or that is located in a proposed historic district in which the majority of buildings, structures and objects are less than 50 years old. If the HAHC denies an application for certificate of non-designation for any property pursuant to section 33-228 of this Code, the property shall also be subject to the provisions of this section.
- (b) The protected status provided in subsection (a) above ends on the earliest of the following dates:
 - (1) The day after an action of the city council rejecting an application for designation;
 - (2) In the case of an application initiated by the HAHC, the day after an action of the HAHC recommending against the designation;

- (3) In the case of an application for designation of a landmark or archaeological site initiated by the property owner, the day after the withdrawal of the application by the property owner; or
- (4) In the case of the denial of a certificate of non-designation by the HAHC, the 181st day after the decision of the HAHC.

For purposes of this article, an application for designation is initiated immediately upon the occurrence of either the filing of an application for designation by the requisite owners pursuant to section 33-222 of this Code or, in the case of an application initiated by the HAHC, the date a majority of the HAHC votes to authorize the preparation of an application."

Section 5. That Subsection (a) of Section 33-226 of the Code of Ordinances, Houston, Texas, is hereby amended to read as follows:

"(a) The planning official shall give notice of a public hearing before the HAHC on the designation of a landmark or archaeological site initiated by the HAHC not less than 30 days before the date of the public hearing to the owner of the property at the name and address as shown on the recently approved ad valorem tax roll of the city. If the notice address for the owner as shown on the most recently approved ad valorem tax roll of the city does not coincide with the street address of the property, then the planning official shall also send a notice addressed 'occupant' to the street address for the proposed landmark or archaeological site. The planning director shall also publish notice of the public hearing in a newspaper of general circulation in the city not less than 30 days before the date of the public hearing."

Section 6. That Item (1) of Subsection (c) of Section 33-226 of the Code of Ordinances, Houston, Texas, is hereby amended to read as follows:

"(1) Notice shall be given by mail (i) if the owner joined in the application, to the owner or the owner's representative at the notice address shown on the application; (ii) if the owner did not join in the application, to the name and address shown on the most recently approved ad valorem tax roll of the city, and, if the notice address for the owner as shown on the most recently approved ad valorem tax roll of the city does not coincide with the street address of the property, then a notice

shall also be sent addressed 'occupant' to the street address for the property proposed to be included in the historic district; and (iii) to any civic associations registered with the planning official within whose service area all or part of the historic district is located:"

Section 7. That Subsection (d) of Section 33-226 of the Code of Ordinances, Houston, Texas, is hereby amended to read as follows:

"(d) At each public hearing conducted under this division before the HAHC, the HAHC, upon making its recommendation to the commission regarding an application for landmark, protected landmark or historic district designation, shall also announce the date of the public hearing at which the commission will consider the application."

Section 8. That Section 33-228 of the Code of Ordinances, Houston, Texas, is hereby amended to read as follows:

"Sec. 33-228. Certificate of non-designation.

- (a) The owner or owner's agent of any property may submit an application for a certificate of non-designation with respect to any building, structure, object, site, property or area that has not been designated as a landmark, protected landmark, contributing or potentially contributing structure in an historic district or an archaeological site. Applications shall be filed with the planning official and shall contain the following information:
 - (1) The name, address and daytime telephone number of the owner and the applicant, if different from the owner;
 - (2) The address and general description of the property that is the subject of the application;
 - (3) A current photograph of the property that is the subject of the application; and
 - (4) Information demonstrating whether the property is eligible for designation as a landmark or protected landmark or as a contributing or potentially contributing structure in an historic district or an archaeological site.

The application for a certificate of non-designation shall be accompanied by a nonrefundable fee of \$25.00.

- (b) The HAHC shall consider an application for certificate of non-designation at a regular meeting within 35 days of the date a complete application for the certificate is filed with the planning official or at a later time mutually agreed upon in writing by the planning official and the applicant. The HAHC may continue its consideration of an application for a certificate of designation to its next regular meeting upon finding that specific information is needed by the HAHC to enable it to reach its decision or upon agreement with the applicant for a continuance. If the HAHC does not act upon an application for a certificate of non-designation within the later of 70 days from the date the application is filed with the planning official or 35 days after the date mutually agreed on by the applicant and planning official for review of the application by the HAHC, the application shall be deemed approved, unless the applicant consents in writing to an extension to a specified date.
- (c) The HAHC shall not grant the certificate of non-designation if it finds any of the following:
 - (1) The building, structure, object, site, property or area is the subject of an pending application for designation as a landmark, protected landmark or archaeological site;
 - (2) The building, structure, object, site, property or area is within an area that is the subject of a pending application for designation of an historic district;
 - (3) The building, structure, object, site, property or area is eligible for designation as a landmark, protected landmark or archaeological site;
 - (4) The building, structure, object, site, property or area is located in an area that is eligible for designation as an historic district; or
 - (5) The building, structure, object, site, property or area is located in an area that is eligible for designation as an historic district, and meets the criteria for contributing or potentially contributing structure if the area were to be designated as an historic district.

Otherwise, the HAHC shall grant the certificate of non-designation.

- (c) The certificate of non-designation shall expire six months after the date of its issuance and shall be evidence that the subject of the certificate of non-designation will not be subject to the provisions of this article for a period of six months from the date of issuance of the certificate of non-designation. The certificate of non-designation shall run with the land and may not be transferred to any other building, structure, object, site, property or area.
- (d) If the HAHC finds that the subject of an application does not qualify for a certificate of non-designation, the HAHC shall deny the application and shall notify the applicant in writing of the denial. If the HAHC denies the certificate of non-designation, the property shall be subject to the provisions of section 33-223 of this Code for the time specified therein.
- (e) Following notice and an opportunity for hearing, the HAHC may revoke a certificate of non-designation that is found to have been issued in error.
- (f) If the city council designates as a landmark or archaeological site a building, structure, object or site that is the subject of an unexpired certificate of non-designation, the designation shall not be effective until the expiration of the certificate of non-designation. If the city council designates an historic district, the designation shall not be effective with respect to an individual building, structure, object or site located within the historic district that is the subject of an unexpired certificate of non-designation until the expiration of the certificate of non-designation with respect to the individual building, structure, object or site."

Section 9. That the provisions of this Ordinance, other than Section 2, shall apply to applications for designation of a landmark, protected landmark, historic district or archaeological site and applications for certificates of non-designation, as those terms are defined or used in Article VII of Chapter 33 of the Code of Ordinances, Houston, Texas, that are filed on or after the effective date of this Ordinance. Applications filed before the effective date of this Ordinance shall be governed by the former provisions of the Code of

Ordinances, Houston, Texas, which are hereby saved from repeal for the limited purpose of their continued application to previously filed applications. The provisions of Section 2 of this Ordinance shall become effective immediately upon the effective date of this Ordinance.

Section 10. That if any provision, section, subsection, sentence, clause or phrase of this Ordinance, or the application of same to any person or set of circumstances is for any reason held to be unconstitutional, void or invalid, the validity of the remaining portions of this Ordinance or their applicability to other persons or sets of circumstances shall not be affected thereby, it being the intent of the City Council in adopting this Ordinance that no portion hereof or provision or regulation contained herein shall become inoperative or fail by reason of any unconstitutionality, voidness or invalidity of any other portion hereof, and all provisions of this Ordinance are declared to be severable for that purpose.

Section 11. That there exists a public emergency requiring that this Ordinance be passed finally on the date of its introduction as requested in writing by the Mayor; therefore, this Ordinance shall be passed finally on that date and shall take effect immediately upon its passage and approval by the Mayor.

PASSED AND APPROVED thi	s day of	, 2007.
***********		·
	Mayor of the City of Houston	

Prepared by the Legal Dep't PORAN TO A TOTAL TO A TOTAL TO A TOTAL Planning and Development Department

L.D. File No. 0619400053007 H:\WPFILES\ORD\HISPRES\2007\adopting.wpd

TO: Mayor via City Secretary	REQUEST FOR COUNC	TIL ACTION		
(aka Roosevelt Avenue) from F	zing the abandonment of Stassen Stre Bassett Street to Mariah Street, located n, out of the Benton H. Freeling Surve	in # 7	Page 1 of <u>1</u>	Agenda Item #
FROM (Department or other	r point of origin):	Origination Dat	te	Agenda Date
Department of Public Works at	nd Engineering	3/29/	07	APR 0 4 2007
DIRECTOR'S SIGNATURE		Council District	affected: D	
Michael S. Marcotte, P.E., DE		Key Map 533T	20	
For additional information of Nancy P. Collins Senior Assistant Director-Real	Phone: (713) 837-0881	Date and identif Council Action:		
of Stassen Street (aka Roosevel out of the Benton H. Freeling S	nmary) It is recommended City Count Avenue) from Bassett Street to Mariurvey. Parcel LY5-012	cil approve an ordina ah Street, located in t	nce authorizin he Grigsby To	g the abandonment errace subdivision,
Amount and Source of Funding: Not Appli	cable	***************************************	F & A Bud	get:
construction of a detention basin the detention basin the City will in the Grigsby Terrace subdivis square feet of land required for to of Stassen Street has never bee abandoned as part of the detent. After City Council approves the inventory records to reflect the incorporated into the Sunnyside. The Joint Referral Committee reordinance authorizing the abandoned as part of the detent.	The Public Works and Engineering Da for the Sunnyside Court Storm Sewer abandon Stassen Street (aka Rooseve ion, out of the Benton H. Freeling Such the project. The City owns all the proper paved and is not open to through ion basin construction project. There is ordinance abandoning the street, that the subject portion of Stassen Street Court Storm Sewer Laterals Project eviewed and approved this request. The donment of Stassen Street (aka Roose ubdivision, out of the Benton H. Freedom in the Storm Sewer Laterals Project counts are considered in the Benton H. Freedom in the Storm Sewer Laterals Project counts of Stassen Street (aka Roose ubdivision, out of the Benton H. Freedom in the Storm Sewer Laterals Project counts are considered in the Benton H. Freedom in the Storm Sewer Laterals Project counts are considered in the Benton H. Freedom in the Storm Sewer Laterals Project counts are considered in the Benton H. Freedom in the Storm Sewer Laterals Project Counts Sewer Laterals Project Counts Storm Sewer Laterals Project Counts Sewe	r Laterals Project. To all Avenue) from Basses revey to incorporate it berty abutting the street traffic. All public ut are no private utilities are Real Estate Brancheet has been abando detention basin site.	accommodate ett Street to Ma into the appr et to be abando ilities will be so located with will adjust to a will adjust to aned as street	the construction of triah Street, located oximately 75,596-oned. This portion cut, plugged, and nin Stassen Street. The City's property right-of-way and council approve an
MSM:NPC:dob				
c: Phil Boriskie Raymond D. Chong, P.E., I Eric Dargan Marlene Gafrick	P.T.O.E. Daniel W. Krue Arturo G. Mich Reid K. Mrsny, Marty Stein	el		
dob\ly5-012.rc1.doc	REQUIRED AUTHORI	ZATION	CU	IC #20DOB8789
F&A Director:		Other Authorization	n:	
•		Andrew F. Icken, De	puty Director	
		Planning and Develo	pment Servic	es Division

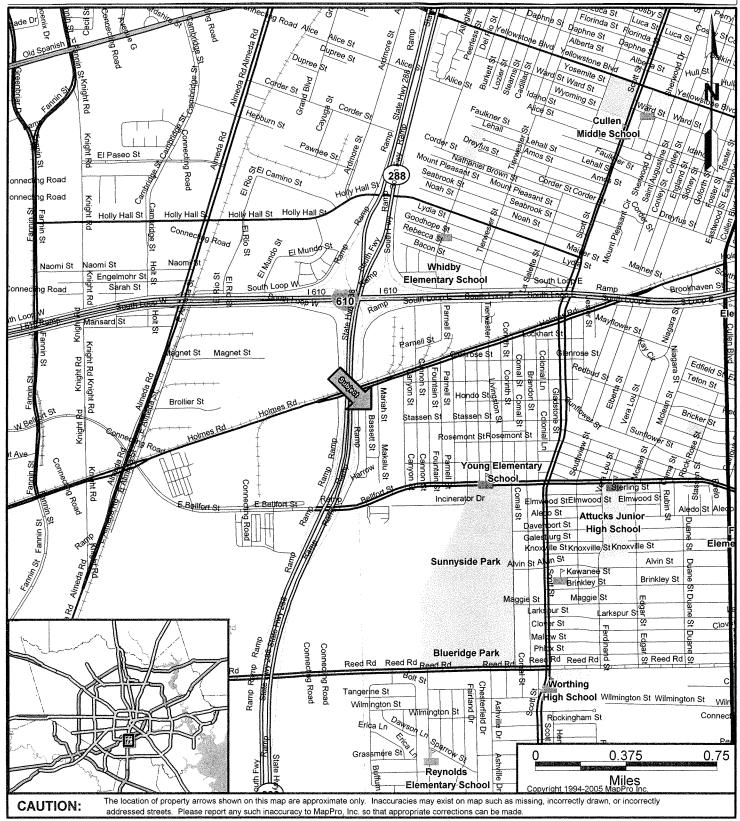
F&A 011.A Rev. 3/94 7530-0100403-00 Abandonment of Stassen Street (aka Roosevelt Avenue) from Bassett Street to Mariah Street, located in the Grigsby Terrace subdivision, out of the Benton H. Freeling Survey. Parcel LY5-012





LOCATION MAP

Abandonment of Stassen Street (aka Roosevelt Avenue) from Bassett Street to Mariah Street, located in the Grigsby Terrace subdivision, out of the Benton H. Freeling Survey. **Parcel LY5-012**

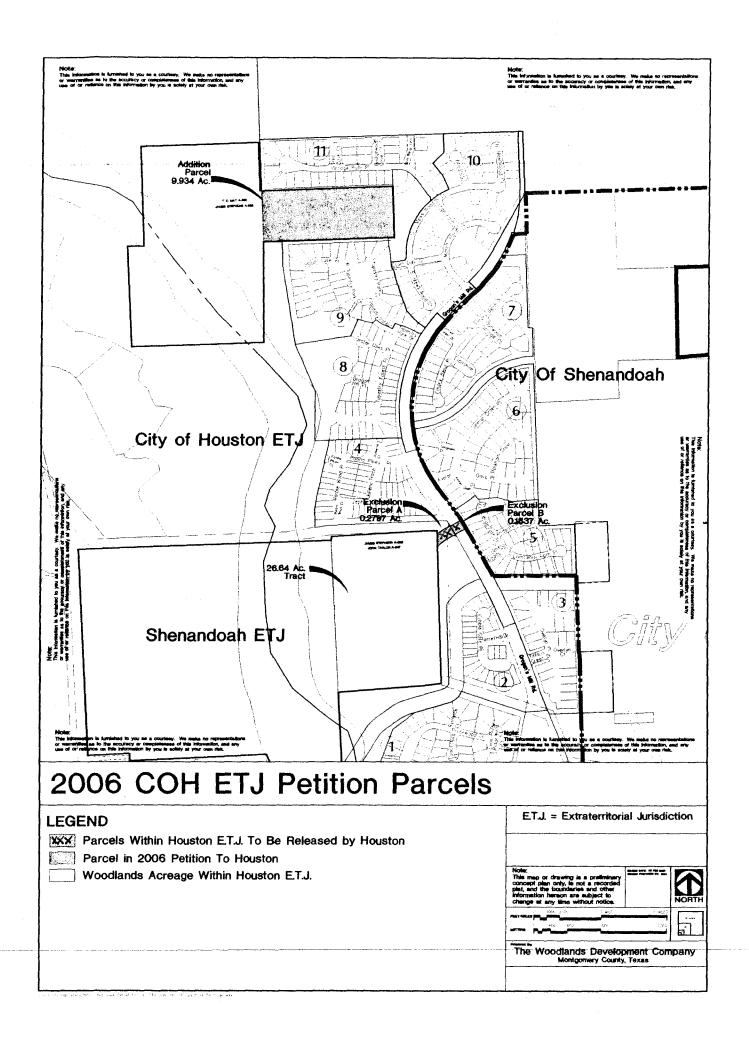


ГО: Mayor via City Secretary REQUEST FOR COUNCIL ACTION	Ī			R
SUBJECT: Ordinance extending the Extraterritorial Jurisdiction of the C Houston in Montgomery County by petition from owner.	City of	Category #	Page 1 of <u>1</u>	Agenda Iter
FROM (Department or other point of origin): Marlene Gafrick - Department of Planning and Development		ation Date 29, 2007	Age	nda Date
				APR 0 4 2007
pirector's signature: Mailene & Safred	Counc N/A	il District aff	ected:	
For additional information contact: Margaret Wallace Phone:713-837-7826		nd identificat il action:	ion of pric	r authorizing
RECOMMENDATION: (Summary)				
Council pass an ordinance extending the Extraterritorial Juris additional territory in Montgomery County by petition from o		of the City o	f Houston	to cover
Amount and Source of Funding: N/A	***************************************		F & A B	ıdget:
Much of the territory that makes up the master plann located within the City of Houston ETJ as a result of a property owners. As The Woodlands has grown, additionally the Houston's ETJ.	a petitic	n submitte	d to the (City by the
Grogan's Forest, LTD and First Continental Investment tract, is now petitioning for the City to accept this ad City's acceptance of the petition, the developer will autility district and provide essential water, wastewater property.	lditiona annex t	l property in he property	nto its ET into an a	J. Upon the adjacent
Including the property in Houston ETJ benefits the Cit providing for consistent regulatory standards and stre provision of utility services. There is no fiscal impact into the City's ETJ.	et patte	erns, and al	lowing th	e efficient
XC: Arturo Michel Marty Stein Anna Russell				
REQUIRED AUTHORIZ	ZATION		***************************************	

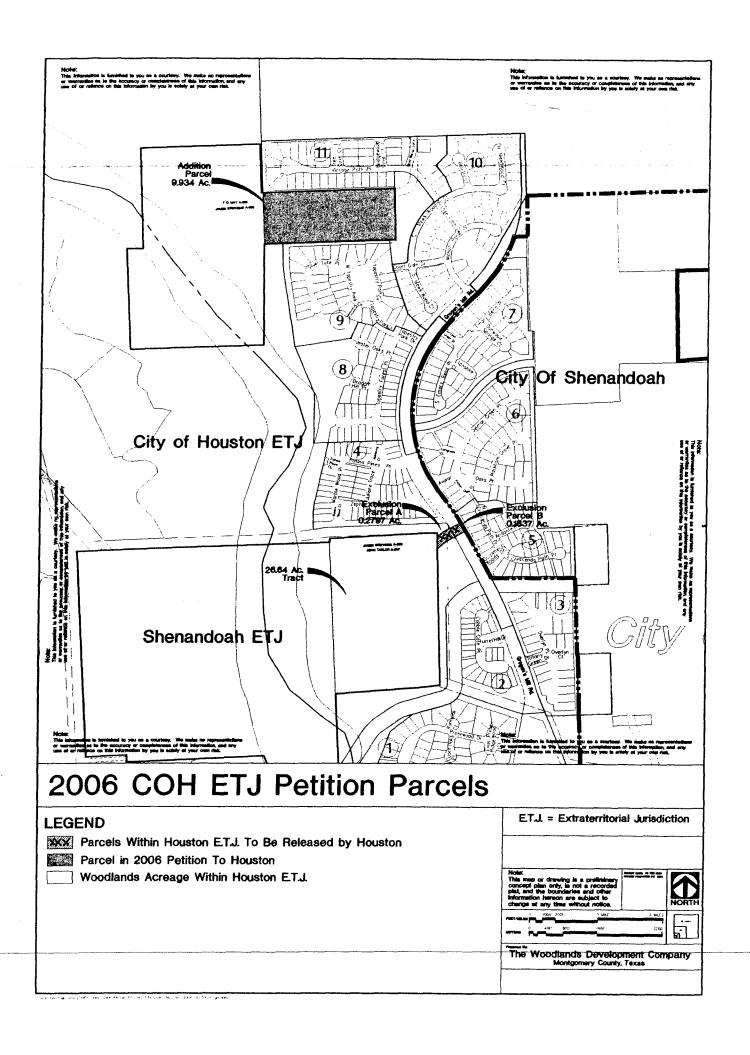
Other Authorization:

Other Authorization:

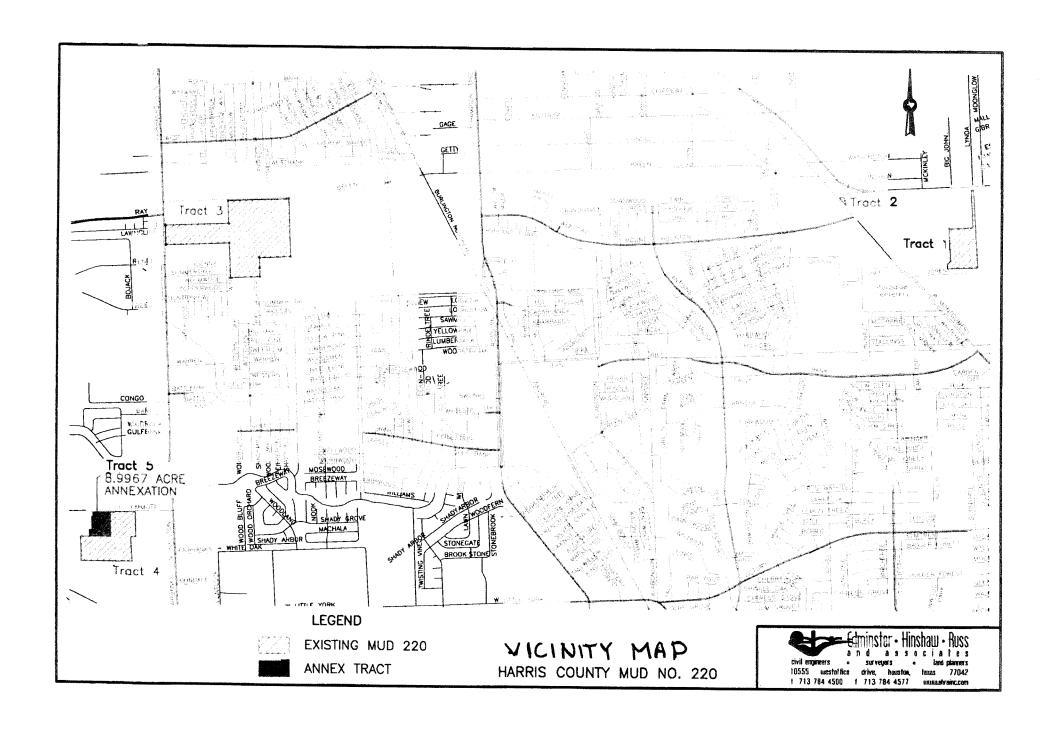
F & A Director:



TO: Mayor via City Secretary REQUEST FOR COUNCIL ACTION	Ĭ.			
SUBJECT:		Category	Page	Agenda Item
Ordinance for the release of a 0.1837 acre tract of land and a	a	#	1 of <u>1</u>	#
0.2797 acre tract of land in Montgomery County from the Extraterritorial Jurisdiction of the City of Houston.				/'/
			L .	
FROM (Department or other point of origin): Marlene Gafrick - Department of Planning and Development		tion Date y 27, 2007	Ag	genda Date
martene darrier bepartment of Ftanining and Development	i ebi uai	y 27, 2007		
			P	VPR 0 4 2007
DIRECTOR'S SIGNATURE:	Council	District affe	ected:	
m. a office	N/A			
Marlene L. Pafrick				
For additional information contact: Margaret Wallace	Date an	d identificat	ion of pr	ior authorizing
Phone: 713-837-7826	Council	action:	-	3
RECOMMENDATION: (Summary)				
(Summary)				
Council pass an ordinance releasing a 0.1837 acre tract of land a	nd an adi	2007 A 2707	a ava tva	ot of land in
Montgomery County from the City of Houston's Extraterritorial	inu an auja L'Inriediet	acem 0.2/9/ ion	acre tra	ct of land in
rionigomory country from the city of Houston's Datrately Horizon	i oui isuici	ion.		
Amount and			TOAT	D 1
Source of Funding:N/A			F&AI	Budget:
Source of Funding.14/A				
SPECIFIC EXPLANATION:				
Upon a request from The Woodlands Development Correcommending the release of a 0.1837 acre tract of land in Montgomery County from the City of Houston's Extraterr reasonable for the following reasons. The property is currently undeveloped and is likely to stay	d and an a ritorial Ju	adjacent 0.2 risdiction. 1	2797 acr The requ	e tract of land lest is
is over ten miles away from the nearest City of Houston wa utility service without unreasonable expense. Further, the utility district and no other existing utility district is availal there is no significant fiscal or economic impact to the city ETJ.	ater or severater or severate at the attention and attention at the attent	wer system so small to j ovide these	and can ustify cr utilities.	not obtain reation of a . Finally.
XC: Arturo Michel Marty Stein Anna Russell				
REQUIRED AUTHORIZ	ZATION			
F & A Director: Other Authorization:		Other Autho	rization	



TO: Mayor via City Secretary	REQUEST FOR COU	NOIL ACTION			
SUBJECT: Petition for the City's con land to Harris County Municipal Utility	sent to the addition of 8.9	9967 acres of	Category #	Page 1 of <u>1</u>	Agenda Item
FROM (Department or other point of	of origin):	Origin	ation Date	Agenda	Date 5007
Department of Public Works and Engin	eerina	3/	122/07	ρ	PR 0 4 2007
DIDECTORIO GIONIATURE	· · · · · · · · · · · · · · · · · · ·	Counc	il District affe	cted:	
Michael S. Marcotte, P.E., DEE	32007		"ET	J''	
For additional information contact:		Date a	nd identificati	on of prior	authorizing
Jun Chang, P.E. 4c		Counc	il action:		
Senior Assistant Director Phone	: (713) 837-0433			•	
RECOMMENDATION: (Summary)					
The petition for the addition of 8.9967 a	cres of land to Harris Co	unty Municipal	Utility District I	No. 220 be a	pproved.
Amount of Funding:				F&AB	udget:
NONE	REQUIRED				J
SOURCE OF FUNDING: [] G	ieneral Fund []	Grant Fund	[] Enter	orise Fund	
			[] Emon	orioc i una	
] Other (Specify)					
SPECIFIC EXPLANATION:					
Harris County Municipal Utility Dis of land, located in the city's extrate	trict No. 220 has petition	ed the City of	Houston for co	nsent to add	1 8.9967 acres
The Utility District Review Comm treatment, potable water distribution. The district is located in the vicinity district desires to add 8.9967 acres the City of Houston's Northwest Wannexation tract to Harris County	erritorial jurisdiction, to the interest on, storm water conveyar ty of West Little York, Ele, thus yielding a total of astewater Treatment Plar Municipal Utility District	ne district. application with the properties of	h respect to woublic services. Vindfern and Fair The annexation	rastewater of airbanks N I on tract will e facility for	collection and
The Utility District Review Comm treatment, potable water distribution. The district is located in the vicinity district desires to add 8.9967 acres the City of Houston's Northwest Wannexation tract to Harris County and then to Buffalo Bayou and finate Potable water will be provided by acknowledged that all plans for the	erritorial jurisdiction, to the ittee has evaluated the son, storm water conveyarity of West Little York, Els, thus yielding a total of astewater Treatment Plar Municipal Utility District Illy into the Houston Ship the City of Houston. Bus construction of water	ne district. application with the part of	h respect to would be respected to would be respected. Indirect and Factor and Factor described by the respected to the respected to the respected by the resp	rastewater of airbanks N I on tract will be facility for lows to Whi	douston. The be served by the proposed te Oak Bayou
The Utility District Review Comm treatment, potable water distribution. The district is located in the vicinity district desires to add 8.9967 acres the City of Houston's Northwest Wannexation tract to Harris County and then to Buffalo Bayou and finate Potable water will be provided by	erritorial jurisdiction, to the state of the	ne district. application with the part of	h respect to would be respect to would be respect to work and factorised by the respective for the respect to t	rastewater of airbanks N I on tract will be facility for lows to Whi	Houston. The be served by the proposed te Oak Bayou
The Utility District Review Comm treatment, potable water distribution. The district is located in the vicinity district desires to add 8.9967 acres the City of Houston's Northwest Wannexation tract to Harris County and then to Buffalo Bayou and finate Potable water will be provided by acknowledged that all plans for the collection systems within the distribution.	erritorial jurisdiction, to the state of the	ne district. application with the part of	h respect to would be respect to would be respect to work and factorised by the respective for the respect to t	rastewater of airbanks N I on tract will be facility for lows to Whi	douston. The be served by the proposed te Oak Bayou
The Utility District Review Comm treatment, potable water distribution. The district is located in the vicinity district desires to add 8.9967 acres the City of Houston's Northwest Wannexation tract to Harris County and then to Buffalo Bayou and finate Potable water will be provided by acknowledged that all plans for the Collection systems within the distribution.	erritorial jurisdiction, to the state of the	ne district. application with the part of	h respect to would be respect to would be respect to work and factorised by the respective for the respect to t	rastewater of airbanks N I on tract will be facility for lows to Whi	douston. The be served by the proposed te Oak Bayou
The Utility District Review Comm treatment, potable water distribution. The district is located in the vicinity district desires to add 8.9967 acres the City of Houston's Northwest Wannexation tract to Harris County and then to Buffalo Bayou and finate Potable water will be provided by acknowledged that all plans for the Collection systems within the district The Utility District Review Committed AFI:daw/255hcmud220.b.doc	ittee has evaluated the son, storm water conveyarity of West Little York, Els, thus yielding a total of astewater Treatment Plar Municipal Utility District Illy into the Houston Ship the City of Houston. Bue construction of water ct must be approved by the recommends that the	ne district. application with the part of the part of the nearest No. 220 is Cole Channel. By executing the conveyance, the City of House subject petition Dan Krueger	h respect to would be services. Vindfern and Fair The annexation and the control of the control	rastewater of airbanks N I on tract will e facility for lows to Whi Consent, th lection, and eir construc	douston. The be served by the proposed te Oak Bayou
The Utility District Review Comm treatment, potable water distribution. The district is located in the vicinity district desires to add 8.9967 acres the City of Houston's Northwest Wannexation tract to Harris County and then to Buffalo Bayou and finate Potable water will be provided by acknowledged that all plans for the Collection systems within the district The Utility District Review Committed AFI:daw/255hcmud220.b.doc Attachments CC: Marty Stein Marlene Gafrick	ittee has evaluated the con, storm water conveyarity of West Little York, Els, thus yielding a total of astewater Treatment Plar Municipal Utility District Illy into the Houston Ship the City of Houston. But construction of water of must be approved by the recommends that the Jeff Taylor Earl Travis eborah McAbee Gary Manual Carlot Carl	me district. application with the application with the constant of the conveyance, whe City of House subject petition Dan Krueger Norman	h respect to would be services. Vindfern and Face annexation of the control of th	rastewater of airbanks N I on tract will e facility for lows to Whi Consent, th lection, and eir construc	douston. The be served by the proposed te Oak Bayou
The Utility District Review Comm treatment, potable water distribution. The district is located in the vicini district desires to add 8.9967 acres the City of Houston's Northwest Wannexation tract to Harris County and then to Buffalo Bayou and finate Potable water will be provided by acknowledged that all plans for the Collection systems within the district The Utility District Review Committed AFI:daw/255hcmud220.b.doc Attachments cc: Marty Stein Marlene Gafrick	ittee has evaluated the son, storm water conveyarity of West Little York, Els, thus yielding a total of astewater Treatment Plar Municipal Utility District Illy into the Houston Ship the City of Houston. Bue construction of water ct must be approved by the recommends that the	me district. application with the application with the constant of the conveyance, whe City of House subject petition Dan Krueger Norman	h respect to would be respect to would be respected by the respect to work and the respective procession prior to the respective prior to the	rastewater of airbanks N I on tract will e facility for lows to Whi Consent, th lection, and eir construc	douston. The be served by the proposed te Oak Bayou e district has I storm water tion.
The Utility District Review Comm treatment, potable water distribution. The district is located in the vicini district desires to add 8.9967 acres the City of Houston's Northwest Wannexation tract to Harris County and then to Buffalo Bayou and finate Potable water will be provided by acknowledged that all plans for the Collection systems within the district The Utility District Review Committed AFI:daw/255hcmud220.b.doc Attachments CC: Marty Stein Marlene Gafrick Bill Zrioka Waynette Chan District Review Committed District Review	ittee has evaluated the son, storm water conveyarity of West Little York, Els, thus yielding a total of astewater Treatment Plar Municipal Utility District Illy into the Houston Ship the City of Houston. But construction of water of must be approved by the recommends that the Jeff Taylor Earl Travis eborah McAbee Gary Manual REQUIRED AUTHOR	me district. application with the application with the constant of the conveyance, whe City of House subject petition Dan Krueger Norman	h respect to would be respect to would be respected by the respect to work and the respective procession prior to the respective prior to the	astewater of airbanks N I on tract will be facility for lows to White Consent, the lection, and beir construction.	douston. The be served by the proposed te Oak Bayou e district has I storm water tion.
The Utility District Review Comm treatment, potable water distribution. The district is located in the vicini district desires to add 8.9967 acres the City of Houston's Northwest Wannexation tract to Harris County and then to Buffalo Bayou and finate Potable water will be provided by acknowledged that all plans for the Collection systems within the district The Utility District Review Committed AFI:daw/255hcmud220.b.doc Attachments CC: Marty Stein Marlene Gafrick Bill Zrioka Waynette Chan District Review Committed District Review	ittee has evaluated the son, storm water conveyarity of West Little York, Els, thus yielding a total of astewater Treatment Plar Municipal Utility District Illy into the Houston Ship the City of Houston. But construction of water of must be approved by the recommends that the Jeff Taylor Earl Travis eborah McAbee Gary Manual REQUIRED AUTHOR	me district. application with the application with the constant of the conveyance, whe City of House subject petition Dan Krueger Norman	h respect to would be respect to would be respected by the respect to work and the respective procession prior to the respective prior to the	astewater of airbanks N I on tract will be facility for lows to White Consent, the lection, and beir construction.	douston. The be served by the proposed te Oak Bayou e district has I storm water tion.





Rev. 6/2006

CITY OF HOUSTON



Department of Public Works and Engineering Water District Consent Application Form

Application Accepted as Complete (to be completed by)	PW&E) 03	-07-07A11:39 RCVD √. C
Application is hereby made for consent of the City of I acres to <u>Harris County MUD No. 220</u> under the provis		
	Attorney	for the District
Attorney: W. James Murdaugh, Jr.		\bigcup
Address: 1100 Louisiana Street, Suite 400, Houston, TX	Zip: <u>77002</u>	Phone: <u>713/652-6500</u>
Engineer: <u>Dano Lozano, P.E.</u>		
Address: 10555 Westoffice Drive, Houston, TX	Zip: <u>77042</u>	Phone: 713/784-4500
Owners: NDI Houston Industrial, Ltd. (Richard N	elson)	
Address: 3701 West Alabama, Suite 255, Houston, TX	Zip: <u>77027</u>	Phone: 713/572-1680
(If more than one owner, attach additional pag	ge. List all owners of property with	nin the District)
INSIDE CITY OUTSIDE CITY Survey George E. Williams	ATION NAME OF COUNTY (S) Harr Abstract 858	r <u>is</u>
Geographic Location: List only major streets, bayous o	or creeks:	
North of: West Little York	East of: Windfern	
South of: Emmott Road	West of: Fairbanks-N Hou	<u>ıston</u>
	STRICT DATA	
Total Acreage of District: <u>162.6157</u>	Existing Plus Proposed La	- · · · · · · · · · · · · · · · · · · ·
Development Breakdown (Percentage) for tract bein	ng considered for annexation	on:
Single Family Residential 0%	Multi-Family Residential	<u>0%</u>
Commercial <u>0%</u> Industrial <u>100%</u>	Institutional 0%	
Sewage generated by the District will be served by a: I	District Plant 🛛 Regio	nal Plant 🗌
Sewage Treatment Plant Name: <u>Harris County MUD N</u>	Io. 23 WWTP	
NPDES/TPDES Permit No: WQ 0011485	TCEQ Permit No:	

1



Department of Public Works and Engineering Water District Consent Application Form

Existing Capacity (MGD): N/A

Ultimate Capacity (MGD): N/A

Size of treatment plant site: N/A square feet/acres.

If the treatment plant is to serve the District only, indicate the permitted capacity of the plant: N/A MGD.

If the treatment plant is to serve other Districts or properties (i.e. regional), please indicate total permitted capacity of the plant. List all Districts served, or to be served, within the plant and their allotted capacities

(If more than two Districts – attach additional page):

Total permitted capacity: 0.750 MGD

MGD of (Regional Plant).

Name of District: Harris Co. MUD 23

MGD Capacity Allocation <u>0.62</u>

or property owner(s)

Name of District: Harris Co. MUD 220

MGD Capacity Allocation 0.13

Water Treatment Plant Name: Harris County MUD No. 23 Water Plants

Water Treatment Plant Address: 7314 Shady Mill Road and 7510 Woodland West Drive

Well Permit No: 117982 and 117983

Existing Capacity:

Well(s): <u>1987</u>

Booster Pump(s): 3650 GPM

Tank(s): 0.920 MG

Ultimate Capacity: Well(s): 1987 GPM

Booster Pump(s): 3650 GPM

Tank(s): 0.920 MG

Size of Treatment Plant Site: 1.92 ac. and 0.63 ac.

square feet/acres.

GPM

Comments or Additional Information: The District is served by Harris Co. MUD No. 23 pursuant

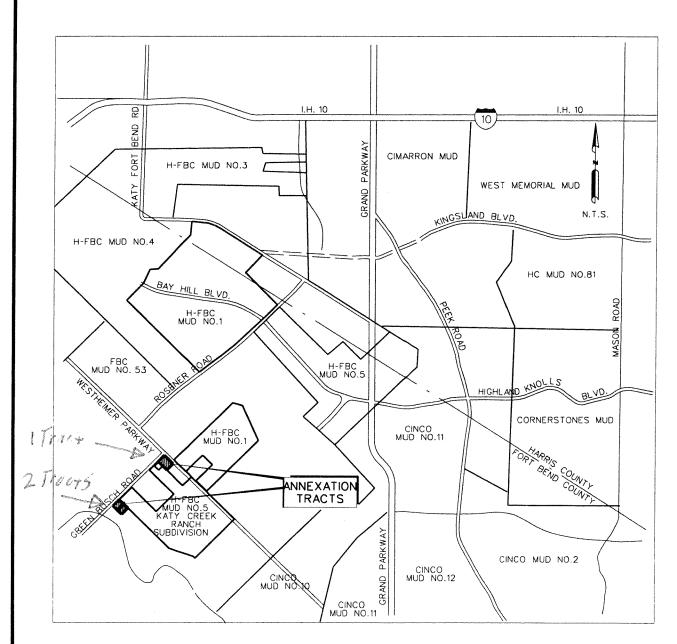
to existing contracts by and between both districts for water & sewer service. HOWEVER,

THE TRACT BEING ANNEXED (TRACT 5) WILL BE SERVED BY THE CITY OF HOUSTON.

Rev. 6/2006

2

TO: Mayor via City Secretary	REQUEST FOR COUNCIL A	ACTION			
	consent to the addition of three (3)	tracts	Category #	Page 1 of <u>1</u>	Agenda Item #
FROM (Department or other po	int of origin):	Origina	ation Date	Agenda	Date
			122/07	1 -	PR 0 4 2007
Department of Public Works and E / DIRECTOR'S SIGNATURE	ingineering		il District affe	. L	W O X TOO
Michael S. Marcotte, P.E., DEE For additional information cont	MC 315V3	Counc	"ET.		
Michael S. Marcotte, P.E., DEE For additional information cont	act.	Data a	nd identificati	on of prior	
	act.	Counc	il action:	on or prior	authorizing
Jun Chang, P.E. Senior Assistant Director Ph	ione: (713) 837-0433				
RECOMMENDATION: (Summar		<u> </u>			
	878 acres of land to Harris-Fort Bend	d Countie	s Municipal Uti	lity District	No. 5 be approved.
Amount of Funding:	ONE REQUIRED			F&AB	udget:
SOURCE OF FUNDING: [] General Fund [] Gran	t Fund	[] Enter	rise Fund	
[] Other (Specify)					
SPECIFIC EXPLANATION:					
The Utility District Review Cotreatment, potable water district desires to add 16.378 and Bend Counties Municipal Utiliserves Harris-Fort Bend Courfort Bend Counties Municipal Potable water is provided by that all plans for the construct within the district Review Con AFI:daw/249harrisfortbendmund	unicipal Utility District No. 5 has pen the city's extraterritorial jurisdiction the city's extraterritorial jurisdiction the city's extraterritorial jurisdiction the city's extraterritorial jurisdiction of the application, storm water conveyance, and vicinity of FM 1093, Interstate 10, acres, thus yielding a total of 448.13 ty District No. 5 Wastewater Treatment of the strict No. 5 wastewater Treatment of the city District No. 5 is Buffalo Bayouthe district. By executing the Petition of water conveyance, wastewater oved by the City of Houston prior the city	on, to the ation with dother part of the same state of the same same same same state of the same state	district. In respect to would be respected and and the district is to the respected areas areas areas areas areas the district the House areas	astewater of State High served by to trater treatmainage facillouston Shipstrict has a	collection and nway 99. The he Harris-Fort ent plant also lity for Harris- p Channel.
Attachments					
	rick Jeff Taylor Earl Travis Dan i nn Deborah McAbee Gary Norma		Jack Sakolosk	у	
	REQUIRED AUTHORIZATI	ON	20JZC249		
F & A Director	Other Authorization:		Other	Authoriza	tion:
	1 () Hay	•			
	Andrew F. Icken	and the second s			
	Deputy Director Planning & Development S	Services	Div		
	i idining & Development	~~ I V I C C O	₽17.		



VICINITY MAP

KEY MAP 485J&N .

SITE LOCATION MAP

VanDeWiele Engineering Incorporated

Consulting Engineers 2925 Brianpark, Suite 275 Houston, Taxos 77042-3178 713/782-0042 www.vandewiele-eng.com

JOB No.03318-801-1 PMT

DATE JUNE 27, 2003



CITY OF HOUSTON



Department of Public Works and Engineering Water District Consent Application Form

~22630)			
Application	on Accepted as Complete (to be completed by	PW&E)	2/28/07 V.O.
Application acres to <u>H</u>	on is hereby made for consent of the City of I arris-Fort Bend MUD No. 5 under the provi	sions Mchapter 49	ttion/ ⊠addition of <u>16.378</u> Γexas Water Code. Itomey for the District
Attorney:	Howard M. Cohen, Schwartz, Page & H	arding, L.L.P.	
Address:	1300 Post Oak Blvd., Suite 1400, Houston, Texas	Zip: <u>77056</u>	Phone: <u>713-623-4531</u>
Engineer:	Asim Tufail, Van De Wiele Engineering,	Inc.	
Address:	2925 Briarpark, Suite 275, Houston, Texas	Zip: <u>77042</u>	Phone: 713-782-0042
Owners:	SEE ATTACHED CHART		
Address:		Zip:	Phone:
	(If more than one owner, attach additional page	ge. List all owners of prop	erty within the District)
		ATION NAME OF COUNTY Abstract <u>A-189</u> A-1448, A-262,A-	(S) <u>Harris and Fort Bend Counties</u>
Geographi	c Location: List only major streets, bayous o	or creeks:	
North of: <u>I</u>	F.M. 1093	East of: Katy Gaste	on Road
South of: 1	Interstate 10	West of: State Hig	hway 99
		STRICT DATA	17 1440 100
	eage of District: 431.755	Existing Plus Prop	
Developm	ent Breakdown (Percentage) for tract bei	ng considered for an	nexation:
Single Fan	nily Residential <u>97%</u>	Multi-Family Resi	dential <u>0%</u>
Commerci	al 3% Industrial 0%	Institutional 0%	
Sewage ge	merated by the District will be served by a: I	District Plant 🛚	Regional Plant
Sewage Tr	eatment Plant Name: <u>Harris-Fort Bend Cour</u>	nties MUD No. 5 WW	<u>/TP</u>
NPDES/T	PDES Permit No: <u>TX-0115894</u>	TCEQ Permit No:	13775-001
Rev. 6/200	06	1	



CITY OF HOUSTON



Department of Public Works and Engineering Water District Consent Application Form

Existing Capacity (MGD): 0.7

Ultimate Capacity (MGD): 0.995

Size of treatment plant site: 4.422 square feet/acres.

If the treatment plant is to serve the District only, indicate the permitted capacity of the plant: N/A MGD.

If the treatment plant is to serve other Districts or properties (i.e. regional), please indicate total permitted capacity of the plant. List all Districts served, or to be served, within the plant and their allotted capacities

(If more than two Districts – attach additional page):

Total permitted capacity: 0.995

MGD of (Regional Plant).

Name of District: Harris-Fort Bend MUD No1

MGD Capacity Allocation 0.37

or property owner(s)

Name of District: N/A

MGD Capacity Allocation N/A

Water Treatment Plant Name: Water Plant No. 1 & Water Plant No. 2

Water Treatment Plant Address: 24235 Roesner Road (WP No.1); TBD (WP No.2)

Well Permit No: 716

Existing Capacity:

Well(s): 1,200 **GPM**

Booster Pump(s): 2,250 **GPM**

Tank(s): .63 MG

Ultimate Capacity: Well(s): 2,400 **GPM**

> Booster Pump(s): 6,250 **GPM**

Tank(s): 1.05 MG

Size of Treatment Plant Site: 1.647 (# 1); 1.060 (# 2)

square feet acres.

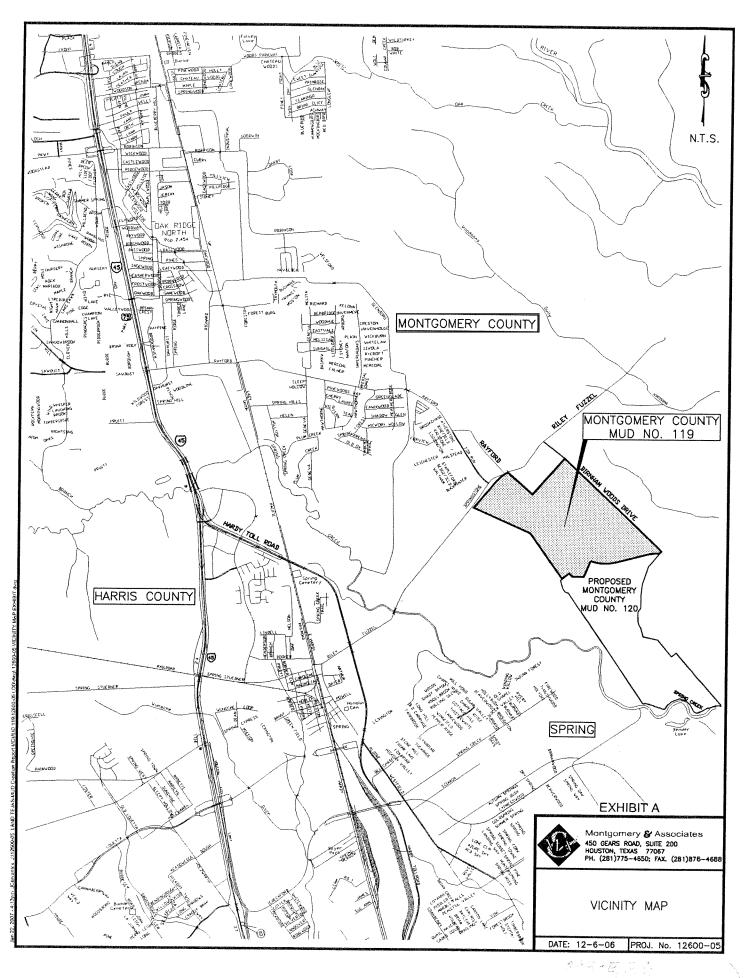
Comments or Additional Information: Water Plant No. 2 & Well No. 1239 are under construction,

and will be operational following the Summer of 2007.

Rev. 6/2006

2

293-E, F,G)	onsent to the creation of 589.17 acres oal Utility District No. 119 (Key Map No		Page 1 of <u>1</u>	Agenda Item #
FROM (Department or other poin	t of origin):	rigination Date	Agenda	Date
Daniel of Balife Made		3/22/07		APR 0 4 2007
Director's Signature		ouncil District aff		
6 Mulul	SIMESKUT		ΓJ"	
Michael S. Marcotte, P.E., DEE, Director additional information contact		ate and identifica	tion of prior	r authorizina
or additional information contact		ouncil action:	lion of prior	authorizing
Jun Chang, P.E. (k. Senior Assistant Director	Dhone: (742) 027 0422			
RECOMMENDATION: (Summary	Phone: (713) 837-0433			
-	•			
The petition for the creation of 589.1	7 acres of land as Montgomery Count	y Municipal Utility I	District No. 1	19 be approved.
Amount of Funding:			F&AB	Sudget:
NOI	NE REQUIRED			
SOURCE OF FUNDING: []	General Fund [] Grant F	und [] Ente	rprise Fund	
	Conorar and [] Graner	[]	i prioc i and	•
[] Other (Specify))		
SPECIFIC EXPLANATION:				
Houston for consent to create a	land, located in the city's extraterridistrict.	toriai jurisdiction, i	nave petition	led the City of
	nmittee has evaluated the applicatio ution, storm water conveyance, and o			collection and
treatment, potable water distrib The district is located in the vi Drive. The district will consist of Municipal Utility District No. 11 Montgomery County Municipal		Road, Hardy Toll Prved by a regional other district serve ajor drainage facili	s. Road and Bi plant, Montg ed by the re ty for Montg	irnham Woods gomery County gional plant is gomery County
treatment, potable water distrib The district is located in the vi Drive. The district will consist of Municipal Utility District No. 11 Montgomery County Municipal Municipal Utility District No. 1 Houston. Potable water will be provide acknowledged that all plans for	ution, storm water conveyance, and o cinity of Spring Creek, Riley Fuzzell of 589.17 acres. The district will be se 9 Wastewater Treatment Plant. The Utility District No. 94. The nearest m	Road, Hardy Toll erved by a regional other district serve ajor drainage facilithe San Jacinto For the Petition for ence, wastewater c	s. Road and Bi plant, Montg ed by the re ity for Montg tiver and fin Consent, the ollection, an	irnham Woods gomery County gional plant is gomery County ally into Lake e district has d storm water
treatment, potable water distrib The district is located in the vi Drive. The district will consist of Municipal Utility District No. 11 Montgomery County Municipal Municipal Utility District No. 1 Houston. Potable water will be provide acknowledged that all plans for collection systems within the di	cinity of Spring Creek, Riley Fuzzell of 589.17 acres. The district will be see 9 Wastewater Treatment Plant. The Utility District No. 94. The nearest many 19 is Spring Creek which flows to ed by the district. By executing the construction of water conveya	Road, Hardy Tollerved by a regional other district serve ajor drainage facilithe San Jacinto Rouse, wastewater of Houston prior to the serve and the Petition for the Petition for the Rouston prior to the Petition for the Houston prior to the Petition for the Petition for the Rouston prior to the Petition for the Petition for the Rouston prior to the Rouston Prior	s. Road and Bi plant, Montg ed by the re ity for Montg tiver and fin Consent, the ollection, an	irnham Woods gomery County gional plant is gomery County ally into Lake e district has d storm water
treatment, potable water distrib The district is located in the vi Drive. The district will consist of Municipal Utility District No. 11 Montgomery County Municipal Municipal Utility District No. 1 Houston. Potable water will be provide acknowledged that all plans for collection systems within the di	cinity of Spring Creek, Riley Fuzzell of 589.17 acres. The district will be see 9 Wastewater Treatment Plant. The Utility District No. 94. The nearest management of the Spring Creek which flows to ged by the district. By executing ar the construction of water conveyants of the construction of water conveyants.	Road, Hardy Tollerved by a regional other district serve ajor drainage facilithe San Jacinto Rouse, wastewater of Houston prior to the serve and the Petition for the Petition for the Rouston prior to the Petition for the Houston prior to the Petition for the Petition for the Rouston prior to the Petition for the Petition for the Rouston prior to the Rouston Prior	s. Road and Bi plant, Montg ed by the re ity for Montg tiver and fin Consent, the ollection, an	irnham Woods gomery County gional plant is jomery County ally into Lake e district has d storm water
treatment, potable water distrib The district is located in the vice Drive. The district will consist of Municipal Utility District No. 11 Montgomery County Municipal Municipal Utility District No. 1 Houston. Potable water will be provide acknowledged that all plans for collection systems within the district Review Committee of the Committee of the Utility District Review Committee of the Committee of the Utility District Review Committee of the Committee of	cinity of Spring Creek, Riley Fuzzell of 589.17 acres. The district will be see 9 Wastewater Treatment Plant. The Utility District No. 94. The nearest management of the Spring Creek which flows to ged by the district. By executing ar the construction of water conveyants of the construction of water conveyants.	Road, Hardy Tollerved by a regional other district serve ajor drainage facilithe San Jacinto Rouse, wastewater of Houston prior to the serve and the Petition for the Petition for the Rouston prior to the Petition for the Houston prior to the Petition for the Petition for the Rouston prior to the Petition for the Petition for the Rouston prior to the Rouston Prior	s. Road and Bi plant, Montg ed by the re ity for Montg tiver and fin Consent, the ollection, an	irnham Woods gomery County gional plant is gomery County ally into Lake e district has d storm water
treatment, potable water distrib The district is located in the vi Drive. The district will consist of Municipal Utility District No. 11 Montgomery County Municipal Municipal Utility District No. 1 Houston. Potable water will be provide acknowledged that all plans for collection systems within the di The Utility District Review Common AFI:daw/252mcmud119.b.doc Attachments cc: Marty Stein Marlene Gafri	cinity of Spring Creek, Riley Fuzzell of 589.17 acres. The district will be see 9 Wastewater Treatment Plant. The Utility District No. 94. The nearest management of the Spring Creek which flows to ged by the district. By executing ar the construction of water conveyants of the construction of water conveyants.	Road, Hardy Toll erved by a regional other district serve ajor drainage facilithe San Jacinto For the Petition for the Mastewater of Houston prior to the tition be approved eger	s. Road and Bi plant, Montg ed by the re ity for Montg tiver and fin Consent, the ollection, an	irnham Woods gomery County gional plant is gomery County ally into Lake e district has d storm water
treatment, potable water distrib The district is located in the vi Drive. The district will consist of Municipal Utility District No. 11 Montgomery County Municipal Municipal Utility District No. 1 Houston. Potable water will be provide acknowledged that all plans for collection systems within the di The Utility District Review Common AFI:daw/252mcmud119.b.doc Attachments cc: Marty Stein Marlene Gafri	cinity of Spring Creek, Riley Fuzzell of 589.17 acres. The district will be see 9 Wastewater Treatment Plant. The Utility District No. 94. The nearest management of 19 is Spring Creek which flows to ed by the district. By executing are the construction of water conveya strict must be approved by the City of mittee recommends that the subject part of the construction of water conveyant water than the subject part of the construction of water conveyant the	Road, Hardy Tollerved by a regional other district served by a regional other district served by a Jacinto Research for the Petition for the Petition for the Petition for the Houston prior to the tetition be approved eger Gary Norman	s. Road and Bi plant, Montg ed by the re ty for Montg tiver and fin Consent, the ollection, an heir constru	irnham Woods gomery County gional plant is gomery County ally into Lake e district has d storm water
treatment, potable water distrib The district is located in the vice of Drive. The district will consist of Municipal Utility District No. 11 Montgomery County Municipal Municipal Utility District No. 1 Houston. Potable water will be provide acknowledged that all plans for collection systems within the district Review Community District Review Communit	cinity of Spring Creek, Riley Fuzzell of 589.17 acres. The district will be seen a Wastewater Treatment Plant. The Utility District No. 94. The nearest me 19 is Spring Creek which flows to ed by the district. By executing are the construction of water conveyant strict must be approved by the City of mittee recommends that the subject put of the construction of water conveyant the subject put of the commends that the	Road, Hardy Tollerved by a regional other district service ajor drainage facilithe San Jacinto Rouse, wastewater of Houston prior to the tition be approved eger Gary Norman	s. Road and Bi plant, Montg ed by the re ity for Montg liver and fin Consent, the ollection, an heir construct.	irnham Woods gomery County gional plant is gomery County ally into Lake e district has d storm water ction.
treatment, potable water distrib The district is located in the vi Drive. The district will consist of Municipal Utility District No. 11 Montgomery County Municipal Municipal Utility District No. 1 Houston. Potable water will be provide acknowledged that all plans for collection systems within the di The Utility District Review Common AFI:daw/252mcmud119.b.doc Attachments cc: Marty Stein Marlene Gafri	cinity of Spring Creek, Riley Fuzzell of 589.17 acres. The district will be see 9 Wastewater Treatment Plant. The Utility District No. 94. The nearest management of 19 is Spring Creek which flows to ed by the district. By executing are the construction of water conveya strict must be approved by the City of mittee recommends that the subject part of the construction of water conveyant water than the subject part of the construction of water conveyant the	Road, Hardy Tollerved by a regional other district service ajor drainage facilithe San Jacinto Rouse, wastewater of Houston prior to the tition be approved eger Gary Norman	s. Road and Bi plant, Montg ed by the re ty for Montg tiver and fin Consent, the ollection, an heir constru	irnham Woods gomery County gional plant is gomery County ally into Lake e district has d storm water ction.
treatment, potable water distrib The district is located in the vice of Drive. The district will consist of Municipal Utility District No. 11 Montgomery County Municipal Municipal Utility District No. 1 Houston. Potable water will be provide acknowledged that all plans for collection systems within the district Review Community District Review Communit	cinity of Spring Creek, Riley Fuzzell of 589.17 acres. The district will be seen a Wastewater Treatment Plant. The Utility District No. 94. The nearest me 19 is Spring Creek which flows to lead by the district. By executing are the construction of water conveyant strict must be approved by the City of mittee recommends that the subject put is a Waynette Chan Deborah McAbee REQUIRED AUTHORIZATION Other Authorization:	Road, Hardy Tollerved by a regional other district service ajor drainage facilithe San Jacinto Rouse, wastewater of Houston prior to the tition be approved eger Gary Norman	s. Road and Bi plant, Montg ed by the re ity for Montg liver and fin Consent, the ollection, an heir construct.	irnham Woods gomery County gional plant is gomery County ally into Lake e district has d storm water ction.
treatment, potable water distrib The district is located in the vice Drive. The district will consist of Municipal Utility District No. 11 Montgomery County Municipal Municipal Utility District No. 1 Houston. Potable water will be provide acknowledged that all plans for collection systems within the district Review Community D	cinity of Spring Creek, Riley Fuzzell of 589.17 acres. The district will be seen a Wastewater Treatment Plant. The Utility District No. 94. The nearest me 19 is Spring Creek which flows to ed by the district. By executing are the construction of water conveyant strict must be approved by the City of mittee recommends that the subject put of the construction of water conveyant the subject put of the commends that the	Road, Hardy Tollerved by a regional other district service ajor drainage facilithe San Jacinto Rouse, wastewater of Houston prior to the tition be approved eger Gary Norman	s. Road and Bi plant, Montg ed by the re ity for Montg liver and fin Consent, the ollection, an heir construct.	irnham Woods gomery County gional plant is gomery County ally into Lake e district has d storm water ction.





Rev. 6/2006

CITY OF HOUSTON



Department of Public Works and Engineering Water District Consent Application Form

Application .	Accepted as Complete (to be completed by PV	V&E)	Mushund
	s hereby made for consent of the City of Hotogomery County MUD No. 119 under the p		
		Attorney for	r the District
Attorney: <u>S</u>	chwartz, Page & Harding, L.L.P.		
Address: <u>13</u>	00 Post Oak Boulevard, Suite 1400	Zip: <u>77056</u>	Phone: <u>713-623-4531</u>
Engineer: <u>M</u>	ontgomery & Associates, LLC		
Address: 450	O Gears Road, Suite 200,	Zip: <u>77067</u>	Phone: 281 775-4650
Owners: <u>Se</u>	e attached list.		
Address:		Zip:	Phone:
	(If more than one owner, attach additional page.		n the District)
INSIDE CITY Survey <u>Mont</u> g	LOCA' Y ☐ OUTSIDE CITY ⊠ gomery County School Land	ITON NAME OF COUNTY (S) Montg Abstract 351	gomery
Geographic L	ocation: List only major streets, bayous or o	creeks:	
North of: <u>Spri</u>	ing Creek	East of: Hardy Toll Road	
South of: Rile	ey Fuzzell Road	West of: Birnham Woods D	<u>Drive</u>
	NEZ A PORTO DE COM		
Total Acreage	water DIST e of District: 589.17	Existing Plus Proposed Lan	ıd <u>589.17</u>
Development	Breakdown (Percentage) for tract being	considered for annexation	n:
Single Family	Residential 76%	Multi-Family Residential 6	%
Commercial 8	3% Industrial	Institutional 10%	_
Sewage gener	rated by the District will be served by a: Di	strict Plant Regions	al Plant 🛛
Sewage Treat	ment Plant Name: Montgomery County MU	JD No. 94	
NPDES/TPDI	ES Permit No: TX0128295	TCEQ Permit No: <u>14656-00</u>	<u>01</u>

1



CITY OF HOUSTON



Department of Public Works and Engineering Water District Consent Application Form

Existing Capacity (MGD): 20 MGD	Ultimate Capacity (MGD): 1.08 MGD	
Size of treatment plant site: <u>8.3 Acres</u> square feet/acres	3.	
If the treatment plant is to serve the District only, indicate	ate the permitted capacity of the plant: MGD.	
If the treatment plant is to serve other Districts or proper capacity of the plant. List all Districts served, or to be s	erties (i.e. regional), please indicate total permitted	
(If more than two Districts – attach additional page):		
Total permitted capacity: 1.08 MGD	MGD of (Regional Plant).	
Name of District: MCMUD No. 94	MGD Capacity Allocation <u>0.27 MGD</u>	
or property owner(s)		
Name of District: MCMUD No. 119	MGD Capacity Allocation <u>0.81 MGD</u>	
Water Treatment Plant Name: MCMUD No. 119		
Water Treatment Plant Address: Not yet assigned but w	ill be on Water Bend Cove	
Well Permit No: Not yet assigned		
Existing Capacity:		
(Projected Phase II)	Well(s):1,200 GPM	Л
	Booster Pump(s): 4,100 GPM	
	Tank(s): <u>.424</u> Mo	
Ultimate Capacity:	Well(s): 1,200 GPM	
	Booster Pump(s): 4,100 GPN	1
	Tank(s): <u>.424</u> MO	3
Size of Treatment Plant Site: 2 Acres	square feet/acres.	
Comments or Additional Information:		
· · · · · · · · · · · · · · · · · · ·		
 Rev. 6/2006	,	

OWNERS:

Land Tejas Spring Trails, Ltd.

Address: 2450 Fondren, Suite 210

Houston, Texas Zip: 77063 Phone: 713 783-6702

Conroe Independent School District

Address: c/o Land Tejas Spring Trails, Ltd.

2450 Fondren, Suite 210

Houston, Texas Zip: 77063 Phone: 713 783-6702

RPM4M Ventures, LP

Address: 1 Waterway Court, No. 2-C

The Woodlands, Texas Zip: 77380 Phone: 832 375-2543

HCD07-2ZB

TO:Mayor via City Secretary REQU	EST FOR COUNCIL ACTION	AMF	NDMENT OF	RDINANCI	E 2006-0449
SUBJECT: Ordinance approving first amend Center, Inc. to allocate additional funds	ment to agreement with Village Le		Category #	Page 1 of 1	Agenda Item # 21
FROM (Department or other point of original Richard Celli, Director	n):		ation Date	Agenda I	
Housing and Community Development DIRECTOR'S SIGNATURE:	7	3/29/20 Counci	l District affec	ted: "E"	PR 0 4 2007
	ld Sampley, Assistant Director 368-8458			on of prior dinance 20 ay 10, 2006	06-0449
RECOMMENDATION: (Summary) Adopt Village Learning Center, Inc. to allocate additi		ent to ag	reement between		
Amount of Funding: \$300,000 (Previous funding - \$5	500,000)			F&A Bu	idget:
	neral Fund [X] Grant Fund ment Block Grant Fund (5000)	nd [] Enterprise	Fund [Other
SPECIFIC EXPLANATION:					
The Housing and Community Development Village Learning Center, Inc. to provide additional Community Development					
In May 2006, the Village Learning Center, In 3819 Plum Valley, Kingwood, Texas. This 7 Inc. The renovated facility will be used to pr Renovations will comply with ADA regulation efficient features.	,800 SF facility was purchased by rovide social services to low to mo	a third poderate-in	party and donat scome children	ed to Villa and adults	ge Learning Center, with special needs.
In 2005 the construction estimate for the proje now estimated to cost over \$800,000, based on		t scope o	of work has rem	ained the s	ame, construction is
Proposed Changes:		14	٠		
 Allocate an additional \$300,000 to co Amend contract provisions to allow re 				ency to pay	in advance
The Village Learning Center, Inc., a 501©3 no adults with developmental and physical disabil		1 2000 to	provide progra	ıms and ser	vices to young
The Housing and Community Development Coconsideration.	ommittee reviewed this item on 03/0	01/2007	and recommend	led it for fa	vorable
cc: City Attorney City Secretary Finance and Administration Mayor's Office		ξ· .			
	REQUIRED AUTHORIZAT	ION			NOT
F&A Director:	Other Authorization		Other A	uthorizatio	

TO: Mayor via City Secretary REQUEST FOR COUNCI	LACTION A	CO OT	1-14
TO: Mayor via City Secretary REQUEST FOR COUNCI SUBJECT: An Ordinance Authorizing the Execution of a First Contro Amendment Between the City of Houston and AIDS Coalition of Co	act Categor	y Page A	genda Item
Texas, Inc. for a HOPWA Emergency Housing Assistance Program		1012 11	720
FROM (Department or other point of origin):	Origination Date	Agenda Date	e
Richard S. Celli, Director	03/12/07	1	
Housing and Community Development Department		METER	0 4 2007
DIRECTOR'S SIGNATURE:	Council District NA	affected:	
For additional information contact: Dena Gray		ication of prior a	uthorizing
Phone : 713.868.8335	Council action:	VE 100 O II	
	01/2	5/06 Ordinance	No. 2006-0079
RECOMMENDATION: (Summary)	t		
Approval of an ordinance authorizing the execution of a First Contr AIDS Coalition of Coastal Texas, Inc. to provide additional funding Based Rental Assistance and Short-Term Rent, Mortgage, and Opportunities for Persons with AIDS ("HOPWA") Program.	for the administrati	on and operation	n of a "Tenant
Amount of Funding:		F&A Budge	t:
\$384,999 HOPWA Grant		71	A 1
SOURCE OF FUNDING [] General Fund [x] Gra	nt Fund f] Enterprise Ful	l N
[] Other (Specify) Grant Fund (5000) SPECIFIC EXPLANATION:		1 Enterprise Full	
The Housing and Community Development Department ("HCDD") rebetween the City of Houston ("City") and AIDS Coalition of Coal organization's administrative and emergency housing assistance of Coastal will provide supportive services and direct emergency find HIV/AIDS who are presently on a HUD Section 8 waiting list, as well to lost employment, long-term hospitalization/illness and similar circles.	stal Texas, Inc. ("A posts associated with ancial housing ass as those who are at	AIDS Coastal") h its HIV/AIDS p sistance to pers	to finance the program. AIDS ons living with
By passage of Ordinance No. 2006-0079, on January 25, 2006, City C the City of Houston and AIDS Coalition of Coastal Texas, Inc., which properties to a mount of \$186,500. HCDD extended the contract to April 1, 2007, pur AIDS Coastal now desires to amend the contract with the City to proving and extend the term of performance to April 1, 2008.	ovided funding for t ing of the contract p rsuant to Article II, Ti	he administratior rovided for progr ime of Performan	n and operation am costs in the ce, Section 2.3
AIDS Coastal is located in the city of Galveston, Texas. Prior to its Hereceived housing assistance funds under the Texas Department of Figrant for nine years. However, in 2005, the City of Houston was assicunties as part of its Eligible Metropolitan Statistical Area (EMSA) EMSA for the HOPWA Program now consists of Austin, Brazoria, Montgomery, San Jacinto and Waller Counties.	lealth/ Galveston C gned the responsib for its HOPWA Pr	ounty Health Dis oility for Galvesto rogram. The Cit	strict's HOPWA on and Brazoria ty of Houston's
REQUIRED AUTHORIZA	TION		
F&A Director: Other Authorization:	····	er Authorization:	

Date 03/12/07

Subject: An Ordinance Authorizing the Execution of a First Contract Amendment Between the City of Houston and AIDS Coalition of Coastal Texas, Inc. for a HOPWA Emergency Housing Assistance Program.

Originator's Initials Page <u>2</u> of 2_

AIDS Coastal has served approximately sixty (60) households (individuals with HIV/AIDS and their family members), to-date, under the current contract with the City. General services have included case management, nutritional services, client advocacy, and housing assistance. The agency is requesting additional funding to provide: (1) tenant-based rental assistance and supportive services at forty (40) scattered-site units, and (2) short-term rent, mortgage, and utility assistance and supportive services at fifty-six (56) scattered-site units for low-income, HIV/AIDS infected individuals and their families.

The tenant-based rental assistance program will provide approximately \$400/month to clients in long-term rental situations. This assistance will be available each month for a 12-month period, at the end of which the client must requalify for the program.

The short-term rent, mortgage and utility assistance program will be provided to clients facing loss of housing and/or utilities due to a temporary emergency situation. According to HOPWA regulations, an agency can provide up to 21 weeks of assistance to an individual in any 52-week period.

This contract will provide funding for the following HOPWA activities during the next 12-month period.

Total Funds and Services:

\$384,999

Number of Persons Served:

96 clients and family members

Category of Persons:

Low-income individuals living with HIV/AIDS

Services Provided	Amounts
Administration	\$23,906.00
Supportive Services	\$53,994.00
Tenant-Based Rental Assistance	\$224,669.00
Short-term Rent, Mortgage and Utility Assistance	\$82,430.00
Total	\$384,999.00

This project was reviewed by the Housing and Community Development Committee on February 22, 2007, and was recommended for Council Action.

RC:ab

C:

City Secretary
Finance and Administration
Legal Department
Mayor's Office

TO: Mayor via City Secretary

REQUEST FOR COUNCIL ACTION

HCU 07-82

07-Builder CDC SUBJECT: An Ordinance authorizing a Second Amendment to a Category Page Agenda Item Contract between the City of Houston and Builders' Community 1 of 2 Development Corporation. FROM (Department or other point of origin): **Origination Date** Agenda Date Richard S. Celli, Director 3/20/07 Housing and Community Development Department APR 0 4 2007 DIRECTOR'S SIGNATURE: Council District affected: "B" Johnson For additional information contact: Donald H. Sampley Date and identification of prior authorizing Phone: 713-868-8458 Council action: Ord. # 04-1073 Ord. # 04-1148 FC56419 RECOMMENDATION: (Summary) The Department recommends approval of an Ordinance authorizing a Second Amendment to a Contract between the City of Houston and Builders' Community Development Corporation to release the current restriction ratio of 300 affordable lots to 75 market lots on all the Leland Woods Subdivision remaining singlefamily residential lots. At the builder's discretion, any number of lots may be sold to market or affordable buyers. **Amount of Funding:** F&A Budget: No Additional Funds **SOURCE OF FUNDING** [] General Fund [] Grant Fund [] Enterprise Fund [X] Other (Specify) TIRZ SPECIFIC EXPLANATION: Of the total three hundred and seventy-five (375) Leland Woods Subdivision lots, three hundred (300) lots, are currently restricted for use as affordable housing, for homes that do not exceed the latest available median sales price as published by the Real Estate Center at Texas A&M University. The remaining seventy-five (75) lots currently can exceed these sales prices in order to insure a more diverse neighborhood. Currently, all affordable homes are to be sold to families and individuals whose annual incomes do not exceed eighty percent (80%) of the median income in the area as determined by the U. S. Department of Housing and Urban Development ("HUD"). According to Builders' Community Development Corporation ("Builders' CDC"), the availability of affordable home buyers are now too small in the Leland Woods Subdivision market area who can qualify for financing the purchase of a home. Builders' CDC has requested The City of Houston to cancel the current 375 total lot restricted ratio of 300 affordable to 75 market lot sales. By canceling the current affordable to market buyer ratio, now in place, their builders can price the homes at a \$5,000 discount for those buyers qualifying at 80% area median income and the homes sold to a buyer above 80% area median income, \$5,000 will be repaid to the City at time of closing the sale. It will be Builders' CDC sole digression to sale homes to market home buyers or affordable home buyers. NOT **REQUIRED AUTHORIZATION** F&A Director: Other Authorization: Other Authorization:

Date
3/20/07

Subject: An Ordinance authorizing an Second Amendment to a Contract between the City of Houston and Builders' Community
Development Corporation.

Page
2 of 2

The uses and sources of funds are as follows:

USE OF FUNDS:

 Land Acquisition:
 \$ 1,082,340

 Phase I Development Costs:
 1,860,656

 Soft Costs:
 745,650

 Total
 \$ 3,688,646

SOURCE OF FUNDS:

 City of Houston Grant
 \$ 1,500,000

 North Houston Bank
 2,188,646

 Total
 \$ 3,688,646

The project is anticipated to provide a wide range of economic benefits to the North Forest community and the City. New sales opportunities and increased revenues will be available to the surrounding businesses. Because of the presence of new residents, the development is expected to stimulate retail markets in the area.

In November 2004, the Leland Woods Subdivision City funding was reviewed and approved by Council.

On March 1, 2007, the Housing and Community Development Committee reviewed this item and voted to forward it for full Council consideration with recommendation.

This project is consistent with the City's Consolidated Plan to provide Affordable Housing for Low to Moderate Income Families. The Department recommends approval of a Second Amendment to the Contract between the City and Builders' Community Development Corporation.

DS:DB

cc: Finance and Administration Legal Department City Secretary Mayor's Office

Category #	Page 1 of 2 Agenda Date	Agenda Iten
	Agenda Date	
. 2007		
,	APR 0	4 2007
t(s) affected	All	
ification of page 5. February 28. Sheet	orior authorizing, 2007 Ordinan	ng nce # 07-0271
s Service A	Agreement w	rith
Agreement	F & A Buc	dget
- \$2,500,00	00.00	
	\$2,500,00 uary 28, 2	1

Two agreements are being recommended, i.e., a Wireless Broadband Network License Agreement and a Wireless Services Agreement (city government's use of the network).

Broadband Network License

This agreement provides the terms that will obligate the City and Earthlink over the initial 10 year term and two five year renewal periods consistent with the term sheet approved by Council on February 28, 2007. The agreement provides authorization for use of the public rights of way, including a master lease for City property, describes the network undertaking to be required, provides compensation to the City, outlines an implementation plan, and includes assignment, termination, remedies and insurance provisions.

Coverage requirements and measurement metrics as well as specific acceptance testing processes have been delineated in the License Agreement. In addition, network performance and related service levels, which will be periodically tested by the City, have been specified in the License Agreement.

Payments to the City, i.e., 3% of subscriber revenue, MWBE participation, low-income accounts, a 24 month build out plan secured by a \$5 million letter of credit, and free public access for up to 5% of the City's geographic areas have all been included consistent with the term sheet.

Wireless Services

This agreement specifies the rates and minimum obligations for the city government's use of the network. The basic rate for a city government user is \$120 per year compared to \$540 per year for comparable connectivity through a commercial carrier. Currently mobile computing by civilian city field workers is limited to building inspectors, restaurant inspectors and Blackberry users. The field inspectors have seen a significant increase in productivity in the past few years by entering inspection reports wirelessly, thus limiting travel and office time. It is anticipated that other civilian inspectors as well as maintenance crews will use the Wi-Fi connectivity to realize similar productivity improvements.

	REQUIRED AUTHORIZA	ATION	NOT
F&A Director:	Other Authorization:	Other Authorization:	

Date: 3/20/07	Subject: Term Sheet relating to a Definitive Agreement for the private financing and management of a Citywide Wireless Network	Originator's Initials RL	Page 2 of 2
------------------	--	--------------------------------	-------------

Public Safety responders have limited mobile computing in police and fire/EMS vehicles. With the advent of this wireless network across the City, efforts will be made to provide photography, video, maps, and building plans for these mission critical responders as well as "office in the vehicle" concepts.

During the two year build out period, the City's IT organizations will begin to develop the wireless applications to achieve productivity increases by field and mobile workers. The Services Agreement includes an "anchor tenant" obligation for the City to purchase a minimum of \$500,000 of wireless services per year for the first five years after completion of the network build out. There are special service and change order provisions, given the term of the agreement (potentially 20 years) and the likelihood that wireless products/services will evolve overtime. These provisions will be subject to the maximum spending cap approved by City Council, i.e., initially \$2.5 million, that can be increased by City Council. The appropriation for the purchase of these wireless services will be included in budgets, potentially in FY08 and more likely in FY09, as approved by City Council.

Conclusion

With approval of these two agreements, Houston will be positioned to have the largest Wi-Fi deployment in North America and to benefit by improving City employees productivity, providing broadband consumers additional choices and bridging the digital divide for low-income communities.

Attachment: RCA related to Council Consideration of a Term Sheet between the City and EarthLink for a privately financed and managed Wireless Broadband Network.

TO: Mayor via City Secretary

REQUEST FOR COUNCIL ACTION

	SUBJECT: An ordinance to incr the law firm of Zummo & Midkiff, L. defense of the City's sexually orien	_	g to the	Category #	Page 1 of 1	Agenda Item #
	FROM (Department or other point of original	n):	Orig	ination Date 03/13/07	Agenda l	Date
	Legal Depa	artment				R 0 4 2007
,	DIRECTOR'S SIGNATURE:	10/	Cou	ncil District affe	cted:	
b	arkers H.	Wichel			N/A	
	For additional information contact: Phone:	Don Cheathan (713) 437-6738	Cou	and identificati ncil action: 5/14/ 097; 9/14/05-Ord 2	97–Ord 97-5	43; 11/24/98–Ord
	RECOMMENDATION: (Summary) That City Council approve an ordina Zummo & Midkiff, L.L.P. to continue provide additional legal services in	e the City's defense against o	hallenge	es to the SOE	3 ordinan	
	Amount of Funding: \$175,000 in additional funding requ 1004 (200,000 initial contract amou		lget:			
r	SOURCE OF FUNDING:	[] General Fund [] Gr	ant Fund	[] E	nterprise F	und
	[] Other (Specify) Property & Cast	ualty Fund				
	The City Attorney recommends that contract with Zummo & Midkiff, L.L.P. (Council approved the contract to provid amendments to sexually oriented busin To date, the City has successfully defethe continued rendition of legal service ordinance. It is anticipated that those emergency proceedings in the 5 th Circuit arguments in the 5 th Circuit and a response in the absence of a stay of such enforcements. The additional funding sough judgment legal services already rendered ordinance. The City Attorney requests Council to	Formerly Zummo & Schirrmeist e legal services in connection will ess regulations adopted in Ordinended the SOB ordinance agains all of the District Court's ruling to est by our outside counsel to deservices will include post-trial not, the preparation of exhibits for a conse to an anticipated Petition for expanded and stepped-up enforcement by either the District Court by the proposed ordinance will ad and future and anticipated expended.	er) to proth multiple nance No at all chall the 5th Cefend the notions appeal and rement prother to the cover the enses in	vide for addition e state and feet 97-75. enges, including ircuit Court of A City's success and hearings in the review of the ircuit of the U.S. Sugram of the organ of the organ of the organ aforesaid expection with	onal funding deral lawsung the 1,500 Appeals who still defend the trial eviden fupreme Condinance, proving will entail enses which enforcements.	g. In 1997, City lits arising from 0' distance rule. hich will require se of the SOB court, potential ce, briefing and ourt. pending appeal additional legal ch include postnent of the SOB
1	K:\RCA\RDC3323.WPD					
	Revised March 30, 2007 (12:18pm)	REQUIRED AUTHORIZAT	TON		***************************************	NAT
	F&A Director:	Other Authorization:	1011	Other Author	ization:	NOT
ĺ						

	TO. Managia City Court	REQUEST FOR COUNCIL	ACTION	Ţ		R
	TO: Mayor via City Secretary Subject: Ordinance approving a rever Melrose Golf Course	nue contract for the operation	of	Category #	Page 1 of 1	Agenda Item
	FROM (Department or other point of original Houston Parks and Recreation Department or other point of original Houston Parks and Recreation Department or other point of original Houston Parks and Recreation Department or other point of original Houston Parks and Recreation Department or other point of original Houston Parks and Recreation Department or other point of original Houston Parks and Recreation Department or other point of original Houston Parks and Recreation Department or other point of original Houston Parks and Recreation Department or other point of original Houston Parks and Recreation Department or other point of original Houston Parks and Recreation Department or other point of original Houston Parks and Recreation Department or other point of original Houston Parks and Recreation Department or other point of the Parks and Recreation Department or other point of the Parks and Recreation Department or other point of the Parks and Recreation Department or other point of the Parks and Recreation Department or other point of the Parks and Recreation Department or other point of the Parks and Recreation Department or other point of the Parks and Recreation Department or other point of the Parks and Recreation Department or other point of the Parks and Recreation Department or other point of the Parks and Recreation Department or other point of the Parks and Recreation Department or other point of the Parks and Recreation Department or other point of the Parks and Recreation Department or other point of the Parks and Recreation Department or other point of the Parks and Recreation Department or other point of the Parks and Recreation Department or other point of the Parks and Recreation Department or other point of the Parks and Recreation Department of the Parks and Re			tion Date:	Agenda Date	R 0 4 2007
Z,	Joe Turner, Director			District(s) at	ffected: B	
	For additional information contact: Free	d Buehler, 713-867-0386 f Krause, 713-845-8075	Council	Action:	on of prior author	
	RECOMMENDATION: (Summary): Adopt an ordinance approving a revery ears with no more than two (2) successions.	-		ose Golf Co	urse for a perio	d of eight (8)
	Amount of Funding: REVENUE				F&A Budge	et:
	Walton Golf Management for the ope two (2) successive two-year renewal of Walton Golf Management has been approved assignment of the previous Walton's performance as well as all revenue potential, but the facility pro- provided excellent service to Melrose Under the proposed new contract Wa	options with the current concerns successfully managing and contract on August 22, 2006 ternative management option ovides an important communication patrons and would best serve	operating Over its Melro the mana	mg Melrose the past 6 rose is a sm rce. HPAR agement nee	olf Managements Golf Course months HPARI all par-3 cours D concluded the	since Council O has reviewed se with limited nat Walton has ue course.
	incorporate a First Tee "North" yout be required to remit to the City 5% of The contract also requires that Walton four (4) years. These will include pic laser-measured distances, new portion approximately \$7,000 as the 5% reve \$138,711. A monthly revenue breakded contract terms.	h golf program at no charge of its monthly gross revenue gen in perform capital improvement ket fence replacement, new of in of chair link fence and impro- tance payment to the City on a	to the panerated buts valued course strong to the c	rticipants. Vy all classifil at a minim reet sign, yas to the enclesses based	Walton Golf Macations of good um of \$28,000 ardage signs on losed patio. Hild d on FY '06 gr	anagement will als and services. within the first a each tee with PARD projects coss revenue of
H	The prior contract that was assigned to limited revenue potential that led to o and motivated concessionaire who wa	perating losses. The City nov nts to continue to operate Me	w has an Irose Go	opportunity If Course fo	to work with a the benefit of	an experienced
-		REQUIRED AUTHORIZA				
-	F&A Director:	Other Authorization:	111011	Other Aut	horization:	
1						

	M	elrose Revenu FY06	e	
Month		Gross Sales	Comm	ission Paid
July	\$	11,973	\$	958
August		10,700		856
September		9,341		747
October		13,574		1,086
November		12,682		1,015
December		11,010		881
January		11,937		955
February		7,559		605
March		13,581		1,087
April		15,893		1,271
May		10,762		861
June		9,700		776
Total	\$	138,711	\$	11,097

Melrose Contract Comparison

- Contract with prior vendor that was assigned to Walton was for 10 years with two 5-year options, both of which were exercised.
 - New contract is for 8 years, with two 2-year options, which is in line with more recent contracts.
- Prior contract called for no payments to the City for the first three years, followed by initial percentage payments of 5.5% of green fees and range fees only. Future years of the contract called for escalating fees based on total gross revenue. Final five years were 8% of gross.
 - New contract calls for a flat percentage payment of 5% of gross per month. This is more in line with recent golf course management contract renewals that have reduced but fixed payments.
- Both Contracts call for capital improvements. Old contract called for \$66,000 in improvements, with variable-completition requirements.
- New contract calls for a minimum value of \$28,000 in improvements over the first 4 years of the term. Improvements include: picket fence replacement, a new course street sign, yardage signs on each tee with laser measured distances, new portion of chain link perimeter fence, and improvement to and air conditioning of the enclosed patio. All proposed improvements must be approved by the Director.
- New contract calls for use of facility by the HPARD's First Tee program at no charge to the City or participants.
- New contract establishes specific maintenance standards, such as fertilizer requirements, mowing frequency and heights, and weed control that are enforceable. Previous contract had out-of-date standards that are not consistent with modern maintenance practices and were not enforceable. The Director's directive was to ensure we have an enforceable contract, which it is. The result will be better turf conditions and maintenance of the City's prime asset, the land.
- New contract has the City's current insurance, indemnification, drug detection deterrence and conflict of interest reporting requirements.

TO: Mayor via City Secretary		~~~~~~~~~~~~~~~~~~~~~~~~~~~~~~~~~~~~~			
TER: IVIAVOE VIA UNIV Secretary	REQUEST FOR COUNC	CIL ACTION		DC A	∆# 7258
Subject: Approve an Amending Ordin Authority for Contract No. C56710 for Services for Various Departments LC-N-0734-039-20518-A1			Category #	Page 1 of 2	Agenda Item
FROM (Department or other point of orig	gin):	Origination I	ate	Agenda Date	
Calvin D. Wells		9			
City Purchasing Agent		April 04	, 2007		
Finance and Administration Departm	ent			AP	R 0 4 2007
DIRECTOR'S SIGNATURE		Council Distr	ict(s) affected		
For additional information contact:		All			
	one: (713) 837-9521	Council Action		orior authorizi	ng
	one: (713) 247-1735			7, Passed 2/	16/2005
RECOMMENDATION: (Summary)	one. (710) 247-1700	O.u. 14	0. 2000 010	7,1 45504 27	10/2000
Approve an amending ordinance to e of Houston and the Harris County De storage and retrieval services for var	epartment of Education	from \$206,00	0.00 to \$2,5	28,169.08 fo	r record
Spending Authority Increase: \$2,322	2 160 08			F & A Budge	t
opending Authority increase: \$2,322	2, 109.00			T	
\$ 78,000.00 Water & Sewer System\$ 50,000.00 Federal Government		~ <i>,</i>			
\$2,322,169.08	erant rana (eeee)				
\$2,322,169.08 SPECIFIC EXPLANATION: The City Purchasing Agent recomme spending authority for Contract No. of Education (HCDE) from \$206,000 departments.	ends that City Council C56710 between the Ci	ty of Houston	n and the H	arris County	Department
SPECIFIC EXPLANATION: The City Purchasing Agent recomme spending authority for Contract No. of Education (HCDE) from \$206,000	ends that City Council C56710 between the Ci.00 to \$2,528,169.08 fo ary 16, 2005, by Ordinand, for a total ten-year totaled \$194,322.39. Se of approximately 192 storage and associated oximately 10% to 20% ract/facility, the City wi	nce No. 2005 term, in an a The addition, 000 cubic fe d services ar lower than that Il realize a	n and the Hage and retri 5-0137 for a amount not nal spending et (160,000 e the same e current co yearly cost	one-year ter to exceed \$ g authority is boxes) of re as the origiontract. By cosaving of ap	Departments for various m, with nine 206,000.00. s needed to cords to the nal contractionsolidating proximately
SPECIFIC EXPLANATION: The City Purchasing Agent recommon spending authority for Contract No. of Education (HCDE) from \$206,000 departments. This contract was awarded on Februa automatic one-year options to exter Expenditures as of March 12, 2007 transfer the storage and maintenance HCDE contract. The rates for the agreement with HCDE, and are appraall the City's records into one cont \$81,000.00. The City Purchasing Agents in the common specific processes and the contract.	ends that City Council C56710 between the Ci.00 to \$2,528,169.08 for any 16, 2005, by Ordinand, for a total ten-year totaled \$194,322.39. The of approximately 192 storage and associated toximately 10% to 20% tract/facility, the City with th	nce No. 2008 term, in an a The addition, 000 cubic fed services ar lower than the Il realize a y contract at ar labor, mate and destruction d Security for of Education	n and the Hage and retri- 5-0137 for a amount not hal spending et (160,000 e the same e current co rearly cost ny time upor rials, equipron services n requirement the secure requires its	one-year ter to exceed \$ g authority is boxes) of re as the origi ontract. By c saving of ap 120-days w ment, transpe for all City D ents of sensi and fire-proces employees	Departments for various m, with nine 206,000.00. In the cords to the cords to the cords to the cords in the consolidating proximately written notice cortation and epartments. It ive security of protection to undergo
SPECIFIC EXPLANATION: The City Purchasing Agent recommon spending authority for Contract No. of Education (HCDE) from \$206,000 departments. This contract was awarded on Februal automatic one-year options to exter Expenditures as of March 12, 2007 transfer the storage and maintenance HCDE contract. The rates for the agreement with HCDE, and are apprall the City's records into one cont \$81,000.00. The City Purchasing Age to the contractor. The scope of work requires HCDE supervision necessary to provide recommon the transfer of the Harris County Department of Enformation as defined by the U.S. Do of tape rotation services. The Harris criminal history background checks the services of the transfer of the Harris County Department of Enformation as defined by the U.S. Do of tape rotation services. The Harris criminal history background checks the services of the transfer of the transf	ends that City Council C56710 between the Ci.00 to \$2,528,169.08 for any 16, 2005, by Ordinand, for a total ten-year totaled \$194,322.39. The of approximately 192 storage and associated toximately 10% to 20% tract/facility, the City with th	nce No. 2005 term, in an a The addition, 000 cubic fe d services ar lower than th Il realize a y contract at ar labor, mate and destruction the protection of Education et by the U.S	n and the Hage and retri- 5-0137 for a amount not hal spending et (160,000 e the same e current co rearly cost ny time upor rials, equipron services n requirement the secure requires its	one-year ter to exceed \$ g authority is boxes) of re as the origi ontract. By c saving of ap 120-days w ment, transpe for all City D ents of sensi and fire-proces employees	Departments for various m, with nine 206,000.00. In the cords to the cords to the cords to the cords in the consolidating proximately written notice cortation and epartments. It ive security of protection to undergo

Date: 4/4/2007	Subject: Approve an Amending Ordinance to Establish the Spending Authority for Contract No. C56710 for Record Storage and Retrieval Services for Various Departments LC-N-0734-039-20518-A1	Originator's Initials DP	Page 2 of 2
----------------	---	--------------------------------	-------------

This recommendation is made pursuant to Chapter 791 of the Texas Local Government Code for exempt procurements.

Buyer: David Petersen

Estimated Spending Authority					
DEPARTMENT	FY 2007	OUT YEARS	TOTAL		
Building Services	\$3,500.00	\$31,500.00	\$35,000.00		
Municipal Courts	\$10,500.00	\$94,500.00	\$105,000.00		
Planning and Development	\$700.00	\$6,500.00	\$7,200.00		
Controllers	\$23,100.00	\$207,900.00	\$231,000.00		
Houston Public Library	\$2,500.00	\$22,500.00	\$25,000.00		
F&A	\$30,300.00	\$163,650.00	\$193,950.00		
Convention & Entertainment Facilities	\$3,281.00	\$13,124.00	\$16,405.00		
Health & Human Services	\$25,000.00	\$100,000.00	\$125,000.00		
AAD	\$3,500.00	\$14,000.00	\$17,500.00		
HR	\$23,583.00	\$112,081.00	\$135,664.00		
HPD	\$200,000.00	\$800,000.00	\$1,000,000.00		
H&CD	\$2,500.00	\$47,500.00	\$50,000.00		
HAS	\$57,353.00	\$195,995.00	\$253,348.00		
Parks & Recreation	\$947.28	\$33,154.80	\$34,102.08		
Solid Waste Management	\$1,500.00	\$13,500.00	\$15,000.00		
Public Works & Engineering	\$19,500.00	\$58,500.00	\$78,000.00		
Grand Total	\$407,764.28	\$1,914,404.80	\$2,322,169.08		

TO: Mayor via City Secretary

REQUEST FOR COUNCIL ACTION

10. Wayor via city decretary Regulari on occitoic				
SUBJECT: Professional Consulting Services Contract with CH2M Hil for the preparation of an Environmental Impact Statement (EIS) for Will Hobby Airport; Project No. 579; WBS# A-000540-0001-3-01.		Category #9	Page 1 of 2	Agenda Item # 28
FROM (Department or other point of origin):	Origina	tion Date	Agenda	Date
Houston Airport System		2, 2007	APR	0 4 2007
DIRECTOR'S SIGNATURE: Kae	Council	District affe d I	eted:	
For additional information contact: Eric R. Potts Phone: 281/233-1999 Kent R. McLemore 281/233-1973	Council	d identification action:	on of prior	authorizing
AMOUNT & SOURCE OF FUNDING:	Prior ap	propriations:		
CIP A-0540.03.02 \$1,118,547.00 HAS-Consolidated 2001 Non AMT Construction (8202)	1	V/A		
RECOMMENDATION: (Summary)				

SPECIFIC EXPLANATION:

necessary funds to finance the cost of these services.

A Professional Consulting Services Contract has been prepared with CH2M Hill, Inc. for the preparation of an Environmental Impact Statement (EIS) for William P. Hobby Airport (HOU). CH2M Hill, Inc. will assist the Federal Aviation Administration (FAA) and the Houston Airport System (HAS) in identifying a long-term development program that will optimize the balance of cost, operational efficiency and environmental considerations. These services will include data collection, aviation activity forecasts update, review of planning assumptions, airfield planning and operational assumptions, airport planning and land use, surface transportation access, public meetings and other activities related to the research, development, coordination and preparation of the EIS.

Enact an ordinance to approve a Professional Consulting Services Contract with CH2M Hill, Inc. and appropriate the

The HOU EIS is a three-phase study:

Phase I - Develop a Preliminary Scope of Services and an Aviation Forecast.

Phase II - Develop the Final Scope of Services and produce an EIS.

Phase III - Secure a Record of Decision (ROD) from the FAA.

The initial appropriation of \$1,118,547.00 is for Phase I services. The scope of services for Phases II and III is contingent upon the outcome of Phase I, which involves several specialized studies, including computer modeling. Therefore, an additional appropriation request for Phases II and III will be submitted at a future date.

	REQUIRED AUTHORIZATION		
F&A Budget: 7530-0100403-00	Other Authorization:	Other Authorization:	

Date	Subject: Professional Consulting Services Contract with CH2M Hill, Inc. for the preparation of an Environmental Impact Statement (EIS) for William P. Hobby Airport; Project No. 579;	Originator's	Page
March 12, 2007		Initials	2 of 2
	WBS# A-000540-0001-3-01.	CO	2 01 2

DBE Participation:

The Disadvantaged Business Enterprise (DBE) goal for this project is twenty-four percent (24.0%) and will be met by the following certified firms:

			% of
Firm	Type of Work	Amount	Contract
ESC Polytech Consultants, Inc.	Planning Services	\$ 96,195.05	8.60 %
Roberta F. Burroughs & Associates	Planning, Economic Impact Analysis	\$ 51,453.17	4.60 %
Community Awareness Services	Required Public Meetings		
	(Conducted Per FAA Regulations)	\$ 50,334.62	4.50 %
Lopez Garcia Group, Inc.	Aerial Mapping and Surveying	\$ 97,313.59	<u>8.70</u> %
	Total	\$295,296.43	26.40 %

This project may be eligible for federal funding through the FAA's AIP program (AIP No. 3-48-0111-XX). It is also eligible for Passenger Facility Charge (PFC) Funding. Appropriate fund source adjustments will be made in the future if additional AIP or PFC funding becomes available.

RMV: ERP: KRM: CAO: JDW

Attachments

cc:	Ms Marty Stein	Mr. Adil Godiwalla
	Mr. Anthony W. Hall, Jr.	Dr. Kent R. McLemore
	Mr. Arturo G Michel	Mr. Frank Crouch
	Ms. Velma Laws	Mr. John S. Kahl
	Mr. Richard M. Vacar	Mr. Dara N. Umrigar
	Ms. Sara S. Culbreth	Ms. Janice D. Woods
	Mr. Dave Arthur	Ms. Carolyn A. Walker
	Ms. Kathy Elek	Mr. Richard Fernandez
	Ms. Ellen Erenbaum	Mr. J. Goodwille Pierre
	Mr. Eric R. Potts	

TO: Mayor via City Secretary REQUEST FOR COUNCIL ACTION **Professional Services Contract** SUBJECT: Page Agenda English + Associates Architects, Inc. 1 of 2 Item Kendall Neighborhood Library Replacement WBS E-000094-0001-3 FROM (Department or other point of origin): **Origination Date** Agenda Date APR 0 4 2007 3-28-07 **Building Services Department DIRECTOR'S SIGNATURE**; Council District(s) affected: G lssa Z. Dadoush, P. E. 🟒 For additional information contact: Date and identification of prior authorizing Jacquelyn L. Nisby Phone: 713-247-1814 Council action: **RECOMMENDATION:** Approve and authorize a Professional Services Contract and appropriate funds for the **Amount and Source of Funding:** F&A Budget: \$ 99,715.00 Public Library Consolidated Fund (4507) SPECIFIC EXPLANATION: The Building Services Department (BSD) recommends that City Council approve a Professional Services Contract with English + Associates Architects, Inc. to provide programming services for replacement of the Kendall Neighborhood Library on a new site. On August 11 and August 23, 2006, BSD advertised a Request for Qualifications (RFQ) for three design projects for the FY07 Library Program. The RFQ contained selection criteria that ranked respondents on experience, technical approach, and quality assurance program. The Statements of Qualifications were due on September 11, 2006 and twenty-one firms responded. BSD formed a selection committee comprised of representatives from the Houston Public Library and Building Services Department to evaluate the respondents. The selection committee short-listed six firms based on the advertised criteria. These firms were interviewed and the following top three firms were selected and assigned projects that best fit their qualifications: English + Associates Architects, Inc., mArchitects, and James Ray Architects. PROJECT LOCATION: 609 N. Eldridge Parkway (488G) PROJECT DESCRIPTION AND SCOPE: The consultant will study various square footage scenarios and analyze building configurations to determine the optimal building size for the site and the needs of the community, including appropriate space for landscaping and pedestrian areas. The scope of work includes gathering site and library data, and conceptual site feasibility studies with estimated operating and construction costs. **REQUIRED AUTHORIZATION CUIC ID # 25WTH28** Other Authorization: Other Authorization: Kndy Hegu

Rhea Brown Lawson, PhD., Director

Houston Public Library

Wendy Teas Heger, AIA

Building Services Department

Chief of Design & Construction Division

Date

SUBJECT: Professional Services Contract
English + Associates Architects, Inc.
Kendall Neighborhood Library Replacement
WBS E-000094-0001-3

Page
2 of 2
CPR

SCOPE OF CONTRACT AND FEE: The contract provides for a Programming Services Fee to be paid as a lump sum and certain Additional Services to be paid on a reimbursable basis.

FUNDING SUMMARY:

\$ 72,000.00 Programming Services
\$ 26,000.00 Additional Services and Reimbursable Expenses
\$ 98,000.00 Total Contract Services
\$ 1,715.00 Civic Art (1.75%)

\$ 99,715.00 Total Funding

MWBE PARTICIPATION: Due to the limited scope of work, Affirmative Action has approved a 0% M/WBE goal as described in the attached correspondence.

IZD:WTH:MCP:CPR:JLN:cr

c: Marty Stein Michael Shannon John Middleton Gabriel Mussio File



CITY OF HOUSTON.

Interoffice

Building Services Department

Correspondence

To:

Velma Laws, Director

Affirmative Action and Contract

Compliance

From:

Issa Z. Dadoush, P.E., Director

Date:

January 10, 2007

Subject: Kendall Neighborhood Library

Replacement - MWBE Goal WBS No. E-000094-0001-3

We would like to request the establishment of a 0% goal for the Kendall Neighborhood Library Replacement programming contract with English + Associates Architects, Inc.

Programming Services are pre-design services that are performed primarily by the prime consultant. The possible MWBE participation level for this Programming Contract will produce a negligible MWBE participation based on MWBE availability. We anticipate achieving the 24% MWBE participation under the upcoming FY08 Design Contract with the same firm.

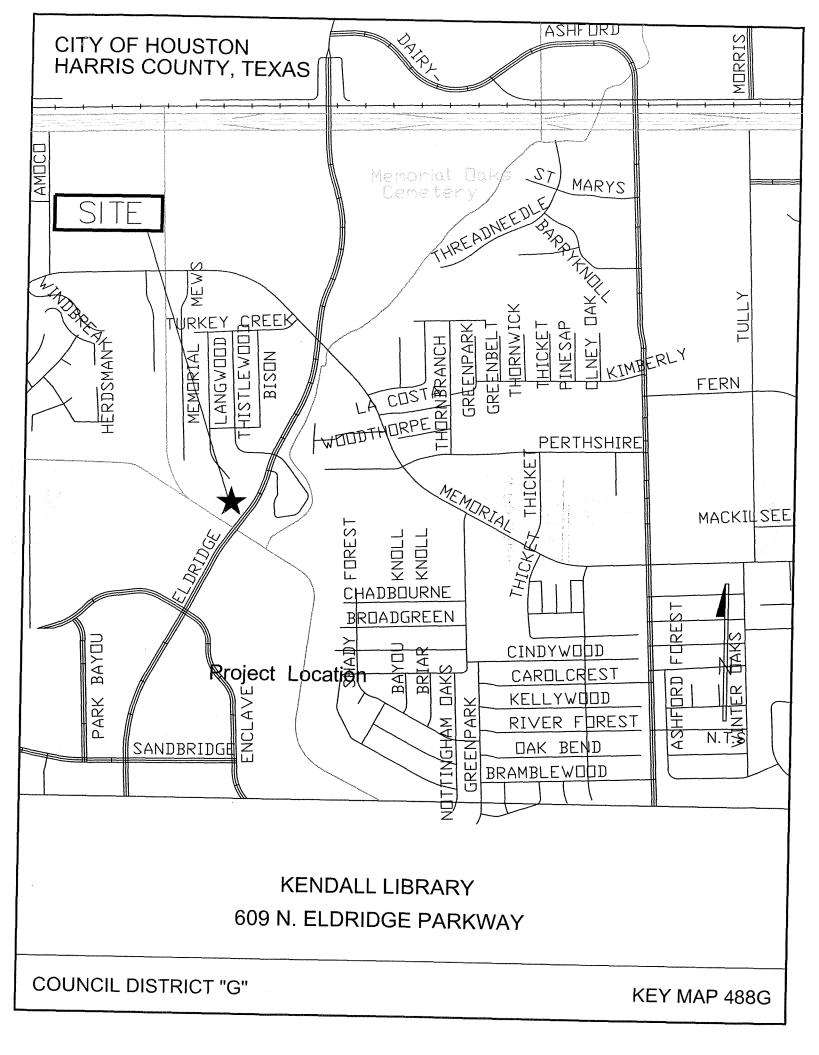
If you have any guestions regarding this information, please call me directly at (713) 247-2157.

READ AND APPROVED:

Velma Laws, Director

Affirmative Action and Contract Compliance

c: Marty Stein, File



*TO: Mayor via City Secretary	REQUEST FOR COU	NCIL A	CTION		
SUBJECT:	-4: of - C:4 C		Category #	Page	Agenda Item
An Ordinance authorizing the exec Agreement between the City of House	•	1	#	1 of 1	#
rigitement between the City of Flour	ton and the City of Galeira				30
FROM (Department or other point of	origin):	_	ition Date	Agenda [Date
Department of Public Works and En	ngineering		29/07		R 0 4 2007
DIRECTOR'S SIGNATURE	11 4 2	Counci	I District affec	ted:	
Michael S. Maraotta D.E. DEE Direct	otor			ALL	
Michael S. Marcotte, P.E., DEE, Director additional information contact:		Date ar	nd identification		authorizing
Phone:	837-0433 (F		l action:	or prior	authorizing
	*				
RECOMMENDATION: (Summary)					
It is recommended that City Council ap			ayor to execute	a Sanitary	Sewer Service
Agreement between the City of Housto	n and the City of Galena Park				
Amount of Funding:				F & A Bu	ıdget:
NO FUNDS REQ	JIRED				
				L	
SOURCE OF FUNDING: [] Ge	eneral Fund [] Gran	t Fund	[] Enterp	rise Fund	
[] Other (Specify)					
SPECIFIC EXPLANATION:					
Request that City Council approve a	Sanitary Sewer Service Agre	eement b	etween the Cit	v of Houst	on (the "City")
and the City of Galena Park ("Gale					
sewer system is located in the vicin	ity of Clinton Drive, Federal	Road, a	nd Hunting Ba	you. This	service area is
currently being treated by the City			nent Plant No	. 2, which	will cease its
operations once it has diverted its wa	stewater effluent to the City.				
The City will provide a maximum of	100 000 gallons per day of x	vastewate	er canacity to G	alena Park	
The City will provide a maximum of	100,000 ganons per day or w	astewate	a capacity to G	iaicha i aik	•
Galena Park's wholesale wastewater	service rate is in accordance	with Cha	apter 47-140 (2) of the Cit	y of Houston's
Code of Ordinances which is current	ly \$3.044 per 1,000 gallons.				
771	17, 1	1 0:	m1, ,, , , , , , , , , , , , , , , , , ,	O	***
The contract defines and limits prohi					
within the Galena Park service are systems. The agreement details the		•			
systems. The agreement details the l	emediai steps Gaiena i ark m	ust take t	o address i & i	problems .	if they occur.
The Department of Public Works and	d Engineering recommends ap	proval o	f the Sanitary S	Sewer Serv	ice Contract
between the City of Houston and the			•		
S:usa\USA\RCA\Galena Park RCA.	ioc				
AFI:JC:VO					
	REQUIRED AUTHORIZ	ATION	20JZC248	}	
F & A Director	Other Authorization:		Other	Authorizat	ion:
	() H les	<u></u>			
	Andrew F. Icken, Deputy D	irector			

F & A 011.A REV. 12/94 7530-0100403-00

BJECT: Untrearyport Plant	ited Water Supply Contract with Ro	nm and Haas Company-	Page 1 of <u>1</u>	Agenda Item #
OM (Departme	nt or other point of origin):	Origination Date	Agenda	Date
artment of Pub	lic Works and Engineering	3/29/07		0 4 2007
ECTOR'S SIGI		Council District		
hael S. Marcotti	e, P.E., D.E.E. fat Mike Mare	- Ato		
additional information Marie Sherida	nation/contact:	Date and identifi Council action	cation of p	rior authorizing
COMMENDATION	ON: (Summary) nce authorizing an Untreated Water	Supply Contract with Roh	m and Haas	s Company-
	ce of Funding: Revenue contract for untreated wa	ter.		
CIFIC EXPLA	NATION:			
City to supply u charge rates fo ently \$0.41232	ompany has requested to enter into ntreated water to their Bayport facil runtreated water as specified in Cit per thousand gallons.	ity for use in their industria y of Houston Code of Ordi	I processes nances, Sec	This contract ction 47-85,
n 10%, assesse	contract contains a maximum daily s a 5% surcharge on the consumpti eading System allows PWE to moni	on above the maximum. A		
	ompany-Bayport Plant's maximum of the from this contract is expected to be			y. Yearly
	r will be supplied to the Bayport fac pastal Water Authority.	ility via the Trinity River wa	ater supply s	system which is
	n Utility Planning and Analysis Bran system is adequate to provide the		est and four	d that the water
cc: Marty Steir Gary Norm Jeff Taylor Susan Bar Jun Chang	oan ody			
		ATION CUIC# 20JZC159		
A Director	REQUIRED AUTHORIZ			0JZC159 Other Authoria

Andrew F. Icken, Deputy Director Planning & Development Services Div.

TO: Mayor via City Secretary

REQUEST FOR COUNCIL ACTION

wastewater collect	dinance No. 2006-1269 awarding ion system rehabilitation and renred Cement Materials, Inc.	-	Page 1 of <u>1</u>		Agenda Item # ろ ね
FROM (Department or other po	oint of origin):	Originati		Age	enda Date
Department of Public Works and	Engineering	3,	129/07	1	APR 0 4 2007
DIRECTOR'S SIGNATURE: Michael S. Marcotte, P.E., DEE,	W 31900	Council District affected: All			
For additional information con Roger B. Whitney, P.E. Sr. Assistant Director		Council a	identification of pridiction: No. 2006-1269 dated		
RECOMMENDATION: (Summa			7 110. 2000 1207 date	*, 12/2	
Approve ordinance-amending Or					
Amount and Source of Funding	g: No additional funding required.			F&A	Budget:
Standard Cement Materials, In passing, it was discovered that ordinance was incorrectly state	nce No. 2006-1269 on Decemb ac. for wastewater collection systems the Outline Agreement Numbered. This proposed restated ordinor from 4600006513 to 4600006	stem reha or for the nance is a	bilitation and renew Engineering and Te necessary in order to	ral. So sting posting of	ubsequent to its portion of the ect the Engineering
MSM:JT:RBW:JGM:FOS:jsc cc: Marty Stein Susan Bandy, CPA John Sakolosky, P.E. Velma Laws Craig Foster Michael Ho, P.E. Carol Ellinger, P.E.					
File No. WW 4235-32 File/Proiect No. WW 4235-32	REQUIRED AUTH Other Authorization:			euic	ID #20RBW162
F&A Director:	Other Authorization:		Other Authorization Jeff Taylor, Deputy Dire Public Utilities Division		loc

Mayor via City Secretary REQUEST FOR COUNCIL ACTION SUBJECT: Contract Award for Neighborhood Street Reconstruction (NSR) 446; Page Agenda Item # W.B.S. No. N-000378-0001-4; S-000500-0050-4; R-000500-0050-4 1 of <u>2</u> FROM: (Department or other point of origin): **Origination Date:** Agenda Date: Department of Public Works and Engineering APR 0 4 2007 DIRECTOR'S SIGNATURE Council District affected: Michael S. Marcotte For additional information contact: Date and identification of prior authorizing Council action: Phone: (713) 837-0452 Senior Assistant Director **RECOMMENDATION: (Summary)** Accept low bid, award construction Contract and appropriate funds. Amount and Source of Funding: \$7,385,625.00 Street & Bridge Consolidated Construction Fund #45062 \$1,162,375.00 Water & Sewer System Consolidated Construction Fund #3500 \$8,548,000.00 Total Cost PROJECT NOTICE/JUSTIFICATION: This project is part of the Neighborhood Street Reconstruction program and is required to improve the condition of residential streets in addition to enhancing the quality of life in the neighborhoods. **DESCRIPTION/SCOPE:** This project consists of reconstruction of the neighborhood streets. The proposed improvements will consist of concrete roadways with curbs, sidewalks and underground utilities. The Contract duration for this project is 540 calendar days. This project was designed by Claunch & Miller, Inc. **LOCATION:** The streets included in this project are listed below. Street Limit Key Map Grid 1. Woodvalley From Stella Link to Timberside 532 S,T 2. Sun Valley From Latma to Timberside 532 N,P,S,T 3. Woodmeadow From Woodvalley to Sun Valley 532 P,T 4. Westridge From Sun Valley to Timberside 532 P 5. Kapri From Woodvalley to Sun Valley 532 S.N 6. Marlive From Woodvalley to Sun Valley 532 S.N 7. Riddlewood From Woodvalley to Sun Valley 532 S,N 8. Linkmeadow From Woodvalley to Sun Valley 532 S,N 9. Ilona From Woodvalley to Sun Valley 532 S,N 10. Silverlake From Woodvalley to Sun Valley 532 T,P 11. Timberside From 610 Frontage Road to Westridge 532 T,P 12. Latma From Westridge to 263 Feet West 532 P BIDS: Bids were received on November 9, 2006. The seven (7) bids are as follows: Bidder Bid Amount 1. JFT Construction, Inc. \$7,404,402.31 2. Total Construction Limited \$7,467,542.24 3. Texas Sterling Construction, L.P. \$7,578,279.00 4. Reytec Construction Resources, Inc. \$7,687,525.00 5. Metro City Construction, L.P. \$8,091,181.90 6. Conrad Construction Co., LTD \$8,410,573.75 7. Triple B Services, LLP \$8,622,965.95 REQUIRED AUTHORIZATION CUIC ID #20JXC11 F&A Budget: Other Authorization: Other Authorization

July Drug Bina

Daniel W. Krueger, P.E., Deputy Director
Engineering and Construction Division

Engineering and Construction Division

Date	Subject: Contract Award for Neighborhood Street Reconstruction (NSR) 446. W.B.S. No. N-000378-0001-4; S-000500-0050-4; R-		Page 2 of <u>2</u>
	000500-0050-4	SEC	

AWARD: It is recommended that this construction Contract be awarded to JFT Construction, Inc. with a low bid of \$7,404,402.31 and Addenda Numbers 1, 2 and 3 be made a part of this Contract.

PROJECT COST: The total cost of this project is \$8,548,000.00 to be appropriated as follows:

•	Bid Amount	\$7,404,402.31
•	Contingencies	\$370,220.00
•	Engineering and Testing Services	\$255,000.00
•	Project Management	\$148,157.69
•	Construction Management	\$370,220.00

Engineering and Testing Services will be provided by Raba-Kistner Consultants, Inc. under a previously approved contract.

Construction Management Services will be provided by the City.

M/WBE PARTICIPATION: The low bidder has submitted the following proposed program to satisfy the 15% M/WBE goal and 5% SBE goal for this project.

	MWBE - Name of Firms	Work Description	Amount	% of Contract
1.	Bedo Construction Products, Inc.	Concrete Pipe & Manholes	\$ 507,000.00	6.85%
2.	C. Sanchez Trucking	Hauling	\$ 593,660.00	8.02%
3.	Perez Construction Company	Concrete Curb	\$ 10,000.00	0.13%
		TOTAL	\$1,110,660.00	15.00%
	SBE - Name of Firms	Work Description	Amount	% of Contract
1.	Two Way Barricades Equipment Sales & Rentals, Inc.	Traffic Control	\$370,220.00	<u>5.00%</u>
		TOTAL	\$370,220.00	5.00%

All known rights-of-way, easements and/or right-of-entry required for the project have been acquired.

MSM:DWK:RKM:MAM:MW:JEC

S:\design\A-NP-DIV\CORONA\NSR 446 N 000378 0001 4 2006 11 30\3.0 Final Design Phase II\3.7 Advertisements Bid Award Records\RCA Construction Contract Award 2007 01 25.DOC

c: Daniel W. Krueger, P.E.

Marty Stein

Velma Laws

Susan Bandy

Michael Ho, P.E.

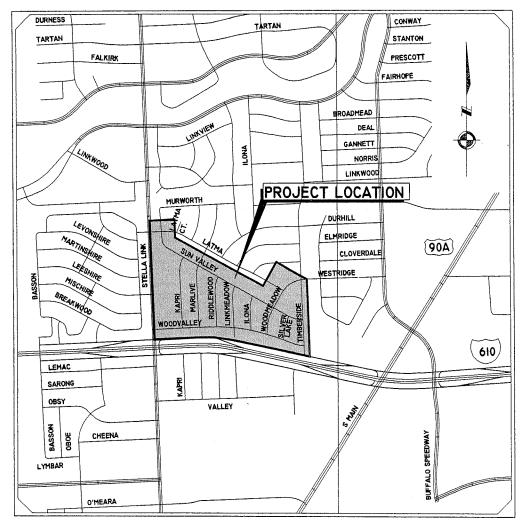
Craig Foster

WBS No. N-000378-0001-4

3.7 Advertisement/Bid/Award Records

26/March/2007 Neighborhood Street Reconstruction (NSR) 446 GFS No. N-000378-0001-4 Key Map Grid #'s 532 N, P, S, T Council Districts C List of Streets

Street		<u>Limit</u>	Key Map Grid
1.	Woodvalley	From Stella Link to Timberside	532 S,T
2.	Sun Valley	From Latma to Timberside	532 N,P,S,T
3.	Woodmeadow	From Woodvalley to Sun Valley	532 P,T
4.	Westridge	From Sun Valley to Timberside	532 P
5.	Kapri	From Woodvalley to Sun Valley	532 S,N
6.	Marlive	From Woodvalley to Sun Valley	532 S,N
7.	Riddlewood	From Woodvalley to Sun Valley	532 S,N
8.	Linkmeadow	From Woodvalley to Sun Valley	532 S,N
9.	Ilona	From Woodvalley to Sun Valley	532 S,N
10.	Silverlake	From Woodvalley to Sun Valley	532 T,P
11.	Timberside	From 610 Frontage Road to Westridge	532 T,P
12.	Latma	From Westridge to 263 Feet West	532 P



VICINITY MAP

Not to Scale

KEY MAP NO. 532N, 532S, 532P and 532T GIMS MAP NO. 5254C & 5254D

TO: Mayor via City Secretary REQUEST FOR COUNCIL ACTION

Contract Award for Water Line Replacement in Buffalo Speedway Area. W.B.S. Number S-000035-00E3-4.

Page 1 of 2 Agenda Item

FROM: (Department or other point of origin):

Department of Public Works and Engineering

Origination Date: 3/29/07 Agenda Date: APR 0 4 2007

DIRECTOR'S SIGNATURE:

Council District affected:

 \mathbf{C}

For additional information contact:

Reid K. Mrsny, P.E. Senior Assistant Director

Phone: (713) 837-0452

Date and identification of prior authorizing Council action:

RECOMMENDATION: (Summary)

Accept low bid, award construction contract and appropriate funds.

Amount and Source of Funding:

\$4,810,000.00 Water and Sewer System Consolidated Construction

PROJECT NOTICE/JUSTIFICATION: This project is part of the City's Water Line Replacement Program and is required to replace and upgrade water lines within the City to increase circulation and the availability of water.

DESCRIPTION/SCOPE: This project consists of approximately 1,435 linear feet of 6-inch, 20,440 linear feet of 8-inch and 9,604 linear feet of 12-inch diameter water lines including valves, fittings, connections, fire hydrants, appurtenances as shown on the construction drawings and project manual. The work also includes site and pavement restoration, tree protection, storm water pollution prevention and traffic control in relation to the construction of the water lines. The contract duration for this project is 300 calendar days. This project was designed by SCL Engineering, L.L.C.

LOCATION: The project area is generally bound by Westheimer Road on the north, Richmond Avenue on the south, Kirby Drive on the east and Buffalo Speedway on the west. The project is located in Key Map Grids 492-T, U, X, Y.

BIDS: Bids were received on December 7, 2006. The three (3) bids are as follows:

Bidder

Bid Amount

1. R. K. Wheaton, Inc.

\$4,252,167.61

2. D. L. Elliott Enterprises, Inc.

\$4,428,841.61

3. C. E. Barker, Ltd.

\$4,478,742.85

REQUIRED AUTHORIZATION

CUIC ID 20ACM48

F&A Budget:

Other Authorization:

Other Authorization:

Jeff Taylor, Deputy Director

Public Utilities Division

Daniel W. Krueger, P.Z., Deputy Director

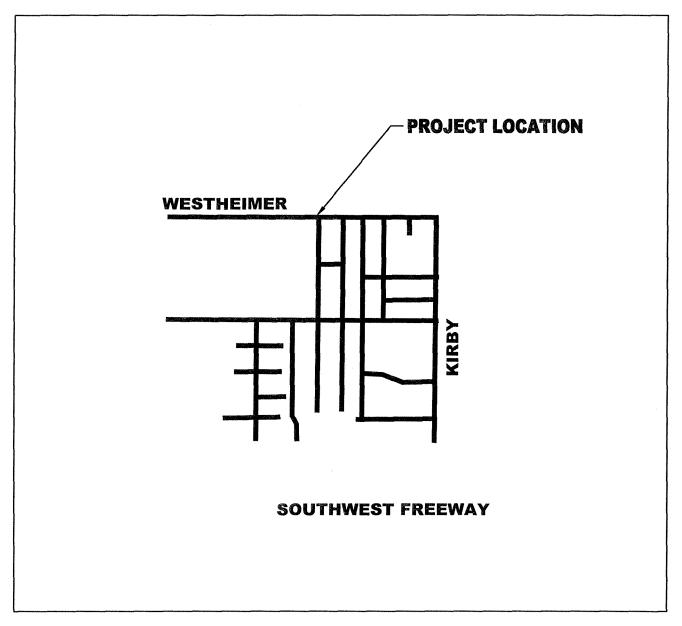
Engineering and Construction Division

CITY OF HOUSTON

DEPARTMENT OF PUBLIC WORKS AND ENGINEERING ENGINEERING AND CONSTRUCTION DIVISION

WATER LINE REPLACEMENT IN BUFFALO SPEEDWAY AREA

WBS NO. S-000035-00E3-4



VICINITY MAP

KEY MAP NO 492-T, U, X, Y
GIMS MAP NO 5256 B, D





SCALE: N.T.S. JOB No. 014-0200 EXHIBIT No. 01

01/29/07

TO: Mayor via City Secretary

REQUEST FOR COUNCIL ACTION

SUBJECT: Contract Award for Water Line Replacements in WBS No. S-000035-00F4-4.	n Northwood Manor Area.	Page Agenda 1 of 2 Item		
FROM (Department or other point of origin):	Origination Date	Agenda Date		
Department of Public Works and Engineering	3-29-07	APR 0 4 2007		
DIRECTOR'S SIGNATURE:	Council District affected:			
Michael S. Marcotte, P.E., DEE, Director	В ЭФ.			
For additional information contact: Reid K. Mrsny, P.E. Phone: (713) 837-0452 Senior Assistant Director	Date and identification of Council action:	prior authorizing		

RECOMMENDATION: (Summary)

Accept low bid, award construction contract and appropriate funds.

Amount and Source of Funding:

\$2,399,300.00 from the Water and Sewer System Consolidated Construction Wind O

PROJECT NOTICE/JUSTIFICATION: This project is part of the City's Water Line Replacement Program. This program is required to replace and upgrade water lines within the City to increase availability of water, improve circulation and fire protection.

<u>DESCRIPTION/SCOPE</u>: This project consists of approximately 28,884 linear feet of 4 thru 12-inch diameter water lines, valves and appurtenances. The contract duration for this project is 270 calendar days. This project was designed by Cobb, Fendley & Associates, Inc.

LOCATION: The project area is generally bound by Mt. Houston Road on the north, Little York Road on the south, North Wayside on the east and Homestead on the west. The project is located in Key Map Grids 415-N, P, S, T.

BIDS: Bids were received on January 25, 2007. The six (6) bids are as follows:

	<u>Bidder</u>	Bid Amount
1.	D. L. Elliott Enterprises, Inc.	\$2,034,630.82
2.	RWL Construction, Inc.	\$2,235,419.82
3.	Metro City Construction, L.P.	\$2,236,499.28
4.	Resicom, Inc.	\$2,328,991.82
5.	Collins Construction L.L.C.	\$2,341,848.00
6.	C.E. Barker, Ltd.	\$2,946,751.10
F		

REQUIRED AUTHORIZATION	CUIC ID #20SD79	NDT	
F&A Budget:	Other Authorization: Jeff Taylor, Deputy Director Public Utilities Division	Daniel W. Krueger, P.E., Deputy Director Engineering and Construction Division	

Date	Subject:	Contract Award for Water Line Replacements in Northwood Manor Area.	Originator's Initials	Page _2_ of _2
		WBS No. S-000035-00F4-4.		

AWARD: It is recommended that this construction contract be awarded to D. L. Elliott Enterprises, Inc. with a low bid of \$2,034,630.82 and that no Addendum be made a part of this contract.

PROJECT COST: The total cost of this project is \$2,399,300.00 to be appropriated as follows:

•	Bid Amount	\$2,034,630.82
•	Contingencies	\$101,732.00
•	Engineering and Testing Services	\$60,000.00
•	Project Management	\$40,774.18
•	Construction Management	\$162,163.00

Engineering and Testing Services will be provided by Paradigm Consultants, Inc. under a previously approved contract. Construction Management Services will be provided by S & B Infrastructure, Ltd. under a previously approved contract.

<u>M/WBE PARTICIPATION:</u> The low bidder has submitted the following proposed program to satisfy the 15 % M/WBE goal and 5 % SBE goal for this project.

	M/WBE - Name of Firms	Work Description	<u>Amount</u>	% of Contract
1.	S & F Contractors, LLC	Water Line Construction	\$148,297.32	7.29%
2.	Texas Fluid Power Products, Inc.	Pipe & Fittings Supplies	\$152,597.31	7.50%
3.	"As Is" Photos	Pre-Construction Photos	\$4,300.00	0.21%
		Subtotal	\$305,194.63	15.00%
	SBE - Name of Firms	Work Description	Amount	% of Contract
1.	Ramon's Trucking	Trucking	\$40,865.78	2.01%
2.	Lopez Brothers Enterprises, Inc.	Trucking	\$40,865.77	2.01%
3.	Two-Way Barricade Equipment Sales & Rentals, Inc.	Traffic Control	\$20,000.00	0.98%
	·	Subtotal	\$101,731.55	5.00%
		TOTAL	\$406,926.18	20.00%

All known rights-of-way, easements and/or right-of-entry required for the project have been acquired.

MSM:DWK:RKM:HH:SD:TT:tt

S:\design\A-WS-DIV\WPDATA\TT\C56776\S-000035-00F4-3 (NorthWood Manor)\PostBid\RCA.doc

c: Marty Stein Velma Laws Susan Bandy Michael Ho, P.E. Craig Foster

File: S-000035-00F4-4 (3.7)



	T0: Mayor via City Secretary REQUEST FOR	R COUNCIL ACTION			
	SUBJECT: Contract Award for Water Line Replacements in Pa WBS No. S-000035-00F5-4.	arker Road Area.	Page 1 of <u>2</u>	Agenda Item #36	
	FROM (Department or other point of origin):	Origination Date	Agenda Date		
	Department of Public Works and Engineering	3/22/07	APR 04	20 07	
	PIRECTOR'S SIGNATURE:	Council District affected:			
2	6 Thulils Met 31000	в 🐠.			
•	Michael S. Marcotte, P.E., DEE, Director				
	For additional information contact:	Date and identification of prior authorizing Council action:			
	Reid K. Mrsny, P.E. Phone: (713) 837-0452 Senior Assistant Director				
	RECOMMENDATION: (Summary) Accept low bid, award construction contract and appropriate funds.				
	Amount and Source of Funding: \$2,185,800.00 from the Water and Sewer System Consolidated Construction Find No.03500				
	PROJECT NOTICE/JUSTIFICATION: This project is part of the City's Water Line Replacement Program. This program is required to replace and upgrade water lines within the City to increase availability of water, improve circulation and fire protection.				

DESCRIPTION/SCOPE: This project consists of approximately 340 linear feet of 6-inch, 24,220 linear feet of 8-inch and 2,966 linear feet of 12-inch diameter water lines, valves and appurtenances. The contract duration for this project is 270 calendar days. This project was designed by Cobb, Fendley & Associates, Inc.

LOCATION: The project area is generally bound by Little York on the north, Parker Road on the south, Shady Lane on the east and Paxton on the west. The project is located in Key Map Grids 413-V, Z; 414-S, W.

Bids were received on January 25, 2007. The five (5) bids are as follows: BIDS:

	Bidder	Bid Amount
1.	Collins Construction, L.L.C.	\$1,919,600.15
2.	D. L. Elliott Enterprises, Inc.	\$2,099,886.35
3.	Resicom, Inc.	\$2,101,742.12
4.	Metro City Construction, L.P.	\$2,367,784.70
5.	C. E. Barker, Ltd.	\$2,677,042.18
i		

REQUIRED AUTHORIZATION

CUIC ID #20SD78

NOT

F&A Budget:

Other Authorization:

Jeff Taylor, Deputy Director

Public Utilities Division

Other Authorization:

Daniel W. Krueger, P.E. Deputy Director

Engineering and Construction Division

Date	Subject:	Contract Award for Water Line Replacements in Parker Road Area.	Originator's Initials	Page _2_ of _2
		WBS No. S-000035-00F5-4.	₽ Q.	

AWARD: It is recommended that this construction contract be awarded to Collins Construction, L.L.C. with a low bid of \$1,919,600.15 and that no Addendum be made a part of this contract.

PROJECT COST: The total cost of this project is \$2,185,800.00 to be appropriated as follows:

•	Bid Amount	\$1,919,600.15
•	Contingencies	\$95,980.00
•	Engineering and Testing Services	\$55,000.00
•	Project Management	\$115,219.85

Engineering and Testing Services will be provided by Terra-Mar, Inc. under a previously approved contract.

<u>M/WBE PARTICIPATION:</u> The low bidder has submitted the following proposed program to satisfy the 15 % M/WBE goal and 5 % SBE goal for this project.

	M/WBE - Name of Firms	Work Description	<u>Amount</u>	% of Contract
1.	Suzanne Hall Photography	Photography Services	\$15,000.00	0.78%
2.	Vikki's Service & Supply	Materials	\$143,971.00	7.50%
		Service Tap Connections	\$128,971.00	<u>6.72%</u>
		Subtotal	\$287,942.00	15.00%
	SBE - Name of Firms	Work Description	<u>Amount</u>	% of Contract
1.	Fredith's Trucking	Hauling Services	\$95,980.00	5.00%
!		Subtotal	\$95,980.00	5.00%
1		TOTAL	\$383,922.00	20.00%

All known rights-of-way, easements and/or right-of-entry required for the project have been acquired.

MSM:IWK:RKM:HH:SD:TT:tt\

S:\design\A-WS-DI\MWPDATA\TT\C56776\S-000035-00F5-3 (Parker Road)\PostBid\RCA.doc

c: Marty Stein

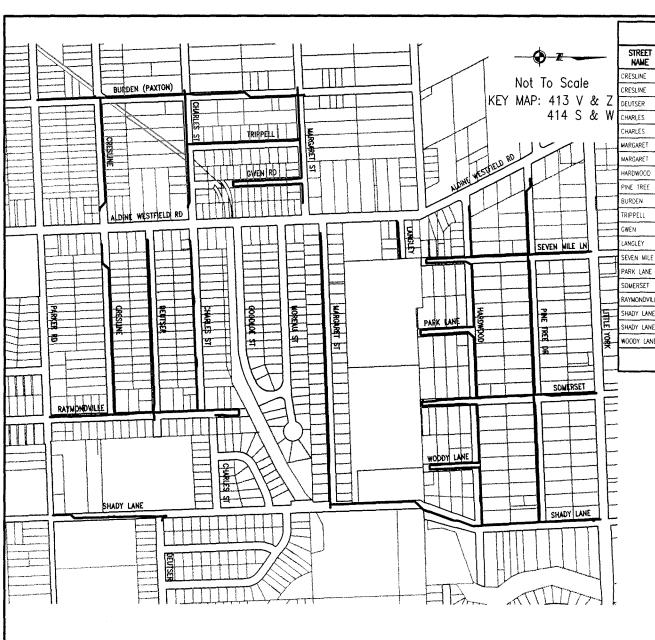
Velma Laws

Susan Bandy

Michael Ho, P.E.

Craig Foster

File: S-000035-00F5-4 (3.7)



P	PROPOSED WATER LINE SCHEDULE					
street Name	START STREET	end Street	PIPE SIZE (IN.)	LENGTH (LF)		
CRESLINE	BURDEN	ALDINE WESTFIELD	8	880		
CRESLINE	ALDINE WESTFIELD	RAYMONDVILLE	8	1,312		
DEUTSER	ALDINE WESTFIELD	RAYMONDVILLE	8	1,375		
CHARLES	BURDEN	ALDINE WESTFIELD	8	868		
CHARLES	ALDINE WESTFIELD	RAYMONDVILLE	8	1,284		
MARGARET	BURDEN	ALDINE WESTFIELD	8	839		
MARGARET	ALDINE WESTFIELD	RAYMONDVILLE	8	2,076		
HARDWOOD	ALDINE WESTFIELD	SHADY LANE	8	2,291		
PINE TREE	ALDINE WESTFIELD	SHADY LANE	8	2,585		
BURDEN	PARKER ROAD	MARGARET	8	2,056		
TRIPPELL	CHARLES	MARGARET	8	874		
GWEN	SOUTH DEAD END	MARGARET	8	1,083		
LANGLEY	ALDINE WESTFIELD	EAST DEAD END	6	288		
SEVEN MILE	SOUTH DEAD END	LITTLE YORK	8	1,611		
PARK LANE	SOUTH DEAD END	HARDWOOD	8	812		
SOMERSET	SOUTH DEAD END	LITTLE YORK	8	1,804		
RAYMONDVILLE	PARKER ROAD	NORTH DEAD END	8	1,675		
SHADY LANE	PARKER ROAD	DEUTSER	12	891		
SHADY LANE	MARGARET	LITTLE YORK	12	2,126		
WOODY LANE	SOUTH DEAD END	HARDWOOD	8	796		
		TOTAL	(LF):	27,526		

CITY OF HOUSTON

DEPARTMENT OF PUBLIC WORKS AND ENGINEERING

KIT Professionals, Inc.

Engineers • Planners • Construction Managers

2825 Wilcrest Drive, Suite 600 Bouston, Texas 77042 Phone: (713)783-8700, Fax: (713)783-8747



13430 NW FRWY, SUITE 1100 HOUSTON, TEXAS 77040 (713) 462-3242 (713) 462-3262 Fax

WATER LINE REPLACEMENTS IN PARKER ROAD AREA WBS NO.: S-000035-00F5-4

VICINITY MAP

TO: Mayor via City Secretary

REQUEST FOR COUNCIL ACTION

SUBJECT:	SUBJECT: Contract Award for 36-Inch Water Line along Eldridge Parkway from Sandbridge to Westheimer. WBS No. S-000900-00AC-4		Page Agenda 1 of 2 Item #3
	oartment or other point of origin): of Public Works and Engineering	Origination Date 3-29-07	Agenda Date
on.	'S SIGNATURE: NUNCOMA 3906 Marcotte, P.E., DEE, Director	Council District affected:	
Reid K. Mrs	nal information contact: X M. Sury Sny, P.E. Phone: (713) 837-0452 stant Director	Date and identification of Council action:	prior authorizing

RECOMMENDATION: (Summary)

Accept low bid, award construction contract and appropriate funds.

Amount and Source of Funding:

\$4,913,900.00 from the Water and Sewer System Consolidated Construction Fund No.

PROJECT NOTICE/JUSTIFICATION: This project is part of the City's Surface Water Transmission Program and is required to increase circulation and availability of water in the area.

DESCRIPTION/SCOPE: This project consists of installation of approximately 10,200 linear feet of 36-inch water distribution line, valves, and appurtenances along Eldridge Parkway from Sandbridge to Westheimer, including 3 connections to the existing 16-inch water line along Eldridge Parkway and cathodic protection devices. The contract duration for this project is 240 calendar days. This project was designed by Texas American Engineering, Inc.

LOCATION: The project is located along Eldridge Parkway from Sandbridge on the north to Westheimer on the south. The project is located in Key Map Grids 488K, 488P and 488T.

BIDS: Bids were received on September 28, 2006. The twelve (12) bids are as follows:

	<u>Bidder</u>	Bid Amount
1.	BRH-Garver Construction, L.P.	\$4,196,474.00
2.	Texas Sterling Construction, L.P.	\$4,417,170.75
3.	George Construction, Inc.	\$4,716,511.20
4.	D.L. Elliott Enterprises, Inc.	\$4,730,434.50
5.	Reytec Construction Resources, Inc.	\$4,762,744.00
6.	Calco Construction, Ltd.	\$4,865,203.35
7.	Huff & Mitchell, Inc.	\$4,877,086.50
8.	E.P. Brady, Ltd.	\$4,890,257.50
9.	Pace Services, L.P.	\$5,028,005.00
10.	JFT Construction, Inc.	\$5,230,927.10
 11.	Triple B Services, L.L.P.	\$5,959,273.40
12.	Total Contracting Limited	\$6,026,178.00

REQUIRED AUTHORIZATION

F&A Budget:

Other Authorization:

Jeff Taylor, Deputy Director Public Utilities Division Other Authorization:

Deputy Director

Daniel W. Krueger, P.E., Deputy Director Engineering and Construction Division

 Date ³	Subject:	Contract Award for 36-Inch Water Line along Eldridge		Page
		Parkway from Sandbridge to Westheimer.	Initials	2 of 2
		WBS No. S-000900-00AC-4	Initials	

AWARD: It is recommended that this construction contract be awarded to BRH-Garver Construction, L.P. with a low bid of \$4,196,474.00 and that Addendum Number 1 be made a part of this contract.

PROJECT COST: The total cost of this project is \$4,913,900.00 to be appropriated as follows:

•	Bid Amount	\$4,196,474.00
•	Contingencies	\$209,823.70
•	Engineering and Testing Services	\$125,000.00
•	Project Management	\$83,955.30
• ,	Construction Management	\$298,647.00

Engineering and Testing Services will be provided by Atser, L.P. under a previously approved contract.

Construction Management Services will be provided by Lockwood, Andrews & Newnam, Inc. under a previously approved contract.

M/WBE PARTICIPATION: The low bidder has submitted the following proposed MWBE and SBE participation to satisfy the 15% MWBE and 5% SBE goals for this project:

		TOTAL	\$909,634.00	21.68%
		SBE Subtotal	\$222,765.00	5.31%
4.	J. A. Gamez, Trucking Services	Trucking	\$157,280.00	3.75%
3.	Work Zone Products, Inc.	Traffic Control	\$65,485.00	1.56%
		MWBE Subtotal	\$686,869.00	16.37%
2.	Ocanas Constructors Company	Paving	\$545,411.00	13.00%
1.	Choctaw Pipe & Equipment, Inc.	Manhole Supplier	\$141,458.00	3.37%
	Name of Firms	Work Description	Amount	% of Contract

All known rights-of-way, easements and/or right-of-entry required for the project have been acquired.

MSM:DWK:RKM:HH:BLÏ

S:\ecreshare\PROJECTS\WATER\S-000900-00AC-4\POSTBID\RCA.doc

c: Marty Stein

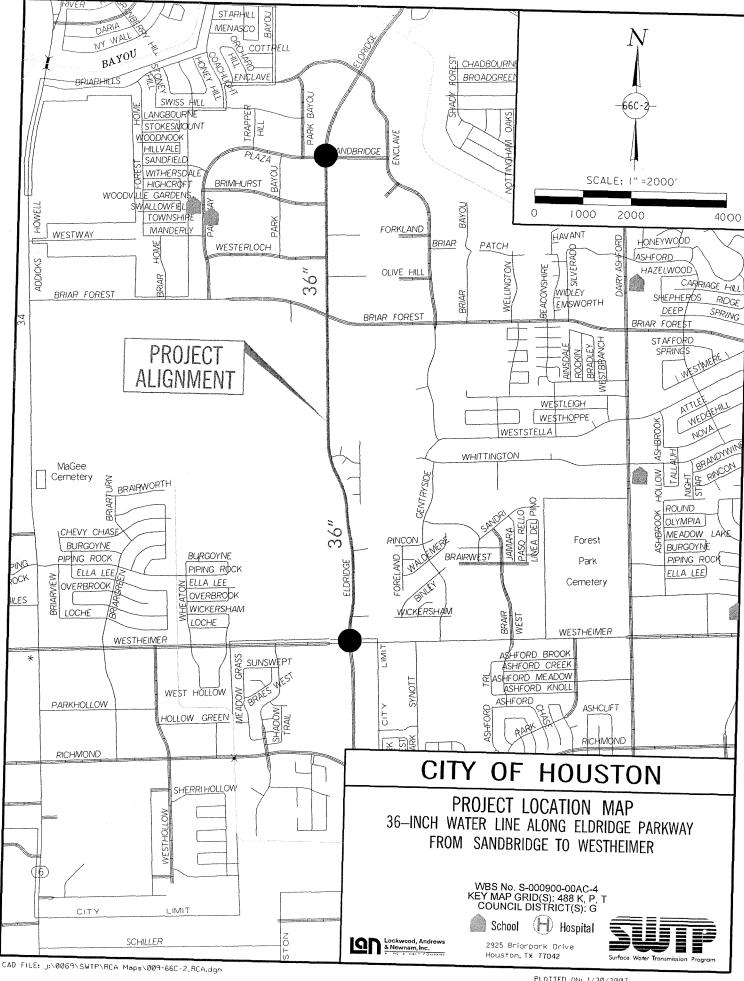
Velma Laws

Susan Bandy

Michael Ho, P.E.

Craig Foster

File S-000900-00AC-4 (3.7)



TO: Mayor via City Secretary	REQUEST FOR CO	DUNCIL ACTION		
SUBJECT: Motion to draw lots for the t former Fire Station No.11 and Center S at 4520 Washington Avenue, Lots 6 and alleyway, all within Block 56, Brunne	treet Lift Station, located 7, portion of abandone	d L	Page 1 of 1	Agenda Item
Survey. Parcels S98-46A and S98-46				38
FROM (Department or other point of Building Services Department	origin):	Origination Da ろ- ユター	te 0 7	Agenda Date
DIRECTOR'S SIGNATURE:	7. 3/22/07	Council Distric		
	713) 247-1814	Resolution 2007-01	ı : 6-5; May 10, 11; January	31, 2007
RECOMMENDATION: That City Coul bidder for the sealed bid sale of Parcels and Center Street Lift Station, located a all within Block 56, Brunner Addition, J	s S98-46A and S98-46B It 4520 Washington Ave	the 7,750-square-	foot former Fi	re Station No. 11
Amount and Source of Funding: Not	: Applicable		F & A Budg	jet:
SPECIFIC EXPLANATION: By Resolution 46A and S98-46B as a Protected Land	ition 2006-5 and Motion Imark and authorized th	2007-0111, City Co eir sealed bid sale.	uncil designa	ted Parcels S98-
On March 8, 2007, 12 bids were received Station No. 11 and Center Street Lift submitted identical bids in the amount of bidders who represent the highest bid:	Station, located at 452 of \$350,000.00, which is	0 Washington Ave	nue. Two of	f the 12 bidders
<u>Bidder</u> Washington 4500, LP Matt Tabrizi		Bid Amount \$350,000.00 \$350,000.00		
Therefore, the Building Services Depa \$350,000.00 to determine the highest bedtermination by City Council of the susale.	idder for the sealed bid	sale of Parcels S98-	46A and S98	-48B. Upon
IZD:BC:JLN:FA:fa			,	
	1			
5				
	REQUIRED AUTHOR	IZATION	CUIC #25F	٩ 04
Building Services Department: Forest R.Christy, Jr., Director, Real Estate Division		Other Authorizati	on:	

7530-0100403-00

ľΰ	Mayor	via	City	Secretary	

REQUEST FOR COUNCIL ACTION

SUBJECT: Approve a motion giving the Director of the Houston Airport System the authority to determine which alternative project delivery method for construction projects provides the best value for the City as set forth in Chapter 271, Subchapter H of the Texas Local Government Code, as it may be amended from time to time. Category # Category # 1 of 2 # 3							
FROM (Department or other point of	origin):	Originat	ion Date	Agenda	Date		
Houston Airport System		March 22	2, 2007		2007 D-0-4-2007		
DIRECTOR'S SIGNATURE: Kae		Council B , E, I	District affec	ted:	11. 0 - 1 - 2001		
For additional information contact: ©Eric Potts Phone: 281/233-1999 Date and identification of prior authorizing Council action:							
AMOUNT & SOURCE OF FUNDING:		Prior app	oropriations:				
project delivery method for construc	RECOMMENDATION: (Summary) Approve a motion giving the Director of the Houston Airport System the authority to determine which alternative project delivery method for construction projects provides the best value for the City as set forth in Chapter 271, Subchapter H of the Texas Local Government Code, as it may be amended from time to time.						
SPECIFIC EXPLANATION:							
delivery methods, in addition to tradition to proposal (CSP); (2) Design/Build; (3) Construction Manager as Agent. The	Chapter 271, Subchapter H of the Texas Local Government Code authorizes municipalities to use five alternative delivery methods, in addition to traditional competitive bid, for facility construction: (1) Competitive Sealed Proposal (CSP); (2) Design/Build; (3) Construction Manager (CM) at Risk; (4) Job Order Contract (JOC); and (5) Construction Manager as Agent. These alternative delivery methods permit the City to select the construction method and contractor that will provide the best value.						
requesting broader authority to deterr	Currently, the Houston Airport System (HAS) has been authorized to utilize CM at Risk and JOC. HAS is requesting broader authority to determine which alternative project delivery method will provide the best value. Once selected, the contract will be presented to Council for consideration.						
The HAS FY 2007 – 2011 Capital Improvement Plan includes various security, terminal, runway and customer service enhancements as well as federally mandated projects. In the execution of this plan, HAS will construct numerous interconnected complex facilities, which are dependent on industry demand factors. The success of these projects often results from factors other than price. Under the traditional competitive bid process, the City often does not obtain the best value for the work due to inexperienced or poor performing contractors, costly change orders and delays.							
	REQUIRED AUTHORIZATIO	N					
Other Authorization: Other Authorization: Other Authorization:							

March 22, 2007 Subject: Approve a Motion giving the Director of Houston Airport System the authority to determine when use of alternative project delivery methods for construction projects are in the best interest of the City, provided they are in compliance with Chapter 271, Subchapter H of the Texas Local Government Code, as it may be amended from time to time.	Originator's Initials	Page 2 of 2
--	--------------------------	----------------

In contrast, alternative delivery methods allow the City to select the contractor that offers the best value based on selection criteria and weighted ranking system published in the proposal documents. Selection is generally based on a combination of price and/or other factors that the City deems in its best interest, such as the contractor's experience, expertise in the specialized type of work being requested, experience in scheduling and project coordination, and the ability to complete projects on schedule and within budget. For example, HAS use of CM at Risk for Project 417F at William P. Hobby, which involves expansion to the Central Concourse, demolition of existing Concourses A and C and completion of airport apron, has resulted in construction cost savings of approximately \$5M, an expedited schedule and slight increase in MWBE participation.

The nature of the aviation industry produces system projects that vary in complexity, duration and cost. The flexibility to select the appropriate delivery method based on these factors will facilitate efficiency and timely project completion. Additionally, the FAA requires that architectural engineering services remain separate from construction project scope; therefore, the process to select these firms will remain unchanged. Likewise, the use of alternative project delivery methods will not impact MWBE/SBE process, goals, and/or objectives. Therefore, it is recommended that City Council Approve a motion giving the Director of the HAS the authority to determine which alternative project delivery method for construction projects provides the best value for the City as set forth in Chapter 271, Subchapter H of the Texas Local Government Code, as it may be amended from time to time.

cc: Ms. Marty Stein Mr. Anthony W. Hall, Jr. Mr. Arturo G. Michel Mr. Eric Potts Ms. Kathy Elek

TO: Mayor via City Secretary	REQUEST FOR	R COUNCIL ACTION	
SUBJECT: Motion giving the Dir Department authority to determine construction projects provides the I	which alternative project	ks and Engineering delivery method for	Page Agenda Item # 1 of 2 # 40 # #
FROM (Department or other point of Department of Public Works and E		Origination Date 3-23-06	Agenda Date MAR 2 8 2887
DIRECTOR'S SIGNATURE:		Council District affected:	APR 0 4 2007
Michael S. Marcotte, P.EV DEE		ALL	
For additional information contact:		Date and identification of price	or authorizing
Reid K. Mrsny, P.E. Phone Senior Assistant Director	e: (713) 837-0452	Council action:	
RECOMMENDATION: (Summary) Approve a motion giving the Director which alternative project delivery me Chapter 271, Subchapter H of the T	ethod for construction pro	jects provides the best value f	or the City as set forth in
Amount and Source of Funding:	N/A		
delivery methods, in addition to trace (CSP); (2) Design/Build; (3) Construction Manager as Agent. These alternative that will provide the best value for vecompetitive bidding method for selecting including roads, streets, bridges, drawand wastewater distribution or converted to the Director PWE is charged with in infrastructure improvements to inclusion construction of projects so that they the majority portion of the City's cape of the City the best value contracting current Capital Improvement Plan in which the success of the project is desired.	ditional competitive bid, for action Manager (CM) at Redelivery methods permit ertical construction. Currestion of contractors for hinage projects, utilities, was eyance infrastructure, as expanded as the contractors of the infrastructure are delivered timely, with ital investment. This delegated in method for such infrastructures the cludes thoroughfare recontended to factors other actions.	Risk; (4) Job Order Contract (Job the City to select the construct ent state law requires municipal orizontal construction projects ater supply projects, water plants well as airport runways and tax cture portion of the City's Capitr, and sewer improvements, the quality and within budget. The gation would allow the Directo fucture projects that Department instruction, utility plant rehabilities than price to include time and	npetitive Sealed Proposal OC); and (5) Construction ion method and contractor elities to use the traditional in excess of \$1.5 million, s, wastewater plants, water kiways. Ital Improvement Plan for rough design and lese projects account for r to determine on behalf at delivers. The City's ation, and other work for d quality.
Under current State Law, this author responsible in implementing the City rehabilitation of water treatment plan technical and require innovative met to the public. House Bill 447 and Se this authority is expected to provide to system for infrastructure projects cor	's Capital Improvement P ts and wastewater treatm hods of design and const nate Bill 356 are under co he Director of PWE the a	Plan. These projects include the nent facilities. These plants an irruction to provide dependable consideration in the Texas State whility to determine the best corapital Improvement Plan.	e construction and defacilities are highly and continuous service e Legislature. If passed, astruction delivery
F&A Budget:	Other Authorization:	Other Authorization	IIC #20BKM30
	- Silvi Adilonization,	Del U	P.E., Deputy Director

Date	SUBJECT: Delegate authority to Director PWE to determine which alternative project delivery method for construction projects	_	Page 2 of <u>2</u>
	provides the best value for the City.		_

Under the traditional competitive bid process, the City often does not obtain the best value for the work due to quality of work by inexperienced or poor performing contractors, and adverse impacts due to lack of appropriate contract framework to establish the value of timeliness, or to frame a quality versus cost value framework. In contrast, by using alternative delivery methods, PWE would determine when methods authorized by state law would allow the City to select a contractor that offers the best value based on selection criteria and weighted ranking system published in the proposal documents. Selection is generally based on a combination of price and/or other factors that the City deems in its best interest, such as the contractor's experience, expertise in the specialized type of work being requested, experience in scheduling and project coordination, and the ability to complete projects on schedule and within budget.

MSM:DWK:RKM

S:\constr\admin\const\rca alternative proj delivery.doc

c:

Marty Stein

Daniel W. Krueger, P.E.

Susan Bandy

Velma Laws

10. Mayor via City Secretary	REQUEST FOR COUNCIL A								
SUBJECT: Petition for the City's cor of land totaling 28.099 acres to the in- Utility District No. 460 (Key Map No. 57	city district, Harris County Muni		Category #	Page 1 of <u>1</u>	Agend #//	a tem			
FROM (Department or other point					Agenda Date				
Department of Public Works and Engi	neering		22/07		R 2 8 20	107			
DIRECTOR'S SIGNATURE Michael S. Marcotte, P.E., DEE, Directo	£32207	Counc	il District affec	eted:	APR 0	4 2007			
For additional information contact			nd identification il action:	on of prio	r authoriz	ing			
Jun Chang, P.E. Senior Assistant Director	Phone: (713) 837-0433								
RECOMMENDATION: (Summary)		<u> </u>		.,					
The petition for the annexation of 28.09 be approved.	99 acres of land to the in-city dis	strict, Har	ris County Mun	icipal Utili	ty District I	No. 460			
Amount of Funding:	REQUIRED	931 gaz (1904) (1904) (1904) (1904) (1904) (1904) (1904) (1904) (1904) (1904) (1904) (1904) (1904) (1904) (1904)		F&AE	Budget:				
SOURCE OF FUNDING: []	General Fund [] Gran	t Fund	[] Enterp	rise Fund	d				
[] Other (Specify)									
SPECIFIC EXPLANATION:									
Harris County Municipal Utility Date: acres to its district located entirel			of Houston for	consent to	o annex 28	3.099			
The Utility District Review Comm treatment, potable water distribut				astewater	collection	and			
The district is located in the vicini The district desires to add 28.099 City of Houston's Chocolate Bay County Municipal Utility District N	acres, thus yielding a total of 4 or wastewater Treatment Plan	149.4786 t. The n	acres. The dist earest major dr	rict will be ainage fac	e served by cility for Ha	the arris			
Potable water for the district will be provided by the City of Houston. By executing the Petition for Consent, the district has acknowledged that all plans for the construction of water conveyance, wastewater collection, and storm water collection systems within the district must be approved by the City of Houston prior to their construction.									
The Utility District Review Commi	ttee recommends that the subje	ct petitio	n be approved.						
Attachments									
cc: Marty Stein Marlene Gafrick Jack Sakolosky Bill Zrioka	Jeff Taylor Earl Travis Dan Waynette Chan Deborah McAk		/ Norman						
	REQUIRED AUTHORIZAT	ION	20JZC245						
F & A Director	Other Authorization:			ther Auth	norization				
	Store								
	Andrew F. Icken								
	Deputy Director Planning & Development	Services	Division						



City of Houston

Interoffice

Correspondence

Ada Edwards City Council Member District D

To:

Gary Norman

Senior Staff Analyst

Public Works and Engineering Department

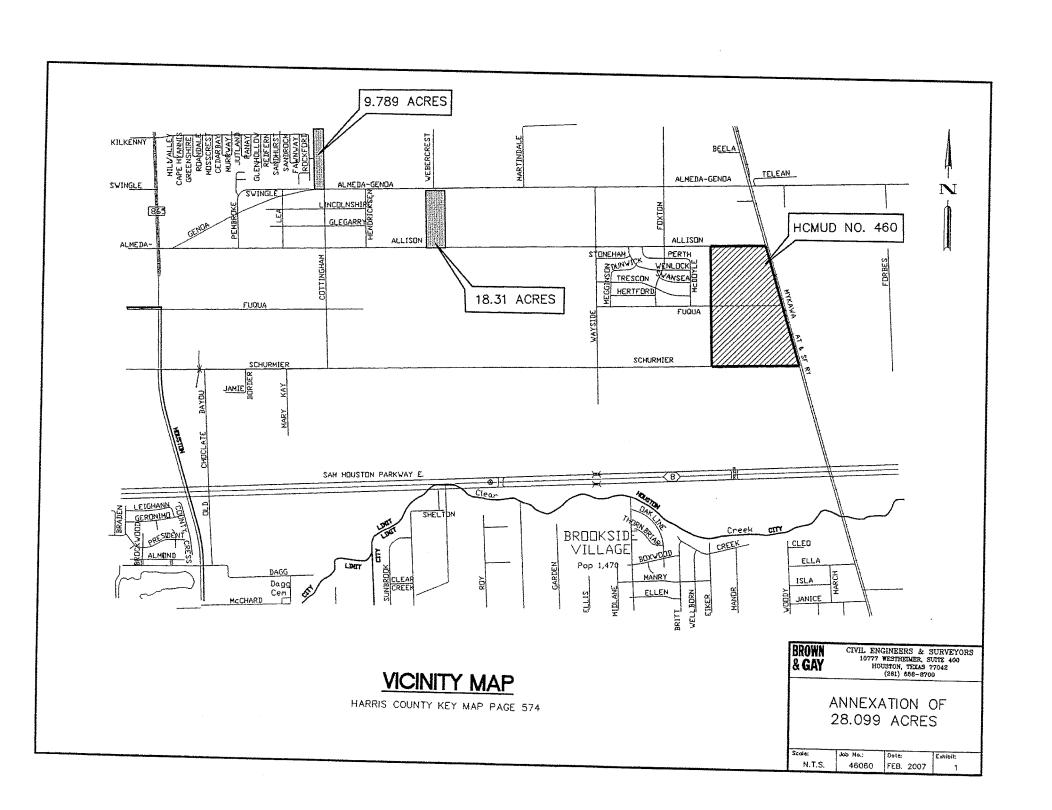
From: Council Member Ada Edwards

Date: March 12, 2007

Subject: Annexation of 28.099 acres

of land to MUD 460

I am in full support of the annexation of 28.099 acres of land to Harris County MUD 460. If you have any questions, please contact my Chief of Staff, Karen Haller at 713.247.2557





Rev. 6/2006

CITY OF HOUSTON



Department of Public Works and Engineering Water District Consent Application Form

Application is hereby made for consent of thacres to Harris Co. MUD No. 460 under the		
	July	B Kyle //k torney for the District
Attorney: <u>Coats Rose Yale Ryman & Lee</u>	e, Julianne B. Kugle	
Address: 3 Greenway Plaza, Suite 2000	Zip: <u>77046</u>	Phone: 713.651.0111
Engineer: <u>Brown & Gay Engineers, Rodn</u>	ney R. Heisch, PE	
Address: <u>10777 Westheimer</u>	Zip: <u>77042</u>	Phone: 281.558.8700
Owners: See Attachment No. 1		
Address:	Zip:	Phone:
(If more than one owner, attach a	additional page. List all owners of prope	erty within the District)
NSIDE CITY 🕅 OUTSIDE CITY [LOCATION NAME OF COUNTY	(O) II
NSIDE CITY 🔀 OUTSIDE CITY [Survey See Attachment No. 2	NAME OF COUNTY Abstract	S) <u>Harris</u>
Geographic Location: List only major streets	s, bayous or creeks:	
North of:	East of:	
South of:	West of:	
•		
WA	ATER DISTRICT DATA) Existing Plus Propo	sed I and 449 4786
Total Acreage of District: 129.84 ± (pending ± 124.454 (pending Procedure of Procedure (Percentage) for	g) LAISTING 1 1050 g) tract being considered for an	
Development Breakdown (Percentage) for	r tract being considered for an	iexation:
Single Family Residential 100%	Multi-Family Resid	ential N/A
Commercial <u>N/A</u> Industrial <u>N/A</u>	Institutional N/A	
Sewage generated by the District will be ser	ved by a : District Plant	Regional Plant 🛛
Sewage Treatment Plant Name: City of Hou	ston Chocolate Bayou WWTP	
NPDES/TPDES Permit No:	TCEQ Permit No:	

1



CITY OF HOUSTON



Department of Public Works and Engineering Water District Consent Application Form

Rev. 6/2006	2	
the City of Houston and receives both water and sanit	ary sewer service from the City.	
Comments or Additional Information: The District is	located within the corporate limits of	
Size of Treatment Plant Site:		square feet/acres.
	Tank(s):	MG
	Booster Pump(s):	GPM
Ultimate Capacity:	Well(s):	GPM
	Tank(s):	MG
	Booster Pump(s):	GPM
	Well(s):	GPM
Existing Capacity:		
Well Permit No:		
Water Treatment Plant Address:		
Water Treatment Plant Name: City of Houston		
Name of District:	MGD Capacity Allocation	
or property owner(s)		
Name of District:	MGD Capacity Allocation	
Total permitted capacity.	Wide of (Regional Final).	
Total permitted capacity:	MGD of (Regional Plant).	
(If more than two Districts – attach additional page):		
If the treatment plant is to serve other Districts or pro- capacity of the plant. List all Districts served, or to be		-
If the treatment plant is to serve the District only, indi	icate the permitted capacity of the plan	nt: MGD.
Size of treatment plant site: square feet/acres.		
Existing Capacity (MGD):	Ultimate Capacity (MGD):	

	TO: Mayor via City Secretary	REQUEST FOR	COUNCIL AC	TION				
	SUBJECT: Contract with Patriot Ad Advertising Services for the Houston		Categ	ory # 9	Page r 1 of _	1/	Age	da Item#
	FROM (Department or other point of Harold L. Hurtt, Chief of Police Houston Police Department						te 2-8	APR 0 4 20 2007
12	DIRECTOR'S SIGNATURE:	ing Chief of Police Co	Council District affected: All					
	For additional information contact: Kirk Munden, Assistant Chief Phone: 713-308-1890 Approved by: Joseph A. Fenninger, Deputy Director Phone: 713-308-1708 Date and identification of prior authorizing Council action:						ţ	
	RECOMMENDATION: (Summary)							
	Approve an ordinance authorizing a for advertising services for the Houst		lvertising, Inc.,	, in an aı	mount n	ot to	exce	ed \$300,000
	Amount and Source of Funding: \$ 300,000 Genera FY07 - 1 year	1	F & A Budget:					
	SPECIFIC EXPLANATION:							
	The Chief of Police recommends that City Council approve a one-year contract to Patriot Advertising Inc., for advertising services in an amount not to exceed \$300,000 for the Houston Police Department. Patriot Advertising has performed probono work for the Houston Police Department's open house for approximately one year and familiar with our recruiting program practices. At no cost to HPD, Patriot Advertising, Inc., has interviewed police officers to determine what attracts them to their choice of career, thereby building advertising goals to recruit most officers. The agency has presented aggressive recruiting ideas, which would be cost effective. The scope of services requires the contractor to develop a public relations and media advertising campaign plant recruit qualified applicants as Houston Police Officer Trainees and Senior Police Trainees. The plan will specify the (1) target audience, (2) media to be used, (3) type and frequency of advertising and (4) estimated total costs. The plan shall also include proposed Website work.						Advertising year and is iewed police	
							l specify the	
	M/WBE Subcontracting: The contract has a 5% M/WBE participation goal. Patriot Advertising, Inc., has designated the below-name company as its certified M/WBE subcontractor. The Affirmative Action Department will monitor this award.							
		of Work ing Services	Dollar Amo \$15,000	<u>ount</u>				
	hlh:jaf:jpe							
}		DECLIDED AUGUS	DIZATION					
ŀ		REQUIRED AUTHO	RIZATION					
- [F&A Director:	Other Authorization:		Other .	Authori	zatio	n:	



CITY OF HOUSTON

Legal Department

Interoffice

Correspondence

APR 0 4 2007

Arturo G. Michel

To:

Anna Russell City Secretary

From:

City Attorney

Date:

January 19, 2007

Subject:

Teresa Argueta's Appeal to City Council from a Decision of the

General Appeals Board

DISTRICT I

By the attached memorandum dated January 5, 2007, you have requested advice as to whether an appeal filed by Teresa Argueta, regarding the denial of a manufactured home hardship extension by the General Appeals Board ("Board") is timely and may be granted.

The Board denied the extension of Teresa Argueta's manufactured home hardship permit following a hearing held December 21, 2006. Section 112.3 of the Houston Building Code provides that an appeal from a decision of the Board may be perfected by filing a written request with the city secretary within ten days after the date that the written decision of the Board is mailed to the appellant by the Board secretary. Since the Board's written decision was mailed on January 9, 2007, and your date stamp on the request shows filing on January 3, 2007, the appeal is timely. Please note that pursuant to Rule 12, City Council Rules, this matter may only be considered on the basis of the written record of the proceeding before the board. Thus, it may not be placed on the City Council Agenda until the written record is received by your office.

If you have any questions concerning this memorandum, please advise.

AGM:MNAM

Attachment

CC:

Gary Bridges, PWE Richard Torres, PWE

H:\MNA\GENAPP\APPMEMO\ARGUETA.WPD

NOTE: TRANSCRIPT SENT WITH ageNdA Item of 18 3/28/07