

	Super Neighborhood		Houston	
Pop. characteristics	2000	2015	2000	2015
Total population	54,676	59,410	1,953,631	2,217,706
Persons per sq. mile	5,397	5,868	3,166	3,314
Ass of Donulation				
Age of Population	100/	00/	00/	00/
Under 5 years 5- 17 years	10% 24%	9% 23%	8% 19%	8% 17%
18- 64 years	24% 58%	60%	64%	65%
65 and over	58% 8%	8%	9%	10%
os and over	0/0	0/0	970	10%
Ethnicity				
Non Hispanic Whites	18%	7%	31%	26%
Non Hispanic Blacks	7%	9%	25%	22%
Hispanics	74%	84%	37%	44%
Non Hispanic Asians	1%	0%	6%	7%
Non Hispanic Others	1%	0%	1%	1%
Income				
Under \$25,000	45%	40%	33%	27%
\$25,001 to \$50,000	33%	29%	31%	25%
\$50,001 to \$100,000	19%	24%	24%	26%
Over \$100,001	3%	6%	12%	22%
Median Household Inco	ome \$27,773	\$33,713	\$36,616	\$46,187
Educational Status				
No Diploma	58%	49%	30%	23%
High School Diploma	24%	31%	20%	23%
Some College	13%	16%	23%	24%
Bachelor's or Higher	4%	4%	27%	31%
Housing and Household	lc			
Total housing units	17,018	18,933	782,378	909,336
Occupied	93%	91%	92%	88%
Vacant	7%	9%	8%	12%
Total households	15,837	17,152	717,945	799,714
Family households	12,081	13,003	457,549	491,778
Median Housing Value	\$49,994	\$86,435	\$79,300	\$131,700

## Description

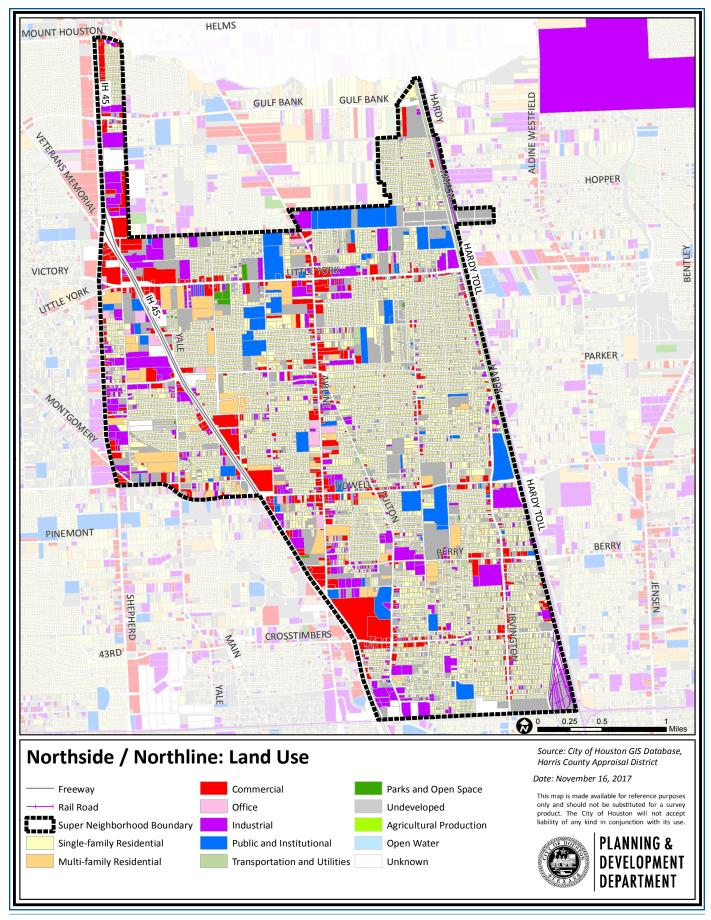
Northside/Northline super neighborhood is in the north central part of the City. The area is largely single-family residential with large apartment complexes located near the I-45 (North Freeway) on the western edge of the community. The two major roadways, I-45 and the Hardy Toll road, provide access to the area. The North Freeway initially spurred development of numerous retail centers, light industrial and distribution facilities in close proximity to the freeway.

## **Highlights**

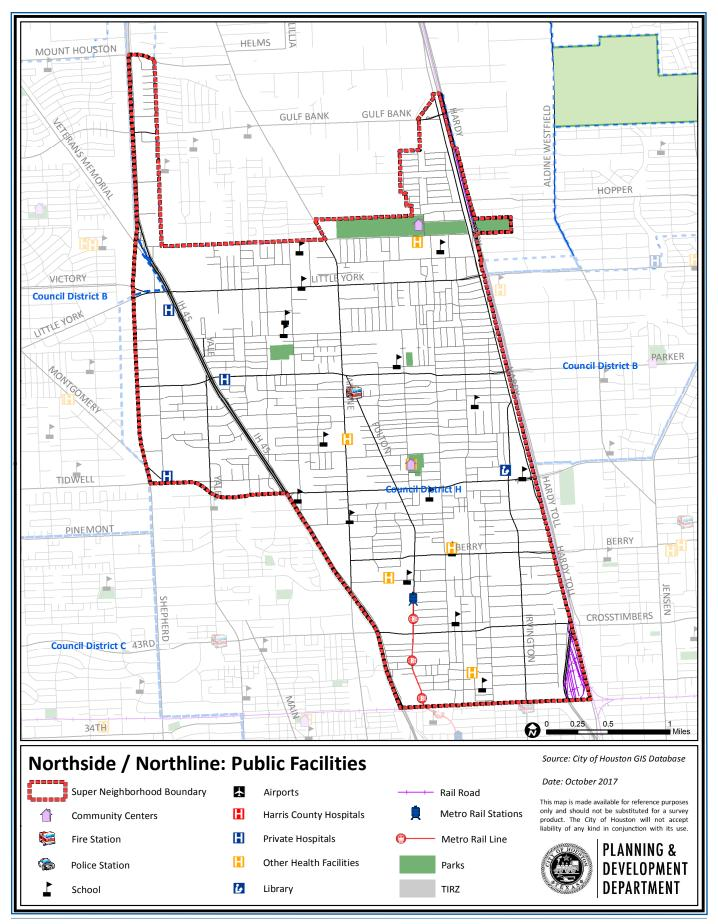
- ✓ Houston City Council District H
- ✓ Aldine Independent School District
- ✓ Houston Independent School District
- 6 Police beats (includes bordering beats)
- √ 6,480 acres (10.13 sq. miles)



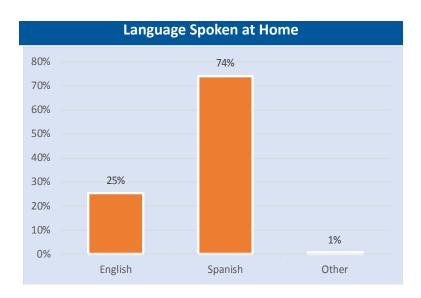
Page 1, November 2017 Northline



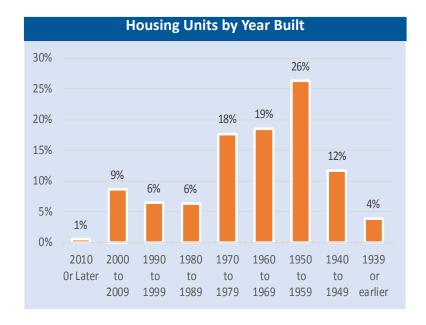
Page 2, November 2017 Northside / Northline



Page 3, November 2017 Northside / Northline









Source: U.S. Census Bureau, 2000 American Community Survey, 2011-2015 Estimates



Page 4, November 2017 Northside / Northline