AGENDA - COUNCIL MEETING - TUESDAY - JULY 3, 2007 - 9:00 A. M. COUNCIL CHAMBER - SECOND FLOOR - CITY HALL 901 BAGBY - HOUSTON, TEXAS

DESCRIPTIONS OR CAPTIONS OF AGENDA ITEMS WILL BE READ BY THE CITY SECRETARY PRIOR TO COMMENCEMENT

PRAYER AND PLEDGE OF ALLEGIANCE - Council Member Lawrence

9:00 A. M. - ROLL CALL

ADOPT MINUTES OF PREVIOUS MEETING

<u>9:30 A. M. - PUBLIC SPEAKERS</u> - Pursuant to City Council Rule 8, City Council will hear from members of the public; the names and subject matters of persons who had requested to speak at the time of posting of this Agenda are attached; the names and subject matters of persons who subsequently request to speak may be obtained in the City Secretary's Office

MAYOR'S REPORT

CONSENT AGENDA NUMBERS 1 through 43

ACCEPT WORK - NUMBER 1

 RECOMMENDATION from Director Department of Public Works & Engineering for approval of final contract amount of \$2,761,346.34 and acceptance of work on contract with PM CONSTRUCTION & REHAB, L.P. for Sanitary Sewer Rehabilitation by Sliplining and Pipe Bursting Method, WBS R-000266-00S3-4 - 6.68% under the original contract amount DISTRICTS A - LAWRENCE; B - JOHNSON; C - CLUTTERBUCK; D - EDWARDS; E - WISEMAN; F - KHAN; G - HOLM and H - GARCIA

PROPERTY - NUMBERS 2 and 3

- RECOMMENDATION from Director Department of Public Works & Engineering, reviewed and approved by the Joint Referral Committee, on request from William S. O'Donnell of Roanoke Building Company, L. P., for abandonment and sale of a 60-foot-wide road easement out of Lots 18 and 19, Block 26, located within the Scenic Woods Subdivision, Parcel SY7-110 - STAFF APPRAISERS - DISTRICT B - JOHNSON
- 3. RECOMMENDATION from Director Department of Public Works & Engineering, reviewed and approved by the Joint Referral Committee, on request from William S. O'Donnell of Roanoke Building Company, L. P., for abandonment and sale of a 60-foot-wide road easement out of Lots 6 and 7, Block 25, located within the Scenic Woods Subdivision, Parcel SY7-113 STAFF APPRAISERS DISTRICT B JOHNSON

PURCHASING AND TABULATION OF BIDS - NUMBERS 4 through 12

- 4. **EMERGENCY VEHICLES OF TEXAS, INC** for Low Profile Aircraft Rescue and Firefighting (ARFF) Vehicle through the Interlocal Agreement for Cooperative Purchasing with Houston-Galveston Area Council for the Houston Airport System \$102,360.00 Enterprise Fund
- 5. LONE STAR UNIFORMS (Bid No. 2) \$6,101,637.66, J&J CLOTHIERS \$139,930.79, STERLING'S PUBLIC SAFETY (Bid No. 2) \$130,898.50, OUTDOOR OUTFITS \$337,633.20 and LION APPAREL \$975,600.00 for Firefighter Uniforms for Fire Department 5 Years \$7,685,700.15 General Fund
- 6. ORDINANCE appropriating \$56,253.24 out of General Improvements Consolidated Construction Fund for Purchase of Office Equipment and Furniture for the Department of Health & Human Services, WBS D-000072-0002-5 under an existing contract with the State of Texas Procurement Commission **DISTRICTS F KHAN and H GARCIA**
- a. CONTRACT RESOURCE GROUP \$34,501.97, MITY-LITE, INC \$17,533.07 and WENGER CORPORATION \$4,218.20 for Office Equipment and Furniture from the State of Texas Procurement Commission's Contract for the Department of Health & Human Services DISTRICTS F KHAN and H GARCIA
- 7. **INTERNATIONAL BUSINESS MACHINES, CORP.** for Digital Video Surveillance Solution and Services through the City's Master Agreement with the Texas Department of Information Resources (DIR) for Texas CISV Master Catalog Purchases under Chapter 2157 of the Government Code for Houston Police Department \$257,730.00 Grant Fund
- 8. **TRIAD MARINE & INDUSTRIAL SUPPLY, INC** for Inflatable Military Boats with Motors and Trailers for Police Department \$98,574.00 Grant Fund
- 9. **HARTWELL ENVIRONMENTAL, INC** for Spur Gear Drive Assembly for Department of Public Works & Engineering \$38,155.00 Enterprise Fund
- 10. GTSI, CORP. for Security System Master Plan and the design of a Security Operations Center through the City's Intergovernmental Agreement with the County of Fairfax, for Computer Products and Services under Section 791.025 of the Government Code for Department of Public Works & Engineering - \$299,927.70 - Enterprise Fund
- 11. NORTH AMERICAN COMMUNICATIONS RESOURCES, INC \$1,319,978.73, AVAYA, INC \$376,368.97 and HEWLETT PACKARD COMPANY \$111,093.63 for Hardware, Software, and a Maintenance Services Agreement through the City's Master Agreement with the Texas Department of Information Resources (DIR) for Texas CISV Master Catalog Purchases under Chapter 2157 of the Government Code for Department of Public Works & Engineering Enterprise Fund
- 12. CONTRACT RESOURCE GROUP \$33,175.87 and CORPORATE EXPRESS OF TEXAS, INC \$308,938.64 for Office Furniture from the State of Texas Building and Procurement Commission's Contract through the State of Texas Cooperative Purchasing Program for Various Departments Grant Fund

RESOLUTIONS AND ORDINANCES - NUMBERS 13 through 43

- 13. RESOLUTION designating certain properties within the City of Houston as historic landmarks:
 - Dr. Mavis P Kelsey, Sr. House 2136 Brentwood Drive **DISTRICT G HOLM**
 - Roswell W. Moreland House 2147 Pelham Drive **DISTRICT G HOLM**
 - Walter Boyd House 3424 Wickersham Lane DISTRICT G HOLM
 - Joseph H. Russell House 2232 Brentwood Drive DISTRICT G HOLM
 - Benjamin Renard Homestead 4109 Lillian Street DISTRICT H GARCIA
 - Jacques P. Adoue House 2135 Looscan Lane DISTRICT G HOLM
- 14. ORDINANCE **AMENDING THE CODE OF ORDINANCES**, **HOUSTON**, **TEXAS**, relating to redesignating the Building Services Department as the General Services Department
- 15. ORDINANCE changing the name of **DEER RIDGE LOOP** located in Deer Ridge Recreational Park in Kingwood to **HUNDRED OAK CIRCLE DISTRICT E WISEMAN**
- 16. ORDINANCE consenting to the addition of 3.907 acres of land to **BRIDGESTONE MUNICIPAL UTILITY DISTRICT**, for inclusion in its district
- 17. ORDINANCE consenting to the addition of 2.4569 acres of land to **FORT BEND COUNTY MUNICIPAL DISTRICT NO. 25 OF FORT BEND COUNTY, TEXAS**, for inclusion in its district
- 18. ORDINANCE consenting to the addition of 124.35 acres of land to **FORT BEND COUNTY MUNICIPAL DISTRICT NO. 30**, for inclusion in its district
- 19. ORDINANCE consenting to the division of FORT BEND COUNTY MUNICIPAL UTILITY DISTRICT NO. 134 into FORT BEND COUNTY MUNICIPAL UTILITY DISTRICT NO. 134A, FORT BEND COUNTY MUNICIPAL UTILITY DISTRICT NO. 134B and FORT BEND COUNTY MUNICIPAL UTILITY DISTRICT NO. 134C comprising of 2337.415 acres of land
- 20. ORDINANCE consenting to the addition of 53.9576 acres of land to **FORT BEND COUNTY MUNICIPAL UTILITY DISTRICT NO. 146**, for inclusion in its district
- 21. ORDINANCE consenting to the addition of 19.7547 acres of land to **HARRIS COUNTY UTILITY DISTRICT NO. 16**, for inclusion in its district
- 22. ORDINANCE consenting to the addition of 2.00 acres of land to **HARRIS COUNTY MUNICIPAL UTILITY DISTRICT NO. 104**, for inclusion in its district
- 23. ORDINANCE consenting to the addition of 44.5794 acres of land to **HARRIS COUNTY MUNICIPAL UTILITY DISTRICT NO. 172**, for inclusion in its district
- 24. ORDINANCE consenting to the addition of 224.6745 acres of land to HARRIS COUNTY MUNICIPAL UTILITY DISTRICT NO. 383, for inclusion in its district
- 25. ORDINANCE consenting to the addition of 458.558 acres of land to HARRIS COUNTY MUNICIPAL UTILITY DISTRICT NO. 386, for inclusion in its district
- 26. ORDINANCE consenting to the addition of 1.94 acres of land to HARRIS COUNTY WATER CONTROL AND IMPROVEMENT DISTRICT NO. 84, for inclusion in its district
- 27. ORDINANCE consenting to the addition of 16.480 acres of land to **MONTGOMERY COUNTY MUNICIPAL UTILITY DISTRICT NO. 46**, **OF MONTGOMERY COUNTY**, **TEXAS**, for inclusion in its district

RESOLUTIONS AND ORDINANCES - continued

- 28. ORDINANCE consenting to the addition of 9.934 acres of land to **MONTGOMERY COUNTY MUNICIPAL UTILITY DISTRICT NO. 60 OF MONTGOMERY COUNTY, TEXAS**, for inclusion in its district
- 29. ORDINANCE consenting to the addition of 107.944 acres of land to **NORTHWEST HARRIS COUNTY MUNICIPAL UTILITY DISTRICT NO. 15**, for inclusion in its district; containing findings and other provisions relating to the foregoing subject; repealing City of Houston, Texas, Ordinance No. 2006-383
- 30. ORDINANCE appropriating \$5,657,504.00 out of Tax Increment Fund for **REINVESTMENT ZONE NUMBER TEN, CITY OF HOUSTON, TEXAS (LAKE HOUSTON ZONE)** for administrative expenses, payment of project costs and payments to **HUMBLE INDEPENDENT SCHOOL DISTRICT** as provided herein **DISTRICT E WISEMAN**
- 31. ORDINANCE amending Ordinance No. 2006-488 relating to the City's consent for the creation of the CENTRAL HARRIS COUNTY REGIONAL WATER AUTHORITY
- 32. ORDINANCE approving and authorizing contract between the City and **GROTE CONSULTING CORPORATION** for employee relations training pertaining to discipline without punishment; providing a maximum contract amount \$73,500.00 Enterprise Fund to be reimbursed by user departments
- 33. ORDINANCE approving and authorizing the submission of an application for grant assistance to the BUREAU OF JUSTICE ASSISTANCE to fund the Marshal Area Response Service II Program; declaring the City's eligibility for such grant; authorizing the Mayor to act as the City's representative in the application process; authorizing the Chief of the Houston Police Department to accept such grant funds, if awarded, and to apply for and accept all subsequent awards, if any, pertaining to the program
- 34. ORDINANCE amending City of Houston Ordinance No. 2006-628, passed on June 14, 2006 which approved and authorized the submission of the 2006 Consolidated Plan and the Grant application for the 32nd Year Community Development Block Grant ("CDBG") Program, among others
- 35. ORDINANCE approving and authorizing contract between the City of Houston and **THE ACTIVE NETWORK**, **INC** for a Web-based Online Reservation System for City Recreation Facilities for the Parks & Recreation Department; providing a maximum contract amount Initial allocation \$24,500.00 General Fund
- 36. ORDINANCE appropriating \$4,172,500.00 from Commercial Paper Series E and approving a Purchase and Sale Agreement between **5803 RICHMOND**, **LTD.**, **A TEXAS LIMITED PARTNERSHIP**, **SELLER**, and the City of Houston, Purchaser, for the purchase of a 2.2635 acre (98,598 square feet), more or less, tract of land at 5800 Richmond Avenue, consisting of Lots 16, 51, 52, 53, 54 and the east 60 feet of Lot 15, Westheimer Gardens, according to the plat thereof recorded at Volume 24, Page 8, Harris County Map Records, for the location of the District 18 Headquarters of the Houston Police Department **DISTRICT C CLUTTERBUCK**

RESOLUTIONS AND ORDINANCES - continued

- 37. ORDINANCE appropriating \$233,223.37 out of Water & Sewer System Consolidated Construction Fund and \$300,000.00 out of Drainage Improvement CPaper Series F Fund; approving and authorizing Developer Participation Contract between the City of Houston and **BUILDERS COMMUNITY DEVELOPMENT CORPORATION** for Construction of a Water, Sanitary Sewer and Storm Sewer Lines to serve Section Two of the Leland Woods Subdivision, WBS S-000800-00K8-4, R-000800-00K8-4 and M-000800-00K8-4 **DISTRICT B JOHNSON**
- 38. ORDINANCE appropriating \$358,276.18 out of Water & Sewer System Consolidated Construction Fund and \$378,000.00 out of Homeless and Housing Consolidated Fund; approving and authorizing Developer Participation Contract between the City of Houston and **INWOOD MONTGOMERY, L.P.** for Construction of Water, Sanitary Sewer and Storm Sewer Lines for the Inwood Park Subdivision, WBS S-000800-00M7-4, R-000800-00M7-4 & M-000800-00M7-4 **DISTRICT B JOHNSON**
- 39. ORDINANCE appropriating \$206,609.19 out of Water & Sewer System Consolidated Construction Fund and \$258,000.00 out of Homeless and Housing Consolidated Fund; approving and authorizing Developer Participation Contract between the City of Houston and **U. S. SOUTHERN CORPORATION** for Construction of Water, Sanitary Sewer and Storm Sewer Lines for the Venus Lake Subdivision, WBS S-000800-00M6-4, R-000800-00M6-4 & M-000800-00M6-4 **DISTRICT F KHAN**
- 40. ORDINANCE appropriating \$600,000.00 out of Public Library Consolidated Construction Fund, \$812,000.00 out of General Improvements Consolidated Construction Fund, \$205,000.00 out of Street & Bridge Consolidated Construction Fund, \$85,000.00 out of Parks Consolidated Construction Fund, \$154,400.00 out of Water & Sewer System Consolidated Construction Fund, WBS E-000JOC-0001-4, D-000108-0002-4, N-000649-0001-4, F-000585-0002-4, R-000267-00E4-4, as an additional appropriation to the existing job order contracts with WILLIAM & THOMAS, LP dba JAMAIL CONSTRUCTION, and RHJ-JOC, INC
- 41. ORDINANCE appropriating \$250,000.00 out of General Improvements Consolidated Construction Fund as an additional appropriation for Professional Engineering Services Contract between the City of Houston and **BOVAY ENGINEERS**, **INC** for Citywide Facilities Electrical Upgrade to support the New Information Technology Network (Approved by Ordinance No. 05-0853, WBS D-000119-0002-3
- 42. ORDINANCE appropriating \$1,607,326.77 out of Water & Sewer System Consolidated Construction Fund, awarding contract to **TROY CONSTRUCTION**, **L.L.P** for Water Distribution System Rehabilitation and Renewal, WBS S-000035-0V10-4; setting a deadline for the bidder's execution of the contract and delivery of all bonds, insurance, and other required contract documents to the City; holding the bidder in default if it fails to meet the deadlines; providing funding for engineering and testing, and contingencies relating to construction of facilities financed by the Water & Sewer System Consolidated Construction Fund
- 43. ORDINANCE awarding contract to **EAGLE CONSTRUCTION & ENVIRONMENTAL SERVICES**, **L.P.** for Handling and Disposal of Hazardous Materials for Various Departments; providing a maximum contract amount 3 Years with two one-year options \$2,127,490.45 General, Enterprise, Fleet Management and Storm Water Funds

END OF CONSENT AGENDA

MATTERS HELD - NUMBERS 44 through 59

44. ORDINANCE appropriating \$286,086.46 out of Water & Sewer System Consolidated Construction Fund and \$381,000.00 out of the Homeless and Housing Consolidated Fund; approving and authorizing Developer Participation Contract between the City of Houston and WATERWAY DEVELOPMENT INC for Construction of Water, Sanitary Sewer and Storm Sewer Lines for the Sterling Village Subdivision, WBS S-000800-00M3-4, R-000800-00M3-4 & M-000800-00M3-4 DISTRICT E - WISEMAN

POSTPONED BY MOTION #2007-613, 6/20/07

This was Item 52 on Agenda of June 20, 2007

45. ORDINANCE appropriating \$430,489.32 out of Water & Sewer System Consolidated Construction Fund and \$375,000.00 out of Homeless and Housing Consolidated Fund; approving and authorizing Developer Participation Contract between the City of Houston and **MIDDLEBURY PROPERTIES**, **LP** for Construction of Water, Sanitary Sewer and Storm Sewer Lines for Section Two of the Fuqua Landing Subdivision, WBS S-000800-00N2-4, R-000800-00N2-4 & M-000800-00N2-4 - **DISTRICT E - WISEMAN**

POSTPONED BY MOTION #2007-614, 6/20/07

This was Item 53 on Agenda of June 20, 2007

46. ORDINANCE appropriating \$461,639.06 out of Water & Sewer System Consolidated Construction Fund and \$420,000.00 out of Homeless and Housing Consolidated Fund; approving and authorizing Developer Participation Contract between the City of Houston and **MIDDLEBURY PROPERTIES, LP** for Construction of Water, Sanitary Sewer and Storm Sewer Lines to serve Section Four of the Clearwood Crossing Subdivision, WBS S-000800-00N1-4, R-000800-00N1-4 & M-000800-00N1-4 - **DISTRICT E - WISEMAN**

POSTPONED BY MOTION #2007-615, 6/20/07

This was Item 54 on Agenda of June 20, 2007

- 47. RECOMMENDATION from Director Building Services Department for approval of final contract amount of \$827,303.87 and acceptance of work on contract with **APACHE SERVICES, INC** for SHAPE Community Center, WBS Y-00P013-0002-4 4.46% over the original contract amount <u>DISTRICT I ALVARADO</u> TAGGED BY COUNCIL MEMBER EDWARDS

 This was Item 6 on Agenda of June 27, 2007
- 48. ORDINANCE approving and authorizing contract between the City and the HOUSTON ARTS ALLIANCE (formerly known as the CULTURAL ARTS COUNCIL OF HOUSTON/HARRIS COUNTY) for the support of the Arts Community \$10,036,000.00 Enterprise Fund TAGGED BY COUNCIL MEMBERS WISEMAN and KHAN

 This was Item 13 on Agenda of June 27, 2007
- 49. ORDINANCE approving and authorizing contract between the City and the **GREATER HOUSTON CONVENTION AND VISITORS BUREAU** for the Promotion of tourism and the solicitation of convention business \$12,810,000.00 Enterprise Fund **TAGGED BY COUNCIL MEMBER WISEMAN**This was Item 14 on Agenda of June 27, 2007
- 50. ORDINANCE creating the **ACTION BOX REINVESTMENT ZONE** for Tax Abatement purposes pursuant to Article IV of Chapter 44 of the Code of Ordinances, Houston, Texas **DISTRICT A LAWRENCE TAGGED BY COUNCIL MEMBERS HOLM and CLUTTERBUCK**
- a. ORDINANCE approving and authorizing Tax Abatement Agreement between the City of Houston, Texas and MALLOY REAL ESTATE LIMITED PARTNERSHIP, LTD. and ACTION BOX COMPANY, INC, for certain property located within the Action Box Reinvestment Zone <u>DISTRICT A - LAWRENCE</u> - TAGGED BY COUNCIL MEMBERS HOLM and CLUTTERBUCK <u>These were Items 15 and 15A on Agenda of June 27, 2007</u>

MATTERS HELD - continued

51. ORDINANCE relating to the fiscal affairs of **REINVESTMENT ZONE NUMBER TEN, CITY OF HOUSTON, TEXAS (LAKE HOUSTON ZONE)**; approving the Fiscal Year 2008 Operating Budget for the Zone - **DISTRICT E - WISEMAN**TAGGED BY COUNCIL MEMBER WISEMAN

TAGGED BY COUNCIL MEMBER WISEMAN

This was Item 19 on Agenda of June 27, 2007

- 52. ORDINANCE appropriating \$593,355.00 out of Street & Bridge Consolidated Fund and awarding contract to ISI CONTRACTING, INC for Construction and Installation of Speed Humps for the Public Works & Engineering Department; WBS N-000660-0008-4 2 Years with a one-year option TAGGED BY COUNCIL MEMBERS WISEMAN and JOHNSON
 This was Item 34 on Agenda of June 27, 2007
- 53. ORDINANCE awarding contract to **HAHN EQUIPMENT COMPANY**, **INC** for Submersible Pump Repair Services for Public Works and Engineering Department; providing a maximum contract amount 3 Years with two one-year options \$2,150,000.00 Enterprise Fund **TAGGED BY COUNCIL MEMBERS JOHNSON and GREEN**This was Item 35 on Agenda of June 27, 2007
- 54. ORDINANCE awarding contract to **COASTAL PUMP SERVICES**, **INC** for submersible pump repair services for the Public Works and Engineering Department; providing a maximum contract amount 3 Years with two one-year options \$1,100,000.00 Enterprise Fund **TAGGED BY COUNCIL MEMBERS JOHNSON and GREEN**This was Item 36 on Agenda of June 27, 2007
- 55. ORDINANCE awarding contract to **PUMPS of HOUSTON, INC** for submersible pump repair services for the Public Works and Engineering Department; providing a maximum contract amount 3 Years with two one-year options \$3,600,000.00 Enterprise Fund **TAGGED BY COUNCIL MEMBERS JOHNSON and GREEN**This was Item 37 on Agenda of June 27, 2007
- 56. ORDINANCE appropriating \$500,000.00 out of Street & Bridge Consolidated Construction Fund and approving and authorizing Interlocal Agreement between the City of Houston and TEXAS TRANSPORTATION INSTITUTE (TTI) (TEXAS A&M UNIVERSITY SYSTEM) for Professional Training and Development, WBS N-000662-0028-3
 TAGGED BY COUNCIL MEMBER WISEMAN

This was Item 44 on Agenda of June 27, 2007

57. ORDINANCE appropriating \$342,265.00 out of Drainage Improvements Commercial Paper Series F, Fund No. 4030 and approving and authorizing Professional Services Contract between the City of Houston and **DODSON & ASSOCIATES, INC** for Regional/sub-regional Stormwater Detention Analysis, WBS M-000296-0001-3; providing funding for contingencies relating to construction of facilities financed by the Drainage Improvements Commercial Paper Series F, Fund No. 4030 - **TAGGED BY COUNCIL MEMBER JOHNSON**This was Item 47 on Agenda of June 27, 2007

MATTERS HELD - continued

58. ORDINANCE appropriating \$6,140,959.95 out of Street & Bridge Consolidated Construction Fund, \$2,683.075.00 out of Water & Sewer System Consolidated Construction Fund, awarding contract to **TOTAL CONTRACTING LIMITED** for York Street Reconstruction from Polk Street to Navigation, WBS N-000698-0001-4; S-000500-0058-4 and R-000500-0058-4; setting a deadline for the bidder's execution of the contract and delivery of all bonds, insurance, and other required contract documents to the City; holding the bidder in default if it fails to meet the deadlines; providing funding for engineering, testing, project management, and contingencies relating to construction of facilities financed by the Street & Bridge Consolidated Construction Fund and the Water & Sewer System Consolidated Construction Fund - **DISTRICTS H - GARCIA and I - ALVARADO**

TAGGED BY COUNCIL MEMBERS GARCIA, CLUTTERBUCK, LOVELL and LAWRENCE This was Item 58 on Agenda of June 27, 2007

59. ORDINANCE approving and authorizing first amendment to contracts between the City and DR. PEPPER BOTTLING COMPANY OF TEXAS (#C56086) and FRESH BREW GROUP, USA (#C56087) for Soft Drink and/or Vending Marketing Partnerships - Revenue TAGGED BY COUNCIL MEMBER NORIEGA
This was Item 74 on Agenda of June 27, 2007

MATTERS TO BE PRESENTED BY COUNCIL MEMBERS - Council Member Berry first

ALL ORDINANCES ARE TO BE CONSIDERED ON AN EMERGENCY BASIS AND TO BE PASSED ON ONE READING UNLESS OTHERWISE NOTED, ARTICLE VII, SECTION 7, CITY CHARTER

NOTE - WHENEVER ANY AGENDA ITEM, WHETHER OR NOT ON THE CONSENT AGENDA, IS NOT READY FOR COUNCIL ACTION AT THE TIME IT IS REACHED ON THE AGENDA, THAT ITEM SHALL BE PLACED AT THE END OF THE AGENDA FOR ACTION BY COUNCIL WHEN ALL OTHER AGENDA ITEMS HAVE BEEN CONSIDERED

CITY COUNCIL RESERVES THE RIGHT TO TAKE UP AGENDA ITEMS OUT OF THE ORDER IN WHICH THEY ARE POSTED IN THIS AGENDA. ALSO, AN ITEM THAT HAS BEEN TAGGED UNDER CITY COUNCIL RULE 4 (HOUSTON CITY CODE §2-2) OR DELAYED TO ANOTHER DAY MAY BE NEVERTHELESS CONSIDERED LATER AT THE SAME CITY COUNCIL MEETING

NOTICE OF MEETING

OF THE

CITY COUNCIL OF THE CITY OF HOUSTON

NOTICE is hereby given that a Regular Meeting of the City Council of the City of Houston will be held **TUESDAY**, **JULY 3**, **2007** at **9:00** a.m. with the reading of the descriptions, captions or titles of the agenda items by the City Secretary to begin not earlier than 60 minutes before the scheduled commencement, in the Council Chamber, Second Floor, City Hall, 901 Bagby, for the purpose of conducting the regular business and affairs of the City of Houston listed on the attached Agenda.

WITNESS my official signature this the 29th day of JUNE, 2007.

City Secretary	

CERTIFICATE

I certify that the attached notice of meeting was posted on the Bulletin Board of the City I	Hall
of the City of Houston, Texas, on JUNE 29, 2007 at : p.m.	
by	
for Anna Russell City Secretary	

CITY COUNCIL CHAMBER - CITY HALL 2nd FLOOR - TUESDAY JULY 3, 2007 - 9:30 A.M.

AGENDA

3MIN.	3MIN.	3MIN.	
	NON-AGENDA		
3MIN.	3MIN.	3MIN.	
MR. FRANK SHERWOOD Pension	9 – 9303 Hammerly – 77080 – 713-827-7782 – Need to co	orrect an injustice on	
MS. BEVERLY LAWSON Response of City to issue	– 15007Chaseridge – Missouri City – TX – 77489 – 281	-634-2493 – Leash Law	
MS. JANEKA HECTOR – 2	2600 South Loop West, No. 270 – 77054 – 713-863-9002	2 – ACORN Housing	
MS. HELEN FRANCIS-MAC – 12307 Wrenthorpe – 77031 – 713-776-1746 – Having City pay electrical repacaused by City			
MS. CHRISTIANA JOHNS Harassment	SON – 7205 Chasewood Dr. – Missouri City – TX – 7748	89 – 281-437-1968 –	
MS. DORIS WRIGHT – 383	35 Beaver Dr. – 77029 – 713-672-8210 – Neighborhood	Issue	
MS. LILLIAN HUMPHREY	Y – 4003 Amoor – 77029 – 713-673-1747 – Deed Restric	ction in our Community	
	PREVIOUS		
1MIN.	1MIN.	1 MIN.	
MR. WES TIPTON – 4314	Fagan – 77007 – 281-932-8951 – Unnecessary utility pol	les	
	ARLES - Post Office Box 524373 - 77052-4373 - 832-453 rs W/your – B/Place under Arrest's – H/County	3-6376 – Impostor Mayor	

TO: Mayor via City Secretary

REQUEST FOR COUNCIL ACTION

SUBJECT: Accept Work for San Sliplining and Pipe B WBS# R-000266-008	Bursting Method	Page 1 of <u>1</u>	Agenda Item #		
FROM (Department or other poi	nt of origin):	Origination Date	Agenda Date		
Department of Public Works and I		6/28/07	JUL 0 3 2007		
DIRECTOR'S SIGNATURE		Council District affected:			
Michael S. Marcotte, P.E., DEE, D	Director	A, B, C, D, E, F, G, and H			
For additional information conta Roger Whitney, P.E. Sr. Assistant Director	Date and identification of prior authorizing Council action: Phone: (713) 641-9198 Ordinance No. 2002-0653 dated, 07/10/2002				
Pass a motion to approve the final contract amount, accept the work, a	contract amount of \$2,761,346.3 and authorize final payment.	4, which is approximately 6.686	% under the original		
Amount and Source of Funding: No additional funding required. Original appropriation of \$3,226,040.86 from Water and Sewer System Consolidated Construction Fund No. 755.					
SPECIFIC EXPLANATION: PROJECT NOTICE/JUSTIFICA Sliphing and ping hypotics and block Sliphing and ping hypotics and block Sliphing and ping hypotics and block Sliphing and ping hypotics are selected as a selected at the selected at th	TION: Under this project, the co	ontractor provided sanitary sewe	er rehabilitation by		
Sliplining and pipe bursting method to deteriorated sewer collection systems throughout the City. DESCRIPTION/SCOPE: This project consisted of sanitary sewer rehabilitation by sliplining and pipe bursting method. The project was awarded to PM Construction & Rehab, L.P. with an original contract amount of \$2,958,916.69. The Notice to Proceed date was 12/02/2002 and the project had 730 calendar days for completion. LOCATION: The project was located at various locations within Council Districts A, B, C, D, E, F, G, and H. CONTRACT COMPLETION AND COST: The Contractor, PM Construction & Rehab., L.P. has completed the work under the subject contract. The final cost of the project is \$2,761,346.34, which is approximately 6.68% under the original contract amount. Fewer pipe replacements, pipe bursting and saw joints were actually made than anticipated. MWBE PARTICIPATION: The MWBE goal for this project was 19%. According to the Affirmative Action and Contract Compliance Division, the actual participation was 19.56%. The contractor was awarded a "Satisfactory" rating from					
MSM:JT:RBW:JGM:FOS:jsc Attachments c: Velma Laws Michael Ho, P.E. Craig Foster					
Project File 4257-35 **A Director:	REQUIRED AUTHORSON Other Authorization:	ORIZATION C Other Authorization:	UIC ID# 20RBW187		
		Jeff Taylor, Deputy Directo	r I'U		

4257-35 Sanitary Sewer Rehabilitation by Sliplining & Pipebursting Method R-0266-S3-3 PM Construction & Rehab, L.P.

Work Order	Key Map	Subdivision	Basin	CD
22		Missing	20011	100
1	411J	Woodland Trails North	WO135	+
13	410R	Woodland Trails North Sec 3	WO133	A
14	410R	Woodland Trails North Sec 3	WO 127	$\frac{A}{A}$
2	494G	Woodland Acres	1001	$\frac{A}{B}$
3	494G	Pincrest Court	11001	B
4	494G	Pincrest Court	1001	B
19	415W	Petrocenter	FB005	B
26	454U & Y	Kashmere Gardens	IB021 & NE011	В
16	493S	Woodland Trails North		В
16 Add. #1	493S	Woodland Trails North	AS083 AS083	C
18	530Z	Westmoreland Farms	SW046	C
20	492V	Concourse	AS068	C
20 Add. #1	492V	Concourse	AS068	C
25	573C	Scottcrest	AS002	С
10	576F	Sharpstown	WCP02	D
11	576F	Freeway Manor	WCP02	E
27	616B&F	Sagemont Sec 10	SM001&NE011	1
28	616B&F	Sagemont Sec 6	SM001&NE011	E
7	530C	Westmoreland Farms	SW083	F
8	530C	Sharpstown R/P	SW083	F
9	530M	Sharpstown Indusrial Park	SW078	F
15	497J	Pincrest Court	NE006	F
17	491X	Westmoreland Farms	SW235	F
21	528V	Montlew	WJ274	F
29	616C	Sagement Sec 6	SM001&NE011	F
5	491S	Pincrest Court	SW037	G
6	491N	Briargrove	SW037	G
23	492N	Oak Estates	AS057	G
24	492S	Oak Estates	AS057	
12	410R	Freeway Manor	WO127	G H

TO: Mayor via City Secretar	Y REQUEST FOR COUNC	IL ACTION			
SUBJECT: Request for the a road easement out of Lots 18 Scenic Woods Subdivision.	bandonment and sale of a 60-foot-wide and 19, Block 26, located within the	Category	Page 1 of 2	Agenda Item #	
FDOM (Donoviewant and I					
FROM (Department or other	er point of origin):	Origination D		Agenda Date	
Department of Public Works a		6/2	3/07	JUL 0 3 200	
DIRECTOR'S SIGNATURE	Ε:	Council Distri	ct affected: B		
Michael S. Marcotte, V.E. DE	E, Director	Key Map 415S	PST	1	
For additional information c		Date and iden	tification of n	rior authorizing	
Nancy P. Collins Senior Assistant Director-Real	Phone: (713) 837-0881	Council Action	1:	Tion authorizing	
RECOMMENDATION: (SI	mmary) It is recommended City Co.	uncil approve a	council moti	on authorizing the	
abandonment and sale of a 60 Woods Subdivision. Parcel S	I-1001-Wide road easement out at Lata	19 and 10 Dia	-1-061	1 1.11 .1 ~ .	
	5 tall 19,	2,21 1. 1. 1. 1. 1.	20. e		
Amount and Source of Funding: Not Appl	Y7-110 Staff		F & A Buc	lget:	
Source of Funding. Not Appl.	cable				
SPECIFIC EXPLANATION					
 William S. O'Donnell of Roanoke Building Company, L.P., 730 Little York Road, Houston, Texas 77076, requested the abandonment and sale of a 60-foot-wide road easement out of Lots 18 and 19, Block 26, located within the Scenic Woods Subdivision. As this portion of right of way is unimproved, the posting of signs is not required. Roanoke Building Company, L.P., the abutting owner, plans to combine the street being abandoned and sold with its abutting property to use as a single-family residential lot. This transaction is Part One of a two-step process in which the applicant will first receive a City Council authorized council motion acknowledging the concept of the subject request. Upon the applicant satisfactorily completing all transaction requirements including those enumerated below, the Department of Public Works and Engineering will forward a subsequent recommendation to City Council requesting passage of an ordinance effecting the abandonment and sale. The Joint Referral Committee reviewed and approved this request. Therefore, it is recommended: 1. The City abandon and sell a 60-foot-wide road easement out of Lots 18 and 19, Block 26, located within the Scenic Woods Subdivision; 2. The applicant be required to cut, plug, and abandon the existing 18-inch storm sewer line and inlets from the manhole of the 24-inch storm sewer line along the northern property line of Lot 18 south to its terminus, at no cost to the City and under the proper permits; 3. The applicant be required to prepare drawings that show the storm sewer line being abandoned as part of this project and submit drawings to the Office of the City Engineer for plan review and approval. A copy of the council motion aballs the office of the City Engineer for plan review and approval. 					
shall be attached to the plan s	et when it is submitted for plan review;		Jopy OI t	Council motion	
psm\sy7-110.rc1.doc			\(\tau_{\tau}\)	НС ноставления	
1 1 1	REQUIRED AUTHORIZA	TION	\frown	ЛС #20PSM8864	
F&A Director:		her Authorizatio			
	And	drew F. Icken, Denning and Develo	eputy Director	r es Division	

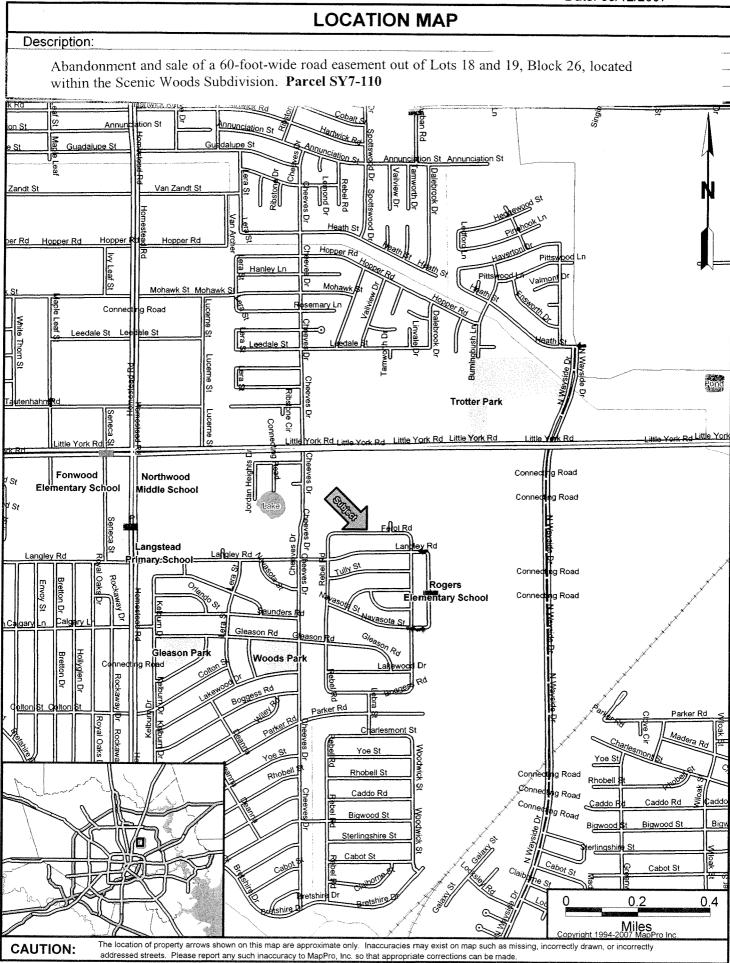
, ,	Subject: Request for the abandonment and sale of a 60-footwide road easement out of Lots 18 and 19, Block 26, located within the Scenic Woods Subdivision. Parcel SY7-110	Originator's Initials	Page

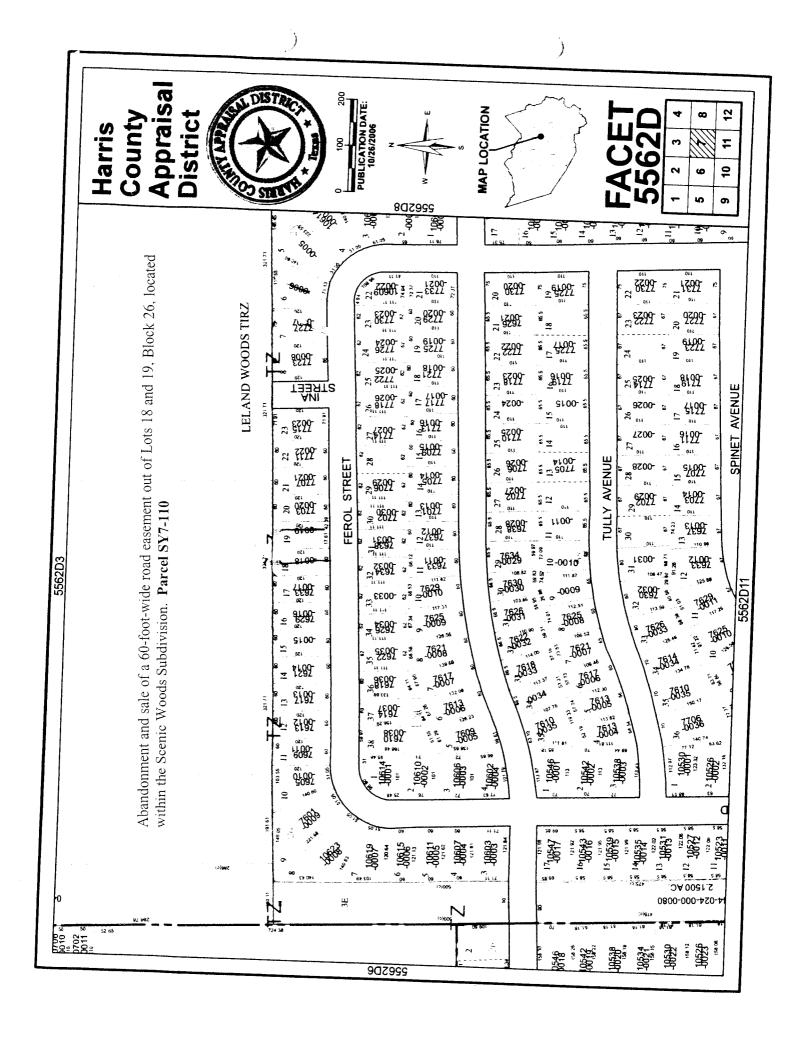
- 4. In the interest of expediting the abandonment and sale process, the applicant may choose to provide the City with a Letter of Credit (LOC), subject to the City's concurrence, covering the estimated construction cost for work required in Item 2 above in lieu of performing such work prior to finalization of the ordinance for this transaction. Should this option be selected, the applicant will be required to provide a LOC showing the City of Houston as beneficiary and in the amount of the estimated construction cost approved by the City. The LOC will be for a specific time period which may be less than but not longer than twelve months from the effective date of the ordinance for the transaction. Upon the applicant's satisfactory completion of the construction-related work as evidenced by written inspection clearance/approval by the Office of the City Engineer, PWE, at the applicant's request the City will release the LOC;
- 5. The applicant be required to obtain a letter of no objection from each of the privately owned utility companies for the right of way being abandoned and sold;
- 6. The applicant be required to furnish the Department of Public Works and Engineering with a durable, reproducible (Mylar) survey plat and field notes of the affected property;
- 7. The Legal Department be authorized to prepare the necessary transaction documents; and
- 8. Inasmuch as the value of the property interest is not expected to exceed \$25,000.00, that the value be established by staff appraisal, according to City policy.

MSM:NPC:psm

c: Phil Boriskie
Raymond D. Chong, P.E., P.T.O.E.
Marlene Gafrick
Daniel W. Krueger, P.E.
Arturo G. Michel
Reid K. Mrsny, P.E.
Marty Stein
Jeff Taylor

Date: 06/12/2007





3. The applicant be required manhole of the 24-included and abandon the exist service connections to pay the depreciated value.	ired to: (a) cut, plug, and abandon storm sewer line along the northing 8-inch sanitary sewer line we the sewer line to the 8-inch sanitue for the sanitary sewer line being dunder the proper permits;	ithin the road	easement being	h to its terming abandoned a	us, (b) cut, plug, and relocate any
2. The applicant be requi	- f t				
2 The second :	red to secure the consent and parti	cipation of all 1	the abutting pro	perty owners:	
1. The City abandon and Woods Subdivision;	I sell a 60-foot-wide road easeme	nt out of Lots	6 and 7, Block	25, located v	vithin the Scenic
transaction requirements forward a subsequent recand sale. The Joint Reference	One of a two-step process in whi edging the concept of the subject including those enumerated belocommendation to City Council records Committee reviewed and appropriate the committee reviewed and appropriate the control of the con	ow, the Depart questing passage oved this reque	on the applicant the same of Public ge of an ordinal est. Therefore, i	nt satisfactorile Works and nee effecting to it is recommen	y completing al Engineering wil the abandonmen ided:
Woods Subdivision. As Building Company, L.P. property to use as a single		unimproved, the mbine the street	6 and 7, Block ne posting of si et being abando	c 25, located vigns is not reconed and sold	within the Sceniquired. Roanoke with its abutting
SPECIFIC EXPLANA	TION:	***************************************			
Amount and Source of Funding: No	t Applicable		4421a	F & A Budg	get:
abandonment and sale o Subdivision. Parcel SY	i a oo-ioot-wide toad easement of	it of Lots 6 and	1 / Block 25 1a	reated within	the Comia Wine
Senior Assistant Director RECOMMENDATION	N: (Summary) It is recommend	ed City Counc	cil approve a	council motio	n authorizing th
For additional information Nancy P. Collins		1.0	Date and identi Council Action:	fication of pr	ior authorizing
Michael S. Marcotte, P.	E., DEE, Director	K	Key Map 415S	P\$11,	
DIRECTOR'S SIGNA	AVURE:		Council Distric	t affected: B	
Department of Public V	Vorks and Engineering		6/28	3/07	JUL 0 3 20
FROM (Department of	or other point of origin):		Origination Da		Agenda Date
EROM (D					
3	Lots 6 and 7. Block 25. located	within the	# 7	1 of 2	Agenda Iten
road easement out of Scenic Woods Subdivi		0-foot-wide	Category	Page	Agondo Ita-

Other Authorization:

Other Authorization:

Andrew F. Jeken, Deputy Director

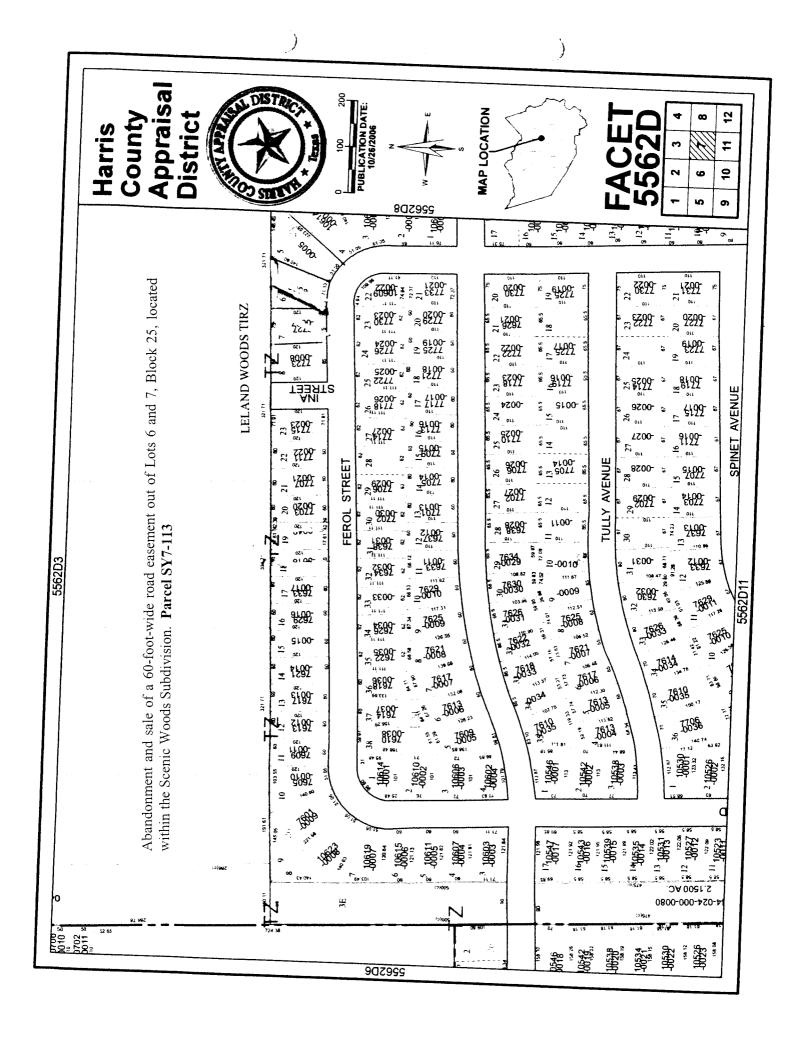
Planning and Development Services Division

	~	Subject: Request for the abandonment and sale of a 60-footwide road easement out of Lots 6 and 7, Block 25, located within the Scenic Woods Subdivision. Parcel SY7-113	Originator's Initials	Page of
- 5				

- 4. The applicant be required to prepare drawings that show the storm sewer line and the sanitary sewer line being abandoned and/or relocated as part of this project and submit drawings to the Office of the City Engineer for plan review and approval. A copy of the council motion shall be attached to the plan set when it is submitted for plan review;
- 5. In the interest of expediting the abandonment and sale process, the applicant may choose to provide the City with a Letter of Credit (LOC), subject to the City's concurrence, covering the estimated construction cost for work required in Item 3 above in lieu of performing such work prior to finalization of the ordinance for this transaction. Should this option be selected, the applicant will be required to provide a LOC showing the City of Houston as beneficiary and in the amount of the estimated construction cost approved by the City. The LOC will be for a specific time period which may be less than but not longer than twelve months from the effective date of the ordinance for the transaction. Upon the applicant's satisfactory completion of the construction-related work as evidenced by written inspection clearance/approval by the Office of the City Engineer, PWE, at the applicant's request the City will release the LOC;
- 6. The applicant be required to obtain a letter of no objection from each of the privately owned utility companies for the right of way being abandoned and sold;
- 7. The applicant be required to furnish the Department of Public Works and Engineering with a durable, reproducible (Mylar) survey plat and field notes of the affected property;
- 8. The Legal Department be authorized to prepare the necessary transaction documents; and
- 9. Inasmuch as the value of the property interest is not expected to exceed \$25,000.00, that the value be established by staff appraisal, according to City policy.

MSM:NPC:psm

c: Phil Boriskie
Raymond D. Chong, P.E., P.T.O.E.
Marlene Gafrick
Daniel W. Krueger, P.E.
Arturo G. Michel
Reid K. Mrsny, P.E.
Marty Stein
Jeff Taylor



	REQUEST FOR COUN	ICII ACTION			
TO: Mayor via City Secretary				D.C.	// ***
Subject: Purchase of a Low Profile Aircraft Rescue and Firefighting (ARFF) Vehicle Through the Houston-Galveston Area Council for the Houston Airport System S33-N22423-H		Category #	Page 1 of 1	# 7398 Agenda Item	
FROM (Department or other) Calvin D. Wells	point of origin):	Origination I	Date	Agenda Date	
City Purchasing Agent Finance and Administration Department		June 20, 2007		JUL 0 3 2007	
DIRECTOR'S SIGNATURE	Council Distr B	ict(s) affected			
For additional information contact: Richard Hrachovy Phone: (281) 230-8002 Ray DuRousseau Phone: (713) 247-1735 Date and Identification of prior authorizing Council Action:			g		
RECOMMENDATION: (Sumi	nary)				

Approve the purchase of a low profile ARFF vehicle through the Houston-Galveston Area Council (H-GAC) in the amount of \$102,360.00 for the Houston Airport System.

Award Amount: \$102,360.00

F & A Budget

\$102,360.00 - HAS-AIF Capital Outlay Fund (8012)

SPECIFIC EXPLANATION:

The City Purchasing Agent recommends that City Council approve the purchase of a low profile ARFF vehicle through the Interlocal Agreement for Cooperative Purchasing with H-GAC in the amount of \$102,360.00 for the Houston Airport System, and that authorization be given to issue a purchase order to the H-GAC contractor, Emergency Vehicles of Texas, Inc. This vehicle will be used at the George Bush Intercontinental Airport by the Department's ARFF personnel to respond to small aircraft emergencies and to extinguish fires at the airport's parking garages and tunnels with low clearances that conventional ARFF vehicles cannot access.

This new low profile ARFF vehicle consists of a cab and chassis mounted with a firefighting body and associated firefighting equipment. It will meet the EPA's current emission standards for vehicles with diesel engines. This vehicle will come with warranties of three years/36,000 miles on the cab and chassis, twenty years on the firefighting body and one year on the firefighting equipment. The life expectancy is twelve years. The new vehicle will replace Shop No.18842, an existing fifteen-year-old unit that has reached its life expectancy and it will be sent to auction for disposition.

Buyer: Conley Jackson Requisition No. 1005287

F&A Director:

REQUIRED AUTHORIZATION Other Authorization:

Other Authorization:

m 15 /17

~	-
L	/
r	`

					R
	REQUEST FOR COUNC	CIL ACTION			
	10: Mayor via City Secretary			RCA	# 7375
	Subject: Formal Bids Received for Firefighter Uniforms for the Department S32-S22095	e Fire	Category #	Page 1 of 3	Agenda Item
	FROM (Department or other point of origin):				Polycaso
	Calvin D. Wells	Origination D	ate	Agenda Date	
4	City Purchasing Agent Finance and Administration Department	June 25	, 2007		3 20 0 7
Y	flem Dulls	ct(s) affected			
	Karan Dunant				g
	Approve various awards, as shown below, in an amount not to the Fire Department.	o exceed \$7,	685,700.15	for firefighter	uniforms for
	Estimated Spending Authority: \$7,685,700.15 (5 years)			F & A Budget	
-	\$7,685,700.15 General Fund (1000) (FY08 \$1,500,000.00))			
-	SPECIFIC EXPLANATION:	,			

The City Purchasing Agent recommends that City Council approve various awards, as shown below, in an amount not to exceed \$7,685,700.15 for firefighter uniforms for the Fire Department. It is further requested that authorization be given to issue purchase orders, as needed for a 60-month period. The City Purchasing Agent may terminate these agreements at any time upon 30-days written notice to the suppliers. These awards consist of various types of shirts, pants, hats, belts, ties, epaulettes, rain gear and dress uniforms to be worn by the Fire Department classified personnel citywide.

This project was advertised in accordance with the requirements of the State of Texas bid laws. Eighty-seven prospective bidders viewed the solicitation document on SPD's e-bidding website, and eleven bids were received as outlined below:

Lone Star Uniforms (Bid No. 2): Award on its low bid meeting specifications for Group I, Item Nos. 1 through 19 (shirts and pants), Group IX, Item Nos. 129 through 132 and Item Nos. 134 and 135 (over sized garments) in an amount not to exceed \$6,101,637.66.

Company **Total Amount** 1. Lone Star Uniforms (Bid No. 1) 232,000.00 (Partial Bid/Higher Unit Cost) 2. Sterling's Public Safety (Bid No. 1) \$ 1,361,115.00 (Partial Bid/Higher Unit Cost) 3. Unico Corporation \$ 4,051,978.44 (Partial Bid/Higher Unit Cost) 4. VF Image Wear \$ 5,003,983.10 (Did Not Meet Specifications) 5. Sterling's Public Safety (Bid No. 2) \$ 5,744,075.40 (Did Not Meet Specifications) 6. J&J Clothiers \$ 5,942,590.74 (Did Not Meet Specifications) 7. Lone Star Uniforms (Bid No. 2) \$ 6,101,637.66 8. Lion Apparel \$ 6,674,488.00 9. C&G Wholesale \$ 7,225,585.92

J&J Clothiers: Award on its low bid for Group II, Item Nos. 20 through 25 (uniform hats), and low bid meeting specifications for Group III, Item Nos. 26 through 41 (belts) in an amount not to exceed \$139,930.79.

	REQUIRED AUTHORIZATION		(5) NDT
F&A Director:	Other Authorization:	Other Authorization:	(3)14.0 (

	Date:			
	Date.	Subject: Formal Bids Received for Firefighter Uniforms for the Fire	Originator's	Page 2 of 3
	6/25/2007	Department	Initials	
		S32-S22095		
-			VD	

Company 1. Sterling's Public Safety (Bid No. 2) 2. C&G Wholesale 3. J&J Clothiers 4. Lion Apparel 5. Lone Star Uniforms (Bid No. 2) 6. VF Image Wear	Total Amount \$ 57,362.00 (Partial Bid/Did Not Meet Specifications) \$ 58,936.32 (Partial Bid/Did Not Meet Specifications) \$139,930.79 \$150,624.00 \$147,243.14 \$202,663.05
--	--

Sterling's Public Safety (Bid No. 2): Award on its low bid for Group IV, Item Nos. 42 and 43 (ties), Group V, Item Nos. 44 through 51 (epaulettes) and Group VIII, Item Nos. 90 through 128 (badges, hat pins and collar insignia) in an amount not to exceed \$130,898.50.

Company	Total Amount
1. Sterling's Public Safety (Bid No. 2)	\$130,898.50
2. J&J Clothiers	\$206,715.86
3. Lone Star Uniforms (Bid No. 2)	\$211,138.58
4. Lion Apparel	\$229,922.50
5. C&G Wholesale	\$271,424.89
6. VF Image Wear	\$320,258.60

Outdoor Outfits: Award on its low bid for Group VI, Item Nos. 52 through 83 (rain gear) in an amount not to exceed \$337,633.20.

Company	<u>Total Amount</u>		
1. Outdoor Outfits	\$	337,633.20	
2. Lion Apparel	\$	377,658.00	
3. VF Image Wear	\$	877,680.00	

<u>Lion Apparel</u>: Award on its low bid for Group VII, Item Nos. 84 through 89 (dress uniforms) in an amount not to exceed \$975,600.00.

 Company
 Total Amount

 1. C&G Wholesale
 \$ 317,300.00 (Partial Bid/Higher Unit Cost)

 2. Lion Apparel
 \$ 975,600.00

 3. Canterbury Clothing
 \$1,080,300.00

 4. VF Image Wear
 \$1,450,950.00

Group IX, Item No. 133 is not being awarded.

M/WBE Subcontracting:

This bid was issued with a 6% goal for M/WBE participation.

J&J Clothiers has designated the below named company as its certified M/WBE subcontractor:

NameType of WorkDollar AmountLone Star Uniformsembroidery service\$8,395.85

Lone Star Uniforms (Bid #2) has designated the below named company as its certified M/WBE subcontractor:

NameType of WorkDollar AmountGraphic Resultsembroidery service\$366,098.26

Date: 6/25/2007	Subject: Formal Bids Received for Firefighter Uniforms for the Fire Department S32-S22095	Originator's Initials	Page 3 of 3	7
	032 022073	VD		1

Lion Apparel has designated the below named company as its certified M/WBE subcontractor:

Name

Dollar Amount

Lone Star Uniforms

Type of Work embroidery service

\$58,536.00

Attachment: M/WBE zero percent goal document approved by the Affirmative Action Division for Outdoor Outfits.

The Affirmative Action Division will monitor this award.

Buyer: Veronica Douglas, CPPB

Estimated Spending Authority:

DEPARTMENT	FY 2008	OUT YEARS	TOTAL
FIRE	\$1,500,000.00	\$6,185700.15	\$7,685,700.15

File location: http://choice.net/spd/forms.html



CITY OF HOUSTON

Interoffice

linance & Administration Department Strotegic Purchasing Division (SPD)

Correspondence

REVISED: 11/15/2005

To: Kevin M. Coleman, C.P.M. Assistant Furchasing Agent	From: Veronica Douglas, CPPB
	Date: April 16, 2007
	Subject: MWBE Participation Form
I am requesting a <u>walver</u> of the MWBE Goal: Yes ⊠	No ☐ Type of Solicitation: Bid ☑ Proposal ☐
I am requesting a NWBE goal below 11% (To be completed by S	PD, and prior to advertisement): Yes No
I am requesting a revision of the MWBE Goal: Yes	No Original Goal: 6% New Goal: 0%
If requesting a revision, how many solicitations were rece	ived: 11
Solicitation Number: \$22095	Estimated Dollar Amount: \$6,615,473.00
Anticipated Advertisement Date:	Solicitation Due Date:
Goal On Last Corptract: 6%	Was Goal met: Yes ☐ No ☒
If goal was not must, what did the vendor achieve: 5%	<i>조실 사용적인 회계에</i> 다른 호텔 시간 (프로토트 프리트 프로젝트 프로
Name and Intent of this Solicitation: Fire Fighter Uniforms	
Rationale for requesting a Waiver or Revision (Zero percent To be completed by SPD) This award consists of various types of uniforms for the I manufactures the product from start to finish as well as sl. Therefore, we are requesting a revised zero percent goal left.	Fire Department The supplier that is being recommended up directly from their facility to the City of Houston site
Concurrence: WOND OUGH CIPD SPD Mitiator Concurrence: SPD Mitiator Ve ma Laws, Director Affirmative Action	Division Manager Kevin M. Coleman, C.P.M. Assistant Purchasing Agent
* Signature is required, if the request is for zero percent h	대한 화사 교통과 전 화면에 있다면서 하는 사람들이 되는 사람들이 되는 것이 되는 것이 되었다면서 전 점점이 되는 것이 되는 것이 없는 것이다.

SUB		of office equipment and furn		Page	Agenda
	for the De	ocurement Commission's Co epartment of Health and Hum D-000072-0002-5		1 of 1	6 6A
FRO	M (Department or o	other point of origin):	Origination Date	Agenda	Date
3	ing Services Depart		6.19.07	P	
DIRECTOR'S SIGNATURE: Council Districts affected: F, H Issa Z. Dadoush, P.E.					
For additional information contact: Jacquelyn L. Nisby Phone: 713-247-1814 Date and identification of prior au Council action:			ıthorizin	g	
RECOMMENDATION: Approve purchase of furniture and office equipment for the Health and Human Services Department, appropriate funds and authorize issuance of purchase of pur					lealth and of purchase
1	u nt and Source of 53.24 General Impr	Funding: rovements Consolidated Cor	nstruction Fund (4509)	udget:	0
to pu	rchase office/patio t	furniture and public speaking	partment recommends that City Councing equipment for the West End and Strices (DHHS), from the following vendon	Southwes	t Multi-Service

<u>VENDOR</u>	DESCRIPTION	<u>PRICE</u>
Contract Resource Group	Allsteel Systems Furniture	19,457.98
Contract Resource Group	Exterior patio furniture	11,743.91
Contract Resource Group	The HON Company seating	3,300.08
MITY-Lite, Inc.	Stackable/versatile furniture	17,533.07
Wenger Corporation	Public Speaking Equipment	4,218.20
TOTAL COST		\$56 253 24

PROJECT LOCATIONS:

West End Multi Service Center

Southwest Multi Service Center

170 Heights Blvd (493E)

6400 High Star (531E)

PROJECT DESCRIPTION: The furniture will be used to furnish administrative offices, exterior patio areas for visitors, and public speaking needs for DHHS at the West End and Southwest Multi Service Centers. This purchase consists of office furniture to replace existing non-uniform, outdated furniture and to supplement the lack of furniture inventory. The exterior furniture is to provide seating for the community to gather on the facility grounds. The furniture will be covered under a five year manufacturer's warranty and will have a life expectancy of 10-15 years.

Sections 271.081 through 271.083 of the Texas Local Government Code provide the legal authority for local governments to participate in the State of Texas Purchasing Program.

IZD:JLN:RAV:LC:CM:ps

REQUIRED AUTHORIZATION CUIC ID# 25RAV159
Other:

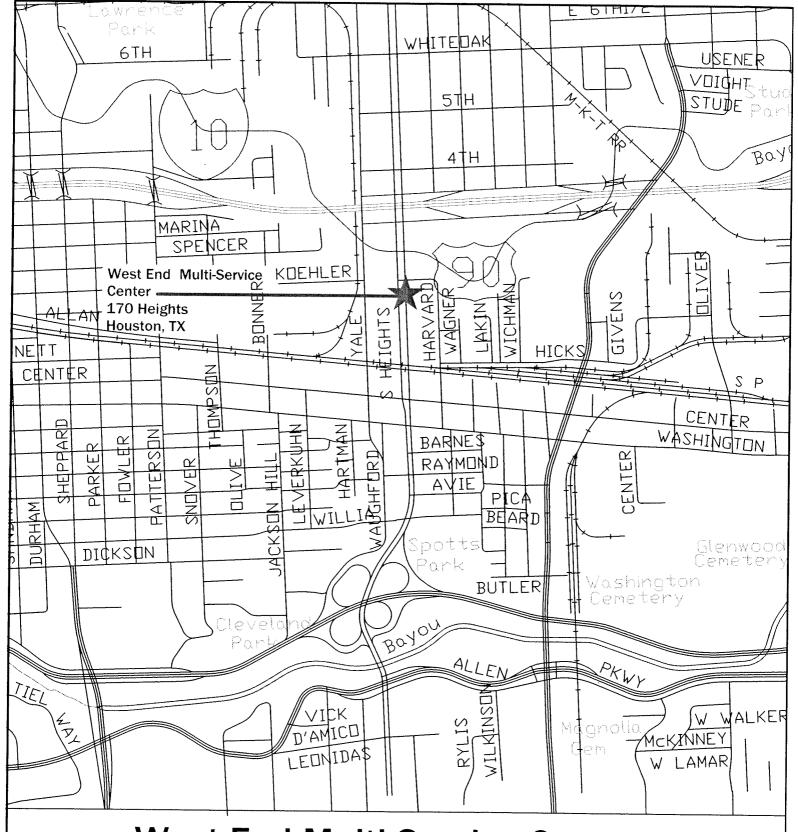
Building Services Department:

Otner

Wendy Teas Heger, AlA

Chief of Design and Construction Division

110



West End Multi-Service Center Equipment

170 Heights (Key Map 493E)

COUNCIL DISTRICT "H"

KEYMAP No. 493E



Southwest Multi-Service Center Equipment

6400 High Star (Key Map 531E)

	TO: Mayor via City Secretary	REQUEST FOR COUNCIL ACTION TO: Mayor via City Secretary				
	Subject: Purchase of a Digital Video Surveillance Solution an through the City's Master Agreement with DIR for Texas CIS Catalog Purchases Under Chapter 2157 of the Government (Contract No. C56844)	SV Master	Category # 4 & 5	Page 1 of 1	A# 7488 Agenda Item	
1	FROM (Department or other point of origin): Calvin D. Wells City Purchasing Agent Finance and Administration Department	Origination I June 12		Agenda Date		
\\	DIRECTOR'S SIGNATURE	Council Distr				
For additional information contact: Joseph Fenninger Ray DuRousseau Phone: (713) 308-1708 Phone: (713) 247-1735 Date and Identification of prior authorizing Council Action:				ng		
	RECOMMENDATION: (Summary) Approve the purchase of a digital video surveillance solution through the City's Master Agreement with the Texas Departm CISV Master Catalog Purchases.	and services nent of Inforn	in the total nation Reso	amount of \$2 urces (DIR) f	257,730.00 or Texas	
	Awarded Amount: \$257,730.00			F & A Budge	t	
	\$257,730.00 - State of Texas Criminal Justice Division Grant					
A COMPANY OF THE PARTY OF THE P	SPECIFIC EXPLANATION: The City Purchasing Agent recommends that City Council ap solution and services in the total amount of \$257,730.00 th Texas CISV Master Catalog purchases for the Houston Polici issue a purchase order to DIR's Go Direct Vendor, Internation The scope of work requires the contractor to design and solution for 14 interrogation rooms, 2 lineup rooms, 2 susperooms for the Department's Robbery, Homicide, Auto Additionally, ten portable laptops will be configured as mobil to record statements in the field and seamlessly integrate wis software from InsightVideonet, hardware components such a well as configuration and implementation services.	rough the Ci ce Department al Business implement ect staging an Theft, Juvile DVS syste	ity's Masternt, and that in Machines, of a Digital Vinceas, 1 hold enile and ems, allowing solution. The	Agreement vauthorization Corp. deo Surveilla ing cell and dentification g Department total solution.	with DIR for be given to ance (DVS) polygraph Divisions.	
1	•					

The DVS solution will allow for color digital audio and video recordings of interrogations, statements and lineups; and general surveillance of certain areas such as holding cells and suspect staging areas. All digital audio and video data will be encrypted, captured and catalogued in a secured database for search, retrieval, and play back. Each digital recording contains an audit trail in order to satisfy legal chain of custody requirements. The DVS solution will replace twenty-year-old equipment that has exceeded its life expectancy.

Buyer: Frank Rodriguez

REQUIRED AUTHORIZATION			
F&A Director:	Other Authorization:	Other Authorization:	

TO. Manuscia Cit. C	REQUEST FOR COU	NCIL ACTION				
TO: Mayor via City Secretary				RCA	\ # 7455	
Subject: Formal Bid Received for and Trailers for the Police Dep S33-N22401	or Inflatable Military Boats w artment	rith Motors	Category #	Page 1 of 1	Agenda Item	
FROM (Department or other point Calvin D. Wells	of origin):	Origination	Date	Agenda Date		
City Purchasing Agent /Finance and Administration Department		June 0	June 08, 2007		JUL 0 3 2007	
DIRECTOR'S SIGNATURE	ue	Council Dist	rict(s) affected			
For additional information contact: Joseph Fenninger Ray DuRousseau	Phone: (713) 308-1708 Phone: (713) 247-1735	Date and Identification of prior authorizing Council Action:				
RECOMMENDATION: (Summary Approve an award to Triad Mar inflatable military boats with mo	ine & Industrial Supply, Inc.	on its sole bic ce Departmen	f in the amou t.	int of \$98,57	4.00 for	
				F & A Budget	t	
Award Amount: \$98,574.00			1			

The City Purchasing Agent recommends that City Council approve an award to Triad Marine & Industrial Supply, Inc. on its sole bid in the amount of \$98,574.00 for three inflatable military boats with motors and trailers for the Police Department, and that authorization be given to issue a purchase order. These boats will be used citywide by the Department for security and tactical operations in area waterways, including the Port of Houston. They will also support operations in ship boarding, ship searches and security sweeps on waterfront areas.

This project was advertised in accordance with the requirements of the State of Texas bid laws. Five prospective bidders viewed the solicitation document on SPD's e-bidding website and one bid was received. Because only one bid was received, Strategic Purchasing contacted the other prospective bidders to determine why they did not bid on these military boats. The responses indicated that the others bidders could not be competitive, or could not meet the City's specifications; therefore, they elected not to bid. Strategic Purchasing also conducted a market survey of other sources and governmental agencies that may have purchased comparable military boats. Upon comparison of pricing information received from these sources, Triad Marine & Industrial Supply, Inc.'s unit price of \$32,858.00 is considered fair and reasonable.

This new equipment will come with warranties of three years on the boat and motor, and one year on the trailer, and the life expectancy is 15 years. These inflatable military boats will be additions to the Department's fleet and will expand the operational effectiveness of the Department's Dive and S.W.A.T. teams in area waterways.

Buyer: Conley Jackson Requisition No. 10020235

5-29-07

F&A Director: Other Authorization: Other Authorization:

Other Authorization:

	1	REQUEST FOR COUN	CIL ACTION			-
	TO: Mayor via City Secretary				RCA	\# 7451
	Subject: Formal Bids Received for a Spur Gear Drive Assembly for the Category		Category #	Page 1 of 1	Agenda Item	
	Public Works & Engineering Depa	ngineering Department 4		4		
	S23-N22452					
					***	7
	FROM (Department or other point of o	origin):	Origination I)ate	Agenda Date	· · · · · · · · · · · · · · · · · · ·
- 1	Calvin D. Wells					
	City Purchasing Agent		June 11	1, 2007	1991 0	3 2007
#	Finance and Administration Depar DIRECTOR'S SIGNATURE	iment			l	~ COO!
7, F	Galuin DWells		Council Distr	ict(s) affected		
B	For additional information contact:		Data and Idar	rtification of		
		Phone: (713) 837-7425	Council Actio	imicanon of J n:	orior authorizii	ng
- 1	•	Phone: (713) 247-1735	Jounen Actio	***		
R	RECOMMENDATION: (Summary)					
A	Approve an award to Hartwell Envi	ronmental, Inc. on its sole	bid in the tot	al amount o	f \$38,155.00	for a spur
g	pear drive assembly for the Public	Works & Engineering Dep	artment.			opui
-					E O A S	
	Award Amount: \$38,155.00				F & A Budget	Ī
	•					
	\$38,155.00 PWE-W&S System O	perating Fund (8300)				
C	PECIFIC EXPLANATION:	•				
T	he City Purchasing Agent recom-	mende that City Council -	nnrous see	nonal to the		
0	he City Purchasing Agent recoming its sole bid in the total amour	nonus mar only council a	pprove an av	ward to Har	well Environ	mental, Inc.
E	on its sole bid in the total amount of \$38,155.00 for a spur gear drive assembly for the Public Works & Engineering Department and that authorization be given to issue a purchase order. The drive assembly is					
n	eeded to operate a clarifier used t	o separate out solids in th	e wastewater	rtreatment i	THE UNIVE &	assembly is
				•		
T	his project was advertised in ac	cordance with the requir	ements of th	ne State of	Texas bid la	aws. Eight
ĮΡΙ	rospective bidders viewed the sol	icitation document on SP	D's e-biddina	website an	d one hid wa	s received
P	rospective interested bidders we	re contacted to determin	e the reason	for the lim	ited hid resn	onse The
DI	bidders contacted stated that they could not be competitive and therefore elected not to bid. The sole bid price is in line with the City's estimate for this equipment and is considered fair and reasonable, based on					
bi	nce is in line with the City's estin	nate for this equipment a	nd is conside	ered fair an	d reasonable	, based on
01	ther bids received for similar equip	ment.				
TI	he unit will be installed by City c	rews at the Wastewator (Operations D	lant laasts -	ot 7440 O''	1.0-1
R	oad. This unit will replace a 2	20-vear-old unit that has	heralions P	iaiii located te life ovec		
	orkmanship are warranted for one	year and the life expects	ncv of this un	it is 15 veer	скапсу. Ма s	iterials and
		, and and mo oxpoola	, or ano an	ii io yeai	J .	
Bu	ıyer: Roy Breaux					
					1.0	>
						,
					<u>4.</u>	
					**************************************	in the state of th
					•••	
		REQUIRED AUTHORI	ZATION			NUT
F&	A Director:	Other Authorization:		Other Authori	zation:	1 701

REQUEST FOR COUN	CIL ACTION		
TO: Mayor via City Secretary		RCA	# 7486
Subject: Purchase of a Security System Master Plan through Intergovernmental Agreement with the County of Fairfax, for Products and Services Under Section 791.025 of the Gover (Contract No. 4600007160)	or Computer 185	Page 1 of 1	Agenda Item
FROM (Department or other point of origin): Calvin D. Wells	Origination Date	Agenda Date	/0
City Purchasing Agent Finance and Administration Department	June 26, 2007	JUL 03	2007
DIRECTOR'S SIGNATURE	Council District(s) affected All	1	
For additional information contact: Gary Norman Ray DuRousseau Phone: (713) 837-7425 Phone: (713) 247-1735 RECOMMENDATION: (Summary)	Date and Identification of Council Action:	prior authorizin	g
Approve the purchase of a Security System Master Plan and total amount of \$299,927.70 through the City's Intergovernm computer products and services.	I the design of a Security ental Agreement with the	Operations Cooperations Cooperations	enter in the airfax, for
Awarded Amount: \$299,927.70		F & A Budget	
\$299,927.70 - Water and Sewer System Operating Fund (830	00)		
SPECIFIC EXPLANATION: The City Purchasing Agent recommends that City Council approve the design of a Security Operations Center for the Public Works \$299,927.70 through the City's Intergovernmental Agreement wit services and that authorization be given to issue a purchase order Alliance contractor, GTSI Corp.	and Engineering Departm	ent in the total	amount of
The scope of work requires the contractor to provide a Security Security Operations Center. In addition, the contractor will develo Security Vulnerability Assessment will be used to further assess a security needs. The contractor will inspect up to 42 water and 3 analyze and recommend the integration of a wireless security netwand perform a cost analysis of possible countermeasures to determ implemented.	nd develop the Departmen wastewater facilities; as:	sults of the Wa it's Public Utilition sess the existin	ter System es Division g security;
The City completed a Water System Security Vulnerability Assessn the vulnerability assessment to address the characterization of the wand prioritization of adverse consequences, determination of critic evaluation of existing countermeasures, and analysis for current reduction. The vulnerability assessment will serve as a resource security system master plan.	rater system, its mission are all assets that might be suited and developed the suite and developed th	id objectives, ide ubject to maleve	entification olent acts,

M/WBE Subcontracting:

GTSI Corp. has designated the below-named company as its certified M/WBE subcontractor:

<u>Name</u>

Type of Work

Dollar Amount

<u>Percentage</u>

1/12

Software Decisions, Inc.

Preliminary Design of the Security Operations Center

\$29,992.77

10%

Buyer: Murdock Smith

REQUIRED AUTHORIZATION

Other Authorization:

Other Authorization:

F&A Director:

-					
TO 14	REQUEST FOR COUN	NCIL ACTION			
TO: Mayor via City Secretary				RCA	# 7425
Subject: Purchase of Hard	lware, Software, and a Maintenan	ce Services	Category #	Page 1 of 2	Agenda Item
Agreement inrough the (JIV's Master Agreement with the I	OIR for	4 & 5		rigerida item
Texas CISV Master Catal	log Purchases Under Chapter 215	7 of the			
Government Code (Contr	act No. C56844)				/
FROM (Department or other	point of origin):	Origination I)ate	Agenda Date	/ •
Calvin D. Wells		o against on 1	att	Agenda Date	
City Purchasing Agent		June 11	2007		
Finance and Administration	n Department		, 2007	JUL 0	3 2007
DIRECTOR'S SIGNATURE		Council Distri	ot(a) offerted	i	
Mluin S	Tills	All	ici(s) affected		
For additional information co	ntact:		tification of r	wion outh	
Gary Norman	Phone: (713) 837-7425	Date and Identification of prior authorizing Council Action:			ıg
Ray DuRousseau RECOMMENDATION: (Sum	Phone: (713) 247-1735				
\$1,807,441.33 through the (DIR) for Texas CISV Masi	ardware, software, and a mainten City's Master Agreement with the ter Catalog Purchases.	Texas Depar	tment of Inf	ormation Res	mount of ources
Awarded Amount: \$1,807,				F & A Budget	
\$ 1,385,072.36 - Combined \$ 422,368.97 - Water and \$ 1,807,441.33 - Total SPECIFIC EXPLANATION:	l Utility Systems General Purpose I Sewer System Operating Fund (Fund (8305) 8300) FY08			
The City Purchasing Agent maintenance services agre with DIR for Texas CISV Mauthorization be given to iss	recommends that City Council appeared in the total amount of \$1,8 aster Catalog Purchases for the Figure purchase orders to the DIR's 6	307,441.33 thi Public Works & Go Direct Ven	rough the C LEngineerir dors, as sh	City's Master / ng Departmen own below.	Agreement it, and that
North American Commung Jupgrade the existing Avaya	nications Resources, Inc.: App call center system in the amount	rove the purc of \$1,319,978	hase of ha .73.	rdware and s	oftware to
This purchase consists of A	vaya Communication Manager 4.	0. 2 media Se	ervers 2 ma	ndia convor ma	adona 44

media gateways, 2 ethernet switches, multi local area network interface, internet provider server interfaces, voice announcement over local area network interface, and 10 telephone sets. This purchase also includes 615 Universal Enterprise Edition licenses of Communication Manager 4.0, 10 extensions to cellular R6 licenses, 51 Call Center Business licenses, 48 Contact Center Express R2.1 licenses, 10 Softphone R5 licenses, 230 Application Enablement Services 4.0 licenses, 10 Softphone licenses, 10 IP Agent licenses, and an Integrated Management R4.0 license.

Avaya, Inc.: Approve the purchase of a maintenance services agreement in the amount of \$376,368.97.

This purchase will consist of a four year maintenance services agreement that will include 24/7 monitoring and technical support, Avaya EXPERT systems diagnostics, unlimited service calls, 2 hour and 4 hour priority response for alarms that can not be resolved remotely and security scanning.

Hewlett Packard Company: Approve the purchase of additional hardware to complete the upgrade of the existing Avaya call center system in the amount of \$111,093.63.

7			
F&A Director:	REQUIRED AUTHORIZA Other Authorization:	Other Authorization:	NOT

Date: 6/11/2007 Subject: Purchase of Hardware, Software, and a Maintenance Services Agreement Through the City's Master Agreement with the DIR for Texas CISV Master Catalog Purchases Under Chapter 2157 of the Government Code (Contract No. C56844)	Originator's Initials MS	Page 2 of 2
---	--------------------------------	-------------

This purchase will consist of one storage works module, eight pluggable universal hard drives, nine configurable Proliant rack servers, and floppy drives. This equipment will come with a three-year warranty and the life expectancy is five years.

This upgrade will allow the Department's Utility Customer Service Contact Center personnel to enhance the customer experience, improve agent resources, and increase management's effectiveness. Upgrading the existing call center will increase additional announcement time, reporting capabilities and allow customers self-service opportunities for payments and general account information. The upgrade will also enable the call center system to record all calls for monitoring and quality compliance and work force management which will assist in forecasting and scheduling staff to handle the call load and assist during disaster situations. The Avaya call center system is used by the Department's Utility Customer Service Contact Center to respond to customer inquiries regarding their water and wastewater billing.

M/WDBE Subcontracting:

North American Communications Resources, Inc., has designated the below-named company as its certified M/WDBE subcontractor:

Name DC Services L.L.C.

Type of Work
Project Mgt & IVR
Application Development

Dollar Amount \$185,589.00

Percentage 14.06%

Buyer: Murdock Smith III



CITY OF HOUSTON Public Works and Engineering Department

Interoffice

Correspondence

To:

Velma Laws

Director

Affirmative Action & Contract

Compliance

From:

Assistant Director

Utility Customer Service

Date:

April 27, 2007

Subject MWDBE Participation

Kon F. Leback

Karen F. Leback

Utility Customer Service Call Center

Upgrade

DIR Contract No 506-16-92179

We are requesting your approval of the MWDBE participation for the purchase of hardware, software, maintenance and support services to upgrade our call center equipment. We are purchasing equipment and services using the DIR contract No 506-16-92179 under NACR and Avaya agreements.

Total funds allocated for this purchase is \$1,807,441.33. We are requesting your approval of 14.06%, \$254,050 MWDBE participation for this purchase.

Our goal is to procure this upgrade using funds allocated this fiscal year. To achieve this goal we need your assistance to expedite approval of this request to allow time for council approval.

I would like to thank you in advance for your assistance. If you have any questions or require additional information, please contact Robert Stigers at 713 371-1198.

Concur:

cc: Susan Bandy

> Robert Stigers Jennifer Briggs

	REQUEST FOR COUN	CIL ACTION			
TO: Mayor via City Secretary	-			RCA	# 7473
Subject: Purchase of Office Furniture	from the State of Texas	s Buildina	Category #	Page 1 of 1	Agenda Item
and Procurement Commission's Con	tract for Various Depar	tments	4		a special recti
S21-N22496-S	,				10
FROM (Department or other point of orig	in)·	Origination D	Note	A 1. 15 /	
Calvin D. Wells	*****	Origination D	vate	Agenda Date	
City Purchasing Agent		June 26	2007	fis so	
Finance and Administration Departme	ent		, 2007	JUL 0	3 2007
DIRECTOR'S SIGNATURE		Council Distr	ict(s) affacted		-
Jallin Dilel	2	G, I	ici(s) affecteu		
For additional information contact:			tification of n	rior authorizin) (T
1 -/	one: (713) 794-9197	Council Actio	n:	TIOI AUGUOTIZII	ıg
	one: (713) 247-1735				
RECOMMENDATION: (Summary)					
Approve the purchase of office furnitu	re in the amount of \$34	12,114.51 from	m the State	of Texas Buil	ding and
Procurement Commission's Contract	for various department	s.		o ondo Dan	ang and
		***/-		-	
Award Amount: \$342,114.51				F & A Budget	
Award Amount. \$342,114.51					
\$ 308,938.64- Federal Government -	Grante Fund (5000)				
\$ 33,175.87- Federal State Local - P	Grants Fund (3000)	201			
\$ 342,114.51 - Total	ass milough runu (50.	30)			
SPECIFIC EXPLANATION:					
The City Purchasing Agent recomme	ends that City Council	approve the	nurobooo .	of office from	54
amount of \$342,114,51 from the Sta	te of Texas Building a	approve trie	ent Commis	olice turn	iture in the
amount of \$342,114.51 from the State of Texas Building and Procurement Commission's Contract through the State of Texas Cooperative Purchasing Program for various departments and that authorization be given					
to issue purchase orders to the State contract suppliers listed below. This office furniture will be used to					
furnish various offices in the Housing & Community Development and Health & Human Services Departments					
as detailed in the attached Furniture Distribution Summary.					
	noundation Cammary.				
Contract Resource Group: Approve the purchase of system furniture components, lateral file					
cabinets, and chairs in the amount of \$33,175.87.					
de la companya del companya de la companya del companya de la comp	•				
Corporate Express of Texas, Inc.:	Approve the purchase	of system fu	ırniture com	ponents and	lateral file
cabinets in the amount of \$308,938.64	!.	•			iatorar mo
,					
This purchase consists of 16 new wo	orkstations, 16 lateral f	le cabinets,	and 16 chai	rs to accomr	nodate the
relocation of the Health Department's	Alief WIC Program to	12660 Beech	nut and 11	1 new works	tations and
131 lateral file cabinets to accomm	odate staff and mana	agement nos	itions in Ho	ousing and (Community
Development at 601 Sawyer. This furn	niture will come with the	e manufactur	er's standar	d warranties	and the life
expectancy is 10 to 15 years.				,	
•					
Sections 271.081 through 271.083 of	the Texas Local Gove	nment Code	provide the	legal authori	ity for local
governments to participate in the State	of Texas Purchasing I	^o rogram.	•	J = 1 = 1 = 1 = 1	1, 101 10001
	-	_			
D					
Buyer: Laura A. Marquez					
Attachment: Furniture Distribution Summary					
	REQUIRED AUTHORI	ZATION	· · · · · · · · · · · · · · · · · · ·	(-	2) NOT
F&A Director:	Other Authorization:		Other Authoria	zation:	7.301

* ·

SUBJECT: Approval of a resolu (See attachment - page 2 of 2)	tion designating 6 Historic Lan	dmarks	Category #	Page 1 of 2	Agenda Item
FROM (Department or other por Planning and Development	oint of origin):	Origi 5/17/2	nation Date 007	_	nda Date UL 0 3 2007
DIRECTOR'S SIGNATURE:	Kagnek D		cil District aff ttachment- pa		
For additional information conta Pho	act: Thomas McWhorter one:713-837-7963	Date a	and identificated action: N/A	tion of prio	r authorizing
RECOMMENDATION: (Summ Approval of a resolution designation)		see attachn	nent - page 2 (of 2)	
Amount and Source of Funding:				F & A Bu	dget:
SPECIFIC EXPLANATION: In accordance with Section 33-222 Archaeological and Historical Comwere initiated by the respective pro	imission (HAHC) may initiate perty owners.	an historic l	andmark appli	cation. All	applications
Public Hearings were held by the F Commission on April 25, 2007 and satisfied applicable criteria of the o designations.	May 10, 2007 respectively B	oth commis	sions determin	ed that the	onnlications
There were no objections to the app	olications.				
ALG: rp tm					
Attachments: Applications and Sta	ff Reports				
Marty Stein, Agenda Director Jill Jewett, Mayor's Liaison for Anna Russell, City Secretary Arturo G. Michel, City Attorn Deborah McAbee, Land Use I Harold L. Hurtt, Chief, Police Phil Boriskie, Chief, Fire Dep	ey Division, Legal Department Department				
	DEOMHED AMOVED	I/I A MY O			
& A Director:	REQUIRED AUTHOR Other Authorization:	IZATION	Other Autho	rization	

Date Subject: Approval of a resolution designating 6 historic Landmarks			Originator's Page Initials 2 of 2		
LANDMARKS NAME /ADDRESS:	INITIATED BY:	COUNCIL DISTRICT:	HAHC HEARING:	PLANNING COMMISSION HEARING:	
1. Dr. Mavis P. Kelsey, Sr. Ho 2136 Brentwood Drive	use Owner	G	4-25-2007	5-10-2007	
2. Roswell W. Moreland Hous 2147 Pelham Drive	e Owner	G	4-25-2007	5-10-2007	
3. Walter Boyd House 3424 Wickersham Lane	Owner	G	4-25-2007	5-10-2007	
4. Joseph H. Russell House 2232 Brentwood Drive	Owner	G	4-25-2007	5-10-2007	
5. Benjamin Renard Homestea 4109 Lillian Street	nd Owner	Н	4-25-2007	5-10-2007	
6. Jacques P. Adoue House 2135 Looscan Lane	Owner	G	4-25-2007	5-10-2007	

LANDMARK, PROTECTED LANDMARK OR ARCHAEOLOGICAL SITE **DESIGNATION APPLICATION** CITY OF HOUSTON, TEXAS

- Complete all information. Incomplete applications may cause delays in processing.
- If you have questions or need help, call the Planning & Development Department at 713/837-7796.

Landmark (subject to 90-day waiver*) (NOT subject to 90-day waiver* and also subject to Demolition by Neglect Provision) *Sec. 33-250 -90 day waiver certificate and Sec. 33-254 - Demolition by Neglect - see Code of Ord. Chapter 33 VII - Historic Preservation - (www.houstontx.gov/codes/chapters31to35.html) SITE INFORMATION	To Be Completed	d by Planning Staff
Agent's Name of Site (Please print) Agent's Name (if applicable)(Please print)	Date accepted as complete: 4.13 12007 Accepted By:	HPO File Number: 07-4174
Address Address Address Address	⊇ APPLICANT INFORMATION	
Address 2136 Brentwood Drive City Houston State TX Zip Code Day Prigne 713 - 202 - 6436 77019 Fax Prone Signature Date PROPOSED DESIGNATION Landmark Protected Landmark (and Landmark) Archaeological Site (subject to 90-day waiver*) (NOT subject to 90-day waiver* and also subject to Demolition by Neglect Provision) *Sec. 33-250 -90 day waiver certificate and Sec. 33-254 - Demolition by Neglect - see Code of Ord. Chapter 33 VII - Historic Preservation - (www.houstontx.gov/codes/chapters31to35.html) SITE INFORMATION NOTE: Site information is required and must accompany the application. Site Address 2136 Brentwood Drive General description Historic two-Story brick Residence. Tax account number Subdivision River Caks Sec 3 Lot Block 47	Legal Owner's Name of Site (Please print)	Agent's Name (if applicable)(Please print)
City Houston State TX Zip Code Day Prione 713 - 202 - 643 6 77019 Fax Prione Signature Date 4-3-07 PROPOSED DESIGNATION Landmark Protected Landmark (and Landmark) Archaeological Site (NOT subject to 90-day waiver* and also subject to Demolition by Neglect Provision) Sec. 33-250 -90 day waiver certificate and Sec. 33-254 - Demolition by Neglect - see Code of Ord. Chapter 33 VII - Historic Preservation - (www.houstontx.gov/codes/chapters31to35.html) SITE INFORMATION NOTE: Site information is required and must accompany the application. Site Address 2136 Brentwood Drive General description Historic Two-Story brick Tax account number Subdivision Subdivision River Caks Sec 3 Lot Block 47	JEFFREY T. MYHRA	
Zip Code Day Phone 713 - 202 - 6436 77019 Fax Phone Signature Date 9-3-07 PROPOSED DESIGNATION Landmark (subject to 90-day waiver*) (NOT subject to 90-day waiver* and also subject to Demolition by Neglect Provision) *Sec. 33-250 -90 day waiver certificate and Sec. 33-254 - Demolition by Neglect - see Code of Ord. Chapter 33 VII - Historic Preservation - (www.houstontx.gov/codes/chapters31to35.html) SITE INFORMATION NOTE: Site information is required and must accompany the application. Site Address General description Historic, two-story brick Tax account number 060 55 047 0018 Subdivision Protected Landmark (and Landmark) Archaeological Site (NOT subject to 90-day waiver* and also subject to Demolition by Neglect - see Code of Ord. Chapter 33 VII - Historic Preservation - (www.houstontx.gov/codes/chapters31to35.html) SITE INFORMATION NOTE: Site information is required and must accompany the application. Tax account number 060 55 047 0018 Subdivision River Caks Sec 3 Lot Block 47	2136 Brentwood Drive	Address
PROPOSED DESIGNATION Landmark (subject to 90-day waiver*) *Sec. 33-250 -90 day waiver certificate and Sec. 33-254 - Demolition by Neglect - see Code of Ord. Chapter 33 VII - Historic Preservation - (www.houstontx.gov/codes/chapters31to35.html) SITE INFORMATION NOTE: Site information is required and must accompany the application. Site Address 2136 Brentwood Drive General description Historic, two-story brick Tax account number Subdivision Tax account number Subdivision Note: Site Address Lot Block 18	City Houston State TX	City State
PROPOSED DESIGNATION Landmark (subject to 90-day waiver*) *Sec. 33-250 -90 day waiver certificate and Sec. 33-254 - Demolition by Neglect - see Code of Ord. Chapter 33 VII - Historic Preservation - (www.houstontx.gov/codes/chapters31to35.html) SITE INFORMATION NOTE: Site information is required and must accompany the application. Site Address 2136 Brentwood Drive General description Historic, two-story brick Tax account number 060 55 047 0018 Subdivision River Caks Sec 3 Lot Block How Block 18		
Landmark (subject to 90-day waiver*) (NOT subject to 90-day waiver* and also subject to Demolition by Neglect Provision) *Sec. 33-250 -90 day waiver certificate and Sec. 33-254 - Demolition by Neglect - see Code of Ord. Chapter 33 VII - Historic Preservation - (www.houstontx.gov/codes/chapters31to35.html) SITE INFORMATION NOTE: Site information is required and must accompany the application. Site Address 2136 Brentwood Drive General description Historic, two-story brick residence. Tax account number 060/550470018 Subdivision River Oaks Sec 3 Lot 18 Lot 18	Signature Date	
(subject to 90-day waiver*) (NOT subject to 90-day waiver* and also subject to Demolition by Neglect Provision) *Sec. 33-250 -90 day waiver certificate and Sec. 33-254 - Demolition by Neglect - see Code of Ord. Chapter 33 VII - Historic Preservation - (www.houstontx.gov/codes/chapters31to35.html) SITE INFORMATION NOTE: Site information is required and must accompany the application. Site Address Chapter 3 Brentwood Drive General description Historic, two-story brick River Caks Sec 3 Lot Block Lot Block 18	PROPOSED DESIGNATION	
SITE INFORMATION NOTE: Site information is required and must accompany the application. Site Address Control Control	(subject to 90-day waiver*) (NOT subject to subject to Demol *Sec. 33-250 -90 day waiver certificate and Sec. 3	90-day waiver* and also lition by Neglect Provision) 3-254 - Demolition by Neglect - see Code of Ord.
Site Address 2136 Brentwood Drive General description Historic, two-story brick residence. Tax account number 060/550470018 Subdivision River Oaks Sec 3 Lot 18	☐ SITE INFORMATION	,
Historic, two-story brick residence. River Oaks Sec 3 Lot 18 Block 47	Site Address 2136 Brentwood Drive	Tax account number 060/550470018
18 47	Historic, two-story brick	River Oaks Sec 3
		18 9/

- National Register of Historic Place OR designated as a Recorded Texas Historic Landmark OR State Archeological Landmark:
- Complete copy of the original nomination. If site has received multiple designations, or if A) there have been any amendments/revisions which provide information necessary to meet designation criteria found in the Historic Preservation Ordinance, please provide this information too.

Archaeological & Historical Commission

Planning and Development Department

LANDMARK DESIGNATION REPORT

LANDMARK NAME: Dr. Mavis P. Kelsey, Sr., House

OWNER: Jeffrey T. Myhra APPLICANT: Same as Owner

LOCATION: 2136 Brentwood Drive - River Oaks

30-DAY HEARING NOTICE: N/A

AGENDA ITEM: IIa HPO FILE No.: 07L174 DATE ACCEPTED: Apr-3-07 HAHC HEARING: Apr-25-07 PC HEARING: May-10-07

SITE INFORMATION:

Lot 18, Block 47, River Oaks Section 3, City of Houston, Harris County, Texas. The building on the site includes an historic two-story, brick veneered residence.

TYPE OF APPROVAL REQUESTED: Landmark Designation

HISTORY AND SIGNIFICANCE SUMMARY:

The Dr. Mavis P. Kelsey, Sr., House at 2136 Brentwood Drive was built in 1940. It is an impressive example of the Greek Revival style home, built as a speculative house by C. C. Rouse in River Oaks. It was first occupied by the Wollmer family. The home was later owned and inhabited by Dr. Mavis P. Kelsey, Sr., for many years. Dr. Kelsey is most notable as the founder of Kelsey-Seybold Clinic. Since its founding, the clinic has thrived in Houston, operating 20 neighborhood locations and serving over 300,000 patients, and through the vision of Dr. Kelsey, it developed into an institution of national and international recognition. Dr. Kelsey is also a prominent Houston benefactor as well as an educator and author. The house meets Criteria 1, 3, 4, 5, and 6 for Landmark Designation.

HISTORY AND SIGNIFICANCE:

The house at 2136 Brentwood Drive was built in 1940 by builder Claude Clay Rouse. The home's first owners, Mr. and Mrs. S.C. Wollmar, had recently moved to the United States from Switzerland in 1938. Mr. Wollmar was the vice president and treasurer of the Davis & Co., Inc. The Wollmers lived in the home for a short while with their three children. The home was subsequently purchased by Mr. and Mrs. J. M. Flaitz, who had moved to Houston from Shreveport, Louisiana. Mr. Flaitz was connected with Hudson Engineering Company and lived in the home with his wife and daughter. In 1949, Dr. Mavis P. Kelsey, Sr. purchased the house. The McGovern Library has written an extensive biography of Dr. Kelsey, which is excerpted below:

"Dr. Mavis Parrott Kelsey was born in Deport, Texas in October 1912. He received his Bachelor of Science degree from Texas A&M College. Mavis Kelsey was inspired to become a doctor by his grandfather, Dr. Joseph Benson Kelsey, a country doctor. He attended medical school at the University of Texas (UT) in Galveston and received his Doctor of Medicine degree in 1936. Dr. Kelsey then served a rotating internship at New York City's Bellevue Hospital. Upon completion of his internship, he returned to UT Medical Branch at Galveston to work for one year as an Instructor in Pathology. From 1938 to 1939, he served on the junior staff of Scott and White Clinic in Temple, Texas.

On September 17, 1939, Dr. Mavis P. Kelsey married Mary Randolph Wilson. In that same year he accepted a 3-year fellowship in internal medicine at the world-renowned Mayo Clinic in Rochester, Minnesota. While at the Mayo Clinic, Dr. Kelsey strengthened his friendship with fellow Texan and future partner, Dr. William D. Seybold.

1

Archaeological & Historical Commission

Planning and Development Department

Dr. Kelsey's medical training at the Mayo Clinic was interrupted by the United States participation in the Pacific arena during World War II. He served in the U.S. Army Air Force, Medical Corps from 1941-1945. During this time Dr. Kelsey attained the rank of Lieutenant Colonel and was awarded the Legion of Merit in 1945.

Dr. Kelsey completed his medical training at the Mayo Clinic and received a Masters of Science degree in Internal Medicine from the University of Minnesota, Mayo Foundation in 1947. He was appointed to the Mayo Clinic Staff as an Instructor in Medicine of the Mayo Foundation. The Kelseys purchased a house in Rochester and made plans to make Minnesota their home.

In 1948, after much thought and many lengthy conversations with Mayo colleagues, patients and associates throughout Texas concerning the prospects for practice, the Kelseys decided to return to their native Texas. Dr. Kelsey brought with him his young family and his dream of one day establishing a clinic. They arrived in Houston on January 15, 1949.

Dr. Kelsey leased office space in the new Hermann Professional building. His practice was in the field of internal medicine with an emphasis on endocrinology. Unfortunately, with building construction running behind schedule, the office was not ready for use. Dr. E. W. Bertner and Dr. George Waldron each generously offered free office space. Dr. Kelsey divided his time between the two offices for nearly four months. In May 1949, he moved to his new office on the fourteenth floor.

In 1950, Dr. Kelsey encouraged Drs. Leary and Seybold to reconsider the prospect of establishing a clinic in Houston. Dr. William V. Leary had joined the staff of the Mayo Clinic in the section of chest diseases. Dr. Seybold had joined the Mayo staff in the department of surgery. The three doctors had previously discussed the idea while at the Mayo Clinic.

Soon thereafter, the three Mayo-trained physicians founded the Kelsey-Leary-Seybold Clinic. The clinic first resided on the fourteenth and eighth floors of the Hermann. After two years, Dr. Seybold withdrew from the group. Other members of the Kelsey-Leary Clinic were Dr. John R. Kelsey, Jr., Dr. Mavis Kelsey's brother, from the Mayo Clinic and Dr. Albert O. Owens, psychiatrist from the Menninger Clinic. Dr. Seybold rejoined the Kelsey-Leary Clinic in 1961, serving as Chief of the General and Thoracic Surgery Department. The physicians continued to practice together as the Kelsey-Leary-Seybold Clinic up until 1965 at which time Dr. Leary resigned to join M. D. Anderson. Subsequently, the clinic was renamed the Kelsey-Seybold Clinic.

Through the years, the clinic changed its location, expanded its services, established satellite clinics, operated branches through the National Aeronautics and Space Administration, headed programs for the armed services and opened an innovative Fitness Center. At the Kelsey-Seybold Clinic, Dr. Kelsey not only actively practiced medicine but was the Chief of the Department of Occupational Medicine, directed a number of medical contracts for NASA and the U.S. Navy, and advised the Kelsey-Seybold Foundation. The Foundation is a chartered, charitable foundation that fosters the advancement of medicine by sponsoring medical research and education, especially cancer research and child care. The Kelsey-Seybold Clinic also provides services ranging from specialized, in depth treatment, comprehensive fitness health maintenance programs, and the promotion of scientific research.

In addition to his clinic practice, Dr. Kelsey held many teaching and administrative posts. Among them were: Instructor of Medicine, Mayo Foundation in the University of Minnesota; Acting Dean, the UT Postgraduate School of Medicine; Clinical Professor of Medicine, UT School of Biomedical Sciences; Associate Clinical Professor of Medicine, Baylor College of Medicine. Dr. Kelsey also served on the staff of St. Luke's Hospital (Consulting Staff and Vice Chief of Staff), Methodist Hospital and M.D. Anderson Hospital for Cancer Research. Dr. Kelsey also acted as Medical Advisor for many corporations including the Pennzoil Corporation, Roy M. Huffington, Inc. and United Energy Resources.

Archaeological & Historical Commission

Planning and Development Department

Over the years Dr. Kelsey has been an active member in many professional associations and organizations. They include: Alpha Omega Alpha, Alpha Kappa Kappa, Sigma Xi, he was elected to the Philosophical Society of Texas, Fellowship in the American College of Physicians, Aerospace Medical Association, American Thyroid Association, Harris County Medical Association, Texas Medical Association, The Endocrine Society, American Medical Association, Mayo Alumni Association, American and Texas Diabetes & Endocrine Association, American Cancer Society (Board of Directors, Harris County Unit), Yearbook of Cancer (Editorial Consultant), Kelsey-Seybold Foundation member of the Board of Trustees and Grants Committee, Member of the President's Council for Texas A&M Medical College and the Sterling C. Evans Library, First City National BankMedical Center (Board of Directors), Development Board of UT Medical School-Galveston.

Dr. Kelsey's participation in civic and social organizations reflects his interest in the fine arts, history and genealogy and nature. He has devoted time and resources to the Houston Country Club, A&M Association of Former Students, Friends of the A&M University Library, UT Health Science Center-Presidents Club, Allegro, UT Alumni Association, Texas Nurseryman's Association, Texas Society of the Sons of the American Revolution, ASIA Society, Friends of Bayou Bend, American Book Collector's Society, Beaumont Art Museum, Harris County Heritage Society, Southwestern Cattleman's Association, and the Houston Committee on Foreign Relations, a charter member of the American Historical Print Society. Dr. Kelsey is a Distinguished Alumnus of Texas A & M and an Ashbel Smith Distinguished Alumnus of the U.T. Medical School -- Galveston.

Dr. Kelsey and his wife, Mary, have a great love for American art and Americana. They have donated their collections to several museums and university libraries. The Mavis and Mary Kelsey Collection of Winslow Homer Prints is housed in the Museum of Fine Arts in Houston, Texas. Dr. Kelsey wrote the catalog for this collection, named "Winslow Homer Graphics", which is an authoritative reference work used by Homer scholars nationwide. The United States Naval Academy in Annapolis, Maryland received their collection of Naval Prints. The Kelsey Collection of Thomas Nast Illustrations was donated to Pepperdine University. The University of Houston was given a collection of wood engravings on Social Life and War. The Kelseys collection of the letters of John Quincy Adams was given to Bryn Mawr College. Dr. and Mrs. Kelsey gave their collection of Americana to the Sterling C. Evans Library of Texas A&M University. Several thousand books, art works and prints make up this outstanding collection. He and his wife have traveled extensively and studied their respective family histories.

They have written six books of genealogy. Dr. Kelsey has been an active farmer and rancher for many years and has participated in a number of other business activities including oil exploration and apartment building. Since retiring, with his wife Mary he has devoted his time in writing genealogy, cataloging and writing about their extensive collection of historical and art prints, painting and rare books, investing and philanthropy. In 1985, Dr. Kelsey retired from the Kelsey-Seybold Clinic after thirty-seven years of practice in Houston. From his vision and with his determination, leadership and guidance the Kelsey-Seybold Clinic has developed into an institution of national and international recognition. Dr. Kelsey has had eighty one published medical articles. He continues to consult and raise funds for the Clinic and the Kelsey-Seybold Foundation."

Dr. Kelsey is now 94 years old. He continues to maintain a strong sense of humor as shown by the quote on the Kelsey-Seybold web site, "Forever attributing the clinic's success to others, he joked, 'I've been retired 16 years and the clinic has about tripled in size in that time. It may be that the quicker they got rid of me, the better it grew!"

Dr. Kelsey visited 2136 Brentwood on January 27, 2007. At that time he delivered a signed copy of the book he published in 1996, "Doctoring in Houston and My Story of the Kelsey-Seybold Clinic and the Kelsey-Seybold Foundation." In this book, he disclosed that 2136 Brentwood was purchased in 1949 from Jack Flaitz for a sum of \$50,000. He goes on further to discuss the home:

Planning and Development Department

Archaeological & Historical Commission

"Our home at 2136 Brentwood was a white Greek Revival, Southern style structure with two-story columns on the front porch. We had a window air conditioner in the master bedroom and a big attic fan. There was very little central air-conditioning in those days. There was a gas fired central heater in the small basement. The first floor had a foyer, power room, large living and play room, dining and breakfast rooms, kitchen and pantry and a screened veranda. There was a two car garage, servant's quarters and a very comfortable backyard. There were four upstairs bedrooms with two baths."

During a personal interview with Dr. Kelsey, he said that he and his wife fell in love with the home and the location was perfect. It was a 10-minute drive to the Texas Medical Center or to the downtown hotels where he made night calls.

During his January 2007 visit, Dr. Kelsey walked through the house, took pictures and shared fond family memories and discussed how each room had been furnished and/or how the room had changed from when he owned the home. One fond memory Dr. Kelsey shared was of a friend and contemporary of the family, Miss Ima Hogg. Dr. Kelsey stated that Miss Hogg still lived at Bayou Bend when she first invited the family to dinner. He stated that she showed them a mark on the wall where the floodwaters from the Houston flood of 1935 had come into the house. Dr. Kelsey told many stories about the house, including several stories about Miss Ima Hogg who visited 2136 Brentwood on several occasions. Another funny story revolved around a Kelsey dinner party during which the Kelsey family was entertaining a doctor from the Mayo Clinic and his wife. Dr. Kelsey was very pleased to see the home had been well maintained and he was honored to learn that an application for historic landmark designation was being submitted in his honor.

Claude Clay Rouse, the builder of the home at 2136 Brentwood Drive, was born in Pleasant Valley, Oklahoma, in February 1897. He resided in Houston for sixty years and founded the C. C. Rouse Company, which survives today as Tynes Sparks Building Corporation. The company started as Rouse Lumber & Building Company on Montrose Street. According to the Tynes Sparks website, "Rouse was confident in his idea for building a spec home in River Oaks. One of the company's business mottos was to take the party out of the country club and bring it home to a mansion. Floor plans of C. C. Rouse homes were designed so that 100 people at a time could gather and circulate in the home with ease. Bedrooms were separated from the main living areas for privacy. Kitchens were built to handle the preparation of major social events. Living rooms featured palatial detailing."

Mr. Rouse groomed his son-in-law, Tynes Sparks, to eventually take over the business in 1966 when C. C. Rouse retired. In October 1979, C. C. Rouse passed away in Houston. According to Tynes Sparks and the River Oaks scrapbooks, some of the C. C. Rouse homes built in River Oaks include:

- 3014 Del Monte Drive
- 3215 Locke Lane
- 3602 Wickersham
- 3612 Ella Lee
- 2429 Brentwood Drive
- 3663 Del Monte Drive
- 3719 Inwood Drive
- 3814 Chevy Chase
- 3023 Ella Lee
- 3469 Piping Rock Lane
- 3646 Piping Rock Lane
- 3627 Del Monte Drive
- 3637 Olympia

Archaeological & Historical Commission Planning and Development Department

- 2504 Brentwood Drive
- 3671 Inwood Drive
- 3609 Inwood Drive

ARCHITECTURAL DESCRIPTION AND RESTORATION HISTORY:

The Dr. Mavis P. Kelsey, Sr., House located at 2136 Brentwood Drive was designed in the Greek Revival style. This style, which had been extremely popular in the United States from the 1820s until the end of the Civil War, enjoyed a resurgence during the first half of the 20th century. In 1941, River Oaks Magazine described the home as: "beautiful Southern Colonial of white painted brick with bright green shutters. Tall columns, wide chimneys and a wooded site are features which aid the coveted atmosphere of the old south." When the home was originally sold, newspaper articles appeared in the Chronicle on February 16, 1941 and the Houston Post on January 16, 1941. The home was in the Houston Post again on November 23, 1941 when the home was sold to the J. M. Flaitz family.

The original cost summary prepared by C. C. Rouse and dated October 9, 1940 estimated the cost of building at \$11,486. Records show that the actual cost was \$12,241. The home's first owners, the Wollmar family, purchased the home for \$24,500. The sale was made by George P. Wright of the River Oaks Corporation.

The architectural style of the house was interpreted in a number of other River Oaks houses. C. C. Rouse reused the same basic design for his homes and customized them by either adding or subtracting elements according to the owner's desires and financial ability. An example of this practice can be seen in the Dr. Denton and Louise Cooley home, located at 3014 Del Monte Drive. The home is an enhanced version of the 2136 Brentwood Drive home.

Some of the notable architectural elements of the home include two story columns on the front porch, original leaded glass details around the front door with matching glass details in the powder room and coat closet windows, original light fixtures in many interior rooms, windows placed on every wall originally planned for ample ventilation on hot summer days, balcony off master bath, breakfast room with original built in corner cabinets.

Since its construction in 1940, the house at 2136 Brentwood Drive has undergone only minor alterations that have not impacted the essential architectural integrity of the home. The few alterations which have occurred include an alteration to the original screen porch that originally ran the length spanning the kitchen and den at the back of the residence and which has now been enclosed. The porch space located behind the kitchen was converted to a mud room / laundry room with a full bath. The portion located behind the den was enclosed to enlarge the room. The large screen porch located adjacent to the formal living room at the rear of the residence was enclosed to make a sunroom that is accessible through French doors from both the den and the formal living room. The original exterior window shutters were removed from the residence but a plan is in place to re-install them. A covered porch was also constructed to the rear of the house, which leads from the mud room/laundry room to the detached garage. The original quarters were demolished after Dr. Kelsey sold the property. The exterior color was changed from white to gray, but the columns and porch trim remain the original white color.

BIBLIOGRAPHY:

Houston Chronicle, "S.C. Wollmar buys River Oaks Residence" February 16, 1941.

Houston Chronicle, C.C. Rouse obituary, October 28, 1979.

Houston Post, "Mr. and Mrs. S.C. Wollmar buy River Oaks Home", January 16, 1941.

Archaeological & Historical Commission

Planning and Development Department

Houston Post, "J.M. Flaitz buys home on Brentwood Drive", November 23, 1941

Interview of Dr. Mavis P. Kelsey, Sr. by Jeff Myhra, January 27, 2007

Interview of Tynes Sparks by Jeff Myhra, February 1, 2007.

Doctoring in Houston and My Story of the Kelsey-Seybold Clinic and the Kelsey-Seybold Foundation, Mavis Parrott Kelsey, Sr. Memories from 1949 to 1996, Copyright 1996, Library of Congress No. 96-80022, ISBN No. 0-9613308-6-4

Kelsey-Seybold web site: http://www.kelsey-seybold.com/About_Us/HistoryTimeline.cfm

McGovern Library web site:

http://mcgovern.library.tmc.edu/data/www/html/collect/manuscript/Kelsey/Kelsey_bio.htm

River Oaks Magazine, April 1941 and January 1942.

Tynes Sparks web site: http://www.tynessparksbuildingcorp.com/

The information and sources provided by the applicant for this application have been reviewed, verified, edited and supplemented with additional research and sources by Thomas McWhorter, Planning and Development Department, City of Houston.

APPROVAL CRITERIA FOR LANDMARK DESIGNATION:

The HAHC and the Planning Commission, in making recommendations with respect to designation, and the City Council, in making a designation, shall consider one or more of the following criteria, as appropriate for the type of designation:

<u>S</u>	NA	S - satisfies	NA - not applicable
\square	☐ (1) Whether the building, structure, object, site or area visible reminder of the development, heritage, and cu or nation (Sec. 33-224(a)(1);	nossesses cha	racter interest on volume
	☑ (2) Whether the building, structure, object, site or area is national event (Sec. 33-224(a)(2);	the location of	of a significant local, state or
\square	☐ (3) Whether the building, structure, object, site or area is event that, contributed significantly to the cultural or nation (Sec. 33-224(a)(3);	identified wit historical deve	h a person who, or group or lopment of the city, state, or
\square	☐ (4) Whether the building or structure or the buildings particular architectural style or building type important	or structures v	within the area exemplify a c. 33-224(a)(4):
\square	☐ (5) Whether the building or structure or the buildings remaining examples of an architectural style or building	Or structures v	within the error over the land
\square	☐ (6) Whether the building, structure, object or site or the bearea are identified as the work of a person or group the city, state, or nation (Sec. 33-224(a)(6);	mildings struct	tures objects or sites
	(7) Whether specific evidence exists that unique archa 224(a)(7);	eological resor	urces are present (Sec. 33-
	☑ (8) Whether the building, structure, object or site has val sentiment or public pride (Sec. 33-224(a)(8).	ue as a signifi	cant element of community

Archaeological & Historical Commission

Planning and Development Department

☐ ☑ (9) If less than 50 years old, or proposed historic district containing a majority of buildings, structures, or objects that are less than 50 years old, whether the building, structure, object, site, or area is of extraordinary importance to the city, state or nation for reasons not based on age (Sec. 33-224(b).

STAFF RECOMMENDATION:

Staff recommends that the Houston Planning Commission accepts the recommendation of the Houston Archaeological and Historical Commission and recommends to City Council the Landmark Designation of the Dr. Mavis P. Kelsey, Sr., House at 2136 Brentwood Drive.

Planning and Development Department

SITE LOCATION MAP
DR. MAVIS P. KELSEY, SR., HOUSE
2136 BRENTWOOD DRIVE
NOT TO SCALE



LANDMARK, PROTECTED LANDMARK OR ARCHAEOLOGICAL SITE DESIGNATION APPLICATION CITY OF HOUSTON, TEXAS

- Complete all information. Incomplete applications may cause delays in processing.
- If you have questions or need help, call the Planning & Development Department at 713/837-7796.

10 Be Completed	by Planning Staff	
Date accepted as complete: 2 1281 2007 Accepted By: Linux Halliodia	HPO File Number: 07	<u>-L175</u>
⊇ APPLICANT INFORMATION		
Legal Owner's Name of Site (Please print) Pan Elean or Gilbane	Agent's Name (if applicable)(F	Please print)
Address - 1147 Pellam	Address	
Houston X City State		
770/9 Zip Code Day Phone 7/3 546 5047	City	State
Fax Phone 7/3 724 95//	Zip Code Daytime Phone	
Can Letters 2.28.07	Signature	Date
ROPOSED DESIGNATION MICHIEL	A the same of same is specified a secondary of the secondary secondary secondary secondary secondary secondary	
Landmark Ubject to 90-day waiver*) Subject to Demolities Protected Landr (NOT subject to 9 subject to Demolities ec. 33-250 Ninety-day waiver certificate and Sec	mark (and Landmark)	
Landmark Landmark Landmark Landmark Landmark Landmark Landmark Protected Landr (NOT subject to 9 subject to Demoliti ec. 33-250 Ninety-day waiver certificate and Sec. Chapter 33 - Historic Preservation Ordinance - (waited by the subject to Demolities) Example 1	o-day waiver* and ion by Neglect Provision) 33-254 Demolition by Neglect ww.houstontx.gov/codes/chap	
Landmark ubject to 90-day waiver*) ec. 33-250 Ninety-day waiver certificate and Sec. Chapter 33 - Historic Preservation Ordinance - (waiter Site information is required and must accompany	o-day waiver* and ion by Neglect Provision) 33-254 Demolition by Neglect ww.houstontx.gov/codes/chap	
Landmark Landmark Landmark Landmark Landmark Landmark Landmark Protected Landr (NOT subject to 9 subject to Demoliti ec. 33-250 Ninety-day waiver certificate and Sec. Chapter 33 - Historic Preservation Ordinance - (waited by the subject to Demolities) Example 1	o-day waiver* and ion by Neglect Provision) 33-254 Demolition by Neglect ww.houstontx.gov/codes/chap	- see Code of Opters31to35.html)

- IF Site is already designated as a City of Houston Landmark, OR listed individually in the National Register of Historic Place OR designated as a Recorded Texas Historic Landmark OR State Archeological Landmark:
- A) Complete copy of the original nomination. If site has received multiple designations, or if there have been any amendments/revisions which provide information necessary to meet designation criteria found in the Historic Preservation Ordinance, please provide this information too.
- B) Statement/description regarding current physical condition and information/dates of previous alterations and renovations since the original nomination(s) was (were) written

Archaeological & Historical Commission

Planning and Development Department

LANDMARK DESIGNATION REPORT

LANDMARK NAME: Roswell W. Moreland House

OWNER: Dan and Eleanor Gilbane

APPLICANT: Same as Owner

LOCATION: 2147 Pelham Drive – River Oaks

30-DAY HEARING NOTICE: N/A

AGENDA ITEM: IIb HPO FILE No.: 07L175

DATE ACCEPTED: Feb-28-07 HAHC HEARING: Apr-25-07 PC HEARING: May-10-07

SITE INFORMATION:

Lot 12, Block 43, River Oaks Section 3, City of Houston, Harris County, Texas. The building on the site includes a historic, two-story residence.

TYPE OF APPROVAL REQUESTED: Landmark Designation

HISTORY AND SIGNIFICANCE SUMMARY:

The house at 2147 Pelham Drive was built as a speculative home in 1935 by W. J. Goggan, a builder and contractor. It was designed by Robert D. McCready, an architect, who would later become an active builder in River Oaks. The home was owned for its first 33 years by the Roswell W. Moreland family. Roswell W. Moreland was Vice President and General Manager of Clarke & Courts, one of the largest printers and lithographers in the Southwest. He was prominent and respected in his field, serving as President of Graphic Arts of Houston as well as being a member of the Houston Chamber of Commerce and Lithographers National Association. The house qualifies under Criteria 1, 4, and 6 for Landmark Designation.

HISTORY AND SIGNIFICANCE:

The home at 2147 Pelham Drive was built as a speculative home by W. J. Goggan with Robert D. McCready as architect. It was completed in May 1935 during the Great Depression and sold in April 1936. During this time, construction was active in River Oaks. An August 1935 article listed 23 homes completed in River Oaks for the first 8 months of the year costing a total of \$446,500, with an additional 30 homes under construction. The River Oaks Corporation actively marketed the homes for the builder. Their advertisements were clever and designed to appeal to the mid-level buyer. The first advertisements appeared in the Houston Post and Houston Chronicle in May 1935. The headline reads: "Here's as livable a home as you'll find in a year of hunting." It goes on to say, "the architecture is that of a colonial townhouse—good in America for over 300 years." Another advertisement lays out the floor plans of the home and says, "for only \$12,000, you get:

- A living room with plenty of space for a large piano,
- A screened porch on the southeast,
- A dining room done in a colonial manner,
- A two car garage with servant's quarters and bath,
- A master bedroom which has a dressing room with its private bath."

In April 1936, Roswell William Moreland purchased the home for \$11,500 as noted in the Houston Post. The article states:

"The newly constructed colonial residence has been purchased by Mr. and Mrs. R. W. Moreland for \$11,500 cash. It was built by W.J. Goggan. Mr. Moreland is the manager of Clarke & Courts, which are moving their publishing plant from Galveston to Houston. The home faces north on an oversized lot."

		4	

Archaeological & Historical Commission

Planning and Development Department

Roswell William Moreland (1883-1941) and his wife Norine lived in the home from 1936 until circa 1968. The 1937-38 City Directory lists Mr. Moreland as Vice President and General Manager of Clarke & Courts located at 1210 West Clay. The company advertised lithography, printing and engraving services, as well as office furniture and stationery. Mr. Moreland would spend his entire career with Clarke and Courts. When he died, the Houston Chronicle described his many activities: President of Graphic Arts of Houston, member of Holy Name Society of St. Anne's Church, Houston Council No. 803, Knights of Columbus, Houston Rotary Club, Salesmanship Club, Houston Chamber of Commerce, Typothetae of America and the Lithographers National Association. He left behind two daughters, Edith and Mary Moreland, and a son, Richard William, who was serving as an Ensign in the Navy. His wife would live in the house for another 25 years after her husband's death.

Robert DeClarke McCready (1900-1974) was an architect and builder active from 1925 until the early 1940s. He first appears in the Houston City Directory in 1922 with his home listed as 1619 Cortlandt. From the years 1925 through 1931, he appears as a draftsman for Henry F. Jonas & Tabor, R.D. Steele, and the River Oaks Corporation. Starting in 1934, he is listed as a sole proprietor in the architectural section of the City Directory. In 1935, when he designed the plans for 2147 Pelham Drive, he is listed as an architect with an office at 2506 River Oaks Boulevard.

It appears that McCready's career shifted over time from architecture to remodeling and then to building speculative homes. In the first issue of River Oaks Magazine in February 1937, he advertises home repairing, remodeling and "concealed lawn – sprinkling systems" services. By 1938, McCready began to expand his business to include the construction of speculative homes. In many cases, he used the exact same floor plans for separate homes. McCready also appeared to adapt plans from other cities. An April 1939 advertisement for 3404 Meadow Lake Lane talks about adapting a plan from a Los Angeles, California, home that had won the American Gas Association All-Gas Home Architectural Competition. Through the years, McCready's office locations included 2506 River Oaks Boulevard, 4524 Kirby Drive, 3812 Revere Street, and 2031 West Gray (the River Oaks Shopping Center at the corner of West Gray and Shepherd).

The McCready homes were simple in style, generally three bedroom and two bath in size, and affordable to a mid-level buyer. Through the River Oaks Magazine advertisements, we have been able to identify the following homes that he designed and built:

- 3457 Locke Lane, 1939
- 2041 Claremont, 1939
- 3452 Ella Lee, 1939
- 3404 Meadow Lake Lane, 1939
- 3448 Wickersham, 1939
- 3424 Wickersham (shows under construction in Feb 1939)
- 2146 Pelham, 1939
- 3453 Meadow Lake Lane, 1939
- 3112 Revere, 1939
- 2203 Claremont, 1939
- 2203 Stanmore, 1939
- 2204 Nebraska, 1939
- 2212 Mimosa, 1939
- 2206 Mimosa, 1939

Archaeological & Historical Commission

Planning and Development Department

- 2202 Mimosa, 1939
- 2208 Mimosa, 1939
- 2445 Stanmore, 1940
- 3420 Meadow Lake Lane, 1940
- 2345 Stanmore, 1940
- 2328 Timber Lane, 1940
- 3650 Meadow Lake Lane, 1940

At the end of 1939, McCready started to advertise his services as a consultant. In fact, he advertised a "home building clinic" helping people with carpentry, painting, plumbing and other home services. By the late 1940s, McCready no longer appeared in the City Directory. He died in October 1974 in Fort Davis, Texas.

ARCHITECTURAL DESCRIPTION AND RESTORATION HISTORY:

The 1935 Robert D. McCready home built by W. J. Goggan located at 2147 Pelham is designed in the Colonial Revival style with Georgian influences. The façade of the home is very true to its 1935 appearance. The red brick home is two stories in height with a gable roof whose main roof ridge is parallel to the street. The home features double-hung, six-over-six pane wood sash windows on the second floor and six-over-nine pane double-hung wood sash windows on the first floor. An ornate pedimented entry with pilasters is located above the entry door.

In 1977, Preston Bolton, a well-known Houston architect, was hired to complete an addition for subsequent owners, Mr. and Mrs. Ronald Huebsch. The addition included the conversion of the screened-in porch and breakfast room into a large den and utility room.

The current owners, Dan and Eleanor Gilbane, are currently updating the home. The plans call for the renovation of the kitchen, breakfast room, upstairs bathrooms, and garage; reinforcement of the foundation; and plumbing and electrical repairs. None of the proposed work will impact the façade as seen from the public right of way.

BIBLIOGRAPHY:

River Oaks Magazine, Volumes 1 through 6 for information on Robert McCready.

U.S. Social Security Death Index, Robert McCready and Roswell Moreland.

Houston Chronicle, Roswell Moreland Obituary, November 30, 1944, page A30.

Houston Chronicle, Advertisement, July 14, 1935, page D9.

Houston Post, April 19, 1936, "Clarke and Courts Manager Purchases Home."

The information and sources provided by the applicant for this application have been reviewed, verified, edited and supplemented with additional research and sources by Thomas McWhorter, Planning and Development Department, City of Houston.

APPROVAL CRITERIA FOR LANDMARK DESIGNATION:

The HAHC and the Planning Commission, in making recommendations with respect to designation, and the City Council, in making a designation, shall consider one or more of the following criteria, as appropriate for the type of designation:

Archaeological & Historical Commission

Planning and Development Department

S	NA	r laming and bevelopment bepartmen
		S - satisfies NA - not applicable
Ø	□ (1	Whether the building, structure, object, site or area possesses character, interest or value as a visible reminder of the development, heritage, and cultural and ethnic diversity of the city, state, or nation (Sec. 33-224(a)(1);
	\square (2)	Whether the building, structure, object, site or area is the location of a significant local, state or national event (Sec. 33-224(a)(2);
	2 (3)	Whether the building, structure, object, site or area is identified with a person who, or group or event that, contributed significantly to the cultural or historical development of the city, state, or nation (Sec. 33-224(a)(3);
Ø		Whether the building or structure or the buildings or structures within the area exemplify a particular architectural style or building type important to the city (Sec. 33-224(a)(4);
		Whether the building or structure or the buildings or structures within the area are the best remaining examples of an architectural style or building type in a neighborhood (Sec. 33-224(a)(5):
	□ (6)	Whether the building, structure, object or site or the buildings, structures, objects or sites within the area are identified as the work of a person or group whose work has influenced the heritage of the city, state, or nation (Sec. 33-224(a)(6);
	☑ (7)	Whether specific evidence exists that unique archaeological resources are present (Sec. 33-224(a)(7);
	Ø (8)	Whether the building, structure, object or site has value as a significant element of community sentiment or public pride (Sec. 33-224(a)(8).
	Ø (9)	If less than 50 years old, or proposed historic district containing a majority of buildings, structures, or objects that are less than 50 years old, whether the building, structure, object, site, or area is of extraordinary importance to the city, state or nation for reasons not based on age (Sec. 33-224(b).

STAFF RECOMMENDATION:

Staff recommends that the Houston Planning Commission accepts the recommendation of the Houston Archaeological and Historical Commission and recommends to City Council the Landmark Designation of the Roswell W. Moreland House at 2147 Pelham.

Planning and Development Department

SITE LOCATION MAP
ROSWELL W. MORELAND HOUSE
2147 PELHAM
NOT TO SCALE



LANDMARK, PROTECTED LANDMARK OR ARCHAEOLOGICAL SITE DESIGNATION APPLICATION CITY OF HOUSTON, TEXAS

Complete all information. Incomplete applications may cause delays in r cessing.

If you have questions or need help, call the Planning	g & Development De Pritment at 713/837-7796
To Be Completed	by Planning Stat
Date accepted as complete: # 18 12007 Accepted By: Warren Accepted By: W	HPO File Number: 07 4176
APPLICANT INFORMATION	
Legal Owner's Name of Site (Please print)	Agent's Name (if applicable)(Please print)
Brad and Cynthia Davis	
Address 3424 Wickersham	Address
City Houston State TX	City State
Zip Code Day Phone 713-552-0636 77027 Fax Phone	Zip Code Daytime Phone
Signature / Date Date / S/07	Signature Date
PROPOSED DESIGNATION	
subject to Demolit Sec. 33-250 -90 day waiver certificate and Sec. 33-Chapter 33 VII - Historic Preservation - (www.host Site information is required and must accompany)	oustontx.gov/codes/chapters31to35.html)
Site Address: 3424 Wickersham	Tax account number
Houston, TX 77027	0601590620018
General description: Lot 18, Block 62, River Oaks Section 7, City of Houston, Harris County, Texas. The building on the site includes an historic two-story residence built by the Robert D. McCready in 1939.	Subdivision River Oaks, Section 7

4 DOCUMENTATION MUST BE PROVIDED WITH APPLICATION (WHERE APPLICABLE)

Block 62

Archaeological & Historical Commission

Planning and Development Department

LANDMARK DESIGNATION REPORT

LANDMARK NAME: Walter Boyd House **OWNER:** Mark B. and Cynthia W. Davis

APPLICANT: Same as Owner

LOCATION: 3424 Wickersham Lane - River Oaks

30-DAY HEARING NOTICE: N/A

AGENDA ITEM: IIC HPO FILE No.: 07L176 DATE ACCEPTED: April-8-07

HAHC HEARING: April-8-07 PC HEARING: May-10-07

SITE INFORMATION:

Lot 18, Block 62, River Oaks Section 7, City of Houston, Harris County, Texas. The building on the site includes an historic two-story residence.

TYPE OF APPROVAL REQUESTED: Landmark Designation

HISTORY AND SIGNIFICANCE SUMMARY:

The house at 3424 Wickersham Lane was built as a speculative home by Robert D. McCready, an architect and active River Oaks builder. Since its completion, the house has been owned by only two families, the Boyds and the Williams. Walter Boyd was an attorney and served as City Attorney and Special Council to Mayor Oscar Holcombe. He was the son-in-law of Congressmen Joe Henry Eagle, who also lived in the home during the Boyd family's ownership. Congressman Eagle served in the U. S. House of Representatives from 1913-1921 and from 1933-1937, and was the father of Virginia Eagle Boyd. Among his many accomplishments, Congressman Eagle was instrumental in the establishment of Ellington Air Force Base in 1917. The house qualifies for Landmark Designation under criteria 1, 4, and 6.

HISTORY AND SIGNIFICANCE:

The house at 3424 Wickersham Lane was built as a speculative home in 1939 by Robert D. McCready. Walter E. and Virginia Boyd purchased the house in November 1939 and moved in with their two children, Marilyn and Walter E. Boyd, Jr. Virginia and Walter Boyd had two additional children, Joe and Virginia Boyd, who were also raised in the home.

Walter Boyd (1905-1964) was a native Houstonian who served in the Army Air Force in World War II in India and in the Pacific Theater. He practiced law for many years, and the 1939 City Directory shows his practice in the Shell building. In November 1939, when he purchased the home, River Oaks Magazine noted:

"Mr. and Mrs. Walter E. Boyd and their two children are now located in their new residence at 3424 Wickersham Lane. The home is Colonial, of white painted brick and has dark red shutters, which are beginning to vie in popularity with traditional green. An enormous pine tree adds its protective beauty to the charm of this home and becomes a part of the architectural effect."

According to Joe Boyd, his father, Walter, worked as a City Attorney from 1947-1948 and as Special Counsel to the Mayor from 1956-1957. All of his service to the City was under Mayor Oscar Holcombe. Joe Boyd recalls his parents' close relationship with their neighbors, the Sumners. Reverend Tom Sumners was the Rector at St. John the Divine for many years and was very well known in the community. All of the Boyd children were raised in the home, and all graduated from Lamar High School, which was within easy walking distance.

Archaeological & Historical Commission

Planning and Development Department

Joe Boyd also has memories of his grandfather, Congressman Joe Henry Eagle, who lived in the home for the last eight years of his life. He recalls his grandfather sitting out on the front lawn smoking cigars and enjoying the afternoon paper. According to the Texas Handbook Online:

"Joe Henry Eagle, congressman, was born in Tompkinsville, Kentucky, on January 23, 1870. Eagle moved to Houston in 1895 and ran unsuccessfully for Congress as a Populist in 1896. Later he served six terms in Congress as a Democrat, under Woodrow Wilson from 1913 to 1921 and under Franklin D. Roosevelt from 1933 to 1937. While in the House, he was a strong advocate of credit for farmers and of the resulting Federal Farm Loan Act of 1916. He also secured the establishment of Ellington Air Force Base in 1917 and an appropriation of \$4,000,000 to deepen and widen the Houston Ship Channel in 1919. In the 1930s, as earlier, he advocated social security benefits and promoted the construction of several Work Projects Administration buildings in his district. In 1936 he ran unsuccessfully for the Democratic nomination for United States senator, then retired from Congress for a second time to practice law in Houston until 1957. He married Mary Hamman, daughter of William H. Hamman, and they had a son and a daughter. Eagle died on January 10, 1963."

Congressman Eagle died at the age of 92 in his room at the home located at 3424 Wickersham Lane. In 1963, the Boyds sold the house to Walter and Betty Williams, the parents of Cynthia Williams Davis, who is the current owner with her husband, Brad Davis. Walter Williams was born in Waco and graduated from Texas A&M University. He came to Houston in 1954, and in 1964, founded Texoil Company. He currently serves as Vice Chairman of Cheniere Energy. In 1996, Cynthia and Brad Davis purchased the home from her parents for their family.

Robert DeClarke McCready (1900-1974) was an architect and builder active from 1925 until the early 1940s. He first appears in the Houston City Directory in 1922 with his home listed as 1619 Cortlandt. McCready was a draftsman for the architectural firm of Henry F. Jonas & Tabor, R.D. Steele from 1925 through 1931, and the River Oaks Corporation. Starting in 1934, he is listed as a sole proprietor in the architectural section of the City Directory.

It appears that McCready's career shifted over time from architecture to remodeling and then to building speculative homes. In the first issue of River Oaks Magazine in February 1937, he advertises home repairing, remodeling and "concealed lawn – sprinkling systems" services. Around 1938, McCready began to expand his business to building speculative homes. In many cases, he used the exact same floor plans for separate homes. In fact, in an effort to track down the builder of the Boyd home, the current owner went to the River Oaks Property Owners' file of a home that reportedly had an identical floor plan, 3412 Wickersham. The plans were indeed the same. McCready also appeared to adapt plans from other cities. An April 1939 advertisement for 3404 Meadow Lake Lane talks about adapting a plan from a Los Angeles, California, home that had won the American Gas Association All-Gas Home Architectural Competition. Through the years, McCready's office locations included 2506 River Oaks Boulevard, 4524 Kirby Drive, 3812 Revere Street, and 2031 West Gray (the River Oaks Shopping Center at the corner of West Gray and Shepherd).

The McCready homes were simple and compact in size and style and usually included three bedrooms and two baths. This size and style of home was marketed as affordable to the mid-level buyer. Based on advertisements in River Oaks Magazine, the following houses are attributed to Robert McCready:

- 3457 Locke Lane, 1939
- 2041 Claremont, 1939
- 3452 Ella Lee, 1939
- 3404 Meadow Lake Lane, 1939
- 3448 Wickersham, 1939
- 3424 Wickersham

Archaeological & Historical Commission

Planning and Development Department

- 2146 Pelham, 1939
- 3453 Meadow Lake Lane, 1939
- 3112 Revere, 1939
- 2203 Claremont, 1939
- 2203 Stanmore, 1939
- 2204 Nebraska, 1939
- 2212 Mimosa, 1939
- 2206 Mimosa, 1939
- 2202 Mimosa, 1939
- 2208 Mimosa, 1939
- 2445 Stanmore, 1940
- 3420 Meadow Lake Lane, 1940
- 2345 Stanmore, 1940
- 2328 Timber Lane, 1940
- 3650 Meadow Lake Lane, 1940

At the end of 1939, McCready started to advertise his services as a consultant. In fact, he advertised a "home building clinic" helping people with carpentry, painting, plumbing and other home services. McCready died in October 1974 in Fort Davis, Texas.

ARCHITECTURAL DESCRIPTION AND RESTORATION HISTORY:

The 1939 McCready house located at 3424 Wickersham was designed and constructed in the Colonial Revival style. The home features a masonry first floor capped by a shingled second story with a low hipped roof. The home features twelve-over-twelve paned, wood sash windows on the first floor and an unusual combination of six-over-six paned, wood sash windows flanked by vertical two over two windows on the second story. Originally, the home was white, painted brick with red shutters; today the brick is gray with white trim. Over time, the home has undergone minimal change, and the original footprint of the home remains the same. On the façade, the changes from the original appearance include, enclosing the screened porch and an early alteration, which covered the original clapboard on the second floor of the home with cedar shingles.

The current owners are in the initial phase of a renovation of 3424 Wickersham. The plans call for the following: updating all bathrooms and the kitchen; connecting the home to the garage by way of an enclosed solarium; adding a new master bath and closet space above the existing den; and adding an en-suite bathroom to

BIBLIOGRAPHY:

Houston Chronicle, Walter Boyd Obituary, September 13, 1964.

Interview with Joe Boyd and Cynthia Davis by Kelley Trammell.

Handbook of Texas Online, s.v. "," http://www.tsha.utexas.edu/handbook/online/articles/EE/fea1.html (accessed April 9, 2007).

River Oaks Magazine, Volumes 1 through 6, for information on Robert McCready.

River Oaks Magazine, "Neighbors", November 1939.

Archaeological & Historical Commission

Planning and Development Department

U.S. Social Security Death Index, Robert McCready and Walter Boyd.

The information and sources provided by the applicant for this application have been reviewed, verified, edited and supplemented with additional research and sources by Thomas McWhorter, Planning and Development Department, City of Houston.

APPROVAL CRITERIA FOR LANDMARK DESIGNATION:

The HAHC and the Planning Commission, in making recommendations with respect to designation, and the City Council, in making a designation, shall consider one or more of the following criteria, as appropriate for the type of designation:

$\underline{\underline{S}}$	NA	S - satisfies NA - not applicable
		Whether the building, structure, object, site or area possesses character, interest or value as a visible reminder of the development, heritage, and cultural and ethnic diversity of the city, state, or nation (Sec. 33-224(a)(1);
	Ø (2	2) Whether the building, structure, object, site or area is the location of a significant local, state or national event (Sec. 33-224(a)(2);
	☑ (3) Whether the building, structure, object, site or area is identified with a person who, or group or event that, contributed significantly to the cultural or historical development of the city, state, or nation (Sec. 33-224(a)(3);
Ø	□ (4) Whether the building or structure or the buildings or structures within the area exemplify a particular architectural style or building type important to the city (Sec. 33-224(a)(4);
		whether the building or structure or the buildings or structures within the area are the best remaining examples of an architectural style or building type in a neighborhood (Sec. 33.224(a)(5)).
Ø	□ (6)	Whether the building, structure, object or site or the buildings, structures, objects or sites within the area are identified as the work of a person or group whose work has influenced the heritage of the city, state, or nation (Sec. 33-224(a)(6);
	(7)	Whether specific evidence exists that unique archaeological resources are present (Sec. 33-224(a)(7);
	Ø (8)	Whether the building, structure, object or site has value as a significant element of community sentiment or public pride (Sec. 33-224(a)(8).
		If less than 50 years old, or proposed historic district containing a majority of buildings, structures, or objects that are less than 50 years old, whether the building, structure, object, site, or area is of extraordinary importance to the city, state or nation for reasons not based on age (Sec. 33-224(b).

STAFF RECOMMENDATION:

Staff recommends that the Houston Planning Commission accepts the recommendation of the Houston Archaeological and Historical Commission and recommends to City Council the Landmark Designation of the Walter Boyd House at 3424 Wickersham.

Planning and Development Department

SITE LOCATION MAP WALTER BOYD HOUSE 3424 WICKERSHAM NOT TO SCALE



LANDMARK, PROTECTED LANDMARK OR ARCHAEOLOGICAL SITE DESIGNATION APPLICATION CITY OF HOUSTON, TEXAS

- Complete all information. Incomplete applications may cause delays in processing.
- If you have questions or need help, call the Planning & Development Department at 713/837-7798

	by a Development Department at 713/837-7796.
To Be Completed Date accepted as complete: 3 1251257 Accepted By: Thomas McWhorter	by Planning Staff HPO File Number: <u>0 フ - レ 1 フ フ</u> _
⊇ APPLICANT INFORMATION	
Legal Owner's Name of Site (Please print)	Agent's Name (if applicable)(Please print)
David L. and Lisa Mossy	t production family
Address 2232 Brentwood Drive	Address
City Houston State TX	City
State 1X	City State
77019 Fax Phone 713-526-3355	Zip Code Daytime
Signature festil Mossy Date 04/04/07	Phone Signature Date
ROPOSED DESIGNATION	
Landmark Protected Landm	ark (and Landmark) Archaeological Site
(NO) subject to 90)-day waiver* and also
Subject to Demolitic	on his blantage many trans
Sec. 33-250 -90 day waiver certificate and Sec. 33-2 Chapter 33 VII - Historic Preservation (www.bow	254 - Demolition by Neglect - see Code of Ord.
Chapter 33 VII - Historic Preservation - (www.hous	stontx.gov/codes/chapters31to35.html)
OTE: Site information is required and must accompany	the amplicant
Site Address 2232 Brentwood Dr, Houston, Texas	
	Tax account number - 0601550470025
General description –	Subdivision – River Oaks Section 1
Historic home built by the Russell Brown Co in 1929	
	Lot 25 and Track 24A Block 47

- ☐ DOCUMENTATION MUST BE PROVIDED WITH APPLICATION (WHERE APPLICABLE)
- IF Site is already designated as a City of Houston Landmark, OR listed individually in the National Register of Historic Place OR designated as a Recorded Texas Historic Landmark OR State Archeological Landmark:

Archaeological & Historical Commission

CITY OF HOUSTON

Planning and Development Department

LANDMARK DESIGNATION REPORT

LANDMARK NAME: Joseph H. Russell House

OWNERS: Lisa and David Mossy APPLICANT: Same as Owners

LOCATION: 2232 Brentwood Drive – River Oaks

30-DAY HEARING NOTICE: N/A

AGENDA ITEM: IId HPO FILE No.: 07L177

DATE ACCEPTED: March 25, 2007 **HAHC HEARING:** Apr-25-07

PC HEARING: May-10-07

SITE INFORMATION:

Lot 25 and Track 24A, Block 47, River Oaks Section 1, City of Houston, Harris County, Texas. The building on the site is an historic two-story brick veneered residence.

TYPE OF APPROVAL REQUESTED: Landmark Designation

HISTORY AND SIGNIFICANCE SUMMARY:

The house at 2232 Brentwood Drive was the home of noted Gulf Oil executive, Joseph H. Russell. The home, designed in the English-Tudor style, was built as a large speculative home by the Russell Brown Company in 1929. The Russell Brown Company was a noted Houston building firm, founded in Houston in 1906. The company built a number of stylish and important houses in Houston in the Avondale, Broadacres, Montrose, River Oaks, and Westmoreland neighborhoods as well as homes in San Antonio, Dallas, and other Texas cities. The property meets Criteria 1, 3, 4, and 6 for Landmark Designation.

HISTORY AND SIGNIFICANCE:

The home at 2232 Brentwood Drive was built as a speculative home and completed in early 1929. On April 14, 1929, the Houston Post ran an advertisement encouraging buyers to attend an open house of an "English home located at 2232 Brentwood Drive in River Oaks." Approximately two weeks later, on April 28, 1929, the Houston Post ran a large article entitled "Russell Buys in River Oaks." The article featured a large picture of the home and comments including:

"Mrs. Russell was busy the latter part of the week with preparations for the removal. Her new home will be furnished with an unusually fine selection of antiques. She and Mr. Russell have been collecting pieces suited to their tastes over a period of several years in anticipation of the time when they would move into their permanent home."

"The new Russell residence is a brick and stone structure facing south on Brentwood Drive only a short distance from Pine Valley Court and the Pine Valley Sunken Gardens... It includes a large reception hall, living room, library, dining room, breakfast room and kitchen downstairs. Upstairs there are four bedrooms and a sleeping porch."

The article further states the trend of Gulf Coast company executives choosing to make River Oaks their home, citing five other executives who were either building or purchasing existing homes. The article also indicates that Henry Stubee served as architect to Russell Brown Company, although the plans do not include the architect's name. On this same day, a companion article appeared in the Houston Chronicle that talked about plaster walls trimmed with birch on the main rooms on the first floor and a "hot air heating plant" in the home.

Joseph H. Russell, the first owner of 2232 Brentwood Drive, was born in Bonham, Texas in 1882. He came to Houston in 1915 at the age of 23. In 1929, when he purchased 2232 Brentwood, he was listed in the City

Archaeological & Historical Commission

Planning and Development Department

Directory as Production Supervisor of Gulf Production Company. His office was on the 15th floor of the Gulf Building, located at 712 Main Street downtown. Over the years, Russell ascended the ranks within the company. In 1941, he was Assistant to the Vice President, and by 1953, he had achieved the rank of Vice President of Gulf Oil Corporation, Gulf Refining Company, and Canadian Gulf Company, and President of West Texas Gulf Pipeline Company, Project Fine Pipeline Company, and Tabbs Bay Oil Company.

According to the Texas Handbook Online, Gulf Oil Corporation was an expansion of the J. M. Guffey Petroleum Company, which was organized in May 1901, and which acquired the interests of individuals in the Spindletop Oilfield. In this company, organized to exploit the new oil discovery, Guffey had a seven-fifteenths interest, while A. W. and R. B. Mellon and some others owned the balance. Later in 1901, the same men organized the Gulf Refining Company of Texas for the purpose of refining and marketing the crude oil produced by the Guffey Company, and a refinery was built at Port Arthur. Gulf Oil continued in Texas until the 1980s when the board voted to sell the company to Chevron (Standard Oil of California) for \$13.2 billion following a hostile takeover attempt from Thomas Boone Pickens.

Mr. Russell spent his entire career with Gulf Oil and retired in the late 1950s. In 1955, the Russells sold the home to Charles H. Maddox, the owner of Maddox Construction Company. On December 5, 1965, Mr. Russell died and the obituary listed his activities in the community including: charter member of River Oaks Baptist Church, and member of River Oaks Country Club, Houston Club, and Phi Delta Theta fraternity.

According to Stephen Fox, the Russell Brown Company was a Houston-based architectural design and construction company. It was chartered in 1906 by Russell Brown who was born on December 12, 1875 in Taylor, Texas and came to Houston in 1902. The company was a prolific builder and designer of new houses in Houston from 1902 until the early 1940s. Brown expanded his operations by opening branch offices in Dallas by 1916, San Antonio by 1922 and Los Angeles, California in 1923. The firm specialized in house design and construction, but also designed several commercial buildings in Houston in the 1920s as well as the six-story Guaranty State Bank and Simpson Office Building in Ardmore, Oklahoma (1917), and the Schlumberger Building in Houston (1936).

The Russell Brown Company constructed numerous houses in the Westmoreland, Montrose, Boulevard Oaks, and River Oaks neighborhoods in Houston and the Dallas subdivision of Munger Place. The company was the general contractor of such notable Houston houses as the William S. Farish house in Shadyside (1925) and the Cleveland Sewall House in River Oaks (1926, National Historic Landmark). The major houses it designed and built were the Herbert L. Kokernot House in Monte Vista in San Antonio (1928), the O.L. Seagraves House at the Mo-Ranch near Hunt (1929), the Talbott F. Rothwell House in Beaumont (1929) and the W.B. Morgan House in Olmos Park Estates in Olmos Park (1931). Among the architects who worked at various times for the Russell Brown Company in Houston were A. N. Dawson, Charles W. Oliver, Mike Mebane, and Gonzalo Ancira. In an indication of the quality of the Russell Brown architects, River Oaks Corporation hired one of Russell Brown's architects, Charles Oliver, as in-house architect in 1926.

Additional information on the Russell Brown Company comes from a company brochure published circa 1936 which notes the following:

"The restful harmony and careful designing, the elegance imparted by graceful simplicity marks the difference between Russell Brown Company homes and the regular run of places so often built."

Russell Brown retired from the building business around the time of World War II. He lived in retirement at his ranch near Juliff, Texas, south of Houston, where he died in 1963.

Archaeological & Historical Commission

Planning and Development Department

ARCHITECTURAL DESCRIPTION AND RESTORATION HISTORY:

The house at 2232 Brentwood Drive is an interpretation of the English Tudor style. The English Tudor style was one of several historic architectural styles, along with French Norman and others, which experienced a renaissance in popularity during the 1920s and 1930s and which are collectively grouped during this time period as part of the "Manorial" or "Period" style. The home is situated on a historic block in River Oaks, with two other City of Houston Landmark houses on the block. The exterior looks as it did in 1929 with red brick and an arched stone-trimmed doorway. Above the doorway are four leaded glass windows. The home is three-stories with a steeply pitched roof. A prominent chimney rises on the east side of the home. The home's interior utilizes plaster walls and birch wood trim. An elegant curving staircase, which leads to the second floor, is located in the entry way.

The current owners, Lisa and David Mossy, are planning a restoration and addition to the existing home that will not impact the façade. Anticipated changes include the addition of a new one-story sun porch; a new mudroom; refurbishment of the existing air conditioning, plumbing, security and electrical systems; renovation of the kitchen and four bathrooms; relocation of the pool and enhanced landscaping; and renovation of the garage.

BIBLIOGRAPHY:

Handbook of Texas Online, s.v. "," http://www.tsha.utexas.edu/handbook/online/articles/GG/dog2.html (accessed March 21, 2007).

Houston Post, "Joe Russell home on Brentwood", April 28, 1929.

Houston Chronicle, April 28, 1929.

Houston Chronicle, Obituary of Joseph H. Russell, December 5, 1965.

Houston Chronicle, Obituary of Russell Brown, April 9, 1963.

River Oaks Scrapbooks, Volumes 9 and 10.

Houston Architectural Survey, 1980.

The information and sources provided by the applicant for this application have been reviewed, verified, edited and supplemented with additional research and sources by Thomas McWhorter, Planning and Development Department, City of Houston.

APPROVAL CRITERIA FOR LANDMARK DESIGNATION:

The HAHC and the Planning Commission, in making recommendations with respect to designation, and the City Council, in making a designation, shall consider one or more of the following criteria, as appropriate for the type of designation:

S	NA	C or	
\square	☐ (1) Whether the building, structure, object, site or are visible reminder of the development, heritage, and or nation (Sec. 33-224(a)(1);	0	NA - not applicable racter, interest or value as a ic diversity of the city, state,
	☑ (2) Whether the building, structure, object, site or area national event (Sec. 33-224(a)(2);	is the location o	f a significant local, state or

Archaeological & Historical Commission

Planning and Development Department

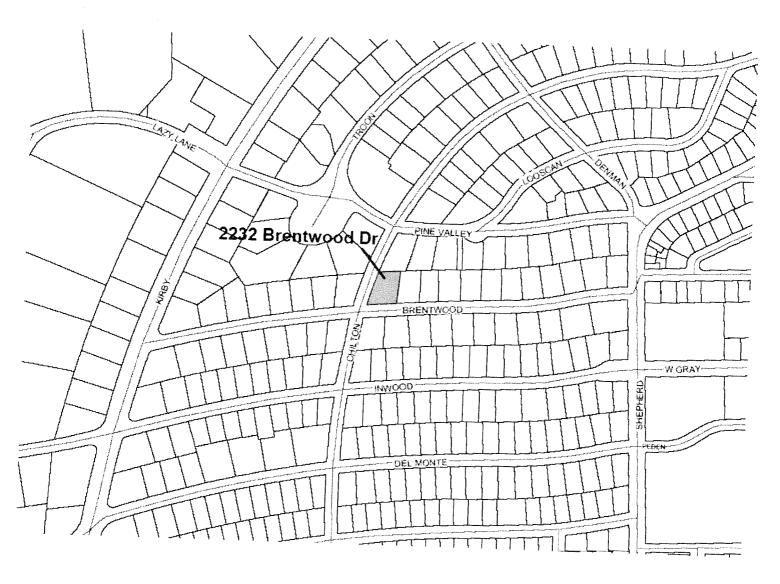
\checkmark		(3	Whether the huilding start to the control of the co
) Whether the building, structure, object, site or area is identified with a person who, or group or event that, contributed significantly to the cultural or historical development of the city, state, or nation (Sec. 33-224(a)(3);
V		(4)	Whether the building or structure or the buildings or structures within the area exemplify a particular architectural style or building type important to the city (Sec. 33-224(a)(4);
			remaining examples of an architectural style or building type in a neighborhood (Sec. 22, 224)
Ø		(6)	Whether the building, structure, object or site or the buildings, structures, objects or sites within the area are identified as the work of a person or group whose work has influenced the heritage of the city, state, or nation (Sec. 33-224(a)(6);
	V	(7)	Whether specific evidence exists that unique archaeological resources are present (Sec. 33-224(a)(7);
	Ø	(8)	Whether the building, structure, object or site has value as a significant element of community sentiment or public pride (Sec. 33-224(a)(8).
	\square	(9)	If less than 50 years old, or proposed historic district containing a majority of buildings, structures, or objects that are less than 50 years old, whether the building, structure, object, site, or area is of extraordinary importance to the city, state or nation for reasons not based on age (Sec. 33-224(b),

STAFF RECOMMENDATION:

Staff recommends that the Houston Planning Commission accepts the recommendation of the Houston Archaeological and Historical Commission and recommends to City Council the Landmark Designation of the Joseph H. Russell House at 2232 Brentwood Drive.

Planning and Development Department

SITE LOCATION MAP JOSEPH H. RUSSELL HOUSE 2232 BRENTWOOD DRIVE NOT TO SCALE



LANDMARK, PROTECTED LANDMARK OR ARCHAEOLOGICAL SITE DESIGNATION APPLICATION CITY OF HOUSTON, TEXAS

- Complete all information. Incomplete applications may cause delays in processing.
- If you have questions or need help, call the Planning & Development Department at 713/837-7796.

10 Be Completed 1	by Planning Staff
Date accepted as complete: 211412007 Accepted By: Thomas McCharles	HPO File Number: <u>07 - L 178</u>
APPLICANT INFORMATION	
Legal Owner's Name of Site (Please print) KATHEKINE MILLER GROETUNGER Address	Agent's Name (if applicable)(Please print)
Address ,7200 WESTOVER RD	Address
City Houston State TX	City
Zip Code Day Phone Fax Phone	Zip Code Daytime
Signature Date 2/15/07	Phone Signature Date
ROPOSED DESIGNATION	
subject to Demolitic	eark (and Landmark) ☐ Archaeological Site l-day waiver* and also on by Neglect Provision)
Chapter 33 VII - Historic Preservation - (www.hous	on one of the content
Chapter 33 VII - Historic Preservation - (www.hous SITE INFORMATION TE: Site information is required and must accompany	on one of the content
Chapter 33 VII - Historic Preservation - (www.hous	one some strapters 31 to 35.html)

MUST BE PROVIDED WITH APPLICATION (WHERE APPLICABLE)

- IF Site is already designated as a City of Houston Landmark, OR listed individually in the National Register of Historic Place OR designated as a Recorded Texas Historic Landmark OR State Archeological Landmark:
- Complete copy of the original nomination. If site has received multiple designations, or if A) there have been any amendments/revisions which provide information necessary to meet designation criteria found in the Historic Preservation Ordinance, please provide this B)
- Statement/description regarding current physical condition and information/dates of previous alterations and renovations since the original nomination(s) was (were) written

Planning and Development Department

LANDMARK DESIGNATION REPORT

LANDMARK NAME: Benjamin Renard Homestead

OWNER: Kate Miller-Groetzinger APPLICANT: Same as Owner LOCATION: 4109 Lillian Street 30-DAY HEARING NOTICE: N/A

AGENDA ITEM: IIe
HPO FILE NO: 06L178
DATE ACCEPTED: Feb-14-07
HAHC HEARING DATE: Apr-25-07
PC HEARING DATE: May: 10.07

PC HEARING DATE: May-10-07

SITE INFORMATION:

Tract 17, Renard Section 1, City of Houston, Harris County, Texas. The site includes a historic one-story, wood frame residence.

TYPE OF APPROVAL REQUESTED: Landmark Designation

HISTORY AND SIGNIFICANCE SUMMARY:

The Benjamin Renard Homestead is a one story "T" plan cottage constructed circa 1884. The home is located within the Renard subdivision which is named for Benjamin Renard, a French native who immigrated to America in 1875. The Renard house is a rare surviving example of a suburban farmhouse where the resident farmed the property surrounding the house and likely sold his products at the City market in downtown Houston. The home qualifies for Landmark Designation under Criteria 1, 4, and 5.

HISTORY AND SIGNIFICANCE:

The house at 4109 Lillian was built circa 1884 and was the homestead of Benjamin Renard. The home is located in the Renard subdivision, named for Benjamin Renard and first platted on August 7, 1903. Prior to 1903, the area had been the location of Benjamin Renard's farm, which he purchased from Charles and Annexia Miller in 1884. The sale was for five acres of land located between the City of Houston's westernmost boundary and the brand new Brunner subdivision, which lay immediately to the west of the property.

Benjamin F. Renard was born in the Loire Valley region of France in 1848. He immigrated to America circa 1875, although it is not known where he settled initially. He moved to Houston prior to November 4, 1880. At that time, he leased a three-acre tract of land located along the north side of Buffalo Bayou known as the Cypress Vineyard, which had bayou frontage on its south side and which sat directly across the bayou from the City Mills. Renard leased the vineyard for three years with the agreement that he would keep the property in cultivation, maintain the house on the property, and provide the owner, E. F. Schmidt and family, with fresh fruit and vegetables. After the lease of the Cypress Vineyard ended, he purchased land from Charles and Annexia Miller on June 10, 1884. The land was located in the western suburbs between the Houston city limits, which ended just east of Renard's property, and the Brunner subdivision to the west, which was developed in 1888, several years before the Houston Heights. It was here that Benjamin Renard built his homestead and operated a small suburban farm.

According to the Handbook of Texas and Harris County Deed Records, Brunner originally lay along the western boundary of the John Austin Survey, spanning from Buffalo Bayou northward to White Oak Bayou. It was traversed in an east-west direction by two major traffic arteries, the Houston and Texas Central Railroad and Washington Road. It was located about three miles west of the city limits of Houston. The area was platted in September 1888. The addition contained 137 numbered blocks, being seven blocks wide by twenty blocks long, large by Houston real estate development standards in the 1880s. The area was named for Anton Brunner (1841-

Archaeological & Historical Commission

Planning and Development Department

1930), a shoemaker, and his wife, Bertha Bethje Brunner, who originally settled in Houston in 1868. Apparently Brunner saved his money and invested in real estate, initially outside the city limits of Houston, which would become Brunner. He sold his shoe business and became involved in real estate only after 1892. The two central north – south streets in Brunner that were named after them are the only two streets today that no longer possess their original names, Brunner Avenue (now Shepherd Avenue) and Bethje Avenue (now North Durham).

In 1894, the population of Brunner was 200 and by 1895, it had its own post office and county elementary school, first called Brunner, then Alexander, the predecessor of Ben Milam Elementary School. In 1896, Brunner was incorporated as an independent municipality, the same year Houston Heights was incorporated. The development of Houston Heights by an eastern syndicate of investors, headed by Oscar Martin Carter, who also developed the Houston Electric Streetcar line for use by all Houstonians, also enhanced the attractiveness of Brunner, but competed with it at the same time. Brunner included newly developed subdivisions to the east, such as Koehler's First Addition, platted in 1894, and Magnolia Grove Addition, patted in 1895. Brunner ceased being a town in 1899, but in 1901, the Brunner School District was incorporated. The post office, however, was discontinued in 1905, and thereafter the mail was delivered from Houston. In 1895, a Baptist college, a German school, and a public school were in operation in Brunner, and the town had two churches, a saloon, and a population of 500. As late as 1905 the population remained at 482. By 1908, Houston's Washington Avenue was the principal commercial thoroughfare of Brunner, with neighborhood convenience businesses and a few professional offices concentrated between Fowler and Sandman. By 1908-09, city directory listings indicate that the southern portion of Brunner, south of the H & T C line, was the most settled section of the area. By 1909, Brunner Water & Light Company was chartered to supply Brunner with public utilities. All of that growth, though it happened gradually, required protection from fire by a Volunteer Fire Department. This area was annexed by the City of Houston circa 1913.

Renard first appears in the City of Houston Directories in 1889. At that time he is already listed as a farmer residing on Washington Road ¼ mile west of the Southern Pacific Railway. As more development and new streets were laid out along the western edge of Houston, Renard's address became more specific. By 1899, Renard's address was given as "1 block South of Washington Rd and 4 Blocks West of Irvin Street." Irvin Street was the southernmost extension of Heights Boulevard, which would eventually become the northbound side of Waugh Drive between Buffalo Bayou and Washington Avenue. In 1903, his address was "1 block south of Washington Rd and 4 blocks west of (Heights) Boulevard." The Renard homestead finally received its Lillian Street address in 1907.

Benjamin Renard married Wilhelmine Butow on September 16th, 1897, at Trinity Lutheran Church. At that time Renard was a 49-year-old gardener. The marriage apparently did not last, and the couple was separated by 1900. When the Renard household was enumerated in the 1900 US census, taken in Harris County, three people were listed at that address, and Wilhelmine Butow-Renard was not included in the list of inhabitants. Living with Benjamin Renard at that time were Robert Bearsleux, age 22, who was listed as Renard's son, and Hallie Bearsleux, aged 18, who was listed as Benjamin Renard's daughter. Both Robert and Hallie Bearsleux claimed to have been born in Iowa and listed Benjamin Renard as their father. This statement is not corroborated by historical evidence, however.

By 1903, Benjamin Renard had diversified into real estate. In July 1903, he began to subdivide his five-acre homestead tract. The first section to be platted with individual lots was the central portion of the property located between modern-day Floyd and Blossom Streets and Jackson Hill to the east. The Frisco Addition was immediately adjacent to Renard's property on the west, which is bordered by Olive Street. The first property to be sold from the newly platted Renard Addition was Lots 8 and 9 in Block 1 to Mrs. J. J. Livingston on November 26, 1903. The sale price was \$425 plus 6% interest to be paid in monthly installments of \$15. The lots faced south on Blossom Street west of Jackson Hill Street. Both Benjamin and Wilhelmine Renard's names are on the Renard plat and on deed transactions, but it is evident that this was a business relationship.

Archaeological & Historical Commission

Planning and Development Department

A late Victorian cottage was constructed circa 1905 to the east of the lot on which 4109 Lillian sits. In that year, Benjamin Renard was listed in City Directories as residing at 1203½ Capitol Street in downtown Houston. In 1907, Benjamin Renard was back at the residence on Lillian where there were two street addresses for 4107 and 4109 Lillian. After 1908, Benjamin Renard was listed as residing at 4107 Lillian while the house at 4109 Lillian appeared to be a tenant house with a new tenant every year until the late 1920s. After that point the house was sold by the Renard heirs.

On August 23, 1917, the events which came to be known as the Camp Logan riots occurred in Houston near the site of the Benjamin Renard House. The riot was the result of tensions between African-American US Army soldiers stationed at Camp Logan and the Houston Police Department. Camp Logan was a World War I army training camp located in what is now Memorial Park at the approximate location of Washington Avenue and Westcott Streets. The culmination of many months of built-up frustration, on the part of the African-American soldiers because of the poor treatment they received from Houston law enforcement, came to a head in an explosive situation in which the soldiers took up arms and marched out of Camp Logan towards downtown Houston. The catalyst for the situation had been the mistreatment of one of their own soldiers earlier in the day. The path of the enraged soldiers of the Company I 24th Infantry 3rd battalion began at their camp, which had been located at the western terminus of Washington Road. The soldiers began to march in a generally southeasterly direction towards downtown Houston. The soldiers turned south on Roy street and then on to Lillian just a few blocks west of the Renard house. Troops allegedly fanned out through the neighborhood, killing or wounding people at 4910 Lillian and at a residence near present day Floyd Street and Shepherd. The Renards were spared, however. The Camp Logan riots resulted in the largest military court-martial in United States history.

Benjamin Renard died on March 13, 1918. At the time of his death, Benjamin Renard's estate was valued at an estimated \$10,000. Renard's will stipulated that all of his debts and funeral expenses be paid from his estate. The will further bequeathed \$5 to his wife Wilhelmine. The remainder of his estate was to be divided equally between his niece, Eugenia Renard and nephew, Abel Renard. The heirs were his brother's son and daughter, who lived in Haute Chappe pres Vendome Loir et Cher, France. Wihelmine moved into the house in 1918 and lived there until 1921. She was re-married to a Mr. Femelat in the 1920s. Afterwards, the property passed through a succession of owners, including Lee Littlefield, a well-known Houston artist.

After World War I, a new east-west street was cut through the Renard subdivision between Lillian and Floyd. The new street was named Barnes, in honor of S. L. Barnes, a local Houstonian killed in action during World War I. Other notable streets, named in honor of Houston's World War I dead were Bartlett, Bissonnet, Tuck, and Waugh.

ARCHITECTURAL DESCRIPTION AND RESTORATION HISTORY:

The Benjamin Renard house is a "T" shaped cottage so named for its cross axis floor plan which resembles the letter T. The body of the home consists of two intersecting gable roof ridges. A gable roof and ridge which runs parallel to Lillian Street intersects at a right angle with another roof ridge which is oriented perpendicular to Lillian Street and located to the west side of the house. The perpendicular roof ridge terminates at a gable end decorated with fish scale shingles facing Lillian.

The home is of the Folk Victorian style with prominent forward bay to the west side of the house and a porch located along the east side of the main façade, which also incorporates a central entry door with double doors. The home is one story in height with beveled wood siding and a brick pier and beam foundation. Windows are two-over-two pane double-hung wood sash, but are probably later replacements. Architectural evidence as seen in the attic crawlspace indicates two different stages of construction. The portion of the house with a gable end facing Lillian appears to have originally been a free standing "I" cottage with either hipped or gabled roof. Both

Archaeological & Historical Commission

Planning and Development Department

the attic rafters and floor joists found in this portion of the house are oriented parallel to Lillian Street and do not tie into the framing structure of the eastern portion of the house. Those rafters and floor joists found in the eastern portion of the house, including the front entry and porch, are oriented perpendicular to Lillian Street. The wide plank pine flooring in the home reflects these different orientations as well. The central, double door entry is located beneath the applied porch and is capped by a single pane transom window.

It is most likely that the classical, round columns on the front porch are an early replacement, circa 1905. Originally the house most likely featured, turned wood columns. However, the existing columns are compatible to the house and porch configuration. Subsequent remodeling efforts added additional square footage to the rear of the house which is not visible from Lillian Street. The original portion of the home maintains a high degree of architectural integrity and is well maintained as a single family residence. Interestingly, the circa 1905 house at 4107 Lillian was moved to a location several blocks away to the property of the Hiram Butler Art Gallery. The vacant lot where that house stood is once again used as a vegetable and herb garden for nearby Patronella's Italian Restaurant, nearly 120 years after it was originally used as the Renard garden.

BIBLIOGRAPHY:

S

NA

Harris County Contract Records Vol. 1 p. 260.

Harris County Deed Records Vol. 49 p. 265, Vol. 87 p. 329, Vol. 191 p. 513.

Harris County Probate Minutes Vol. 46 pp. 607-609.

Hinton, Marks, Historic Houston Streets: The Stories Behind the Names, 2006.

Houston City Directories 1880-1925.

Sanborn Fire Insurance Company Maps 1896-1924.

The information and sources provided by the applicant for this application have been reviewed, verified, edited and supplemented by Thomas McWhorter, Planning and Development Department, and G. Randle Pace, Historic Preservation Officer, City of Houston.

APPROVAL CRITERIA FOR LANDMARK DESIGNATION:

The HAHC and the Planning Commission, in making recommendations with respect to designation, and the City Council, in making a designation, shall consider one or more of the following criteria, as appropriate for the type of designation:

S - satisfies

NA - not applicable

Ø		(1)	Whether the building, structure, object, site or area possesses character, interest or value as a visible reminder of the development, heritage, and cultural and ethnic diversity of the city, state, or nation (Sec. 33-224(a)(1);
	\square	(2)	Whether the building, structure, object, site or area is the location of a significant local, state or national event (Sec. 33-224(a)(2);
	V	(3)	Whether the building, structure, object, site or area is identified with a person who, or group or event that, contributed significantly to the cultural or historical development of the city, state, or nation (Sec. 33-224(a)(3);
		(4)	Whether the building or structure or the buildings or structures within the area exemplify a particular architectural style or building type important to the city (Sec. 33-224(a)(4);

Archaeological & Historical Commission

Planning and Development Department

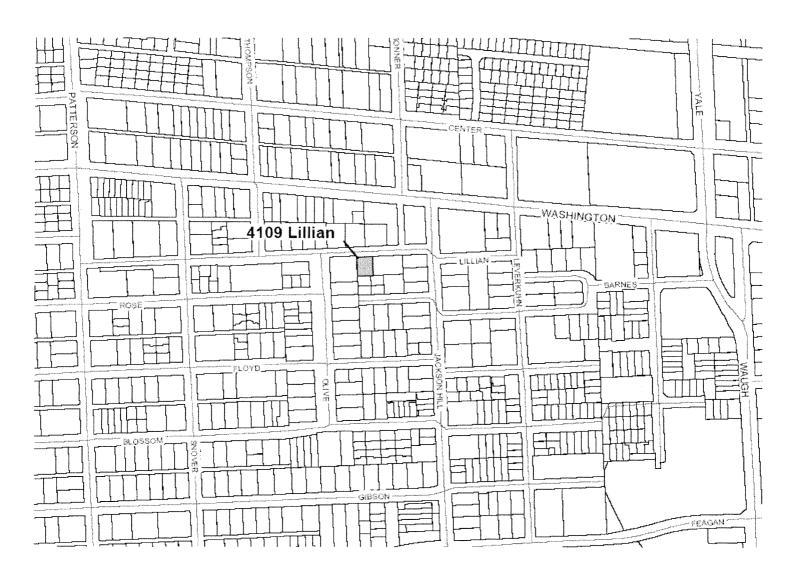
□ (5	Whether the building or structure or the buildings or structures within the area are the best remaining examples of an architectural style or building type in a neighborhood (Sec. 33-224(a)(5);
Ø (6)	Whether the building, structure, object or site or the buildings, structures, objects or sites within the area are identified as the work of a person or group whose work has influenced the heritage of the city, state, or nation (Sec. 33-224(a)(6);
(7)	Whether specific evidence exists that unique archaeological resources are present (Sec. 33-224(a)(7);
Ø (8)	Whether the building, structure, object or site has value as a significant element of community sentiment or public pride (Sec. 33-224(a)(8).
Ø (9)	If less than 50 years old, or proposed historic district containing a majority of buildings, structures, or objects that are less than 50 years old, whether the building, structure, object, site, or area is of extraordinary importance to the city, state or nation for reasons not based on age (Sec. 33-224(b).

STAFF RECOMMENDATION:

Staff recommends that the Houston Planning Commission accepts the recommendation of the Houston Archaeological and Historical Commission and recommends to City Council the Landmark Designation of the Benjamin F. Renard Homestead at 4109 Lillian Street.

Planning and Development Department

SITE LOCATION MAP
BENJAMIN F. RENARD HOMESTEAD
4109 LILLIAN STREET
NOT TO SCALE



LANDMARK, PROTECTED LANDMARK OR ARCHAEOLOGICAL SITE DESIGNATION APPLICATION CITY OF HOUSTON, TEXAS

- Complete all information. Incomplete applications may cause delays in processing.

If you have questions or need help, call the Plann	ling & Development Department at 71	3/837-7796.						
To Be Completed by Planning Staff								
Date accepted as complete: 3 1211207 Accepted By: Thomas McWhorter	HPO File Number: 0 7 -	<u>L 179</u>						
⊇ APPLICANT INFORMATION								
Legal Owner's Name of Site (Please print) RONALD J. Smulce K	Agent's Name (if applicable)(Plea	ise print)						
Address 2135 LooseAn LAME	Address							
	Ott	0						
City State	City	State						
Zip Code Day Phone 7/3-529-3512 77019 Fax Phone 7/3-533-1776	Zip Code Daytime Phone							
Signature Date Date 3/2/07	Signature	Date						
PROPOSED DESIGNATION								
☐ Landmark ☐ Protected Landmark (and Landmark) ☐ Archaeological Site (subject to 90-day waiver*) (NOT subject to 90-day waiver* and subject to Demolition by Neglect Provision) *Sec. 33-250 Ninety-day waiver certificate and Sec. 33-254 Demolition by Neglect - see Code of Ord.								
Chapter 33 - Historic Preservation Ordinance - (www.houstontx.gov/codes/chapters31to35.html) SITE INFORMATION NOTE: Site information is required and must accompany the application.								
Site Address 2135 LODSCAN LANE, HOLETON General description	Tax account number 060156050005 Subdivision							
House	Lot S Block 50							
- DOCUMENTATION MUST BE DOCUMED WITH ARRIVATION (MUST BE ARRIVED)								

- **☐** DOCUMENTATION MUST BE PROVIDED WITH APPLICATION (WHERE APPLICABLE)
- IF Site is already designated as a City of Houston Landmark, OR listed individually in the National Register of Historic Place OR designated as a Recorded Texas Historic Landmark OR State Archeological Landmark:
- Complete copy of the original nomination. If site has received multiple designations, or if A) there have been any amendments/revisions which provide information necessary to meet designation criteria found in the Historic Preservation Ordinance, please provide this information too.
- B) Statement/description regarding current physical condition and information/dates of previous alterations and renovations since the original nomination(s) was (were) written

Planning and Development Department

LANDMARK DESIGNATION REPORT

LANDMARK NAME: Jacques P. Adoue House

OWNER: Ronald and Janice Smulcer

APPLICANT: Same as Owner

LOCATION: 2135 Looscan Lane - River Oaks

30-DAY HEARING NOTICE: N/A

AGENDA ITEM: IIf

HPO FILE No.: 07L179

DATE ACCEPTED: Mar-21-07 **HAHC HEARING:** Apr-25-07

PC HEARING: May-10-07

SITE INFORMATION:

Lot 5, Block 50, River Oaks Section 3, City of Houston, Harris County, Texas. The building on the site includes an historic two-story residence built.

TYPE OF APPROVAL REQUESTED: Landmark Designation

HISTORY AND SIGNIFICANCE SUMMARY:

The Colonial Revival style home, located at 2135 Looscan Lane, was built as a speculative home in 1936-1937 by the Russell Brown Company, a noted Houston building firm. The Russell Brown Company was founded in Houston in 1906 and built a number of stylish and important houses in Houston, San Antonio, Dallas and other Texas cities. The home was owned and occupied for many years by prominent Houston oil and gas attorney, Jacques P. Adoue, who worked both domestically and internationally, as independent council and as council for Superior Oil Company. The house qualifies for Landmark Designation under Criteria 1, 3, 4, and 6.

HISTORY AND SIGNIFICANCE:

The house at 2135 Looscan Lane was built as a speculative home and completed in early 1937. On March 21, 1937, the Houston Chronicle ran an advertisement encouraging buyers to attend an open house:

"Just completed, a beautiful home, on an extra wide lot, with two large trees. Unusually roomy house, with numerous extra built-in features. Arrangement includes front entry, central stair hall, large plastered living room, paneled library, screened porch, lavatory, wainscoted dining room, breakfast room, kitchen and covered rear entry."

The advertisement featured a drawing of the home which looks today as it did when it was built. Given the economy at the time, it was almost two years before the home was purchased by Jacques P. Adoue. On February 12, 1939, the Houston Chronicle ran a large photograph of the home with the byline, "This eight-room home...at 2135 Looscan Lane was purchased by J. P. Adoue for \$14,000."

Soon thereafter, the River Oaks Magazine wrote about the family's arrival in the New Neighbors section.

"Mr. and Mrs. Jacques P. Adoue and their son Jacques Junior are now in their new residence at 2135 Looscan Lane. The house is white painted brick and clapboard construction and is distinguished by its ell-shaped wing, its small arched stoop and a huge oak tree which fits into the picture as an important part of the house... Mr. Adoue is an attorney for the Superior Oil Company."

Jacques P. Adoue was born in 1902. He was named for his grandfather, Jacques Adoue, the youngest of three brothers who came to Texas from Aurignae, France, in the 1860s. The grandfather was a banker/merchant in Calvert, Texas where he constructed a building in 1884 which bears his name. The Texas Historic Marker on the building reads: "Relic of colorful career of Jacques Adoue (1851 - 1906), youngest of three French brothers

Archaeological & Historical Commission

Planning and Development Department

who came to Texas (1860s) to become Calvert, Dallas, and Galveston business leaders. Jacques Adoue owned numerous enterprises. This store, built in 1884 for Collat, Adoue, and Risser Dry Goods, set an ambitious style for the town."

Jacques P. Adoue was an attorney in Houston specializing in oil and gas. He graduated from Sewanee Military Academy in 1918, and continued his education at the University of the South in Sewanee, Tennessee. He then attended the University of Texas where he obtained an undergraduate degree in 1922 and a law degree in 1925. He served in the U.S. Army during World War II. He was working as an attorney for Superior Oil Company when the family moved to 2135 Looscan Lane.

According to Jacques P. Adoue, Jr., his father trekked around the world representing various oil companies after leaving Superior Oil Company. They lived in both Europe and South America for extended periods. He served as counsel to the Chinese National Oil Company in Taiwan towards the end of his career. During these extended absences, the family would lease out 2135 Looscan Lane. During Adoue's career, he formed partnerships including Rowe and Adoue (Esperson Building, 1951) and Adoue and Skipworth (1926 West Gray, 1956). His grandson, Jacques P. Adoue, III, says that Adoue had been offered the lead counsel position at Superior Oil, but declined due to a desire to maintain his independence.

One interesting feature of the home is a full darkroom that the current owner discovered in the attic. According to his son, his father was an avid photographer and developed his photographs in the attic. He was also chairman of the State Bar of Texas - Oil, Gas, and Energy Resources Law Section (1952-53), a member of the Texas and American Bar Associations, and a member of Trinity Episcopal Church.

Jacques P. Adoue, Jr., had many fond memories of the home located at 2135 Looscan Lane. As a pre-teen, he and his friends would ride bikes down to the Majestic and Metropolitan Theaters, eat a "coney" from James Coney Island, and the entire day would cost 25 cents.

Jacques P. Adoue sold the home in 1983 and died on May 3, 1992 in Montgomery County at the age of 90. The house was then owned by Marisue D. Tallichet (1983-1996), Henry Wuertz (1996-2003), the Franklin family (2003-2006), and the current owners, Ron and Janice Smulcer.

According to Stephen Fox, the Russell Brown Company was a Houston-based architectural design and construction company. It was chartered in 1906 by Russell Brown, who was born on December 12, 1875 in Taylor, Texas and came to Houston in 1902. The company was a prolific builder and designer of new houses in Houston from 1902 until the early 1940s. Brown opened branch offices in Dallas by 1916, San Antonio by 1922, and Los Angeles, California in 1923. The firm specialized in house design and construction, but also designed several commercial buildings in Houston in the 1920s as well as the six-story Guaranty State Bank and Simpson Office Building in Ardmore, Oklahoma (1917), and the Schlumberger Building in Houston (1936).

The Russell Brown Company constructed numerous houses in the Westmoreland, Montrose, Boulevard Oaks, and River Oaks neighborhoods in Houston and the Dallas subdivision of Munger Place. The company was the general contractor of such notable Houston houses as the William S. Farish house in Shadyside (1925) and the Cleveland Sewall House in River Oaks (1926, National Historic Landmark). The major houses it designed and built were the Herbert L. Kokernot House in Monte Vista in San Antonio (1928), the O.L. Seagraves House at the Mo-Ranch near Hunt (1929), the Talbott F. Rothwell House in Beaumont (1929) and the W.B. Morgan House in Olmos Park Estates in Olmos Park (1931). Among the architects who worked at various times for the Russell Brown Company in Houston were A. N. Dawson, Charles W. Oliver, Mike Mebane, and Gonzalo Ancira. In an indication of the quality of the Russell Brown architects, River Oaks Corporation hired one of its architects, Charles Oliver, as in-house architect in 1926.

Additional information on the Russell Brown Company comes from a company brochure published around 1936. It boasts of:

Archaeological & Historical Commission

Planning and Development Department

"The restful harmony and careful designing, the elegance imparted by graceful simplicity marks the difference between Russell Brown Company homes and the regular run of places so often built."

The following is a partial list of the many Russell Brown Company houses, with an emphasis on River Oaks:

- 1805 Kirby Drive, Residence of Mr. and Mrs. Roy G. Cullen.
- Home of Mr. and Mrs. Jack R. Tenison (corner of Kirby and Brentwood).
- 3258 Avalon Drive.
- 2131 Pelham Drive (demolished).
- 3235 Reba Drive (demolished).
- 3238 Ella Lee Lane (demolished).
- 1216 South Shepherd Drive.
- Home of Captain A.S. Hansen, Port Arthur, Texas.
- Home for Dr. and Mrs. John Foster at 1708 River Oaks Boulevard (demolished), 1980 Architectural Survey.
- Home for Mr. and Mrs. A.J. Smith at 3217 Inwood Drive, 1980 Architectural Survey.
- 2144 Brentwood Drive, 1929.
- 2224 Brentwood Drive, 1929.
- 2510 Inwood Drive, 1929.
- 2125 Pine Valley Drive, 1930.
- 2240 Looscan Lane, 1931 (demolished).
- 2940 Del Monte Drive, 1930.
- 1517 Kirby Drive, 1931.
- 3016 Chevy Chase, 1931.
- 2514 Brentwood, 1931.
- 2235 Brentwood, 1937.
- 2247 Del Monte, 1937.
- 2235 Brentwood, 1937.
- 2419 Del Monte, 1937.
- 2153 Pelham, 1938.
- 3235 Reba, 1938 (demolished).

Russell Brown retired from the building business around the time of World War II. He lived in retirement at his ranch near Juliff, Texas, south of Houston, until he died in 1963.

ARCHITECTURAL DESCRIPTION AND RESTORATION HISTORY:

The 1936-37 Russell Brown Company house located at 2135 Looscan Lane was designed in the Colonial Revival style. The home is two stories with prominent forward facing square bay. The building site is on a gentle curve on Looscan Lane. The exterior appearance of the home looks as it did upon its completion in 1937 with a white clapboard exterior with a bay window on the north side. The front door is welcoming with two stairs leading to a small arched stoop. As mentioned previously, the home maintains the original darkroom installed by Jacques P. Adoue when he owned the home. Other interesting features of the home include: corner

Archaeological & Historical Commission

Planning and Development Department

built-in cabinets and floor buzzer for summoning servants in dining room (a Russell Brown Company standard), carved staircase railing, cedar closet, and glass door knobs.

Over the past two years, this block of Looscan Lane has seen three of its older homes torn down and replaced with very large (5000+ square feet) speculative homes. The current owners, Ron and Janice Smulcer, are planning a restoration and addition to the existing home. Anticipated changes include:

- A new hexagon window to replace the one removed from original house.
- · Restoring the front porch to original design lighting, front door.
- Hardy plank to replace vinyl siding added in the 1980s.
- Removing parking space appendage to driveway.
- Extensive landscaping that will include vintage plantings.
- · Restoring interior wood floors to original quality.
- Replacing carpeting with wood flooring in all of the 1980s addition to the house.
- Renovating kitchen, master bedroom, and four bathrooms in a way that is sensitive to those of that period.

BIBLIOGRAPHY:

Houston Chronicle, March 21, 1937, "Open Today".

Houston Chronicle, February 12, 1939, "Home bought by J.P. Adoue".

River Oaks Magazine, "New Neighbors", April 1939.

Houston Chronicle, Obituary of Russell Brown, April 9, 1963.

Houston Chronicle, Obituary of Jacques P. Adoue, May 3, 1992.

River Oaks Scrapbooks, Volumes 9, 10, 15 and 16.

Houston Architectural Survey, 1980.

Historic Calvert Tour, http://www.rootsweb.com/~txrober2/HistoricCalvertTour-Commercial.htm.

Interview by the owner of Jacques P. Adoue, Jr. and Jacques P. Adoue, III.

The information and sources provided by the applicant for this application have been reviewed, verified, edited and supplemented with additional research and sources by Thomas McWhorter, Planning and Development Department, City of Houston.

APPROVAL CRITERIA FOR LANDMARK DESIGNATION:

The HAHC and the Planning Commission, in making recommendations with respect to designation, and the City Council, in making a designation, shall consider one or more of the following criteria, as appropriate for the type of designation:

S	NA	S - satisfies	NA - not applicable
	☐ (1) Whether the building, structure, object, site or area provisible reminder of the development, heritage, and cult or nation (Sec. 33-224(a)(1);		
	✓ (2) Whether the building structure object site or area is	the location of	f a cignificant local state or

☐ (2) Whether the building, structure, object, site or area is the location of a significant local, state of national event (Sec. 33-224(a)(2);

Archaeological & Historical Commission

Planning and Development Department

⊻	LJ ·	(3)	Whether the building, structure, object, site or area is identified with a person who, or group or event that, contributed significantly to the cultural or historical development of the city, state, or nation (Sec. 33-224(a)(3);
		(4)	Whether the building or structure or the buildings or structures within the area exemplify a particular architectural style or building type important to the city (Sec. 33-224(a)(4);
	$ \overline{\mathbf{A}} $	(5)	Whether the building or structure or the buildings or structures within the area are the best remaining examples of an architectural style or building type in a neighborhood (Sec. 33-224(a)(5);
\square		(6)	Whether the building, structure, object or site or the buildings, structures, objects or sites within the area are identified as the work of a person or group whose work has influenced the heritage of the city, state, or nation (Sec. 33-224(a)(6);
		(7)	Whether specific evidence exists that unique archaeological resources are present (Sec. 33-224(a)(7);
		(8)	Whether the building, structure, object or site has value as a significant element of community sentiment or public pride (Sec. 33-224(a)(8).
	Ø	(9)	If less than 50 years old, or proposed historic district containing a majority of buildings, structures, or objects that are less than 50 years old, whether the building, structure, object, site, or area is of extraordinary importance to the city, state or nation for reasons not based on age (Sec. 33-224(b).

STAFF RECOMMENDATION:

Staff recommends that the Houston Planning Commission accepts the recommendation of the Houston Archaeological and Historical Commission and recommends to City Council the Landmark Designation of the Jacques P. Adoue House at 2135 Looscan Lane.

Planning and Development Department

SITE LOCATION MAP
JACQUES P. ADOUE HOUSE
2135 LOOSCAN
NOT TO SCALE



	TO: Mayor via City Secretary	REQUEST FOR	R COUNCIL ACTIO	N			
	SUBJECT: Ordinance Amending Houston Code of Ordinances to red Department as the General Service	and 34, of the g Services	Page 1 of 1	Agenda Item			
	FROM (Department or other point	of origin):	Origination Date		Agenda Date		
	Building Services Department		6-14-0	07	JUL 0 3 2007		
1×	DIRECTOR'S SIGNATURE: Signatu	Vast 6/13/07	Council District affected: All				
	For additional information contact Jacquelyn L. Nisby Phone	: : 713- 247-1814	Date and identification:	cation of pric	or authorizing		
	RECOMMENDATION: Approve ame name of the Building Services Depar	endments to Chapter tment to "General S	s 2, 15, 32, and 34 ervices Departmen	of the Code of t."	Ordinances to change the		
	Amount and Source of Funding: N	Not Applicable					
	 SPECIFIC EXPLANATION: The Building Services Department administers the following functions: design and construction activities for all city facilities excluding aviation department projects; development and administration of the Capital Improvement Plan; operation and maintenance of over 300 city facilities representing 7.3 million square feet of occupied space; procurement of electricity and natural gas for the City and implementation of conservation measures; fleet planning and operational standards; procurement, delivery and distribution of fuel citywide; negotiation of lease space for City departments, acquisition of real property and disposition of surplus Cit properties; security management of 350 City facilities, including CCTV, access control and alarm systems; and oversight of the Public Works Contractor Debarment process citywide. 						
	Renaming the Building Services Department and Therefore, the Building Services Department of the Build	id is consistent with artment recommend	other state and fed s that City Council	eral agencies approve an C	with similar functions.		
	IZD:JLN:SI:jln						
	c: Marty Stein, Anna Russell						
N							
ľ		REQUIRED AUT	HORIZATION				
	Other Authorization:	Other Authorizati		Other Autho	orization:		

Excerpt from Sec. 1-2(a)

City engineer shall mean the director of public works and engineering or the director or engineer designated by the director of the building general services department and their designees, as applicable. The term primarily relates to employees of the public works and engineering and building general services departments who are engaged in acquisition, design and construction of public works and related projects.

Excerpt from Sec. 2-52

(22) Be responsible for materials management:

- a. Procure supplies, equipment, and services needed for use of the city in the manner provided by law.
- b. Coordinate planning of material requirements for all city departments.
- c. Plan for, implement and manage centralized distribution centers (stores).
- d. Develop and monitor implementation of citywide policies, regulations, procedures and standards for procurement, materials requirement planning, warehousing and distribution.
- e. Review and recommend procurement legislation.

Procurements relating to the construction, maintenance, furnishing and management of city buildings other than on aviation department property shall be coordinated with the <u>building general</u> services department.

Sec. 2-279. Certain functions to be performed by the building general services and aviation departments.

With the exception of real property acquisition and the disposition of surplus real property, which shall be handled concurrently by the department and the building general services department, the planning, design, construction and management of city buildings shall be the responsibility of the building general services and aviation departments, as provided in this Code.

Sec. 2-385. Assistance by certain city departments.

The directors of the departments of personnel, public works and engineering, planning and development, health and human services, building general services and the mayor's office division of affirmative action and their staffs shall provide requested assistance to the commission. The city attorney and staff shall provide legal services and representation to the commission.

ARTICLE XIII. BUILDING GENERAL SERVICES DEPARTMENT

Sec. 2-431. Department created.

There is hereby created the building general services department of the city.

Sec. 2-432. Office of the director.

There is hereby created the office of director of the <u>building general</u> services department.

* * *

Sec. 2-434. Functions.

The department shall:

- (1) Be responsible for construction and remodeling of city buildings, including management and provision of in-house and contract services for design of projects, construction bidding, construction contract management, construction-related testing services and construction-related environmental services;
- (2) Perform facilities management services including review of requirements for space in city buildings, negotiations of city building space leases, whether the city is the lessor or the lessee, assignment of space in city buildings, development of office size and furnishing standards, management of furnishings installations and office moves and related services whether performed directly by the department or by contractors;
- (3) Acquire real property and dispose of surplus real property in coordination with the department of public works and engineering;
- (4) Manage and oversee energy programs for city buildings;

- (5) Manage the purchasing of natural gas, electricity, heated and chilled water and related utilities for use by the city;
- (6) Provide on-site building maintenance and operations services for buildings assigned to the department for that purpose, including janitorial, cleaning, building systems maintenance, minor repairs, carpentry and construction work and security operation and maintenance;
- (7) Manage and oversee fleet planning and operational standards;
- (8) Manage and oversee the procurement, delivery, and distribution of fuel;
- (9) Manage and oversee the capital improvement plan; and
- (7 10) Render assistance to other city departments upon request for buildings that may not be under the direct management of the department on issues relating to building management.

The foregoing duties and functions shall not extend to aviation department properties, unless so requested by the aviation department.

Sec. 2-437. Transfer of duties.

To the extent that any other reference in this Code or in any other ordinance of the city or any reference in any city contract or other document devolves duties upon the finance and administration department or the public works and engineering department or the directors or employees of those departments that have been reassigned to the building general services department or director thereof under this article, then the reference shall be construed to mean the building general services department or the director and employees thereof, as applicable.

Excerpt from Chapter 14, Rule 11 (located immediately following Sec. 14-145).

EXHIBIT A

CITY DEPARTMENTS

Aviation

H:\WPFILES\ORDINANC\KO\bsdRED.wpd

Affirmative Action

Building Services

Citizens' Assistance

City Controller

City Council

City Secretary

Convention and Entertainment Facilities

Finance and Administration

Fire

General Services

Health and Human Services

Housing and Community Development

Houston Airport System

Houston Emergency Center

Houston Public Library System

Human Resources

Information Technology

Legal

Library

Mayor's Office-311

Mayor's Office-Administration

Mayor's Office-Affirmative Action

Mayor's Office-Citizens' Assistance

Mayor's Office-Houston Emergency Center

Municipal Courts-Administration

Municipal Courts-Judicial Judicial

Municipal Courts-Administration

Parks and Recreation

Planning and Development

Police
Public Works and Engineering
Solid Waste Management

Excerpt from Sec. 15-2

(c) It shall be unlawful for the director of public works and engineering or the director of building general services after any such bidder shall have been found guilty by the city council of such collusion or agreement prohibited by subsection (a) hereof, knowingly to deliver or to cause to be delivered to any such person any bidding sheets, plans or specifications for public improvements to be constructed by the city. For a violation of this subsection, the director of public works and engineering and the director of building general services shall be subject to removal from office by the mayor and city council.

Excerpt from Sec. 15-3

(a) Bids shall be opened and read at a public meeting conducted by the city secretary, or an assistant city secretary, with the assistance of representatives of the department of finance and administration, the department of building general services and the department of public works and engineering.

Sec. 15-46. Return of bid bonds; rejection of bids.

- (a) Upon receipt by the city secretary of a tabulation of bids and a recommendation as to the award of a contract, the city secretary shall return to each bidder who has made a bid deposit the bond, cashier's check or certified check representing such deposit, except that the city secretary shall retain any such deposit made by the lowest and second lowest bidders, as shown by such tabulation. Any deposit so retained shall be returned at such time as a contract has been awarded and signed or at such time as the director of the public works and engineering department, the purchasing agent, the director of building general services or the director of aviation, depending upon which initiated the contract, requests that it be returned pursuant to the authority granted in subsection (b) below or upon rejection of the bids by city council.
- (b) The city council hereby delegates to the directors of public works and engineering, building general services, and aviation departments and to the city purchasing agent authority on its behalf to reject all bids pursuant to section 252.043 of the Texas

Local Government Code, and the authority to direct the city secretary to return all bid bonds on any project under the following circumstances:

- (1) All bids received exceed the department director's or purchasing agent's estimated costs, and the director or purchasing agent determines that the bids appear to be excessive; or
- (2) The department director or purchasing agent determines that the project or purchase is no longer required; or
- (3) The department director or purchasing agent determines that the city's design or specifications for the project or bid should be revised and new bids should be taken.

The delegation created in this subsection is nonexclusive, and nothing herein shall be construed to preclude the city council from rejecting any or all bids received for any project or purchase.

* * *

Sec. 15-83. Program elements.

- (a) Based upon a review of data submitted annually by affected city departments, the mayor's affirmative action division shall each year submit a progress report to the city council. The report shall include three percentage figures that are intended to as closely as possible represent the ratio of the prior year's measured utilization and capacities of local MBEs and WBEs to do business in:
 - (1) The supply of goods and nonpersonal or nonprofessional services;
 - (2) The performance of personal or professional services; and
 - (3) Construction;

to the prior year's total local business community utilization and capacity to do business in each of the three-named fields of city contracting.

(b) Based upon the measured utilization and capacities identified in subsection (a) above, city council shall from time to time set annual city-wide percentage goals for city contracting with MBEs and WBEs in each of the three named categories described in subsection (a) above. The adjustment, if any, in the percentage goals shall be made during the first quarter of the fiscal year.

- (c) It is the responsibility of each city department to determine which contracts initiated by it are goal-oriented contracts and which are regulated contracts. If the determination is made that a contract is a goal-oriented contract or a regulated contract, the initiating department shall review the contract and shall determine, by reference to the MBE/WBE register, the number of certified MBEs and WBEs which have represented to the city that they are in the business of performing all or some of the required contract services. The initiating department director or his or her designee shall determine whether the contract is one to which MBE/WBE provisions should be applied.
 - (1) These provisions are not required to be applied in the following circumstances:
 - a. A public or administrative emergency exists which requires the goods or services to be provided with unusual immediacy;
 - b. The service or goods requested are of such a specialized, technical or unique nature as to require the city department to be able to select its contractor without application of MBE/WBE provisions (such as contracts for expert witnesses, certain financial advisors or technical consultants); or
 - c. If application of MBE/WBE provisions would impose an unwarranted economic burden or risk on the city or unduly delay acquisition of the goods or services, or would otherwise not be in the best interest of the city; or
 - d. If the possible MBE/WBE participation level based on MBE and WBE availability would produce negligible MBE or WBE participation.

If one of the above-listed conditions is determined to exist, the department director shall certify that determination to the director of the affirmative action division and specify the conditions which lead to the determination. This certification is to be made prior to award of the contract.

- (2) If the contract does not fall within one of the above-listed exceptions, based upon its overall review, the initiating department:
 - a. Shall shall assign an appropriate MBE/WBE participation level, if any, for the contract (whether goal-oriented or regulated) considering the local availability of certified MBEs and WBEs in the contract field.

The intention of this article is to provide administrative flexibility in the application of MBE/WBE provisions and in the percentage participation level on a contract-by-contract

basis so as not to limit access to city contracting by nonminority and nonwomen owned businesses to a greater degree than necessary to meet the city-wide annual goal and the policies and objectives of this article.

(d) The bidding documents and the contract documents for goal-oriented contracts for which an MBE/WBE participation level has been established shall contain a provision detailing the purposes and objectives of the city's MBE/WBE ordinance and shall incorporate by reference this article and the then-current motion establishing MBE and WBE annual goals. Regulated contracts which are determined to have significant subcontracting potential for which an MBE/WBE participation level has been established shall contain contractual provisions (and proposal provisions if submitted for proposals or for bids) requiring the contractor to meet or exceed the determined MBE/WBE participation level for that contract, or to establish that it has made good-faith efforts to do so, and that notwithstanding such efforts, was unable to meet or exceed the determined participation levels. The directors of the finance and administration, building general services and public works and engineering departments will establish procedures defining good-faith efforts. These procedures will be reviewed and approved by the affirmative action division, the mayor and the city attorney.

* * *

Sec. 15-101. Definitions.

(a) As used in this article, the following terms shall have the meanings ascribed to them in this section, unless the context of their usage clearly indicates another meaning:

Administrative official means the official designated by the director of building general services to oversee the administrative process of debarment.

Contractor means any person who contracts with or otherwise provides goods or services to the city for public works contracts, and includes subcontractors who by agreement provide any goods, materials, or services used in the performance of city public works contracts.

Day means a calendar day.

Debarment means action taken by the city council to exclude a person from acting as a city public works contractor for a specified period.

Hearing official means the person designated by the director of the department of building general services to conduct a debarment or reinstatement hearing and to make findings and recommendations to city council. The hearing official must not be a person who participated in the administration of the contract

giving rise to the debarment proceeding and shall not be the same person as the administrative official who investigated the referral. The hearing official may be a city employee, unless the contractor requests and makes security for the services of a private hearing official as provided in this article. The mayor shall, based upon recommendations from the administrative official and contractor organizations, develop and maintain a list of private hearing officials who will be designated by the director to conduct hearings under this article. Subject to their timely availability, the director shall assign private hearing officials in rotation from the list of persons appointed by the mayor.

Public works contract means any city contract or subcontract for the construction of public works, whether issued under the administrative oversight of the public works and engineering department, the aviation department, or the building general services department. The term includes contracts on competitive bids pursuant to chapter 252 of the Texas Local Government Code, but not contracts for professional services that are exempt from bidding under the Texas Professional Services Procurement Act.

Wrongful conduct means any of the types of conduct or offenses listed in section 15-103(1)--(4) of this Code.

Sec. 32-203. Assistance by certain city departments.

The directors of the departments of planning and development, finance and administration, public works and engineering, building general services and parks and recreation and their staffs shall provide requested assistance to the parks board. The city attorney and his staff shall provide legal services and representation to the parks board.

Excerpt from Sec. 33-211

(a) The creation of the Houston archaeological and historical commission is hereby reaffirmed. The HAHC shall consist of 11 members. Each member shall be a person who has knowledge and experience in the archaeological, architectural, cultural, social, economic, ethnic or political history of the city. The mayor shall assign a staff member to serve as a liaison between the HAHC and the mayor's office. The planning official shall serve as executive secretary to the HAHC. The archivist of the Houston public library system and the directors of building general services and public works and engineering shall serve as ex officio members of the HAHC, but shall not have a vote. When HAHC business requires the involvement of other departments, representatives of those departments shall attend meetings of the HAHC upon notice by the executive secretary. The HAHC shall elect its own chair and vice-chair.

Excerpt from Sec. 34-62

(a) The Adopt-A-Fire Station program is hereby created. The program shall be used to assist the city in its effort to maintain, refurbish, and renovate fire stations. The director of the building general services department and the fire chief shall jointly administer the program and shall promulgate rules and procedures for administering the program.

AN ORDINANCE AMENDING THE CODE OF ORDINANCES, HOUSTON, TEXAS, RELATING TO REDESIGNATING THE BUILDING SERVICES DEPARTMENT AS THE GENERAL SERVICES DEPARTMENT; CONTAINING OTHER PROVISIONS RELATING TO THE FOREGOING SUBJECT; PROVIDING FOR SEVERABILITY; AND DECLARING AN EMERGENCY.

BE IT ORDAINED BY THE CITY COUNCIL OF THE CITY OF HOUSTON, TEXAS:

Section 1. That the definition of the term *city engineer* in Subsection (a) of Section 1-2 of the Code of Ordinances, Houston, Texas, is hereby amended to read as follows:

"City engineer shall mean the director of public works and engineering or the director or engineer designated by the director of the general services department and their designees, as applicable. The term primarily relates to employees of the public works and engineering and general services departments who are engaged in acquisition, design and construction of public works and related projects."

Section 2. That Item (22) of Section 2-52 of the Code of Ordinances, Houston, Texas, is hereby amended to read as follows:

"(22) Be responsible for materials management:

- a. Procure supplies, equipment, and services needed for use of the city in the manner provided by law.
- b. Coordinate planning of material requirements for all city departments.
- c. Plan for, implement and manage centralized distribution centers (stores).
- d. Develop and monitor implementation of citywide policies, regulations, procedures and standards for procurement, materials requirement planning, warehousing and distribution.
- e. Review and recommend procurement legislation.

Procurements relating to the construction, maintenance, furnishing and management of city buildings other than on aviation department property shall be coordinated with the general services department."

Section 3. That Section 2-279 of the Code of Ordinances, Houston, Texas, is hereby amended to read as follows:

"Sec. 2-279. Certain functions to be performed by the general services and aviation departments.

With the exception of real property acquisition and the disposition of surplus real property, which shall be handled concurrently by the department and the general services department, the planning, design, construction and management of city buildings shall be the responsibility of the general services and aviation departments, as provided in this Code."

Section 4. That Section 2-385 of the Code of Ordinances, Houston, Texas, is hereby amended to read as follows:

"Sec. 2-385. Assistance by certain city departments.

The directors of the departments of personnel, public works and engineering, planning and development, health and human services, general services and the mayor's office division of affirmative action and their staffs shall provide requested assistance to the commission. The city attorney and staff shall provide legal services and representation to the commission."

Section 5. That the title of Article XIII of Chapter 2 of the Code of Ordinances, Houston, Texas, is hereby amended to read as follows:

"ARTICLE XIII. GENERAL SERVICES DEPARTMENT"

Section 6. That Sections 2-431 and 2-432 of the Code of Ordinances, Houston, Texas, are hereby amended to read as follows:

"Sec. 2-431. Department created.

There is hereby created the general services department of the city.

Sec. 2-432. Office of the director.

There is hereby created the office of director of the general services department."

Section 7. That Section 2-434 of the Code of Ordinances, Houston, Texas, is hereby amended to read as follows:

"Sec. 2-434. Functions.

The department shall:

- (1) Be responsible for construction and remodeling of city buildings, including management and provision of in-house and contract services for design of projects, construction bidding, construction contract management, construction-related testing services and construction-related environmental services;
- (2) Perform facilities management services including review of requirements for space in city buildings, negotiations of city building space leases, whether the city is the lessor or the lessee, assignment of space in city buildings, development of office size and furnishing standards, management of furnishings installations and office moves and related services whether performed directly by the department or by contractors;
- (3) Acquire real property and dispose of surplus real property in coordination with the department of public works and engineering;
- (4) Manage and oversee energy programs for city buildings;
- (5) Manage the purchasing of natural gas, electricity, heated and chilled water and related utilities for use by the city;
- (6) Provide on-site building maintenance and operations services for buildings assigned to the department for that purpose, including janitorial, cleaning, building systems maintenance, minor repairs, carpentry and construction work and security operation and maintenance;

- (7) Manage and oversee fleet planning and operational standards;
- (8) Manage and oversee the procurement, delivery, and distribution of fuel;
- (9) Manage and oversee the capital improvement plan; and
- (10) Render assistance to other city departments upon request for buildings that may not be under the direct management of the department on issues relating to building management.

The foregoing duties and functions shall not extend to aviation department properties, unless so requested by the aviation department."

Section 8. That Section 2-437 of the Code of Ordinances, Houston, Texas, is hereby amended to read as follows:

"Sec. 2-437. Transfer of duties.

To the extent that any other reference in this Code or in any other ordinance of the city or any reference in any city contract or other document devolves duties upon the finance and administration department or the public works and engineering department or the directors or employees of those departments that have been reassigned to the general services department or director thereof under this article, then the reference shall be construed to mean the general services department or the director and employees thereof, as applicable."

Section 9. That Exhibit A to Rule 11, Division 11, entitled "Layoffs," of the Civil Service Rules for municipal employees, which appears following Section 14-145 in the Code of Ordinances, Houston, Texas, is hereby amended to read as follows:

"EXHIBIT A

CITY DEPARTMENTS

City Controller

City Council

City Secretary

Convention and Entertainment Facilities

Finance and Administration

Fire

General Services

Health and Human Services

Housing and Community Development

Houston Airport System

Houston Public Library System

Human Resources

Information Technology

Legal

Mayor's Office-311

Mayor's Office-Administration

Mayor's Office-Affirmative Action

Mayor's Office-Citizens' Assistance

Mayor's Office-Houston Emergency Center

Municipal Courts-Administration

Municipal Courts-Judicial

Parks and Recreation

Planning and Development

Police

Public Works and Engineering

Solid Waste Management"

Section 10. That Subsection (c) of Section 15-2 of the Code of Ordinances,

Houston, Texas, is hereby amended to read as follows:

"(c) It shall be unlawful for the director of public works and engineering or the director of general services after any such bidder shall have been found guilty by the city council of such collusion or agreement prohibited by subsection (a) hereof, knowingly to deliver or to cause to be delivered to any such person any bidding sheets, plans or specifications for public

improvements to be constructed by the city. For a violation of this subsection, the director of public works and engineering and the director of general services shall be subject to removal from office by the mayor and city council."

Section 11. That Subsection (a) of Section 15-3 of the Code of Ordinances, Houston, Texas, is hereby amended to read as follows:

"(a) Bids shall be opened and read at a public meeting conducted by the city secretary, or an assistant city secretary, with the assistance of representatives of the department of finance and administration, the department of general services and the department of public works and engineering."

Section 12. That Section 15-46 of the Code of Ordinances, Houston, Texas, is hereby amended to read as follows:

"Sec. 15-46. Return of bid bonds; rejection of bids.

- (a) Upon receipt by the city secretary of a tabulation of bids and a recommendation as to the award of a contract, the city secretary shall return to each bidder who has made a bid deposit the bond, cashier's check or certified check representing such deposit, except that the city secretary shall retain any such deposit made by the lowest and second lowest bidders, as shown by such tabulation. Any deposit so retained shall be returned at such time as a contract has been awarded and signed or at such time as the director of the public works and engineering department, the purchasing agent, the director of general services or the director of aviation, depending upon which initiated the contract, requests that it be returned pursuant to the authority granted in subsection (b) below or upon rejection of the bids by city council.
- (b) The city council hereby delegates to the directors of public works and engineering, general services, and aviation departments and to the city purchasing agent authority on its behalf to reject all bids pursuant to section 252.043 of the Texas Local Government Code, and the authority to direct the city secretary to return all bid bonds on any project under the following circumstances:
 - (1) All bids received exceed the department director's or purchasing agent's estimated costs, and the director or

- purchasing agent determines that the bids appear to be excessive; or
- (2) The department director or purchasing agent determines that the project or purchase is no longer required; or
- (3) The department director or purchasing agent determines that the city's design or specifications for the project or bid should be revised and new bids should be taken.

The delegation created in this subsection is nonexclusive, and nothing herein shall be construed to preclude the city council from rejecting any or all bids received for any project or purchase."

Section 13. That Section 15-83 of the Code of Ordinances, Houston, Texas, is hereby amended to read as follows:

"Sec. 15-83. Program elements.

- (a) Based upon a review of data submitted annually by affected city departments, the mayor's affirmative action division shall each year submit a progress report to the city council. The report shall include three percentage figures that are intended to as closely as possible represent the ratio of the prior year's measured utilization and capacities of local MBEs and WBEs to do business in:
 - (1) The supply of goods and nonpersonal or nonprofessional services;
 - (2) The performance of personal or professional services; and
 - (3) Construction;

to the prior year's total local business community utilization and capacity to do business in each of the three-named fields of city contracting.

(b) Based upon the measured utilization and capacities identified in subsection (a) above, city council shall from time to time set annual city-wide percentage goals for city contracting with MBEs and WBEs in each of the three named categories described in subsection (a) above. The adjustment, if any, in the percentage goals shall be made during the first quarter of the fiscal year.

- (c) It is the responsibility of each city department to determine which contracts initiated by it are goal-oriented contracts and which are regulated contracts. If the determination is made that a contract is a goal-oriented contract or a regulated contract, the initiating department shall review the contract and shall determine, by reference to the MBE/WBE register, the number of certified MBEs and WBEs which have represented to the city that they are in the business of performing all or some of the required contract services. The initiating department director or his or her designee shall determine whether the contract is one to which MBE/WBE provisions should be applied.
 - (1) These provisions are not required to be applied in the following circumstances:
 - A public or administrative emergency exists which requires the goods or services to be provided with unusual immediacy;
 - The service or goods requested are of such a specialized, technical or unique nature as to require the city department to be able to select its contractor without application of MBE/WBE provisions (such as contracts for expert witnesses, certain financial advisors or technical consultants); or
 - c. If application of MBE/WBE provisions would impose an unwarranted economic burden or risk on the city or unduly delay acquisition of the goods or services, or would otherwise not be in the best interest of the city; or
 - If the possible MBE/WBE participation level based on MBE and WBE availability would produce negligible MBE or WBE participation.

If one of the above-listed conditions is determined to exist, the department director shall certify that determination to the director of the affirmative action division and specify the conditions which lead to the determination. This certification is to be made prior to award of the contract.

(2) If the contract does not fall within one of the above-listed exceptions, based upon its overall review, the initiating department shall assign an appropriate MBE/WBE participation level, if any, for the contract (whether goal-

oriented or regulated) considering the local availability of certified MBEs and WBEs in the contract field.

The intention of this article is to provide administrative flexibility in the application of MBE/WBE provisions and in the percentage participation level on a contract-by-contract basis so as not to limit access to city contracting by nonminority and nonwomen owned businesses to a greater degree than necessary to meet the city-wide annual goal and the policies and objectives of this article.

(d) The bidding documents and the contract documents for goaloriented contracts for which an MBE/WBE participation level has been established shall contain a provision detailing the purposes and objectives of the city's MBE/WBE ordinance and shall incorporate by reference this article and the then-current motion establishing MBE and WBE annual goals. Regulated contracts which are determined to have significant subcontracting potential for which an MBE/WBE participation level has been established shall contain contractual provisions (and proposal provisions if submitted for proposals or for bids) requiring the contractor to meet or exceed the determined MBE/WBE participation level for that contract, or to establish that it has made good-faith efforts to do so, and that notwithstanding such efforts, was unable to meet or exceed the determined participation levels. The directors of the finance and administration, general services and public works and engineering departments will establish procedures defining good-faith efforts. These procedures will be reviewed and approved by the affirmative action division, the mayor and the city attorney."

Section 14. That Section 15-101 of the Code of Ordinances, Houston, Texas, is hereby amended to read as follows:

"Sec. 15-101. Definitions.

As used in this article, the following terms shall have the meanings ascribed to them in this section, unless the context of their usage clearly indicates another meaning:

Administrative official means the official designated by the director of general services to oversee the administrative process of debarment.

Contractor means any person who contracts with or otherwise provides goods or services to the city for public works contracts, and includes subcontractors who by agreement provide any goods,

materials, or services used in the performance of city public works contracts.

Day means a calendar day.

Debarment means action taken by the city council to exclude a person from acting as a city public works contractor for a specified period.

Hearing official means the person designated by the director of the department of general services to conduct a debarment or reinstatement hearing and to make findings and recommendations to city council. The hearing official must not be a person who participated in the administration of the contract giving rise to the debarment proceeding and shall not be the same person as the administrative official who investigated the referral. The hearing official may be a city employee, unless the contractor requests and makes security for the services of a private hearing official as provided in this article. The mayor shall, recommendations from the administrative official and contractor organizations, develop and maintain a list of private hearing officials who will be designated by the director to conduct hearings under this article. Subject to their timely availability, the director shall assign private hearing officials in rotation from the list of persons appointed by the mayor.

Public works contract means any city contract or subcontract for the construction of public works, whether issued under the administrative oversight of the public works and engineering department, the aviation department, or the general services department. The term includes contracts on competitive bids pursuant to chapter 252 of the Texas Local Government Code, but not contracts for professional services that are exempt from bidding under the Texas Professional Services Procurement Act.

Wrongful conduct means any of the types of conduct or offenses listed in section 15-103(1)--(4) of this Code."

Section 15. That Section 32-203 of the Code of Ordinances, Houston, Texas, is hereby amended to read as follows:

"Sec. 32-203. Assistance by certain city departments.

The directors of the departments of planning and development, finance and administration, public works and engineering, general services and parks and recreation and their staffs shall provide requested assistance to the parks board. The city attorney and his staff shall provide legal services and representation to the parks board."

Section 16. That Subsection (a) of Section 33-211 of the Code of Ordinances, Houston, Texas, is hereby amended to read as follows:

"(a) The creation of the Houston archaeological and historical commission is hereby reaffirmed. The HAHC shall consist of 11 members. Each member shall be a person who has knowledge and experience in the archaeological, architectural, cultural, social, economic, ethnic or political history of the city. The mayor shall assign a staff member to serve as a liaison between the HAHC and the mayor's office. The planning official shall serve as executive secretary to the HAHC. The archivist of the Houston public library system and the directors of general services and public works and engineering shall serve as ex officio members of the HAHC, but shall not have a vote. When HAHC business requires the involvement of other departments, representatives of those departments shall attend meetings of the HAHC upon notice by the executive secretary. The HAHC shall elect its own chair and vice-chair."

Section 17. That Subsection (a) of Section 34-62 of the Code of Ordinances, Houston, Texas, is hereby amended to read as follows:

"(a) The Adopt-A-Fire Station program is hereby created. The program shall be used to assist the city in its effort to maintain, refurbish, and renovate fire stations. The director of the general services department and the fire chief shall jointly administer the program and shall promulgate rules and procedures for administering the program."

Section 18. That, if any provision, section, subsection, sentence, clause, or phrase of this Ordinance, or the application of same to any person or set of circumstances, is for any reason held to be unconstitutional, void or invalid, the validity of the remaining portions of this Ordinance or their application to other persons or sets of circumstances shall not

be affected thereby, it being the intent of the City Council in adopting this Ordinance that no portion hereof or provision or regulation contained herein shall become inoperative or fail by reason of any unconstitutionality, voidness or invalidity of any other portion hereof, and all provisions of this Ordinance are declared to be severable for that purpose.

Section 19. That there exists a public emergency requiring that this Ordinance be passed finally on the date of its introduction as requested in writing by the Mayor; therefore, this Ordinance shall be passed finally on such date and shall take effect immediately upon its passage and approval by the Mayor; however, in the event that the Mayor fails to sign this Ordinance within five days after its passage and adoption, it shall take effect in accordance with Article VI, Section 6, Houston City Charter.

PASSED AND ADOPTED this	day of	, 2007.
APPROVED this day	/ of,	2007.
Pursuant to Article VI, Section 6, foregoing Ordinance is	Mayor of the City of Housto	
	City Secretary	

Prepared by Legal Dept.

Assistant City Attorney Requested by Issa Z. Dadoush, P.E., Director, Building Services Department

L.D. File No. 0330700026001

R

SUBJECT: An ordinance naming Hundred Oak Circle loca Ridge Park in Kingwood	ated in Deer	Category #	Page 1 of <u>1</u>	Agenda It
FROM (Department or other point of origin): Department of Planning and Development	Origina 05-30-0	tion Date		Ida Date
DIRECTOR'S SIGNATURE: Malere L. Stephell	Council E	District aff		
For additional information contact: Jennifer Ostlind Phone: 713-837-7871	Date an	d identificat I action:	ion of prior	r authorizing
RECOMMENDATION: (Summary) Approval of an ordinance to recognize and name Hundred Park in Kingwood.	Oak Circle Ic	cated in De	er Ridge R	ecreational
Amount and Source of Funding No funding			F & A Bu	dget:
SPECIFIC EXPLANATION:		***************************************		
ecognize a private street located within Kingwood Deer Ri n the 9-1-1 emergency system. The street, to be named H	idge Park as i lundred Oak (a named str Circle is ow	eet so it ca ned and m	in be include aintained by
the 9-1-1 emergency system. The street, to be named He Kingwood Service Association. The proposed street name complies with City of Houston street affected property owners and public agencies and	lundred Oak (treet naming	Circle, is ow standards.	ned and m	aintained by
n the 9-1-1 emergency system. The street, to be named H he Kingwood Service Association. The proposed street name complies with City of Houston s	treet naming there were no	Circle, is ow standards.	ned and m	aintained by
the 9-1-1 emergency system. The street, to be named He Kingwood Service Association. The proposed street name complies with City of Houston's notified affected property owners and public agencies and complied affected property owners and public agencies and complete the complete street with City of Houston's street of Houst	treet naming there were no	Circle, is ow standards.	ned and m	aintained by
the 9-1-1 emergency system. The street, to be named He Kingwood Service Association. The proposed street name complies with City of Houston's notified affected property owners and public agencies and complied affected property owners and public agencies and complete the complete street with City of Houston's street of Houst	treet naming there were no	Circle, is ow standards.	ned and m	aintained by
the 9-1-1 emergency system. The street, to be named He Kingwood Service Association. The proposed street name complies with City of Houston's notified affected property owners and public agencies and complied affected property owners and public agencies and complete the complete street in the com	treet naming there were no	Circle, is ow standards.	ned and m	aintained by
the 9-1-1 emergency system. The street, to be named He Kingwood Service Association. The proposed street name complies with City of Houston's notified affected property owners and public agencies and complied affected property owners and public agencies and complete the complete street in the com	treet naming there were no	Circle, is ow standards.	ned and m	aintained by
the 9-1-1 emergency system. The street, to be named He Kingwood Service Association. The proposed street name complies with City of Houston's notified affected property owners and public agencies and complied affected property owners and public agencies and complete the complete street in the com	treet naming there were no	Circle, is ow standards.	ned and m	aintained by

Other Authorization:

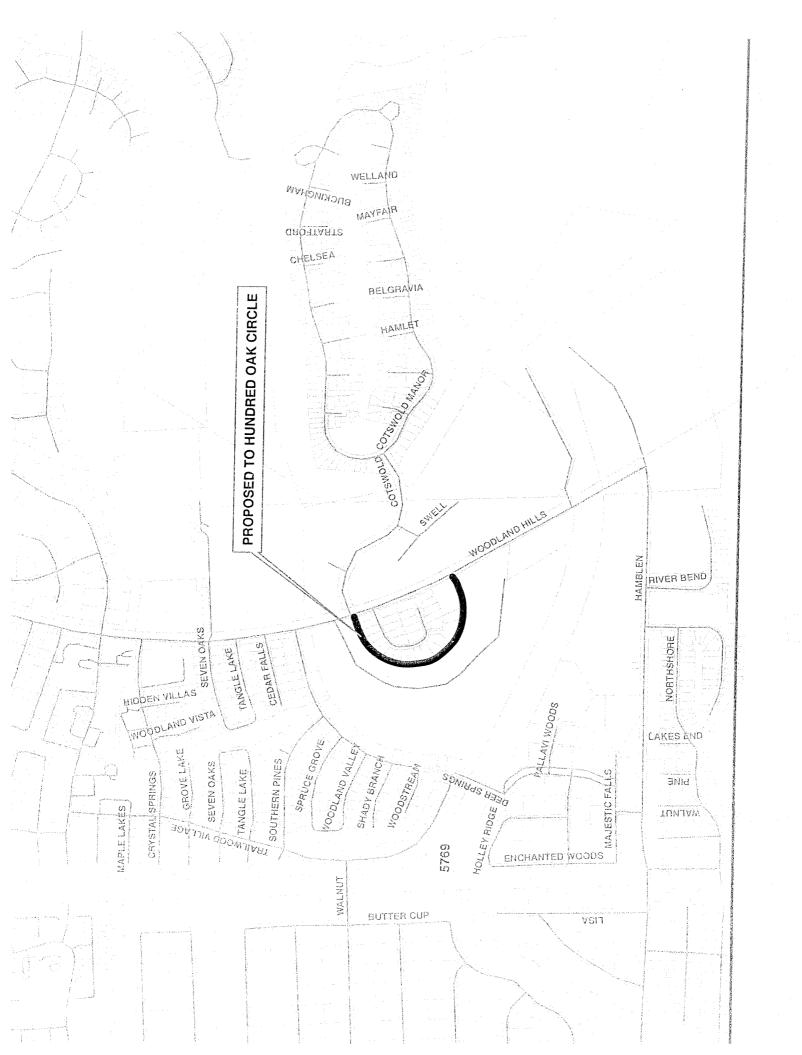
Other Authorization:

F & A Director:

Petition to change the name of Deer Ridge Loop to Hundred Oak Circle, located in the Kingwood Area, Key Map 336 G

January 2007

Signature of Person	Printed Name	Address and Zip Code	Approve	Disapprove
DonPrice 1	Dee MPrice	5122 Sycamore Cree Kingwood TX 7734		
1/	wellward tima	12911 ROYAL ORCIEL	e v	
		2819 GOLDENCEST DE	1 1	····
the fonder &	RAY ANDERSON	KINGWOODOTX 77323 3223 Canne Lily Ct	$\mid \times \mid$	
Jan Jones	Tino Fonseca	Kinsus X TX 778	rX	
Tenderaymend	LINDA RAYMOND	4055 Sweet Gom TRIS KINGWOOD, IX 77339	X	
&C SHUPE	J.G. SWANK	HINCHALANDER	فد	
TA A				
1 March 1	1 - 9 - 1/4 - 1	4.7		
HE TOWNS !	ACBurkhal	1817L		
0 41	22 Shorely	C KW 77339	~	
Roetheston	Robert Westover	4814 Middle Falk	\vee	
Mr Thell	mike Heckel	20815 WATE- PONT Kingwood 77344		
2090 Varenoz	Joga Varayor	_	1	
MARK Anderso	MARK Andres	25 N MAN	4	
Dones	W.L. Locher	4011 Bucksyz		
	1 ~	2134 middle Creek	V	
Day Hazoleg	DAVID J. LAMBRYK	3218 Beaver Glen Orive		
Modelli Que	Michael Lee	77339	V	
Therese & Juliani	Theresa A. Ducrringer	3510 Oct Gardens Dr. Kingwood, TX 77339		
Synn forotes	Lynn Forster	2215- RUNNING Springs KINGGOOD, TX 77335		
David Woemer	D -1 10/03	5507 Cédar Bay DH	E /	
	COBER REKAL	Kingwood Tx 7734 3939 GUADE VALL		
The gran	TOPER VIONA	KW, TY 97339		
A Total o		34 14 Sigal no. 1 .		
app fill the	RICHAR P. M. Cucker	77339	1	
- 1111				
		,		
	·			



TO: Mayor via City Secretary	REQUEST FOR COUNCIL A				
SUBJECT: Petition for the City's con	sent to the addition of 3.907 acre	es of	Category	Page	Agenda Item
land to Bridgestone Municipal Utility D	istrict (Key Map No. 290-L, M, Q,	& R)	#	1 of <u>1</u>	#
					16
FROM (Department on other resists					1 7
FROM (Department or other point of	or origin):	_	ation Date	Agenda	
Department of Public Works and Engin	peoring	6	-14-07	JUL	0 3 2007
		Counc	il District affe	1	
& Jonal Son	661302	Counc	ET.		
Michael S. Marcotte, P.E., DEE	001307				
For additional information contact:		Date a	nd identificati	on of prior	authorizing
Jun Chang, P.E.		Counc	il action:	•	•
) · · · · · · · · · · · · · · · · · · ·	(m. 4.0.)				
Senior Assistant Director Phone	: (713) 837-0433				
RECOMMENDATION: (Summary)					
The notition for the addition of 2 007 as	was of land to Dride atom Monit	- f 1 1 1 4 Y			
The petition for the addition of 3.907 ac	res of land to Bridgestone Munic	cipai Uti	lity District be a	pproved.	,
Amount of Funding:	1			FOAD	
1	REQUIRED			F&AB	uaget:
7,011					
SOURCE OF FUNDING: [] G	General Fund [] Grant	Eund	[] Enterp	│ orise Fund	
OCCIOE OF TONDING.	peneral and [] Grant	runu	[] Eureit	nise runa	
[] Other (Specify)					

SPECIFIC EXPLANATION:					
Bridgestone Municipal Utility Dist	rict has petitioned the City of H	louston	for consent to	add 3.907	acres of land,
located in the city's extraterritorial	jurisdiction, to the district.				
The Utility District Review Comm	ittee has evaluated the applica	tion wit	h respect to w	astewater (collection and
treatment, potable water distribution					Joneodon una
The district is located in the vicin	nity of Spring-Cypress Road, FM	/I 2920,	T.C. Jester Bo	ulevard, an	d Kuykendahl
Road. The district desires to add the Bridgestone Municipal Utility	District Wastewater Treatment	al Of 2,10 t Plant	00.1037 acres. which is own	onzeib en i ac bac be	t is served by
district. The nearest major draina	ge facility for Bridgestone Muni	cipal Ut	ility District is	eu anu op Spring Gull	v which flows
to Theiss Gully, then to Cypress	Creek then to Spring Creek ther	n to the	San Jacinto Ri	ver and fin	ally into Lake
Houston.					
Detable weter is sensited by the	district B of a Book				
Potable water is provided by the that all plans for the construction of	district. By executing the Petiti	ion for (Consent, the di	strict has a	acknowledged
within the district must be approve	ed by the City of Houston prior to	their co	non, and storm	water cone	ction systems
	and any arrangement prior to	citon o	onou dotron.		
The Utility District Review Commit	tee recommends that the subject	t petitior	n be approved.		
Attachments					
Attuoriments					
cc: Marty Stein Marlene Gafrick	Jeff Taylor Dan Krueger Jac	k Sakol	osky		
Bill Zrioka Waynette Chan [Deborah McAbee Gary Norman	1			
Α.					
6					
	REQUIRED AUTHORIZATION	ΟŇ	20JZC299		
F & A Director	Other Authorization:			Authoriza	tion:
	1 1 1 1	,			The second secon
	1 / CA	THE R. P. LEWIS CO., LANSING, MICH.			
	Andrew F. Icken				
	Deputy Director				
	Planning & Development S	ervices	Div.		





Department of Public Works and Engineering Water District Consent Application Form

05-29-07P12:15 RCVD 1.0

Application Accepted as Complete (to be completed by PW&E) Application is hereby made for consent of the City of Houston to the Creation/ Addition of 3.907 acres to Bridgestone MUD under the provisions of Chapters 49 and 54 Texas Water Code. Attorney: Robin S. Bobbitt, Johnson Radcliffe Petrov & Bobbitt PLLC Address: 1001 McKinney, Suite 1000, Houston, Texas Zip: 77002-6424 Phone: 713.237.1221 Engineer: Ed Shackelford, P.E., Jones & Carter, Inc. 8701 New Trails, Suite 200, The Woodlands, Texas Address: Zip: 77381 Phone: <u>281.363.4039</u> Owners: Eagle Water Management, Inc. Address: 5118 Spring-Cypress Road, Spring, Texas Zip: 77379 Phone: 281.374.8989 (If more than one owner, attach additional page. List all owners of property within the District) **LOCATION** INSIDE CITY \ OUTSIDE CITY 🔀 NAME OF COUNTY (S) Harris Survey John Zwink Abstract 1505 Geographic Location: List only major streets, bayous or creeks: North of: Spring-Cypress Road East of: T.C. Jester Boulevard South of: F.M. 2920 West of: Kuykendahl Road WATER DISTRICT DATA Total Acreage of District: 2,181.2567 Existing Plus Proposed Land 2,185.1637 Development Breakdown (Percentage) for tract being considered for annexation: Single Family Residential 0% Multi-Family Residential 0% Commercial 100% Industrial 0% Institutional 0% Sewage generated by the District will be served by a: District Plant Regional Plant Sewage Treatment Plant Name: Bridgestone MUD Wastewater Treatment Plant NPDES/TPDES Permit No: 11835-001

Rev. 6/2006

TCEQ Permit No: 11835-001



Department of Public Works and Engineering Water District Consent Application Form

Existing	Capacity	(MGD):	1.35
----------	----------	--------	------

Ultimate Capacity (MGD): 2.7

Size of treatment plant site: 4.6314 square feet/acres.

If the treatment plant is to serve the District only, indicate the permitted capacity of the plant: 1.35 MGD.

If the treatment plant is to serve other Districts or properties (i.e. regional), please indicate total permitted capacity of the plant. List all Districts served, or to be served, within the plant and their allotted capacities

(If more than two Districts - attach additional page):

Total permitted capacity: N/A

MGD of (Regional Plant).

Name of District: N/A

MGD Capacity Allocation N/A

or property owner(s)

Name of District: N/A

MGD Capacity Allocation N/A

Water Treatment Plant Name: Water Plant Nos. 1, 2 and 3

Water Treatment Plant Address: 21503 Slippery Creek, FM 2920 and 5420 Aberton Ln

Well Permit No: <u>1-2680, 2-3352 & 3-4713</u>

Existing Capacity:

Well(s): <u>4,720</u> GPM

Booster Pump(s): $\underline{6,300}$ GPM

Tank(s): <u>1.830</u> MG

Ultimate Capacity: Well(s): 4 720

Well(s): <u>4,720</u> GPM

Booster Pump(s): 6,800 GPM

Tank(s): <u>1.830</u> MG

Size of Treatment Plant Site: 1-0.398, 2-0.625 & 3-.897

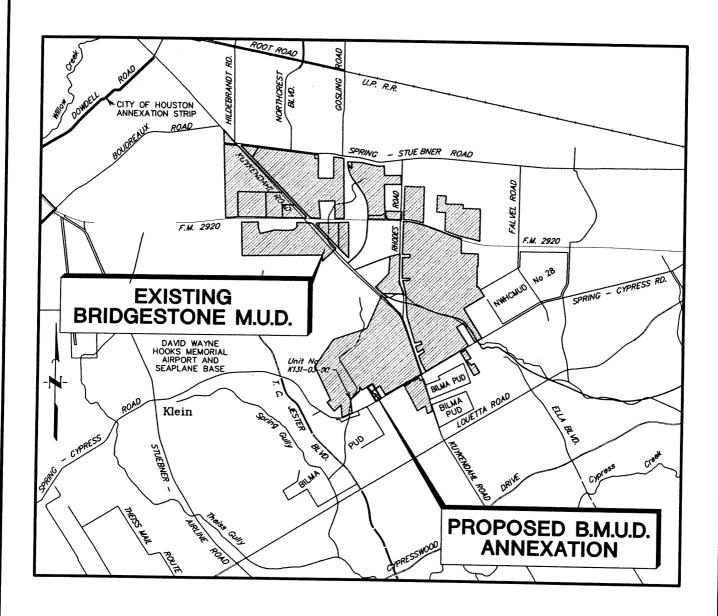
square feet/acres.

Comments or Additional Information:

Rev. 6/2006

BRIDGESTONE MUNICIPAL UTILITY DISTRICT

Proposed annexation of 3.907 Acres of land (HARRIS COUNTY KEY MAP : 290-L,M,Q,&R)



VICINITY MAP

N.T.S.

		EQUEST FOR COUNCIL A				
to	JBJECT: Petition for the City's conser aling 2.4569 acres to Fort Bend County ey Map No. 567-P)	nt to the addition of two (2) tr Municipal Utility District No.	acts 25	Category #	Page 1 of <u>1</u>	Agenda Item #
FF	OM (Department or other point of o	rigin):	Origin	ation Date	Agenda	Date
	\mathbb{X} \mathbb{Y} partment of Public Works and Engineer	ina	6/14/07		JUL 0 3 2007	
			Council District affected:			
Mi	RECTOR'S SIGNATURE DML SIGNATURE Chael S. Marcotte, P.E., DEE	26307		"ET	J''	
Fo	r additional information contact:		Date and identification of prior authorizing Council action:			
	n Chang, P.E.		Counc	ii action.		
	nior Assistant Director Phone:	(713) 837-0433				
KE	COMMENDATION: (Summary)					
Th	e petition for the addition of 2.4569 acre	s of land to Fort Bend Coun	ty Munic	pal Utility Distr	ict No. 25 b	e approved.
An	ount of Funding:				F&AB	udget:
	NONE RE	QUIRED				_
so	URCE OF FUNDING: [] Gen	eral Fund [] Gran	t Fund	[] Enterp	rise Fund	
	Other (Specify)					
SP	ECIFIC EXPLANATION:					
	Fort Bend County Municipal Utility Dacres of land, located in the city's extra The Utility District Review Committee treatment, potable water distribution, The district is located in the vicinity of add 2.4569 acres, thus yielding a tot District's existing Water Treatment Municipal Utility District No. 25 is Offinally into Galveston Bay. Potable water is provided by the district all plans for the construction of within the district must be approved by The Utility District Review Committee	raterritorial jurisdiction, to the has evaluated the application water conveyance, and fold Richmond, Highway 90 al of 1,307.0787 acres. The Plant No. 3. The nearestyster Creek which flows into trict. By executing the Petivater conveyance, wastewater by the City of Houston prior to	ne district ation with d other p d, Highwa land to major of Flat Ba tion for er collect o their co	t. h respect to would be annexed is drainage facilitient Creek then Consent, the distormentation.	astewater of the distance of the Brain strict has a	collection and trict desires to the site of the Bend County zos River and
, possesse	cc: Marty Stein Marlene Gafrick Je Bill Zrioka Waynette Chan Deb			losky		14
K						
	F	REQUIRED AUTHORIZATI	ON	20JZC291		
F &		Other Authorization:	/		Authoriza	tion:
		VIGA	_			
		ndrew F. Icken	STATE OF THE PARTY			
		Deputy Director	omico-	Div		
		Planning & Development S	ervices	DIV.		



Click Here & Upgrade Expanded Features Unlimited Pages







Department of Public Works and Engineering Water District Consent Application Form

Application Accepted as Complete (to be completed by	yPW&E)
Application is hereby made for consent of the City of acres to Fort Bend County MUD No. 25 under the pr	Houston to the Creation/ Addition of 2.4569 rovisions of Section 54.016, Texas Water Code.
	Attorney for the District
Attorney: Terrie L. Sechrist	The the Property
Address: 770 South Post Oak Lane, Suite 410, Houston, TX	Zip: <u>77056</u> Phone: <u>713/395-4200</u>
Engineer: Chris Canonico	
Address: 3050 Post Oak Blvd., Suite 300, Houston, TX	Zip: <u>77056</u> Phone: <u>713/423-7300</u>
Owners: Fort Bend County MUD No. 25	· -
Address: 18230 Old Richmond Road, Sugar Land, Texas (If more than one owner, attach additional page)	Zip: <u>77478</u> Phone: <u>281/277-0129</u> ge. List all owners of property within the District)
	ATION OF ANNEXATION TRACT NAME OF COUNTY (S) Fort Bend Abstract A-16
North of: Old Richmond Road	East of: Highway 6
South of: Highway 90	West of: <u>FM 1464</u>
1 otal Acreage of District: 1304.6218	Existing Plus Proposed Land 1307.0787
Development Breakdown (Percentage) for tract bein	g considered for annexation:
Single Family Residential	Multi-Family Residential
Commercial Industrial	Institutional 100%
Sewage generated by the District will be served by a: D	
Sewage Treatment Plant Name: N/A	-
NPDES/TPDES Permit No: <u>N/A</u>	TCEQ Permit No: <u>N/A</u>





Department of Public Works and Engineering Water District Consent Application Form

Existing Capacity (MGD): N/A

Ultimate Capacity (MGD): N/A

Size of treatment plant site: N/A square feet/acres.

If the treatment plant is to serve the District only, indicate the permitted capacity of the plant: N/A MGD.

If the treatment plant is to serve other Districts or properties (i.e. regional), please indicate total permitted capacity of the plant. List all Districts served, or to be served, within the plant and their allotted capacities

(If more than two Districts - attach additional page):

Total permitted capacity: N/A

MGD of (Regional Plant).

Name of District: N/A

MGD Capacity Allocation N/A

or property owner(s)

Name of District: N/A

MGD Capacity Allocation N/A

Water Treatment Plant Name: N/A

Water Treatment Plant Address: N/A

Well Permit No: N/A

Existing Capacity:

Well(s): N/A

GPM

Booster Pump(s): N/A

GPM

Tank(s): <u>N/A</u>

MG

Ultimate Capacity:

Well(s): <u>N/A</u>

GPM

Booster Pump(s): N/A

GPM

Tank(s): <u>N/A</u>

MG

Size of Treatment Plant Site: N/A

square feet/acres.

Comments or Additional Information: N/A

Rev. 6/2006

1464

JUSTICE

Pleasant Green Cemetery

JESTER UNIT

DEPARTMENT

CRIMINAL

TEXAS DEPARTMENT

CRIMINAL JUSTICE CENTRAL UNIT

WATERWAYS STREETS/HIGHWAYS CITY LIMIT LINE COUNTY LINE

VOSS ROAD

CREEK

TEXAS
DEPARTMEN
OF
CRIMINAL JUS
CENTRAL UF

OYSTER

SUGAR LAND MUNICIPAL/ HULL AIRPORT

Ť	O: Mayor via City Secretary	REQUEST FOR COUNCIL A	ACTION			
to	UBJECT: Petition for the City's constaling 124.35 acres to Fort Bend Cour (ey Map No. 527-J)	sent to the addition of two (2) tr nty Municipal Utility District No.	racts . 30	Category #	Page 1 of <u>1</u>	Agenda Item
F	ROM (Department or other point o	f origin):	Origin	⊥ ation Date	Agenda	Date
	•	- ,	-	-14-07	. –	L 0 3 2007
	epartment of Public Works and Engine			•		r o a 2007
طرا	IRECTOR'S SIGNATURE	1612 =	Counc	il District affec		
M	ichael S. Marcotte, P.E., DEE			EIJ		
F	or additional information contact:		Date a	nd identification	n of prior	authorizing
١.	in Chang D.E		Counc	il action:		
	un Chang, P.E. enior Assistant Director Phone:	(713) 837-0433				
	ECOMMENDATION: (Summary)	(1.10) 001 0400	L			
Tł	ne petition for the addition of 124.35 ac	cres of land to Fort Bend Coun	ty Munic	ipal Utility Distri	ct No. 30 b	e approved.
A	mount of Funding:				F&AB	udget:
	NONE	REQUIRED				
81	OURCE OF FUNDING: [] G	eneral Fund [] Gran	t Eund	f 1 Enton	ria a Franci	-
5	SONOE OF FONDING.	enerari unu [] Gran	trunu	[] Enterp	rise Fund	
1	Other (Specify)	•	~			
SI	PECIFIC EXPLANATION:					
-	Fort Rond County Municipal Utility	/ District No. 20 has notitions	d the Cit	v of Universe for		4 d-d- 404.05
	Fort Bend County Municipal Utility acres of land, located in the city's e	extraterritorial jurisdiction, to the	ne distric	t.	r consent	to add 124.35
	The Utility District Review Commi treatment, potable water distribution	ttee has evaluated the applicant, storm water conveyance, an	ation wit id other p	h respect to wa oublic services.	astewater (collection and
	The district is located in the vicin desires to add 124.35 acres, thus County Municipal Utility District No The nearest major drainage facility flows to the Houston Ship channel.	yielding a total of 1,262.907 b. 30 Wastewater Treatment Pla f for Fort Bend County Munic	acres. ⁻ ant, whic	The district is s h is owned and	erved by toperated by	he Fort Bend by the district.
	Potable water is provided by the or that all plans for the construction or within the district must be approved	f water conveyance, wastewate	er collect	tion, and storm v	strict has a water colle	acknowledged ction systems
	The Utility District Review Committee	ee recommends that the subjec	ct petitio	n be approved.		
	Attachments					
	cc: Marty Stein Marlene Gafrick Bill Zrioka Waynette Chan D			osky		
X						
10		REQUIRED AUTHORIZATI	<u>ON</u>	20 170205		
F 8	& A Director	Other Authorization:	YIN .	20JZC295 Other	Authoriza	tion
	· · · · · · · · · · · · · · · · · · ·	1 X 7 1	_	Julie 1		
		LITTOS				
		Andrew F. Icken	(Physical property)			
		Deputy Director Planning & Development S	Services	Div		
L	· · · · · · · · · · · · · · · · · · ·	a a povelopinelit c	- U. TIUCO	∠ 1₹.		





Department of Public Works and Engineering Water District Consent Application Form

Water

Applicat	tion Accepted as Complete (to be completed b	by PW&E)	0-07803:57 CFMD
acres to r	on is hereby made for consent of the City of Ho ort Bend County Municipal Utility District N Article XVI. section 59 of the Texas Constituti	No. 30 under the provision	as of Chapters 49 and 54, Texas
		alex	Ancia ttorney for the District
		A	ttorney for the District
Attorney	: Alex E. Garcia, Allen Boone Humphries	Robinson LLP	
Address:	3200 Southwest Freeway, Suite 2600, Houston, T	Tx. Zip: 77027	Phone: 713-860-6414
Engineer	e: Greg Phipps, J. A. Costanza & Associates	s Engineering, Inc.	,
Address:	4301 Center Street, Deer Park, Tx.	Zip: 77536	Phone 281-930-9339
Owners:	TerraVista Lakes, LLC		2 01
Address:	1616 Voss, Suite 618, Houston, Tx. (If more than one owner, attach additional p	Zip: 77057	Phone: 713-978-5900
	10	CATION	ity whilin the District)
H	CITY OUTSIDE CITY Conjamin Osborne Rogers		S) Fort Bend and Harris
Geograph	ic Location: List only major streets, bayous	or creeks:	
North of: 1		East of: F. M. 1464	
South of:	Alief Clodine Road	West of: Braes Bayo	ou
	WATER D	ISTRICT DATA	
	eage of District: 1138.557 current	Existing Plus Propos	sed Land 1262.907
Developm	ent Breakdown (Percentage) for tract be	ing considered for ann	exation:
Single Fan	nily Residential 100%	Multi-Family Reside	ential <u>0</u>
Commerci	al $\underline{0}$ Industrial $\underline{0}$	Institutional <u>0</u>	
Sewage ge	nerated by the District will be served by a :	District Plant Yes	Regional Plant 🗌 No
	eatment Plant Name: Fort Bend County Mu		
	PDES Permit No: <u>TX0078751</u>	TCEQ Permit No: W	



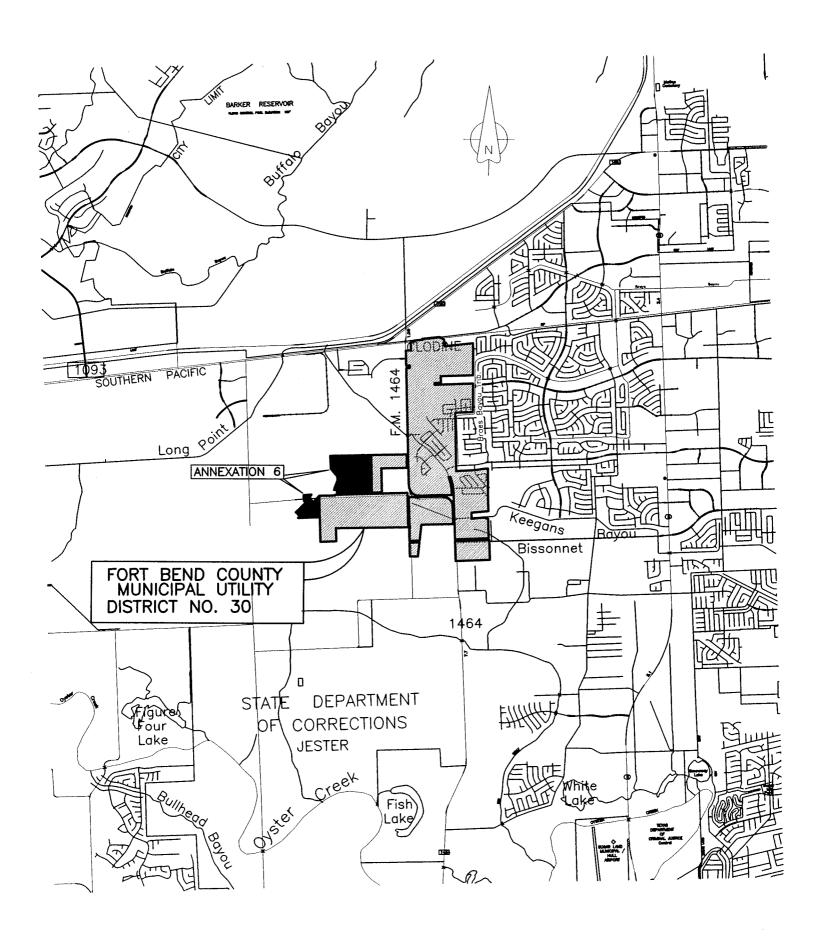
CityRev. 6/2006

CITY OF HOUSTON



Department of Public Works and Engineering Water District Consent Application Form

Existing Capacity (MGD): 1.5	Ultimate Capacity (MGD): 1	1.5
Size of treatment plant site: 2.4 acres.	(ATOD).	1.0
If the treatment plant is to serve the District only	, indicate the permitted capacity of th	ne plant: 1.5 MGD.
If the treatment plant is to serve other Districts of capacity of the plant. List all Districts served, or	r properties (i.e. regional) places indi	innt- 4-4-1
(If more than two Districts – attach additional pa		•
Total permitted capacity:	MGD of (Regional Plant).	
Name of District:	MGD Capacity Allocation _	
or property owner(s)	, , ,	
Name of District:	MGD Capacity Allocation	
Water Treatment Plant Name: Water Plant No. 1	<u>Water Plant</u>	t No. 2
Water Treatment Plant Address: 16818 Sinaloa, F	-	1464 Houston 77083
Well Permit No: FBSD No. 12654 and 12655		
Existing Capacity:		
	Well(s): <u>3,000</u>	GPM
	Booster Pump(s): <u>5,000</u>	GPM
	Tank(s): <u>1.1</u>	MG
Ultimate Capacity:	Well(s): <u>3,000</u>	GPM
	Booster Pump(s): <u>5,000</u>	GPM
	Tank(s): <u>1.1</u>	MG
Size of Treatment Plant Site: <u>WSP No. 1</u> - 0.84 ac	res; WSP No. 2 1.5 acres	
Comments or Additional Information:		



Counc	il action: Augu	cted: "	Agenda Item # Date 0 3 2007
Origina Counc	# ation Date /3\/07 il District affer "ET. ind identification: Augu	Agenda JUL	# / C
Counc	/3\ / 0 7 il District affed "ET。 nd identification il action: Augu	JUL cted: ""	
Counc	il District affer "ET. nd identification: Augu	cted: "	. 0 3 2007
Date a	"ET. nd identificationil action: Augu	J" 	
	nd identification		
	il action: Augu		
	Date and identification of prior authorizing Council action: August 2, 2006; Ordinance 2006-0796		
ounty Mui	nicipal Utility Di	strict No. 1	34A, B, and C be
•	,		-
		F & A B	udget:
t Fund	[] Enterp	rise Fund	**************************************
···			
ve petitio t No. 13	ned the City of 4A, B and C,	Houston for to allow for	or consent to
ation with	h respect to would build be services.	astewater o	collection and
posed Fo and opera	rt Bend County	Municipal trict. The i	Utility District nearest major
eyance, v	wastewater coll	lection, and	d storm water
ct petition	n be approved.		
ee Gary	Norman		
ON	20 170204		
ION	20JZC281 Other		tion:
ON	· · · · · · · · · · · · · · · · · · ·	Authorizat	tion:
ON	· · · · · · · · · · · · · · · · · · ·		tion:
	ation with addition and operation and operation addition addi	of Fort Bend County Muri 37.415 acres of land, all we petitioned the City of the No. 134A, B and C, cilitate dependable and ation with respect to wand other public services. The services of the County and Operated by the distriction of the County of the County of the Petition for County of	f Fort Bend County Municipal Utilists. At 15 acres of land, all of which ove petitioned the City of Houston for No. 134A, B and C, to allow for cilitate dependable and efficient utilisation with respect to wastewater on other public services. add, Grand Parkway and FM 1464. The posed Fort Bend County Municipal and operated by the district. The posed Fort Bend County Municipal and operated by the district. The posed Fort Bend County Municipal and operated by the district. The posed Fort Bend County Municipal and operated by the district. The posed Fort Bend County Municipal and operated by the district. The posed Fort Bend County Municipal and operated by the district. The posed Fort Bend County Municipal and operated by the district. The posed Fort Bend County Municipal and operated by the district. The posed Fort Bend County Municipal and operated by the district. The posed Fort Bend County Municipal and operated by the district. The posed Fort Bend County Municipal and operated by the district. The posed Fort Bend County Municipal and operated by the district. The posed Fort Bend County Municipal and operated by the district. The posed Fort Bend County Municipal and operated by the district. The posed Fort Bend County Municipal and operated by the district. The posed Fort Bend County Municipal and operated by the district.



CITY OF HOUSTON



Department of Public Works and Engineering Water District Consent Application Form

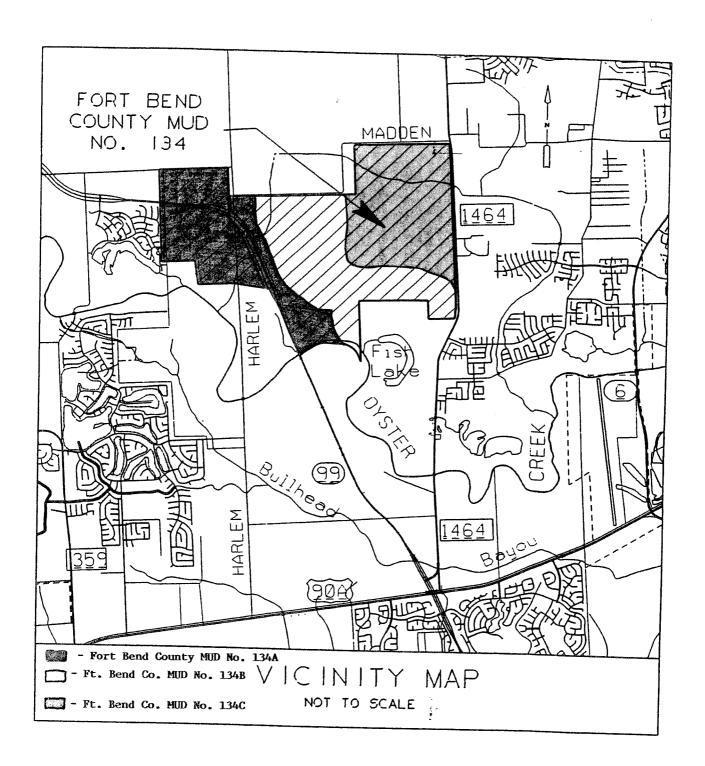
Application Accepted as Complete (to be completed by P	'W&E) 05-0	14-07400:20 BCVD \ 0 .
Application is hereby made for consent of the City of H into Fort Bend under the provisions of creation legisla County MUD No. under the provisions of creation legisla 134 A, B, and C ("FB134A", "FB134B", and "FB134C")	louston to the division of For	
Attorney: Maria Parker - Coats, Rose, Yale, Ryman	1 & Lee, PC	
Address: 3 Greenway Plaza, Suite 2000, Houston, Texas	Zip: <u>77046</u>	Phone: <u>713-651-0111</u>
Engineer: LJA Engineering & Surveying, Inc.		
Address: 2929 Briarpark Drive, Suite 600, Houston, Texas	Zip: <u>77042</u>	Phone: 713-953-5200
Owners: See attached Exhibit "A"		
Address: (If more than one owner, attach additional page	Zip:	Phone:
		ii the District)
INSIDE CITY OUTSIDE CITY Survey William Morton, Jane Williams, J.H. Cartwrigh	ATION NAME OF COUNTY (S) t Abstract A-62, 96, 16	-
Geographic Location: List only major streets, bayous or		
North of: Oyster Creek	East of: Grand Parkway	
South of: Madden Road	West of: <u>FM 1464</u>	
✓ WATER DIST	TRICT DATA	
Total Acreage of District: 2337.415 FB134A - 780.863;	Existing Plus Proposed Lan	nd
Development Breakdown (Percentage) for tract being	g considered for annexation	n:
Single Family Residential <u>56.4</u>	Multi-Family Residential 0	
Commercial 43.6 Industrial 0	Institutional 0	
Sewage generated by the District will be served by a: Di		al Plant 🗍
Sewage Treatment Plant Name: <u>FBCMUD 134 WWTP 1</u>		
NPDES/TPDES Permit No: <u>0790477</u>	TCEQ Permit No: pending	
FB134A, the Master District, to construct a sewage treat B134A, FB134B, and FB134C.	ment plant and water treatmen	nt plant to serve



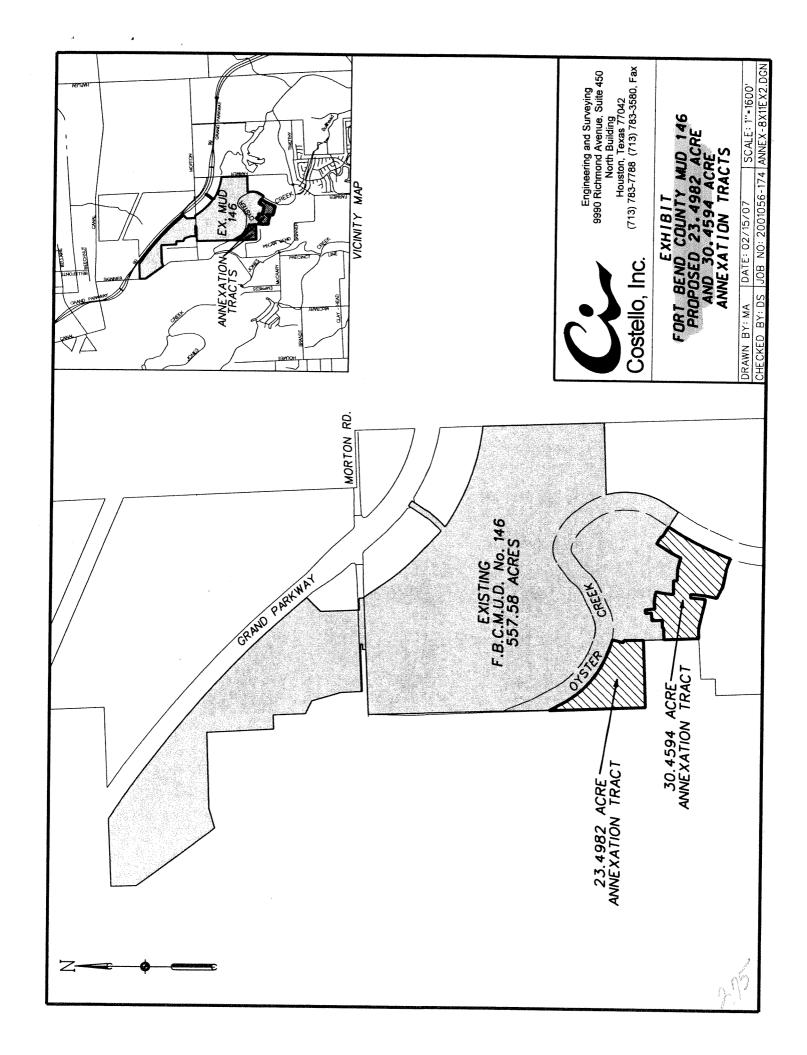


Department of Public Works and Engineering Water District Consent Application Form

Existing Capacity (MGD): <u>0.3 MGD</u>	Ultimate Capacity (MGD): 3.	0 MGD**
Size of treatment plant site: <u>+/- 15.0 acres</u> square If the treatment plant is to serve the District only, MGD.	feet/acres. indicate the permitted capacity of the	plant: 0.3 (pending)
If the treatment plant is to serve other Districts or capacity of the plant. List all Districts served, or to	properties (i.e. regional), please indic be served, within the plant and their	cate total permitted rallotted capacities
(If more than two Districts – attach additional page	e):	
Total permitted capacity: n/a	MGD of (Regional Plant).	
Name of District:	MGD Capacity Allocation	·
or property owner(s)		
Name of District:	MGD Capacity Allocation	N
Water Treatment Plant Name: FBCMUD 134 Water	er Plant No. 1	
Water Treatment Plant Address: no address at this	time.	
Well Permit No: <u>14715-001</u>		
Existing Capacity:		
	Well(s): <u>1300</u>	GPM
	Booster Pump(s): 2500	GPM
	Tank(s): 500,000	MC
Ultimate Capacity: *	Well(s): <u>6500</u> **	GPM
	Booster Pump(s): 17,000	GPM
	Tank(s): 2,500,000	MC
Size of Treatment Plant Site: <u>+/-2.0 acres</u>		square feet/acres.
Comments or Additional Information: WWTP perm *The ultimate capacity can serve 8,125 com **For individual breakdown of water and waste please see the attached Exhibit "B."	nections	B and FB134C,
Rev. 6/2006	2	



		NEGOEST FOR COUNCIL AC		r	·	
lar	JBJECT: Petition for the City's cons nd totaling 53.9576 acres to Fort Bend 6 (Harris County Key Map No. 525-Z;	d County Municipal Utility Distric	t No.	Category #	Page 1 of <u>1</u>	Agenda Item #
FR	ROM (Department or other point o	f origin):		ation Date	Agenda	Date
De	partment of Public Works and Engine	eerina	5	5/31/07		
DII	RECTOR'S SIGNATURE Chael S. Marcotte, P.E., DEE		Counc	il District affec		
	r additional information contact:		Date a	nd identification	on of prior	authorizing
Se	n Chang, P.E.		Counc	il action:	·	
RE	COMMENDATION: (Summary)					
The	e petition for the addition of 53.9576	acres of land to Fort Bend Count	y Munic	cipal Utility Dist	rict No. 146	be approved.
Am	nount of Funding:	REQUIRED	***************************************		F&AB	udget:
<u>so</u>	URCE OF FUNDING: [] G	eneral Fund [] Grant l	Fund	[] Enterp	rise Fund	
[]	Other (Specify)					
SP	ECIFIC EXPLANATION:					
	Fort Bend County Municipal Utility acres of land, located in the city's e	District No. 146 has petitioned extraterritorial jurisdiction, to the	the City distric	of Houston for t.	r consent t	o add 53.9576
	The Utility District Review Committreatment, potable water distribution	ttee has evaluated the application, storm water conveyance, and	on with	h respect to wa oublic services.	stewater o	collection and
	The district is located in the vicinit thus yielding a total of 631.5443 ac 146 Wastewater Treatment Plant. Municipal Utility District No. 194. District No. 146 is Oyster Creek	res. The district is served by the The other district that will be The nearest major drainage fi	Fort B served acility 1	end County Mui d by this plant for Fort Bend (nicipal Utili is propose County Mu	ty District No.
	Potable water is provided by the c that all plans for the construction o within the district must be approved	f water conveyance, wastewater	collect	ion, and storm v	strict has a vater collec	cknowledged ction systems
	The Utility District Review Committee	ee recommends that the subject	petitior	be approved.	,	
	Attachments					
	cc: Marty Stein Marlene Gafrick Bill Zrioka Waynette Chan D		s Sakol	osky		
N						
		REQUIRED AUTHORIZATION	N	20JZC275		
F &	A Director	Other Authorization:	-	· · · · · · · · · · · · · · · · · · ·	Authorizat	ion:
		A les-			· · · · · · · · · · · · · · · · ·	
		Andrew F. Icken Deputy Director				
		Planning & Development Se	rvices	Div.		





CITY OF HOUSTON



Department of Public Works and Engineering Water District Consent Application Form

Water District Consent Applica	шон гопп	
Application Accepted as Complete (to be completed by P	'W&E) 04-25-07P02:	27 CFMD Medium
Application is hereby made for consent of the City of H acres to Fort Bend County MUD No. 146 under the pro-	Jouston to the creation/ Sovisions of Chapter 49 Texas	addition of 53 9576
Attorney: Lynne Humphries, Allen Boone Humphr	ies RobinsonLLP	
Address: 3200 Southwest Freeway, Suite 2600, Houston, TX	Zip: <u>77027</u>	Phone: <u>713-860-6406</u>
Engineer: Costello, Inc. Address: 9990 Richmond Ave., Suite 450, N. Bldg, Houston, TX	Zip: <u>77042</u>	Phone: <u>713-783-7788</u>
Owners: <u>LM Development, LP</u>		
Address: Three Riverway, Suite 120, Houston, TX	Zip: <u>77056</u>	Phone: <u>713-623-2466</u>
(If more than one owner, attach additional page		the District)
INSIDE CITY ☐ OUTSIDE CITY ☒ Survey Randall Jones Survey	ATION NAME OF COUNTY (S) Fort Bo Abstract 42	<u>end</u>
Geographic Location: List only major streets, bayous or	creeks:	
North of: Skinner Lane	East of: Skinner Lane	
South of: Oyster Creek	West of: Oyster Creek	
WATER DIST	TRICT DATA	
Total Acreage of District: 577.5867	Existing Plus Proposed Land	1 <u>631.5443</u> ✓
Development Breakdown (Percentage) for tract being	g considered for annexation	:
Single Family Residential 100%	Multi-Family Residential	
Commercial Industrial	Institutional	
Sewage generated by the District will be served by a: Di	istrict Plant 🛛 Regiona	l Plant 🔲
Sewage Treatment Plant Name: Fort Bend County MUD		
NPDES/TPDES Permit No: 14455-001	TCEQ Permit No:	





Department of Public Works and Engineering Water District Consent Application Form

Existing Capacity (MGD): 0.30

Ultimate Capacity (MGD): 1.35

Size of treatment plant site: 6.90 square feet/acres.

If the treatment plant is to serve the District only, indicate the permitted capacity of the plant: 0.75 MGD.

If the treatment plant is to serve other Districts or properties (i.e. regional), please indicate total permitted capacity of the plant. List all Districts served, or to be served, within the plant and their allotted capacities

(If more than two Districts - attach additional page):

Total permitted capacity: 0.75

MGD of (Regional Plant).

Name of District: FBCMUD No. 146

MGD Capacity Allocation 1.02

or property owner(s)

Name of District: Proposed FBCMUD No. 194

MGD Capacity Allocation <u>0.33</u>

Water Treatment Plant Name: FBCMUD No. 146 Water Plant 1

Water Treatment Plant Address: 2150 Idle Wind, Richmond, TX 77469

Well Permit No: FBSC Permit No.13227

Existing Capacity:

Well(s): <u>1,500</u>

Booster Pump(s): 2,700 GPM

Tank(s): <u>0.27</u> MG

Ultimate Capacity: Well(s): 1.50

Well(s): <u>1,500</u> GPM

Booster Pump(s): 4,500 GPM

Tank(s): $\underline{0.55}$ MG

Size of Treatment Plant Site: 2.22 acre

square feet/acres.

GPM

Comments or Additional Information: Existing plus proposed land acreage includes addition

of 20.0067 acres to FBCMUD No.146 that has previously been submitted and not yet been

approved. Consent to create proposed FBCMUD No.194 will be submitted this year.

Rev. 6/2006





Department of Public Works and Engineering Water District Consent Application Form

Existing Capacity (MGD): 0

Ultimate Capacity (MGD): 0

Size of treatment plant site: 0 square feet/acres.

If the treatment plant is to serve the District only, indicate the permitted capacity of the plant: <u>0</u> MGD.

If the treatment plant is to serve other Districts or properties (i.e. regional), please indicate total permitted capacity of the plant. List all Districts served, or to be served, within the plant and their allotted capacities

(If more than two Districts – attach additional page):

Total permitted capacity: 0

MGD of (Regional Plant).

Name of District: FBCMUD No. 146

MGD Capacity Allocation 0

or property owner(s)

Name of District: Proposed FBCMUD No. 194

MGD Capacity Allocation 0

Water Treatment Plant Name: FBCMUD No. 146 Water Plant 2

Water Treatment Plant Address: 21125 Morton Road, Richmond, TX 77469

Well Permit No: FBSC Permit No.13228

Existing Capacity:

Well(s): <u>350</u>

GPM

Booster Pump(s): 1,050

GPM

Tank(s): <u>0.078</u>

MG

Ultimate Capacity:

Well(s): <u>350</u>

GPM

Booster Pump(s): <u>1,050</u>

GPM

Tank(s): <u>0.078</u>

MG

Size of Treatment Plant Site: 0.37 acre

square feet/acres.

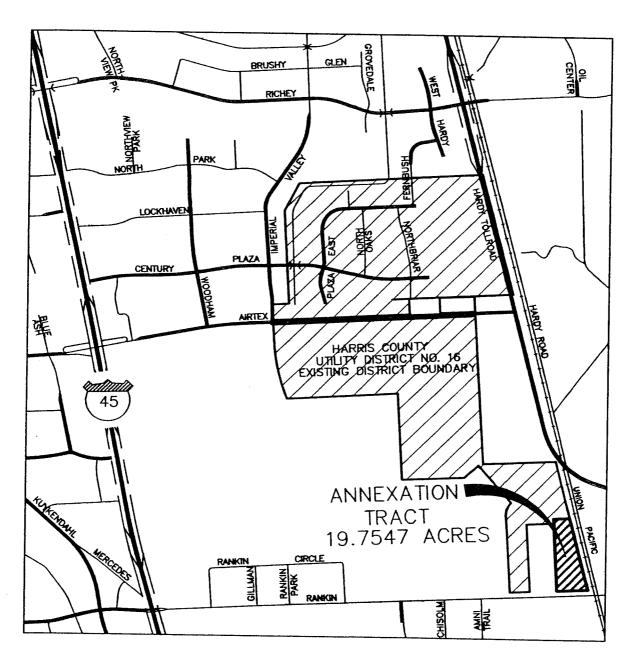
Comments or Additional Information: Existing plus proposed land acreage includes addition

of 20.0067 acres to FBCMUD No.146 that has previously been submitted and not yet been

approved. Consent to create proposed FBCMUD No.194 will be submitted this year.

Rev. 6/2006

TO: Mayor via City Secretary	REQUEST FOR COUNCIL A	CTION			
SUBJECT: Petition for the City's con land to Harris County Utility District No.	sent to the addition of 19.7547 ac o. 16 (Key Map No. 373-E	res of	Category #	Page 1 of <u>1</u>	Agenda Item #
FROM (Department or other point of	of origin):	Origin	ation Date	Agenda l	Date
	,	_	-22-07	_	JL 0 3 2007
Department of Public Works and Engin	neering	Counc	il District affec		o
(mulsome	561807		"ETJ		
Michael S. Marcotte, P.E., DEE For additional information contact:		Date a	nd identification	on of prior	authorizing
			il action:	от риот	authorizing
Jun Chang, P.E. (C) Senior Assistant Director Phone	e: (713) 837-0433				
RECOMMENDATION: (Summary)	(710) 007-0400				
The petition for the addition of 19.7547	acres of land to Harris County U	tility Dis	strict No. 16 be a	pproved.	
Amount of Funding:				F&AB	udget:
NONE	REQUIRED				_
SOURCE OF FUNDING: [] G	General Fund [] Grant	Fund	[] Enterp	rise Fund	
	. ,		[]		
[] Other (Specify)					
SPECIFIC EXPLANATION:					
Harris County Utility District No. Iocated in the city's extraterritorial The Utility District Review Comm	jurisdiction, to the district.				
treatment, potable water distribution	on, storm water conveyance, and	other p	oublic services.		
The district is located in the vicir district desires to add 19.7547 act County Utility District No. 16 Was Utility District No. 16 is Greens Ba	res, thus yielding a total of 644.1 tewater Treatment Plant. The n	1707 acı earest n	res. The distric najor drainage f	t is served	by the Harris
Potable water is provided by the that all plans for the construction within the district must be approve	of water conveyance, wastewate	collect	ion, and storm v	strict has a water collec	cknowledged ction systems
The Utility District Review Commit	tee recommends that the subject	petitio	n be approved.		
Attachments					
cc: Marty Stein Marlene Gafrick Bill Zrioka Waynette Chan [osky		
*					
	REQUIRED AUTHORIZATION	J	20JZC302		
F & A Director	Other Authorization:		Other	Authorizat	tion:
	1 () Ho				
	Andrew F. Icken				
	Deputy Director Planning & Development Se	ervices	Div.		



VICINITY MAP N.T.S.



CITY OF HOUSTON



Department of Public Works and Engineering Water District Consent Application Form

		1	
Application Accepted as Complete (to be completed by F	w&E) 96-96-97 л	09:36 CFID JAW	
Application is hereby made for consent of the City of Facres to Harris County UD No. 16 under the provision	Houston to the \square creation/ \boxtimes s of <u>Chapters 49 and 54</u> Texa	addition of <u>19.7547</u> as Water Code.	
	Kara E. Rich Attorney fo	andso	
	·		
Attorney: <u>David M. Marks, David M. Marks, P.C.</u>			
Address: 3700 Buffalo Speedway, Suite 830, Houston, Texas	Zip: <u>77098</u>	Phone: <u>713-942-9922</u>	
Engineer: Michael Baldwin, Provident Engineers, In	nc.		
Address: 505 Julie Rivers Dr., Suite 170, Sugarland, Texas	Zip: <u>77478</u>	Phone: <u>281-313-9393</u>	
Owners: Richard Rue, BGM Land Investments, La	td.		
Address: 15915 Katy Freeway, Suite 405, Houston, Texas	Zip: <u>77094</u>	Phone: <u>281-646-1727</u>	
(If more than one owner, attach additional pag	e. List all owners of property withi	in the District)	
	ATION NAME OF COUNTY (O) H		
INSIDE CITY ☐ OUTSIDE CITY ☒ Survey <u>E. Farias</u>	NAME OF COUNTY (S) <u>Harri</u> Abstract <u>No. 278</u>	<u>S</u>	
Geographic Location: List only major streets, bayous o	r creeks:		
North of: <u>Rankin Rd.</u>	East of: <u>I-45</u>		
South of: Airtex Dr.	th of: <u>Airtex Dr.</u> West of: <u>Hardy Tollroad</u>		
	TRICT DATA		
Total Acreage of District: <u>624.416</u>	Existing Plus Proposed Lan	the Association Company of the Compa	
Development Breakdown (Percentage) for tract bein	ig considered for annexatio	n:	
Single Family Residential 100%	Multi-Family Residential _		
Commercial Industrial	Institutional		
Sewage generated by the District will be served by a : I	District Plant 🛛 Region	nal Plant 🗌	
Sewage Treatment Plant Name: <u>Harris County Utility I</u>	District No. 16		
NPDES/TPDES Permit No: 12 614-001	TCEQ Permit No:		





Department of Public Works and Engineering Water District Consent Application Form

Existing	Capacity	(MGD)	0.03
myrrourie.	Cupacity	(11102)	1. 0.5

Ultimate Capacity (MGD): 0.5

Size of treatment plant site: 71,251 square feet/acres.

If the treatment plant is to serve the District only, indicate the permitted capacity of the plant: 0.5 MGD.

If the treatment plant is to serve other Districts or properties (i.e. regional), please indicate total permitted capacity of the plant. List all Districts served, or to be served, within the plant and their allotted capacities

(If more than two Districts – attach additional page):

Total permitted capacity: N/A

MGD of (Regional Plant).

Name of District: N/A

MGD Capacity Allocation N/A

or property owner(s)

Name of District: N/A

MGD Capacity Allocation N/A

Water Treatment Plant Name: Harris County Utility District No. 16

Water Treatment Plant Address: 21020 Plaza East Blvd, Houston, TX 77073

Well Permit No: 118827

Existing Capacity:

Well(s): 1,800 **GPM**

Booster Pump(s): 5,300 **GPM**

Tank(s): 1.3 MG

GPM

Ultimate Capacity: Well(s): <u>1,800</u>

Booster Pump(s): 5,300 **GPM**

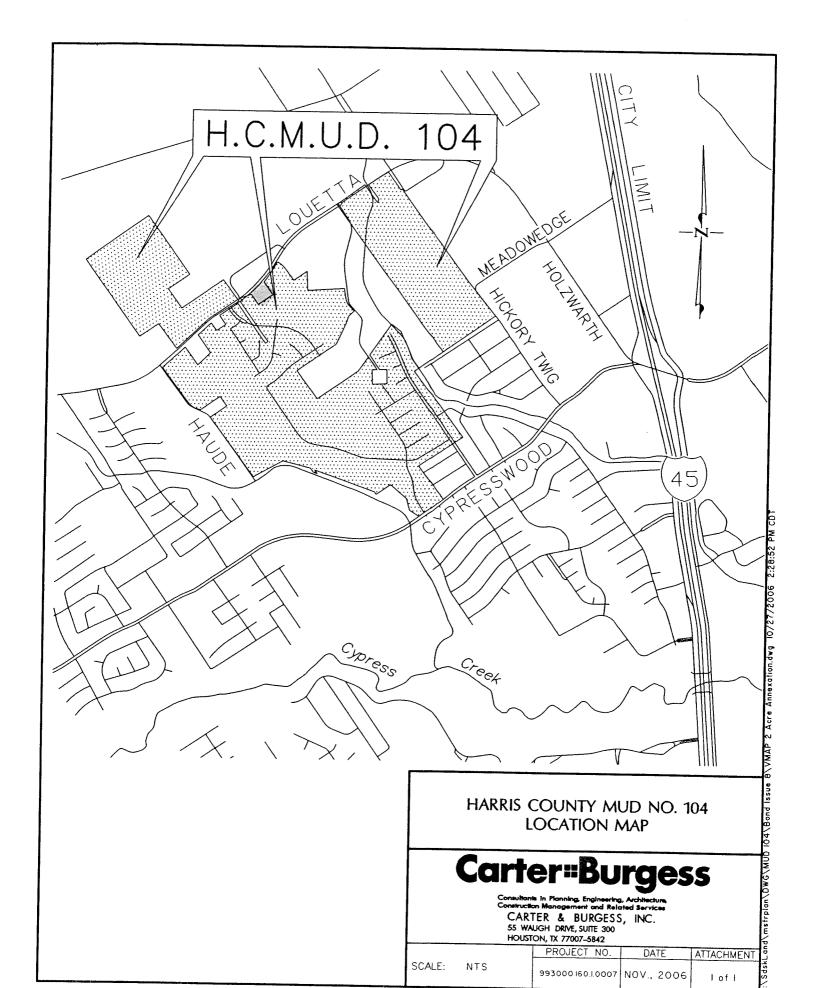
Tank(s): <u>1.3</u> MG

Size of Treatment Plant Site: 87,869 square feet/acres.

Comments or Additional Information: _____

Rev. 6/2006

TC	: Mayor via City Secretary	REQUEST FOR COUNCIL A	CTION			
	SUBJECT: Petition for the City's consent to the addition of 2.00 acres of Category		Page	Agenda Item		
lan	d to Harris County Municipal Utility [District No. 104 (Key Map No. 29	92-W)	#	1 of <u>1</u>	#
						72
FR	OM (Department or other point of	foriain):	Origin	ation Date	Agenda D	Date
		3,	_	/14/07	•	0 3 2007
	partment of Public Works and Engine	ering		• -		V 0 ZUU/
DII	RECTOR'S SIGNATURE	tonos	Counc	il District affec		
4 Mic	chael S. Marcotte, P.E., DEE	061103-		"ETJ"		
	r additional information contact:		Date a	nd identificatio	n of prior	authorizing
	OUSIN		Counc	il action:	•	J
	n Chang, P.E. 5\5\1	(742) 007 0400				
	nior Assistant Director Phone: COMMENDATION: (Summary)	(713) 837-0433				
1	Commendation: (Cummary)					
The	e petition for the addition of 2.00 acre	s of land to Harris County Mun	icipal Ut	ility District No.	104 be appı	oved.
Am	ount of Funding:				F&ABu	dget:
	NONE I	REQUIRED				
						· · · · · · · · · · · · · · · · · · ·
<u>so</u>	URCE OF FUNDING: [] G	eneral Fund [] Grant	t Fund	[] Enterp	rise Fund	
[]	Other (Specify)				·	
SP	ECIFIC EXPLANATION:					
	Harris County Municipal Utility Dist			Houston for con	sent to add	2.00 acres of
	land, located in the city's extraterrit			_		
	The Utility District Review Commi treatment, potable water distribution				istewater c	ollection and
	The district is located in the vicinit 45. The district desires to add 2.0					
	Pinewalk Addition Wastewater Trea	ntment Facility. The nearest ma	ajor drai	nage facility for	Harris Cou	nty Municipal
	Utility District No. 104 is Cypress Creek which flows into Spring Creek and then to the San Jacinto River and finally into Lake Houston.					
	Datable water is wearided by the	lintaint December the Date	·· •	0		
	Potable water is provided by the contraction of within the district must be approved	f water conveyance, wastewate	er collec	tion, and storm v	water collec	cknowledged ction systems
	within the district must be approved	a by the City of Houston prior t	o trieir c	onstruction.		
	The Utility District Review Committee	ee recommends that the subjec	t petitio	n be approved.		
	Attachments					
	cc: Marty Stein Marlene Gafrick Bill Zrioka Waynette Chan D			losky		
1	Ziii Ziioka Waynotto Gilaii Z	Cary Norman				
0						
		REQUIRED AUTHORIZATI	ON)	20JZC294		
F &	A Director	Other Authorization:		Other	Authorizat	ion:
		1/4/				·
		Andrew F. Icken	S			
		Deputy Director				
		Planning & Development S	Services	Div.		



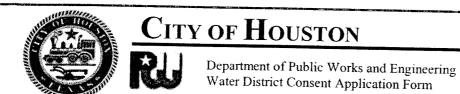


CITY OF HOUSTON



Department of Public Works and Engineering Water District Consent Application Form

Application Accepted as Complete (to be completed by I	PW&E) rec'd 5/22/07	rainged 6/5/07 de
Application is hereby made for consent of the City of Facres to Harris County Municipal Utility District No. 1	04 under the provisions of 0	
Attorney: W. James Murdaugh, Jr.		
Address: 1100 Louisiana St, Ste 400, Houston, TX	Zip: <u>77002-5211</u>	Phone: 713/652-6500
Engineer: <u>Mark Swanson, P.E.</u>		
Address: 55 Waugh Drive, Suite 800, Houston, TX	Zip: <u>77007</u>	Phone: <u>713/869-7900</u>
Owners: Nguyen Family Investment, Inc.		
Address: 3123 Timber Village Dr, Houston, TX (If more than one owner, attach additional page)	Zip: <u>77068</u> e. List all owners of property withi	Phone: <u>281/444-2181</u> n the District)
LOC. INSIDE CITY OUTSIDE CITY Survey Daniel Harmon Survey Geographic Location: List only major streets, bayous of	ATION NAME OF COUNTY (S) Harris Abstract 315	<u> </u>
North of: Cypresswood Dr.		
South of: Louetta Dr.	East of: Ella Blvd.	(1 ')
South of. Louetta Dr.	West of: <u>Interstate Hwy 45</u>	(~ 1 m1)
Total Acreage of District: 463.5269	TRICT DATA Existing Plus Proposed Lar	
Development Breakdown (Percentage) for tract bein	g considered for annexation	n:
Single Family Residential	Multi-Family Residential _	***************************************
Commercial 100% Industrial	Institutional	
Sewage generated by the District will be served by a : I	District Plant 🛛 Region	al Plant 🗌
Sewage Treatment Plant Name: Pinewalk Addition Was	stewater Treatment Facility	
NPDES/TPDES Permit No: <u>11925-001</u>	TCEQ Permit No: WQ0011	1925-01

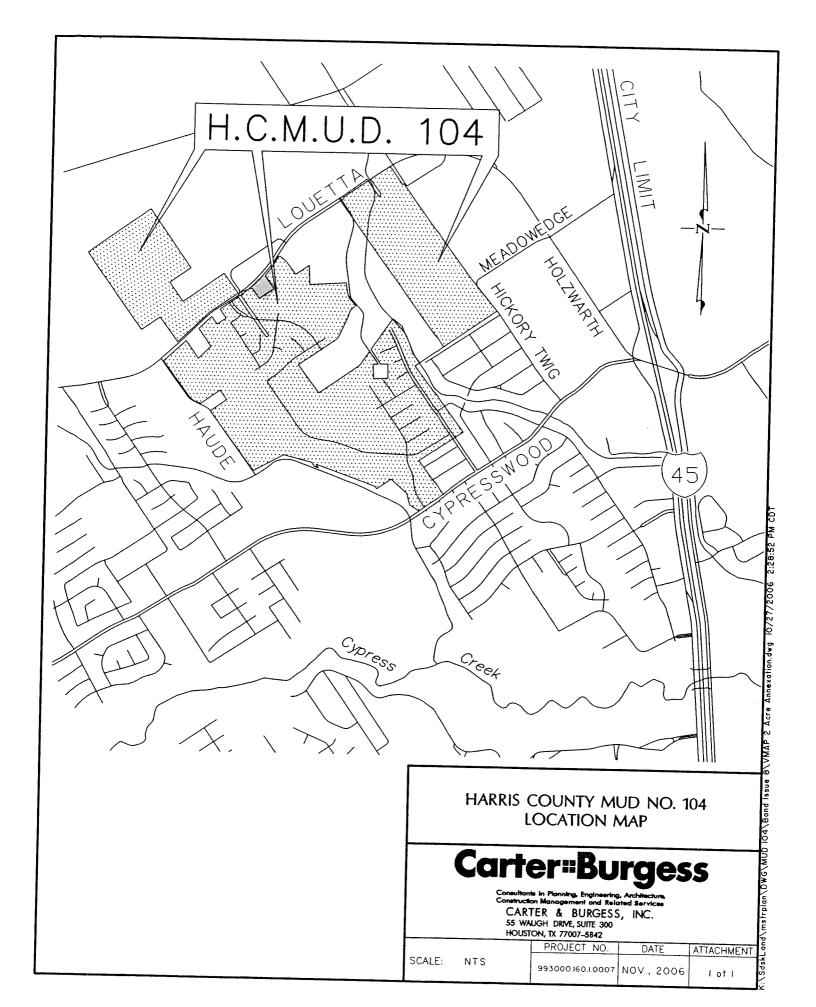


Existing Capacity (MGD): <u>0.6</u> Ultimate Capacity (MGD): <u>0.6</u>

Size of treatment plant site: 2.89 square feet/acres.

square recorderes.	
If the treatment plant is to serve the District only, indicate	cate the permitted capacity of the plant: 0.6 MGD.
If the treatment plant is to serve other Districts or prop capacity of the plant. List all Districts served, or to be	erties (i e regional) places indicate to 1
(If more than two Districts – attach additional page):	·
Total permitted capacity:	MGD of (Regional Plant).
Name of District:	MGD Capacity Allocation
or property owner(s)	
Name of District:	MGD Capacity Allocation
Water Treatment Plant Name: Water Plant No. 1	
Water Treatment Plant Address: 19519 LaJuana Lane	
Well Permit No: 124970	
Existing Capacity:	
	Well(s): <u>1,100</u> GPM
	Booster Pump(s): 4,200 GPM
	Tank(s): <u>0.864</u> MG
Ultimate Capacity:	Well(s): <u>1,100</u> GPM
	Booster Pump(s): <u>4,200</u> GPM
	Tank(s): <u>0.864</u> MG
Size of Treatment Plant Site: 1.1358 Ac.	square feet/acres.
Comments or Additional Information:	~~~~~~~~~~~~~~~~~~~~~~~~~~~~~~~~~~~~~~
Rev. 6/2006)

SUBJECT: Petition for the City's colland to Harris County Municipal Utilit			tegory	Page 1 of <u>1</u>	Agenda Item #
FROM (Department or other point	of origin):	Originatio		Agenda	Date
Department of Public Works and Eng	ineering	6/10	1/07	JUL	0 3 2007
DIDECTODIO CIONATUDE		Council Di	strict affe	cted:	
Michael S. Marcotte, P.E., DEE	261103		"ET	J"	
For additional information contac	t: C	Date and i	lentificat	ion of prior	authorizing
Lun Chang D C City	0	Council ac	tion:	·	•
Jun Chang, P.E. 5\\\\ Senior Assistant Director Phor	ne: (713) 837-0433				
RECOMMENDATION: (Summary)		· · · · · · · · · · · · · · · · · · ·			
The petition for the addition of 2.00 ac	cres of land to Harris County Munic	ipal Utility	District No	. 104 be app	roved.
Amount of Funding:	E REQUIRED			F&AB	udget:
SOURCE OF FUNDING: []	General Fund [] Grant F	Fund I] Enter	prise Fund	
	Ceneral Fund [] Grant F	una j] Linter	prise i uliu	
[] Other (Specify)					
SPECIFIC EXPLANATION:					
	pistrict No. 104 has petitioned the C rritorial jurisdiction, to the district.	ity of Hous	ton for co	nsent to add	2.00 acres of
	mittee has evaluated the applicati tion, storm water conveyance, and				collection and
45. The district desires to add Pinewalk Addition Wastewater T	nity of Cypresswood Drive, Louetta 2.00 acres, thus yielding a total of reatment Facility. The nearest majo ss Creek which flows into Spring	465.5269 a or drainage	cres. The	e district is a r Harris Cou	served by the inty Municipal
that all plans for the construction	e district. By executing the Petitic n of water conveyance, wastewater ved by the City of Houston prior to	collection,	and storm	listrict has a water colle	cknowledged ction systems
The Utility District Review Comm	ittee recommends that the subject	petition be	approved.		
Attachments					
cc: Marty Stein Marlene Gafric Bill Zrioka Waynette Chan	k Jeff Taylor Dan Krueger Jack Deborah McAbee Gary Norman	k Sakolosk	,		
,					
3					
	REQUIRED AUTHORIZATIO	N	20JZC29	4	
& A Director	Other Authorization:			r Authoriza	tion:
		7 			
	Andrew F. Icken				
	Deputy Director				
	Planning & Development Se	rvices Div	.		






CITY OF HOUSTON



Department of Public Works and Engineering Water District Consent Application Form

Application Accepted as Complete (to be completed by Application is hereby made for consent of the City of the Cit	f Houston to the Creation/	\boxtimes addition of 2.00
acres to Harris County Municipal Utility District No.	104 under the provisions of	Chapters 49 and 54 Texas
	Afformer	for the District
Attorney: W. James Murdaugh, Jr.		
Address: 1100 Louisiana St, Ste 400, Houston, TX	Zip: <u>77002-5211</u>	Phone: <u>713/652-6500</u>
Engineer: Mark Swanson, P.E.		
Address: 55 Waugh Drive, Suite 800, Houston, TX	Zip: <u>77007</u>	Phone: 713/869-7900
Owners: Nguyen Family Investment, Inc.		
Address: 3123 Timber Village Dr, Houston, TX	Zip: <u>77068</u>	Phone: <u>281/444-2181</u>
(If more than one owner, attach additional p	age. List all owners of property wit	thin the District)
INSIDE CITY OUTSIDE CITY O	<u>CATION</u>	
Survey Daniel Harmon Survey	NAME OF COUNTY (S) <u>Har</u> Abstract <u>315</u>	<u>ris</u>
Geographic Location: List only major streets, bayous	or creeks:	
North of: Cypresswood Dr.	East of: Ella Blvd.	
South of: Louetta Dr.	West of: Interstate Hwy 4	45 (~ 1 mi)
WATER D	STRICT DATA	
Total Acreage of District: 463.5269	Existing Plus Proposed L	and <u>465.5269</u>
Development Breakdown (Percentage) for tract be	ing considered for annexati	on:
Single Family Residential	Multi-Family Residential	
Commercial 100% Industrial	Institutional	
Sewage generated by the District will be served by a:	District Plant Regio	onal Plant 🗌
Sewage Treatment Plant Name: Pinewalk Addition W		
NPDES/TPDES Permit No: 11925-001	TCEQ Permit No: WQ00	11925-01



Existing Capacity (MGD): 0.6 Ultimate Capacity (MGD): 0.6 Size of treatment plant site: 2.89 square feet/acres. If the treatment plant is to serve the District only, indicate the permitted capacity of the plant: <u>0.6</u> MGD. If the treatment plant is to serve other Districts or properties (i.e. regional), please indicate total permitted capacity of the plant. List all Districts served, or to be served, within the plant and their allotted capacities (If more than two Districts - attach additional page): Total permitted capacity: _____ MGD of (Regional Plant). Name of District: MGD Capacity Allocation _____ or property owner(s) Name of District: MGD Capacity Allocation _____ Water Treatment Plant Name: Water Plant No. 1 Water Treatment Plant Address: 19519 LaJuana Lane Well Permit No: 124970 **Existing Capacity:** Well(s): <u>1,100</u> **GPM** Booster Pump(s): 4,200 **GPM** Tank(s): 0.864MG **Ultimate Capacity:** Well(s): 1,100**GPM** Booster Pump(s): 4,200 **GPM** Tank(s): 0.864 MG Size of Treatment Plant Site: 1.1358 Ac. square feet/acres. Comments or Additional Information:

TO: Mayor via City Secretary REQUEST FOR COUNCIL ACTION SUBJECT: Petition for the City's consent to the addition of 44.5794 acres of Category Page Agenda Item land to Harris County Municipal Utility District No. 172 (Key Map No. 407-B) 1 of 1 FROM (Department or other point of origin): **Origination Date Agenda Date** 6-22-07 JUL 0 3 2007 Department of Public Works and Engineering DIRECTOR'S SIGNATURE Council District affected: mulls on "ETJ" Michael S. Marcotte, P.E., DEE For additional information contact: Date and identification of prior authorizing Council action: Jun Chang, P.E. & Senior Assistant Director Phone: (713) 837-0433 **RECOMMENDATION: (Summary)** The petition for the addition of 44.5794 acres of land to Harris County Municipal Utility District No. 172 be approved. Amount of Funding: F & A Budget: NONE REQUIRED SOURCE OF FUNDING: [] General Fund] Grant Fund [] Enterprise Fund [] Other (Specify) **SPECIFIC EXPLANATION:** Harris County Municipal Utility District No. 172 has petitioned the City of Houston for consent to add 44.5794 acres of land, located in the city's extraterritorial jurisdiction, to the district.

The Utility District Review Committee has evaluated the application with respect to wastewater collection and treatment, potable water distribution, storm water conveyance, and other public services.

The district is located in the vicinity of West Road, Horsepen Creek, Fry Road and Barker-Cypress. The district desires to add 44.5794 acres, thus yielding a total of 520.3469 acres. The district is served by the Harris County Municipal Utility District No. 155 Wastewater Treatment Plant. The districts served by this plant are Harris County Municipal Utility District No. 156, Harris County Municipal Utility District No. 173, North Harris Montgomery County College and Cy-Fair ISD. The nearest major drainage facility for Harris County Municipal Utility District No. 172 is Horsepen Creek which flows to Langham Creek then to South Mayde Creek, then to Buffalo Bayou and finally into the Houston Ship Channel.

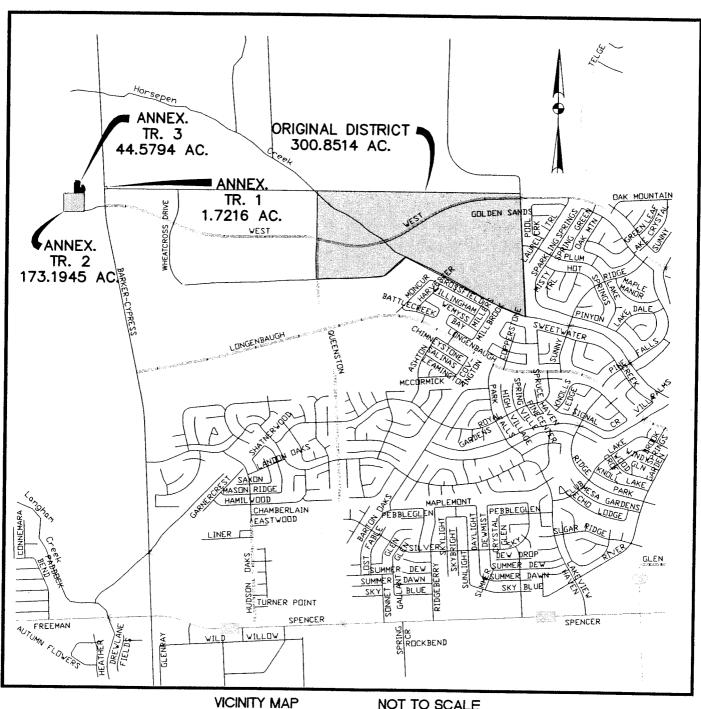
Potable water is provided by the district. By executing the Petition for Consent, the district has acknowledged that all plans for the construction of water conveyance, wastewater collection, and storm water collection systems within the district must be approved by the City of Houston prior to their construction.

The Utility District Review Committee recommends that the subject petition be approved.

Attachments

cc: Marty Stein Marlene Gafrick Jeff Taylor Dan Krueger Jack Sakolosky Bill Zrioka Waynette Chan Deborah McAbee Gary Norman

		20JZC301
F & A Director	Other Authorization: Andrew F. Icken Deputy Director Planning & Development Services Div.	Other Authorization:



NOT TO SCALE



CITY OF HOUSTON



Department of Public Works and Engineering Water District Consent Application Form

		. n.
Application Accepted as Complete (to be completed by	y PW&E)	CFHO MUNICIPALITY
Application is hereby made for consent of the City of acres to <u>Harris County MUD No. 172</u> under the prov	Houston to the □creation/ ☑addition isions of 49 and 54 Texas Water Code	of <u>44.5794</u>
	A. James Reura la R. Attorney for the Distr	rict
Attorney: W. James Murdaugh, Jr.		
Address: 1100 Louisina, Suite 400, Houston, TX	Zip: <u>77002</u> Phone: <u>1</u>	713-652-6500
Engineer: <u>Samir Al-Jazrawi, P.E.</u>		
Address: 3030 S. Gessner, Suite 100, Houston, TX	Zip: <u>7706.3</u> Phone: <u>7</u>	713-780-8871
Owners: CW SCOA West, L.P. Address: 7904 N. Sam Houston Pkwy, 4th Floor, Houston, TX	Zip: <u>77064</u> Phone: 7	713-690-0000
(If more than one owner, attach additional pa	age. List all owners of property within the Distr	
CONTROL OF THE CONTRO	CATION	
INSIDE CITY OUTSIDE CITY Survey Evan Thomas	NAME OF COUNTY (S) <u>Harris</u> Abstract <u>775</u>	
Geographic Location: List only major streets, bayous	or creeks:	
North of: West Road	East of: Fry Road	
South of: <u>Horsepen Creek</u>	West of: Barker Cypress	
Total Acreage of District: 475.7675 WATER DI	STRICT DATA Existing Plus Proposed Land 520.	3469 /
Development Breakdown (Percentage) for tract bei	ng considered for annexation:	
Single Family Residential \underline{X}	Multi-Family Residential	
Commercial Industrial	Institutional	
Sewage generated by the District will be served by a :	District Plant 🗌 Regional Plant 🛭	\boxtimes
Sewage Treatment Plant Name: Harris County Municip	pal Utility Disrict No. 155	
NPDES/TPDES Permit No: <u>TX0100161</u>	TCEQ Permit No: <u>WQ0012726001</u>	
(PDES/1PDES Permit No: <u>TX0100161</u>	TCEQ Permit No: <u>WQ0012726001</u>	





Department of Public Works and Engineering Water District Consent Application Form

Existing Capacity (MGD): <u>.64 MGD</u>

Ultimate Capacity (MGD): 1.55 MGD

Size of treatment plant site: 5 acres square feet/acres.

If the treatment plant is to serve the District only, indicate the permitted capacity of the plant: N/A MGD.

If the treatment plant is to serve other Districts or properties (i.e. regional), please indicate total permitted capacity of the plant. List all Districts served, or to be served, within the plant and their allotted capacities

(If more than two Districts – attach additional page):

Total permitted capacity: 1.55

MGD of (Regional Plant).

Name of District: HCMUD No. 155

MGD Capacity Allocation 0.29

or property owner(s)

Name of District: HCMUD No. 156

MGD Capacity Allocation <u>0.34</u>

Water Treatment Plant Name: Harris County MUD No. 172

Water Treatment Plant Address: 16219 Lasting Light Ln., Houston, TX 77095

Well Permit No: 4683 (HGCSD)

Existing Capacity:

Well(s): 1×1000 GPM

Booster Pump(s): 4×600 GPM

Tank(s): <u>2 x 300,000</u> MG

Ultimate Capacity: Well(s): 1 x 1000

Well(s): $\underline{1 \times 1000}$ GPM

Booster Pump(s): 4×600 GPM

Tank(s): $2 \times 300,000$ MG

Size of Treatment Plant Site: 1.6335 acres

square feet/acres.

Comments or Additional Information:

See attached Exhibit "A" for continuation of information concerning districts served

from sewage treatment plant and allocated capacities.

Rev. 6/2006

EXHIBIT "A"

Name of District/Owner:	HCMUD No. 172	MGD Capacity Allocation:	0.31
Name of District/Owner:	HCMUD No. 173	MGD Capacity Allocation:	0.39
Name of District/Owner:	North Harris Montgomery County College	MGD Capacity Allocation:	0.16
Name of District/Owner:	Cy-Fair ISD	MGD Capacity Allocation:	0.07

		ACTION			
	's consent to the addition seven (7) t arris County Municipal Utility Distric		Category #	Page 1 of <u>1</u>	Agenda Item #
FROM (Department or other p	oint of origin):	Originat	ion Date	Agenda	Date
		1	31/07		
Department of Public Works and DIRECTOR'S SIGNATURE					0 3 2007
Mulis S	hitson	Council	District affe		
Michael S. Marcotte, P.E., DEE		*	- · ·	•	
For additional information cor	ntact:	Date and Council		on of prior	authorizing
Jun Chang, P.E.		Council	action.		
	Phone: (713) 837-0433	,			
RECOMMENDATION: (Summa	ary)				
The petition for the addition of 22	4.6745 acres of land to Harris Count	y Municipal	Utility Distric	et No. 383 be	approved.
Amount of Funding:			***************************************	F & A B	udget:
1	NONE REQUIRED				
SOURCE OF FUNDING:	[] General Fund [] Grai	nt Fund	[] Enter	prise Fund	
Other (Specify)					
T -					
SPECIFIC EXPLANATION:					
acres of land, located in the	lity District No. 383 has petitioned city's extraterritorial jurisdiction, to the committee has evaluated the application.	the district.	respect to v	vastewater o	
treatment, potable water dist	ribution, storm water conveyance, a	nd other ni	iblic sarvicas		
•		na oaner pe	iblic 3el vices	•	
district desires to add 224.67 County Municipal Utility Dist County Municipal Utility Dis	e vicinity of Northpointe, Boudreau 745 acres, thus yielding a total of 78 rict No. 383 Wastewater Treatment F trict No. 367. The nearest major dr creek which flows to Cypress Cree	x, Huffsmit 3.3267 acre Plant. The c ainage faci	h-Kohrville a es. The district other district lity for Harris	nd Stuebner ct is served served this p County Mu	by the Harris plant is Harris inicipal Utility
district desires to add 224.67 County Municipal Utility Dist County Municipal Utility Dist District No. 383 is Willow C Jacinto River and finally into Potable water is provided by that all plans for the construct	e vicinity of Northpointe, Boudreau, 745 acres, thus yielding a total of 78 rict No. 383 Wastewater Treatment For the No. 367. The nearest major dracek which flows to Cypress Cree Lake Houston. The district of the Peterson of Water conveyance, wastewards	x, Huffsmit 3.3267 acre Plant. The cainage faci k and then cition for Coter collection	h-Kohrville a es. The district lity for Harris into Spring onsent, the d	nd Stuebner ct is served served this p County Mu Creek then	by the Harris plant is Harris inicipal Utility into the San
district desires to add 224.67 County Municipal Utility Dist County Municipal Utility Dist District No. 383 is Willow C Jacinto River and finally into Potable water is provided by that all plans for the construct within the district must be ap	e vicinity of Northpointe, Boudreau, 745 acres, thus yielding a total of 78 rict No. 383 Wastewater Treatment For the No. 367. The nearest major dracek which flows to Cypress Cree Lake Houston.	x, Huffsmit 3.3267 acre Plant. The cainage faci k and then dition for Co ter collection to their con	h-Kohrville a es. The district lity for Harris into Spring onsent, the d on, and storm	nd Stuebner ct is served served this p county Mu Creek then istrict has a water collec	by the Harris plant is Harris inicipal Utility into the San
district desires to add 224.67 County Municipal Utility Dist County Municipal Utility Dist District No. 383 is Willow C Jacinto River and finally into Potable water is provided by that all plans for the construct within the district must be ap	e vicinity of Northpointe, Boudreau, 745 acres, thus yielding a total of 78 rict No. 383 Wastewater Treatment For the No. 367. The nearest major drawer which flows to Cypress Cree Lake Houston. The district of the Percent of Waster Conveyance, wasteward proved by the City of Houston prior	x, Huffsmit 3.3267 acre Plant. The cainage faci k and then dition for Co ter collection to their con	h-Kohrville a es. The district lity for Harris into Spring onsent, the d on, and storm	nd Stuebner ct is served served this p county Mu Creek then istrict has a water collec	by the Harris plant is Harris inicipal Utility into the San
district desires to add 224.67 County Municipal Utility Dist County Municipal Utility Dist District No. 383 is Willow C Jacinto River and finally into Potable water is provided by that all plans for the construct within the district must be ap The Utility District Review Co	e vicinity of Northpointe, Boudreau, 745 acres, thus yielding a total of 78 rict No. 383 Wastewater Treatment Forect No. 367. The nearest major dracek which flows to Cypress Cree Lake Houston. The district of the executing the Perction of water conveyance, wasteward proved by the City of Houston prior committee recommends that the subjection of the provential of the subjection of the execution of the City of Houston prior committee recommends that the subjection of the provential of the subjection of the provential of the prove	x, Huffsmit 3.3267 acre Plant. The cainage faci k and then dition for Conter collection to their contect to their contect petition	h-Kohrville a es. The district lity for Harris into Spring onsent, the d on, and storm nstruction. be approved.	nd Stuebner ct is served served this p county Mu Creek then istrict has a water collec	by the Harris plant is Harris inicipal Utility into the San
district desires to add 224.67 County Municipal Utility Dist County Municipal Utility Dist District No. 383 is Willow C Jacinto River and finally into Potable water is provided by that all plans for the construct within the district must be ap The Utility District Review Co Attachments cc: Marty Stein Marlene Ga	e vicinity of Northpointe, Boudreau, 745 acres, thus yielding a total of 78 rict No. 383 Wastewater Treatment Forect No. 367. The nearest major dracek which flows to Cypress Cree Lake Houston. The district of the executing the Perction of water conveyance, wasteward proved by the City of Houston prior committee recommends that the subjection of the provential of the subjection of the execution of the City of Houston prior committee recommends that the subjection of the provential of the subjection of the provential of the prove	x, Huffsmit 3.3267 acre Plant. The cainage faci k and then dition for Conter collection to their contect to their contect petition	h-Kohrville a es. The district lity for Harris into Spring onsent, the d on, and storm nstruction. be approved.	nd Stuebner ct is served served this p county Mu Creek then istrict has a water collec	by the Harris plant is Harris inicipal Utility into the San
district desires to add 224.67 County Municipal Utility Dist County Municipal Utility Dist District No. 383 is Willow C Jacinto River and finally into Potable water is provided by that all plans for the construct within the district must be ap The Utility District Review Co Attachments cc: Marty Stein Marlene Ga	e vicinity of Northpointe, Boudreau, 745 acres, thus yielding a total of 78 rict No. 383 Wastewater Treatment For the No. 367. The nearest major drawer which flows to Cypress Cree Lake Houston. The district of the executing the Percision of water conveyance, wasteward proved by the City of Houston prior committee recommends that the subject of the provential of the subject of the provential of the provential of the provential of the subject of the provential of the proventia	x, Huffsmit 3.3267 acre Plant. The c ainage faci k and then dition for Co ter collection to their con ect petition ack Sakolo an	h-Kohrville a es. The district other district lity for Harris into Spring onsent, the d on, and storm estruction. be approved.	nd Stuebnei ct is served served this p c County Mu Creek then istrict has a water collect	by the Harris plant is Harris inicipal Utility into the San
district desires to add 224.67 County Municipal Utility Dist County Municipal Utility Dist District No. 383 is Willow C Jacinto River and finally into Potable water is provided by that all plans for the construct within the district must be ap The Utility District Review Co Attachments cc: Marty Stein Marlene Ga	e vicinity of Northpointe, Boudreau, 745 acres, thus yielding a total of 78 rict No. 383 Wastewater Treatment For trict No. 367. The nearest major drawer which flows to Cypress Cree Lake Houston. The district of the executing the Percision of water conveyance, wasteward proved by the City of Houston prior committee recommends that the subject of the provential of the provential of the execution of water Conveyance, wasteward proved by the City of Houston prior committee recommends that the subject of the provential of the prove	x, Huffsmit 3.3267 acre Plant. The c ainage faci k and then dition for Co ter collection to their con ect petition ack Sakolo an	h-Kohrville a es. The district other district lity for Harris into Spring onsent, the d on, and storm astruction. be approved.	nd Stuebner ct is served served this p County Mu Creek then istrict has a water collect	by the Harris plant is Harris inicipal Utility into the San acknowledged ction systems
district desires to add 224.67 County Municipal Utility Dist County Municipal Utility Dist District No. 383 is Willow C Jacinto River and finally into Potable water is provided by that all plans for the construct within the district must be ap The Utility District Review Co Attachments cc: Marty Stein Marlene Ga Bill Zrioka Waynette Ch	e vicinity of Northpointe, Boudreau, 745 acres, thus yielding a total of 78 rict No. 383 Wastewater Treatment For the No. 367. The nearest major drawer which flows to Cypress Cree Lake Houston. The district of the executing the Percision of water conveyance, wasteward proved by the City of Houston prior committee recommends that the subject of the provential of the subject of the provential of the provential of the provential of the subject of the provential of the proventia	x, Huffsmit 3.3267 acre Plant. The c ainage faci k and then dition for Co ter collection to their con ect petition ack Sakolo an	h-Kohrville a es. The district other district lity for Harris into Spring onsent, the d on, and storm astruction. be approved.	nd Stuebnei ct is served served this p c County Mu Creek then istrict has a water collect	by the Harris plant is Harris inicipal Utility into the San acknowledged ction systems
district desires to add 224.67 County Municipal Utility Dist County Municipal Utility Dist District No. 383 is Willow O Jacinto River and finally into Potable water is provided by that all plans for the construct within the district must be ap The Utility District Review Co Attachments cc: Marty Stein Marlene Ga Bill Zrioka Waynette Ch	e vicinity of Northpointe, Boudreau, 745 acres, thus yielding a total of 78 rict No. 383 Wastewater Treatment Force trict No. 367. The nearest major dreek which flows to Cypress Cree Lake Houston. The district of the executing the Peterson of water conveyance, wasteward proved by the City of Houston prior formalittee recommends that the subject of the execution of the execution of water conveyance, wasteward proved by the City of Houston prior formalittee recommends that the subject of the execution of water conveyance, wasteward proved by the City of Houston prior formalittee recommends that the subject of the execution of th	x, Huffsmit 3.3267 acre Plant. The c ainage faci k and then dition for Co ter collection to their con ect petition ack Sakolo an	h-Kohrville a es. The district other district lity for Harris into Spring onsent, the d on, and storm astruction. be approved.	nd Stuebner ct is served served this p County Mu Creek then istrict has a water collect	by the Harris plant is Harris inicipal Utility into the San acknowledged ction systems
district desires to add 224.67 County Municipal Utility Dist County Municipal Utility Dist District No. 383 is Willow C Jacinto River and finally into Potable water is provided by that all plans for the construct within the district must be ap The Utility District Review Co Attachments cc: Marty Stein Marlene Ga Bill Zrioka Waynette Ch	e vicinity of Northpointe, Boudreau, 745 acres, thus yielding a total of 78 rict No. 383 Wastewater Treatment For trict No. 367. The nearest major drawer which flows to Cypress Cree Lake Houston. The district of the executing the Percision of water conveyance, wasteward proved by the City of Houston prior committee recommends that the subject of the provential of the provential of the execution of water Conveyance, wasteward proved by the City of Houston prior committee recommends that the subject of the provential of the prove	x, Huffsmit 3.3267 acre Plant. The c ainage faci k and then dition for Co ter collection to their con ect petition ack Sakolo an	h-Kohrville a es. The district other district lity for Harris into Spring onsent, the d on, and storm astruction. be approved.	nd Stuebner ct is served served this p County Mu Creek then istrict has a water collect	by the Harris plant is Harris inicipal Utility into the San acknowledged ction systems





Department of Public Works and Engineering Water District Consent Application Form

Application Accepted as Complete (to be completed by F	05 - (0 - 01 P −) : P W&E)	DS ROYD JUN
Application is hereby made for consent of the City of E acres to <u>Harris County MUD No. 383</u> under the provis	Iouston to the ☐creation/	addition of <u>224.674</u> ater Code.
	Attorney fo	or the District
Attorney: Lynne Humphries-Allen Boone Humphri	es Robinson LLP	
Address: 3200 Southwest Freeway, Suite 2600, Houston, TX	Zip: <u>77027</u>	Phone: <u>713-860-6465</u>
Engineer: Costello, Inc. Address: 9990 Richmond Ave., Suite 450 N. Bldg., Houston, Texas	Zip: <u>77042</u>	Phone: <u>713-783-7788</u>
Owners: <u>Champions Glen, L.P.</u>		
Address: Three Riverway, Suite 120, Houston, Texas	Zip: <u>77056</u>	Phone: <u>713-623-2466</u>
(If more than one owner, attach additional page		n the District)
INSIDE CITY OUTSIDE CITY Survey See attached list	ATION NAME OF COUNTY (S) Harris Abstract See attached list	
Geographic Location: List only major streets, bayous or	creeks:	
North of: Northpointe	East of: Huffsmith-Kohrvill	l <u>e</u>
South of: <u>Boudreaux</u>	West of: Steubner-Airline 54-20-10-10-10-10-10-10-10-10-10-10-10-10-10	
WATER DIST	TRICT DATA	
Total Acreage of District: 558.6522	Existing Plus Proposed Lan-	
Development Breakdown (Percentage) for tract being	g considered for annexation	ı:
Single Family Residential 0%	Multi-Family Residential 50	<u>)%</u>
Commercial <u>50%</u> Industrial <u>0%</u>	Institutional 0%	
Sewage generated by the District will be served by a : Di	strict Plant Regiona	al Plant 🔀
Sewage Treatment Plant Name: HCMUD No. 383 Waste		<u></u>

Rev. 6/2006

NPDES/TPDES Permit No: <u>TX0115983</u>

TCEQ Permit No: <u>WQ0013875002</u>





Department of Public Works and Engineering Water District Consent Application Form

Existing Capacity (MGD): <u>0.98</u>

Ultimate Capacity (MGD): 1.50

Size of treatment plant site: <u>217,800/5.00AC</u> square feet/acres.

If the treatment plant is to serve the District only, indicate the permitted capacity of the plant: N/A MGD.

If the treatment plant is to serve other Districts or properties (i.e. regional), please indicate total permitted capacity of the plant. List all Districts served, or to be served, within the plant and their allotted capacities

(If more than two Districts – attach additional page):

Total permitted capacity: 1.50

MGD of (Regional Plant).

Name of District: <u>HCMUD No. 383</u>

MGD Capacity Allocation <u>0.93</u>

or property owner(s)

Name of District: HCMUD No. 367

MGD Capacity Allocation 0.57

Water Treatment Plant Name: HCMUD No. 367 and 383 Water Plant No. 2

Water Treatment Plant Address: 9222 1/2 Northpointe, Spring, TX 77379

Well Permit No: 125007

Existing Capacity:

Well(s): <u>1,250</u> GPM

Booster Pump(s): $\underline{4,250}$ GPM

Tank(s): Ground Storage 0.59 MG

Ultimate Capacity: Well(s): 1,250

Well(s): <u>1,250</u> GPM

Booster Pump(s): 4,250 GPM

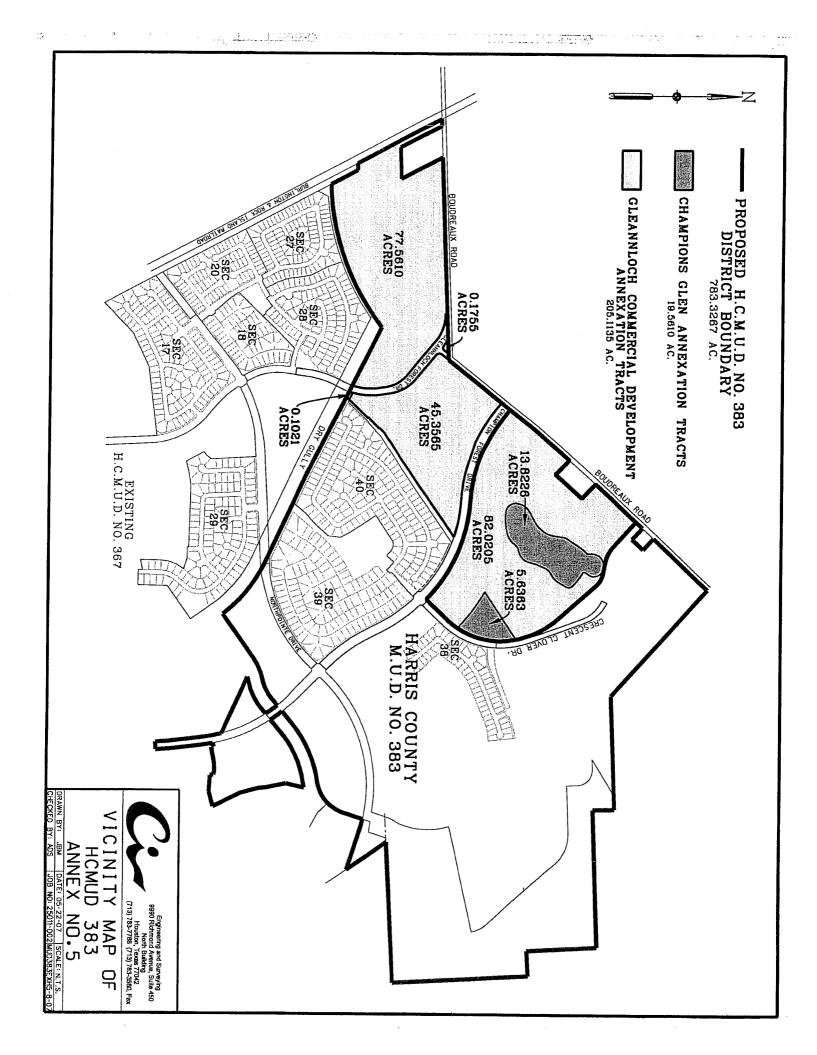
Tank(s): Ground Storage 0.59 MG

Size of Treatment Plant Site: 46,753/1.0733

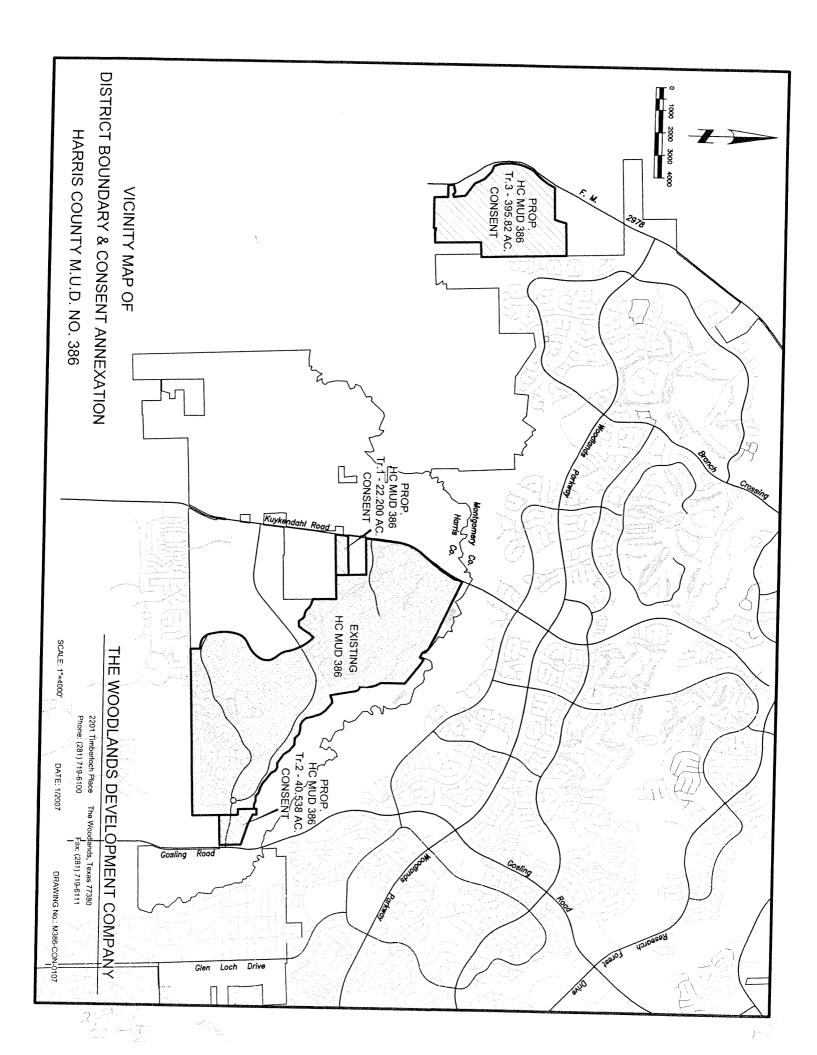
square feet/acres.

Comments or Additional Information: See attached page for additional owner

Rev. 6/2006



TO: Mayor via City Secretary	REQUEST FOR COUNCIL	ACTION			
SUBJECT: Petition for the City's con	sent to the addition of three (3)	tracts	Category	Page	Agenda Item
of land totaling 458.558 acres to Harris 386 (Key Map No. 249-B; 250-J, M)	County Municipal Utility Distri	ct No.	#	1 of <u>1</u>	#
300 (Key Map No. 249-B; 250-J, M)					2.5
FROM (Department or other point of	-f - violation	T	<u> </u>		
1 Kow (Department of other point (or origin):		ation Date	Agenda	
Department of Public Works and Engir	neerina	6	,/14/07	JU	L 0 3 2007
DIRECTOR'S SIGNATURE	n U	Counc	il District affe	cted:	
No Mulm SU	Int 61302	Journe	ET,		
whichael S. Warcotte, P.E., DEE					
For additional information contact:		Date a	nd identificati	on of prior	authorizing
Jun Chang, P.E.		Counc	il action:		
Senior Assistant Director Phone	e: (713) 837-0433				
RECOMMENDATION: (Summary)	(110) 001-0400				
(
The petition for the addition of 458.558	acres of land to Harris County	Municipa	I Utility District	No. 386 be	approved.
	•	•	,		app.orou.
Amount of Funding:				F&AB	udget:
NONE	REQUIRED				
SOURCE OF FUNDING: [] G	General Fund [] Gran	nt Fund	[] Enterp	orise Fund	
[] Other (Specify)					
[1] Since (Openity)			****		
SPECIFIC EXPLANATION:					
Harris County Municipal Utility Dis	trict No. 386 has petitioned the	City of F	louston for con	sent to add	458.558 acres
of land, located in the city's extrate	erritorial jurisdiction, to the dis	trict.			
The Utility District Review Comm	ittee has evaluated the applic	ation wit	h respect to w	astewater o	collection and
treatment, potable water distribution	on, storm water conveyance, ar	nd other	public services.	aotowater (onection and
The district is leasted in the vision	:				
The district is located in the vicinity of FM 2920, Woodlands Parkway, FM 2978 and Gosling Road. The district desires to add 458.558 acres, thus yielding a total of 1,936.9811 acres. The district is served by the Harris County					
Municipal Utility District No. 387 Sewage Treatment Plant. The other districts served by this plant are The					
Woodlands Municipal Utility Distri	ct No. 2, Montgomery County	Municipa	I Utility district	Nos. 6. 7.	36 39 40 46
47, 60, 67, The Woodlands Waster	water Treatment Plant Nos. 1. :	2. and 3.	The Woodland	s Metro Cei	nter MIID and
Harris County Municipal Utility Dis Utility District No. 386 is Spring Cr	strict No. 386. The nearest ma	ajor drain	age facility for	Harris Cou	nty Municipal
James District No. 350 to opting 510	cek willen hows into the San Sa	iciiilo Ki	rer and imany ir	ito Lake Ho	uston.
Potable water is provided by the	district. By executing the Pet	ition for	Consent, the di	strict has a	cknowledged
that all plans for the construction of water conveyance, wastewater collection, and storm water collection systems					
within the district must be approve	d by the City of Houston prior	to their c	onstruction.		
The Utility District Review Committee	tee recommends that the subje	ct petitio	n be approved		
•	,	-	ac approved.		
Attachments					
Attachments					
cc: Marty Stein Marlene Gafrick	Jeff Taylor Dan Krueger Ja	ack Sakol	loskv		
Bill Zrioka Waynette Chan D	Deborah McAbee Gary Norma		•		
W-					
0					
	REQUIRED AUTHORIZAT	ON	20JZC290		
F & A Director	Other Authorization:			Authorizat	ion:
	1 () // / / /	•			
		-			
	Andrew F. Icken				
	Deputy Director	Samila ==	Div		
	Planning & Development S	pervices	טוע.		







Department of Public Works and Engineering Water District Consent Application Form

Application Accepted as Com	plete (to be completed by PW&E)
-----------------------------	---------------------------------

05-14-07A11:31 RCVC

Application is hereby made for consent of the City of Housian to the Creation/ Addition of 458.558 acres to Harris County MUD No. 386 under the provisions of Chapters 49 and 54 Texas Water Code.

domey for the District

Attorney: Howard M. Cohen, Schwartz, Page & Harding, L.L.P.

Address:

1300 Post Oak Boulevard, Suite 1400, Houston

Zip: 77056

Phone: 713-623-4531

Engineer: Chad Abram, Pate Engineers, Inc.

Address:

13333 Northwest Freeway, Suite 300

Zip: <u>77040</u>

Phone: 713-462-3178

Owners: Richard Derr, The Woodlands Land Dev. Co., L.P.

Address:

2201 Timberloch Place, The Woodlands

Zip: <u>77380</u>

Phone: <u>281-719-6110</u>

(If more than one owner, attach additional page. List all owners of property within the District)

LOCATION

INSIDE CITY

Survey William White

OUTSIDE CITY 🛛

NAME OF COUNTY (S) HARRIS AND MONTGOMERY

Abstract A-829

Geographic Location: List only major streets, bayous or creeks:

North of: <u>F.M.</u> 2920

East of: F.M. 2978

South of: Woodlands Parkway

West of: Gosling Road

WATER DISTRICT DATA

Total Acreage of District: 1478.4231

Existing Plus Proposed Land 1936.9811

Development Breakdown (Percentage) for tract being considered for annexation:

Single Family Residential 91%

Multi-Family Residential 1%

Commercial 4%

Industrial 0%

Institutional 4%

Sewage generated by the District will be served by a : District Plant ☐ Regional Plant ☒ Sewage Treatment Plant Name: <u>Harris County MUD No. 387 Sewage Treatment Plant</u>

NPDES/TPDES Permit No: N/A

TCEQ Permit No: <u>14347-001</u>

Rev. 6/2006



Department of Public Works and Engineering Water District Consent Application Form

Existing Capacity (MGD): N/A

Ultimate Capacity (MGD): 3.0

Size of treatment plant site: 14 square feet/acres.

If the treatment plant is to serve the District only, indicate the permitted capacity of the plant: N/A MGD.

If the treatment plant is to serve other Districts or properties (i.e. regional), please indicate total permitted capacity of the plant. List all Districts served, or to be served, within the plant and their allotted capacities

(If more than two Districts – attach additional page):

Total permitted capacity: 3.0

MGD of (Regional Plant).

Name of District: Harris County MUD No. 386

MGD Capacity Allocation 593,775 GPD

or property owner(s)

Name of District: The Wood. Land. Dev. Co.

MGD Capacity Allocation 2,406,225 GPD

Water Treatment Plant Name: Harris Co. MUD No. 387 Water Plant No. 1

Water Treatment Plant Address: 25802-1/2 Kuykendahl Road, Tomball

Well Permit No: HGCSD Permit No. 112566

Existing Capacity:

Ultimate Capacity:

Well(s): 1,000

Well(s): 2,000

GPM

Booster Pump(s): <u>1-500</u>; <u>2-1,100</u>

GPM

Tank(s): 500,000 gal

MG **GPM**

Booster Pump(s): <u>1-500, 2-1,100</u>

GPM

Tank(s): 1

MG

Size of Treatment Plant Site: 3.3

-cauare feet/acres.

Comments or Additional Information: See Addendum for information regarding Sewage Treatment

Plant and Water Treatment Plant to serve property situated in Montgomery County.

Rev. 6/2006

ADDENDUM TO WATER DISTRICT CONSENT APPLICATION FORM

Date:

May 10, 2007

District:

Harris County Municipal Utility District No. 386

Application: Consent to the addition of 458.558 acres

Survey Andrew Lawson

Abstract A-509

James Cooper

A-189

James Brown

A-78

Sewage generated by the District within Montgomery County will be served by the following Regional Plants:

Sewage Treatment Plant Name: The Woodlands Wastewater Treatment Plant No. 1

N.P.D.E.S. Permit No.: <u>TX0054186</u>

T.D.W.R. Permit No.: <u>11401-01</u>

Existing Capacity: 7.8MGD

Ultimate Capacity: 7.8 MGD

Size of Treatment Plant Site: 10.5 Acres

Sewage Treatment Plant Name: The Woodlands Wastewater Treatment Plant No. 2

N.P.D.E.S. Permit No.: <u>TX0091715</u>

T.D.W.R. Permit No.: <u>12597-01</u>

Existing Capacity: 6.2MGD

Ultimate Capacity: 7.6 MGD

Size of Treatment Plant Site: 24.50 Acres

Sewage Treatment Plant Name: The Woodlands Wastewater Treatment Plant No. 3

N.P.D.E.S. Permit No.: <u>TX0063461</u>

T.D.W.R. Permit No.: 11658-001

Existing Capacity: 0.900 MGD

Ultimate Capacity: <u>0.900 MGD</u>

Size of Treatment Plant: 3.69 Acres

NAME OF DISTRICT OR PROPERTY OWNER(S)	MGD CAPACITYALLOCATION
The Woodlands MUD # 2	0.091 MGD
Montgomery County MUD # 6	1.184 MGD
Montgomery County MUD # 7	1.339 MGD
Montgomery County MUD # 36	0.693 MGD

Montgomery County MUD # 39	0.698 MGD
Montgomery County MUD # 40	0.836 MGD
Montgomery County MUD # 46	2.503 MGD
Montgomery County MUD # 47	2.632 MGD
Montgomery County MUD # 60	1.421 MGD
Montgomery County MUD # 67	1.044 MGD
The Woodlands Metro Center MUD	2.139 MGD
Harris County MUD # 386	0.319 MGD

Serving the District's property situated in Montgomery County only:

Water Plant Name: Water Plant No. 1

Water Plant Address: 11439 Slash Pine, The Woodlands

Water Plant Name: Water Plant No. 2

Water Plant Address: 6140 Shadow Bend Place, The Woodlands

Water Plant Name: Water Plant No. 3

Water Plant Address: 6698 Alden Bridge Road, The Woodlands

Well Permit Nos. N/A

Existing Capacity:

Well(s): <u>28,500 GPM</u>

Booster Pump(s): 29,900 GPM

Tank(s): 13.5 MG

Ultimate Capacity:

Well(s): 30,611 GPM

Booster Pump(s): 34,300 GPM

Tank(s): 18.0 MG

Size of Treatment Plant Site: Water Plant No. 1: 2.417 Acres

Water Plant No. 2: 3.45 Acres
Water Plant No. 3: 4.688 Acres

,	TO: Mayor via City Secretary	REQUEST FOR COUNCIL A	CTION				
,	SUBJECT: Petition for the City's consent to the addition of 1.9400 acres of Category		Page	Agenda Item			
	land to Harris County Water Control (C. 4 No. 458-Y)	mprovement District No. 84 (Key	у Мар	#	1 of <u>1</u>	#	
	140. 430-1)					26)
-	FROM (Department or other point o	f origin):	Origina	ation Date	Agenda [Note T	
	The management of other point of	. origin).	_		Agenda L	ate	
L	Department of Public Works and Engine	eering	4	6-7-07	JU	L 0 3 2007	
. [DIRECTOR'S SIGNATURE	Ferra	Counc	il District affec			
7	Michael Marine	8-6507		"ETJ			
	Michael S. Marcotte, P.E., DEE For additional information contact:		Doto o	nd idoutificati			
	,			nd identification il action:	on of prior	autnorizing	
	Jun Chang, P.E. AMS		Counci	ii dolloii.			
-	Senior Assistant Director Phone:	(713) 837-0433					
.	RECOMMENDATION: (Summary)						
	The petition for the addition of 1.9400 acapproved.	cres of land to Harris County Wa	iter Con	trol & Improvem	ent District	No. 84 be	
1	Amount of Funding:				F & A Bu	daet:	***************************************
	NONE	REQUIRED				· ·	
-	OOUDOE OF FUNDING						-
3	SOURCE OF FUNDING: [] G	eneral Fund [] Grant	Fund	[] Enterp	rise Fund		
	[] Other (Specify)						
Γ.							
3	SPECIFIC EXPLANATION:						
	Harris County Water Control & Improvement District No. 84 has petitioned the City of Houston for consent to add 1.9400 acres of land, located in the city's extraterritorial jurisdiction, to the district. The Utility District Review Committee has evaluated the application with respect to wastewater collection and treatment, potable water distribution, storm water conveyance, and other public services.						
	The district is located in the vicinity of Woodforest Drive, Bear Bayou Drive, Sheldon Road and San Jacinto River. The district desires to add 1.9400 acres, thus yielding a total of 1,051.4856 acres. The district is served by the Harris County Water Control & Improvement District No. 84 Wastewater Treatment Plant, which is owned and operated by the district. The nearest major drainage facility for Harris County Water Control & Improvement District No. 84 is the San Jacinto River which flows into the Houston Ship Channel. Potable water is provided by the district. By executing the Petition for Consent, the district has acknowledged that all plans for the construction of water conveyance, wastewater collection, and storm water collection systems within the district must be approved by the City of Houston prior to their construction.						
		-					
	The Utility District Review Committee	ee recommends that the subject	petition	i be approved.			
	Attachments						
F	cc: Marty Stein Marlene Gafrick Jeff Taylor Dan Krueger Jack Sakolosky Bill Zrioka Waynette Chan Deborah McAbee Gary Norman						
1	9						
-		REQUIRED AUTHORIZATIO	N	20JZC293			-
F	& A Director	Other Authorization:			Authorizati	on:	-
						~	
		1 tel					
		Andrew F. Icken	-				
		Deputy Director Planning & Development Se	muiono	Div			
L		i idining a pevelopinent se	FIVICES	DIV.			- 1



Rev. 6/2006

CITY OF HOUSTON



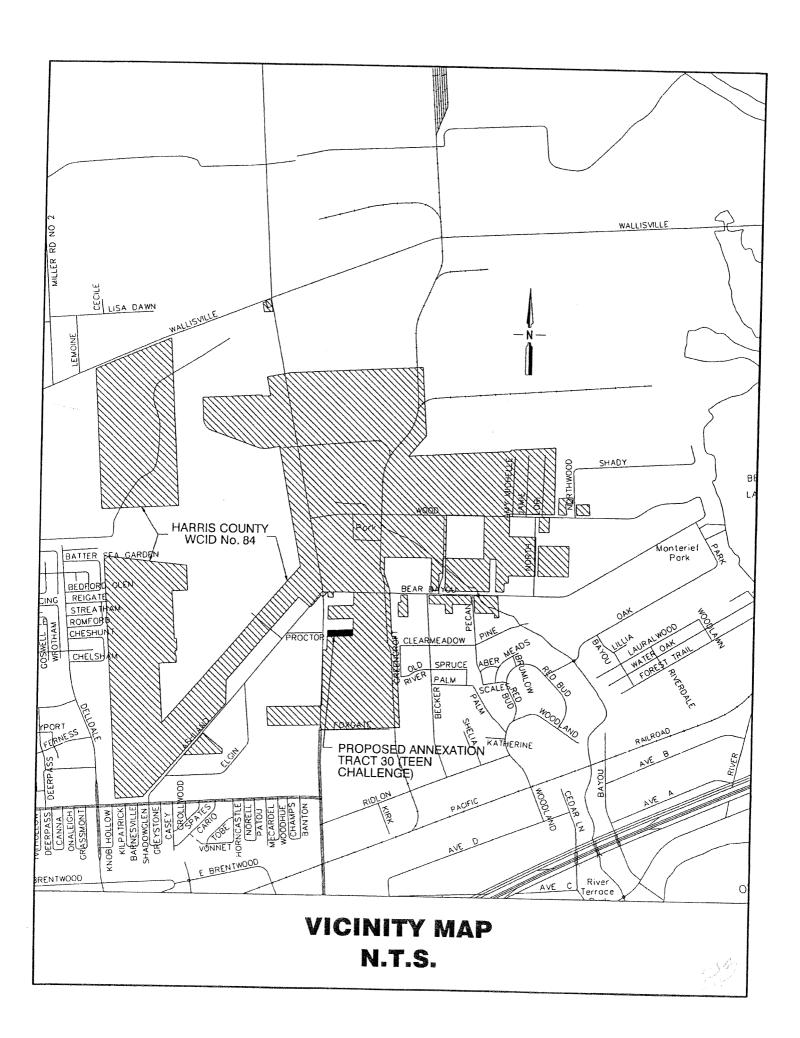
Department of Public Works and Engineering Water District Consent Application Form

	05-22-0	TPO2:22 RCVD	
Application Accepted as Complete (to be completed by I	PW&E)	<i>X</i>	
Application is hereby made for consent of the City of Facres to Harris County WCID No. 84 under the provis	Houston to thecreation/ \(\subseteq \text{ions of } \frac{Chapter 51}{2} \text{ Texas W} \)	addition of <u>1.9400</u> ater Code.	
	Attorney f	or the District	
Attorney: Neil Thomas w/ Fulbright & Jaworski, L	LP		
Address: 1301 McKinney, Suite 5100	Zip: <u>77010</u>	Phone: 712 651 2612	
Engineer: Steven P. Gardner w/ Huitt-Zollars, Inc.	2.p. <u>77010</u>	Phone: <u>713-651-3613</u>	
Address: 1500 South Dairy Ashford, Suite 200	Zip: <u>77077</u>	Phone: <u>281-496-0066</u>	
Owners: Teen Challenge International		7 Holle. <u>281-490-0060</u>	
Address: 3850 South Loop 1604 West	Zip: <u>78264</u>	Phone: <u>210-624-2075</u>	
(If more than one owner, attach additional page	•	in the District)	
LOCA	ATION	, a so urce	
INSIDE CITY OUTSIDE CITY Survey P. J. Duncan	NAME OF COUNTY (S) Harris Abstract 232	<u>5</u>	
Geographic Location: List only major streets, bayous or	creeks:		
North of: Woodforest Drive	East of: Sheldon Road		
South of: Bear Bayou Drive	West of: San Jacinto River		
WATED DIST	TRICT DATA		
Total Acreage of District: 1049.5456	Existing Plus Proposed Lan	nd 1051.4856 ×	
Development Breakdown (Percentage) for tract being			
Single Family Residential 100%	Multi-Family Residential _		
Commercial Industrial	Institutional		
Sewage generated by the District will be served by a : Di		al Plant	
Sewage Treatment Plant Name: Harris County WCID No	_		
NPDES/TPDES Permit No: TX0034428	TCEQ Permit No: <u>10558-00</u>)1	
			

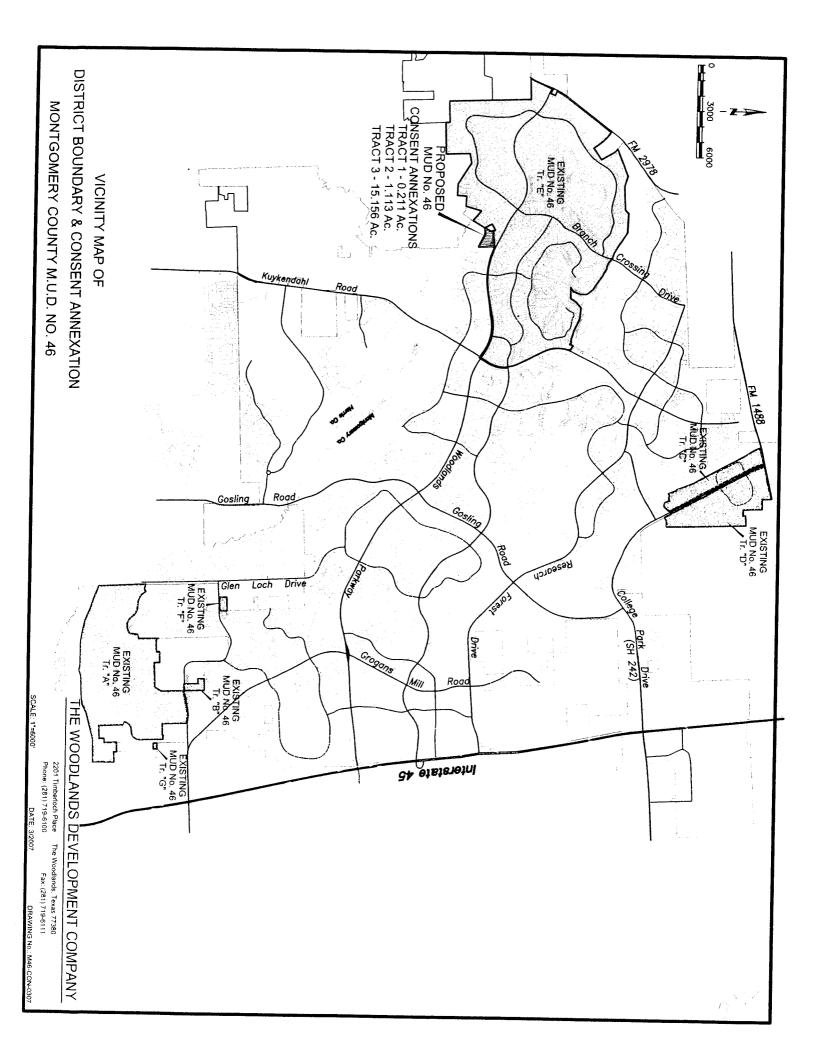
Existing Capacity (MGD): 1.0 Ultimate Capacity (MGD): 1.0

Rev. 6/2006

Size of treatment plant site: 4.3011 Ac. square fee	et/acres.	
If the treatment plant is to serve the District only,	indicate the permitted capacity of the	plant: 1.0 MGD.
If the treatment plant is to serve other Districts or capacity of the plant. List all Districts served, or to	properties (i.e. regional), please indica	ata total narmittad
(If more than two Districts – attach additional page		•
Total permitted capacity:	MGD of (Regional Plant).	
Name of District:	MGD Capacity Allocation	
or property owner(s)		
Name of District:	MGD Capacity Allocation	
Water Treatment Plant Name: Harris County WCI	D No. 84 Water Plant	
Water Treatment Plant Address: 15900 Bear Bayon		
Well Permit No: TDH ID No. 1010113		
Existing Capacity:		
	Well(s): <u>1 @ 1,000</u>	GPM
	Booster Pump(s): 3 @ 500	GPM
	Tank(s): <u>0.40</u>	MO
Ultimate Capacity:	Well(s): <u>1 @ 1,000</u>	GPM
	Booster Pump(s): 3 @ 500	GPM
	Tank(s): <u>0.40</u>	MG
Size of Treatment Plant Site: 1.00 Ac.		square feet/acres.
Comments or Additional Information:		•
	·	



TO: Mayor via City Secretary	REQUEST FOR COUNCIL A	ACTION			
SUBJECT: Petition for the City's cons	sent to the addition of three (3)	tracts	Category	Page	Agenda Item
of land totaling 16.480 acres to Montgo	mery County Municipal Utility I	District	#	1 of <u>1</u>	#
No. 46 (Key Map No. 250-A)					27
EDOM (Department on other six		T			
FROM (Department or other point o	f origin):		ation Date	Agenda	Date
Department of Public Works and Engine	oo win a	6	114/07	1111	A 9 2007
DIRECTOR'S SIGNATURE,	2	1 '	il District affe	JUL.	0 3 2007
hulut Shi	661307	Counc	DISTRICT AREA. "ET.		
Michael S. Marcotte, P.E., DEE	-6130A		L10		
For additional information contact:		Date a	nd identificati	on of prior	authorizing
and-			il action:	•	J
Jun Chang, P.E.	(***				
Senior Assistant Director Phone:	(713) 837-0433	<u> </u>			
RECOMMENDATION: (Summary)					
The netition for the addition of 16 480 as	eros of land to Montgomen, Co		alada at Haitia . Di	. 4 . 2 . 4 . 8	
The petition for the addition of 16.480 ac	res or land to Montgomery Co	unty wur	ncipal Utility Dis	strict No. 46	i be approved.
Amount of Funding:				E O A D	
, -	REQUIRED			F & A B	aget:
SOURCE OF FUNDING: [] G	eneral Fund [] Gran	t Fund	[] Enterp	rise Fund	
			[]	oo i uiiu	
[] Other (Specify)		Market 1 Advantage - 100 - 100 - 100 - 100 - 100 - 100 - 100 - 100 - 100 - 100 - 100 - 100 - 100 - 100 - 100 -			
SPECIFIC EVEL ANATION.					
SPECIFIC EXPLANATION:					
Montgomery County Municipal Util	ity District No. 46 has petition	ed the Ci	ity of Houston f	or consent	to add 16 480
acres of land, located in the city's e	extraterritorial jurisdiction, to the	ne distric	t.	01 001100110	10 add 10.400
The Hallan District Devices Commit			_		
The Utility District Review Committee has evaluated the application with respect to wastewater collection and treatment, potable water distribution, storm water conveyance, and other public services.					
The district is located in the vicinity of Spring Creek, FM 1488, FM 2978 and Interstate Highway 45. The district					
desires to add 16.480 acres, thus	vielding a total of 4,773,2919 a	cres. Th	ne district is se	ngnway 45. rved by a r	egional plant
The Woodlands Wastewater Treat	ment Plant Nos. 1, 2, & 3. T	he other	districts serve	d by this i	plant are The
Woodlands MUD No. 2, Montgome	ry County MUD No. 6, 7, 36,	39, 40, 40	6, 47, 60, 67 an	d The Woo	dlands Metro
Center MUD. The nearest major dra Creek which flows into the San Jac	ainage facility for Montgomery	County I	Municipal Utility	District No	. 46 is Spring
oreek winch hows into the San Jac	into River and finally into Lake	nouston	l .		
Potable water is provided by the d	listrict. By executing the Peti	tion for (Consent, the di	strict has a	cknowledged
Potable water is provided by the district. By executing the Petition for Consent, the district has acknowledged that all plans for the construction of water conveyance, wastewater collection, and storm water collection systems					
within the district must be approved	d by the City of Houston prior t	o their co	onstruction.		
The Utility District Review Committe	a recommende that the aubica	st natition			
The ouncy blother Review Committee	se recommends that the subject	r bennoi	i be approved.		
Attachments					
cc: Marty Stein Marlene Gafrick	loff Taylor Dan Krunger In	ak Cakal	ook.		
Bill Zrioka Waynette Chan De	eborah McAbee Gary Norma		OSKY		
•					
	REQUIRED AUTHORIZATI	ON	20 170202		
F & A Director	Other Authorization:	<u> </u>	20JZC292	Authorizat	ion
	A /		Other	nuululizat	IOII.
i	(A tex				
	Andrew F. Icken				
	Deputy Director				may and the same of the same o
	Planning & Development S	Services	Div.		







Department of Public Works and Engineering Water District Consent Application Form

Application Accepted as Complete (to be complete	1 by PW&E) 05-22-07P02:50 CFND
Application is hereby made for consent of the City acres to Montgomery County Mud No. 46 under t	of Houston to the Creation/ Addition of 16.480 che provisions of Chapters 49 and 54 Texas Water Cool Attorney for the District
Attorney: Michael G. Page, Schwartz, Page & 1	Harding, L.L.P.
Address: 1300 Post Oak Boulevard, Suite 1400, Houston	Zip: <u>77056</u> Phone: <u>713-623-4531</u>
Engineer: David A. Vogt, Vogt Engineering, Inc	
Address: 1544 Sawdust Road, Suite 180, The Woodlands	Zip: <u>77380</u> Phone: <u>281-367-0947</u>
Owners: Richard Derr, The Woodlands Land	<u> </u>
Address: 2201 Timberloch Place, The Woodlands	Zip: 77380 Phone: 281-719-6110 page. List all owners of property within the District)
INSIDE CITY OUTSIDE CITY Survey William White	OCATION NAME OF COUNTY (S) MONTGOMERY Abstract A-592
Geographic Location: List only major streets, bayo	is or creeks:
North of: Spring Creek	East of: <u>F.M. 2978</u>
South of: <u>F.M. 1488</u>	West of: <u>IH-45</u>
Fotal Acreage of District: 4,756.8119 Development Breakdown (Percentage) for tract	DISTRICT DATA Existing Plus Proposed Land 4,773.2919 being considered for annexation:
Single Family Residential 0%	Multi-Family Residential 0%
Commercial 100% Industrial 0%	Institutional 0%
Sewage generated by the District will be served by	
Sewage Treatment Plant Name: The Woodlands Wa	
NPDES/TPDES Permit No: TX0054186	TCEQ Permit No: <u>11401-01</u>

Rev. 6/2006



Rev. 6/2006

CITY OF HOUSTON



Department of Public Works and Engineering Water District Consent Application Form

ize of Treatment Plant Site: 2.417 Acres	sans	are feet/acres.
	Booster Pump(s): <u>34,300</u> Tank(s): <u>18.0</u>	GPM MG
Ultimate Capacity:	Well(s): 30,611	GPM
Illtimate Canacity	Tank(s): <u>13.5</u>	MG
	Booster Pump(s): <u>29,900</u>	GPM
	Well(s): <u>28,500</u>	GPM
Existing Capacity:		
wen remit no. <u>iv/A</u>		
Water Treatment Plant Address: 11439 Slash Pine, ' Well Permit No: N/A	The Woodlands	
Water Treatment Plant Name: Water Treatment Plant		
Votos Tractos ant Dlaut Name VIII (The control Dlaut Name VIII (-
Name of District: Montgomery County MUD #6	MGD Capacity Allocation 1.184 MGD)
or property owner(s)	out of the control of	2
Name of District: The Woodlands MUD # 2	MGD Capacity Allocation 0.091 MGI)
Γotal permitted capacity: <u>14.9</u>	MGD of (Regional Plant).	
(If more than two Districts - attach additional page)):	
If the treatment plant is to serve other Districts or procapacity of the plant. List all Districts served, or to	roperties (i.e. regional), please indicate total	nermitted
If the treatment plant is to serve the District only, ir	idicate the permitted canacity of the plant: N	//A MCD
Size of treatment plant site: 10.5 Acres square feet	/acres.	
Existing Capacity (MGD): 7.8	Ultimate Capacity (MGD): 7.8	

ADDENDUM TO

WATER DISTRICT CONSENT APPLICATION FORM

Date:

May 10, 2007

District:

Montgomery County Municipal Utility District No. 46

Application: Consent to the addition of 16.480 acres

Owners:

John M. McBeth, Brazos Transit District

Address:

1759 North Earl Rudder Freeway, Bryan

Zip: <u>77803</u>

Phone: 979-778-0607

LOCATION

Survey

A. Smith

Abstract

A-499

Isaac Mansfield

A-344

John Taylor

A-547

Walker County School Land

A-599

A.W. Springer

A-490

WATER DISTRICT DATA

Total Acreage of Prior Consents Not Annexed to Date: 106.1257 Acres

Sewage Treatment Plant Name: The Woodlands Wastewater Treatment Plant No. 2

Sewage Treatment Plant Address: 5402 Research Forest Drive, The Woodlands

N.P.D.E.S. Permit No.: <u>TX0091715</u>

T.D.W.R. Permit No.: 12597-01

Existing Capacity: 6.2MGD

Ultimate Capacity: 7.6 MGD

Size of Treatment Plant Site: 24.50 Acres

Sewage Treatment Plant Name: The Woodlands Wastewater Treatment Plant No. 3

Sewage Treatment Plant Address: 555 Trade Center Parkway, Conroe

N.P.D.E.S. Permit No.: <u>TX0063461</u>

T.D.W.R. Permit No.: 11658-001

Existing Capacity: 0.900 MGD

Ultimate Capacity: 0.900 MGD

Size of Treatment Plant: 3.69 Acres

NAME OF DISTRICT OR PROPERTY OWNER(S)	MGD CAPACITY
TROTERTT OWNER(S)	ALLOCATION
Montgomery County MUD # 7	1.339 MGD
Montgomery County MUD # 36	0.693 MGD
Montgomery County MUD # 39	0.698 MGD
Montgomery County MUD # 40	0.836 MGD
Montgomery County MUD # 46	2.503 MGD
Montgomery County MUD # 47	2.632 MGD
Montgomery County MUD # 60	1.421 MGD
Montgomery County MUD # 67	1.044 MGD
The Woodlands Metro Center MUD	2.139 MGD

Water Treatment Plant Name: Water Plant No. 2

Water Treatment Plant Address: 6140 Shadow Bend Place, The Woodlands

Well Permit No: <u>N/A</u>

Water Treatment Plant Name: Water Plant No. 3

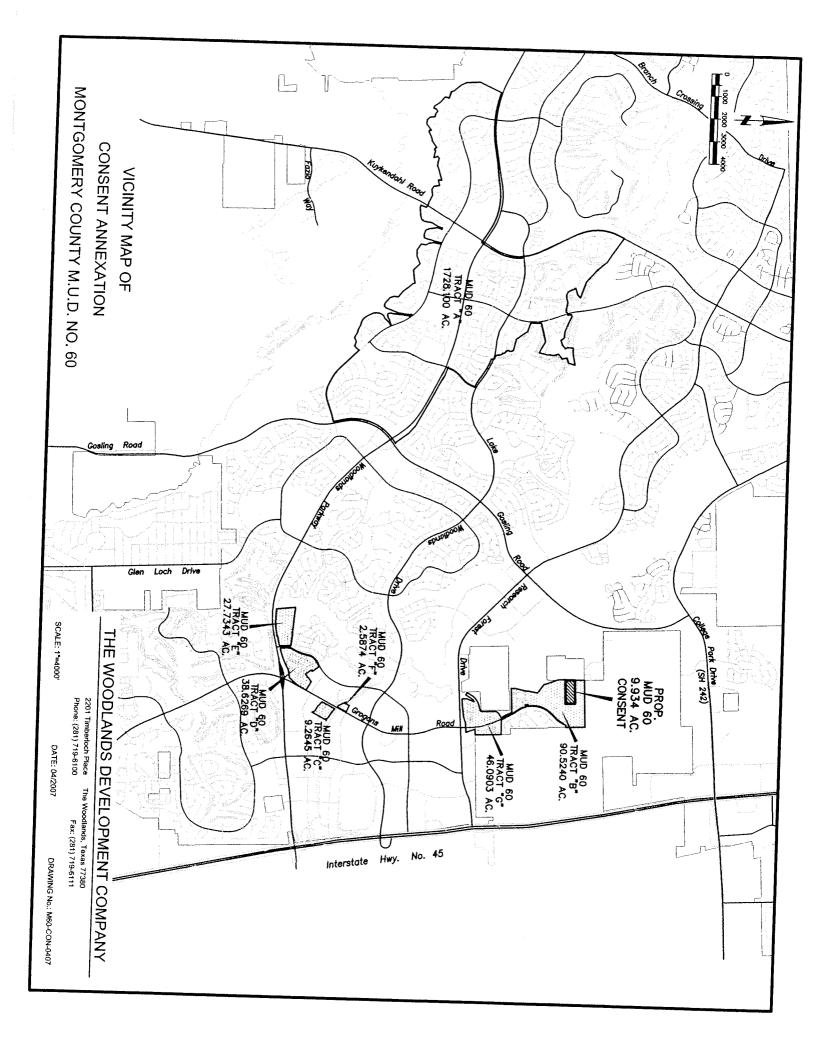
Water Treatment Plant Address: 6698 Alden Bridge Road, The Woodlands

Well Permit No: N/A

Size of Treatment Plant Site: Water Plant No. 2: 3.45 Acres

Water Plant No. 3: 4.688 Acres

SUBJECT: Petition for the City's consent to the addition of 9.934 acres of land to Montgomery County Municipal Utility District No. 60 (Key Map No. Category #		Category #	Page	Agenda Ite
			1 of <u>1</u>	#
FROM (Department or other point of origin):	T 0 : 1			1
	1	nation Date	Agenda	Date
Department of Public Works and Engineering		7-07	Comp.	L 0 3 2007
DIRECTOR'S SIGNATURE Michael S. Marrotte D. F. 197	Counc	il District affe		
Michael S. Marcotte, P.E., DEE For additional information contact:		"ET	J"	
	Date a	nd identificati	on of prior	authorizing
Jun Chang, P.E. (AND)	Counc	il action:	·	· · · · · · · · · · · · · · · · · · ·
Senior Assistant Director Phone: (713) 837-0433 RECOMMENDATION: (Summary)				
The petition for the addition of 9.934 acres of land to Montgomery C	Ounty Muni	cinal Hillian Din		
Amount of Funding:	y main	ייאמי טנווונץ DISI	rict No. 60 b	e approved.
NONE REQUIRED	-		F & A Bu	dget:
SOURCE OF FUNDING: [] General Fund	ant Fund	[] Enterp	rise Fund	
] Other (Specify)		o.p	r unu	
PROJETO EVA				
SPECIFIC EXPLANATION:				
Montgomery County Municipal Utility District No. 60 has petitic acres of land, located in the city's extraterritorial jurisdiction, to		_		
acres of land, located in the city's extraterritorial jurisdiction, to	the district.	ty of Houston f	or consent t	o add 9.934
The Utility District Review Committee has				
treatment, potable water distribution, storm water conveyance, a	cation with ind other pu	respect to wa	stewater col	lection and
The district is located in the vicinity of a second	•			
n		_		
The district is located in the vicinity of Spring Creek, State Hig Drive. The district desires to add 9.934 acres, thus yielding a t	jhway 242, otal of 1,950	Branch Crossir	ng Drive, and	d Six Pines
Woodlands Municipal Hillity District No. 2, and 3.	Other dis	tricts served h	ne district is	s served by
Woodlands Municipal Utility District No. 2, Montgomery County	Other dis Municipal	tricts served by	ne district is y these plar	s served by
Woodlands Municipal Utility District No. 2, Montgomery County	Other dis Municipal	tricts served by	ne district is y these plar	s served by
Woodlands Wastewater Treatment Plant Nos. 1, 2, and 3. Woodlands Municipal Utility District No. 2, Montgomery County 47, 67, and The Woodlands Metro Center Municipal Utility District No. 60 is Spring (finally into Lake Houston.	Other dis Municipal istrict. The creek which	tricts served by tricts served by Utility District Ne nearest major flows into the	ne district is y these plar los. 6, 7, 36, or drainage San Jacinto	s served by nts are The 39, 40, 46, facility for River and
Woodlands Wastewater Treatment Plant Nos. 1, 2, and 3. Woodlands Municipal Utility District No. 2, Montgomery County 47, 67, and The Woodlands Metro Center Municipal Utility District No. 60 is Spring (finally into Lake Houston. Potable water is provided by the district. By executing the Pet that all plans for the construction of water.	Other dis Municipal istrict. The Creek which	tricts served by tricts served by Utility District Ne nearest major flows into the onsent, the dist	ne district is y these plar los. 6, 7, 36, or drainage San Jacinto	s served by nts are The 39, 40, 46, facility for River and
Woodlands Wastewater Treatment Plant Nos. 1, 2, and 3. Woodlands Municipal Utility District No. 2, Montgomery County 47, 67, and The Woodlands Metro Center Municipal Utility District No. 60 is Spring (finally into Lake Houston. Potable water is provided by the district. By executing the Pet that all plans for the construction of water.	Other dis Municipal istrict. The Creek which	tricts served by tricts served by Utility District Ne nearest major flows into the onsent, the dist	ne district is y these plar los. 6, 7, 36, or drainage San Jacinto	s served by nts are The 39, 40, 46, facility for River and
Woodlands Wastewater Treatment Plant Nos. 1, 2, and 3. Woodlands Municipal Utility District No. 2, Montgomery County 47, 67, and The Woodlands Metro Center Municipal Utility District No. 60 is Spring (Montgomery County Municipal Utility District No. 60 is Spring (Montgomery County Municipal Utility District No. 60 is Spring (Montgomery County Municipal Utility District No. 60 is Spring (Montgomery County Municipal Utility District No. 60 is Spring (Montgomery County Municipal Utility District No. 60 is Spring (Montgomery County Municipal Utility District No. 60 is Spring (Montgomery County Municipal Utility District No. 60 is Spring (Montgomery County Municipal Utility District No. 60 is Spring (Montgomery County Municipal Utility District No. 60 is Spring (Montgomery County Municipal Utility District No. 60 is Spring (Montgomery County Municipal Utility District No. 60 is Spring (Montgomery County Municipal Utility District No. 60 is Spring (Montgomery County Municipal Utility District No. 60 is Spring (Montgomery County Municipal Utility District No. 60 is Spring (Montgomery County Municipal Utility District No. 60 is Spring (Montgomery County Municipal Utility District No. 60 is Spring (Montgomery County Montgomery County Municipal Utility District No. 60 is Spring (Montgomery County Montgomery County Municipal Utility District No. 60 is Spring (Montgomery County Montgomery County Montgomer	Other dis Municipal istrict. The reek which ition for Coer collection to their con	tricts served by tricts served by Utility District Ne nearest major flows into the ensent, the distention, and storm wastruction.	ne district is y these plar los. 6, 7, 36, or drainage San Jacinto	s served by nts are The 39, 40, 46, facility for River and
Woodlands Wastewater Treatment Plant Nos. 1, 2, and 3. Woodlands Municipal Utility District No. 2, Montgomery County 47, 67, and The Woodlands Metro Center Municipal Utility District No. 60 is Spring (finally into Lake Houston. Potable water is provided by the district. By executing the Pet that all plans for the construction of waters.	Other dis Municipal istrict. The reek which ition for Coer collection to their con	tricts served by tricts served by Utility District Ne nearest major flows into the ensent, the distention, and storm wastruction.	ne district is y these plar los. 6, 7, 36, or drainage San Jacinto	s served by nts are The 39, 40, 46, facility for River and
Woodlands Wastewater Treatment Plant Nos. 1, 2, and 3. Woodlands Municipal Utility District No. 2, Montgomery County 47, 67, and The Woodlands Metro Center Municipal Utility District No. 60 is Spring (Montgomery County Montgomery County Municipal Utility District No. 60 is Spring (Montgomery County Montgomery County Municipal Utility District No. 60 is Spring (Montgomery County Montgomery County Montgomery County Municipal Utility District No. 60 is Spring (Montgomery County Montgomery County Montgomer	Other dis Municipal istrict. The reek which ition for Coer collection to their con	tricts served by tricts served by Utility District Ne nearest major flows into the ensent, the distention, and storm wastruction.	ne district is y these plar los. 6, 7, 36, or drainage San Jacinto	s served by nts are The 39, 40, 46, facility for River and
Woodlands Municipal Utility District No. 2, Montgomery County 47, 67, and The Woodlands Metro Center Municipal Utility District No. 60 is Spring (Montgomery County Municipal Utility District No. 60 is Spring (Montgomery County Municipal Utility District No. 60 is Spring (Montgomery County Municipal Utility District No. 60 is Spring (Montgomery County Municipal Utility District No. 60 is Spring (Montgomery County Municipal Utility District No. 60 is Spring (Montgomery County District No. 60 is Spring (Montgomery	Other dis Municipal istrict. The creek which ition for Colection to their concert petition be	tricts served by Utility District Ne nearest major flows into the ensent, the distent, and storm was truction.	ne district is y these plar los. 6, 7, 36, or drainage San Jacinto	s served by nts are The 39, 40, 46, facility for River and
Woodlands Municipal Utility District No. 2, Montgomery County 47, 67, and The Woodlands Metro Center Municipal Utility District No. 60 is Spring (Montgomery County Municipal Utility District No. 60 is Spring (Montgomery County Municipal Utility District No. 60 is Spring (Montgomery County Municipal Utility District No. 60 is Spring (Montgomery County Municipal Utility District No. 60 is Spring (Montgomery County Municipal Utility District. By executing the Petrona III plans for the construction of water conveyance, wasteward within the district must be approved by the City of Houston prior The Utility District Review Committee recommends that the subject Attachments CC: Marty Stein Marlene Gafrick Jeff Taylor Dan Krueger James Maryontto Charles Date (Montgomery County No. 2, 2, 2, 2, 3).	Other dis Municipal istrict. The reek which ition for Coler collection to their conct petition back Sakolos	tricts served by Utility District Ne nearest major flows into the ensent, the distent, and storm was truction.	ne district is y these plar los. 6, 7, 36, or drainage San Jacinto	s served by nts are The 39, 40, 46, facility for River and
Woodlands Municipal Utility District No. 2, Montgomery County 47, 67, and The Woodlands Metro Center Municipal Utility District No. 60 is Spring (Montgomery County Municipal Utility District No. 60 is Spring (Montgomery County Municipal Utility District No. 60 is Spring (Montgomery County Municipal Utility District No. 60 is Spring (Montgomery County Municipal Utility District No. 60 is Spring (Montgomery County Municipal Utility District No. 60 is Spring (Montgomery County District No. 60 is Spring (Montgomery	Other dis Municipal istrict. The reek which ition for Coler collection to their conct petition back Sakolos	tricts served by Utility District Ne nearest major flows into the ensent, the distent, and storm was truction.	ne district is y these plar los. 6, 7, 36, or drainage San Jacinto	s served by nts are The 39, 40, 46, facility for River and
Woodlands Municipal Utility District No. 2, Montgomery County 47, 67, and The Woodlands Metro Center Municipal Utility District No. 60 is Spring (Montgomery County Municipal Utility District No. 60 is Spring (Montgomery County Municipal Utility District No. 60 is Spring (Montgomery County Municipal Utility District No. 60 is Spring (Montgomery County Municipal Utility District No. 60 is Spring (Montgomery County Municipal Utility District No. 60 is Spring (Montgomery County District No. 60 is Spring (Montgomery	Other dis Municipal istrict. The reek which ition for Coler collection to their conct petition back Sakolos	tricts served by Utility District Ne nearest major flows into the ensent, the distent, and storm was truction.	ne district is y these plar los. 6, 7, 36, or drainage San Jacinto	s served by nts are The 39, 40, 46, facility for River and
Woodlands Municipal Utility District No. 2, Montgomery County 47, 67, and The Woodlands Metro Center Municipal Utility District No. 60 is Spring (Montgomery County Municipal Utility District No. 60 is Spring (Montgomery County Municipal Utility District No. 60 is Spring (Montgomery County Municipal Utility District No. 60 is Spring (Montgomery County Municipal Utility District No. 60 is Spring (Montgomery County Municipal Utility District No. 60 is Spring (Montgomery County Montgomery County No. 60 is Spring (Montgomery County Montgomery County No. 60 is Spring (Montgomery County Montgomery County M	Other dis Municipal istrict. The creek which ition for Colection to their conct petition back Sakolos n	tricts served by Utility District Ne nearest major flows into the ensent, the distent, and storm was truction.	ne district is y these plar los. 6, 7, 36, or drainage San Jacinto	s served by nts are The 39, 40, 46, facility for River and
Woodlands Municipal Utility District No. 2, Montgomery County 47, 67, and The Woodlands Metro Center Municipal Utility D Montgomery County Municipal Utility District No. 60 is Spring of finally into Lake Houston. Potable water is provided by the district. By executing the Pet that all plans for the construction of water conveyance, wastewar within the district must be approved by the City of Houston prior The Utility District Review Committee recommends that the subje Attachments cc: Marty Stein Marlene Gafrick Jeff Taylor Dan Krueger Ja Bill Zrioka Waynette Chan Deborah McAbee Gary Norma	Other dis Municipal istrict. The creek which ition for Colection to their conct petition back Sakolos n	tricts served by Utility District Ne nearest major flows into the ensent, the distent, and storm was truction.	ne district is y these plar los. 6, 7, 36, or drainage San Jacinto	s served by nts are The 39, 40, 46, facility for River and
Woodlands Municipal Utility District No. 2, Montgomery County 47, 67, and The Woodlands Metro Center Municipal Utility District No. 60 is Spring of Montgomery County Municipal Utility District No. 60 is Spring of Finally into Lake Houston. Potable water is provided by the district. By executing the Pet that all plans for the construction of water conveyance, wastewar within the district must be approved by the City of Houston prior The Utility District Review Committee recommends that the subject Attachments cc: Marty Stein Marlene Gafrick Jeff Taylor Dan Krueger James Bill Zrioka Waynette Chan Deborah McAbee Gary Normal	Other dis Municipal istrict. The creek which ition for Colection to their conct petition back Sakolos n	tricts served by Utility District Ne nearest major flows into the ensent, the distention, and storm wastruction. The approved services was the ensent of th	ne district is y these plar los. 6, 7, 36, or drainage San Jacinto	s served by nts are The 39, 40, 46, facility for no River and nowledged on systems
Woodlands Municipal Utility District No. 2, Montgomery County 47, 67, and The Woodlands Metro Center Municipal Utility District No. 60 is Spring of Montgomery County Municipal Utility District No. 60 is Spring of finally into Lake Houston. Potable water is provided by the district. By executing the Pet that all plans for the construction of water conveyance, wastewar within the district must be approved by the City of Houston prior The Utility District Review Committee recommends that the subject Attachments cc: Marty Stein Marlene Gafrick Jeff Taylor Dan Krueger Ja Bill Zrioka Waynette Chan Deborah McAbee Gary Norma REQUIRED AUTHORIZATION A Director Other Authorization:	Other dis Municipal istrict. The creek which ition for Colection to their conct petition back Sakolos n	tricts served by Utility District Ne nearest major flows into the ensent, the distention, and storm wastruction. The approved services was the ensent of th	ne district is y these plar los. 6, 7, 36, or drainage San Jacinto rict has ackrater collection	s served by nts are The 39, 40, 46, facility for no River and nowledged on systems
Woodlands Municipal Utility District No. 2, Montgomery County 47, 67, and The Woodlands Metro Center Municipal Utility District No. 60 is Spring of Montgomery County Municipal Utility District No. 60 is Spring of finally into Lake Houston. Potable water is provided by the district. By executing the Pet that all plans for the construction of water conveyance, wastewar within the district must be approved by the City of Houston prior The Utility District Review Committee recommends that the subje Attachments cc: Marty Stein Marlene Gafrick Jeff Taylor Dan Krueger Ja Bill Zrioka Waynette Chan Deborah McAbee Gary Norma	Other dis Municipal istrict. The creek which ition for Colection to their conct petition back Sakolos n	tricts served by Utility District Ne nearest major flows into the ensent, the distention, and storm wastruction. The approved services was the ensent of th	ne district is y these plar los. 6, 7, 36, or drainage San Jacinto rict has ackrater collection	s served by nts are The 39, 40, 46, facility for no River and nowledged on systems







Department of Public Works and Engineering Water District Consent Application Form

Application	on Accepted as Complete (to be completed b	T DW &E)	
Applicatio	on is hereby made for consent of the City of contgomery County Mud No.60 under the	CII.	
A 44 a 2000 a 2000	W. 1. 1. 2. 2.		for the District
a	Michael G. Page, Schwartz, Page & Ha	<u>rding, L.L.P.</u>	
	1300 Post Oak Boulevard, Suite 1400, Houston	Zip: <u>77056</u>	Phone: 713-623-4531
	Calvin Ladner, LJA Engineering & Sur	veying, Inc.	
j	2929 Briarpark Drive, Suite 500, Houston	Zip: <u>77042-3703</u>	Phone: <u>713-953-5200</u>
Owners:	<u> William E. Dalton, Jr., Grogan's Forest,</u>		1 Helio. <u>/13 933-3200</u>
Address: 1	(If more than one owner, attach additional pa	Zip: <u>77040</u> ge. List all owners of property with	Phone: 713-553-4465
INSIDE CIT Survey <u>Jame</u> Geographic	TY ☐ OUTSIDE CITY ☑	CATION NAME OF COUNTY (S) MOI Abstract A-536	
North of: Sp	oring Creek		
	ate Highway 242	East of: <u>Branch Crossing I</u> West of: <u>Six Pines Drive</u>	<u>Drive</u>
	water DIS ge of District: 1,940.5186 at Breakdown (Percentage) for tract bein	ETRICT DATA Existing Plus Proposed Laing considered for annexation	nd <u>1,950.4526</u> ✓
	y Residential 100%		
Commercial 9		Multi-Family Residential 0	<u> </u>
Sewage Treat	rated by the District will be served by a: Doment Plant Name: The Woodlands Wastey	Institutional <u>0%</u> District Plant Region water Treatment Plant No. 1	al Plant 🔀
NPDES/TPDI	ES Permit No: <u>TX0054186</u>	TCEQ Permit No: <u>11401-0</u>	<u>1</u>





Department of Public Works and Engineering Water District Consent Application Form

Existing	Capacity	(MGD):	<u>7.8</u>
----------	----------	--------	------------

Ultimate Capacity (MGD): 7.8

Size of treatment plant site: 10.5 Acres square feet/acres.

If the treatment plant is to serve the District only, indicate the permitted capacity of the plant: N/A MGD.

If the treatment plant is to serve other Districts or properties (i.e. regional), please indicate total permitted capacity of the plant. List all Districts served, or to be served, within the plant and their allotted capacities

(If more than two Districts - attach additional page):

Total permitted capacity: 14.9

MGD of (Regional Plant).

Name of District: The Woodlands MUD # 2

MGD Capacity Allocation <u>0.091 MGD</u>

or property owner(s)

Name of District: Montgomery County MUD #6

MGD Capacity Allocation 1.184 MGD

Water Treatment Plant Name: Water Treatment Plan No. 1

Water Treatment Plant Address: 11439 Slash Pine, The Woodlands

Well Permit No: N/A

Existing Capacity:

Well(s): <u>28,500</u> **GPM**

Booster Pump(s): <u>29,900</u> **GPM**

Tank(s): 13.5 MG

Ultimate Capacity:

Well(s): 30,611 **GPM** Booster Pump(s): <u>34,300</u>

Tank(s): 18.0 MG

Size of Treatment Plant Site: 2.417 Acres

square feet/acres.

GPM

Comments or Additional Information:

Rev. 6/2006

ADDENDUM TO WATER DISTRICT CONSENT APPLICATION FORM

Date:

May 3, 2007

District:

Montgomery County Municipal Utility District No. 60

Application: Consent to the addition of 9.934 acres

LOCATION

Survey	F.D. May	Abstract	<u>A-388</u>
	Caddo Allen		<u>A-45</u>
	William H. Harrison		<u>A-257</u>
	Montgomery County School Land		<u>A-666</u>
	William White		<u>A-592</u>
	Henry Dunman		<u>A-163</u>
	A. Smith		<u>A-499</u>
	John Taylor		A-547

WATER DISTRICT DATA

Total Acreage of Prior Consents Not Annexed to Date: 120.4611 Acres

Sewage Treatment Plant Name: The Woodlands Wastewater Treatment Plant No. 2

Sewage Treatment Plant Address: 5402 Research Forest Drive, The Woodlands

N.P.D.E.S. Permit No.: <u>TX0091715</u> T.D.W.R. Permit No.: <u>12597-01</u>

Existing Capacity: 6.2MGD Ultimate Capacity: 7.6 MGD

Size of Treatment Plant Site: 24.50 Acres

Sewage Treatment Plant Name: The Woodlands Wastewater Treatment Plant No. 3

Sewage Treatment Plant Address: 555 Trade Center Parkway, Conroe

N.P.D.E.S. Permit No.: <u>TX0063461</u> T.D.W.R. Permit No.: 11658-001

Existing Capacity: <u>0.900 MGD</u> Ultimate Capacity: <u>0.900 MGD</u>

Size of Treatment Plant: 3.69 Acres

NAME OF DISTRICT OR PROPERTY OWNER(S)	MGD CAPACITY ALLOCATION
Montgomery County MUD #7	1.339 MGD
Montgomery County MUD # 36	0.693 MGD
Montgomery County MUD # 39	0.698 MGD
Montgomery County MUD # 40	0.836 MGD
Montgomery County MUD # 46	2.503 MGD
Montgomery County MUD # 47	2.632 MGD
Montgomery County MUD # 60	1.421 MGD
Montgomery County MUD # 67	1.044 MGD
The Woodlands Metro Center MUD	2.139 MGD

Water Treatment Plant Name: Water Plant No. 2

Water Treatment Plant Address: 6140 Shadow Bend Place, The Woodlands

Well Permit No: N/A

Water Treatment Plant Name: Water Plant No. 3

Water Treatment Plant Address: 6698 Alden Bridge Road, The Woodlands

Well Permit No: N/A

Size of Treatment Plant Site: Water Plant No. 2: 3.45 Acres

Water Plant No. 3: 4.688 Acres

Can Control of the Co				
TO: Mayor via City Secretary REQUEST FOR COUNCI				
SUBJECT: Petition for the City's consent to the addition of the	* *			
	44 acres of		Page	Agenda Item
repealing Ordinance 2006-383 (Key Map No. 328 D,G,H & 329N,E)	ıa	#	1 of <u>1</u>	#
(1) map (101 020 B,0,11 & 32514,E)				196
FROM (Department or other point of origin):	Orinia		<u> </u>	
•	i .	ation Date	Agenda	Date **
Department of Public Works and Engineering	5.	-30-07	JUL	0 3 2007
DIRECTOR'S SIGNATURE	Counc	il District affe	1	
mulus/hut 52202	Counc	District and "ET		
Michael S. Marcotte, P.E., DEE		E1.	J	
For additional information contact:	Date ar	nd identificati	on of prior	outhii
lun Chang D.C. As	Counci	l action:	on or prior	authorizing
Jun Chang, P.E. Senior Assistant Director Phone: (713) 837-0433		nce No. 2006	383: Anril '	26 2006
Senior Assistant Director Phone: (713) 837-0433		2000	ooo, April 2	20, 2006
RECOMMENDATION: (Summary) The netition for the addition of 107 844				
The petition for the addition of 107.944 acres of land to Northwest Harepealing Ordinance 2006-383 be approved.	arris County	/ Municipal Util	ity District N	lo. 15 and
Amount of Funding:		*		io and
NONE REQUIRED			F & A Bu	ıdget:
SOURCE OF FUNDING: [] General Fund [] Gra				
[] General Fund [] Gra	ant Fund	[] Enterp	rise Fund	
[] Other (Specify)				
SPECIFIC EXPLANATION:				
The City of Houston consented to the creation of 107.944 acres	s of land ac	Harris Count.	84	
No. 475 by Ordinance 2006-383 on April 26, 2006. The landor economically beneficial to proceed with the annexation of such	wner of the	name County	Municipal U	Itility District
economically beneficial to proceed with the annexation of such District No. 15, rather than proceed with the creation of propes	land to No	rthwest Harris	Country M	ined it to be
District No. 15, rather than proceed with the creation of propose Therefore, the landowner has petitioned the City to repeal the	ed Harris Co	ounty Municing	County Mur	ncipal Utility
Therefore, the landowner has petitioned the City to repeal the County Municipal Utility District No. 475, and consent to the ad-	e ordinance	Consenting t	n the creati	irict No. 4/5.
County Municipal Utility District No. 475, and consent to the ad city's extraterritorial jurisdiction, to Northwest Harris County Mu	dition of the	at 107.944 acre	s of land lo	on or marris
city's extraterritorial jurisdiction, to Northwest Harris County Mu	ınicipal Utili	ty District No.	15.	cated in the
The Utility District Review Committee has avaluated to				
The Utility District Review Committee has evaluated the appli- treatment, potable water distribution, storm water conveyance, a	cation with and other pu	respect to wa blic services	stewater co	llection and
Northwest Harris County Municipal Halle By				
Northwest Harris County Municipal Utility District No. 15 is Boudreaux Road, Telge, and State Highway 249. The District de 534.637 acres, to the district. The district is	located in t	the vicinity of	Spring Cvr	oress Road.
534.637 acres, to the district. The district de	sires to add	107.944 acres	, thus vieldi	ng a total of

Northwest Harris County Municipal Utility District No. 15 is located in the vicinity of Spring Cypress Road, Boudreaux Road, Telge, and State Highway 249. The District desires to add 107.944 acres, thus yielding a total of 534.637 acres, to the district. The district is served by the Northpointe Regional Wastewater Treatment Plant. Other districts served by this plant are Northwest Harris County Municipal Utility District No. 5, Harris County Municipal Utility District No. 280 and Harris County Municipal Utility District No. 281. The nearest major drainage facility for Northwest Harris County Municipal Utility District No. 15 is Pillot Gulley which flows into Cypress Creek then to Spring Creek and finally into the Houston Ship Channel.

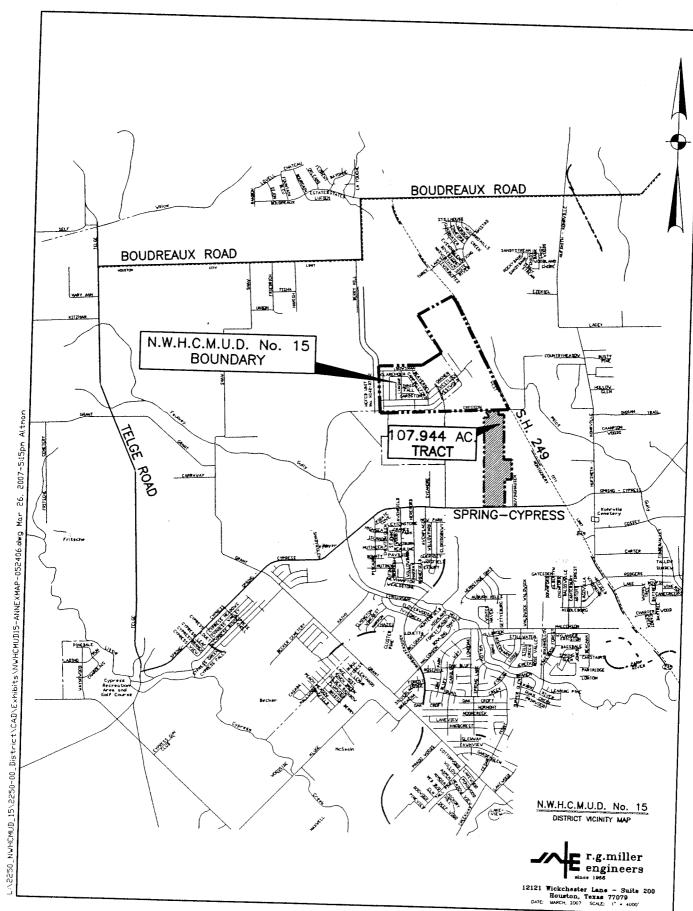
Potable water is provided by the district. By executing the Petition for Consent, the district has acknowledged that all plans for the construction of water conveyance, wastewater collection, and storm water collection systems within the district must be approved by the City of Houston prior to their construction.

The Utility District Review Committee recommends that the subject petition be approved.

Attachments

cc: Marty Stein Marlene Gafrick Jeff Taylor Dan Krueger Jack Sakolosky Bill Zrioka Waynette Chan Deborah McAbee Gary Norman

F & A Director	REQUIRED AUTHORIZATION	20JZC279	
I & A Director	Other Authorization: Andrew F. Icken Deputy Director Planning & Development Services Div.	Other Authorization:	







Department of Public Works and Engineering Water District Consent Application Form

Application Accepted as Complete (to be completed by	PW&E)	4/16/0720
Application is hereby made for consent of the City of acres to NW Harris County MUD No. 15 under the pr	Houston to the Corac	otion/Maddid C10704
Attorney: Schwartz, Page & Harding, L.L.P.		
Address: 1300 Post Oak Blvd., Suite 1400 Houston, Texas	Zip: <u>77056</u>	Phone: 713-623-4531
Engineer: R.G. Miller Engineers, Inc.		
Address: 12121 Wickchester Lane, Suite 200 Houston, Texas	Zip: <u>77079</u>	Phone: 713-461-9600
Owners: Spring Cypress Investments		
Address: 15140 Southwest Freeway, Sugar Land, Texas	Zip: <u>77478</u>	Phone: <u>281-313-7000</u>
(If more than one owner, attach additional pag		erty within the District)
INSIDE CITY OUTSIDE CITY Survey William Perkins	ATION NAME OF COUNTY (Abstract <u>621</u>	(S) <u>Harris</u>
Geographic Location: List only major streets, bayous or	r creeks:	
North of: Spring Cypress Road	East of: Telge	
South of: Boudreaux Road	West of: <u>SH 249</u>	
WATER DIST	TRICT DATA Existing Plus Propo	and I and 524 627
Development Breakdown (Percentage) for tract bein		
Single Family Residential 90%		
Commercial 10% Industrial	Multi-Family Reside	ential
Sewage generated by the District will be served by a : D.		Regional Plant 🔀
Sewage Treatment Plant Name: Northpointe Regional W		
VPDES/TPDES Permit No: 11939-001	TCEQ Permit No: T	
		210010100
ev 6/2006		

eller alern - ddifficialities prograficialities (2000), pagagain, taken kommen en					
			٠		



Rev. 6/2006

CITY OF HOUSTON



Department of Public Works and Engineering Water District Consent Application Form

Eviati C		
Existing Capacity (MGD): 1.56	Ultimate Capacity (MGD): 2.50	
Size of treatment plant site: 6.41 square feet/acre	<u>s.</u>	
If the treatment plant is to serve the District only,	indicate the permitted capacity of the mis-	
If the treatment plant is to serve other Districts or capacity of the plant. List all Districts served, or to	. •	
(If more than two Districts – attach additional page	e):	offed capacities
Total permitted capacity: 2.5	MGD of (Regional Plant).	
Name of District: <u>NW Harris Cty M.U.D.No.15</u> or property owner(s)	MGD Capacity Allocation <u>0.676</u>	
Name of District: <u>NW Harris Cty M.U.D.No.5</u>	MGD Capacity Allocation <u>0.042</u>	
Water Treatment Plant Name: <u>NWHCMUD 15 Wa</u> Water Treatment Plant Address: <u>13723 Boudreaux</u> Well Permit No: <u>3269, 7736, 6164</u>	ter Plant Road, Tomball, Texas 77377	
Existing Capacity:		Í
	Well(s): <u>2000</u>	GPM
	Booster Pump(s): 4500	GPM
	Tank(s): <u>0.549</u>	MG
Ultimate Capacity:	Well(s): <u>2000</u>	GPM
	Booster Pump(s): 6000	GPM
	Tank(s): <u>0.600</u>	MG
Size of Treatment Plant Site: 0.99		
Comments or Additional Information:	sq	uare feet/acres.
		

TO: Mayor via City Secretary	REQUEST FOR COUNCIL A	ACTION		
authorizing the transfer of tax various Tax Increment Funds p Agreements.	ropriating \$5,657,504.00 in tax made by Humble ISD and increment revenues from the ursuant to Tri-Party & Interlocal	Category # 1	Page 1 of <u>1</u>	Agenda Item #
FROM: (Department or other p Finance and Administration	oint of origin):	Origination Da June 19, 2007	ate	Agenda Date
DIRECTOR'S SIGNATURE:	Shuson	Council Districts affected:		
Julia Gee	Phone: 7-9857 Phone: 7-7828	Date and iden authorizing Co	tification of ouncil Actio	f prior on:
RECOMMENDATION: (Summar That City Council approve an ord made by Humble ISD and author Reinvestment Zone Number Ten Agreements.	inance appropriating \$5,657,504 izing the transfer of tax incremen (Lake Houston Zone) Tax Incren	.00 in tax increm t revenues from nent Fund pursu	nent revenue the Tax Inc ant to Tri-P	e payment rement arty & Interlocal
Amount of Funding: \$5,657,504			F & A Budg	et
Source of Funding:) [] Gen \$5,657,504.00 TIRZ fund 7558 (S	neral Fund[] Grant Fund[] see attached analysis)	Enterprise Fu	nd [X]Ot	her (Specify)
The appropriation of \$5,657,504.0 Humble Independent School Distr Zone) in which the jurisdiction part. As set forth in the attached spin Administrative costs; \$4,870,2 and \$762,287.94 for payment of the set	00 results from the tax increment icts for Tax Increment Reinvestmicipates. readsheet, \$25,000.00 will be trained to Humble ISD of project costs pursuant to Chap	nsferred to the (er ren (Lak General Fun	e Houston d for TIRZ
cc: Marty Stein, Agenda Directo Judy Gray Johnson, Director Anna Russell, CitySecretary Arturo Michel, City Attomey Deborah McAbee, Senior As	r, Finance & Administration rsistant City Attorney			
F&A Director:	REQUIRED MITHORIZATI			
	Other Authorization:	Other Aut	horization	2

F&A 011.A Rev. 3/94

7530-0100403-000

TIRZ SCHOOL DISTRICT INCREMENT REVENUE TAX YEAR 2006 (FY07) FROM HUMBLE ISD

Lamar Terrace 7512 East and West 7552 2 Midnown 7550	SI) and CCD paymonts Document			Or the Country of the		9
st and West	# (1)	Arrordable Housing Transfer to Fund 2409	I ransfer to General	ISDs for Educational	to the Redevelopment	
				Facilities (3)	Authorities	Payee
7550		\$	(2)		€	
	€9	N/A	(2)		A (St. George Place RA
Original					· ·	Midtown RA
Annexed						
3 Market Square 7551	↔	N/A	(2)	6		
Original				9	· ·	Special Pay Instruction #1
4 Village Enclave 7552	e					***************************************
Orioinal	+	-	(4)	•	φ,	
Annexed						
5 Memorial Heights 7553		NIV	(3)			
	es.	Y/N			€9	Memorial Heights RA
7555	6	N/A	49		€9	No Payment
Original	1	N/A	(2)	the same of the sa		OST/bimodo DA
Annexed						
7556						
9 South Post Oak 7557		N/A	(2)		69	Gulfoate DA
		N/A	(2)		\$	Caringate Caring
	5,657,504.00	N/A	\$ 25,000.00 (2)	\$ 4.870.216.06		South Post Oak RA
Annexed	\$ 5,204,903.68			0000140001		762,287.94 Special Pay instructions #2
7559	452,600.32					
	1	N/A	\$			
Aidine ISD			(2)			Special Pay instructions #3
Spring ISU				N/A		
7560			(5)			
7561	6	N/A	(2)	ьэ.	3	City Park RA
7562	9 6		(2)	\$,	Old Sixth Ward BA
7563	9		(2)	8	ţ	Fourth Ward RA
7564		A/A	(2)	\$,	East Downtown DA
7505		N/A	(2)	€9		The contract of the contract o
7566	N.A.				N/A	ODIOWII DA
7567		N/A	*	₩		Special Box Section 1
20 Southwest Houston 7568	V)IV	N/A	(2)	8	,	Upper Kirby RA
	V/2-				N/A	D1 (2) 10 10 10 10 10 10 10 10 10 10 10 10 10
7570	N/A				N/A	
Total	2 657 504 00				N/A	
		\$	25,000.00	4,870,216.06 \$		

The table sets forth several requested appropriations: a) recently deposited tax increments received by the City from Humble ISD.

The table also sets forth several requested expenditures: a) transfers into Fund 2409 for the one-third affordable housing set-aside; b) payments to ISDs for educational facilities; c) transfer amounts into the General Fund for costs associated with the administration of the zones; and d) payments to the various redevelopment authorities, or for direct TIRZ project costs.

Special Pay Instructions #1 Payment to HHFC for Rice Hotel Payment to Main Street/Market Square RA

Special Pay Instructions #2 Retain in fund to pay developer and TIRZ admin costs.

Held in escrow with #11-Greenspoint RA

Special Pay Instructions #3

Educ. Facilities - Aldine ISD

Increment Revenue

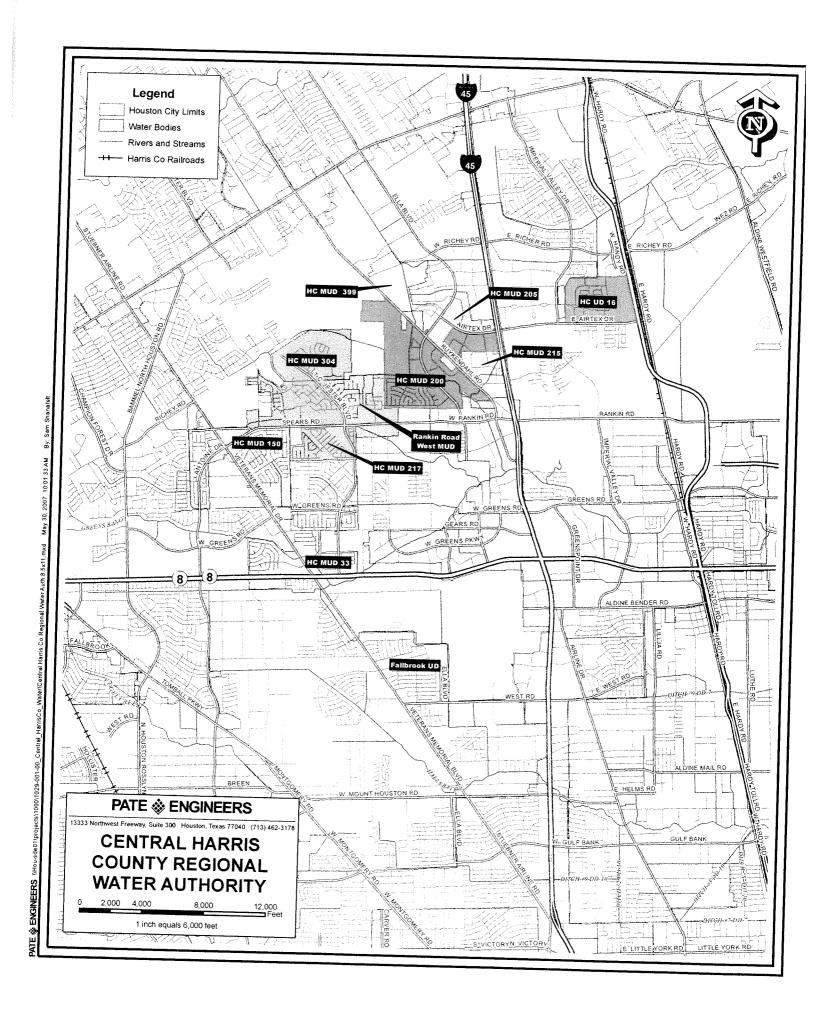
Total Payment to Greater Greenspoint RA

4,870,216.06

ISD Pay Instructions
Aldine ISD (Held in escrow)
Payment to Houston ISD
Payment to Humble ISD

- 1) ISD = Independent School District and CCD = Community College District
- 2) Per the Houston, Humble, Adding and Spring ISD Interlocal Agreements, there is a \$25,000 maximum for administrative fees.
 3) Educational Facilities revenues are set-aside per the Houston ISD and Humble ISD Interlocal Agreements in which the increment is paid to the ISDs for construction of educational facilities inside or outside the zones.
 4) All Houston ISD payment minus set-aside for affordable housing is returned for payments for Westside High School.

	*T'O: Mayor via City Secretar SUBJECT:	y REQUEST FOR COL	INCIL A	CTION				
	An Ordinance amending th creation of Central Harris Co.	e conditions of consent f unty Regional Water Authori	or the ty.	Category #	Page 1 of 1	Agenda Item #		
	FROM (Department or other poir	nt of origin):	Origina	ation Date	Aganda	3/		
	Department of Public Works an	Agen				enda Date		
	DIRECTOR'S SIGNATURE	a Engineering				L U 3 2007		
NA.			Council District affected:					
10 10	Michael S. Marcotte, P.E., DFE,	Director	ALL					
	or additional information contact: Jun Chang Phone: 837-0433		Date and identification of prior authorizing					
		10. 007-0400	Council action: May 17, 2006; Ordinance 2006-488					
	RECOMMENDATION: (Summary					00-488		
-	It is recommended that City Council approve the amendment of Ordinance 2006-488.							
	NO FUNDS REQUIRED F & A Budget:							
-								
	SOURCE OF FUNDING: []	General Fund [] Grant	Fund	[] [=4				
	[] Other (Specify)	i joinn	i uiiu	[] Enterp	rise Fund			
	SPECIFIC EXPLANATION:							
	(the "Authority") on May 17, 2006 needs and facilitate compliance requirements for areas within its Supply Contract whereby the Authority payment of \$3,521,445 for the Authority is comprised of Har 399 as well as Harris County Utility District ("member districts"). These of Houston's consent. Through this proposed ordinance of the automatic addition of land to the district. Currently this process take followed by City Council approval or the automatic addition of the consent.	boundaries. The City of Houst nority will secure 2.12 million galle thority's pro rata share of the Noorata share of untreated or raw wirds County Municipal Utility District No. 16, Fallbrook Utility e member districts may annex acceptange the Authority is seeking the Authority once City Council has es two steps: Approval by City Council for the annexation by the Authority.	con and cons per continuous per cont	the Authority Ithe Authority Ithe Authority Ithey of water frow Vater Purifications, 150, 200, 200, 200, 200, 200, 200, 200, 2	groundwatenave entered on Plant are 205, 215, 2 ad West Muboundaries of effort by of the land land by the me	er conversion ed into Water upon making and distribution ed. 17, 304, and unicipal Utility with the City allowing for by a member ember district		
	The amendment will eliminate duplication of effort involved in presenting the annexation twice to City Council. The Department of Public Works and Engineering recommends approval of the amendment to Ordinance 2006-488.							
艺	ÁFI:JC:VO				X.			
F	& A Director	REQUIRED AUTHORIZAT	[ION	20JZC286 /				
. (x Y DIIGCIOL	Other Authorization:			ı r Authoriza	ation:		
		1 41.	" >					
		Andrew F. Icken						
		Deputy Director						
& A	011.A REV. 12/94	Planning & Development S	ervices	Div.				



TO: Mayor via City Secretary

REQUEST FOR COUNCIL ACTION

SUBJECT:					R
SUBJECT:			Category	Page	Agenda Item
Approve contract with Grote Consu	lting for employee relations tra	aining	# 9	1 of	#
FROM (Department or other poi	nt of origin):	Origina	i ation Date	Agenda D	
Human Resources			129/07		ate 0 3 200 7
DIRECTOR'S SIGNATURE:		Counci	l District affe		
M CCAldenige		All	. District and	ctea;	
For additional information conta Candy Clarke Aldridge Pho	ne: (713) 837-9333	Journell	action:	ion of prior a	uthorizing
RECOMMENDATION: (Summary			Motion 12/		
Approve a contract with Grote Cothe Grote intellectual property in the departments.	nsulting Corporation to trai raining and implementing a	n and o Discip	ertify trainer line Without	s and to acqu Punishment	uire the rights to use policy within city
Amount of Funding: Maximum contract amount \$73,50 (initial allocation \$63,400)	00			F &	A Budget: Westerle
Water and Sewer System Operaticapita basis) SPECIFIC EXPLANATION: On No Department Directors to develop por	vember 15, 2006, Mayor Wh	ite issu	ed Executive	Order 3-7 en	Couraging
Department Directors to develop por Punishment program. This program create employee commitment for impactions. It is founded on the use of a performance choices. Positive disciplersonal, respectful and non-threate	proved performance while elements to be proved performance while elements positive and corrective coardine offers tools for managers.	s a perf iminatir	ormance mar og the reliance	pased on the lagement pro e on some pu	Discipline Without gram that seeks to nitive discipline
This contract provides for certification and departments on this program. The addition the city acquires a royalty-free the training materials provided. Mr. Cupdates on the state of practice of the on developing a policy of Discipline V Mr. Grote as requested by the Human	ee, nonexclusive and irrevoc Grote will also conduct a policis is program in other organizat	able lice cies and ions an	ense to use, i d procedure r d will provide	Train the Tra modify, reprod eview class the lessons lear	iner Program. In duce, and derive all nat will provide
Two city departments have previously have implemented versions of this profrom these two departments.	/ contracted will be a				PWE in 2002) and gnated trainers
The cost of this program will be share	d among all departments				
	REQUIRED AUTHORI	ZATION			1100
F & A Director:	Other Authorization:			ther Authoria	TON

TO: Mayor via City Secretary	REQUEST FOR COUNCIL A	CTION		
SUBJECT:			T	-
Application for the Marshal Area (M.A.R.S. II)	a Response Service II	Category # 1	Page	Agenda Item
FROM: (Department or other poil Houston Police Department	nt of origin):	Origination I	1 of <u>1</u>	# 3
		June 22, 2		Agenda Date
DIRECTOR'S SIGNATURE: Harold L. Hurtt, Chief of Police	HUHH	Council Dist		
For additional information contact	the least A. 5		All	
	Deputy Director 7(13) 308-1700	Date and ide Council Action	ntification of on:	prior authorizing
	og the Marchal Area Day	ervice II (M.A.F	R.S. II) gran	t application and
Amount of Funding:	Bureau of		E S A D .	_
	Justice Assistance		F & A Budg	et:
	\$733,720.00		16	LC
SOURCE OF FUNDING: []	General Fund [XX] Grant Fu	ınd []E	<u> </u>	
[] Other (Specify)	[say orange	and [] Er	iterprise Fun	d
SPECIFIC EXPLANATION:				
OF LOW TO EXPERINATION:				
Council approval is requested for the (M.A.R.S. II) through the Bureau of Juliand ten officers. This grant will expand the current M.A. reducing citizen fear and gaining public hot spots with traffic, and both state at to target wanted suspects for violent of that are plagued by crime and disorder.	R.S. II program, which is designed to a ic support. This program targets all and local warrant enforcement units.	ply for the Mars used to pay ove reduce crime and areas of the city These units work	rume salaries d disorder, whi by saturating with the U.S.	for two sergeants le simultaneously streets in known Marshal Service
cc: Arturo Michel, City Attorney Marty Stein, Agenda Director Anna Russell, City Secretary				
F&A Director:				
I WA DIRECTOR:	Other Authorization:	Other Au	thorization	

REQUEST FOR COUNCIL ACTION

HCD07-154

	ITOP		, 4
idment to the 2006	Category	Page	Agenda Ite
the 32nd Community	#	1 of 2	# #
			74
Origin	ation Date	Agenda	Date
		1	
May	25, 2007	ال	IL 0 3 2007
Counc	il District aff	ected:	
/ 1.	ALL		
Date a	nd identificat	ion of a d	
Counci	l action:	ion of buo	r authorizing
June 14	, 2006; Ord.	#2006-628·	January 3
1 2007, C	ra. #2007-21		
g \$750,000 from Na Win	d Annual Pl	an Budgets	for the 32n
r/sewer tans for now ain	amily Housin	g Rehabilit	ation to Publi
recover taps for new Sin	gle-ramily res	idences in	Houston Hop
		EQA D	
		FAA BUQ	get:
	-	141	4 L_
[] Grant Fund	[]	Enterpris	e Fund
		• ,	
ecause funds in the amounto add a new category, with the Citizen Particip	unt of \$750,00 Water/Sewel ation Plan, re by City Coun	00 are here Lines, und esidents ha	by reallocated der the Public ave thirty (30)
recommended this iten	on June 1	3, 2007.	Approval is
		3	
		$s^{i \sqrt{2}}$	
	¥ ***		
THORIZATION			
ion:	Other Auth	Orization	
	Date ar Counci June 14 2007; O the 2006 Consolidate \$ \$750,000 from Multi-F r/sewer taps for new sing [] Grant Fund (HCDD) is requesting all HUD regulations, the Cit leted; (3) a change in the more than twenty-five (25 f an activity. Ecause funds in the amount of add a new category, with the Citizen Particip before it is approved to add a new category, with the Citizen Particip before it is approved to add, one of e eligibility of the water	dement to the 2006 the 32nd Community # Origination Date	THORIZATION Origination Date May 25, 2007

PUBLIC NOTICE

The City of Houston's Housing and Community Development Department (HCDD) is proposing to amend 2006 Consolidated Annual Plan. The amendment will cover the 2006 program year of the **Community Development Block Grant (CDBG)**. HCDD proposes the reallocation of the following amounts and expanding the scope of activities in the manner indicated below:

The 2006 Consolidated Annual Plan (CDBG Grant) is amended as follows:

Required Action	<u>Project</u>	Original Council <u>District</u>	Scope of Work	<u>Cost</u>
Decrease	Multi-family (14B-6HA5)	All	Acquisition/Rehab	(750,000)
Increase	Neighborhood Facilities Improvements (n/a)	All	Install On-Call Water and Sewer Service Connections in the Houston Hope Areas	750,000

The public has thirty days (30 days) to comment on this proposed amendment to the 2006 Consolidated Annual Plan. The thirty-day period extends from Tuesday 22, 2007 through Thursday, June 21, 2007. Following the citizen review period the amendment must be presented to City Council for approval. For additional information, please contact **Brenda Scott** at (713) 868-8484 regarding amendments to the Plan. You may also access the department's Website at www.houstonhousing.org for information.

REQUEST FOR COUNCIL ACTION

To: Mayor via City Secretary			· · · · · · · · · · · · · · · · · · ·		R
Subject: Establishment of an online adult sports for the Houston Parks a	e registration and fee collection sys and Recreation Department	stem for	Category #	Page 1 of 1	Agenda Item
FROM (Department or other point	of origin):	Origin	nation Date:	Agenda Date	
Houston Parks and Recreation Department	artment 		ne 28, 2007	JUL 0 3	2007
DIRECTOR'S SIGNATURE: Joe Turner, Director		Counc	cil District(s) a		2001
for Turner					
For additional information	Doug Earle, 713-845-8075 Dan Pederson, 713-845-1248	Date a	nd Identificati il Action:	on of prior auth	norizing
RECOMMENDATION: (Summary):					
Approve a contract for the establishm Houston Parks and Recreation Department of Funding: \$24,500 Get	nent of online registration and fee or rtment with The Active Network, In eneral Fund 1000 (plus a percent	G.		es and training for	
SPECIFIC EXPLANATION:					
and online registration system for tear the only vendor to meet HPARD's requirements or did not respond to restrict the Active Network, Inc. will provide the section of online hands it.	quests for further information.	vendors,	Aporia Solution	ns and C9R, did	not meet
 Program the system for page 1 	for activity registration and paymer use and multi-application capabilition ayment of registration fees by use ting capabilities for revenue and fe	es of the re	egistration prog	gram	
Houston Parks and Recreation Depart sports activity for City sports fields. Wor time savings and convenience in egistration process with an online syproposed system will allow HPARD to which will increase participation in leag	ment (HPARD) is responsible for the vith a growing population, increase paying required fees, HPARD revisem. The online registration system.	he registrated compe	ation and sched tition, demand the importance	for accuracy, ar of modernizing	nd the need its curren
he vendor will collect customer registr ccount. Vendor will charge \$5.00 per f \$7,000 per year (based on current 1,	ration fees though its website, reta team reservation to be deducted fi 400 teams at \$5.00 each).	in its fee o om fees p	of 3.5% and depotations	oosit the balance ers in an estima	e in the City ted amoun
The Quality of Life Committee reviewer		icil consid	eration on June	28, 2007	
	DECUMPED ANTHOR				
&A Director:	REQUIRED AUTHORIZAT Other Authorization:	ION	O45 - 4 - 11		
	/ GGIOTIZALION		Other Authori	zation:	

TO: Mayor via City Secretary REQUEST FOR COUNCIL ACTION SUBJECT: Purchase and Sale Agreement between 5803 Richmond Ltd. (Seller) and the City of Houston (Purchaser) for the purchase of **Page** Agenda Item 2.2635 acre (approximately 98,598 square feet), more or less, tract of 1 of 1 land consisting of Lots 16, 51,52, 53, 54 and the east 60 feet of Lot 15, Westheimer Gardens, for the Houston Police Department. WBS No. G-000120-0001-4 FROM (Department or other point of origin): **Origination Date** Building Services Department **Agenda Date** 6/28/07 JUL 0 3 2007 DIRECTOR'S SIGNATURE: Council District(s) affected: C Issa Z. Dadoush, P.E. For additional information contact: Date and identification of prior authorizing Jacquelyn L. Nisby 713-247-1814 Council action: **RECOMMENDATION:** Approve an ordinance authorizing the appropriation of \$4,172,500.00 from Commercial Paper Series E and approving a Purchase and Sale Agreement between 5803 Richmond Ltd. (Seller) and the City of Houston (Purchaser) for the purchase of land at 5800 Richmond Avenue for the location of the District 18 Headquarters of the Houston Police Department. Amount and Source Of Funding: F&A Budget; \$4,172,500.00 Commercial Paper Series E SPECIFIC EXPLANATION: Police District 18 has been established to provide services to a large area of southwest Houston. The headquarters for this district will be located on the subject tract of land at 5800 Richmond Avenue. The City of Houston desires to purchase all of that certain 2.2635 acre (approximately 98,598 square feet), more or less, tract of land consisting of Lots 16, 51, 52, 53, 54 and the east 60 feet of Lot 15, Westheimer Gardens, according to the plat thereof recorded at Volume 24, Page 8, Map Records of Harris Therefore, the Building Services Department recommends that City Council approve and authorize a Purchase and Sale Agreement with 5803 Richmond Ltd., a Texas limited partnership, to purchase the above-described tract of land at a purchase price of \$4,150,000.00 plus additional expenses of \$22,500.00. Purchase Price \$4,150,000.00 **Engineering Inspection** 10,000.00 Survey 4,500.00 Appraisal 3,500.00 **Environmental Studies** 2,500.00 Closing Costs 2,000.00 TOTAL \$4,172,500.00 IZD:BC:JLN:ddc Marty Stein, Jacquelyn L. Nisby, Anna Russell REQUIRED AUTHORIZATION CUIC ID# 25 BC 02 **Building Services Department: Houston Police Department**

Director, Real Estate Division

Harold L. Hurtt

Chief

F &A 011.A Rev. 3/940

Forest R. Christy, Jr.

`i`O:	Mayor via City Secretary	REQUEST	FOR COUNCIL ACTION		
and	BJECT: Developer Participation Contra mmunity Development Corporation for to distorm sewer lines. 200800-00K8-4/ R-000800-00K8-4/ M-00	ne constructi	ion of water, sanitary sewer	Page 1 of <u>2</u>	Agenda Item #
FR	OM: (Department or other point of ori partment of Public Works & Engineering	igin)	Origination Date: 5/31/07	Agenda [JUL	Date: . 0 3 2007
N/	actor's Signature: Mul Muts2303 hael S. Marcotte, P.E. DEE		Council District affected:		2007
Jun	additional information contact: Chang, P.E. (Chang, P.E. (Specification))		Date and identification of action:	prior auth	orizing Council
1	ommendation: (Summary) Tove a Developer Participation Contract appropriate funds.	between the	City and Builders Communit	y Developn	nent Corporation
Amo	sunt & Source of Funding: \$233,22 \$300,00 \$533,22	3 . 37 Wate 00.00 Drain	r & Sewer System Cons. Co age Improvement CPaper Se Appropriation	onst. Funderies F Fun	t No.8500 d No. 4030
Spec	ific Explanation:				17/2/
Coun enter	e IV of Chapter 47 of the Code of Ordinicipation in the cost of the construction cil amended Chapter 47 by approving solution a cost-sharing agreement under what is necessary to serve the develop	Section 47-1	64 of the Code, providing for	per. In Jai the City ai	nuary, 2001, City and a developer to

the mains necessary to serve the development (water and wastewater) and dedicates them to the City in exchange for 70% reimbursement of the construction cost and 100% of the design cost. The Ordinance also provides for the City to reimburse the developer 100% of the cost to design and construct storm water mains and appurtenances, up to a maximum of \$3,000.00 per lot, if the homes qualify as affordable housing (sell for less than the median price of a house in Houston). The Ordinance further allows the City to pay interest costs incurred by the developer. The developer will be reimbursed after 25% of the residences have been built. The developer has eighteen (18) months from the date of the contract to begin construction and three (3) years from the beginning of construction to complete the number of houses necessary for reimbursement. As of February, 2005, all 70% Developer Participation Contracts contain specific provisions to ensure that the projects will facilitate development of single-family, owner-occupied residences.

Builders Community Development Corporation proposes to construct approximately 3,466 linear feet of water line, 605 linear feet of sanitary sewer line and 2,573 linear feet of storm sewer line to serve the 100-lot subdivision, Leland Woods - Section 2. The maximum amounts to be reimbursed are as follows:

Betand woods - Section 2. The ma	ximum amounts to be reimbursed a	are as follows:
REQUIRED AUTHORIZATION:	20JZC118	
F&A Budget:	Other Authorization:	Other Authorization:

Andrew F. Icken, Deputy Director Planning & Development Services

REV. 3/06

SUBJECT: Developer Participation Contract between City of Houston and Builders Community Development Corporation for the construction of water, sanitary sewer and storm sewer lines.

Originator's Initials

Page 2 of <u>2</u>

Water

70% of construction cost (including

interest & 5% contingency):

\$113,210.07

design cost:

\$20,661.60

total:

\$133,871.67

Wastewater

70% of construction cost(including

interest & 5% contingency):

\$84,017.87

design cost:

\$15,333.83

total:

\$99,351.70

Storm Sewer (Including appropriate detention)

100% of construction cost (including

interest & 5% contingency):

\$255,000.00

design cost:

\$ 45,000.00

total:

\$300,000.00

Upon approval of this agreement, the Developer will proceed with preparation of construction drawings and specifications for the project. The project will then be advertised by the Developer in accordance with state bid laws. The Department of Public Works and Engineering will inspect the construction of the mains and review the final construction cost to determine the actual amount of the City's share.

AFI:JC:MAS:tp

c: Marty Stein Craig Foster John Sakolosky

Builders Community Development Corporation





VICINITY MAP N.T.S. KEY MAP NO. 415 S

To: Mayor via City Secretary

REQUEST FOR COUNCIL ACTION

SIIR IECT, Dovolonou D. C				
Montgomery I P for the as	cipation Contract between City of I	Houston and Inwood	Page	Agenda Item #
lines.	onstruction of water, sanitary sewe	r and storm sewer	1 of 2	G and record w
	0-00M7-4/ M-000800-00M7-4			10
FROM (Department or other	er point of origin):			- O
	or point or origin).	Origination Date	Agenda	ı Date
Department of Public Works	and Engineering	5/31/07	JU	L 0 3 2007
A Director Signature		Council District aff		LOUI
Philads	Mitson	Coducii District att	ected:	
Michael S. Marcotte, P.E., D	EE, Director		В	
For additional information co	ntact:	Date and identifica	tion of n	rior authorizina
Jun Chang P.E. Phone: (5	742) 007 0400	Council action:	don or p	nor authorizing
Jun Chang, P.E. Phone: (7 Recommendation: (Summ	(13) 837-0433			
Approve a Developer Particing	ary)			
to pay 70% of the cost to con	pation Contract between City of Houstruct approximately 3 521 linear f	uston and Inwood Mo	ntgomer	y, L.P., for the City
sewer line and 100% of the c	estruct approximately 3,521 linear fost to construct 2,436 linear feet o	eet of water line, 3,49	0 linear f	eet of sanitary
Inwood Park, and appropriate	e funds	i storm sewer line to s	serve the	126-lot subdivision,
Amount & Source of Fundir	ag: \$358 276 18 \Motor 8 C	0 1 0		
		System Consolidated	Construc	tion Fund No. 850 δ
	\$736,276.18 Total Appropriati	ising Consolidated Fi	ınd 4501	
	() syllar or	OH		
Specific F				
Specific Explanation:				
participation in the cost of the	Code of Ordinances, Houston, T	exas (Houston Code)	included	provisions for City
Council amended Chapter 47	e construction of water and sewe	r mains by a develor	oer. In J	anuary, 2001, City
	/e the development (water and water of the construction cost and			
appurtenances, up to a maxir	num of \$3,000.00 per lot, if the h	omes qualify as offer	ruct storr	n water mains and
by the developer. The develop	per will be reimbursed after 25% o	f the residences have	hay iille	ill. The development
		visions to ensure tha	t the pro	piects will facilitate
development of single-family, of	owner-occupied residences.		,	, and an area of
Inwood Montgomery, L.P., proj	poses to construct approximately 3	3 521 linear fact of wa	مانينا سمة	2.400.0
y ===== ana 2,400	mical leet of Stuffi Sewer line to	serve the 126-lot sub	iter line, d	3,490 linear feet of
maximum amounts to be reimb	oursed are as follows:	301 VO 1110 120-101 Sup	division,	inwood Park. The
	•			
Required Authorization:	CHIC# 20 1704	70		
F & A Budget:	CUIC# 20JZC17 Other Authorization:	· · · · · · · · · · · · · · · · · · ·		wot
m DI	Salor Addionization.	Other Author	prization:	•
While		1	//	
50		11/1	c/	
9 -		Andrew F. Io	ken Dan	uty Director
		Andrew F. Ic Planning & D	nen, Dep Nevelaam	ont Sondo-
		I latining & L	evelohin	ent Services

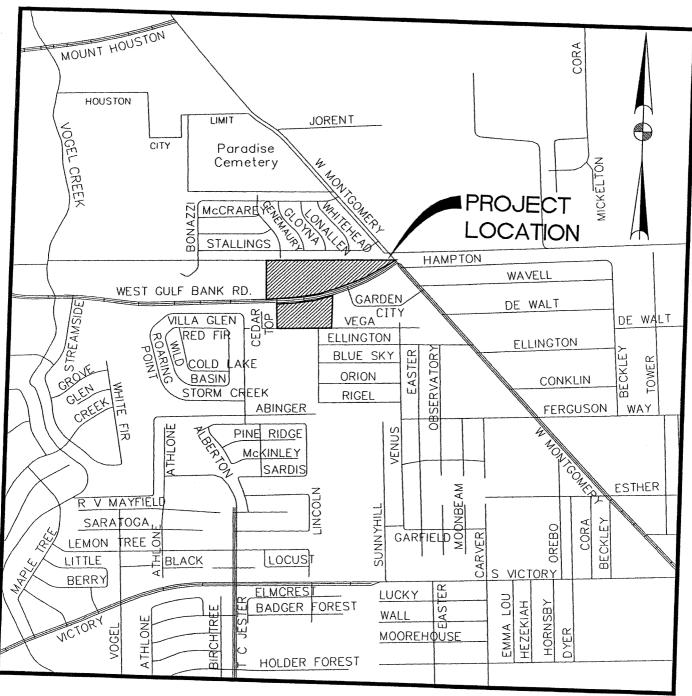
Date:	Subject: Developer Participation Contract and Inwood Montgomery, L.P., for the consanitary sewer and storm sewer lines.	ct between City of Houston enstruction of water,	Originator's Initials	Page 2 of 2
	700/	Water		
	70% of construction cost (including			
	interest & 5% contingency):	\$78,249.71		
	design cost:	\$ <u>14,440.55</u>		
	total:	\$92,690.26		
	70% of construction cost(including	Wastewater		
	interest & 5% contingency):	# 004.000.00		
		\$224,209.32		
	design cost:	<u>\$41,376.60</u>		
	total:	\$265,585.92		
	100% of construction cost (including	Storm Sewer (Including	g appropriate dete	ntion)
	interest & 5% contingency):	\$321,300.00		
	design cost:	\$56,700.00		
	J	4 55,750.00		

Upon approval of this agreement, the Developer will proceed with preparation of construction drawings and specifications for the project. The project will then be advertised by the Developer in accordance with state bid laws. The Department of Public Works and Engineering will inspect the construction of the mains and review the final construction cost to determine the actual amount of the City's share.

AFI:JC:MAS:tp

c: Marty Stein Craig Foster John Sakolosky

INWOOD PARK VILLAGE



VICINITY MAP (411)
NOT TO SCALE

TO: Mayor via City Secretary

REQUEST FOR COUNCIL ACTION

Val.			
SUBJECT: Developer Participation Contract betwee US Southern Corporation for the constructi sewer and storm sewer lines. S-000800-00M6-4/ R-000800-00M6-4/ M-000800-00	on of water, sanitary	Page 1 of <u>2</u>	Agenda Item #
FROM: (Department or other point of origin) Department of Public Works & Engineering	Origination Date:	Agenda D	Pate: 0 3 2007
Director's Signature: Mul SM 52907 Michael S. Marcotte, P.E. DEE	Council District affecte		- 2007
For additional information contact: Jun Chang, P.E. 4c (713) 837-0433	Date and identification action:	of prior auth	orizing Council
Recommendation: (Summary)			

Approve a Developer Participation Contract between City of Houston and U.S. Southern Corporation, for the City to pay 70% of the cost to construct approximately 1,880 linear feet of water line, 1,945 linear feet of sanitary sewer line and 100% of the cost to construct 1,714 linear feet of storm sewer line to serve the 86-lot subdivision, Venus Lake, and appropriate funds.

Amount & Source of Funding: \$206,609.19 Water & Sewer System Consolidated Construction Fund No. 8500

\$258,000.00 Homeless & Housing Consolidated Fund 4501

\$464,609.19 Total Appropriation

Specific Explanation:

Article IV of Chapter 47 of the Code of Ordinances, Houston, Texas (Houston Code) included provisions for City participation in the cost of the construction of water and sewer mains by a developer. In January, 2001, City Council amended Chapter 47 by approving Section 47-164 of the Code, providing for the City and a developer to enter into a cost-sharing agreement under which a developer of single family residences designs and constructs the mains necessary to serve the development (water and wastewater) and dedicates them to the City in exchange for 70% reimbursement of the construction cost and 100% of the design cost. The Ordinance also provides for the City to reimburse the developer 100% of the cost to design and construct storm water mains and appurtenances, up to a maximum of \$3,000.00 per lot, if the homes qualify as affordable housing (sell for less than the median price of a house in Houston). The Ordinance further allows the City to pay interest costs incurred by the developer. The developer will be reimbursed after 25% of the residences have been built. The developer has eighteen (18) months from the date of the contract to begin construction and three (3) years from the beginning of construction to complete the number of houses necessary for reimbursement. As of February, 2005, all 70% Developer Participation Contracts contain specific provisions to ensure that the projects will facilitate development of single-family, owner-occupied residences.

U.S. Southern Corporation proposes to construct approximately 1,880 linear feet of water line, 1,945 linear feet of sanitary sewer line and 1,714 linear feet of storm sewer line to serve the 86-lot subdivision, Venus Lake. The maximum amounts to be reimbursed are as follows:

REQUIRED AUTHORIZATION:	20JZC169	
F&A Budget:	Other Authorization:	Other Authorization: Andrew F. Icken, Deputy Director Planning & Development Services

SUBJECT: Developer Participation Contract between City of Houston and U.S. Southern Corporation for the construction of water, sanitary sewer and storm sewer lines.

Originator's Initials

Page 2 of <u>2</u>

Water

70% of construction cost (including

interest & 5% contingency):

design cost:

\$62,784.70 \$<u>10,361.70</u>

total:

\$73,146.40

Wastewater

70% of construction cost(including

interest & 5% contingency):

\$114,559.94

design cost:

\$18,902.85

total:

\$133,462.79

Storm Sewer (Including appropriate detention)

100% of construction cost (including

interest & 5% contingency):

\$219,300.00

design cost:

\$38,700.00

total:

\$258,000.00

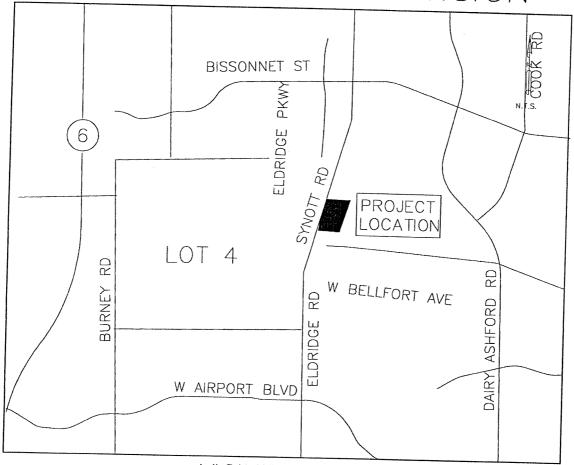
Upon approval of this agreement, the Developer will proceed with preparation of construction drawings and specifications for the project. The project will then be advertised by the Developer in accordance with state bid laws. The Department of Public Works and Engineering will inspect the construction of the mains and review the final construction cost to determine the actual amount of the City's share.

AFI:JC:MAS:tp

c: Marty Stein Craig Foster John Sakolosky

REV. 3/06

VENUS LAKE SUBDIVISION



VICINITY MAP

N.T.S.

KEY MAP 528Y

GIMS MAP 4853C,

COUNCIL DISTRICT 'F'

TO: Mayor via City Secretary	REQUESTF	OR COUNCIL ACTION		
WBS D-000108-000	LP dba Jamail Construc		Page 1of 1	Agenda Item
FROM (Department or other point Building Services Department	of origin):	Origination Date	Agenda Date	0 3 2007
ODIRECTOR'S SIGNATURE: Issa Z. Dadoush, P.E.	7. D. L. 6/6/67	Council District affect		
For additional information contact Jacquelyn L. Nisby Phone	e: 713-247-1814	Date and identification action: Ordinance 2007-0167;		izing council
RECOMMENDATION: Appropriate	additional funds for the p	roject.		
Amount and Source of Funding for \$ 600,000.00 - Public Library Cons \$ 812,000.00 - General Improvem \$ 205,000.00 - Street & Bridge Col \$ 85,000.00 - Parks Consolidated \$ 154,400.00 - PWE-W & S System \$ 1,856,400.00 - Total	solidated Construction Fu ents Consolidated Constr nsolidated Construction F I Construction Fund (450)	uction Fund (4509) und (4506)	F&A Budget:	Park Junes
Previous Funding for both contract \$ 300,000.00 - Public Health Consol \$ 200,000.00 - General Improvemer \$ 150,000.00 - Solid Waste Consolid \$ 650,000.00 - Total	lidated Construction Fundates Construction	ction Fund (4500)		
\$1,856,400.00 to the Job Order Corconstruction services for the Houston Engineering Departments. The approprojects and specific funding funds to these contracts. PROJECT LOCATION: Citywide PROJECT DESCRIPTION: The scop facilities.	Public Library, General priation for each project,	Government, Parks and is \$928,200.00. Periodic Council will be ask	onstruction and Recreation, and Feally, as departed to appropri	HJ-JOC, Inc. for Public Works and rtments identificate additional
PREVIOUS HISTORY AND PROJECT Williams & Thomas, LP dba Jamail Cor contract amount for each is \$10,000,00		7, 2007, City Council awardenc., and appropriated \$650,0	ed a five-year Job ()00 for both contrac	Order Contract to ts. The maximum
M/WBE INFORMATION: Each contractors have not reported M/W	ot has a M/WBE goal of 15	5% and a SBE goal of 5%. [Oue to the contracts	s'recent incepti
IZD:JLN:RAV:SC:ps	== dimedions and no pay	ments have been made or	the contract.	
c: Marty Stein, Velma Laws, Jacquely	n Nisby, Jeff Taylor, Jaso	n Iken, Russell Clark, Josie	Sun, Jim Boxley,	James Tillman
	REQUIRED	AUTHORIZATION	\sim	IIC #OFD AVACO
		AUTHORIZATION ner Authorization:	Other Authorizat	JIC #25RAV150 ion: IVOT

TO: Mayor via City Secr	retary REQUEST FO	R COUN	CIL ACTION		
Professio Bovay En Citywide	SUBJECT: Appropriate Additional Funds Professional Engineering Services Contract Bovay Engineers, Inc. Citywide Facilities Electrical Upgrade to Support the New Information Technology Network			Page 1 of 2	Agenda Iten
	D-000119-0002-3				41
FROM (Department or of Building Services Depart	other point of origin): Iment	Orig	ination Date	Agenda D	Pate L 0 3 2007
DIRECTOR'S SIGNATU Issa Z. Dadoush, P.E.	RE 170 Jan 4/1	9/07	Council Districts affe		All
For additional information of the Jacquelyn L. Nisby	ion contact: Phone: 713-247-1814	1	Date and identificatio Council action: Ordinance 05-0853 Da		
RECOMMENDATION:	Appropriate additional funds f	or the pro	oject.		
Amount and Source Of Funding: \$ 250,000.00 General Improvements Consolidated Construction Fund (4509) Previous Funding: \$ 1,064,367.00 General Improvements Consolidated Construction Fund 441 \$ 260,823.00 Fire Consolidated Construction Fund 413 \$ 1,325,190.00 Total				,	F & A Budget:
	N: The Building Services Depart the existing Task Order Enginee ruction phase services at varior Citywide			ncil appropria ay Engineers	ate an additional s, Inc. (Bovay) to
documents to install new to installed within the IT Netwo	PROJECT DESCRIPTION: This project is in the final phase of the Information Technology Department's (ITD) upgraded the data communications network citywide. The scope of work will include the preparation of construction documents to install new UPS equipment, clean power distribution, and HVAC systems for the network equipment installed within the IT Network; design of a redundant core site to be located at 1400 Lubbock; and design of critical systems at 900 Bagby and numerous other locations.				
PREVIOUS HISTORY AND PROJECT SCOPE: The original Task Order Contract with Bovay, approved by City Council on June 29, 2005, included Preliminary Engineering Reports documenting the existing conditions, recommended improvements, upgrade requirements and cost estimate for the City's data communications network upgrade.					
	ID FEE: The scope of work will e site located at 1400 Lubbock le Additional Services fee of \$2				
()	REQUIRED AUTH	ORIZATI	ON C	UIC# 25RA	V158 NDT
Wendy Heger, AIA Chief of Design & Construction			Information Techn		artment:

Richard Lewis, Director

F&A 011.A Rev. 3/94 7530-0100403-0

Date	SUBJECT:	Appropriate Additional Funds Professional Engineering Services Contract Bovay Engineers, Inc. City Wide Facilities Electrical Upgrade to Support the New Information Technology Network WBS No. D-000119-0002-3	Originator's Initials JBW	Page 2 of 2
------	----------	---	---------------------------------	----------------

M/WBE INFORMATION: A MWBE participation goal of 24% has been established for this additional appropriation. The contractor will utilize the M/WBE firms in the original contract to achieve this goal.

The original Task Order Contract has a 24% M/WBE goal. To date, the Contractor has achieved 21% M/WBE participation.

IZD.WTH:JLN:RAV:JBW:ps

c: Marty Stein, Velma Laws, Earl Lambert, Janis Jefferson, Mark Whitt, James Tillman IV, Kim Nguyen, Richard Lewis

TO: Mayor via City Secretary

REQUEST FOR COUNCIL ACTION

COURTED REQUES	ST FOR COL	INCIL ACTION		
SUBJECT: Contract Award for Water Distribution Sys Rehabilitation and Renewal WBS No. S-000035-0V10-4	stem	Category	Page 1 of <u>2</u>	Agenda Iter
FROM (Department or other point of origin): Department of Public Works and Engineering	Orig	ination Date 6 - 22 - 07	Agenda JUL	Date 0 3 2007
Michael S. Marcotte, P.E., DEE Director	Cour	ncil District affected:		
For additional information contact: Jeff Taylor Deputy Director Phone: (713) 837-0448 Date and identification of prior authorizing Council action: N/A				
RECOMMENDATION: (Summary) Accept low bid, award construction Contract, and appropria	ate funds.			
Amount and Source of Funding: \$1,607,326.77 from the Consolidated Construction Fund No. 8500. SPECIFIC EXPLANATION: This project provides for		8, 500	၃ ^ဂ F&A Budg	get:
DESCRIPTION/SCOPE: Work shall include the replacemental diameter up to 16 inches and water service lines range in size this project is 365 calendar days. This is an on-call as-needed basis. DOCATION: The project area is generally bounded by the C	ent of main wa e from 3/4 -incl 1 contract	ater lines and service lin	nes. The main r. The Contra igned on an	lines range ir et duration for n
IDS: Two (2) bids were received for this project on 04/12/0				
Bidder 1. Troy Construction, L.L.P. 2. D. L. Elliott Enterprises, Inc.	Bid Amo \$1,473,64 \$2,099,37	14.54		

REQUIRED AUTHORIZATION

CUIC ID # 20AJM185

110

F&A Director:

Other Authorization:

Other Authorization:

05/09/01

ay lor Deputy Director, Public Works & Engineering

F&A 011.A REV. 3/94 7530-0100403-00

L\FORM\$\RCA\RCAAWARD.GEN (Rev. 04/18/2001)

Date			
, Date	Subject: Contract Award for Water Distribution System Rehabilitation and Renewal WBS No. S-000035-0V10-4	Originator's Initials	Page _2_ of _2

<u>AWARD:</u> It is recommended that this construction Contract be awarded to Troy Construction, L.L.P. with a low bid of \$1,473,644.54, and that Addendum No. 1 dated April 5, 2007 be made a part of this contract.

PROJECT COST: The total cost of this project is \$1,607,326.77 to be allocated as follows:

•	Bid Amount	\$1,473,644.54
•	Contingencies	\$73,682.23
•	Engineering Testing Services	\$60,000.00

QC Laboratories, Inc. will provide Engineering Testing Services on a previously approved contract.

<u>M/WDBE PARTICIPATION:</u> The low bidder has submitted the following proposed MWBE/SBE participation plan to satisfy the fifteen percent (15%) MWBE goal and five (5%) SBE goal for this project:

Name of Firms	Work Description	Amount	% of Contract
D.G.I. Contracting (MWBE)	Water Main Replacement	\$250,519.57	17.00%
ACE Telecom, Inc. (SBE)	Water Main Replacement	\$ 73,682.23	5.00%
	TOTAL	\$324,201.80	22.00%

MSM:JT:AJM:JLS:RG:AM:am

cc: Marty Stein
Sara Culbreth
John Sakolosky, P.E.
Velma Laws
Craig Foster
Waynette Chan
Gary Norman
Michael Ho, P.E.
Carol Ellinger, P.E.
File No. WA 10855-03

	TO: Mayor via City Secretary REQUEST FOR COUN	CIL ACTION			:
			1	RCA	A# 7367
	Subject: Formal Bids Received for Handling and Disposal of Hazardous Materials for Various Departments		Category #	Page 1 of 2	Agenda Item
	S28-L22079		4		
					112
	FROM (Department or other point of origin):				40
	Calvin D. Wells	Origination I	Pate	Agenda Date	
	City Purchasing Agent				
1	Finance and Administration Department	June 28	3, 2007	JUL (3 2007
یا۔	DIRECTOR'S SIGNATURE	Coursell D'			
1	Colling Du alls	Council Distri	ict(s) affected		
	For additional information contact:		tification of	rior authorizin	
	Gary Norman Phone: (713) 837-7425	Council Action	n:	rior authorizin	ıg
-	Ray DuRousseau Phone: (713) 247-1735				
-	Approve an ordinance quarties				
	Approve an ordinance awarding a contract to Eagle Construction an amount not to exceed \$2,127,490.45 for handling and or	ction & Enviro	nmental Se	rvices, L.P. o	n its low bid
	in an amount not to exceed \$2,127,490.45 for handling and departments.	lisposal of ha	zardous ma	terials for var	rious
l	,				
-					
	Estimated Chanding A. U. V. As a series		T	F & A Budget	
-	Estimated Spending Authority: \$2,127,490.45			T & A Bunger	
T	\$ 419,842.82 - General Fund (1000)				
	⇒ 20,000.00 - Fleet Management Fund (1005)				
	Φ 050,000.00 - Storm Water Fund (2302)				
	ቅ 410,647.63 - HAS Revenue Fund (8001)				
	₱ 120,000.00 - Water & Sewer System Operating Fund (826)	0)			
	Ψ 175,000.00 - Street & Bridge Consolidated Fund (450c)	-			
	Ψ 132,000.00 - Water & Sewer System Consolidated Fund (6	3500)			
+	\$2,127,490.45 - Total SPECIFIC EXPLANATION:	,			
=	The City Purchasing Agent recommend to the City				
1	The City Purchasing Agent recommends that City Council contract, with two one-year options to extend for a to	approve an	ordinance	awarding a	three-vear
1	invironmental Services I.P. on its low bid in an amount	tai iive-year	term, to	⊨agle Const	truction &
(disposal of hazardous materials for various departments	TO TO EXCEE	u \$2,127,49	10.45 for har	ndling and
(contract at any time upon 30-days written notice to the contract	the City Full	chasing Age	ent may term	ninate this
r	equired to contain, gather and dispose of hazardous materials	citavida wh	nis contract,	the contracto	or shall be
	i a sa via a	citywide wile	en requeste	d.	
	nis project was advertised in accordance with the requirement	nts of the Sta	te of Toyon	hid laws T	
þ	ospired as suffice the solicitation document on s	SPD's e-bidd	ina weheite	uid laws. In	iπy-seven
r 7	contract at any time upon 30-days written notice to the contract equired to contain, gather and dispose of hazardous materials. This project was advertised in accordance with the requirement of specific bidders viewed the solicitation document on specified as outlined below.	citywide who	nis contract, en requeste	the contractors.	or shall be

received as outlined below.

Company **Total Amount** 1. Eagle Construction & Environmental Services, L.P. \$2,127,490.45 2. SET Environmental, Inc. \$3,459,199.72 3. Oil Mop, LLC \$3,661,994.00 4. Milstead Environmental \$5,612,691.45

• Due to the disparity between the bids, Strategic Purchasing contacted Eagle Construction & Environmental Services, L.P. and asked the president to re-review the published scope of work and confirm in writing that its bid price included all cost associated with providing the various services specified. The president of Eagle Construction & Environmental Services, L.P. subsequently confirmed

F&A Director:	REQUIRED AUTHORIZATION Other Authorization:	Other Authorization:

	Date:	Subject: Formal Ride Passived Co. II III		
	6/28/2007	Subject: Formal Bids Received for Handling and Disposal of Hazardous Materials for Various Departments S28-L22079	Originator's Initials	Page 2 of 2
Ì	in		DP	

in writing that its bid price included all costs associated with providing the specified services. Eagle Construction & Environmental Services, L.P. has held the contract for handling and disposal of hazardous materials for the past nine years, and has done a satisfactory job. Therefore, Strategic Purchasing is confident that the recommended contractor will provide the services specified in the published scope of work for the price bid.

The scope of work requires the contractor to provide all labor, supervision, materials, tools, and transportation necessary to contain spills; screen, remove and dispose of contaminated soils, asbestos and lead materials, drums, barrels, transformers or other containers; and all other services required in accordance with all applicable local, State and Federal laws and regulations pertaining to solid and liquid hazardous waste handling, transportation, storage and disposal.

M/WBE Subcontracting:

This bid was advertised as a goal-oriented contract with an 11% M/WBE participation level. Eagle Construction & Environmental Services, L.P. has designated the below-named companies as its certified M/WBE subcontractors:

Name A & B Environmental Services,	Type of Work	<u>Amount</u>	<u>Percentage</u>
Inc., dba A & B Labs	Lab Testing	\$117,011.97	5.5%
Pulido Trucking, L.P.	Trucking	\$117,011.97	5.5%

The Affirmative Action Division will monitor this contract.

Buyer: David Petersen

Estimated Spending Authority				
DEPARTMENT	FY 2008	OUT YEARS	TOTAL	
Public Works & Engineering	\$289,400.00	\$1,157,600.00	\$1,447,000.00	
Houston Police	\$ 5,000.00	\$ 16,842.82		
Houston Fire	\$ 28,417.00	\$ 126,583.00	\$ 21,842.82	
Parks & Recreation	\$ 13,500.00	\$ 79,500.00	\$ 155,000.00	
Houston Airport System	\$ 70,000.00	\$ 340,647.63	\$ 93,000.00	
Grand Total	\$406,317.00		\$ 410,647.63	
	1 Ψ+00,317.00	\$1,721,173.45	\$2,127,490.45	



MOTION NO. 2007 0613

MOTION by Council Member Wiseman that the following item be postponed for two weeks:

Item 52 - Ordinance appropriating \$286,086.46 out of Water & Sewer System Consolidated Construction Fund and \$381,000.00 out of the Homeless and Housing Consolidated Fund; approving and authorizing Developer Participation Contract between the City of Houston and Waterway Development Inc., for Construction of Water, Sanitary Sewer and Storm Sewer Lines for the Sterling Village Subdivision, WBS S-000800-00M3-4, R-000800-00M3-4 & M-000800-00M3-4

Seconded by Council Member Alvarado and carried.

Mayor White, Council Members Lawrence, Johnson, Clutterbuck, Edwards, Wiseman, Khan, Holm, Garcia, Alvarado, Brown, Lovell and Green voting aye Nays none Council Member Berry absent

PASSED AND ADOPTED this 20th day of June, 2007.

Pursuant to Article VI, Section 6 of the City Charter, the effective date of the foregoing motion is June 26, 2007.

City Secretary

TO: Mayor via City Secretary

REQUEST FOR COUNCIL ACTION

SUBJECT: Developer Participa	SUBJECT: Developer Participation Contract between City of Houston and Page Agenda Item #					
Waterway Development, Inc. fo	or the construction of water, sanit	ary sewer and	1 of 2			
storm sewer lines.			1111 49516	2		
S-000800-00M3-4/ R-000800-0			イナ ヨグじ	>		
FROM (Department or other p	point of origin):	Origination Dat	Agenda Date			
		5/31/07				
Department of Public Works and	d Engineering		JUN 1 9 2007			
DIRECTOR'S SIGNATURE		Council District af	fected:			
Muls Onto	52203	1	JUL 0 3 2007	,		
Michael S. Marcotte, P.E., DEE,	, Director					
For additional information contact		Date and identifica	ition of prior authorizing			
Jun Chang, P.E. Phone: (713	0) 927 0422	Council action:				
Recommendation: (Summary	001-0400					
Approve a Developer Participation	') ion Contract between City of Lley			Į		
to pay 70% of the cost to constri	ion Contract between City of Hou	iston and vvaterway	Development, Inc, for the Cit	ţУ		
line and 100% of the cost to constitution	ruct approximately 3,420 linear fe	et of water line, 4,10	5 linear feet of sanitary sewe	∍r∣		
Sterling Village, and appropriate	nstruct 2,545 linear feet of storm	sewer line to serve tr	ie 127-lot subdivision,	l		
Oterling village, and appropriate	; lulius.			_		
Amount & Source of Funding:	: \$286,086,49 Water & Sewer :	System Consolidated	Construction Fund No. 950	<u>/</u>		
	\$381,000.00 Homeless & Hou	ising Consolidated F	and 4501	۱		
	\$667,086.49 Total Appropriati	on	und 4507			
	, , , , , , , , , , , , , , , , , , ,					
Specific Explanation:				\dashv		
Article IV of Chapter 47 of the C	Code of Ordinances, Houston, T	exas (Houston Code	e) included provisions for Cit	v		
participation in the cost of the	construction of water and sewe	r mains by a develo	oper In January 2001 Cit	y		
Council amended Chapter 47 by	y approving Section 47-164 of th	e Code, providina fo	r the City and a developer to	0		
enter into a cost-sharing agreen	nent under which a developer o	f single family reside	nces designs and construct	S		
the mains necessary to serve	the development (water and	wastewater) and de	dicates them to the City in	n l		
exchange for 70% reimburseme	ent of the construction cost and	d 100% of the design	in cost. The Ordinance also	n l		
provides for the City to reimburs	se the developer 100% of the co	st to design and cons	struct storm water mains and	d l		
appurtenances, up to a maximu	um of \$3,000.00 per lot, if the h	omes qualify as affo	ordable housing (sell for less	s		
than the median price of a house	e in Houston). The Ordinance fu	rther allows the City t	to pay interest costs incurred	d l		
by the developer. The developer	r will be reimbursed after 25% o	of the residences hav	e been built. The develope	r		
has eighteen (18) months from	າ the date of the contract to b	egin construction ar	nd three (3) years from the	∍		
beginning of construction to com	plete the number of houses nec	essary for reimburse	ment. As of February, 2005	,		
all 70% Developer Participation	Contracts contain specific pro	visions to ensure th	at the projects will facilitate	∍		
development of single-family, owner-occupied residences.						
Waterway Development, Inc. proposes to construct approximately 3,420 linear feet of water line, 4,105 linear feet						
of sanitary sewer line and 2,545	linear feet of storm sewer line	to some the 127 let	aubdivision Starling Village	τ		
The maximum amounts to be rein	mbursed are as follows:	to serve the 127-10t	subdivision, Sterling Village	•		
maximam amount to be fell	modifica die de lonows.					
Required Authorization:	CUIC# 20JZC1	53				
F & A Budget:	Other Authorization:		horization:	4		
An D	Carol Addivitation,	Other Aut	iprization.			

Andrew F. Icken, Deputy Director Planning & Development Services

Date:	Subject: Developer Participation Contract and Waterway Development, Inc. for the sanitary sewer and storm sewer lines.	t between City of Houston construction of water,	Originator's Page Initials 2 of 2	
		Water	-	
	70% of construction cost (including			
	interest & 5% contingency):	\$76,432.55		
	design cost:	<u>\$14,172.60</u>		
	total:	\$90,605.15		
	70% of construction cost(including	Wastewater		
	interest & 5% contingency):	\$164,903.84		
	design cost:	\$30,577.50		
	total:	\$195,481.34		
	100% of construction cost (in alustin a	Storm Sewer (Includin	g appropriate det	ention)
	100% of construction cost (including interest & 5% contingency):	#222 0E0 00		
	design cost:	\$323,850.00 \$57,150.00		
	total:	<u>\$57,150.00</u> \$381,000.00		

Upon approval of this agreement, the Developer will proceed with preparation of construction drawings and specifications for the project. The project will then be advertised by the Developer in accordance with state bid laws. The Department of Public Works and Engineering will inspect the construction of the mains and review the final construction cost to determine the actual amount of the City's share.

AFI:JC:MAS:tp

c: Marty Stein Craig Foster John Sakolosky



MOTION NO. 2007 0614

MOTION by Council Member Wiseman that the following item be postponed for two weeks:

Item 53 - Ordinance appropriating \$430,489.32 out of Water and Sewer System Consolidated Construction Fund and \$375,000.00 out of Homeless and Housing Consolidated Fund; approving and authorizing Developer Participation Contract between the City of Houston and Middlebury Properties, LP for Construction of Water, Sanitary Sewer and Storm Sewer Lines for Section Two of the Fuqua Landing Subdivision, WBS S-000800-00N2-4, R-000800-00N2-4 & M-000800-00N2-4

Seconded by Council Member Alvarado and carried.

Mayor White, Council Members Lawrence, Johnson, Clutterbuck, Edwards, Wiseman, Khan, Holm, Garcia, Alvarado, Brown, Lovell, Green and Berry voting aye Nays none

PASSED AND ADOPTED this 20th day of June, 2007.

Pursuant to Article VI, Section 6 of the City Charter, the effective date of the foregoing motion is June 26, 2007.

City Secretary

wastusell

TO: Mayor via City Secretary

REQUEST FOR COUNCIL ACTION

	9						
	SUBJECT: Developer Particip	pation Contract between City of H	ouston and	Page	Agenda Item #		
	Middlebury Properties, L.P., fo	or the construction of water, sanita	ary sewer and storm	1 of 2			
	sewer lines.						
	S-000800-00N2-4/ R-000800-	00N2-4/ M-000800-00N2-4		45	30 34		
	FROM (Department or other	point of origin):	Origination Date	Agenda	Date		
	Department of Public Works a	nd Engineeving	5/31/07	J	### # 0 20 0 7		
8	1	nd Engineering	, ,		JUN 1 3 2007		
2	DIRECTOR'S SIGNATURE	F 632~	Council District af	fected:	JUL ***		
7	Michael S. Marcotte, P.E., DE			E			
-	For additional information conta	act:	Data and identifies	4:			
	1c		Date and identification:	ition of p	rior authorizing		
	Jun Chang, P.E. Phone: (71)		Council action.				
	Recommendation: (Summar	у)					
	Approve a Developer Participa	tion Contract between the City ar	nd Middlebury Proper	ties, LP fo	or the City to pay		
	70% of the cost to construct ap	proximately 3,187 linear feet of w	<i>r</i> ater line. 3.282 linea	r feet of s	anitary sewer line		
	appropriate funds.	uct 3,052 linear feet of storm sew	er line in Fuqua Land	ling Section	on 2, and		
-	appropriate rands.						
	Amount & Source of Funding	3: \$430,489.32 Water & Sewer S	System Consolidated	Construc	tion Fund No. 8500		
		\$375,000.00 Homeless & Hou					
		\$805,489.32 Total Appropriation	on				
-							
	Specific Explanation:						
	Article IV of Chapter 47 of the	Code of Ordinances, Houston, Te	evas (Houston Code)	included	provining for City		
	participation in the cost of the	construction of water and sewe	r mains by a develo	ner in i	provisions for City		
	Council amended Chapter 47 b	y approving Section 47-164 of th	e Code, providing for	the City	and a developer to		
	enter into a cost-sharing agreei	ment under which a developer of	single family resider	nces desid	ons and constructs		
1	the mains necessary to serve	ϵ the development (water and ϵ	vastewater) and ded	dicates th	em to the City in		
	exchange for 70% reimbursem	nent of the construction cost and	d 100% of the desig	n cost. Th	ne Ordinance also		
	provides for the City to reimburs	se the developer 100% of the cos	st to design and cons	truct storr	n water mains and		
;	than the median price of a house	um of \$3,000.00 per lot, if the he	omes quality as affor	dable ho	using (sell for less		
li	by the developer. The develope	se in Houston). The Ordinance fur er will be reimbursed after 25% o	ther allows the City t	o pay inte	rest costs incurred		
	has eighteen (18) months from	n the date of the contract to be	edin construction an	d three (3) years from the		
	beginning of construction to con	nplete the number of houses nec	essarv for reimburse	ment As	of February 2005		
beginning of construction to complete the number of houses necessary for reimbursement. As of February, 2005, all 70% Developer Participation Contracts contain specific provisions to ensure that the projects will facilitate							
development of single-family, owner-occupied residences.							
Middlehury Properties I. P. proposes to construct approximately 2.427.11							
Middlebury Properties, L.P., proposes to construct approximately 3,187 linear feet of water line, 3,282 linear feet of sanitary sewer line and 3,052 linear feet of storm sewer line to serve the 125-lot subdivision, Fuqua Landing							
Section Two. The maximum amounts to be reimbursed are as follows:							
	Required Authorization:	CUIC# 20JZC1			MOT		
ŀ	F & A Budget:	Other Authorization:	Other Aut	norizatio	h:		
4	Aull Sl		1/5	///	,		
	-				1		

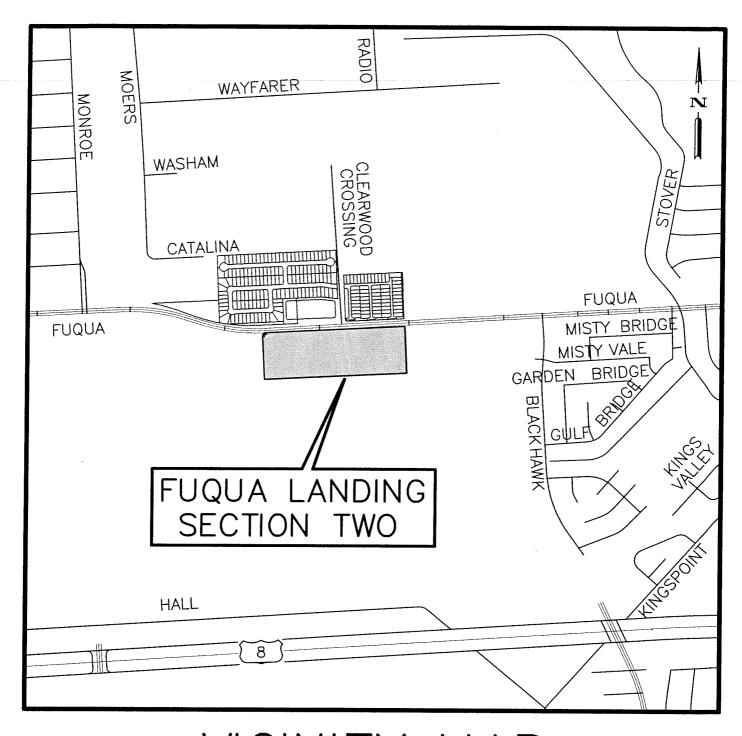
Andrew F. Icken, Deputy Director Planning & Development Services

Date:	Subject: Developer Participation Contract between City of Houston and Middlebury Properties, L.P., for the construction of water, sanitary sewer and storm sewer lines.			Page 2 of 2
		Water		
	70% of construction cost (including			
	interest & 5% contingency):	\$117,066.87		
	design cost:	<u>\$21,777.95</u>		
	total:	\$138,844.82		
		Wastewater		
	70% of construction cost(including			
	interest & 5% contingency):	\$245,899.78		
	design cost:	<u>\$45,744.72</u>		
	total:	\$291,644.50		
		Storm Sewer (Includin	g appropriate det	ention)
	100% of construction cost (including			,
	interest & 5% contingency):	\$318,750.00		
	design cost:	<u>\$56,250.00</u>		
	total:	\$375,000.00		

Upon approval of this agreement, the Developer will proceed with preparation of construction drawings and specifications for the project. The project will then be advertised by the Developer in accordance with state bid laws. The Department of Public Works and Engineering will inspect the construction of the mains and review the final construction cost to determine the actual amount of the City's share.

AFI:JC:MAS:tp

c: Marty Stein Craig Foster John Sakolosky



VICINITY MAP

N.T.S.

HARRIS COUNTY KEY MAP 575 U

GIMS MAP 5651B & 5651D



MOTION NO. 2007 0615

MOTION by Council Member Wiseman that the following item be postponed for two weeks:

Item 54 - Ordinance appropriating \$461,639.06 out of Water & Sewer System Consolidated Construction Fund and \$420,000.00 out of Homeless and Housing Consolidated Fund; approving and authorizing Developer Participation Contract between the City of Houston and Middlebury Properties, LP for Construction of Water, Sanitary Sewer and Storm Sewer Lines to serve Section Four of the Clearwood Crossing Subdivision, WBS S-000800-00N1-4, R-000800-00N1-4 & M-000800-00N1-4

Seconded by Council Member Alvarado and carried.

Mayor White, Council Members Lawrence, Johnson, Clutterbuck, Edwards, Wiseman, Khan, Holm, Garcia, Alvarado, Brown, Lovell, Green and Berry voting aye Nays none

PASSED AND ADOPTED this 20th day of June, 2007.

Pursuant to Article VI, Section 6 of the City Charter, the effective date of the foregoing motion is June 26, 2007.

Unadusell
City Secretary

TO: Mayor via	City Secretar	y RI	EQUEST I	OR COUNCIL ACT	ION			
Middlebury Propersewer lines.	erties, L.P., for	the construction	on of wate	ity of Houston and r, sanitary sewer and	d storm	Page 1 of <u>2</u>	Agenda	Item #
S-000800-00N1-4	I/ R-000800-0	0N1-4/ M-0008	300-00N1-	4		44		けむ
FROM: (Departm	ent or other	point of origir	1)	Origination Date:		Agenda [Date:	
Department of Pu	blic Works & E	Engineering		5/31/07			JUN 1 3 20	0 07
Pirector's Signar Michael S. Marco	Ilmts.	1308		Council District at		E	JUL 0 3	387 2007
For additional information contact: Jun Chang, P.E. 4 (713) 837-0433			Date and identification of prior authorizing Council action:					
70% of the cost to	per Participation	on Contract be roximately 4,2	95 linear f	City and Middlebury eet of water line, 3,9 rm sewer line in Clea	53 linea	r feet of sai	nitary sewe	r line
Amount & Source	of Funding:	\$461,639.06 \$420,000.00 \$881,639.06	Homeles	Sewer System Cons s & Housing Consol propriation	olidated idated F	Constructi und 4501	on Fund N	o. 8500
Specific Explanate Article IV of Chapter	er 47 of the C	Code of Ordina	ances, Hou	uston, Texas (Housto	on Code) included	provisions	for City

he construction of water and sewer mains by a developer. In January, 2001, City Council amended Chapter 47 by approving Section 47-164 of the Code, providing for the City and a developer to enter into a cost-sharing agreement under which a developer of single family residences designs and constructs the mains necessary to serve the development (water and wastewater) and dedicates them to the City in exchange for 70% reimbursement of the construction cost and 100% of the design cost. The Ordinance also provides for the City to reimburse the developer 100% of the cost to design and construct storm water mains and expurtenances, up to a maximum of \$3,000.00 per lot, if the homes qualify as affordable housing (sell for less than the median price of a house in Houston). The Ordinance further allows the City to pay interest costs incurred by the developer. The developer will be reimbursed after 25% of the residences have been built. The developer has eighteen (18) months from the date of the contract to begin construction and three (3) years from the beginning of construction to complete the number of houses necessary for reimbursement. As of February, 2005, all 70% Developer Participation Contracts contain specific provisions to ensure that the projects will facilitate development single-family, owner-occupied residences.

Niddlebury Properties, L.P., proposes to construct approximately 4,295 linear feet of water line, 3,953 linear feet sanitary sewer line and 3,752 linear feet of storm sewer line to serve the 140-lot subdivision, Clearwood Crossing Section Four. The maximum amounts to be reimbursed are as follows:

REQUIRED AUTHORIZATION:	20JZC188	ทภ
F&A Budget:	Other Authorization:	Other Authorization: Andrew F. Icken, Deputy Director Planning & Development Services

SUBJECT: Developer Participation Contract between City of Houston and Middlebury Properties, LP., for the construction of water and sanitary sewer.

Originator's Initials

Page 2 of <u>2</u>

Water

70% of construction cost (including

interest & 5% contingency):

\$140,094.71

design cost:

\$26,101.31

total:

\$166,196.02

Wastewater

70% of construction cost(including

interest & 5% contingency):

\$249,043.31

design cost:

\$46,399.73

total:

\$295,443.04

Storm Sewer (Including appropriate detention)

100% of construction cost (including

interest & 5% contingency):

\$357,000.00

design cost:

\$63,000.00

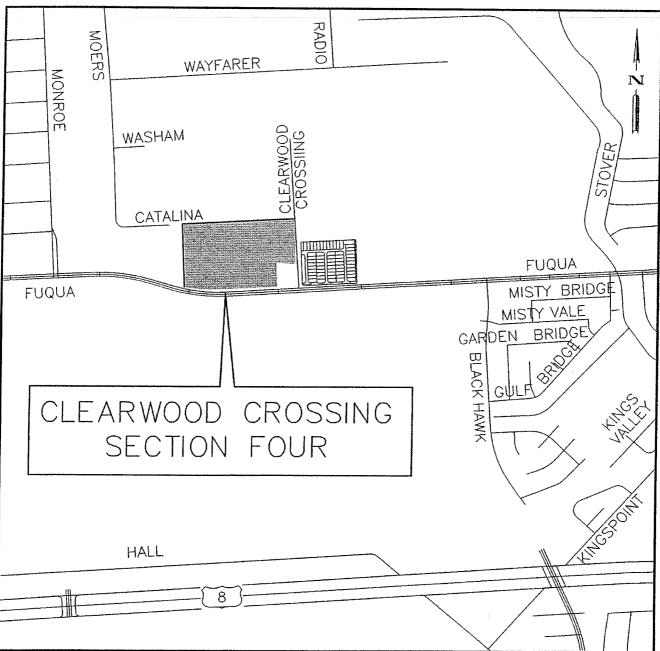
total:

\$420,000.00

Upon approval of this agreement, the Developer will proceed with preparation of construction drawings and specifications for the project. The project will then be advertised by the Developer in accordance with state bid laws. The Department of Public Works and Engineering will inspect the construction of the mains and review the final construction cost to determine the actual amount of the City's share.

AFI:JC:MAS:tp

c: Marty Stein Craig Foster John Sakolosky



VICINITY MAP

HARRIS COUNTY KEY MAP 575 U GIMS MAP 5651B & 5651D

TO: Mayor via City Secretary REQUEST FOR COUNCIL ACTION SUBJECT: Accept Work Page Apache Services, Inc. 1 of 2 SHAPE Community Center WBS No. Y-00P013-0002-4 FROM (Department or other point of origin): **Origination Date** Agenda Date Building Services Department 6.19.07 DIRECTOR'S SIGNATURE: Council District affected: Issa Z. Dadoush, P.E. D For additional information contact: Date and identification of prior authorizing Council action: Ordinance 2005-1239; dated 11/16/05 Jacquelyn L. Nisby Phone: 713-247-1814 RECOMMENDATION: Pass a motion approving the final contract amount of \$827,303.87, accept the work, and authorize final payment. Amount and Source of Funding: No Additional Funding Required F & A Budget: **Previous Funding:** \$250,000.00 CDBG BFY97/132/32/3238/NFAR/3109/C634 \$166.775.00 CDBG BFY98/132/32/3238/NFAR/3109/C731 \$492,725.00 CDBG BFY01/132/25/1420/NFAR/3109/C022

SPECIFIC EXPLANATION: The Building Services Department recommends that City Council approve the final contract amount of \$827,303.87 or 4.46% over the original contract amount, accept the work, and authorize final payment to Apache Services, Inc.

PROJECT LOCATION:

\$909,500.00 TOTAL

SHAPE Community Center

3903 Almeda Road (493X)

PROJECT DESCRIPTION: The project demolished and reconstructed the SHAPE Community Center, including demolition of existing structures, foundations, utilities and paving, site clearing, site utility work, reinforced concrete paving and foundations, structural steel, carpentry work, cabinetry, thermal and moisture protection, fireproofing, doors, windows and hardware, HVAC, plumbing, electrical work and installed electrical conduit for owner furnished communications system.

The design consultant and construction manager for this project was Lay-Su & Associates, Inc.

CONTRACT COMPLETION AND COST: The contractor completed the project within the contract time, plus an additional 68 days approved by Change Order 4. The final cost of the project, including Change Orders 1 - 4, is \$827,303.87, an increase of \$35,303.87 over the original contract amount.

·	REQUIRED AUTHORIZATION	CUIC ID# 25RAV167
Building Services Department: Mendy Jegs Wendy Teas Heger, AIA Chief of Design & Construction Division	Other Authorization	Housing and Community Development Department: Richard Celli Director

F&A 011.A REV. 3/94

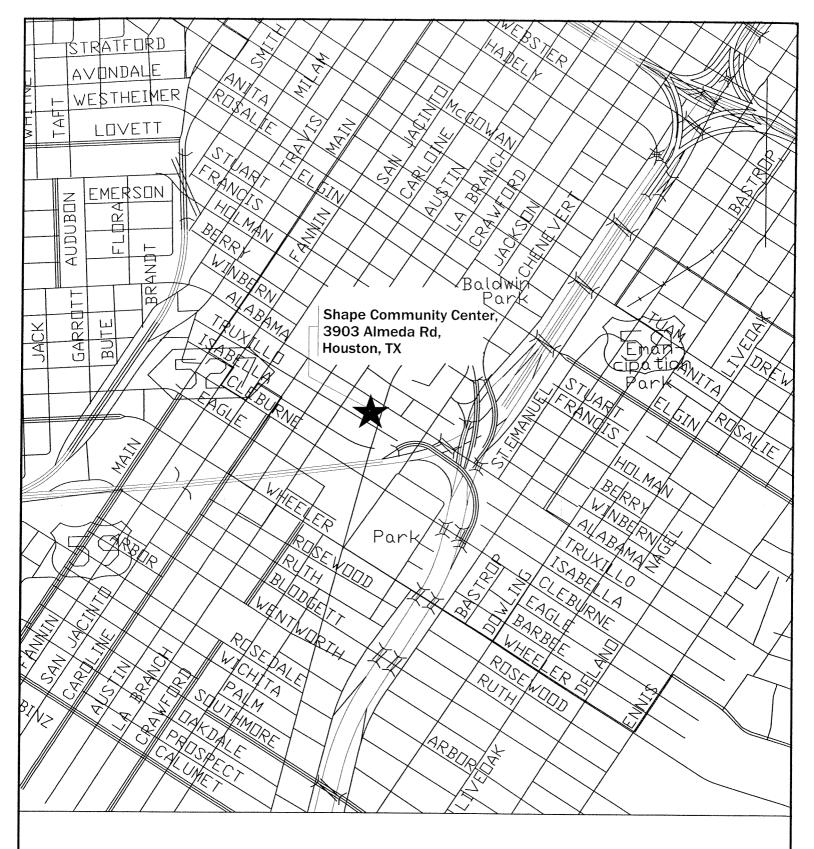
Agenda

Date	SUBJECT:	Accept Work Apache Services, Inc. SHAPE Community Center WBS No. Y-00P013-0002-4	Originator's Initials	Page 2 of 2

PREVIOUS CHANGE ORDERS: Change Order 1 was the result of an unforeseen condition discovered during excavation that replaced an existing sanitary sewer line and demolished an existing concrete foundation wall under the building pad. Change Order 2 relocated the existing Centerpoint guy wire and installed cast iron waste and vent piping in place of the specified PVC. Change Order 3 installed a chain link fence enclosure around the AC condensing units, replaced existing storm sewer clean out with a catch basin, and granted a time extension. Change Order 4 installed acoustical wall carpet, painted the exposed roof structure in the activity room, refinished the existing pole mounted S.H.A.P.E. street sign, and installed a new sign on the Almeda side of the building.

MA QON . IZD:WTH:RAV:JLN:JWA:mp

c: Marty Stein; Laura Ortiz; Jacquelyn Nisby; Wendy Teas Heger, AIA; Kim Nguyen; James Tillman IV; File 1108



Shape Community Center 3903 Almeda Houston, Tx

COUNCIL DISTRICT "D"

KEY MAP NO. 493X

TO: Mayor via City Secretary

REQUEST FOR COUNCIL ACTION

	SUBJECT: Approve an agreement with the Houston Ar	ts Alliance	Category #	Page Ager da
	FROM (Department or other point of origin):	0	rigination Date	Agenda Date
	Convention & Entertainment Facilities Department		une 5, 2007	JUN 2 7 2007
	DIRECTOR'S SIGNATURE:	C	ouncil District af	fected:
7	Dawn Ullrich Dawn Yullrich	A	<u> </u>	,
	For additional information contact: Dawn Ullrich Stephen Lewis 713/853-8083 713/853-8888		ate and identification	_
	RECOMMENDATION: (Summary)			
	Amount of Funding: \$10,036,000 (estimate)	F & A Budget:		
	[X] Enterprise Fund			
L	Civic Center Facility Revenue Fund \$10,036,0	00		

SPECIFIC EXPLANATION:

Fiscal year 2008 marks the 30th year of the public/private partnership of the City of Houston and the Houston Arts Alliance ("HAA"--formerly known as the Cultural Arts Council of Houston and Harris County) in support of the arts in Houston. This long-standing collaboration has proved highly effective in developing the nonprofit arts community and providing vital services to citizens and visitors in Houston. In the three decades of this partnership, Houston's nonprofit arts sector has grown significantly. Today, more than 150 nonprofit arts groups provide Houston's citizens and visitors with a vibrant and diverse array of arts and cultural programs. The many artistic offerings contribute significantly to the enjoyment, enrichment and entertainment of Houstonians and visitors who participate in the public programs offered by Houston's galleries, museums, concert halls, theaters, lecture halls, and festivals. The variety and diversity of the artistic offerings, supported by the City of Houston through the Houston Arts Alliance, has helped to secure Houston's position as a premier arts city in Texas and the United States.

The agreement specifies that the City make quarterly payments to HAA in an amount equal to 19.3% of the City's gross hotel occupancy tax ("HOT") receipts. Based on estimated HOT revenues of \$52,000,000, it is projected that HAA will receive \$10,036,000 in FY08.

The proposed level of funding will allow HAA to assist artists and organizations and continually strengthen Houston's cultural fabric. As with prior agreements, HAA is required to distribute City HOT funds in the following manner: 24% to the Theater District Improvement, Inc., 18% to the Houston Museum District, 16% to the Miller Theatre Advisory Board, and 2.5% to the City's Initiative Program. The remaining HOT funds are utilized by HAA for grants, programs, education, outreach, and operating costs.

To effectively serve its constituents, HAA will continue its work to publicize the programming of the arts community and enhance the technological capabilities of individual organizations. HAA's management assistance program, known as Management Assistance and Services, provides programs that improve the administrative and management capabilities of small and emerging organizations.

The Convention & Entertainment Facilities Department recommends approval of the FY08 agreement between the City of Houston and HAA.

REQUIRED AUTHORIZATION

F&A Director: Other Authorization: Other Authorization:

NDT

TO: Mayor via City Secretary

REQUEST FOR COUNCIL ACTION

SUBJECT:		Category	Page Agenda
Contract with the Greater Houston Convention and Vi	sitors Bureau	#	1 of Item
			149 44
		<u> </u>	///
FROM (Department or other point of origin):		Origination Date	Agenda Date
Convention & Entertainment Facilities Department		June 5, 2007	1111 0 7 2007
f			0 3 2007
DIRECTOR'S SIGNATURE:		Council District af	fected:
Dawn Ullrich Down Which			
Dawn Ulirich 1000 CCCC		All	
For additional information contact:		Date and identifica	ation of prior
Stephen Lewis (713) 853-8888		authorizing Counc	il action:
Genaro Peña (Aviation) (281) 233-1808			
RECOMMENDATION: (Summary)	-		
Approve the FY08 contract between the City of Houst	on and the Gre	eater Houston Con	vention and Visitors
Bureau			
Amount of Funding:	F & A Budge	t:	
\$12,810,000 (estimate)			
[x] Enterprise Fund			
Civic Center Facility Revenue Fund \$11,960,000 (est	timate)		
Civic Center Facility Revenue Fund \$250,000			
HAS Revenue Fund \$600,000			
SPECIFIC EXPLANATION:		***************************************	

The City of Houston enters into an annual contract with the Greater Houston Convention and Visitors Bureau ("GHCVB") to solicit convention business and promote tourism. The City makes quarterly payments to the GHCVB in an amount equal to 23 percent of the City's gross hotel occupancy tax receipts. Based on estimated HOT revenues, it is projected that the GHCVB will receive \$11,960,000 in FY08, plus \$850,000 for the Cooperative Marketing Program, as described below.

This funding allows the GHCVB to serve meeting planners and Houston's extensive hospitality industry. The contract includes a strong emphasis on convention sales. As a part of the contract, the GHCVB provides funds for advertising the George R. Brown Convention Center, the Theater and Museum Districts, and other major attractions. The GHCVB also funds the Houston International Protocol Alliance and the Houston Film Commission.

The Convention & Entertainment Facilities Department will provide \$250,000 and the Houston Airport System will provide \$600,000 to fund the Cooperative Marketing Program. The Cooperative Marketing Program includes national and international marketing efforts to promote Houston and its Airport System, including funds for public and media relations, international advertising, trade shows, sales/media missions, and international inbound familiarization trips.

The Convention & Entertainment Facilities Department and the Houston Airport System recommend Council approval of an FY08 contract with the Greater Houston Convention and Visitors Bureau.

	REQUIRED AUTHORIZATION	NDT
F&A Director:	Other Authorization:	Other Authorization:

TO: Mayor via City Secretary	REQUEST FOR COUNCIL A	CTION	RCA	#
SUBJECT: An Ordinance creating Zone.	the Action Box Reinvestment	Category #	Page 1 of	Agenda Item#
FROM: (Department or other point Finance & Administration Department		Origination I June 22, 200		Agenda Date JUN 2 7 2007
DIRECTOR'S SIGNATURE:	Haram	Council Dist District "A" -	ricts affecte CM Lawrence	d: 311 0 3 2007
For additional information contact Tom Mesa Julia Gee RECOMMENDATION: (Summary)	Phone: (713)837-9857 Phone: (713)837-7828	Date and ide authorizing (he Action Box	Council Acti	on:
Amount of Funding: Not Applicable			F&A Budge	et:
SOURCE OF FUNDING: [] Ge [] Other (Specify)	eneral Fund [] Grant Fund	[] Ente	rprise Fund	
SPECIFIC EXPLANATION: If the during the abatement period increvenues increase \$75,060 over curvenues \$	reases by \$46,288. After the arrent revenues. Itment is requesting the City Cou Action Box Reinvestment Zone. Eval of a tax abatement agreem 1,000 square foot corrugation f	e abatement ncil designate Such action vent for Action acility and \$6	period, the a 20.6425 ac will enable the Box Co., In .88 million in	average annua cre site located at e City of Houston c. to support the n machinery and
Total abatable investment is estimate 25 new full time jobs. The public he 2007. The project and the proposed of Houston Tax Abatement Ordinance	earing on the Tax Abatement R Tax Abatement Reinvestment Z	leinvestment Z one meet the o	Zone will be l criteria establ	held on June 27
Approval is recommended.				
cc: Marty Stein, Agenda Director Anna Russell, City Secretary Arturo Michel, City Attorney Deborah McAbee, Senior Assi	stant City Attorney REQUIRED AUTHORIZATION	DN .		
F&A Director:	Other Authorization:	Other A	Authorization	:

011.A Rev.

	REQUEST FOR COUNCIL AC	CTION			
TO: Mayor via City Secretary	,		RC	A#	
SUBJECT: Approve an Ordinan execute a Tax Abatement Agreement. Inc.	ce authorizing the Mayor to ent with Action Box Company,	Category #	Page 1 d	Agenda 5 OA	Item#
FROM: (Department or other point Finance & Administration Department	of origin): t	Origination June 22, 200		Agenda	Date 2007
DIRECTOR'S SIGNATURE:	huson	Council Dist District "A" -			3 2007
Tom Mesa Julia Gee	Phone: (713)837-9857 Phone: (713)837-7828	Date and ide authorizing	Council Ac	tion:	
RECOMMENDATION: (Summary) Agreement with Action Box Company	Approve an Ordinance authoriz , Inc.	ing the Mayor	to execute	e a Tax Aba	atemer
Amount of Funding: Not Applicable			F&A Budg	get:	
SOURCE OF FUNDING: [] Ger [] Other (Specify)	neral Fund [] Grant Fund	[] Ente	rprise Fund	d	
SPECIFIC EXPLANATION: If the puring the abatement period increase \$75,060 over curl. Action Box Company, Inc., a manufa with its headquarters in Houston. Purioducts for wholesale and retail sales	eases by \$46,288. After the rent revenues. cturer of corrugated box producted control	e abatement	period, the	e average	annua
Since its original tax abatement approach the company has seen its sales total does not have the capability to manu company purchases the board raw transportation expense as a compone Houston area. The company has an increased board quality control and be important standard of their business we	\$27,000,000, an increase of 50 facture the corrugated sheet both material from corrugators in Solent of its cost of goods sold. The opportunity to manufacture its etter control of board delivery ti	0% from 1999 pard for the bo an Antonio, V pere are no otl s own corruga mes. Action l	sales. Cu	rrently, Acti luces. Rath Dallas, resu rugators with with cost s	ion Box ner, the ilting ir thin the
Action Box is proposing to construct a to manufacture their own corrugated time jobs.	n 80,000 square foot corrugation boards. The project would reta	n facility with n in 104 full tim	ew machine e jobs and	ery and equ create 25 r	iipment new full
Total abatable investment is estimated	to be \$8,921,500 and is the sub	ect of this rec	quest.		
cc: Marty Stein, Agenda Director Anna Russell, City Secretary Arturo Michel, City Attorney Deborah McAbee, Senior Assis	stant City Attorney				
	REQUIRED AUTHORIZATIO	N	4-11		
F&A Director:	Other Authorization.	Other A	Authorizatio	n:	

011.A Rev.

TO: M	layor via City Secretary	REQUEST FOR COUNCIL A	ACTION		
SUI		nce to approve the Fiscal Year	Category # 1	Page 1 of	Agenda Ite
Fina	OM: (Department or other po ance & Administration	oint of origin):	Origination D June 15, 2007	Date	5 Agenda Date W
42	RECTOR'S SIGNATURE:	Bhuson	Council Distr	icts affe	March Control
Rob		tact: Phone: 713-837-9661 Phone: 713-837-9857	Date and ider authorizing C	ntification	on of prior Action:
City	COMMENDATION: (Summar)		ີ ປ8 Operating Bເ	Jdget foi	r TIRZ No. Ten
Sou		ding Required		F&A	Budget
The Cou	cific Explanation: administration has undertaken ncil Committee on Regulation, 8 TIRZ budgets.	en a comprehensive review of pro , Development and Neighborhood	oposed FY08 T d Protection cor	IRZ bud vened t	lgets. In addition, the coreview and discus:
The (Lake	Finance & Administration Depa e Houston).	artment8recommends approval o	f the FY08 opera	ating buc	dget for TIRZ No. Ter
•	Total Operating Budget for \$3,103,198 for Project Cos	FY08 \$8,269,004, which include: sts.	s \$5,165,806 fo	r require	ed fund transfers and
•	The FY08 Operating Budge and overhead. The Zone authe TIRZ. The Zone must a	et includes \$450,000 for capital e uthority has a third-party administ advise the Director of any budge lesser \$400,000 or 5% or more r	trator to manage et amendments	e redeve	elopment activities of
•	In FY08, F&A will investiga TIRZ. F&A will work with the	ate potential settlements with some Zone financial advisor, consultar feetain outstanding obligations.	me of the deve	loners in	n the Lake Houston
					74 74
	nments: TIRZ Profile and FY08	•			
cc:	Marty Stein, Agenda Director Anna Russell, City Secretary		nior Assistant Ci orney	ty Attorr	ney
		REQUIRED AUTHORIZATION	NC		
F&A [Director:	Other Authorization:	Other A	uthoriza	ation:

CITY OF HOUSTON FINANCE & ADMINISTRATION FISCAL YEAR 2008 TIRZ PROFILE **Fund Summary**

Fund Name: Lake Houston TIRZ

TIRZ: #10

Department Name: Finance & Administration

Fund Number: **7558/65**

P	Base Year:	Created 1997; expanded in 1999	
R	Base Year Taxable Value:	\$ 8,959,080	
0	Project Plan Taxable Value (TY2007):	\$ 615,037,000	
F	Current Taxable Value (TY2007):	\$ 405,646,456	
l r	Acres:	1779	i
, l	Administrator (Contact):	Bill Calderon	ł
L	Contact Number:	713-541-0447	
E			

Zone Purpose:

N A R R

A

T

I

 \mathbf{V}

E

Lake Houston TIRZ was created to replace several Municipal Utility Districts that were absorbed by the City in the 1996 Kingwood Annexation. The TIRZ provided replacement financing mechanism for water, sewer, drainage costs for the development of residential subdivisions by Friendswood Development along the lake. The 1999 expansion enabled three additional developers to utilize the TIRZ financing.

Accomplishments in FY07 (Projects Underway):

Friendwood has continued development of their acreage. They have completed and have been reimbursed for costs associated with a City identified waster water line project; they have also requested that the City amend the development agreement to add an additional \$3.5 million in infrastructure needed to complete development of their land. Amvest/Skymark development has completed more than 140 homes on their parcels of land; Kingwood Partners development interests were assigned to two entities set up by Michael Tenzer and have begun development of their acreage; City and zone have initiated engineering work on the extension of North Park Drive through the City's Public Works and Engineering Department; a review of the zone's legal description has been completed to enable corrective action on the zone's boundary description.

P		Total Plan	Cumulative Expenses (to FY07)		Variance
R	Capital Projects:				
O	Water Sewer Drainage	19,525,000	29,757,957	\$	(10,232,957)
J	Wastewater Treatment	7,000,000	~	\$	7,000,000
E	Street Reconstruction	5,000,000	-	\$	5,000,000
$\overline{\mathbf{C}}$					
T					
	Total Capital Projects	\$ 31,525,000	\$ 29,757,957	S	31,525,000
P	Affordable Housing	-		\$	51,525,000
r	Education Facilities	60,000,000	14,570,224	\$	45,429,776
L	Financing Costs	6,348,110	13,169,196		(6,821,085)
\mathbf{A}	Administration Costs	540,000	418,818	-	121,182
N	Creation Costs	260,000	185,763	\$	74,237
'	Total Project Plan	\$ 98,673,110	The state of the s	\$	70,329,110

	Additional Financial Data	2	005 Budget	200	7 Projection	20	08 Budget
	Debt Service	\$	1,217,339	\$	678,473		677,898
	Principal	\$	-	\$	241,227	\$	252,714
D	Interest	\$	-	\$	437,246	\$	425,184
E		Balai	nce as of 6/30/06	Balan	ce as of 6/30/07	Balan	ce as of 6/30/08
B T	Year End Outstanding Bond Debt	\$	8,427,494	\$	8,186,267	\$	7,933,553
	Bank Loan	\$					
	Developer Agreement	\$	7,836,368	\$	7,836,368	\$	7,836,368
	Other			\$	-	\$	-

Fund Summary

Fund Name: Lake Houston Tax Increment Reinvest Zone

TIRZ: #10

Department Name: Finance & Administration Fund Number: 7558/65

TIRZ Budget Line Items	T	2005 Budget	1	2007 Projection	Τ	2008 Budget
Available Resources	+		+			
Beginning Fund Balance	+		+		+-	
Restricted Funds - Capital Projects (MUD)	\$	_	8	_	\$	
Restricted Funds - Affd. Housing	\$	_	\$	_	\$	·
Restricted Funds - Bond Reserve	\$	_	\$	_	\$	•
Unrestricted Fund Balance	s	1,839,362	\$	1,817,864	1	2,078,599
Total Beginning Fund Balance	S	1,839,362	\$	1,817,864	-	2,078,599
TIRZ Revenues			1		Ŧ	
City		1 470 500		1.050.100		2 22 4 22 2
ISD	\$	1,478,502	\$	1,872,139	\$	2,324,233
County	\$ \$	3,642,398 387,060	\$	4,706,291	\$	5,775,195
Community College	\$	387,000	\$	481,954	\$	-
Total Revenues	\$	5,507,960	\$	7,060,384	\$	8,099,428
			_	7,000,384	ļ	0,099,420
Bond Proceeds	\$	3,000,000	\$	-	\$	
Loan Proceeds	\$		\$	-	\$	
Grant Proceeds	\$	-	\$	_	\$	
Other	\$	2,500,000	\$	-	\$	-
Total Available Resources	S	12,847,322	\$	8,878,248	\$	10,178,027
Fund Transfers						
Affordable Housing	T					
City of Houston - Increment	\$	-	\$	-	\$	-
City of Houston - Debt Issue	\$	_	\$	-	\$	-
ISD Increment to Houston	\$	_	\$	_	\$	_
Harris County	\$	_	\$	-	\$	-
SD Education Set-Aside	\$	3,181,547	\$	4,096,757	\$	5,024,594
Municipal Services - Public Safety					ĺ	,
Administration Fee to General Fund						
COH Admin Fee (5%)	\$	98,925	\$	93,607	\$	116,212
Harris County Admin	\$	_	\$	24,098	\$	
ISD Admin	\$	-	\$	25,000	\$	25,000
Other	\$	-	\$	-	\$	· -
Total Fund Transfers	\$	3,280,472	\$	4,239,462	\$	5,165,806
unds Available for Project Costs	\$	9,566,850	\$	4,638,786	\$	5,012,221
Project Costs						
Administrative Staff	\$	-	\$	-	\$	
Administrative Consultant	\$	56,500	\$	42,000	\$	42,000
.egal - General Counsel	\$	15,000	\$	9,288	\$	15,000
Accounting/Audit	\$	4,000	\$	17,650	\$	7,000
rogram / Project Consulting	\$	-	\$	7,800	\$	7,800
Administrative Operating Expenses	\$	6,000	\$	3,500	\$	3,500
Capital Expenditures (See CIP for details)	\$	5,500,000	\$	-	\$	450,000
Developer / Project Reimbursements	\$	171,849	\$	1,801,476	\$	1,900,000
Oebt Issuance Costs	\$	-	\$	-	\$	_
Debt Service	\$	1,995,637				
Principal	\$	-	\$	241,227	\$	252,714
Interest Expense	\$	-	\$	437,246	\$	425,184
Refinance / Pre-Payments						
otal Expense	S	7,748,986	\$	2,560,187	\$	3,103,198
otal Budget	\$	11,029,458	\$	6,799,649	\$	8,269,004
esources Less Transfer and Expenses	S	1,817,864	\$	2,078,599	\$	1,909,023
lanned Ending Fund Balance:	l	1				
lanned Ending Fund Balance: Restricted Funds - Capital Projects (MUD)	\$	-	\$	-	\$	-
	\$ \$	l l	\$ \$	-	\$ \$	-
Restricted Funds - Capital Projects (MUD)		-		-		-

2008 - 2013 CAPITAL IMPROVEMENT PLAN TIRZ No. 10 - Lake Houston Redevelopment Authority

	Culmulative Total	(To Date)	450.000	450.000	
	Total 2008-2013		450,000	450,000	
	2013		•		
sands)	2012		•		
FY Planned Appropriations (\$ Thousands)	2011		,	,	
inned Appropri	2010		1	1	
FY Pla	2009		1	j	
	2008	0.00	450,000	450,000	
	Projected 2007		•	,	
	Through 2007		+	•	
	Project	T-1001 North Park Drive		Totals	
	ON N	T-1001			
Council	District	ш			

CITY OF HOUSTON - TIRZ PROGRAM Finance and Administration Fund Number: 7558/65

CITY OF HOUSTON - TIRZ PROGRAM Finance and Administration

2008 - 2013 CAPITAL IMPROVEMENT PLAN TIRZ No. 10 - Lake Houston Redevelopment Authority CIP Sources by TIRZ

				FY Pla	FY Planned Appropriations (\$ Thousands)	tions (\$ Thous	ands)			
Source of Funds	Through 2007	Projected 2007	2008	2009	2010	2011	2012	2013	Total 2008 -2013	Culmulative Total (To Date)
TIRZ No. 10										
TIRZ funds	•	•	450,000	a	ı	1	,	,	450.000	750 000
Revenue bond proceeds	\$	•			,	,				000,000
Proceeds from bank loan	•		ı	,					,	
Developer Advance/Reimbursement	'	1		,	,	'		:	1	1
City of Houston	ı	ŧ			1					
Grants	-	f	1		,			7		1
Other	1			,	•	3			,	
Project Total	•		450,000	1		•	-	1	450,000	450.000

Project: North Park Drive	Ve			City Coun	City Council District	Key Man					
				Location:		Geo. Ref.:		WBS.:		T-1001	
- 1				Served:	ш	Neighborhood:	:poo				
Description: Expansion of segment of North Park Drive from 2	egment of North	Park Drive	from 2			Operating	and Mainten	ance Costs	Operating and Maintenance Costs: (\$ Thousands)	ds)	
lanes to 4 lanes.	·.				2008	2009	2010	2011	2012	2013	Total
				Personnel				Open digrade de la reini di constitución de la reini d	And the second of the second o	demon if it play some commanders of digital motion.	- - -
				Supplies							CONTRACTOR AND
Justification: Road currently narrows from 4 lanes to 2	narrows from 4		lanes for a	Svcs. & Chgs.			TO CONTROL CON	TO THE STREET AND ADDRESS OF THE STREET AND ADDRESS OF THE STREET, AND ADDR		No. of the Control of	987Y (98) (1,0 + 0) (1,0 +
snort segment impeding mobility.	mpeding mobili	. <u>`</u>		Capital Outlay		TERIORINA MATERIAL STATE SANCTONIO CONTROL	ALM NO mer concession who per my ground additionary		***************************************	***************************************	CANAMA STATEMENT TO COLUMN TO THE STATEMENT OF THE STATEM
				Total	- &	\$	8	ا چ	- &	- - - -	٠
				FTEs							
THE STREET STREET					Fiscal Yea	r Planned	Fiscal Year Planned Expenses	u			
Project Allocation	Project Expenses thru 6/30/06	2007 Budget	2007 Estimate	2008	2009	2010	2011	2012	2013	FY08 - FY13 Total	Culmulative Total
Phase											(10 Date
1 Planning		Of the strike of	NYMARA-AMPARAMENTAL AND		Physics described distinguished the company of the	track obstitutive exchanges some papagaga		Synfasti and department deal transcription and department of the second	ALTERNAL HANDSON STATES OF	·	······································
2 Acquisition		ON CALEBOOK ON CONTRACT STATES OF COMMENTERS	100010010000000000000000000000000000000	Vallet and the second s	TO THE PARTY OF TH	A the finite of the second of	TO COLUMN TO THE PARTY OF THE P	TO TO SERVICE TO SERVICE AND ADDRESS OF THE SERV			•
3 Design		The first contract of the cont		450,000	And produced addressed of the same of the same delical planes (soon)		ANTENNA (A) (A) (A) (A) (A) (A) (A) (A) (A) (A	Garage and a second of constitution of the con		450.000	450.000
				ANN A TOP OF THE REAL PROPERTY OF THE PROPERTY	MATTER TOTAL STANS CONTRACTOR CON	Consequence of the consequence o			Circles and Circle	-	
5 Equipment					Control of the Contro		***************************************			•	
6 Close-Out				NWAYA (WAYA) waka kuntuk kuntu	Martin Later commence			NO.	ATTA COLUMN TO THE COLUMN TO T	\$	
7 Other			Control of the Contro	Completion of the Completion o		region experience de description de			erest or to do not to the Assessment of the DE Magnetin con-	•	
	ระบบ เข้า เล่าสามาร์ เก็บ เล่า เล่า เล่า เล่า เล่า เล่า เล่า เล่า			Afficial as a classical de the action to construe of the plant pla			Subdeptify in was staff can include the constraint of the constrai	OSANO POR CARLOS CARROS PARAMENTOS CON CARROS CARRO	PANAMENTAL VERSIA SALAMAN SALA		
Other Sub-Total:	\$	ر ج	€5	<i>\</i>	·	er	er er	Ð	6	1	€
			<u> </u>	+)	→	•		9	θ.	- Φ
Total Allocations	· \$	· +	· •	\$ 450,000	, \$	\$	- ↔	\$	- 49	\$ 450,000	\$ 450,000
Source of Funds											
TIRZ Increment Revenue				450,000						\$ 450,000	450,000
TIRZ Increment Bond Funds Grant Funds				10000000000000000000000000000000000000							
NOOCIAAANAAAAAAAAAAAAAAAAAAAAAAAAAAAAAAA		100000000000000000000000000000000000000		7/2 Y (7/2) Y (7/4 de 14/7 (4/4 - 4/2) X (3/4) X (4/4		Season Company of March March Tolking (1947) And			*************************************	-	
Total Funds	. \$	- &	- \$	\$ 450,000	- \$	<u>-</u>	· &	\$	\$	\$ 450,000	\$ 450.000
										1	1

TO: Mayor via City Secretary	REQUEST FOR COUN	CIL ACTION		RCA# 7427
Subject: Formal Bids Received for C Speed Humps for the Public Works S25-C22390			Category # 1 & 4	Page 1 of 1 Agenda Ite
FROM (Department or other point of or Calvin D. Wells	rigin):	Origination l	Date	Agenda Date
City Purchasing Agent , Finance and Administration Departr	ment	June 20	0, 2007	JUN 2 7 2907 Jun 0 3 2007
DIRECTOR'S SIGNATURE For additional information contacts	,	Council Distr All	ict(s) affected	
Gary Norman P	Phone: (713) 837-7425 Phone: (713) 247-1735			orior authorizing
Approve an ordinance authorizing the Construction Fund (Fund 4506) and \$565,100.00 and contingencies (5% \$28,255.00 for a total amount not to the Public Works & Engineering De	d award a contract to ISI (6 for unforeseen changes o exceed \$593,355.00 for	Contracting, I within the so	Inc. on its lov	w bid in the amount of) in the amount of
Award Amount: \$593,355.00				F & A Budget
\$593,355.00 Street and Bridge Cor	nsolidated Construction F	und (4506)	WBS N-000	660-0008-4
\$593,355.00 out of the Street and Brithat City Council approve a two-year Contracting, Inc. on its low bid in the atthe scope of work) in the amount of \$\frac{1}{2}\$ installation of speed humps for the Iterminate this contract at any time upon This project was advertised in according prospective bidders viewed the solicitiemized below:	contract, with a one-year amount of \$565,100.00 an \$28,255.00 for a total amo Public Works & Engineer on 30-days written notice t ordance with the requiren	option to ext ad contingence unt not to exc ing Department to the contract	tend, for a to ies (5% for u beed \$593,35 ent. The Cit tor.	tal three-year term, to IS nforeseen changes within 55.00 for construction and y Purchasing Agent may xas bid laws Fourteen
Company 1. ISI Contracting, Inc. 2. Spring Equipment Company, Inc.	Total Am \$ 565,10 \$1,391,70	00.00 00.00		
 Due to the disparity between the line. The discussion and review the that its bid includes all cospecifications. Based on the company can perform the specifical disparation. 	e scope of work for this pusts sts associated with performation and strateger of aforementioned, Strateger	roject. ISI Co rming the w ic Purchasing	ontracting, Ind ork called f	c.'s representative stated or in the published bid
The scope of work requires the const transportation necessary for the const are warranted for one year upon comp	ruction and installation of	speed humps	citywide. Ma	naterials, supervision and aterials and workmanship
	REQUIRED AUTHOR	IZATION		
F&A Director:	Other Authorization:		Other Author	ization:

f,	TO: Mayor via City Secretary	OR COUNCIL ACTION		200
	Subject: Formal Bids Received for Submersible Portion for the Public Works & Engineering Department S30-L22069	ump Repair Services	Category #	Page 1 of 2 Agenda Item 55 35 37
	FROM (Department or other point of origin): Calvin D. Wells	Origination 1		Agenda Date
	City Purchasing Agent Finance and Administration Department	·	1, 2007	J UN 2 7 20 07
4	DIRECTOR'S SIGNATURE	All	rict(s) affected	
	For additional information contact: Gary Norman Ray DuRousseau RECOMMENDATION: (Summary) Phone: (713) 83 Phone: (713) 24	7-7425 Council Action	ntification of on:	prior authorizing
	Approve ordinances awarding various contracts, a \$6,850,000.00 for submersible pump repair service	s shown below, in a tot es for the Public Works	al amount n & Engineer	ot to exceed ing Department.
	Estimated Spending Authority: \$6,850,000.00			F & A Budget
	\$6,850,000.00 Water & Sewer System Operating	Fund (8300)		
	SPECIFIC EXPLANATION: The City Purchasing Agent recommends that Cit contracts, with two one-year options to extend, for a \$6,850,000.00 for submersible pump repair service: Purchasing Agent may terminate these contracts at a contracts will be used to repair the electric motor ar than 1-HP to 125-HP. Submersible pumps are use plants located throughout the City.	rive-year term, as shown is for the Public Works any time upon 30-days wand pump assemblies of	i below in a t & Engineerii vritten notice	otal amount not to exceed ng Department. The City to the contractor. These
	The project was advertised in accordance with the prospective bidders viewed the solicitation document outlined below:	requirements of the Si on SPD's e-bidding we	ate of Texa bsite and thi	s bid laws. Twenty-nine ree bids were received as
1927	Hahn Equipment Company, Inc.: Award on its low amount not to exceed \$2,150,000.00.	bid for submersible pur	np repair se	rvices (Flygt Group) in an
	 COMPANY Hahn Equipment Company, Inc. Coastal Pump Services, Inc. Pumps of Houston, Inc. 	TOTAL AMOUNT \$4,215,759.00 \$4,958,562.08 \$5,851,649.75		
The state of the s	Coastal Pump Services, Inc.: Award on its low Groups) in an amount not to exceed \$1,100,000.00.	bid for submersible pu	mp repair se	ervices (KSB and Myers
77.7	1. Coastal Pump Services, Inc. 2. Pumps of Houston, Inc.	TOTAL AMOUNT \$2,091,586.88 \$2,339,545.25		

REQUIRED AUTHORIZATION F&A Director: Other Authorization: Other Authorization:

<u>Pumps of Houston, Inc.:</u> Award on its low bid for submersible pump repair services (Miscellaneous Group) in an amount not to exceed \$3,600,000.00.

Date:	Subject: Formal Bids Received for Submersible Pump Repair	Originator's	Page 2 of 2
5/4/2007	Services for the Public Works & Engineering Department	Initials	
	S30-L22069	RM	

COMPANY

TOTAL AMOUNT

Pumps of Houston, Inc.
 Coastal Pump Services, Inc.

\$5,466,064.00 \$5,472,197.78

• In the solicitation, the Strategic Purchasing Division (SPD) itemized potential repair scenarios (which may or may not occur) for submersible pumps to be repaired at various wastewater lift stations and treatment plants provided by the Department. This was done in order to establish fixed unit repair prices for the various types of submersible pumps over the next five years. Thus, the not-to-exceed amounts reflect the total estimated expenditures based on historical usage. Moreover, the total amount of each award shows the estimated expenditure if the City of Houston elects to fully utilize the various repair scenarios. Personnel from SPD met with representatives of the apparent low bidders to discuss the scope of work, and the City's intent to award a contract based on historical expenditures, as opposed to the total amount of their respective bids. All of the contractors confirmed in writing, that they would accept the contract.

The scope of work requires the contractors to provide all equipment, facilities, labor, materials, parts, supervision and transportation necessary to disassemble, inspect, and rewind or recondition the submersible pump motors, and reassemble and test the units. The contractors will also be required to inspect all the components and clean all parts before rewinding or reconditioning the pumps. After all repairs are made, the contractors will balance and test the rotors and impellers at their full voltage to ensure that the pump is performing at optimum level.

M/WBE Subcontracting:

This invitation to bid was issued as a goal-oriented contract with a 3% M/WBE participation level.

Hahn Equipment Company, Inc. has designated the below-named company as its certified M/WBE subcontractor.

Name

Type of Work

Dollar Amount

Houston Impeller Mfg.

Repair of Pump Components

\$64,500.00

Coastal Pump Services, Inc. has designated the below-named company as its certified M/WBE subcontractor.

Name

J&M Machine Works

Type of Work

Dollar Amount \$33,000.00

Machine Work

Pumps of Houston, Inc. has designated the below-named company as its certified M/WBE subcontractor.

Name

Type of Work

Dollar Amount \$108,000.00

J&M Machine Works

Machine Work

The Affirmative Action Division will monitor these awards.

Buyer: Richard Morris

Estima	ted Spending	Authority	
DEPARTMENT	FY 2007	OUT YEARS	TOTAL
Public Works & Engineering	\$445,000.00	\$6,405,000.00	\$6,850,000.00

CTO: Mayor via City Secretary R	EQUEST FOR COUNCIL AC	TION			R
SUBJECT: Inter-local agreement Institute (TTI) (Texas A&M Universitation and development. WBS N	sity system) for professiona	Category #	Page 1 of 1 5	Agend:	a Item
FROM: (Department or other point of Department of Public Works and E Traffic and Transportation Division	Ingineering	Origination 6-	Date 22 - 07	Agenda	a Date
DIRECTOR'S SIGNATURE: Michael S. Marcotte, P.E., DEE, Di	irector	Council Dist	trict affected:	JUL 0	3 2007
For additional information dontact: David C. Worley, P.E., Assistant D Gary Norman, Council Liaison, Pho		Date and ide Council Acti	entification of on:	prior autho	orizing
RECOMMENDATION: (Summary) Ciprovide professional engineering se	ty Council authorizes and a ervices and appropriate fun	pproves interagei ds.	ncy agreeme	nt with TTI	l to
Amount and Source of Funding: \$500,000 from Street and Bridge C	consolidated Construction F	und No. 4506.	F & A Budg	jet:	A
PROJECT NOTICE/JUSTIFICATION: professional engineering services. streets also increases. It is vital to through development of engineerin DESCRIPTION/SCOPE: The Texas performs cutting edge research and They are widely sought after by bot technologies and methodologies. T management technical guidelines a provide information and research of development of a variety of commu- and projects including Traffic Impact description of the professional servi highlighted below: Technology Transfer and Im Develop a technical manual	with the increase in popula citywide mobility to provide g policies, guidelines and p Transportation Institute (TT d analysis concerning a broth the private and public sechrough this project, TTI will and procedures for PWE's Ton the latest traffic managementation strategies and tools to Analysis, Quiet Zones and ce deliverables are outlined applementation — Assessmento include latest traffic and	tion density, the radequate traffic procedures. I) is an arm of Tead range of traffictors for their expensist in development technologies, to promote a value of traffic engine of the traffic engine of the traffic engine of the traffic engine of the traffic engine of transportation contracts.	number of verolanning and xas A&M Unicand transporentise in the laing traffic engineration Divise. TTI will also ariety of mobilization. A mocy agreement ering computencepts.	versity that tation issuatest gineering a support lity progratore detailed and are er needs.	City's nent at ues. and II as the ms
 Traffic Management System Intelligent Transportation Sy Technical Assistance – Provicing Congestion through operation Communication and Public Coprojects. 	s – Develop a technical eva stem (ITS) ride an evaluation of short a nal measures and new con	aluation and provi nd long term prog struction	de recommer	dle traffic	
LOCATIONS: Citywide					
cc: Marty Stein, Craig Foster, Laverne I	Hollins-McGlothen, Dan Krueg REQUIRED AUTHORIZA		Michael Ho D #20DCW3:	File	
F&A Director:	Other Authorization:	Other Authorizat		<u>ч м</u>	-
		Raymond Chong,	IDCL P.E.	7	

Deputy Director, Traffic & Transportation Division

(O: , Mayor via City Secretary

REQUEST FOR COUNCIL ACTION

	F&A Budget:	Other Authorization:		Other Authoriza	ition:	•
	REQUIRED AUTHORIZATION	CUIC ID #20I	IJ131 <i>ţ</i>			MOT
	K					
	SCOPE OF CONTRACT AND FEE: for Contract services and \$31,115.00 for	The total cost of this project project management.	et is \$342,2	65.00 to be appro	opriated as follows	: \$311,150.00
	LOCATION: This is a City-wide proje	ect with regional/sub-regiona	l detention	facilities to be an	nalyzed throughou	t the City.
	The tasks to accomplish this study are list exceed agreed upon amount. The contrelimbursable basis. The Additional Seradditional hydrologic or hydraulic model	tract also includes certain A rvices include surveying ser	dditional 3	Services to be nai	id either as a lum	n cum or on a
	<u>DESCRIPTION/SCOPE</u> : This project consists of the City's plan to investigat mitigation/detention facilities to negate receiving storm sewer systems, ditches,	te the practicality of the desi or lessen the negative impac	gn and co	astruction of certs	ain regional and /	or cub ragiona
	Amount and Source of Funding: \$3	342,265.00 Drainage Improv	ements Co	ommercial Paper S	Series F, Fund No	. 4030.
	Approve Engineering Services Contrac	et with Dodson & Associates	, Inc. and a	ppropriate funds.	•	
	RECOMMENDATION: (Summary)					
	For additional information contact: Reid K. Mrsny, P.E. Senior Assistant Director	e: 713-837-0452	Date and Council	l identification o action:	f prior authorizin	ıg
1	DIRECTOR'S SIGNATURE: Michael S. Marcotte, P.E. DEE	67	Council	District affected	:	ě.
	FROM (Department or other point of Department of Public Works and Engi		Originat 4/2	ion Date ⊱∕⊙7	Agenda D	ate 1-2-7-2887
	Analysis for the City of Ho WBS No. M-000296-0001	. for Regional / Sub-Regiona ouston 1-3	1 Stormwa	ter Detention	Page 1 of 2	Agenda Item
	Awayor via City Secretary	REQUEST FOR	, 000140	IL ACTION		•

Daniel W. Krueger, P.F. Deputy Director Engineering and Construction Division

REV. 3/06

SUBJECT:	Professional Engineering Services Contract between the City and
1	Dodson & Associates, Inc. for Regional / Sub-Regional Stormwater

Detention Analysis for the City of Houston

WBS No. M-000296-0001-3

Originator's Initials

Page 2 of <u>2</u>

M/WBE INFORMATION: Due to the complexity, scope and relative size of the project, there are very limited opportunities engage M/WBE firms in this study and the standard 24% M/WBE goal is not attainable. We have received a variance from the Affirmative Action and Contract Compliance of a 10% M/WBE goal.

The Consultant has proposed the following firms to achieve this goal.

	Name of Firms	Work Description	<u>Amount</u>	% of Contract
1.	B&E Reprographic, Inc.	Reproduction	\$ 11,150.00	3.57%
2.	Landtech Consultants, Inc.	Survey, Title Search and Acquisition Services	\$ 13,000.00	4.18%
3.	Berg-Oliver Associates, Inc.	Environmental Services	\$ 7,000.00	2.25%
		TOTAL	\$31,150.00	10.00%

MSM:DWK:RKM:HJ:LES:klw

S:/design/a-sw-div/wpdata/kwoodard/rca/regionaldetention

Susan Bandy
Velma Laws
Craig Foster

File No. M-000296-0001-3 (1.2)



CITY OF HOUSTON

Interoffice

Public Works and Engineering Department

Correspondence

To:

Velma Laws, Director

Affirmative Action and Contract

MAR - 1 2007

Compliance

From:

Senior Assistant Director

Engineering Branch

Engineering and Construction Division

Date:

February 27, 2007

Subject:

Professional Services Contract for City of

Houston Regional Detention Facilities Study

with Dodson & Associates WBS NO. M-000296-0001-3

The PWE department is in the process of entering into a contract with Dodson & Associates, Inc. for Professional Services in the amount of approximately \$300,000.00. The Professional Services pertaining to sophisticated engineering data collection and drainage analysis are highly specialized engineering services that are not offered by many engineering firms.

Due to the complexity, scope and relative size of this project, there are very limited opportunities to engage MWBE firms in this study and the standard 24% MWBE goal is unattainable. Therefore we request a variance from the standard goal to a lesser achievable goal of 10% MWBE participation.

If you have any questions, please contact me or Mr. Harish Jajoo, P.E., Managing Engineer, at (713) 837-0442.

Reid K. Mrsny, P.E.

RKM:HJ:LES:ack

S;\design\A-sw-div\WPDATA\Kurien\Memos\Laws.doc

CC:

Daniel W. Krueger, P.E. Joseph Kurian, Manager, AACC File No. M-000296-001-3 Read and Approved

ector

Dat

TO: Mayor via City Secretary REQUEST FOR COUNCIL ACTION Contract Award for York Street Reconstruction from Polk Street to SUBJECT: Page Agenda Item # Navigation. W.B.S. No. N-000698-0001-4. 1 of 2 FROM: (Department or other point of origin): **Origination Date:** Agenda Date: 6-21-07 Department of Public Works and Engineering DIRECTOR'S SIGNATURE Council District affected: mul some H. I Michael S. Marcotte, P.E. DEF For additional information contact: Date and identification of prior authorizing dud XM soms Council action: Reid K. Mrsny, P.E. Phone: (713) 837-0452 Senior Assistant Director **RECOMMENDATION: (Summary)** Accept low bid, award construction Contract and appropriate funds. Amount and Source of Funding: \$6,140,959.95 Street & Bridge Consolidated Construction Fund No. 4506. \$2,683,075.00 Water and Sewer System Consolidated Construction Fund No. 8500; (\$1,885,262.65 from WBS No. R-000500-0058-4 and \$797,812.35 from WBS No. S-000500-0058-4) \$8,824,034.95 Total Cost PROJECT NOTICE/JUSTIFICATION: This project is part of the Street & Bridge Capital Improvement Program (CIP) and is required to meet City of Houston standards and improve mobility. <u>DESCRIPTION/SCOPE</u>: This project consists of reconstruction of York Street from Polk Street to Navigation Boulevard with concrete pavement and curb, sidewalks and street lighting and underground utilities. The Contract duration for this project is 480 calendar days. This project was designed by WCW International, Inc. **LOCATION:** The project area is generally bound by Navigation on the north, Polk on the south, Lockwood on the east and Sampson on the west. The project is located in Key Map Grids 494-N and 494-S. BIDS: Bids were received on May 17, 2007. The six bids are as follows:

Bid Amount
\$7,600,913.95
\$7,702,799.55
\$7,851,894.80
\$7,890,012.75
\$7,997,412.58
\$8,076,612.49

REQUIRED AUTHORIZATION

F&A Budget:

Other Authorization:

CUIC# 20TC718
Other Authorization

MOT

Daniel W. Krueger, P.E., Deputy Director Engineering and Construction Division

REV. 3/06

Date	Subject:	Contract Award for York Street Reconstruction from Polk Street to Navigation. W.B.S. No. N-000698-	Originator's Initials	Page 2 of <u>2</u>
		0001-4.	10	

<u>AWARD:</u> It is recommended that this construction Contract be awarded to Total Contracting Limited with a low bid of \$7,600,913.95 and that Addendum Number 1 be made a part of this Contract.

PROJECT COST: The total cost of this project is \$8,824,034.95 to be appropriated as follows:

•	Bid Amount	\$7,600,913.95
•	Contingencies	\$380,046.00
•	Engineering and Testing Services	\$235,000.00
•	Project Management	\$608,075.00

Engineering and Testing Services will be provided by Alliance Laboratories, Inc. under contract No. 55039.

M/WBE PARTICIPATION: The low bidder has submitted the following proposed program to satisfy the 19 % M/WBE goal and 3 % SBE goal for this project.

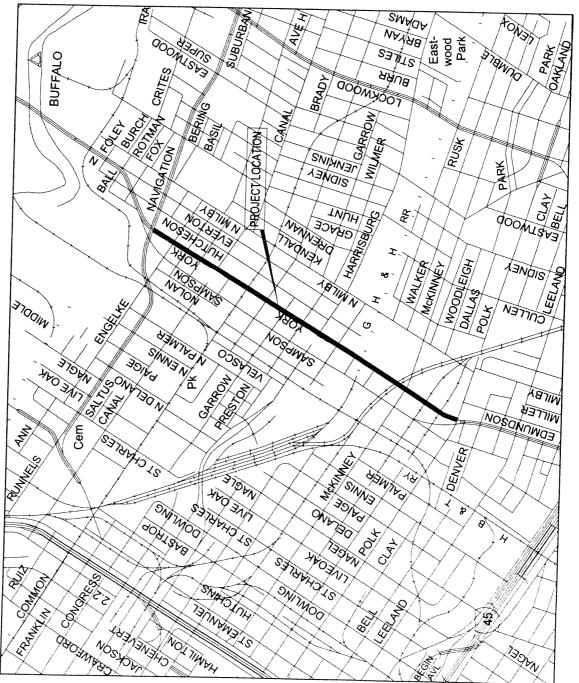
MWBE - Name of F	irms	Work Description	<u>Amount</u>	% of Contract
1. Paradigm Outdoor S	upply, LLC	Water & Sanitary	\$58,954.00	0.78%
2. Bedo Construction P	roducts, Inc.	Storm Sewer	\$31,972.00	0.42%
GMJ Paving Compar Partnership	ny General	Asphalt	\$285,000.00	3.75%
4. Two-Way Barricade Sales & Rentals, Inc.		Traffic Control	\$400,000.00	5.26%
5. Felipe Velez Trucking	9	Crushed Concrete	\$125,000.00	1.64%
6. J. A. Gamez, Truckin	g Services	Trucking Services	\$150,000.00	1.97%
7. Chief Solutions, Inc.		TV Cleaning TOTAL	\$22,000.00 \$1,072,926.00	<u>0.29%</u> 14.11%
WBE – Name of Firms	<u> </u>	Work Description	<u>Amount</u>	% of Contract
Paradigm Outdoor Su	pply, LLC	Water & Sanitary TOTAL	\$380,046.00 \$380,046.00	<u>5.00%</u> 5.00%
SBE - Name of Firms	<u>3</u>	Work Description	<u>Amount</u>	% of Contract
Bedo Construction Pr	oducts, Inc.	Storm Sewer TOTAL	\$228,028.00 \$228,028.00	3.00% 3.00%

All known rights-of-way, easements and/or right-of-entry are being acquired.

MSM:DWK:RKM:MUL:TC S:\constr\a-SB-DIV\TC\York\RCA.doc

C: Marty Stein Susan Bandy Velma Laws Michael Ho, P.E. KEY MAP: 494 S,N & P

DEPARTMENT OF PUBLIC WORKS AND ENGINEERING ENGINEERING CONSTRUCTION AND REAL ESTATE GFS NO. N-0698-01-1



VICINITY MAP

YORK STREET IMPROVEMENTS

FROM NAVIGATION TO POLK GFS No. N-0698-01-1

WCW INTERNATIONAL, INC. 1001 LICONAL, 110C. 1001 LICONALY ST. SUIT 1550, HOSTON, TA 77002

DATE:01/08/04

SCALE: N.T.S

COUNCIL-DIST(YORK), DWG

	A	REQUEST FOR COUN	CIL ACTION		, , , , , , , , , , , , , , , , , , , ,
	TO: Mayor via City Secretary				RCA# 7354
		ect: Ordinance Authorizing a First Amendment to Contract Nos. Category			Page L of 2 Agenda I tem
		for Soft Drink and/or Vending Marketing 4		4	
	Partnerships for the City of Houst	ton			7 441
	TC-3-0734-039-13974-A1				17 555
	FROM (Department or other point of	origin):	Origination D	ate	Agenda Date
	Calvin D. Wells		_		JUN 2 0 2007
	City Purchasing Agent		May 23,	2007	JUN 9 7 2007
	Finance and Administration Depa	rtment			.1111 0 3 2007
	DIRECTOR'S SIGNATURE	DIRECTOR'S SIGNATURE / Council District(s) affecte		ct(s) affected	
Ŋ	fflering Wil	es .	All		
	for additional information contact:				orior authorizing
1	Tina Paez	Phone: (713) 837-9630	Council Action		
	Ray DuRousseau	Phone: (713) 247-1735	Ordinance I	lo. 2004-0	754, passed July 7, 2004
-	RECOMMENDATION: (Summary)				
	Approve an ordinance authorizing	a first amendment to Con	tract #C56086	between the	ne City of Houston and
	Dr. Pepper Bottling Company of T	exas, and Contract #C560	87 between th	e City of H	ouston and Fresh Brew
	Group USA to allow additional pro	oduct offerings and prices f	or soft drink ai	nd/or vendi	ng partnerships for the
١	City of Houston.				
-					
1	Revenue Contract				F & A Budget
	Novelide Contract				
L				1	1

SPECIFIC EXPLANATION:

The City Purchasing Agent recommends that City Council approve an ordinance authorizing a first amendment to Contract #C56086 between the City of Houston and Dr. Pepper Bottling Company of Texas to provide additional product offerings and pricing for the Soft Drink Marketing Partnership for the City of Houston, and to Contract #C56087 between the City of Houston and Fresh Brew Group USA to provide additional product offerings and pricing for the Snack Vending Machine Concessions for the City of Houston. Under these contracts, the City earns revenue through the sales of soft drinks, snacks and vending products.

These contracts were awarded on July 7, 2004 for a five-year term, with one additional five-year option to extend, for a total 10-year term. Under the terms of their respective contracts, Dr. Pepper and Fresh Brew are required to furnish all resources necessary to supply the City with approximately 320 soft drink machines and approximately 120 snack machines at approximately 150 locations citywide, including park facilities, community centers, health clinics, administrative buildings, airports and convention facilities. To date, revenue under these contracts has been as follows: \$175,355.00 in FY05, \$266,316.00 in FY06, and \$287,847.00 through April FY07.

Dr. Pepper currently offers a variety of carbonated beverages, juices and water in its City vending machines. The vending prices for these items are \$1.00 for 20-oz bottled beverages and \$0.60 for 12-oz canned beverages. In an effort to maintain the most requested and popular beverages in the vending machines, Dr. Pepper has introduced a new product category in convenience stores that are selling well and are a healthy alternative to sugary, carbonated beverages. The new product category consists of "enhanced waters" or "functional drinks" manufactured by Glacéau, and are sold under the brand name *Vitaminwater*. Glacéau's *Vitaminwater* is available in 11 functional formulas, and are low-calorie, vitamin and electrolyte-enhanced waters that are free of artificial ingredients.

Glacéau's *Vitaminwater* 20-ounce bottles retail for \$1.59 in convenience and health food stores, however Dr. Pepper will provide them in City vending machines for \$1.25 per 20-ounce bottle. The existing contract does not provide for an enhanced water category, nor for pricing above \$1.00 per bottle, nor the ability for the

REQUIRED AUTHORIZATION				
F&A Director:	Other Authorization:	Other Authorization:		

Date: Subject: Ordinance Authorizing a First Amendment to Contract Nos. 5/23/2007 C56086 and C56087 for Soft Drink and/or Vending Marketing Partnerships for the City of Houston TC-3-0734-039-13974-A1	Originator's Initials RM	Page 2 of 2
--	--------------------------------	-------------

Director to negotiate vend pricing on new product offerings the City may wish to introduce in the beverage vending machines. There are similar limitations in the Fresh Brew's snack vending contract. The proposed amendment to both contracts provides the Director more flexibility in adding new products, the authority to negotiate vending prices and commission structures with the vendors for new products, and the authority to negotiate price increases for existing products as necessary.

Buyer: Richard Morris





CITY OF HOUSTON

Interoffice

Finance & Administration Department

Correspondence

To:

Marty Stein, Agenda Director

From:

Tina Paez, Assistant Director

Regulatory Services Division

Date:

June 26, 2007

Subject:

Item 74 - Amendment to Dr. Pepper

and Fresh Brew Contracts

Item 74 is a requested amendment to existing contracts with Dr. Pepper and Fresh Brew to provide for the addition and pricing of new products, and to allow the Director discretion in negotiating and authorizing price changes for existing products. Both of the referenced contracts are exclusive, i.e. Dr. Pepper is the exclusive soft drink provider for all City of Houston cold beverage vending machines and Fresh Brew Group, USA is the exclusive provider of snacks, hot chocolate, and coffee for all City of Houston snack and hot beverage vending machines.

The Dr. Pepper and Fresh Brew contracts were awarded by City Council on July 7, 2004 by a vote of 11-0.

At the time of award in July 2004, departments such as Parks & Recreation, the Houston Airport System, and the Convention & Entertainment Facilities Department held contracts that could not be terminated immediately. As a result, the Citywide agreements with Dr. Pepper and Fresh Brew included provisions that allowed for a transition to the Citywide contracts at the expiration of the primary term of the departmental vending agreements. These departmental contracts expired in phases between 2005 and 2009. The contract governing the City Hall and City Hall Annex facilities expires on June 30, 2007; thus, these facilities will be transitioned to the Dr. Pepper and Fresh Brew contracts over an estimated three-week period beginning the first week of July.

As stated above, prior to the July 2004 action that awarded exclusive vending contracts to Dr. Pepper and Fresh Brew, many City departments maintained individual vending contracts. We were advised by the bottling companies and marketing professionals that the greatest revenue return to the City could be realized only if all City vending machines could be consolidated into a single contract. This assertion proved correct as indicated in the table below, which depicts beverage revenues under the previous departmental contracts versus revenues under the Citywide Dr. Pepper contract:

Department	Reported Annual Beverage Vending Revenue as of April 2003	Reported Annual Beverage Vending Revenue as of April 2007
Convention &		
Entertainment - Vending Machines Only	45,000	45,000
Building Services, Health, Fire, etc.	72,400	252847
Parks & Recreation	45,000	61335
Houston Airport System	19,700	19,700
Total Beverage Vending Revenue citywide	\$ 182,100	\$ 378,882

Note: Pursuant to the terms of the citywide contract, the Convention & Entertainment Facilities Department will transition to the Dr. Pepper contract in July 2007. The Houston Airport facilities will transition over the coming months. The Parks Department

As indicated above, beverage vending revenues have substantially increased since the award of the Dr. Pepper contract, and we anticipate continued growth as the remaining departments transition to this Citywide contract.

A detailed summary of the procurement and award of the Dr. Pepper and Fresh Brew contracts is included in Judy Gray Johnson's memo dated June 28, 2004, which was distributed by Marty Stein yesterday under separate cover. Following are items of note from that process, and the Dr. Pepper contract specifically:

- A competitive Request for Proposals process was used. Based on the proposals submitted in response to the RFP, the greatest revenue return to the City could be realized only when the maximum number of locations and machines were consolidated into a single beverage contract and a single non-beverage contract.
- In 2004, there were four proposals submitted in response to the RFP including proposals from Coca-Cola and Pepsi. Dr. Pepper offered a commission of 45.83% on carbonated beverages; Coca-Cola offered a commission of 18% to 33%; and Pepsi offered a commission of 20% to 35%. All proposals required that the City enter into an exclusive agreement with the Proposer.
- <u>In addition</u> to commissions, Dr. Pepper currently pays the City <u>\$100,000</u> each year as a fixed annual payment.
- Dr. Pepper donates 1,000 cases of free product each year, valued at \$12,600. These products are used by all City Departments as well as Council Member offices.
- The contract term is five years with a five-year renewal option for a total 10-year term
- Annual Dr. Pepper contract revenues total nearly \$300,000; revenues are projected to increase over the life of the contract as existing vending contracts expire; and projected 10-year revenue estimated at approximately \$4 million to \$5 million.

Please call me at (713) 837-9630 if you have any questions related to this matter.

Tina Paez, Assistant Director Regulatory Services Division

cc: Judy Gray Johnson, Director, Finance & Administration Issa Dadoush, Director, Building Services Calvin Wells, City Purchasing Agent