# AGENDA - COUNCIL MEETING - TUESDAY - AUGUST 14, 2007 - 1:30 P. M. COUNCIL CHAMBER - SECOND FLOOR - CITY HALL 901 BAGBY - HOUSTON, TEXAS

**PRAYER AND PLEDGE OF ALLEGIANCE** - Council Member Green

1:30 P. M. - ROLL CALL

#### **ADOPT MINUTES OF PREVIOUS MEETING**

<u>2:00 P. M. - PUBLIC SPEAKERS</u> - Pursuant to City Council Rule 8, City Council will hear from members of the public; the names and subject matters of persons who had requested to speak at the time of posting of this Agenda are attached; the names and subject matters of persons who subsequently request to speak may be obtained in the City Secretary's Office

#### 5:00 P. M. - RECESS

#### **RECONVENE**

#### WEDNESDAY - AUGUST 15, 2007 - 9:00 A. M.

DESCRIPTIONS OR CAPTIONS OF AGENDA ITEMS WILL BE READ BY THE CITY SECRETARY PRIOR TO COMMENCEMENT

#### **MAYOR'S REPORT**

#### **CONSENT AGENDA NUMBERS 1 through 28-1**

#### **MISCELLANEOUS** - NUMBERS 1 through 3

1. REQUEST from Mayor for confirmation of the appointment or reappointment of the following to the **AFFIRMATIVE ACTION CONTRACT COMPLIANCE COMMISSION**:

Position One - **MR. ISAIAH "IKE" ALLEN**, reappointment, for a term to expire 1/1/2009 - **MR. ELIAS J. DE LA GARZA**, reappointment, for a term to expire 1/1/2009

Position Three - MR. GERARDO CANTU, appointment, for a term to expire 1/1/2008, and to

serve as Chair

Position Four - **MR. FELIX CHEVALIER**, appointment, for a term to expire 1/1/2008 - **MS. MUNIRA S. PANJWANI-ZAHID**, reappointment, for a term to expire

1/1/2008

#### <u>AGENDA - AUGUST 15, 2007 - PAGE 2</u>

#### **MISCELLANEOUS** - continued

2. REQUEST from Mayor for confirmation of the appointment or reappointment of the following to the **SPRING BRANCH MANAGEMENT DISTRICT**, for terms to expire June 1, 2011:

Position One - MR. C. DAVID SCHWAB, JR., reappointment

Position Two - MR. JAY WOODALL, appointment

Position Three - MS. CATHERINE M. BARCHFELD-ALEXANDER, reappointment

Position Four - MR. DANNY J. SAFADY, appointment - MR. VICTOR C. ALVAREZ, reappointment - MR. MAURICIO VALDES, reappointment - MR. DAN SILVESTRI, reappointment

3. RECOMMENDATION from Director Parks & Recreation Department to rename **WIPPRECHT**PARK to BARBARA JORDAN FAMILY PARK - <u>DISTRICT B - JOHNSON</u>

#### **ACCEPT WORK** - NUMBERS 4 through 6

- 4. RECOMMENDATION from Director Houston Airport System for approval of final contract amount of \$12,800,362.61 and acceptance of work on contract with W. W. WEBBER, LLC (Formerly known as W. W. WEBBER, INC) for Miscellaneous Paving & Drainage Improvements at George Bush Intercontinental Airport/Houston; Project No. 542; WBS A-000063-0003-4-01; Contract No. 55361 2.50% over the original contract amount <u>DISTRICT B JOHNSON</u>
- RECOMMENDATION from Director Department of Public Works & Engineering for approval of final contract amount of \$546,274.98 and acceptance of work on contract with SPAW GLASS CIVIL CONSTRUCTION, INC for Safe Sidewalk Program F1 Project; WBS N-00610A-00F1-4 22.55% under the original contract - <u>DISTRICT E - WISEMAN</u>
- 6. RECOMMENDATION from Director Department of Public Works & Engineering for approval of final contract amount of \$973,385.17 and acceptance of work on contract with **RELIANCE CONSTRUCTION SERVICES**, **L.P.** for Water Line Replacement in Canterbury Village, WBS S-000035-00B7-4 4.79% over the original contract amount **DISTRICT D EDWARDS**

#### **PROPERTY** - NUMBER 7

7. RECOMMENDATION from Director Department of Public Works & Engineering, reviewed and approved by the Joint Referral Committee, on request from Joyce Sanders, on behalf of the Estate of Raymond Sanders, for abandonment and sale of excess Yellowstone Street right-of-way from Eastwood Street to the eastern property line of Lot 1, Block 24, in exchange for the conveyance to the City of a utility easement, both located in the Foster Place Subdivision, out of the Washington County R. R. Survey, Parcels SY7-075 and VY8-032 - STAFF APPRAISERS DISTRICT D - EDWARDS

#### **PURCHASING AND TABULATION OF BIDS** - NUMBERS 8 through 12

- 8. **VETERINARY X-RAY SUPPLY, INC d/b/a VXS IMAGING** for High-Frequency Radiographic Systems (X-Ray Machines) for the Health & Human Services Department \$76,886.40 Grant Fund
- ORACLE USA, INC for Oracle Software License and Support Service Agreement through the City's Master Agreement with the Texas Department of Information Resources (DIR) for Texas CISV Master Catalog Purchases under Chapter 2157 of the Government Code for Information Technology Department - \$400,747.85 - Central Service Revolving Fund

#### **PURCHASING AND TABULATION OF BIDS - continued**

- 10. APPLE GLASS COMPANY for Automotive Glass for Various Departments \$552,246.88 General Fund
- 11. RAY ALLOWAY SALES, INC dba U. S. WHOLESALE PRODUCTS \$41,250.00, MATERA PAPER CO., LTD. \$92,088.00 and TEXAS TOWEL & SUPPLY, INC \$314,075.20 for Rags and Cleaning Towels for Various Departments General and Enterprise Funds
- 12. **GULF COAST STABILIZED MATERIALS a Division of Campbell Concrete & Materials L.P.** \$393,766.94 and **216 RESOURCES** \$148,413.16 for Sand, Washed Gravel, and Stabilized Cement for Various Departments \$553,245.00 minus a commission fee for Internet-based reverse auction services for a net award amount not to exceed \$542,180.10 General, Enterprise and Park Special Revenue Funds

### **ORDINANCES** - NUMBERS 13 through 28-1

- 13. ORDINANCE **AMENDING CHAPTER 47 OF THE CODE OF ORDINANCES, HOUSTON, TEXAS,** by adding Article XIII relating to groundwater; providing a process for establishing municipal setting designation ordinances to prohibit certain contaminated groundwater from potable use; containing findings and other provisions relating to the foregoing subject; providing a penalty; providing for severability; providing an effective date
- 14. ORDINANCE finding and determining that public convenience and necessity no longer require the continued use of a portion of excess Westcott Street right-of-way (Parcels SY7-023A and SY7-023B) located in the Camp Logan First Addition, John Reinerman Survey, A-642, Houston, Harris County, Texas, containing an aggregate of 3,494 square feet of land, more or less; vacating and abandoning said tracts of land to Coppage Properties, Inc., abutting owner, in consideration of owner's conveyance to the City of two utility easements (Parcels VY7-028A and VY7-028B), also located in said Camp Logan First Addition, John Reinerman Survey, A-642, containing an aggregate of 3,494 square feet of land, more or less, and owner's payment to the City of \$34,940.00 DISTRICT H GARCIA
- 15. ORDINANCE consenting to the addition of 33.477 acres of land to **DOWDELL PUBLIC UTILITY DISTRICT**, for inclusion in its district
- 16. ORDINANCE consenting to the addition of 1.770 acres of land to **HARRIS COUNTY MUNICIPAL UTILITY DISTRICT NO. 191**, for inclusion in its district
- 17. ORDINANCE consenting to the addition of 45.97 acres of land to **HARRIS COUNTY MUNICIPAL UTILITY DISTRICT NO. 382**, for inclusion in its district **DISTRICT E WISEMAN**
- 18. ORDINANCE approving and authorizing the submission of the Budgets for the following five (5) Services: (1) Bureau of Nutritional Services, Women Infants and Children (WIC); (2) Tuberculosis Control; (3) Title V-Part A, Associateship for Family Health Services; (4) Titles V, XX & X for Family Planning Services; and (5) the Immunization Program for the 2007-2008 contracts with the **DEPARTMENT OF STATE HEALTH SERVICES**; authorizing the Director of the Health and Human Services Department to accept the initial funding and applicable contract change notices and expend approved funding; to accept any supplemental change notices during the grant period; declaring the City's eligibility for such grants; authorizing the use of interim funding from the General Fund, not to exceed 15% of the requested level of funding for the WIC Program, and declaring intent to reimburse the General Fund from proceeds received from the Department of State Health Services for the WIC Program, authorizing the Director of the Health and Human Services Department to accept and expend such grant funds and to accept and expend subsequent awards, if any \$13,629,310.00 General and Grant Funds

#### **ORDINANCES** - continued

- 19. ORDINANCE approving and accepting the **TEXAS DEPARTMENT ON AGING AND DISABILITY SERVICES (DADS)** FY2008-2010 Area Plan on behalf of the **HARRIS COUNTY AREA AGENCY ON AGING (HCAAA)** for Supportive Services, Nutrition Services, Caregiver Programs, Administration, Health Maintenance, State General Revenue, Assisted Living, Ombudsman Activity, and Elder Abuse Prevention; declaring HCAAA's eligibility for such plan funding; authorizing the Director of the Health and Human Services Department of the City of Houston to act as the HCAAA's representative for purposes of the DADS FY2008-2010 Area Plan; authorizing the Director of the Health & Human Services Department of the City of Houston to apply for, accept and expend the DADS FY2008-2010 Area Plan Funds, if awarded, and to apply for, accept and expend all subsequent DADS FY2008-2010 Area Plan Awards, if any, pertaining to the Plan \$10,376,717.00 General and Grant Funds
- 20. ORDINANCE altering maximum prima facie speed limits in certain school zones in the City of Houston; making various findings and containing other provisions relating to the subject; declaring certain conduct to be unlawful and providing a penalty; providing for severability; containing a repealer; containing a savings clause
- 21. ORDINANCE appropriating and transferring the sum of \$1,019,853.00 out of Disaster Recovery Fund to the Water and Sewer Operating Fund for expenses related to Tropical Storm Allison
- 22. ORDINANCE awarding contract to **PRECISION PNEUMATICS**, **INC** for Maintenance and Repair of Air Compressors for Various Departments; providing a maximum contract amount 3 Years with two one-year options \$2,606,831.00 General and Enterprise Funds
- 23. ORDINANCE awarding contract to **BL TECHNOLOGY**, **INC** for Security System Installation and Repair Services for the General Services Department; providing a maximum contract amount 3 Years with two one-year options \$16,259,339.00 General, Grant, Enterprise and Other Funds
- 24. ORDINANCE approving and authorizing an amendment to the Cost Sharing Agreement for the Southeast Water Purification Plant between the City of Houston and the GULF COAST WATER AUTHORITY, THE CLEAR LAKE CITY WATER AUTHORITY, THE CITY OF NASSAU BAY, THE CLEAR BROOK CITY MUNICIPAL UTILITY DISTRICT, THE LAPORT AREA WATER AUTHORITY, HARRIS COUNTY MUNICIPAL UTILITY DISTRICT NO. 55, THE CITY OF PASADENA, THE CITY OF SOUTH HOUSTON, THE CITY OF WEBSTER, THE CITY OF FRIENDSWOOD and BAYBROOK MUNICIPAL UTILITY DISTRICT NO. 1
- 25. ORDINANCE approving and authorizing an amendment to Water Supply Contract relating to the East Water Purification Plant between the City of Houston and the CITY OF PASADENA
- 26. ORDINANCE and approving and authorizing an Indemnity and Maintenance Agreement between the City of Houston and HARRIS COUNTY MUNICIPAL UTILITY DISTRICT #3 (HCID #3) for public right-of-way improvements <u>DISTRICTS C CLUTTERBUCK and G HOLM</u>
- 27. ORDINANCE appropriating \$208,068.00 out of Water & Sewer System Consolidated Construction Fund and \$168,481.00 out of Drainage Improvement CPaper Series F Fund and approving and authorizing Interlocal Cost Sharing Contract between the City of Houston and HARRIS COUNTY MUNICIPAL UTILITY DISTRICT NO. 410, WBS S-000800-0103-4, R-000800-0103-4, M-000800-0103-4 DISTRICT E WISEMAN
- 28. ORDINANCE appropriating \$3,767,767.00 out of Water & Sewer System Consolidated Construction Fund, awarding contract to **NORTH HOUSTON POLE LINE, L.P.** for Special Sanitary Sewer Rehabilitation by Sliplining and Pipe Bursting Method, WBS R-000266-0103-4; setting a deadline for the bidder's execution of the contract and delivery of all bonds, insurance, and other required contract documents to the City; holding the bidder in default if it fails to meet the deadlines; providing funding for engineering and testing, project management, and contingencies relating to construction of facilities financed by the Water & Sewer System Consolidated Construction Fund

#### **ORDINANCES** - continued

28-1 ORDINANCE No. 2007-869, passed second reading August 8, 2007
ORDINANCE granting to **DESIGNING TECHNIQUES**, **LLC**, **a Texas Limited Liability** 

Corporation, dba DURAN'S YOUR DUMPSTER.COM, the right, privilege and franchise to collect, haul and transport Solid Waste and Industrial Waste from commercial properties located within the City of Houston, Texas, pursuant to Chapter 39, Code of Ordinances, Houston, Texas; providing for related terms and conditions; and making certain findings related thereto - THIRD AND FINAL READING

#### **END OF CONSENT AGENDA**

#### CONSIDERATION OF MATTERS REMOVED FROM THE CONSENT AGENDA

#### MATTERS HELD - NUMBERS 29 through 43

29. ORDINANCE appropriating \$422,583.49 out of the Water & Sewer System Consolidated Construction Fund and \$426,000.00 out of Homeless and Housing Consolidated Fund; approving and authorizing Developer Participation Contract between the City of Houston and OBRA HOMES, INC for Construction of Water, Sanitary Sewer and Storm Sewer Lines for Section One of the Lake Way Village Subdivision, WBS S-000800-00M4-4/R-000800-00M4-4/M-000800-00M4-4 - DISTRICT E - WISEMAN

POSTPONED BY MOTION #2007-816, 8/1/07

This was Item 60 on Agenda of August 1, 2007

30. ORDINANCE appropriating \$275,828.34 out of Water & Sewer System Consolidated Construction Fund and \$225,000.00 out of Drainage Improvement CPaper Series F Fund; approving and authorizing Developer Participation Contract between the City of Houston and **OBRA HOMES**, **INC** for Construction of Water, Sanitary Sewer and Storm Sewer Lines to serve Section One of the Riverbend Village Subdivision, WBS S-000800-00M2-4/R-000800-00M2-4/M-000800-00M2-4 **DISTRICT B - JOHNSON** 

POSTPONED BY MOTION #2007-816, 8/1/07

This was Item 61 on Agenda of August 1, 2007

31. ORDINANCE appropriating \$420,496.01 out of Water & Sewer System Consolidated Construction Fund and approving and authorizing Developer Participation Contract between the City of Houston and **OBRA HOMES, INC** for Construction of Water and Sanitary Sewer Lines for Section One of South Meadow Place Subdivision, WBS S-000800-00M5-4/R-000800-00M5-4 - **DISTRICT E - WISEMAN** 

POSTPONED BY MOTION #2007-816, 8/1/07

This was Item 62 on Agenda of August 1, 2007

32. ORDINANCE appropriating \$101,975.60 out of Water & Sewer System Consolidated Construction Fund and approving and authorizing Developer Participation Contract between the City of Houston and FAFB, LLC for Construction of Water and Sewer Lines to serve the Red Robin Square Subdivision, WBS S-000800-0104-4 and R-000800-0104-4 - <u>DISTRICT E - WISEMAN</u>

POSTPONED BY MOTION #2007-816, 8/1/07

This was Item 63 on Agenda of August 1, 2007

33. MOTION by Council Member Khan/Seconded by Council Member Alvarado to adopt recommendation from Finance & Administration Department to award to **MAXIMUS, INC** for Software Maintenance and Support Services Agreement for the Information Technology Department - \$80,000.00 - Central Service Revolving Fund

TAGGED BY COUNCIL MEMBER KHAN

This was Item 14 on Agenda of August 8, 2007

#### **MATTERS HELD** – continued

- 34. RECOMMENDATION from Finance & Administration Department to award to **SAFETY SHOE DISTRIBUTORS**, **L.L.P.** for Safety Footwear for Various Departments \$3,902,931.46 minus a commission fee for Internet-based reverse auction services for a net award amount not to exceed \$3,882,931.46 General, Enterprise, Fleet Management, Park Special Revenue and Storm Water Funds **TAGGED BY COUNCIL MEMBER BERRY**This was Item 23 on Agenda of August 8, 2007
- 35. ORDINANCE finding and determining that public convenience and necessity no longer require the continued use of (1) Bolsover Street from Kelvin Street to Morningside Street (Parcel No. SY6-099A), (2) a sidewalk easement along the north side of Bolsover Street (Parcel No. SY6-099B), and (3) a water line easement (Parcel No. SY6-099C); vacating and abandoning said right-of-way and easements to Lamesa Village, Limited, a Texas Limited Partnership and the abutting owner ("owner"), in consideration of (a) the conveyance to the City of additional street right-of-way along (I) the east side of Kelvin Street (Parcel No. AY7-023A) and (II) the west side of Morningside Street, (Parcel No. AY7-023B), (b) construction of angled on-street parking, and (c) development pursuant to a Development Agreement; all located within West Houston Addition, A. C. Reynolds Survey, A-61, a subdivision plat recorded at Volume 60, Page 184, of the Deed Records of Harris County, Texas; approving and authorizing said development agreement **DISTRICT C CLUTTERBUCK**

TAGGED BY COUNCIL MEMBERS CLUTTERBUCK, NORIEGA and GARCIA This was Item 25 on Agenda of August 8, 2007

- 36. ORDINANCE authorizing and approving Purchase Agreement between the City of Houston, Seller, and FOUNDATION FOR THE RETARDED, a Texas Non-Profit Corporation, Purchaser, for the sale of an aggregate of 6.7212 acres of land, more or less, and a 30 foot wide easement for Ingress and Egress, at 3550 West Dallas Street, Houston, Texas, said land and easement being out of the John Austin Survey, A-1, Harris County, Texas, in consideration of the development of said property by Purchaser for the City and the payment of \$6,000,000.00 by purchaser to the City on the terms set forth in the agreement DISTRICT D EDWARDS TAGGED BY COUNCIL MEMBERS WISEMAN and GARCIA

  This was Item 27 on Agenda of August 8, 2007
- 37. ORDINANCE authorizing the creation of the Contractor Responsibility Fund to defray the costs of providing Health Care Services to Uninsured Persons in the Houston Area; approving and authorizing a plan for distribution of monies in the Fund

  TAGGED BY COUNCIL MEMBERS WISEMAN, CLUTTERBUCK and GARCIA
  This was Item 28 on Agenda of August 8, 2007
- 38. ORDINANCE approving and authorizing agreement between the City of Houston, WHITNEY COMMUNITY DEVELOPMENT CORPORATION and DOMINION COMMUNITY DEVELOPMENT CORPORATION to provide a second lien construction loan of Federal "HOME" Funds in the amount of \$700,000.00 for eligible costs in connection with the construction of ten (10) affordable homes DISTRICT B JOHNSON TAGGED BY COUNCIL MEMBER JOHNSON

  This was Item 48 on Agenda of August 8, 2007
- 39. ORDINANCE appropriating \$3,823,840.00 out of Equipment Acquisition Consolidated Fund and authorizing the issuance of purchase orders to **DYONYX**, **L.P.** and **TEXAS PROCUREMENT CENTER**, **L.L.C.**, for Phase Three of the City's Network Implementation Project \$3,230,000.00 Enterprise Funds **TAGGED BY COUNCIL MEMBERS KHAN and HOLM**This was Item 49 on Agenda of August 8, 2007

#### MATTERS HELD – continued

- 40. ORDINANCE appropriating \$430,448.45 out of Water & Sewer System Consolidated Construction Fund and approving and authorizing Developer Participation Contract between the City of Houston and FLEMING LOOP PARTNERS, LTD. for Construction of Water and Sewer Lines to serve the Fleming Loop Subdivision, WBS S-000802-0051-4 & R-000802-0051-4 - DISTRICT A - LAWRENCE - TAGGED BY COUNCIL MEMBER LAWRENCE This was Item 57 on Agenda of August 8, 2007
- 41. ORDINANCE appropriating \$1,069,642.00 out of Water & Sewer System Consolidated Construction Fund; awarding contract to CLEANSERVE, INC for Sanitary Sewer Cleaning and Television Inspection in support of Rehabilitation, WBS R-000266-0108-4; setting a deadline for the bidder's execution of the contract and delivery of all bonds, insurance, and other required contract documents to the City; holding the bidder in default if it fails to meet the deadlines; providing funding for engineering and testing, project management, and contingencies relating to construction of facilities financed by the Water & Sewer System Consolidated Construction Fund TAGGED BY COUNCIL MEMBER GARCIA This was Item 58 on Agenda of August 8, 2007

- 42. ORDINANCE granting to AGGREGATE HAULERS, L.P., a Texas Limited Partnership, the right, privilege and franchise to collect, haul and transport Solid Waste and Industrial Waste from commercial properties located within the City of Houston, Texas, pursuant to Chapter 39, Code of Ordinances, Houston, Texas; providing for related terms and conditions; and making certain findings related thereto - FIRST READING - TAGGED BY COUNCIL MEMBER BROWN This was Item 60 on Agenda of August 8, 2007
- 43. ORDINANCE granting to VEOLIA ES TECHNICAL SOLUTIONS, LLC, a Texas Limited Liability Corporation, the right, privilege and franchise to collect, haul and transport Solid Waste and Industrial Waste from commercial properties located within the City of Houston, Texas, pursuant to Chapter 39, Code of Ordinances, Houston, Texas; providing for related terms and conditions; and making certain findings related thereto - FIRST READING TAGGED BY COUNCIL MEMBER BROWN

This was Item 61 on Agenda of August 8, 2007

MATTERS TO BE PRESENTED BY COUNCIL MEMBERS - Council Member Johnson first

ALL ORDINANCES ARE TO BE CONSIDERED ON AN EMERGENCY BASIS AND TO BE PASSED ON ONE READING UNLESS OTHERWISE NOTED, ARTICLE VII, SECTION 7, CITY CHARTER

**NOTE** - WHENEVER ANY AGENDA ITEM, WHETHER OR NOT ON THE CONSENT AGENDA, IS NOT READY FOR COUNCIL ACTION AT THE TIME IT IS REACHED ON THE AGENDA, THAT ITEM SHALL BE PLACED AT THE END OF THE AGENDA FOR ACTION BY COUNCIL WHEN ALL OTHER AGENDA ITEMS HAVE BEEN CONSIDERED

CITY COUNCIL RESERVES THE RIGHT TO TAKE UP AGENDA ITEMS OUT OF THE ORDER IN WHICH THEY ARE POSTED IN THIS AGENDA. ALSO, AN ITEM THAT HAS BEEN TAGGED UNDER CITY COUNCIL RULE 4 (HOUSTON CITY CODE \$2-2) OR DELAYED TO ANOTHER DAY MAY BE NEVERTHELESS CONSIDERED LATER AT THE SAME CITY COUNCIL MEETING

### <u>AGENDA - AUGUST 15, 2007 - PAGE 8</u>

#### **NOTICE OF MEETING**

#### OF THE

## CITY COUNCIL OF THE CITY OF HOUSTON

**NOTICE** is hereby given that a Regular Meeting of the City Council of the City of Houston will be held **TUESDAY**, **AUGUST 14**, **2007** at **1:30** p.m. and **WEDNESDAY**, **AUGUST 15**, **2007** at **9:00** a.m. with the reading of the descriptions, captions or titles of the agenda items by the City Secretary to begin not earlier than 60 minutes before the scheduled commencement, in the Council Chamber, Second Floor, City Hall, 901 Bagby, for the purpose of conducting the regular business and affairs of the City of Houston listed on the attached Agenda.

WITNESS my official signature this the 10th day of AUGUST, 2007.

City Secretary	

## **CERTIFICATE**

I certify that the attached notice of r	meeting was post	ted on	the Bulletin Board of the City	Hall
of the City of Houston, Texas, on AUGUST	10, 2007 at	:	p.m.	
	by			
	for Anna Russel City Secretary			

# CITY COUNCIL CHAMBER – CITY HALL 2<sup>nd</sup> FLOOR – TUESDAY AUGUST 14, 2007 - 2:00 P.M.

# *AGENDA*

AGENDA	
2MIN. 2MIN.	2MIN.
MR. RON STEIN – 2480 Times Blvd., Ste. 203A – 77005 – 71	3-299-2349 – Closing of Bolsover – Item 35
3MIN. 3MIN.	3MIN.
MR. JOE FISHER – 2021 Dunstan – 77005 – 713-241-8436 – 1	Bolsover Abandonment – Item 35
MR. STEVE WILHELM – 5917 D Valley Forge – 77057 - 713	-952-9868 – Bolsover – Item 35
MR. TY KELLY – 67 Tiel Way – 77019 – 713-888-1809 – Cor	mplaint about MSD (Municipal Setting
Designation) – Item 13 <b>NON-AGENI</b>	DA
2MIN. 2MIN.	2MIN.
MR. ASA SAMPSON – 311 Cedar Branch – League City – TX of an Event and wish to invite City Council	Z – 77573 – 713-882-4558 – Announcement
3MIN. 3MIN.	3MIN.
MS. MELANIE WILLIAMS – 18042 Platinum Spring Dr. – To Program	omball – TX – 77375 – 281-251-5533 – Outreach
MS. JENNIFER HATCH – 18118 Navajo Trail – Spring – TX	- 77388 - 281-288-6484 - Outreach Program
MR. RICKY FLORY – 6015 Winstead – Humble – TX - 77396	5 – 281-441-4091 – Neighborhood cleanliness
MS. MARTHA WILSON – 2005 Ross Rd. – 77034 – 713-947- Neighborhood and Code Enforcement	7281 – Need ditches/weeds cleaned in our
MR/COACH R. J. BOBBY TAYLOR - 3107 Sumpter – 77026 Conspiracy Campo Sheet Metal, Workers using People Chil	
MS. KRISTAL CASEY – 1831 Sherwood Forest, No. 22 – 770 Health and Wellness Fair	143 -713-480-3839 – First Annual Community
MR. RUSSELL LEHR – 1617 Fannin St. – 77002 – 713-222-22 Compliance with Oak Farm Dairy	295 – City agreement for Environmental
MR. SHERMAN HOPKINS – 3811 Botany -77047 – 713-733-	9050 - Cut grass in ditch behind my house
MR. TASLEEM SIDIQUI – 8313 SW Frwy., Ste. 105 – 77074 houses in Houston and the Pakistan Center	– 281-236-7597 – Increasing of gambling
MS. BRENDA SAYERS – 5006 Bataan – 77033 – 713-733-03	68 – Identity Theft
MS. HILDA DUFFER – 6910 SW Frwy. – 77074 – 281-250-55	597 – Problems with Metro Board
MS. VIRGINIA WOODYARD – 4103 Levonshire Dr. – 77025	5 – 713-666-5777 – Water leak and Water Bill
MR. GERALD GARCIA – 2534 Glen Ave. – 77088 – 281-447	-6624 – Discrimination
MR. RICHARD FREEMAN – 121 Riggs Rd. – 77022 – no phostealing and Bus	one – Dog bite, Fiesta false accusing me of

 $MR.\ JOHN\ JOHNSON-1476\ Wilcrest-770742-832\text{-}453\text{-}1900-Having problems with occupancy inspections}$ 

become citizens

MR. TRENT WINTERS – 7967 W. Airport – 77071 – 832-882-7761 –Why charge more money for people to

## **PREVIOUS**

<u>1MIN.</u> 1MIN. 1 MIN.

MR. JOHN MORRIS – 5703 Caldicote St. – Humble – TX – 77346 – 281-446-9663 – Impeachment of President

MR. RUFUS BROWN – 906 Marcolin – 77088 – 281-570-5898 – Elimination of the Community Development Corporation, LARA, TIRZ. Neighborhood Protection

PRESIDENT JOSEPH CHARLES - Post Office Box 524373 - 77052-4373 - 832-453-6376 - I'm t/only - o/vs. Presidential candidate on - T/Ballot vs. G/Mafia terrorist imposter candidates

MS. JULIE TYSOR – 3701 Kirby Dr., Ste. 1030 – 77098 - 713-524-7200 ext. 105 – Bolsover – Item 35

MR. DON COOK – 7956 Glenheath - 77061 – 713-705-5594 – Resolution for Impeachment



# Office of the Mayor City of Houston Texas



AUG 1 5 2007

July 26, 2007

The Honorable City Council City of Houston

Dear Council Members:

Pursuant to City of Houston, Section 15-19 of the Code of Ordinances, Houston, Texas, I am appointing or reappointing the following individuals to the Affirmative Action Contract Compliance Commission, subject to Council confirmation:

Mr. Isaiah "Ike" Allen, reappointment to Position One, for a term to expire January 1, 2009;

Mr. Elias J. De La Garza, reappointment to Position Two, for a term to expire January 1, 2009:

Mr. Gerardo Cantu, appointment to Position Three, for a term to expire January 1, 2008, and to serve as Chair;

Mr. Felix Chevalier, appointment to Position Four, for a term to expire January 1, 2008; and

Ms. Munira S. Panjwani-Zahid, reappointment to Position Five, for a term to expire January 1, 2008.

The résumés of the nominees are attached for your review.

Sincerely,

Bill White Mayor

BW:CC:jsk

cc: Ms. Velma Laws, director, Affirmative Action and Contract Compliance, w/attachments




# Office of the Mayor City of Houston Texas



AUG 1 5 2007

August 8, 2007

The Honorable City Council City of Houston



Pursuant to Chapter 3830, Texas Special District Local Laws Code and Acts 2005, 79<sup>th</sup> Leg. ch. 729, I am nominating the following individuals for appointment or reappointment to the Spring Branch Management District, upon the recommendation of the District's Board of Directors, subject to Council confirmation:

Mr. C. David Schwab, Jr., reappointment to Position One, for a term to expire June 1, 2011;

Mr. Jay Woodall, appointment to Position Two, for a term to expire June 1, 2011;

Ms. Catherine M. Barchfeld-Alexander, reappointment to Position Three for a term to expire June 1, 2011;

Mr. Danny J. Safady, appointment to Position Four, for a term to expire June 1, 2011;

Mr. Victor C. Alvarez, reappointment to Position Five, for a term to expire June 1, 2011;

Mr. Mauricio Valdes, reappointment to Position Six, for a term to expire June 1, 2011; and

Mr. Dan Silvestri, reappointment to Position Seven, for a term to expire June 1, 2011.

The résumés of the appointees are attached for your review.

Sincerely,

Bill White Mayor

BW:CC:jsk

Attachments

cc: Mr. David Hawes, executive director, Spring Branch Management District

Mr. Timothy Austin, attorney for the district, Spring Branch Management District

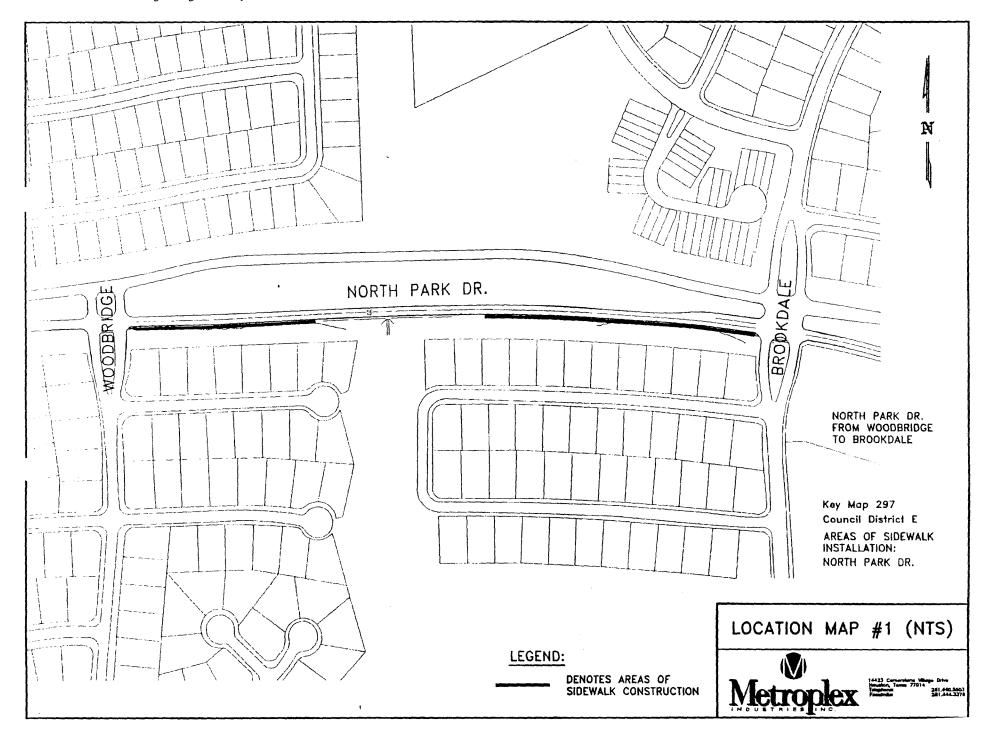
REQUEST FOR COUNCIL ACTION  TO: Mayor via City Secretary					
Subject: Park Renaming: Wipprecht Park	to Barbara Jordan Family Parl	k	Category #	Page 1 of 1	Agenda Item
FROM (Department or other point of origin)	<u>):</u>	Origination Date:		Agenda Date	
Houston Parks and Recreation Department		August	7, 2007	AUG 1 :	5 2007
DIRECTOR'S SIGNATURE: Joe Turner, Director		Council	District(s) af	fected:	
For additional information contact: Dan Pe	ederson, 713-845-1248	Date an Council	d Identification Action: N/	on of prior autho A	rizing
RECOMMENDATION: (Summary): Approve a motion to change the name of W	Vipprecht Park to Barbara Joro	lan Fami	ly Park		
Amount of Funding:  No Funding Required  F&A					et:
City Council is asked to approve a motion Wipprecht Park is a .69-acre park located at	n to rename Wipprecht Park t 2400 Wipprecht (Key Map 4	to Barba 94C).	ıra Jordan Fa	amily Park. Acq	uired in 1971,
The Houston Parks and Recreation Department in the naming and renaming process (HPAR request. It complies with the criteria and Naming Committee unanimously supported 14, 2007 for public comment. During the 4 opposing remarks to the proposed renaming	RD Policy #1010.4 attached). I approval process set out in a the name change. In addition 5-day public comment period	Local cit the HPA 1, a 45—da conclud	izens and nei RD Renamin ay Public No ing on June	ghborhood groung Policy. The stice sign was insected 28, 2007, HPAR	ps initiated the seven member stalled on May
Barbara Jordan was the first African-Amer Fifth Ward and graduated from Wheatly Hi laude from Texas Southern University in 19 U. S. Congress. Barbara Jordan died in Janu	igh School in 1952 in the top 956. Barbara Jordan served m	five perc	ent of her cl	ass. She graduat	ed magna cum
Council is asked to approve the name change	e in honor of Barbara Jordan's	s lifelong	service to th	ne community.	
Δ.					
8					
	REQUIRED AUTHORIZAT	TION			
F&A Director: Of	ther Authorization:		Other Auth	norization:	

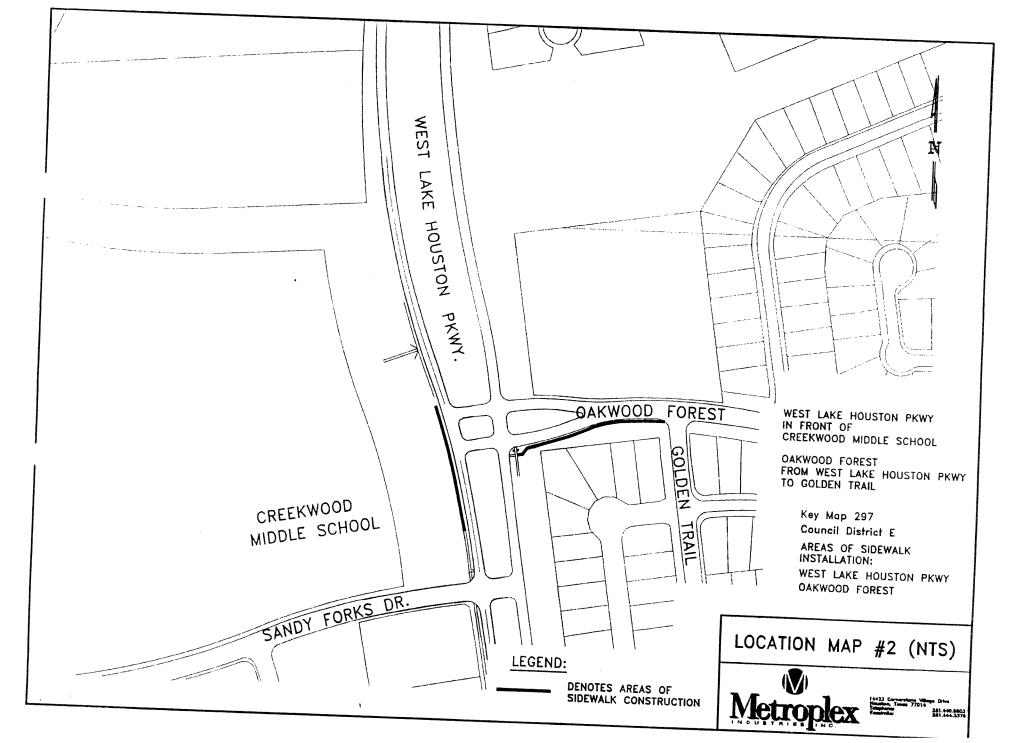
N

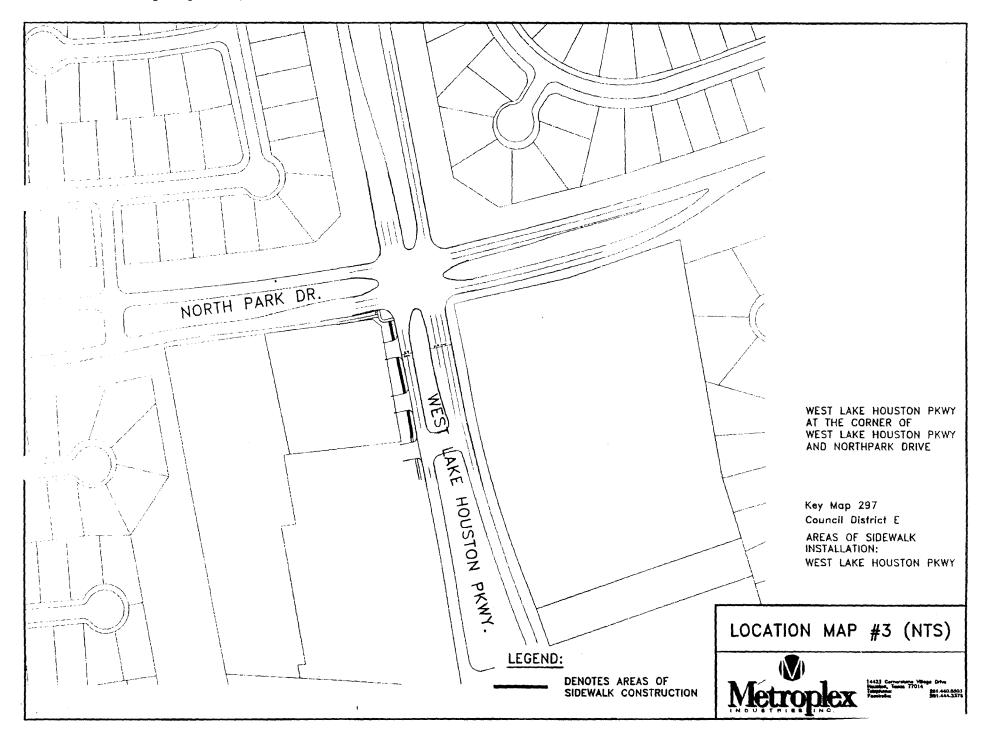
SUBJECT: Accept Work – W. W. Webber, Inc.) for Miscellaneous Par Bush Intercontinental Airport/Houst 0003-4-01; Contract No. 55361	ving & Drainage Improvements at	George	Category # 7	Page 1 of 1	Agenda Item #
FROM (Department or other poin Houston Airport System	t of origin):	Origina July 25,	tion Date 2007	<b>Agenda</b> AUG	<b>Date</b> 1 5 2007
PIRECTOR'S SIGNATURE: Ka	with For RMV	Counci	District affect "B"		
For additional information contact Eric R. Potts Phor John S. Kahl		Council	d identificatio l action: 3 (O) 2003-919	<del>-</del>	authorizing
AMOUNT 8/SOURCE OF FUNDIN	<u>IG</u> :	\$13,736	opropriations: ,685.32 CIP No dated 2001 Nor		
Pass a motion to approve the fina amount, accept work and authorize	1 contract amount of \$12,800,36	2.61 or 2.50	percent more t	than the o	riginal contract
The Contractor, W. W. Webber, LI the amount of \$12,487,895.75 for Airport/Houston. During construct Alvarez.	Miscellaneous Paving & Drain	age Improve	ments at Geor	ge Bush I	ntercontinental
The final amount of the contrac \$12,800,362.61, which is 2.50 per electrical controls, additional draina	cent more than the original cont	ract amount.	The changes		
W. W. Webber, LLC exceeded the Compliance, their final participatio W.W. Webber, LLC an "Outstanding the Complex of the Comple	n was 20.11%. The Office of A				
RMV:ERP:JSK					
Attachments					
cc: Ms. Marty Stein Mr. Anthony W. Hall, Jr. Mr. Arturo G. Michel Ms. Velma Laws Mr. Richard M. Vacar Ms. Sara S. Culbreth	Mr. Eric R. Potts Ms. Kathy Elek Mr. Carlos Ortis Mr. Frank D. Crouch Mr. John S. Kahl Mr. Adil Godiwalla	Ms. Janice Mr. Richa	N. Umrigar D. Woods rd Fernandez odwille Pierre Arthur		
5	DECUMED AUTHORI	7ATION			<u></u>
F&A Budget:	REQUIRED AUTHORIZED Other Authorization:	LATION	Other Autho	rization:	

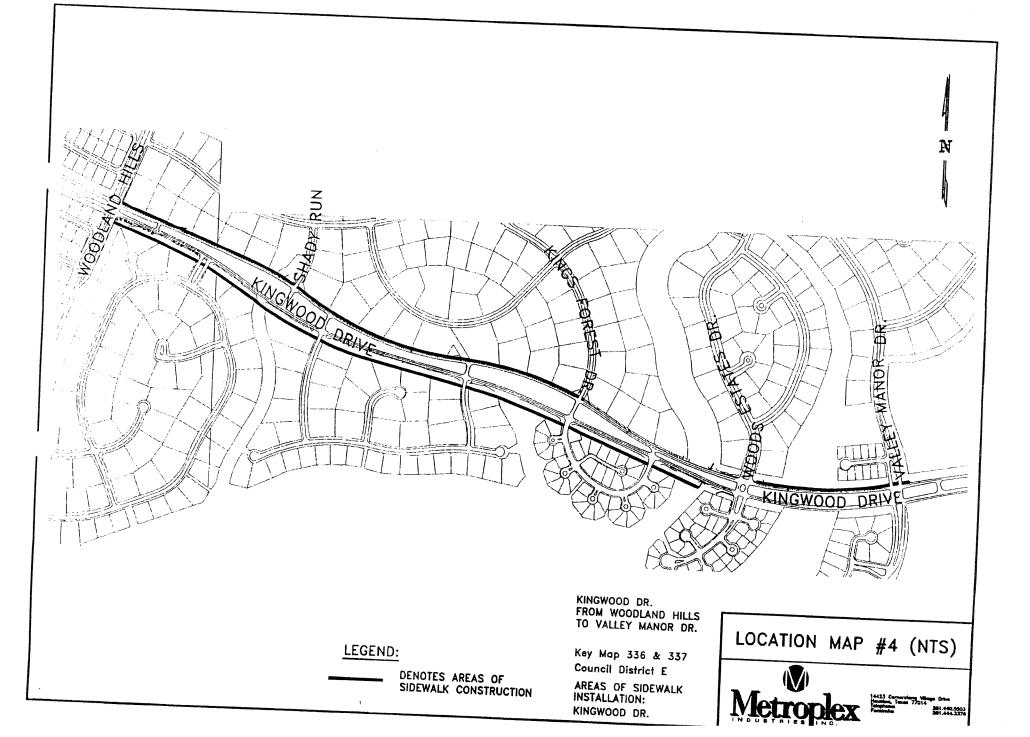
144-DU-542-CLOSEOUT RCA.DOC

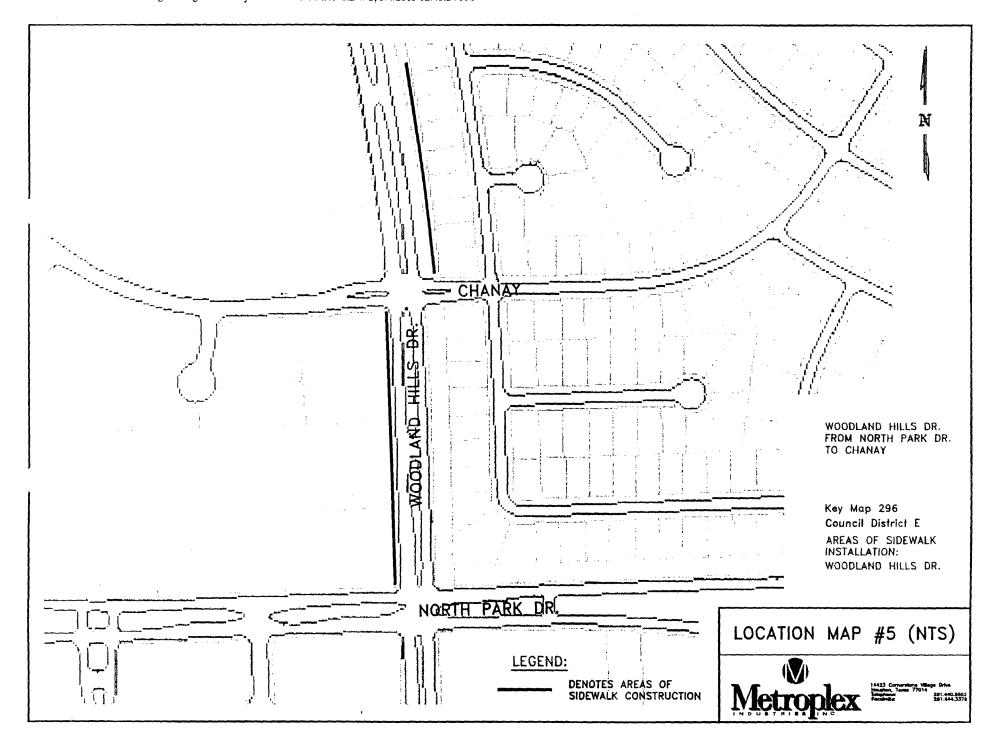
To: Mayor via City Secre	etary RE	QUEST FOR	<b>COUNCIL ACTIO</b>	N	
<b>SUBJECT:</b> Accept Work for 00F1-4.	Safe Sidewalk Progran	n F1 Project; W	3S No. N-00610A-	Page 1 of 1	Agenda Item #
FROM (Department or other	r point of origin):		Origination Date		Agenda Date
Department of Public Works	and Engineering		/	07	AUG 1 5 200
DIRECTOR'S SIGNATURE:	/		Council District a	ffected:	
Ambel & Shea			Е		
Michael S. Marcotte, P.E., D. For additional information			Date and identific	ation of prior	authorizina
Tor additional information			Council action:	ation of prior	authorizing
J. Timothy Lincoln, P.E.			312		
Senior Assistant Director	<b>Phone:</b> (713	) 837-7074	Ord. #2005-700 da	ted 06/08/2005	41
DECOMMENDATION: (Sum	~~~~~\\				
Pass a motion to approve the		of \$546 274 00	on 22 550/ umdon the	aniainal Cautus	4 . 4
the Work and authorize final	nnai Contract Amount (	01 \$340,274.96	or 22.33% under the	original Contra	ct Amount, accept
Amount and Source of Fund		ndina naguinad			
Total Original appropriation of				nstruction Fund	No 437.
PROJECT NOTICE/JUSTIFIC	CATION: This project	was part of the S	Safe Sidewalk Progra	ım and was requ	ired to address the
health, safety, and welfare of	pedestrians.			•	
DESCRIPTION/SCOPE: The					
widths and lengths. Metroplex					
was awarded to Spaw Glass C	Civil Construction, Inc.	with an origina	I Contract Amount	of \$705,301.00.	
<b>LOCATION:</b> The project area	is various locations in	Northeast Hous	ton. The project is lo	ocated in variou	s Key Map Grids.
CONTRACT COMPLETION	AND COST: The Conf	tractor Snaw G	lace Civil Construct	on Inc. hoc oo	mplated the Work
under the subject Contract. Th					
Order No. 1. The final cost of				•	, ,
approved Change Order Nos. 1					
Amount.	,	,	, , , , , , , , , , , , , , , , , , , ,		
The decreased cost is primaril	-			•	
primarily a result of an underru		•			
saw-tooth curb; Bid Item No. 1					
Bid Item No. 21 – Reinforced					
complete in place; Bid Item No			s, complete in place	; Bid Item No. 3	37 – 3/8" Checker
plate which were not necessar	ry to complete the work	Κ.			
M/WBE PARTICIPATION: Th	vara was no M/WRE a	al for this proje	ant		
•	iere was no wir wide ge	oai ioi uns proje	5C1.		
MSM:DWK:JTL:JK:EK:ce					
D I INV K DE	M' L LII DE	37 1 T		â t n	
c: Daniel W. Krueger, P.E.	Michael Ho, P.E.	Velma Laws	Susan Bandy	Craige Foste	r Marty Stein
Waynette Chan File	No. SB9045	ED ALITHODIZ	ATION	CI	IIC ID# 20EK00%
A Budget:	Other Authorization	ED AUTHORIZ	ther Authorization:		JIC ID# 20EK007
	Janot Authorization				MP
		1 \		16	
			Lest V	·VI	Company of the service of the servic
		D	aniel W. Krueger, P.	E., Deputy Dir	ector
		Eı	ngineering and Cons	truction Division	on

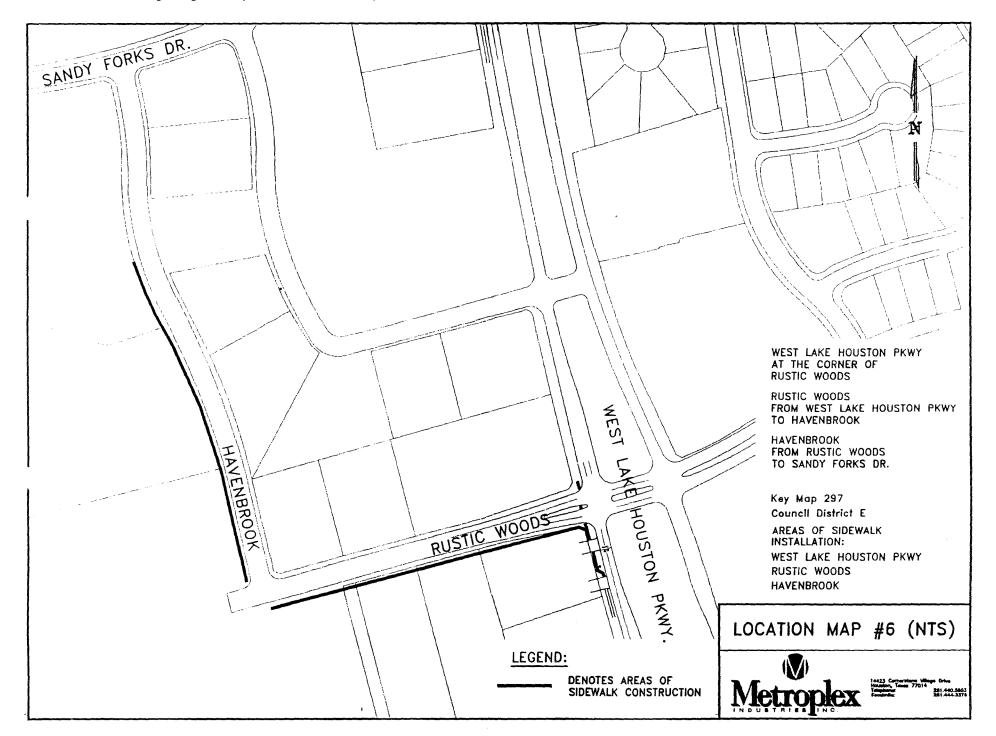


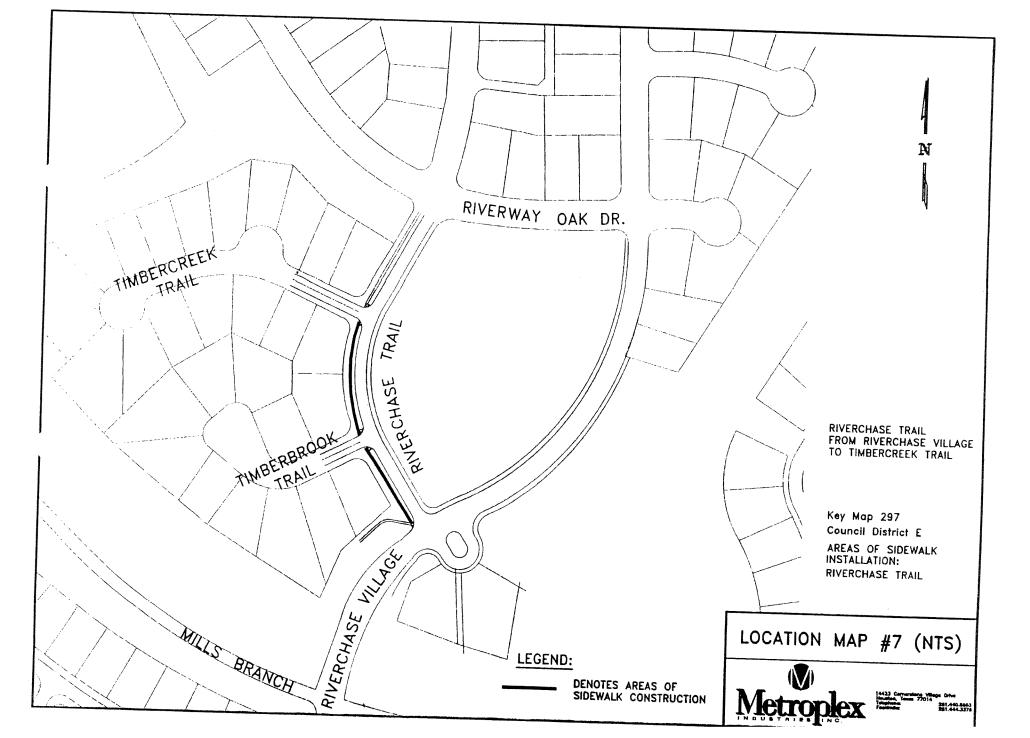


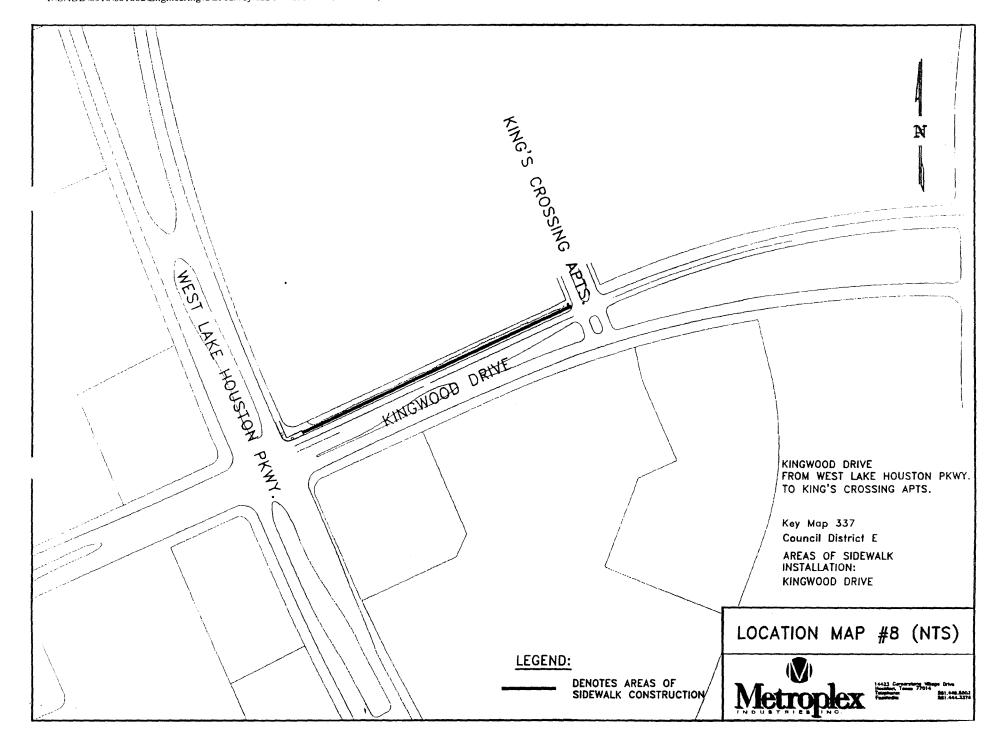


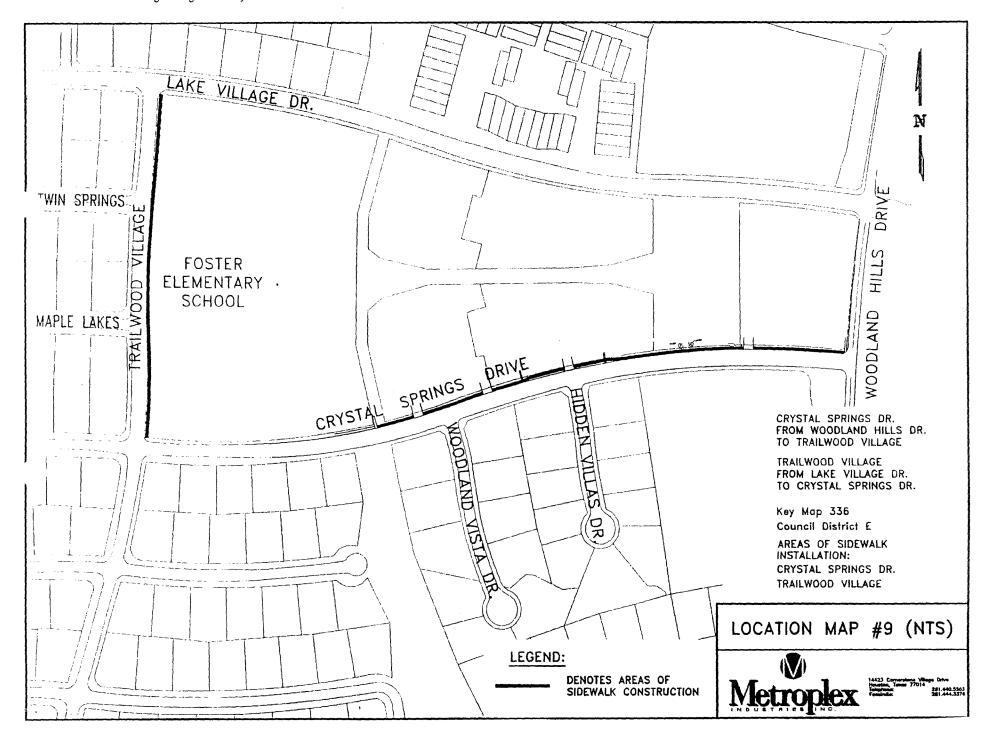


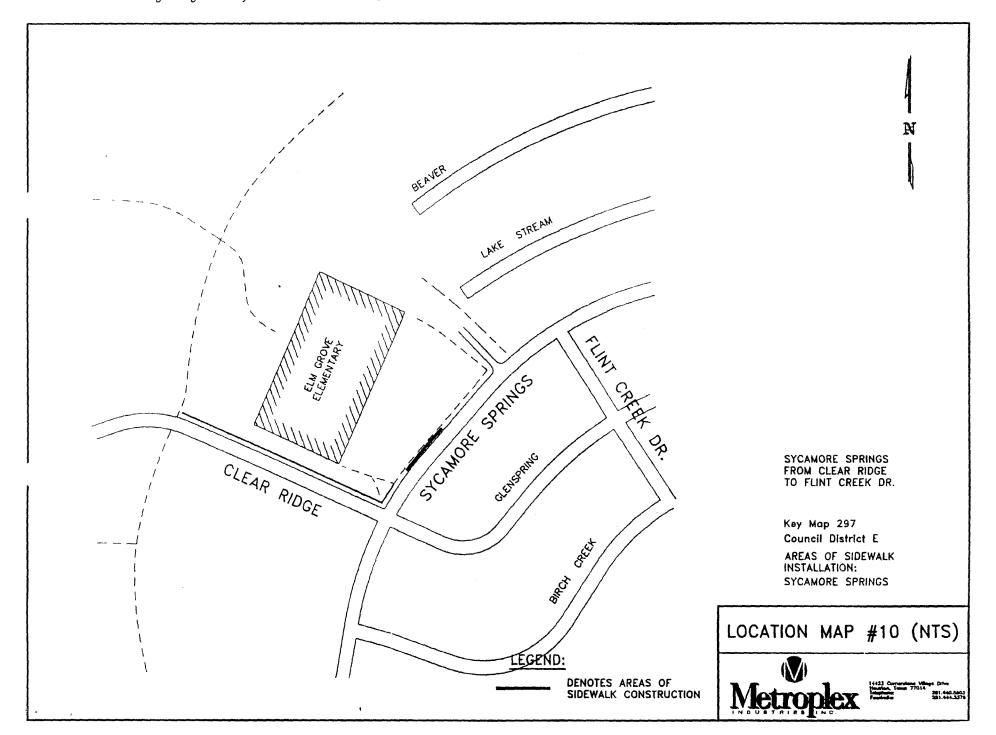


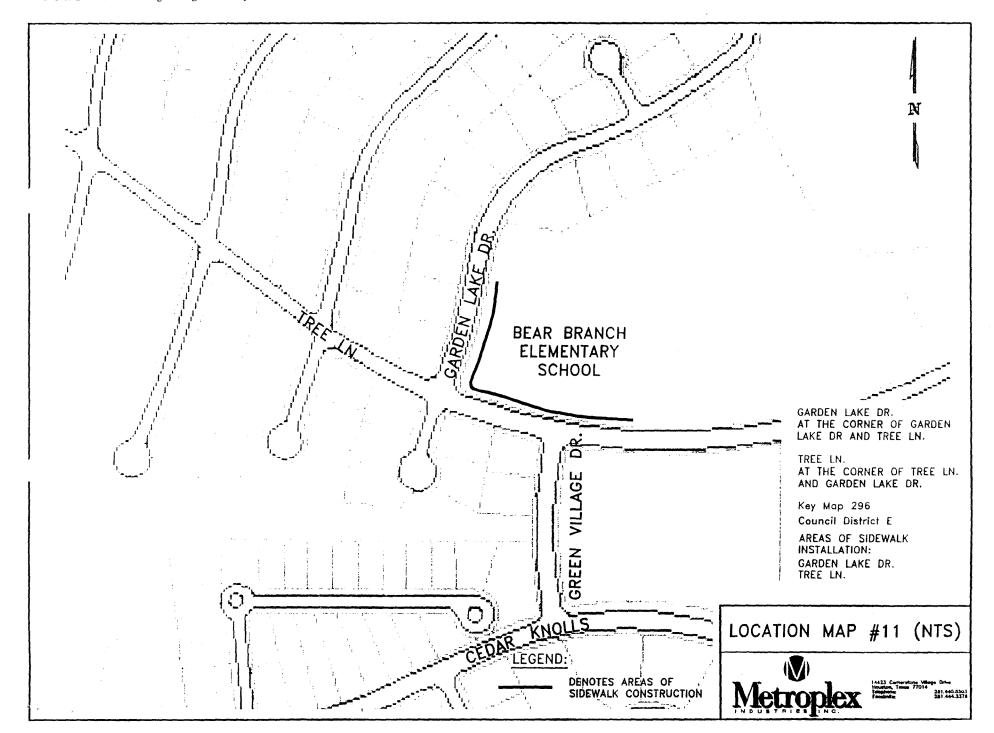


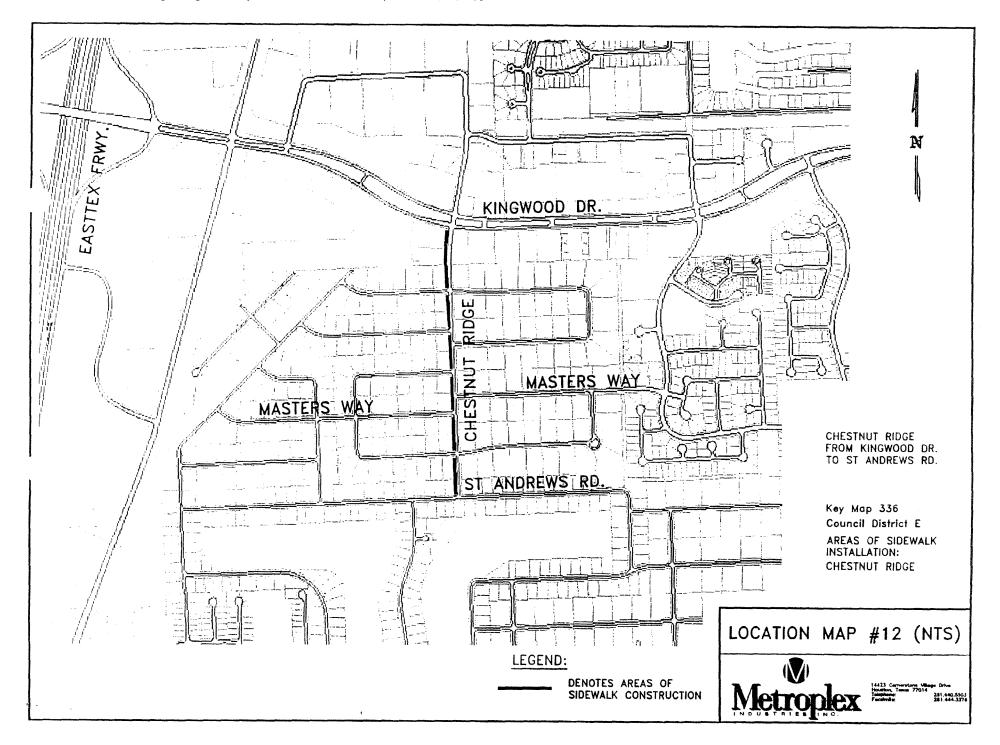




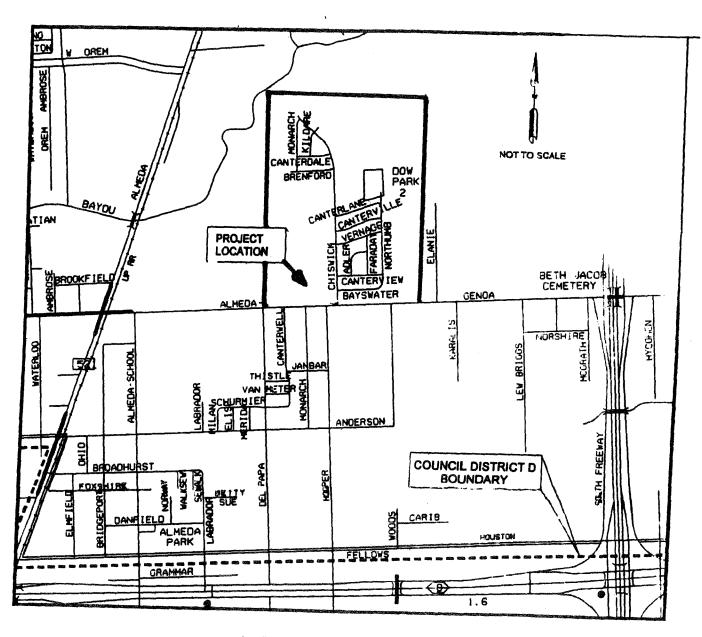






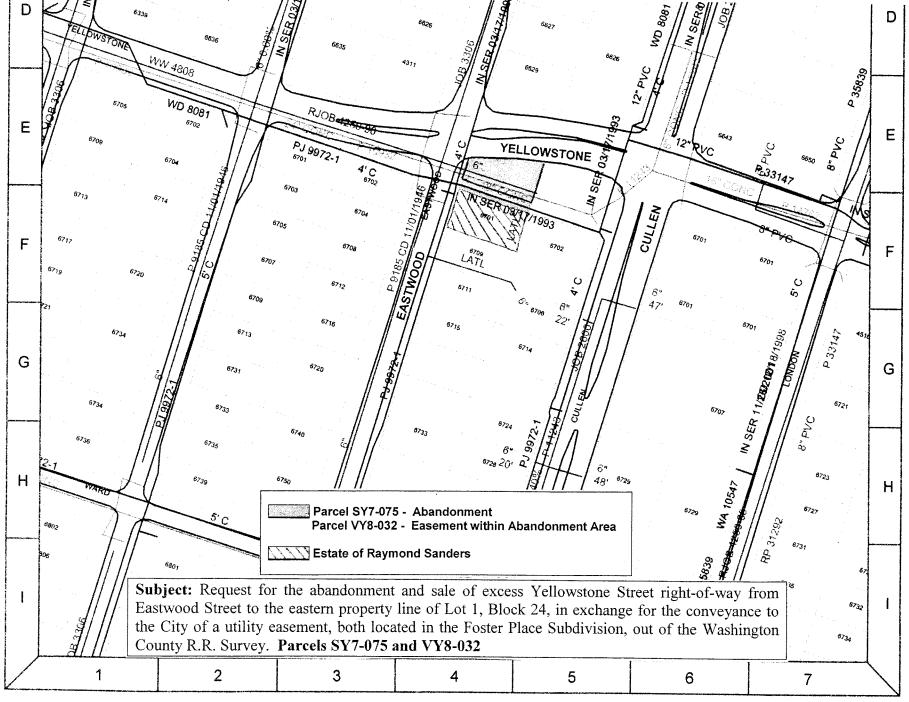



TO: Mayorvia City Se	cretary REQUEST FOR COUN	CIL ACTION				
SUBJECT: Accept Wo WBS No. S-000035-00E	ork for Water Line Replacement in Canterbu 37-4.	ry Village. Page 1 of 1	Agenda Item #			
FROM (Department or	other point of origin):	Origination	Agenda Date			
Department of Public W	orks and Engineering	Date 8/9/07	AUG 1 5 2007			
DIRECTOR'S SIGNATU	RE:	,	ricts affected:			
Michael S. Marcotte, P.E	E., DEE, Director	D JE SE				
For additional informat	ion contact:		ntification of prior Council Action:			
J. Timothy Lincoln, P.E. Senior Assistant Director	Phone: (713) 837-7074	1 JK 5				
RECOMMENDATION: original Contract Amoun	(Summary) Pass a motion to approve the finate, accept the Work, and authorize final payment	al Contract Amount of \$973 nt.	3,385.17 or 4.79% over the			
Amount and Source of Funding: No additional funding required.  Original appropriation of \$1,079,000.00 for construction and contingencies from Water and Sewer System Consolidated Construction Fund, Fund No. 755.						
SPECIFIC EXPLANATION	N:					
PROJECT NOTICE/JUS required to replace and up	TIFICATION: This project was part of the Cit ograde water lines within the City to increase of	y's Water Line Replacement circulation and availability of	nt Program. This program is of water.			
the Canterbury Village. I	This project consisted of construction of 15,98 Edwards and Kelcey designed the project with Construction Services, L.P. with an original C	150 calendar days allowed:	for construction. The project			
LOCATION: The project and Monarch on the west.	area is generally bound by Canterlane on the nature The project is located in Key Map grids 572	orth, Almeda-Genoa on the -R & V.	south, Northumb on the east,			
subject contract. The pro	ON AND COST: The Contractor, Reliance Conject was completed within the Contract Tim quantities is \$973,385.17, an increase of \$44	e. The final cost of the pr	oject, including overrun and			
The increased cost is a rest overrun in Base Unit Item which were necessary to c	ult of the differences between planned and mean No. $11 - 8$ -inch Water Main, Augered and I omplete the project.	asured quantities. This incre Base Unit Item No. 14 – 12	ease is primarily a result of an -inch Water Main, Augered,			
M/WBE PARTICIPATION	: There was no M/WBE goal for this project.					
MSM:JTL:JK:SK:mq S:\constr\Admin\CONST\Projects\10780 Canterbury CM\CloseOut\RCA\RCA-rev2.doc						
c: Michael Ho, P.E.	Craig Foster	Velma Laws	File No. 10780 - Closeout			
2	REQUIRED AUTHORIZATIO	N CUI	C ID # 20SK04 MA			
F&A Director:	1/ /24/05	Other Authorization:				
		Daniel W. Krueger, P.F., D Engineering and Construction				



VICINITY MAP (NTS)
KEY MAP NO. 572 R & V

Waterline Replacement in Canterbury Village G.F.S. No. S-0035-B7-3, File No. WA10780)







# **CITY OF HOUSTON**

Department of Public Works & Engineering

Geographic Information & Management System (GIMS)







TO: Mayor via City Secretary	REQUEST FOR COUR	NCIL ACTION		
SUBJECT: Request for the	e abandonment and sale of exce	ess Category	Page	Agenda Item #
Yellowstone Street right-of-wa	ry from Eastwood Street to the easter	ern   # 7	1 of 2	, and the same of
the City of a utility easement	24, in exchange for the conveyance nt, both located in the Foster Pla	to		
Subdivision, out of the Washi	ington County R.R. Survey. Parce	ce		
SY7-075 and VY8-032				
FROM (Department or other	point of origin):	Origination Dat	te	Agenda Date
Department of Public Works as	nd Engineering	8/9/	07	AUG 1 5 2007
DIRECTOR'S SIGNATURE	:	Council District	affected: D	
muls mit	8102	IZ NA SOOD	<u> </u>	$\mathcal{D}$
Michael S. Marcotte, P.E., DEI		Key Map: 533R	P	NO .
For additional information co	ontact:	Date and identif	fication of pri	or authorizing
Namari D. Calling	DI (712) 227 2221 (1)	Council Action:	•	8
Nancy P. Collins Senior Assistant Director-Real	Phone: (713) 837-0881			
	mmary) It is recommended City	Council approve a c	council motion	a outhorising the
abandonment and sale of excess	ss Yellowstone Street right-of-way	from Eastwood Street	t to the eastern	nroperty line of
Lot 1, Block 24, in exchange	for the conveyance to the City of	a utility easement, bo	oth located in	the Foster Place
Amount and	gton County R.R. Survey. Parcels S	SY7-075 and VY8-03		
Source of Funding: Not Applie	cable		F & A Budg	get:
SPECIFIC EXPLANATION:	·			
abandonment and sale of exe	ive, Houston, Texas, 77087, on behoess Yellowstone Street right-of-	alf of the Estate of R	aymond Sande	ers, requested the
Yellowstone Street was dedicat	ed by the plat of Foster Place as rec	orded in Volume 50	Page 113 of th	he Harris County
Map Records. The realignment	of Yellowstone Street resulted in s	urplus platted right-of	-way. A porti	on of the surplus
Yellowstone right-of-way is the	subject of this request. The Estate	e of Ravmond Sander	s, the abutting	nroperty owner
its building encroachment into t	rtion of excess right-of-way being a he subject right-of-way and for vehi	bandoned and sold in	ito its abutting	property to cure
		-		
This transaction is Part One of	a two-step process in which the ap	oplicant will first rece	eive a City Co	ouncil authorized
transaction requirements include	the concept of the subject requesting those enumerated below, the	t. Upon the applicar	nt satisfactoril	y completing all
forward a subsequent recommen	ndation to City Council requesting	passage of an ordinar	c works and l	the abandonment
and sale. The Joint Referral Co	ommittee reviewed and approved the	is request subject to	the applicant	conveying to the
City a utility easement. Therefore	ore, it is recommended:			, ,
1. The City abandon and sell ex	cess Yellowstone Street right-of-wa	y from Eastwood Str	reet to the east	ern property line
of Lot 1, Block 24, in exchan	ge for the conveyance to the City o	f a utility easement fr	om a point 10	feet south of the
existing 18-inch storm sewer	line north to Yellowstone Street, be	tween Eastwood Stree	et and the east	ern property line
exact width and square footage	ated in the Foster Place Subdivision ge to be determined by survey;	n, out of the Washing	ton County R	.R. Survey. The
omet with the square footing	ge to be determined by survey,			
2. The applicant be required to (	(a) cut, plug, and abandon the 12-in	ch water line in the ex	cess Yellowst	tone Street right-
of-way from Eastwood Street	t to Cullen Boulevard and (b) const	ruct a new 12-inch w	ater line in Ye	ellowstone Street
under the proper permits;	en Boulevard. All of the foregoing	items must be compl	leted at no cos	it to the City and
dob\sy7-075.rc1.doc	REQUIRED AUTHOR	ZATION	CUIC #20D	OB8831
F&A Director:	Other Authorization:	Other Authorization	n:	
		Carol Elly 4	_	ĺ.
		Andrew F. Icken, De	nuty Director	1,cu
9		Planning and Develo		s Division

F&A 011.A Rev. 3/94 7530-0100403-00

Datè:	Subject: Request for the abandonment and sale of excess Yellowstone Street right-of-way from Eastwood Street to the eastern property line of Lot 1, Block 24, in exchange for the conveyance to the City of a utility easement, both located in the Foster Place Subdivision, out of the Washington County R.R. Survey. Parcels SY7-075 and VY8-032	1	Page
-------	-----------------------------------------------------------------------------------------------------------------------------------------------------------------------------------------------------------------------------------------------------------------------------------------------------------------------------------------------------	---	------

- 3. The applicant be required to prepare drawings that show all public utilities (water, sanitary sewer, and storm sewer) and streets that are abandoned, relocated, and constructed as part of this project and submit drawings to the Office of the City Engineer for plan review and approval. A copy of the council motion shall be attached to the plan set when it is submitted for plan review;
- 4. In the interest of expediting the abandonment and sale process, the applicant may choose to provide the City with a Letter of Credit (LOC), subject to the City's concurrence, covering the estimated construction cost for work required in Item 2 above in lieu of performing such work prior to finalization of the ordinance for this transaction. Should this option be selected, the applicant will be required to provide a LOC showing the City of Houston as beneficiary and in the amount of the estimated construction cost approved by the City. The LOC will be for a specific time period which may be less than but not longer than twelve months from the effective date of the ordinance for the transaction. Upon the applicant's satisfactory completion of the construction-related work as evidenced by written inspection clearance/approval by the Office of the City Engineer, PWE, at the applicant's request the City will release the LOC;
- 5. The applicant be required to obtain a letter of no objection from each of the privately owned utility companies for the street being abandoned and sold;
- 6. The applicant be required to furnish the Department of Public Works and Engineering with a durable, reproducible (Mylar) survey plat and field notes of the affected property;
- 7. The Legal Department be authorized to prepare the necessary transaction documents; and
- 8. Inasmuch as the value of the property interest is not expected to exceed \$25,000.00, that the value be established by staff appraisal, according to City policy.

#### MSM:NPC:dob

c: Phil Boriskie
Raymond D. Chong, P.E., P.T.O.E.
Marlene Gafrick
Daniel W. Krueger, P.E.
Arturo G. Michel
Reid K. Mrsny, P.E.
Marty Stein
Jeff Taylor

4					
*					
	REQUEST FOR COU	NCIL ACTION			
TO: Mayor via City Secretary				RCA	A# 7526
Subject: Formal Bids Received for H Systems (X-Ray Machines) for the t Department S29-N22497			Category #	Page 1 of 1	Agenda Iter
FROM (Department or other point of ori	gin):	Origination l	Date	Agenda Date	<b>e</b>
City Purchasing Agent  Finance and Administration Departn	City Purchasing Agent August 01, 2007		01, 2007	AUG 1	5 2007
DIRECTOR'S, SIGNATURE  Council District(s) affected  All					
Je .	For additional information contact:  Daphine Sands  Phone: (713) 794-9197  Council Action:			prior authorizing	
	none: (713) 247-1735				
RECOMMENDATION: (Summary) Approve an award to Veterinary X-R radiographic systems (X-ray machin Department.					
Award Amount: \$76,886.40				F & A Budge	et S
\$76,886.40 - Community Developme	ent Block Grant (5000)			, plant of the same of the sam	
SPECIFIC EXPLANATION: The City Purchasing Agent recommend by displaying on its low bid in the machines for the Health & Human order. These X-ray machines will	the amount of \$76,886 Services Department a	.40 for high-fre nd that author	equency rad rization be g	iographic sys iven to issue	stems (X-ray a purchase

tuberculosis (TB) cases, unconfirmed cases of TB, contacts to TB cases, and persons with latent TB infection.

This project was advertised in accordance with the requirements of the State of Texas bid laws. prospective bidders viewed the solicitation document on SPD's e-bidding website and three bids were received as outlined below:

Company **Total Amount** 1. Veterinary X-Ray Supply, Inc., d/b/a VXS Imaging \$ 76,886.40 2. Cranford X-Ray Company \$ 83,700.00 3. Digital Computing System \$104,160.00

This purchase consists of three high-frequency radiographic systems (X-ray machines) that will be installed at the Lyons Avenue Health Center, Sunnyside Health Center and Northside Health Center. Additionally, the contractor will be required to provide all labor, tools, equipment, parts, testing, supervision and transportation necessary to ensure that the units are properly installed and functioning correctly. These X-ray machines will come with a 60-month manufacturer's warranty on parts and a 12-month warranty on installation and labor. The life expectancy of the X-ray machines is 10 years.

Buyer: Douglas Moore

	DEOLUDED AUTHODIZA	TYON	
F&A Director:	REQUIRED AUTHORIZA Other Authorization:	Other Authorization:	<i> \V\J</i>

	REQUEST FOR COUNC	CIL ACTION		RCA	# 7538
	Subject: Purchase of an Oracle Software License and Support Agreement through the City's Master Agreement with DIR for CISV Master Catalog Purchases Under Chapter 2157 of the Government Code (Contract No. C56844)	or Texas	Category # 4 & 5	Page 1 of 1	Agenda I tem
1	FROM (Department or other point of origin): Calvin D. Wells City Purchasing Agent Finance and Administration Department	Origination D		Agenda Date	5 2007
dy,	DIRECTOR'S SIGNATURE	Council Distr All	ict(s) affected		
	Earl M. Lambert Phone: (832) 393-0038 Ray DuRousseau Phone: (713) 247-1735		ntification of p	orior authorizin	ıg
RECOMMENDATION: (Summary) Approve the purchase of an Oracle software license and support service agreement in the total ar \$400,747.85 through the City's Master Agreement with the Texas Department of Information Resoftor Texas CISV Master Catalog Purchases.				n the total am mation Reso	nount of urces (D <b>I</b> R),
	Award Amount - \$400,747.85			F & A Budget	
	\$400,747.85 - Central Service Revolving Fund (1002)				
SPECIFIC EXPLANATION: The City Purchasing Agent recommends that City Council approve the purchase of an Oracle softwa license and support service agreement in the total amount of \$400,747.85 through the City's Masta Agreement with DIR for Texas CISV Master Catalog Purchases for the Information Technology Departme (IT), and that authorization be given to issue a purchase order to DIR's Go Direct Vendor, Oracle USA, Inc.					ty's Master Department
	Oracle USA, Inc. is the developer, copyright owner and sole agreement.	e source prov	vider of the	software sup	port service
	The Oracle software update license and support service agupon approval by City Council, and will allow IT personnel to well as obtain required software support.	greement will keep up with	cover a 12 software u	-month period odates and up	d beginning pgrades, as

Under the terms of this agreement, the vendor will be required to provide:

- Program updates, fixes, security alerts, and critical patches
- Assistance with service requests 24/7
- Upgrade of scripts, and certification with new third-party products/versions
- General maintenance releases, selected functionality releases, and documentation releases
- Non-technical customer service during normal business hours

Buyer: Murdock Smith

Attachment: M/WBE Zero-Percentage Goal Document Approved by the Affirmative Action Division

REQUIRED AUTHORIZATION				
F&A Director:	Other Authorization:	Other Authorization:	· · · · · · · · · · · · · · · · · · ·	



# CITY OF HOUSTON \_\_\_\_\_

# Interoffice

08-09-2007

Finance & Administration Department Strategic Purchasing Division (SPD)

Correspondence

To: Kevin M. Coleman, C.P.M. Assistant Purchasing Agent	From: Murdock Smith III			
	Date: 7/13/2007			
	Subject: MWBE Participation Form			
I am requesting a waiver of the MWBE Goal: Yes No	Type of Solicitation: Bid Proposal			
I am requesting a MWBE goal below 11% (To be completed by SPD, and prior to advertisement): Yes				
I am requesting a <u>revision</u> of the MWBE Goal: Yes No 🛛 O	riginal Goal: New Goal:			
If requesting a revision, how many solicitations were received:				
Solicitation Number: N/A Estir	nated Dollar Amount: \$400,747.85			
Anticipated Advertisement Date: Solid	citation Due Date:			
Goal On Last Contract: 0 Was	Goal met: Yes No No			
If goal was not met, what did the vendor achieve:				
Name and Intent of this Solicitation: Oracle Software License and Support Services				
Rationale for requesting a Waiver or Revision (Zero percent goal or revision after advertisement): (To be completed by SPD)				
Oracle is the software developer, copyright owner and sole source provider fo the software and support services.				
Concurrence:	4			
Mudock Smith IN SPD Initiator	Division Manager			
Robert Dealley	Mali			
Robert Gallegos, Deputy Assistant Director *Affirmative Action	Kevin M. Coleman, C.P.M. Assistant Purchasing Agent			
* Signature is required, if the request is for zero percent MWBE participation	/ ation, or to revise the MWBE goal.			

**COH AFFIRM ACTION** 

	REQUEST FOR COU	NCIL ACTION			
TO: Mayor via City Secretary		1			¥ 7453
Subject: Formal Bids Receiv Departments S32-S22283	red for Automotive Glass for Va	rious	Category #	Page 1 of 2	Agenda Item
FROM (Department or other po	oint of origin):	Origination I	Date	Agenda Date	
Calvin D. Wells City Purchasing Agent Finance and Administration	Department	July 23	, 2007	AUG 1	5 2007
DIRECTOR'S SIGNATURE	Weller	Council Distr All	ict(s) affected		
For additional information cont	act:	Date and Identification of prior authorizing			ng
Gary Norman Desiree Heath	Phone: (713) 837-7425 Phone: (713) 247-1722	Council Action:			
RECOMMENDATION: (Summ Approve an award to Apple automotive glass for various	Glass Company on its low bid	n an amount n	ot to exceed	d \$552,246.8	8 for
	tv: \$552 246 88			F & A Budge	<b>t</b> .
Estimated Spending Authori	. , , , , , , , , , , , , , , , , , , ,				
Estimated Spending Authori \$552,246.88 General Fund				***************************************	

requested that authorization be given to make purchases, as needed, for a 60-month period.

This is a price list solicitation. The best discount, which determines the low bid for a price list is the best bid received for quantities of high-use items selected as sample pricing items based on the current needs of the Departments. The bid total for sample pricing items does not represent the total amount to be purchased; rather, this award recommendation is for the total estimated expenditures projected over the 60-month period based on the low bid submitted for the representative samples.

This project was advertised in accordance with the requirements of the State of Texas bid laws. Twenty prospective bidders viewed the solicitation document on SPD's e-bidding website, and three bids were received as outlined below:

COMPANY

SAMPLE PRICING

All Pro Windshield Repair 1.

\$6,063.83 (Partial Bid/Higher Unit Cost)

2. Apple Glass Company \$6.628.34

3. Clear Glass Mobile Service \$7,502.16

This award consists of various price lists for automotive glass; which includes, but is not limited to, foreign flat laminated, domestic curved, flat tempered and curved windshields for use by various departments. This award also includes an \$18,269.62 labor component for equipment that cannot be repaired by Department personnel.

	REQUIRED AUTHORIZATION		
F&A Director:	Other Authorization:	Other Authorization:	

Date: 7/23/2007	Subject: Formal Bids Received for Automotive Glass for Various Departments S32-S22283	Originator's Initials VD	Page 2 of 2

## M/WBE Subcontracting:

This bid was issued with a 2% goal for M/WBE participation. **Apple Glass Company** has designated the below-named companies as its certified M/WBE subcontractors.

<u>COMPANY</u> <u>TYPE OF WORK</u> <u>DOLLAR AMOUNT</u>

JLH Coastal Fumigators Exterminating services \$5,522.47

dba End-O-Pest Termite & Pest Control

Shiloh Printing, LLC. Printing services \$5,522.47

dba Christian Bookstore & Gift Shop

The Affirmative Action Division will monitor this award.

Buyer: Veronica Douglas, CPPB

### **ESTIMATED SPENDING AUTHORITY:**

DEPARTMENT	FY 08	OUT YEARS	TOTAL
Public Works &	\$ 54,000.00	\$216,000.00	\$270,000.00
Engineering	ç		
Police Department	\$ 30,449.40	\$121,797.48	\$152,246.88
Fire Department	\$ 20,000.00	\$ 80,000.00	\$100,000.00
Solid Waste	\$ 6,000.00	\$ 24,000.00	\$ 30,000.00
Management			
Grand Total	\$110,449.40	\$441,797.48	\$552,246.88

	REQUEST FOR COUN	CIL ACTION			
.8	TO: Mayor via City Secretary	*			\# 7505
	Subject: Formal Bids Received for Rags and Cleaning Tower Various Departments	els for	Category #	Page 1 of 2	Agenda Item
	S11-S22287 & S11-S22478				1/
	FROM (Department or other point of origin):  Origination Date			Agenda Date	<u> </u>
	Calvin D. Wells				
1	City Purchasing Agent Finance and Administration Department	July 13	3, 2007	AUG 1	5 2007
4			rict(s) affected		
1,	Galun & Willy	All			
	For additional information contact:  Gary Norman  Phone: (713) 837-7425	Date and Idea	ntification of p	orior authorizi	ng
	Gary Norman         Phone: (713) 837-7425           Desiree Heath         Phone: (713) 247-1722	Council Action	on:		
	RECOMMENDATION: (Summary)				
	Approve various awards, as shown below, in an amount no	t to exceed \$4	147 413 20 f	or race and c	leaning
	towels for various departments.	τιο ολοσσα ψη	r=1,=10.20 ft	or rays and c	learning
	Estimated Spending Authority: \$447,412.20			F & A Budge	t
	Estimated Spending Authority: \$447,413.20		·		
ŀ	\$101,207.20 General Fund (1000)				
	\$133,338.00 HAS Revenue Fund (8001)				
	\$212,868.00 PW&E Water System Operating Fund (8300	))			
	\$447,413.20	· )			
	SPECIFIC EXPLANATION:				
	The City Purchasing Agent recommends that City Council	approve vari	ous awards	as shown h	nelow in an
	amount not to exceed \$447,413.20 for rags and cleaning	a towels for	various de	nartments	It is further
	requested that authorization be given to make purchases,	as needed, fo	r a 60-mont	h neriod Th	nese awards
	will be used by Houston Airport System personnel to dust	and clean elec	ctronic equir	ment such a	s electronic
	surveillance cameras and computers, and by the Solid Wa	ste Managem	ent and Pub	lic Works &	Engineering
	Departments for daily cleaning of spills of oils, solvents and	paints.		iio vvoiko d	Linginoching
	This project was advertised in accordance with the requirem	ents of the St	ate of Texas	bid laws. A	total of 147
	prospective bidders viewed two solicitation documents of	n SPD's e-b	idding webs	ite and four	bids were
	received against each solicitation.				
	D'IN 044 000007 A 11 11 11 11 11 11 11 11 11 11 11 11 1				
	Bid No. S11-S22287: Award low bid meeting specification	s to Ray Allov	vay Sales, Iı	nc. dba U. S	. Wholesale
	Products for Item No. 1 (white rayon poly blend cloth towels	) in an amoun	t not to exce	ed \$41,250.0	00.
	COMPANY TOTAL AMOU				
			:f::		
	<ol> <li>Matera Paper Co., LTD \$20,650.00 (Die</li> <li>Ray Alloway Sales, Inc. dba</li> </ol>	i Not Meet Sp	ecifications)		
	U.S. Wholesale Products \$41,250.00				
	941,230.00				
	Bid No. S11-S22287: Award low bid to Matera Paper Co.	LTD for Item	No 2 (mul	ti_industrial v	vinos) in on
	amount not to exceed \$92,088.00.	212 101 11011	. 140. Z (mui	u industrial V	vihes) III all
	. ,				
4					
J.					Applyant
rþ					
	REQUIRED AUTHOR	RIZATION			(3) NDT
	F&A Director: Other Authorization:		Other Author	ization:	-/

Date: Subject: Formal Bids Received for Rags and Cleaning Towels for Various Departments

Subject: Formal Bids Received for Rags and Cleaning Towels for Various Departments

S11-S22287 & S11-S22478

Subject: Formal Bids Received for Rags and Cleaning Towels for Originator's Initials GK

**COMPANY** 

**TOTAL AMOUNT** 

1. Matera Paper Co., LTD

\$ 92,088.00

2. Ray Alloway Sales Inc. dba

U.S. Wholesale Products

\$106,200.00

Bid No. S11-S22287: Award low bid meeting specifications to Texas Towel & Supply, Inc. for Item No. 3 for (white dry rags 100% cotton, net 10 lbs/per box) in an amount not to exceed \$101,207.20.

**COMPANY** 

**TOTAL AMOUNT** 

1. Matera Paper Co., LTD

\$ 2,162.78 (Did Not Meet Specifications)

2. Texas Towel & Supply, Inc.

\$101,207.20

3. Houston Wiper & Mill Supply

\$109,525.60

**M/WBE Subcontractor**: This bid was issued with a 3% goal for M/WBE participation.

Texas Towel & Supply, Inc. has designated the below-named company as its certified M/WBE.

Company

Type of Work

**Dollar Amount** 

Houston Chem Safe, Inc.

Supply rags

\$3,036.22

Bid No. S11-S22478: Award low bid to Texas Towel & Supply, Inc. for Item No. 1 for (white dry rags 100% cotton, net 10 lbs/per box) in an amount not to exceed \$212,868.00.

COMPANY

TOTAL AMOUNT

1. Texas Towel & Supply, Inc.

\$212,868.00

2. Johnson International Materials Inc.

\$230,364.00

3. Houston Wiper & Mill Supply

\$230,364.00

4. Brownsville Textiles

\$277,020.00

M/WBE Subcontractor: This bid was issued with a 3% goal for M/WBE participation.

Texas Towel & Supply, Inc. has designated the below-named company as its certified M/WBE.

<u>Company</u>

Type of Work

**Dollar Amount** 

Houston Chem Safe, Inc.

Supply rags

\$6,386.04

The Affirmative Action Division will monitor this award.

Buyer: Gloria Jordan-King

**Estimated Spending Authority:** 

and the second of the second o		,	<del>-</del>
Department	FY 2008	Out Years	Sub-Total
General Services	\$1,284.80	\$5,022.40	\$6,307.20
Houston Airport System	\$26,000.00	\$107,338.00	\$133,338.00
Public Works & Engineering	\$42,573.60	\$170,294.40	\$212,868.00
Solid Waste Management	\$18,980.00	\$75,920.00	\$94,900.00
	\$88,838.40	\$358,574.80	\$447,413.20

	*				
	REQUEST FOR COUN	CIL ACTION			
TO: Mayor via City Secretary	-			RCA	# 7519
Subject: Reverse Auction Bids Received for Sand, Washed Gravel, and Stabilized Cement for Various Departments S06-S22350RA		Gravel, and	Category #	Page 1 of 2	Agenda Item
FROM (Department or other poin	4 of a vicini				120
Calvin D. Wells	tt of origin):	Origination I	)ate	Agenda Date	
City Purchasing Agent		July 31	, 2007	2 1 A P	- 20 <b>07</b>
Finance and Administration De	epartment			AUG 1 5 2007	
DIRECTOR'S SIGNATURE	ely	Council Distr All	ict(s) affected		
For additional information contac		Date and Idea	itification of p	rior authorizir	ıg
Gary Norman	Phone: (713) 837-7425	Council Actio	n:		
Desiree Heath	Phone: (713) 247-1722				
RECOMMENDATION: (Summar Approve various awards, as sl		to exceed \$5	53 245 00 r	minus a comr	mission fee
(the lesser of 2% or \$20,000.0 with the Texas Procurement C	0 maximum) for Internet-base	ed reverse aud	ction service	s reauired un	der contract

Estimated Spending Authority: \$542,180.10

F & A Budget

\$294,106.34 General Fund (1000)

\$185,447.36 Water & Sewer System Operating Fund (8300)

washed gravel and stabilzed cemet sand for various departments.

\$ 41,846.40 HAS - Revenue Fund (8001)

\$ 20,780.00 Park Special Revenue Fund (2100)

\$542,180.10

#### SPECIFIC EXPLANATION:

The City Purchasing Agent recommends that City Council approve various awards, as shown below, in an amount not to exceed \$553,245.00, minus a reverse auction commission fee (the lesser of 2% or \$20,000.00) to the Texas Procurement Center, L.L.C, for a net award amount not to exceed \$542,180.10. It is further requested that authorization be given to make purchases, as needed, for a 60-month term. This award consists of approximately 2,696 tons of torpedo, sharp, and concrete sand, sand washed gravel and 23,777 tons of stabilized cement sand. These items will be used by the Public Works & Engineering Department for roadwork and repair of water and wastewater lines, the Houston Airport System for various repair jobs, and by the Parks & Recreation Department for maintenance and repair of the golf courses and various other jobs a City parks.

This project was advertised in accordance with the requirements of the State of Texas bid laws. Bids were selected using the "reverse auction" methodology, and nine bids were received as outlined below:

Gulf Coast Stabilized Materials a Division of Campbell Concrete & Materials L.P.: Award on its low bid (Bid #5) for Item Nos. 6, 7, and 8 (stabilized cement sand) in the total amount of \$401,803.00 minus \$8,036.06 (2% of award amount) for a net award amount not to exceed \$393,766.94.

	COMPANY	TOTAL AMOUNT
1.	Gulf Coast Stabilized Materials (Bid # 5)	\$401,803.00
2.	216 Resources (Bid #4)	\$441,941.85
3.	Gulf Coast Stabilized Materials (Bid # 4)	\$444,777.50
4.	Gulf Coast Stabilized Materials (Bid #3)	\$486,225.50
5.	216 Resources (Bid #3)	\$493,746.80
<sup>-</sup> 6.	216 Resources (Bid #2)	\$582,860.00

REQUIRED AUTHORIZATION F&A Director:

Other Authorization:

Other Authorization:



Date: Subject: Reverse Auction Bids Received for Sand, Washed Gravel, and Stabilized Cement for Various Departments S06-S22350RA		Originator's Initials TR	Page 2 of 2	
7. Gulf Coas	st Stabilized Materials (Bid #2)	\$597,801.50		
8. Gulf Coas	st Stabilized Materials (Bid #1)	\$609,690.00		
9. 216 Resources (Bid # 1)		\$603,745.75		

**<u>216 Resources</u>**: Award on its sole bid (Bid Nos. 1 thru 4) for Items Nos. 1 thru 5 (torpedo, sharp, concrete sand, and washed gravel) in the amount of \$151,442.00 minus \$3,028.84 (2% of award amount) for a net award amount not to exceed \$148,413.16.

#### M/WBE Subcontracting:

This bid was issued with an 11% goal for M/WBE participation. **Gulf Coast Stabilized Cement** has designated the below-named company as its certified M/WBE subcontractor.

COMPANYTYPE OF WORKDOLLAR AMOUNTDeanie Hayes Inc.Supply Sand and Crushed Concrete\$43,314.36

216 Resources has designated the below name companies as its certified M/WBE subcontractor.

<u>COMPANY</u>	TYPE OF WORK	DOLLAR AMOUNT	PERCENTAGE
Silver & Associates	Staffing/Accounting	\$12,615.12	8.5%
City Office Supply	Office Supplies	<u>\$ 3,710.00</u>	2.5%
TOTAL		\$16,325.12	11.0%

Buyer: Tywana L. Rhone

# **Estimated Spending Authority**

DEPARTMENT	FY08	OUT YEARS	TOTAL
Public Works & Engineering	\$ 83,061.86	\$332,247.44	\$415,209.30
Parks & Recreation	\$ 17,350.40	\$ 67,674.00	\$ 85,024.40
Houston Airport System	\$ 6,000.00	\$ 35,846.40	\$ 41,846.40
Grand Total	\$106,412.26	\$435,767.84	\$542,180.10

10: Mayor via City Secret	ary REQUEST FOR COUNCIL AC	TION		
XIII relating to groundwa	mending Chapter 47 of the Code of Ordina ster, providing a process for establishin providing an effective date of November 1	ng Municipal Setting	Page	
FROM (Department or other	er point of origin):	Origination Date		Agenda Date
Department of Public Works	and Engineering	8-10-0	7	AUG 1 5 2007
DIRECTOR'S SIGNATURE:		Council District affec	ted:	
Michael S. Marcotte, P.E., D		All		
For additional information Carol A. Ellinger, P.E. Senior Assistant Director Ceil Price, JD Senior Assistant City Attorne Elena Marks, JD, MPH Director of Health and Envir Policy, Mayor's Office	Phone: (713) 837-7658	Date and identification Council action:	n of pric	or authorizing
RECOMMENDATION: (Summary) Approve Ordinance amending Chapter 47 of the Code of Ordinances by adding Article XIII relating to groundwater, providing a process for establishing Municipal Setting Designation Ordinances.				
Amount and Source of Fun	ding: N/A		F	&A Budget:
designates an area in whice property's deed. It is the administered by the TCEQ TCEQ and EPA. It is TC for an MSD. The City's support the MSD applicate applications.  Aspects related to MSD creater than MSD is approved instead of leaving a transfer of the City has no contact.	ature authorized the creation of Munh the use of contaminated groundwater owner of contaminated real estate of in conjunction with its Voluntary Clear EQ's responsibility to review and approprimary role is to provide a forum for ion. This Ordinance would formalize eation include:  I apply for an MSD are already contamined. This program will encourage reall contamination unaddressed because it is impleted atabase or location of many elocation of this existing contamination.	r is prohibited and reco who may apply for a anup Program and other rove or disapprove a pro- republic comment and a process for the City ainated. There is no in- mediation of surface of the tis too costly to clean	ords that n MSD r clean to coperty of then de y to sup creased contamin up groun	designation on the The program is up programs run by owner's application termine whether to port or deny MSD risk to the public if nation (higher risk) andwater.
The City's proposed process requires that an applicant must participate in one of the cleanup programs administered by TCEQ or EPA.				cleanup programs
REQUIRED AUTHORIZATIO		T		
F&A Director:	Other Authorization:  Andy Icken, Deputy Director Planning & Development Services Division	Other Authorization:		

	SUBJECT: An Ordinance amending Chapter 47 of the Code of Ordinances by adding Article XIII relating to groundwater, providing a process for establishing Municipal Setting	Page 2 of 2
4	Designation ordinances and providing an effective date of November 1, 2007.	2 01 2

• An MSD only eliminates the requirement that property owners address the risk of *consuming groundwater*. Assessment would still be required for other means of exposure such as: inhalation of vapors; contact with contamination during construction projects; and ecological impacts such as seepage into nearby waterways.

2

- The ability to establish an MSD does not remove any liability from the property owner, nor does it shift any liability to the City. The City would not incur any liability for providing utility service to currently unserved areas, as the City can choose either to oppose an MSD that would require such expansion, or require the applicant to design and construct the infrastructure necessary to support creation of an MSD.
- The City can choose whether to support an MSD application. TCEQ cannot approve an MSD in Houston without an ordinance or resolution from Houston city council supporting the application.
- MSDs will not be approved within a Well Head Protection area and no MSD may be approved unless the site already is served by City water.
- MSD applications will contain data concerning the nature and extent of the contamination so that city
  personnel can determine whether contamination is located adjacent to existing city infrastructure. This is
  important both to maintain the integrity of existing drinking water and sanitary sewer pipes and to protect
  workers that install and maintain these systems.
- "Potable" water is defined to protect such uses as industrial production of food and drink products.
- Dallas, Fort Worth, Beaumont, Grapevine, Port Arthur, Garland, and Euless have supported MSD applications.
- Properties owned by the City of Houston could apply for an MSD. Up to \$4 million in environmental liabilities could be eliminated if properties qualified for MSDs, according to GSD.

This item was reviewed by the Environmental and Public Health Committee on July 16, 2007 and was unanimously recommended for approval by City Council.

cc: Jeff Taylor
Marty Stein
Waynette Chan
Gary Norman
File No. 0760700004001 (Legal)

AN ORDINANCE AMENDING CHAPTER 47 OF THE CODE OF ORDINANCES, HOUSTON, TEXAS, BY ADDING ARTICLE XIII RELATING TO GROUNDWATER; PROVIDING A PROCESS FOR ESTABLISHING MUNICIPAL SETTING DESIGNATION ORDINANCES TO PROHIBIT CERTAIN CONTAMINATED GROUNDWATER FROM POTABLE USE; CONTAINING FINDINGS AND OTHER PROVISIONS RELATING TO THE FOREGOING SUBJECT; PROVIDING A PENALTY; PROVIDING FOR SEVERABILITY; PROVIDING AN EFFECTIVE DATE; AND DECLARING AN EMERGENCY.

WHEREAS, the City of Houston is a municipal corporation organized under the Constitution and the general and special laws of the State of Texas and exercises powers granted by the City's Charter and the provisions of Article XI, Section 5 of the Texas Constitution; and

**WHEREAS**, in the exercise of its lawful authority, the City may enact police power ordinances to promote and protect the health, safety, and welfare of the public; and

WHEREAS, the City uses groundwater from deep aquifers in very distinct, limited areas in the City as a source for public potable water; and

WHEREAS, the City Council finds that there are areas within the City and its extraterritorial jurisdiction where the groundwater may not be valuable as a source for potable water due to its limited quantity and low quality; and

WHEREAS, properties in the City and its extraterritorial jurisdiction are underlain with unused or unusable groundwater that has become contaminated by historical on-site or off-site sources; and

WHEREAS, the Texas legislature has established a process in which a particular type of municipal ordinance will serve in lieu of regulations from the Texas Commission on Environmental Quality (TCEQ) to prohibit contaminated groundwater from potable use; and

WHEREAS, the process of having TCEQ approve these municipal ordinances, called municipal setting designations, is authorized by Subchapter W of Chapter 361 of the Texas Health and Safety Code (the Solid Waste Disposal Act), which balances protection of human health and the environment with the economic welfare of the citizens and the City; and

WHEREAS, municipal setting designation ordinances enable a state corrective process for groundwater that protects human health and the environment while also promoting the economic welfare of citizens of the city; and

WHEREAS, if the use of the groundwater in a particular area presents an actual or potential threat to human health, and another source of potable water is available, the use of designated groundwater beneath a designated property should be prohibited to protect the public health, safety, and welfare; and

WHEREAS, municipal setting designation ordinances should be considered only after a process that allows for public notice and input; and

**WHEREAS**, the use of municipal setting designation ordinances within the City and its extraterritorial jurisdiction will encourage the economic development of these properties; and

WHEREAS, the City Council finds that it is appropriate to recover the City's costs of administering the municipal setting designation ordinance program established by the

Ordinance through the assessment of fees; and

WHEREAS, the City Council finds that the Department of Public Works and Engineering has analyzed the costs of administering the municipal setting designation ordinance program, and related those costs to the individual municipal setting designation ordinances that will be submitted for City Council action; and

**WHEREAS**, the City Council finds that the fees are reasonably related to the cost of administering the program;

WHEREAS, the City Council further finds that it is appropriate for the applicant for a municipal setting designation to pay all expenses associated with notices and hearings; NOW, THEREFORE;

# BE IT ORDAINED BY THE CITY COUNCIL OF THE CITY OF HOUSTON, TEXAS:

**Section 1.** That the findings contained in the preamble of this Ordinance are determined to be true and correct and are hereby adopted as part of this Ordinance.

**Section 2.** That Chapter 47 of the Code of Ordinances, Houston, Texas, is hereby amended by adding a new Article XIII, which shall read as follows:

#### "ARTICLE XIII. MUNICIPAL SETTING DESIGNATIONS

#### Sec. 47-761. Definitions.

As used in this article, the following words and terms shall have the meanings ascribed in this section, unless the context of their usage clearly indicates another meaning:

Application means the application submitted to the city for a municipal setting designation ordinance.

Contaminant of concern means any contaminant that has the potential to adversely affect ecological or human receptors due to its

concentration, distribution or mode of toxicity.

Critical protective concentration level means the lowest protective concentration level for a contaminant of concern within a source medium determined from all applicable human exposure pathways.

Designated groundwater means groundwater that will be or is prohibited from use as potable water by a municipal setting designation ordinance.

Designated property means the property that will be or is subject to a municipal setting designation ordinance. The designated property may cover several platted lots or tracts of land and may include rights-of-way of the city or other governmental entity.

EPA means the United States Environmental Protection Agency and any successor agency or department.

Groundwater means water below the surface of the earth.

Ingestion protective concentration level means the protective concentration level for human ingestion for contaminants of concern in groundwater established by the TCEQ under the Texas Risk Reduction Program, determined as if there were no municipal setting designation ordinance.

Ingestion protective concentration level exceedence zone means the area where concentrations of contaminants of concern from sources on or migrating from or through the designated property are greater than the ingestion protective concentration level in groundwater, determined as if there were no municipal setting designation ordinance.

Municipal setting designation means a TCEQ designation authorized by Subchapter W of Chapter 361 of the Texas Health and Safety Code, as it may be amended from time to time.

*Municipal setting designation ordinance* means an ordinance adopted pursuant to this article.

Non-ingestion protective concentration level means the protective concentration level for dermal contact or inhalation for contaminants of concern in groundwater established by the TCEQ under the Texas Risk Reduction Program.

Non-ingestion protective concentration level exceedence zone means the area where concentrations of contaminants of concern from sources on or migrating from or through the designated property are greater than the non-ingestion protective concentration level in groundwater.

Potable water means water that is used for irrigation, production of food or drink products intended for human consumption, drinking, showering, bathing or cooking purposes.

Protective concentration level means the concentration of a contaminant of concern that the TCEQ has determined can remain within the source medium and not result in a level that exceeds the applicable human health risk-based exposure limit or ecological protective concentration level at the point of exposure for an exposure pathway.

Response action means the control, decontamination or removal from the environment of a hazardous substance or contaminant pursuant to Subchapter W of Chapter 361 of the Texas Health and Safety Code, as it may be amended from time to time.

TCEQ means the Texas Commission on Environmental Quality and any successor agency.

TCEQ application means the application submitted to the TCEQ for certification of a municipal setting designation.

To the extent known means information known by an applicant or applicant's agent after review of all public and private records and other information sources available in the exercise of due diligence.

# Sec. 47-762. Application.

- (a) A person seeking a municipal setting designation ordinance shall file an electronic portable digital file and at least one paper copy of an application and any supporting documentation with the director.
- (b) The application must be clear, complete, concise, correct, contain only relevant information and be organized to facilitate analysis. Maps must be accurate and drawn to scale. Supporting documentation, if necessary, must be submitted as a separate appendix to the application.
- (c) A professional surveyor registered with the Texas Board of Professional Surveying must certify that all property descriptions or maps

with metes and bounds descriptions are accurate.

- (d) The application must be on the form required by the director and contain the following information in the order listed:
  - (1) An executive summary of the application;
  - (2) The name, address, telephone number(s) and email addresses of all applicants, all property owners within the designated property, and any representatives of the applicants or property owners;
  - (3) A legal description of the boundaries of the designated property and a copy of the deed for the designated property;
  - (4) A site map showing:
    - a. The location of the designated property;
    - b. The topography of the designated property as indicated on publicly available sources, which must note the watershed and whether the designated property is located in a floodplain or floodway, as those terms are defined in chapter 19 of this Code;
    - c. The detected area of groundwater contamination;
    - d. The location of all soil sampling locations and all groundwater monitoring wells;
    - e. Groundwater gradients, to the extent known, and direction of groundwater flow; and
    - f. The ingestion protective concentration level exceedence zone for each contaminant of concern, to the extent known;
  - (5) A description of the current use, and, to the extent known, the anticipated uses, of the designated property and properties within 500 feet of the boundary of the designated property;
  - (6) For each contaminant of concern within the ingestion protective concentration level exceedence zone, to the extent

#### known:

- a. A description of the ingestion protective concentration level exceedence zone and the non-ingestion protective concentration level exceedence zone, including a specification of the horizontal area and the minimum and maximum depth below ground surface;
- b. The level of contamination, the ingestion protective concentration level, and the non-ingestion protective concentration level, all expressed as mg/L units; and
- c. Its basic geochemical properties (e.g., whether the contaminant of concern migrates with groundwater, floats or is soluble in water);
- (7) For each contaminant of concern within the designated groundwater, to the extent known:
  - a. A description of the ingestion protective concentration level exceedence zone and the non-ingestion protective concentration level exceedence zone, including a specification of the horizontal area and the minimum and maximum depth below ground surface;
  - b. The level of contamination, the ingestion protective concentration level, and the non-ingestion protective concentration level, all expressed as mg/L units; and
  - c. Its basic geochemical properties (e.g., whether the contaminant of concern migrates with groundwater, floats or is soluble in water);
- (8) A table displaying the following information for each contaminant of concern, to the extent known:
  - The concentration level for soil and groundwater, the ingestion protective concentration level, and the non-ingestion protective concentration level, all expressed as mg/L units; and
  - b. The critical protective concentration level without the municipal setting designation, highlighting any

#### exceedences;

- (9) A statement as to whether the plume of contamination is stable, expanding, or contracting, with the basis for that statement. If this information is not known, a statement of why the information is not known:
- (10) A statement as to whether contamination on and off the designated property without a municipal setting designation exceeds a residential assessment level as defined in the Texas Risk Reduction Program or analogous residential level set by EPA, if known, and the basis for that statement;
- (11) A statement as to whether contamination on and off the designated property with a municipal setting designation will exceed a residential assessment level as defined in the Texas Risk Reduction Program or analogous residential level set by EPA, if known, and the basis for that statement;
- (12) Identification of the points of origin of the contamination and the persons responsible for the contamination, to the extent known;
- (13) A description of any environmental regulatory actions that have been taken within the past five years in connection with the designated property, to the extent known;
- (14) A listing of all existing state or EPA registrations, permits, and identification numbers that apply to the designated property;
- (15) A statement as to whether the designated property has been admitted to the Texas Voluntary Cleanup Program (section 361.601 of the Texas Health & Safety Code, as may be amended from time to time) or similar state or federal program, and a description of the status of the designated property in the program;
- (16) A summary of any environmental site assessment reports filed with the TCEQ regarding any site investigations or response actions that are planned, ongoing or completed related to the designated property;
- (17) A statement as to whether any public drinking water supply

system exists that satisfies the requirements of Chapter 341 of the Texas Health and Safety Code and that supplies or is capable of supplying drinking water to the designated property and property within one-half mile of the designated property and the identity of each supply system;

- (18) The name and address of each owner or operator of a water well registered or permitted by the state or the Houston-Galveston Subsidence District that is located within five miles of the boundary of the designated property, along with:
  - a. A map showing the location of each well and, to the extent known, a notation of whether each well is used for potable water; and
  - b. A statement as to whether the applicant has provided notice to each owner in compliance with section 361.805 of the Texas Health and Safety Code;
- (19) The name and address of each retail public utility, as defined in section 13.002 of the Texas Water Code, that owns or operates a groundwater supply well within five miles of the boundary of the designated property, along with a statement as to whether the applicant has provided notice as required by section 361.805 of the Texas Health and Safety Code;
- (20) A listing of each municipality, other than the city, with a corporate limit within one-half mile of the boundary of the designated property, and a statement as to whether the applicant has provided notice as required by section 361.805 of the Texas Health and Safety Code;
- (21) A listing of each municipality, other than the city, that owns or operates a groundwater supply well within five miles of the boundary of the designated property, and a statement as to whether the applicant has provided notice as required by section 361.805 of the Texas Health and Safety Code;
- (22) The following statement signed and sealed by a licensed professional engineer or licensed professional geoscientist authorized to practice in the State of Texas with expertise in environmental remediation:

'To the best of my knowledge and belief, based upon a review of all public and private records and other information sources available to me in the exercise of due diligence, the opinions stated and conclusions made in this application are supported by such information, and the technical and scientific information submitted with the application is true, accurate and complete. Based on such review, the contaminants of concern from sources on the designated property or migrating from or through the designated property more likely than not **do exceed** or **do not exceed** a non-ingestion protective concentration level on property beyond the boundaries of the designated property';

- (23) If the licensed professional engineer or licensed professional geoscientist determines that contaminants of concern from sources on the designated property or migrating from or through the designated property more likely than not **do exceed** a non-ingestion protective concentration level on property beyond the boundary of the designated property, then the applicant must:
  - a. Specify the name and address of the owner of each property;
  - b. Send a copy of the application to the owner of the property with the notice of the public meeting;
  - c. Provide documentation that the designated property has been included in a state or federal program that requires that the entire non-ingestion protective concentration level exceedence zone be addressed to the satisfaction of the agency administering the program, along with documentation of the estimated time period in which it is to be addressed. An example of such a program is the Texas Voluntary Cleanup Program (section 361.501 of the Texas Health and Safety Code, as may be amended from time to time); and
  - d. Provide documentation upon completion of the state or federal program showing that the non-ingestion protective concentration level exceedences have been addressed to the satisfaction of the agency

#### administering the program;

(24) The following statement certified by the applicant and any authorized representatives of the applicant(s) listed in the application:

'I certify under penalty of law that this application and all attachments were prepared under my direction or supervision in a manner designed to assure that qualified personnel properly gathered and evaluated the information submitted. Based on my inquiry of the persons responsible for gathering and evaluating the information, the information submitted is, the best of my knowledge and belief, true, accurate and complete. I am aware that there are significant penalties for submitting false information, including the possibility of fine and imprisonment for knowing violations';

- (25) The signature of the applicant and proof that the applicant has the legal authority to restrict the use of the groundwater on the designated property; and
- (26) Any other information that the director deems necessary.
- (e) The director shall, from time to time, prepare and submit for approval by motion of the city council a schedule of fees that shall be paid by an applicant for a municipal setting designation. Payment of any applicable fees when due is a condition of the processing of any application under this article, and no refund of the application fee shall be made. The director shall not mail notices or advertise the public meeting required by this article until the estimated cost of mailing notices and advertising the public meeting is paid by the applicant. The director shall not request that a municipal setting designation ordinance be placed on a city council agenda until the applicant has paid all costs associated with advertising and mailing notices for the public meeting. The director may waive the application fee but not other costs if the director finds that payment of the application fee would result in a substantial financial hardship to the applicant.
- (f) Within 30 days after submission of an application, the director shall notify the applicant that the application is complete or notify the applicant in writing of any deficiencies in the application and of any additional documentation required. The applicant shall have 60 days from the date of the deficiency letter to correct the deficiencies or submit additional documentation. The director may, for good cause, extend the deadline to

correct or supplement the application. If the applicant fails to correct or supplement the application within 60 days or the extended period, the application shall be deemed withdrawn and the initial filing fee forfeited. No application shall be deemed complete until all supporting documentation is supplied.

#### Sec. 47-763. Staff review.

- (a) The director shall distribute a copy of the complete application to the city attorney, the mayor's office, the department of health and human services and any other city department whose property or operations may be affected by the application for review and comment. The director shall also send a copy of the application to the TCEQ.
- (b) The city is not responsible for conducting an environmental risk assessment with respect to the application or the designated property.

#### Sec. 47-764. Public meeting.

- (a) The director shall conduct a public meeting within 60 days after the application is deemed complete. The public meeting must be held at a facility open to the public near the designated property.
- (b) Upon receipt of the estimated cost of mailing notices and advertising the public meeting, the director shall cause to be provided notification of the public meeting as follows:
  - (1) The notice of the public meeting must include:
    - a. The date, time and location of the public meeting;
    - b. The identity of the applicant;
    - c. The location and legal description of the designated property;
    - d. The purpose of a municipal setting designation; and
    - e. The type of contamination identified in the designated groundwater;
  - (2) The director shall publish notice of the public meeting in a newspaper of general circulation at least 30 days before the

#### public meeting;

- (3) The director shall mail notice of the public meeting at least 30 days before the date of the public meeting by depositing the notice properly addressed and postage paid in the United States mail. The notice must be written in at least English and Spanish. The applicant may not alter, change, amend, or enlarge the application after notices for the public meeting have been mailed. The director shall mail notice of the public meeting to:
  - a. The applicant;
  - Owners of real property within 2,500 feet of the boundary of the designated property as indicated by the most recent appraisal district records;
  - c. Owners and operators of water wells registered or permitted by the state or the Harris-Galveston Subsidence District that are located within five miles of the boundary of the designated property, as indicated on the application, by certified mail;
  - d. Any municipality with a corporate limit within one-half mile of the boundary of the designated property, as indicated on the application, by certified mail:
  - e. Any municipality that owns or operates a groundwater supply well within five miles of the boundary of the designated property, as indicated on the application, by certified mail;
  - f. The Harris-Galveston Subsidence District;
  - g. Any civic organization, property owners' association, or any other interested group with identifiable boundaries, provided that the organization, association or group is registered with the planning and development department in a manner prescribed by the director of that department, the boundary of which organization, association or group is within one-half mile of the boundary of the designated property, as indicated on the application, by certified mail; and

#### h. The TCEQ; and

- (4) The director shall cause a copy of the application to be placed on display at the public library closest to the designated property at least 30 days prior to the public meeting.
- (c) The applicant, the licensed professional engineer or licensed professional geoscientist who signed and sealed the application, or a licensed professional engineer or licensed professional geoscientist who is familiar with the application must be present at the public meeting. If the required person is not present at the public meeting, the director may either deem the application withdrawn and any fees forfeited or reschedule the public meeting at the applicant's expense.
- (d) The purpose of the public meeting is to provide information to the community about municipal setting designations in general and the application in specific, allow the applicant to explain the application, allow proponents and opponents to comment, and notify the community of the date of the city council public hearing.

# Sec. 47-765. City council public hearing.

- (a) City council shall conduct a public hearing to consider a municipal setting designation ordinance.
- (b) Prior to the city council public hearing, the director shall prepare a recommendation as to whether the municipal setting designation ordinance should be granted or denied, and listing any conditions that should be imposed.
  - (1) The director may recommend that the municipal setting designation ordinance prohibit the use of the designated groundwater from beneath public rights-of-way immediately adjacent to the designated property as potable water.
  - If, in the sole discretion of the director, the director determines it is more likely than not that a source of a contaminant of concern originated on the designated property, and the ingestion protective concentration level exceedence zone or the non-ingestion protective concentration level exceedence zone for that contaminant of concern extends to public rights-of-way immediately adjacent to the designated property, the director may recommend that the municipal setting

designation ordinance include a condition that the public right-of-way immediately adjacent to the designated property be included, at no additional cost to the city, in the TCEQ application.

- (c) Upon payment of the costs associated with providing notice of the public hearing, the director shall provide notification of the public hearing as follows:
  - (1) The notice of the public hearing must include:
    - a. The date, time and location of the public hearing;
    - b. The identity of the applicant;
    - c. The location and legal description of the designated property;
    - d. The purpose of a municipal setting designation; and
    - e. The type of contamination identified in the designated groundwater; and
  - (2) The director shall publish notice of the public hearing in a newspaper of general circulation at least 30 days before the public hearing.
- (d) The applicant, the licensed professional engineer or licensed professional geoscientist who signed and sealed the application or a licensed professional engineer or licensed professional geoscientist who is familiar with the application must be present at the public hearing. If the required person is not present at the public hearing, the city council may either deny the application or continue the public hearing.
  - (e) The city council shall deny the application if it finds that:
  - (1) It does not meet the eligibility criteria of section 361.803 of the Texas Health and Safety Code;
  - (2) The municipal setting designation will have an adverse effect on the current or future water resource needs or obligations of the city; or

- (3) There is not a public drinking water supply system that satisfies the requirements of Chapter 341 of the Texas Health and Safety Code and that supplies or is capable of supplying drinking water to the designated property and property within one-half mile of the boundary of the designated property.
- (f) If the city council does not deny an application pursuant to subsection (d), it shall adopt a municipal setting designation ordinance that:
  - (1) States that the ordinance is necessary because the concentrations of contaminants of concern exceed human ingestion protective concentration levels;
  - (2) Provides a legal description of the designated property;
  - (3) Describes the designated groundwater, including the maximum depth below ground surface of the designated groundwater; however, the maximum depth shall not exceed 200 feet below ground surface unless the applicant specifically so requests and the ordinance specifically provides a greater depth;
  - (4) Prohibits the use as potable water of groundwater from beneath the designated property;
  - (5) Appropriately restricts other uses of or contact with the designated groundwater, including, but not limited to, properly plugging any existing water production well on the designated property;
  - (6) Lists any reasonable and necessary conditions; and
  - (7) Indicates support of the applicant's TCEQ application, with any comments.
- (g) The municipal setting designation ordinance may prohibit the use as potable water of the designated groundwater from beneath public rights-of-way immediately adjacent to the designated property as potable water.
- (h) The municipal setting designation ordinance may include a condition that the public rights-of-way immediately adjacent to the designated property be included, at no additional cost to the city, in the TCEQ application.

### Sec. 47-766. Limitation on reapplication.

If the applicant withdraws the application after the public hearing, or if the city council denies the application, no further applications may be accepted for that property for one year after the date of the withdrawal or denial.

#### Sec. 47-767. Effect of municipal setting designation ordinance.

- (a) The effect of a municipal setting designation ordinance is to prohibit use of designated groundwater as potable water and thereby enable the TCEQ to certify a municipal setting designation for the designated property. If certified by the TCEQ, the municipal setting designation may limit the scope of or eliminate the need for risk-based site investigations and response actions pursuant to Section 361.808 of the Texas Health and Safety Code based on the non-existence, elimination, or control of pathways for human ingestion of contaminated groundwater.
- (b) Any person owning, operating, or controlling the designated property remains responsible for complying with all applicable federal and state laws and regulations and all ordinances, rules, and regulations of the city. The city council's approval of a municipal setting designation ordinance in itself does not change any environmental assessment or cleanup requirements applicable to the designated property.
- (c) Approval of a municipal setting designation ordinance shall not be construed to subject the city to any responsibility or liability for any injury to persons or damage to property caused by any contaminant of concern.

# Sec. 47-768. Additional requirements following adoption of an ordinance.

- (a) Within 30 days after adoption of a municipal setting designation ordinance, the applicant shall provide:
  - (1) The director with an electronic file showing the location of the designated property and the designated groundwater in a format compatible with the city's geographic information system and its integrated land management system; and
  - (2) The Harris County Appraisal District with an electronic file showing the location of the designated property and the designated groundwater in a format compatible with the its

#### system.

- (b) Within 30 days after adoption and upon receipt of the necessary filing fee from the applicant, the director shall file a certified copy of the municipal setting designation ordinance in the deed records of the county where the designated property is located.
- (c) Within 30 days after adoption, the director shall send a certified copy of the municipal setting designation ordinance to the applicant and the TCEQ or EPA, as applicable.
- (d) The applicant shall provide the director with a copy of the municipal setting designation certificate issued by the TCEQ pursuant to Section 361.807 of the Texas Health and Safety Code within 30 days after issuance of the certificate.
- (e) The applicant shall provide the director with a copy of the certificate of completion or other analogous documentation issued by the TCEQ or EPA showing that any site investigations and response actions required pursuant to Section 361.808 of the Texas Health and Safety Code have been completed to the satisfaction of the TCEQ or EPA within the time period required. The director may, for good cause, extend the time for submitting the documentation.
- (f) The director may, for good cause, recommend to the city council that the municipal setting designation ordinance be repealed, after giving 30 days written notice in advance to the applicant and the TCEQ or EPA, as applicable, of such a recommendation.
- (g) The applicant shall notify the director in writing if the applicant determines that notice is required to be sent to an owner of other property beyond the boundaries of the designated property under Title 30 Texas Administrative Code, Section 350.55(b), providing the name of the property owner, the property address, and a copy of the notice sent to the property owner.

#### Sec. 47-769. Authority of the director.

The director is authorized to:

(1) Enter public or private property to determine whether designated groundwater is being used in violation of this section.

(2) Administer and enforce the provisions of this section.

### Sec. 47-770. Offenses; penalty.

- (a) A person commits an offense if the person:
- (1) Uses designated groundwater as a potable water source or for a purpose prohibited in the municipal setting designation ordinance;
- (2) Fails to provide the director with a copy of the municipal setting designation certificate issued by the TCEQ pursuant to Section 361.807 of the Texas Health and Safety Code within 30 days after issuance of the certificate;
- (3) Fails to provide the director with a copy of the certificate of completion or analogous documentation issued by the TCEQ or EPA showing that any site investigations and response actions required pursuant to Section 361.808 of the Texas Health and Safety Code have been completed to the satisfaction of the TCEQ or EPA within the time period required; and
- (4) Fails to notify and provide documentation to the director within the time period, if any, required in the municipal setting designation ordinance that the entire non-ingestion protective concentration level exceedence zone originating from sources on the designated property or migrating from or through the designated property has been addressed to the satisfaction of the state or federal agency administering the program.
- (b) Except as may otherwise be provided, whenever in this article an act is prohibited or is made or declared unlawful or an offense or misdemeanor, or whenever in this article the doing of any thing or act is required or the failure to do any thing or act is prohibited, the violation of the provision shall be and constitute a misdemeanor punishable, upon conviction, by a fine of not less than \$500.00 nor more than \$2,000.00 each day that any violation continues shall constitute and be punishable as a separate offense. Any offense under this article that also constitutes a violation of any state penal law shall be punishable as provided in the applicable state law."

**SECTION 3.** That the City Council hereby approves the initial schedule of application fees for municipal setting designations that is attached to and made a part of this Ordinance as Exhibit A.

SECTION 4. That if any provision, section, subsection, sentence, clause or phrase of this Ordinance, or the application of same to any person or set of circumstances is for any reason held to be unconstitutional, void or invalid, the validity of the remaining portions of this Ordinance or their applicability to other persons or sets of circumstances shall not be affected thereby, it being the intent of the City Council in adopting this Ordinance that no portion hereof or provision or regulation contained herein shall become inoperative or fail by reason of any unconstitutionality, voidness or invalidity of any other portion hereof, and all provisions of this Ordinance are declared to be severable for that purpose.

**SECTION 5.** That there exists a public emergency requiring that this Ordinance be passed finally on the date of its introduction as requested in writing by the Mayor; therefore, this Ordinance be passed finally on that date and shall take effect at 12:01 a.m. on November 1, 2007.

PASSED AND APPRO	OVED this	_ day of	, 2007.
${\mathcal D}$ Prepared by the Legal Dept	FALL	Mayor of the City	of Houston
CP/ej 07/31/2007	Ceil Price.	Senior Assistant City	Attornev
Requested by Michael S. Ma			
Department Department		,	0
L.D. File No. 0760700004001			
H:\WPfiles\PRICE\MSD\Final Ch 47 Art XIII	Ordinance.wpd		

TO: Mayor via City Secretary REQUEST FOR COUNCIL ACTION					
square feet of excess Westcott conveyance to the City of the en portions of Lots 14, 15, and 16	Street right of way in exchange for the street right of way in exchange for the tire area as a utility easement, located in Block 2, Camp Logan First Addition, yey, A-642. <b>Parcels SY7-023A, SY7-28B</b>	# 7	Page of	Agenda Item#	
FROM (Department or other	point of origin):	Origination Date		Agenda Date	
Department of Public Works ar	nd Engineering	8/9/07		AUG 1 5 2007	
DIRECTOR'S SIGNATURE	•	Council District	affected: H		
Andul 5 Mil		OS M			
Michael S. Marcotte, P.E., DER			Key Map 492F		
For additional information co	ontact:	Date and identification:	ication of pri	or authorizing	
Nancy P. Collins Senior Assistant Director-Real	<b>Phone:</b> (713) 837-0881 (24)	C.M. 2006-1115 (12/06/06)			
sale of $\pm 3,494$ square feet of e conveyance to the City of the en	<b>nmary)</b> It is recommended City Council xcess Westcott Street right of way in tire area as a utility easement, located in Reinerman Survey, A-642. <b>Parcels SY</b>	exchange for a con portions of Lots 14	nsideration of , 15, and 16, E	\$34,940.00 plus the block 2. Camp Logan	
Amount and Source of Funding: Not Applicable  F & A Budget:				et:	
By Council Motion 2006-1115, City Council authorized the subject transaction. Coppage Properties, Inc. (Tom Fore, President), the property owner, plans to use the property being abandoned and sold as additional parking for its abutting business, Bubba's Restaurant.					
Coppage Properties, Inc. has complied with the council motion requirements, has accepted the City's offer, and has rendered payment in full.					
The City will abandon and sell to Coppage Properties, Inc.:					
Parcel SY7-023A 2,152-square-foot portion of Westcott Street \$43,040.00					
Parcel SY7-023B 1,342-square-foot portion of Westcott Street \$26,840.00					
TOTAL ABANDONMENTS		<u>\$69,880.00</u>			
S:\psm\sy7-023.rc2.doc CUIC #20PSM197					
EQ. A. D.	REQUIRED AUTHORIZ		-		
F&A Director:	A	ther Authorization  Authorization  Indrew F. Icken Department of the control of t	for Andy outy Director	leken s Division	

F&A 011.A Rev. 3/94 7530-0100403-00

Date:	Subject: Ordinance authorizing the abandonment and sale of ±3,494 square feet of excess Westcott Street right of way in exchange for the conveyance to the City of the entire area as a	0	Page
	utility easement, located in portions of Lots 14, 15, and 16, Block 2, Camp Logan First Addition, out of the John Reinerman		
	Survey, A-642. Parcels SY7-023A, SY7-023B, VY7-028A and VY7-028B		

In exchange, Coppage Properties, Inc. will pay

Cash

\$34,940.00

Plus convey to the City:

Parcel VY7-028A

2,152-square-foot utility easement

\$21,520.00

Parcel VY7-028B

1,342-square-foot utility easement

\$13,420.00

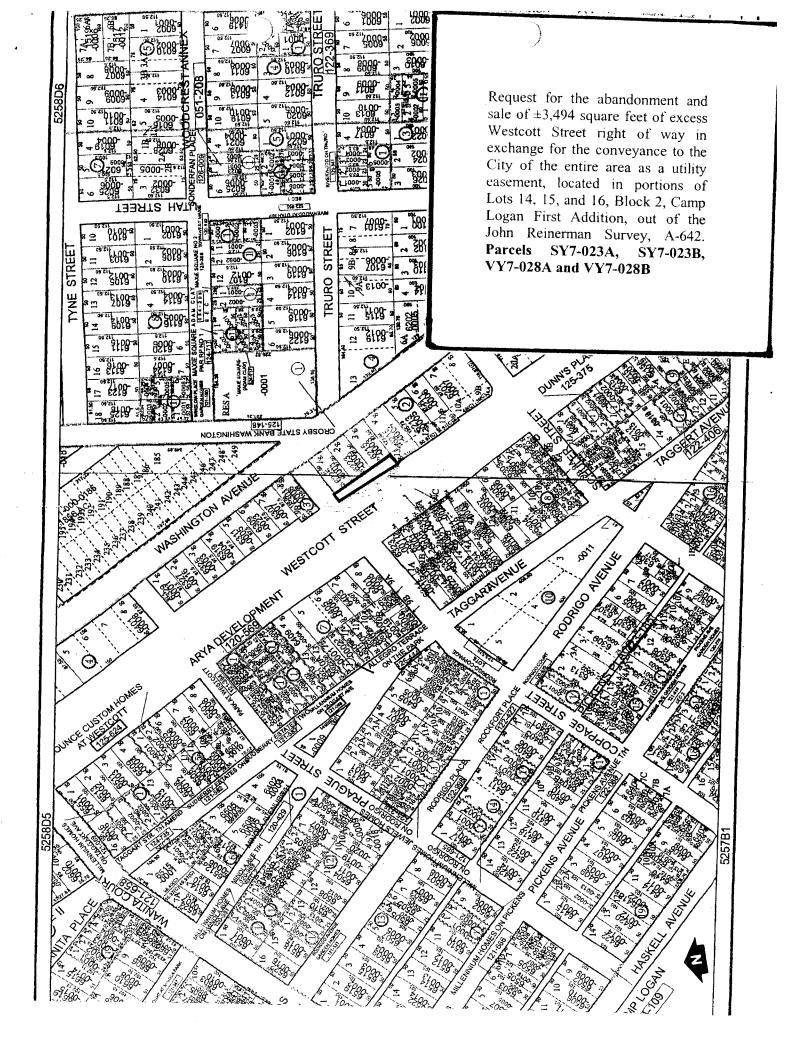
**TOTAL CASH AND CONVEYANCES** 

\$34,940.00

Therefore, it is recommended City Council approve an ordinance authorizing the abandonment and sale of  $\pm 3,494$  square feet of excess Westcott Street right of way in exchange for the conveyance to the City of the entire area as a utility easement, located in portions of Lots 14, 15, and 16, Block 2, Camp Logan First Addition, out of the John Reinerman Survey, A-642.

MSM:NPC:psm

c: Daniel W. Krueger, P.E. Reid K. Mrsny, P.E. Marty Stein Jeff Taylor



MOTION by Council Member Khan that the recommendation of the Director of the Department of Public Works and Engineering, reviewed and approved by the Joint Referral Committee, on request from Tom Fore, President, Coppage, Inc., 6225 Washington Avenue, Houston, Texas, 77007, for the abandonment and sale of ±3,494 square feet of excess Westcott Street right of way, consisting of the remaining portions of Lots 14, 15, and 16, Block 2, Camp Logan First Addition, out of the John Reinerman Survey, A-642, Parcel Nos. SY7-023A, SY7-023B, VY7-028A and VY7-028B, be adopted as follows:

- The City abandon and sell ±3,494 square feet of excess fee-owned Westcott Street right of way in exchange for the conveyance to the City of the entire area as a utility easement, located in the remainder of Lots 14, 15, and 16, Block 2, Camp Logan First Addition, out of the John Reinerman Survey, A-642;
- 2. The Legal Department be authorized to prepare the necessary transaction documents; and
- 3. John Fox and Patrick O'Connor, independent real estate appraisers, are hereby appointed to establish the value, inasmuch as the value of the property interests is expected to exceed \$25,000.00.

Seconded by Council Member Alvarado and carried.

Acting Mayor Pro Tem Berry, Council Members Lawrence, Johnson, Clutterbuck, Khan, Holm, Garcia, Alvarado, Brown, Lovell and Green voting aye Nays none Mayor White, Council Members Edwards and Wiseman absent Acting Mayor Pro Tem Berry presiding

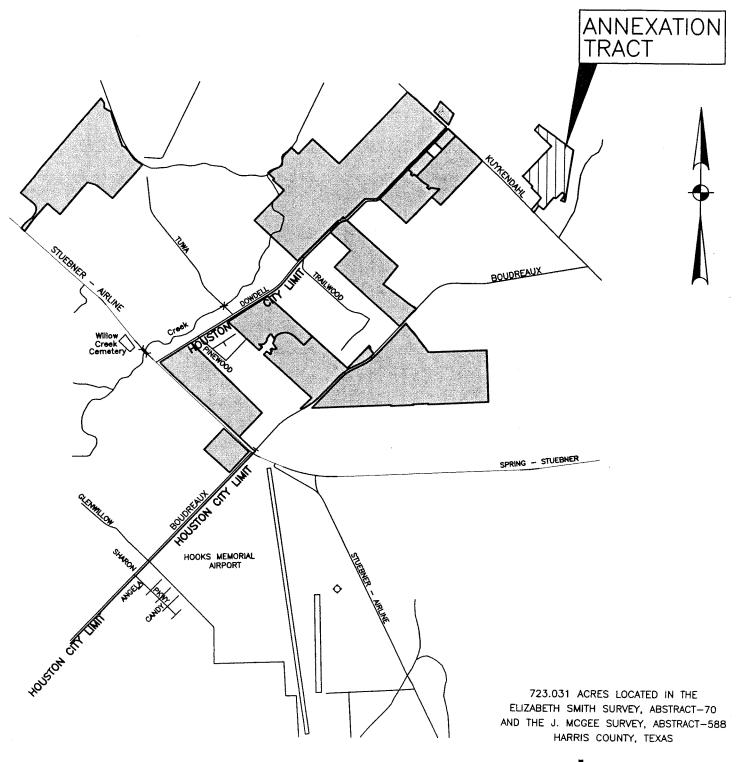
PASSED AND ADOPTED this 6th day of December, 2006.

Pursuant to Article VI, Section 6 of the City Charter, the effective date of the foregoing motion is December 12, 2006.

City Secretary

10. Mayor via City Secretary	REQUEST FOR COUNCIL A				
SUBJECT: Petition for the City's constant to Dowdell Public Utility District (M		cres of	Category #	Page 1 of <u>1</u>	Agenda Item #
					15
FROM (Department or other point o	of origin):	Origin	ation Date	Agenda	Date
Department of Public Works and Engin	eoring	_	-19-07		AUG 1 5 2007
DIRECTOR'S SIGNATURE	eering	Counc	il District affe	cted:	
Michael S. Marcotte, P.E., DEE	1207		"ET		
For additional information contact:			nd identificati	on of prio	r authorizing
Lun Chang B.E. (IC		Counc	il action:		
Jun Chang, P.E. (C) Senior Assistant Director Phone	: (713) 837-0433				
RECOMMENDATION: (Summary)	(110) 007-0400	L			
( )					
The petition for the addition of 33.477 a	cres of land to Dowdell Public	Utility Dis	strict be approv	ed.	
Amount of Funding:				F&AB	udaet:
	REQUIRED				augut.
				:	
SOURCE OF FUNDING: [ ] G	General Fund [ ] Gran	t Fund	[] Enter	prise Fund	
[ ] Other (Specify)					
SPECIFIC EXPLANATION:					
Dowdell Public Utility District has	notitioned the City of Houston t	or conce	unt to add 22 47	7 cores of l	and language
the city's extraterritorial jurisdiction		01 001130	ant to add 33.47	r acres or i	and, located in
The Utility District Review Comm treatment, potable water distribution					collection and
The district is located in the vicini district desires to add 33.477 acre Public Utility District Wastewater District is Willow Creek which flow finally into Lake Houston.	es, thus yielding a total of 723. Treatment Plant. The nearest	031 acre major di	s. The district rainage facility	is served be for Dowdel	y the Dowdell I Public Utility
Potable water is provided by the that all plans for the construction within the district must be approve	of water conveyance, wastewat	er collec	tion, and storm	istrict has water colle	acknowledged ection systems
The Utility District Review Commit	tee recommends that the subje	ct petitio	n be approved.		
Attachments					
cc: Marty Stein Marlene Gafrick Bill Zrioka Waynette Chan D	Jeff Taylor Dan Krueger Ja Deborah McAbee Gary Norma		losky		
		•			
14					
18					
	REQUIRED AUTHORIZATI	ION	20JZC311		
F & A Director	Other Authorization:	<del>/</del>		Authoriza	ition:
	1 1 1				
		<u> </u>	_		
	Andrew F. Icker Deputy Director				
	Planning & Development S	Services	Div.		
	1. Milling & Scholopiniche	: - 100%			

# DOWDELL PUBLIC UTILITY DISTRICT PROPOSED ADDITION OF 33.477 ACRES OF LAND (KEY MAP PAGE 290F)





12121 Wickchester Lane - Suite 200 Houston, Texas 77079

DATE: MAY 2007

SCALE: N.T.S.



# CITY OF HOUSTON



Department of Public Works and Engineering Water District Consent Application Form

Application Accepted as	s Complete (to be completed by P	W&E)	06-29-07A10:DD hev. 10.		
	de for consent of the City of Hender the provisions of Chapter	<u>rs 49 🗞 54</u> Texas Waj			
		Sara f. C	borney for the District		
	9 10 35 1 1 7 1		,		
	rson, Smith, Murdaugh, Litt				
	Suite 400, Houston, Texas	Zip: <u>77002</u>	Phone: 713/652-6500		
Engineer: <u>Jack Miller, l</u>	P.E., R.G. Miller Engineers, l	Inc.			
Address: 12121 Wickchest	er Lane, Suite 200, Houston, Texas	Zip: <u>77079</u>	Phone: <u>713/461-4633</u>		
Owners: <u>See attached</u>					
Address:		Zip:	Phone:		
(If more th	an one owner, attach additional page		ty within the District)		
INSIDE CITY OUTSIDE CITY Survey Elizabeth Smith; James McGee		ATION  NAME OF COUNTY (S) <u>Harris</u> Abstract 70; 554 and 588			
Geographic Location: Lis	t only major streets, bayous or	creeks:			
North of: Spring Stuebner	<u>[</u>	East of: Kuykendahl Rd.			
South of: Root Road		West of: Hildebrant Road			
Total Acreage of District:		TRICT DATA Existing Plus Propos	ed Land <u>723.031</u>		
Development Breakdow	n (Percentage) for tract bein	g considered for anno	exation:		
Single Family Residential 100%		Multi-Family Residential			
Commercial <u>0%</u>	Industrial	Institutional			
Sewage generated by the	District will be served by a : D	istrict Plant 🛛 💢	Regional Plant		
Sewage Treatment Plant 1	Name: Dowdell PUD WWTP				
NPDES/TPDES Permit No: <u>11404-001</u>		TCEQ Permit No:	**Indianation		
Rev. 6/2006	,	1			



# CITY OF HOUSTON

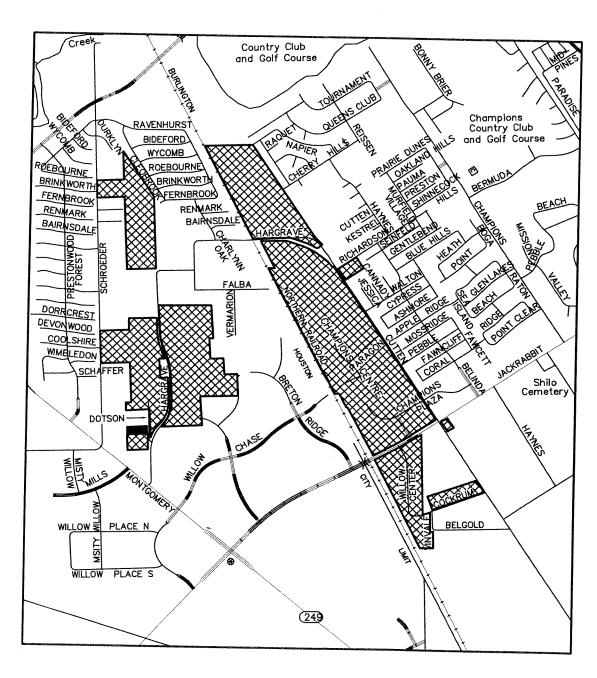


Department of Public Works and Engineering Water District Consent Application Form

Fairting Compaits (MCD), 0.50	Littimate Consider (MCD), 0.05	
Existing Capacity (MGD): <u>0.50</u>	Ultimate Capacity (MGD): <u>0.95</u>	-
Size of treatment plant site: 10.6 ac square feet/acres		
If the treatment plant is to serve the District only, indi	icate the permitted capacity of the pl	lant: <u>0.95</u> MGD.
If the treatment plant is to serve other Districts or pro- capacity of the plant. List all Districts served, or to be		
(If more than two Districts – attach additional page):		
Total permitted capacity:	MGD of (Regional Plant).	
Name of District:	MGD Capacity Allocation	_
or property owner(s)		
Name of District:	MGD Capacity Allocation	_
Water Treatment Plant Name: <u>Dowdell Water Plant N</u>	los. 1,2 & Rem Well	
Water Treatment Plant Address: 8402 Creek Willow,	8424 Creek Willow, 8202 Hayden	
Well Permit No: <u>119333; 119334; 119335</u>		
Existing Capacity:		
	Well(s): <u>2,250</u>	GPM
	Booster Pump(s): <u>4,500</u>	GPM
	Tank(s): <u>0.632</u>	MC
<b>Ultimate Capacity:</b>	Well(s): <u>2,250</u>	GPM
	Booster Pump(s): $\underline{4,500}$	GPM
	Tank(s): <u>0.844</u>	MC
Size of Treatment Plant Site: 1-0.6 ac.; 252 ac.; Rev	n 0.500	<del>square feet</del> /acres.
Comments or Additional Information:		
Rev. 6/2006	2	

O: Mayor via City Secretary REQUEST FOR COUNCIL ASUBJECT: Petition for the City's consent to the addition of 1.770 acro and to Harris County Municipal Utility District No. 191 (Key Map No. 36			Category #	Page 1 of <u>1</u>	Agenda Item # /6
FROM (Department or other poi	int of origin):		ion Date	Agenda	
Department of Public Works and E	ngineering	7/3	20/07		AUG 1 5 2007
DIRECTOR'S SIGNATURE  Michael S. Marcotte, P.E., DEE		Council	District affe		
For additional information cont	act:	Date and Council		ion of prio	r authorizing
Senior Assistant Director Ph	none: (713) 837-0433				
RECOMMENDATION: (Summar The petition for the addition of 1.77		Municipal Uti	lity District N	lo. 191 be au	oproved.
Amount of Funding:		- Indinoipal Ga		F&AB	
	ONE REQUIRED				aagoa
SOURCE OF FUNDING:	[ ] General Fund	rant Fund	[] Enter	prise Fund	Ī
[ ] Other (Specify)					
SPECIFIC EXPLANATION:					
Harris County Municipal Utili	ty District No. 191 has petitioned	the City of H	louston for c	onsent to a	dd 1.770 acres
of land, located in the city's e The Utility District Review C treatment, potable water distr	extraterritorial jurisdiction, to the committee has evaluated the appribution, storm water conveyance	district. plication with e, and other p	respect to ublic services	wastewater s.	collection and
of land, located in the city's e The Utility District Review C treatment, potable water distr The district is located in the district desires to add 1.770 County Municipal Utility Distr The nearest major drainage	extraterritorial jurisdiction, to the committee has evaluated the ap	district. plication with , and other pr Boulevard, S 124.3290 acre nt Plant, whick ipal Utility Di	respect to ublic services chroeder Ro s. The distri h is owned a strict No. 19	wastewater s. ad, and Dot ict is served nd operated 1 is Cypres	collection and son Road. The d by the Harris by the district.
of land, located in the city's e The Utility District Review C treatment, potable water distr The district is located in the district desires to add 1.770 County Municipal Utility Distr The nearest major drainage flows into Spring Creek and t Potable water is provided by that all plans for the construct	extraterritorial jurisdiction, to the committee has evaluated the apribution, storm water conveyance vicinity of FM 249, Cypresswood acres, thus yielding a total of 4 rict No. 191 Wastewater Treatment facility for Harris County Munic	district.  plication with  a and other property  Boulevard, Section 24.3290 acres  t Plant, which  ipal Utility Difinally into La  Petition for Cowater collecti	respect to ublic services chroeder Ros. The district No. 19 ake Houston. Consent, the on, and storr	wastewater s. ad, and Dote ict is served nd operated 1 is Cypres district has	collection and son Road. The d by the Harris by the district. s Creek which acknowledged
of land, located in the city's e The Utility District Review C treatment, potable water distr The district is located in the district desires to add 1.770 County Municipal Utility Distr The nearest major drainage flows into Spring Creek and t Potable water is provided by that all plans for the construct within the district must be ap	extraterritorial jurisdiction, to the committee has evaluated the apribution, storm water conveyance vicinity of FM 249, Cypresswood acres, thus yielding a total of 4 rict No. 191 Wastewater Treatment facility for Harris County Municipal to the San Jacinto River and the district. By executing the ction of water conveyance, waste	district.  plication with , and other position Boulevard, S 124.3290 acres of Plant, which ipal Utility Difinally into La  Petition for Cowater collection to their co	chroeder Ros. The district No. 19 ake Houston. Consent, the on, and stornstruction.	wastewater s. ad, and Dote ict is served nd operated 1 is Cypres district has n water coll	collection and son Road. The d by the Harris by the district. s Creek which acknowledged
of land, located in the city's e The Utility District Review C treatment, potable water distr The district is located in the district desires to add 1.770 County Municipal Utility Distr The nearest major drainage flows into Spring Creek and t Potable water is provided by that all plans for the construct within the district must be ap	extraterritorial jurisdiction, to the committee has evaluated the apribution, storm water conveyance vicinity of FM 249, Cypresswood acres, thus yielding a total of 4 rict No. 191 Wastewater Treatment facility for Harris County Municiple then to the San Jacinto River and the district. By executing the county of water conveyance, waster proved by the City of Houston province.	district.  plication with , and other position Boulevard, S 124.3290 acres of Plant, which ipal Utility Difinally into La  Petition for Cowater collection to their co	chroeder Ros. The district No. 19 ake Houston. Consent, the on, and stornstruction.	wastewater s. ad, and Dote ict is served nd operated 1 is Cypres district has n water coll	collection and son Road. The d by the Harris by the district. s Creek which acknowledged
of land, located in the city's e The Utility District Review C treatment, potable water distr The district is located in the district desires to add 1.770 County Municipal Utility Distr The nearest major drainage flows into Spring Creek and t  Potable water is provided by that all plans for the construct within the district must be ap The Utility District Review Co	extraterritorial jurisdiction, to the committee has evaluated the apribution, storm water conveyance vicinity of FM 249, Cypresswood acres, thus yielding a total of 4 rict No. 191 Wastewater Treatment facility for Harris County Municitien to the San Jacinto River and by the district. By executing the ction of water conveyance, waster proved by the City of Houston prommittee recommends that the superick Jeff Taylor Dan Kruege	district.  plication with , and other position Boulevard, S 124.3290 acres of Plant, which ipal Utility Di finally into La  Petition for C water collectivity for to their coupling ubject petition	chroeder Ross. The district No. 19 ake Houston. Consent, the on, and storenstruction.	wastewater s. ad, and Dote ict is served nd operated 1 is Cypres district has n water coll	collection and son Road. The d by the Harris by the district. s Creek which acknowledged
of land, located in the city's e The Utility District Review Cotreatment, potable water district desires to add 1.770 County Municipal Utility District nearest major drainage flows into Spring Creek and to Potable water is provided by that all plans for the construct within the district must be ap The Utility District Review Cotattachments  cc: Marty Stein Marlene Ga	extraterritorial jurisdiction, to the committee has evaluated the apribution, storm water conveyance vicinity of FM 249, Cypresswood acres, thus yielding a total of 4 rict No. 191 Wastewater Treatment facility for Harris County Municitien to the San Jacinto River and by the district. By executing the ction of water conveyance, waster proved by the City of Houston prommittee recommends that the superick Jeff Taylor Dan Kruege	district.  plication with , and other position Boulevard, S 124.3290 acres of Plant, which ipal Utility Di finally into La  Petition for C water collectivity for to their coupling ubject petition	chroeder Ross. The district No. 19 ake Houston. Consent, the on, and storenstruction.	wastewater s. ad, and Dote ict is served nd operated 1 is Cypres district has n water coll	collection and son Road. The d by the Harris by the district. s Creek which acknowledged
of land, located in the city's e The Utility District Review Cotreatment, potable water district desires to add 1.770 County Municipal Utility District nearest major drainage flows into Spring Creek and to Potable water is provided by that all plans for the construct within the district must be ap The Utility District Review Cotattachments  cc: Marty Stein Marlene Ga	extraterritorial jurisdiction, to the committee has evaluated the apribution, storm water conveyance vicinity of FM 249, Cypresswood acres, thus yielding a total of 4 rict No. 191 Wastewater Treatment facility for Harris County Municitien to the San Jacinto River and by the district. By executing the ction of water conveyance, waster proved by the City of Houston prommittee recommends that the superick Jeff Taylor Dan Kruege	district.  plication with , and other position Boulevard, S 124.3290 acres of Plant, which ipal Utility Di finally into La  Petition for C water collectivity for to their con ubject petition  r Jack Sakolorman	chroeder Ros. The district No. 19 ake Houston. Consent, the on, and stormstruction. The approved	wastewater s. ad, and Dotroct is served operated 1 is Cypres district has n water coll	collection and son Road. The d by the Harris by the district. s Creek which acknowledged ection systems
of land, located in the city's e The Utility District Review Cotreatment, potable water district desires to add 1.770 County Municipal Utility District nearest major drainage flows into Spring Creek and to Potable water is provided by that all plans for the construct within the district must be ap The Utility District Review Cotattachments  cc: Marty Stein Marlene Ga	extraterritorial jurisdiction, to the committee has evaluated the apribution, storm water conveyance vicinity of FM 249, Cypresswood acres, thus yielding a total of 4 rict No. 191 Wastewater Treatment facility for Harris County Municitien to the San Jacinto River and by the district. By executing the ction of water conveyance, waster proved by the City of Houston prommittee recommends that the superior of the second statement of the s	district.  plication with , and other position Boulevard, S 124.3290 acres of Plant, which ipal Utility Di finally into La  Petition for C water collectivity for to their con ubject petition  r Jack Sakolorman	chroeder Ros. The district No. 19 ake Houston. Consent, the on, and stormstruction. The approved	wastewater s. ad, and Dotroct is served operated 1 is Cypres district has n water coll	collection and son Road. The d by the Harris by the district. s Creek which acknowledged ection systems

NORTH



LEGEND



PROPOSED TRACT



EXISTING DISTRICT

VICINITY MAP

# 1.770 ACRE PROPOSED ANNEXATION TRACT

HARRIS COUNTY, TEXAS
MARCH 2007



6335 Gulfton Dr., Suite 100 Houston, Texas 77081 (713) 777-5337



Rev. 6/2006

## CITY OF HOUSTON



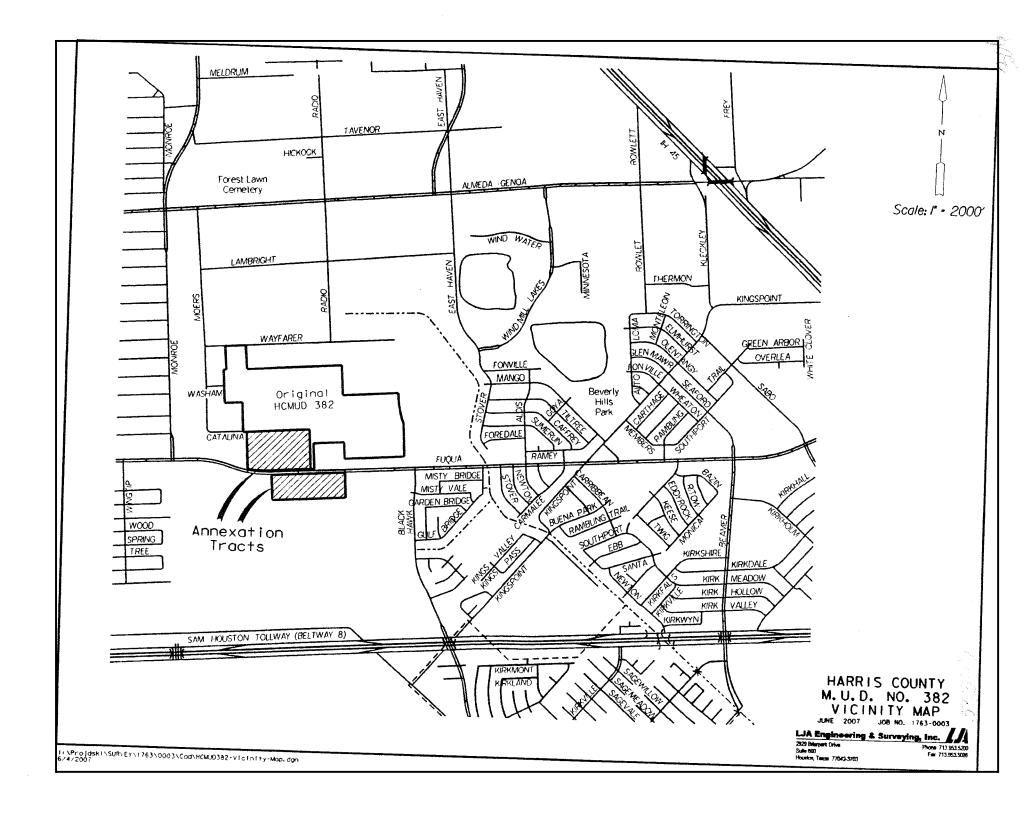
Department of Public Works and Engineering Water District Consent Application Form

Application Accepted as Complete (to be completed by P	<b>W&amp;E)</b> 97-0	15-07A11:35 CENO <b>√.9</b> .
Application is hereby made for consent of the City of H acres to <u>Harris County MUD #191</u> under the provisions	ouston to the Workeation 🖂 s of <u>Chapter 49</u> /Vexes Water	addition of 1.770
Attorney: Michael A. Cole, Michael A. Cole, P.C.	•Anomey to	The District
Address: 5120 Bayard Lane, Houston, TX	Zip: <u>77006</u>	Phone: <u>713-880-3800</u>
Engineer: <u>Richard S. Golden, P.E Jones &amp; Carter,</u>	•	7 Hone. <u>713 900 3000</u>
Address: 6335 Gulfton, Suite 100, Houston	Zip: <u>77081-1169</u>	Phone: <u>713-777-5337</u>
Owners: <u>B &amp; W Holdings, Ltd.</u>		
Address: 18220 State Highway 249 Suite 200, Houston TX  (If more than one owner, attach additional page	Zip: <u>77070</u> List all owners of property within	Phone: 832-607-3551
<u>LOCA</u>	TION	,
NSIDE CITY ☐ OUTSIDE CITY ⊠ Survey <u>A. Herrington</u>	NAME OF COUNTY (S) <u>Harris</u> Abstract <u>380</u>	
Geographic Location: List only major streets, bayous or	creeks:	
North of: <u>FM 249</u>	East of: Schroeder Road	
South of: <u>Cypresswood Blvd.</u>	West of: <u>Dotson Road</u>	
WATER DIST	TRICT DATA	
Total Acreage of District: 404.0436	Existing Plus Proposed Lan (+3.954, 6.4284, 1.771	. 1.769. 1 770 4 5930)
Development Breakdown (Percentage) for tract being	g considered for annexation	:
Single Family Residential <u>0%</u>	Multi-Family Residential 09	<u>//o</u>
Commercial 100% Industrial 0%	Institutional <u>0%</u>	
Sewage generated by the District will be served by a : D	istrict Plant 🛛 Regiona	al Plant 🗌
Sewage Treatment Plant Name: <u>Harris County MUD #1</u>	91	
NPDES/TPDES Permit No: <u>TX0090476</u>	TCEQ Permit No: <u>12556-01</u>	



Existing Capacity (MGD): <u>0.476 MGD</u>	Ultimate Capacity (MGD): <u>0.6 MGD</u>
Size of treatment plant site: 2.163 acres square feet/acre	es.
If the treatment plant is to serve the District only, indica	te the permitted capacity of the plant: 0.6 MGD.
If the treatment plant is to serve other Districts or proper capacity of the plant. List all Districts served, or to be se	
(If more than two Districts – attach additional page):	
Total permitted capacity:	MGD of (Regional Plant).
Name of District:	MGD Capacity Allocation
or property owner(s)	
Name of District:	MGD Capacity Allocation
Water Treatment Plant Name: <u>Harris County MUD #191</u>	<u>[</u>
Water Treatment Plant Address: 7150 Paragon Court	
Well Permit No: <u>45240</u>	
Existing Capacity:	
	Well(s): <u>1,300</u> GPM
	Booster Pump(s): 4,000 GPM
	Tank(s): 429,200 MC
Ultimate Capacity:	Well(s): <u>1,300</u> GPM
	Booster Pump(s): 4,000 GPM
	Tank(s): <u>429,200</u> MC
Size of Treatment Plant Site: <u>0.6039 Acre</u>	square feet/acres.
Comments or Additional Information:	•
Rev. 6/2006 2	

TO: Mayor via City Secretary	REQUEST FOR COUNCIL A				
SUBJECT: Petition for the City's constand totaling 45.97 acres to Harris Cou (Key Map No. 575-U)	JBJECT: Petition for the City's consent to the addition of two (2) tracts of defend totaling 45.97 acres to Harris County Municipal Utility District No. 382 by Map No. 575-U)			Page 1 of <u>1</u>	Agenda Item
EDOM (Department or other resists	£				
FROM (Department or other point o	t origin):	_	tion Date	Agenda	
Department of Public Works and Engine	eering	8.	-2-07	f	\UG 1 5 2007
DIRECTOR'S SIGNATURE		Council	District affect	ted:	
Michael S. Marcotte, P.E., DEE	"E"				
For additional information contact:		Date an	d identification	on of prior	authorizing
Jun Chang, P.E. 🛵		Council	action:		•
Senior Assistant Director Phone	: (713) 837-0433				
RECOMMENDATION: (Summary)		**************************************			
The petition for the addition of 45.97 ac	res of land to Harris County Mu	nicipal Uti	lity District No	. 382 be ap	proved.
Amount of Funding:	DEOLUBED			F&AB	udget:
NONE	REQUIRED				
SOURCE OF FUNDING: [] G	eneral Fund [ ] Grant	Fund	[] Enterp	rise Fund	
	• •				
[ ] Other (Specify)					
SPECIFIC EXPLANATION:					
Harris County Municipal Utility Dis of land, located within the Corpora	trict No. 382 has petitioned the te limits of the City of Houston.	City of H	louston for co	nsent to ac	ld 45.97 acres
The Utility District Review Commi treatment, potable water distribution	ttee has evaluated the applica on, storm water conveyance, and	ition with d other pu	respect to wa blic services.	istewater o	collection and
The district is located in the vicinit add 45.97 acres, thus yielding a tof Wastewater Treatment Plant. The 382 is Clear Creek which flows to C	al of 170.9085 acres. The distrine are the district of the control	ict is serv for Harri	ed by the City	of Houston	i's Fasthaven
Potable water is provided by the acknowledged that all plans for the collection systems within the distri-	ie construction of water conve	vance, wa	astewater coll	ection, and	storm water
The Utility District Review Committee	ee recommends that the subjec	t petition	be approved.		
Attachments					
cc: Marty Stein Marlene Gafrick Bill Zrioka Waynette Chan D	Jeff Taylor Dan Krueger Jac eborah McAbee Gary Normar		sky		
	REQUIRED AUTHORIZATION	N	20JZC306		
F & A Director	Other Authorization:		Other A	Authorizat	ion:
	Carl Illerer	and an anticology of the second se			
fer	Andrew F. Icken				
·	Deputy Director	ondos- F	Niv.		
	Planning & Development S	ervices L	/IV.		





Rev. 6/2006

## CITY OF HOUSTON



Department of Public Works and Engineering Water District Consent Application Form

Application is hereby made for consent of the City of Houston to t acres to Harris County Municipal Utility District No. 382 under Article XVI, Section 59, of the Texas Constitution.	the provisions of Chapt	ters 49 and 54, Texas Water Code and
		Attorney for the District
Attorney: Greer Pagan, Allen Boone Humphries Robi	nson LLP	
Address: 3200 Southwest Freeway, Suite 2600, Houston, Texas	Zip: <u>77027</u>	Phone: 713-860-6417
Engineer: Brian Ross, LJA Engineering & Surveying,	Inc.	
Address: 2929 Briarpark Drive, Suite 600 Houston, TX	Zip: 77042	Phone: (713) 953-5159
Owners: Middlebury Properties, L.P.		
Address: 909 Texas Avenue, Apt. 1519Houston, TX	Zip: <u>77002</u>	Phone: (713) 223-2071
(If more than one owner, attach additional page	e. List all owners of prop	perty within the District)
INSIDE CITY Yes OUTSIDE CITY Survey: Adolph Goldman Survey, J. B. Hagerlund Survey H.T.&B.R.R.Co. Survey,Section 2	ATION  NAME OF COUNTY  Abstract: A-1564,	
Geographic Location: List only major streets, bayous or	r creeks:	
North of: Beltway 8	East of: Monroe	
South of: Almeda Genoa	West of: Blackhay	<u>vk</u>
WATER DIS  Total Acreage of District: 124.9385 currently	TRICT DATA Existing Plus Prop	posed Land: 170.9085 🗸
Development Breakdown (Percentage) for tract bein	ig considered for ai	nnexation:
Single Family Residential 100%	Multi-Family Resi	idential: 0
Commercial: 0 Industrial: 0	Institutional: 0	
Sewage generated by the District will be served by a : D	District Plant [	Regional Plant
Sewage Treatment Plant Name: Easthaven Wastewater	Treatment Plant (Ci	ty of Houston Plant)
NPDES/TPDES Permit No: TX0034886	TCEQ Permit No:	

1



## CITY OF HOUSTON



Department of Public Works and Engineering Water District Consent Application Form

Existing Capacity (MGD):	Ultimate Capacity (MGD):	_
Size of treatment plant site: square feet/acres.		
If the treatment plant is to serve the District only, inc	licate the permitted capacity of the pla	nt: MGD.
If the treatment plant is to serve other Districts or procapacity of the plant. List all Districts served, or to b	7/1	•
(If more than two Districts – attach additional page):		
Total permitted capacity:	MGD of (Regional Plant).	
Name of District:	MGD Capacity Allocation	
or property owner(s)		
Name of District:	MGD Capacity Allocation	
Water Treatment Plant Name: <u>District obtains water</u>	from the City of Houston water system	<u>n</u>
Water Treatment Plant Address:		
Well Permit No:		
Existing Capacity:		
	Well(s):	GPM
	Booster Pump(s):	GPM
	Tank(s):	MG
Ultimate Capacity:	Well(s):	GPM
	Booster Pump(s):	GPM
	Tank(s):	MG
Size of Treatment Plant Site:		square feet/acres.
Comments or Additional Information:		•
Rev. 6/2006	2	
	<u> </u>	

TO: Mayor via City Secretary	REQUEST FOR COUNCIL A	CTION				
	Category ith the Department of State Health Services, (DSHS) for various health ervices in the City of Houston					
FROM (Department or other point or Houston Department of Health and Hun		Originati 07/13/07		Agenda Date AUG 1 5 2007		
DIRECTOR'S SIGNATURE:	Am 2 Williams	Council District affected:				
For additional information contact: Kathy Barton Telephone: 713-794-9998 or 713-826-5801  Council action: 8-22-01; 01-0790 9-4-02; 02-083 8-13-03; 03-0747; 8-31-04; 04-0907; 09-14-05; 05-106 09-06-06; 06-925.						
RECOMMENDATION: (Summary)  Approval of an ordinance for the budget submission and contract with the Department of State Health Services (DSHS) for a variety of Health Services in the City of Houston.						
Amount of Funding: Total Project Cost: \$13,629,310.00 \$12,216,310.00- Department of Health State Services Fund 5030 Federal State Local – Pass Through Fund \$1,413,000.00 – General Fund-Revenue Code 422080					t:	
SOURCE OF FUNDING: [ ] Gener	al Fund [X] Grant Fund	[ ] Ent	erprise Fu	ınd [ ] C	ther (Specify)	
SPECIFIC EXPLANATION:  The Houston Department of Health and Human Services (HDHHS) requests City Council approval of the FY08 budget submissions and contracts with the Department of State Health Services (DSHS), for the City's Bureau of Nutrition Services, Women Infants and Children (WIC); Tuberculosis Control; Title V- Part A, Associateship for Family Health Services; Titles V, XX and X for Family Planning Services and Immunization program.  HDHHS requests the transfer of money from the General Fund, not to exceed 15% of the requested level of funding for the WIC program to						
manage the City's cash position as required		•		3		
HDHHS requests City Council authorize the I and expend approved funding as soon as av						
Tuberculosis Control				\$1,350,17	3.00	
Funding from DSHS will continue to provide expanded outreach services throughout the August 31, 2008.						
Title V Part A- Associateship for Family H	ealth Services			\$440,00	0.00	
Funding from DSHS will provide preventive clinic services to women of reproductive age and to children and adolescents aged 0-21. These services support pre-natal, well child, dental and case management at seven community-based health centers. The period of performance for this program is September 1, 2007 through August 31, 2008.						
	REQUIRED AUTHORIZAT	ION				
F&A Director	Other Authorization:		Other Au	thorization:		

<b>Qate</b>	Subject: An ordinance approving the budget submission and contract with the Department of State Health Services for a variety of health services in the City of Houston	Originator's	Page
07/13/07		Initials	2_ of2_

#### Titles V – XX &X for Family Planning Services

\$1,746,008.00

Funding from DSHS will provide preventive clinic services. These services support family planning at seven community-based health centers. The period of performance for this program is September 1, 2007 through August 31, 2008.

Immunizations \$673,129.00

Funding from DSHS will support the administration of the HDHHS' Inner City Project. The Inner City Project provides immunizations and education about vaccine preventable diseases to visitors at various city WIC facilities and other non-traditional sites. The goal of the Inner City Project is to improve immunizations coverage levels for children 24 months of age and younger. Reminder-recall services are also conducted to ensure parents/guardians are notified of the child's next vaccination due date. The period of performance is September 1, 2007 through August 31, 2008.

#### **Bureau of Nutritional Services (WIC)**

\$9,420,000.00

Funding from DSHS will serve an average of 80,000 WIC participants per month. Immunization screenings are provided to all WIC clients in 18 WIC sites. The period of performance is October 1, 2007 through September 30, 2008.

cc: Finance & Administration Legal Department Agenda Director

	TO: Mayor via City Secretary	REQUEST FOR COUNCIL A	ACTION				
*	SUBJECT: An ordinance approving a on Aging and Disability Services Area County Area Agency on Aging					Agenda Item	
	Stephen L. Williams, M.Ed., M.P.A.	OM (Department or other point of origin): Ohen L. Williams, M.Ed., M.P.A. Origination Date 07/20/07 Origination Date 07/20/07					
75	DIRECTOR'S SIGNATURE:	nd Williams	Council   ALL	District affec	ted:		
	For additional information contact: K Telephone: 713-794	athy Barton 4-9998 or  713-826-5801	Date and Council	identification: 06	on of prior : -10-03 ; 03-		
	RECOMMENDATION: (Summary) Approval of an ordinance authorizing the		artment on	Aging and Di	sability Sen	vices Fy <b>∂9-10</b>	
Amount of Funding: Total Project Cost: \$10,376,717.00  \$9,526,168.00 Texas Department on Aging and Disability Services Federal State Local –Pass Through Fund (Fund 5030)  \$581,000.00 Federal Government Grant Funds (Fund 5000)  \$269,549.00 – General Fund – (Fund 1000)						t:	
	SOURCE OF FUNDING: [X] General		] Enterp	rise Fund [	] Other	( Specify)	
	SPECIFIC EXPLANATION: The Houston Department of Health and Human Services (HDHHS) requests City Council approval and acceptance of the FY2008-2010 Texas Department on Aging and Disability Services (DADS) Area Plan to be administered by the Harris County Area Agency on Aging (HCAAA). The Area Plan includes funding for Supportive Services, Nutrition Services, Caregiver Programs, Administration, Health Maintenance, State General Revenue and other activities, including assisted living, ombudsman activity grant and elder abuse prevention. The FY2008-2010 project period is from October 1, 2007 through September 30, 2010. The grant requires a 25% match on administration and a minimum of 10% match on program activities. General Funds and Community Development Block Grant Funds are identified in the application for this purpose.						
the second secon	The annual estimated budgets for the following services are:  1) Supportive Services - \$1,779,119.00  2) Nutrition Services - \$3,685,335.00  3) Caregiver Programs- \$1,078,459.00  4) Administration - \$793,673.00  5) Health Maintenance -\$193,258.00  6) Nutrition Services Incentive Program(NSIP) -\$874,085.00  7) Elder Abuse Prevention (EAP) \$40,774.00  8) Ombudsman Activity Grant (OAG) - \$93,181.00  9) Alzheimer Care Coordination Education Services System (ACCESS) Grant - \$437,570  10) Assisted living and elder abuse prevention - \$45,211.00.						
0,000	HDHHS is requesting City Council to authorize the Director to expend approved funding and accept subsequent awards offered by DADS during the project period.						
	Legal Department Agenda Director			·			
		REQUIRED AUTHORIZA	TION			.'	
	F&A Director	Other Authorization:		Other Auth	orization:		

TO:	Mayor via City Secretary REQUEST FOR	R COUNCIL ACT	ION		
SUBJ limits	ECT: Approval and adoption of Ordinance altering maximum in certain school zones	prima facie speed	Category #	Page 1 of <u>1</u>	Agenda Item # 20
	(Traffic & Transportation): ment of Public Works and Engineering	Origination Date		Agenda AU	<b>Date</b> G 1 5 2007
bon	etOR'S SIGNATURE:  MMC72577  el S. Marcotte, P.E., DEE, Director	Council District All Districts	affected:		
For additional information contact:  Sam Acheson  Phone: (713) 837-0545  Traffic and Transportation Division  Date and identification of prior authorizing Council action:  Ordinance #2007-290 Adopted March 7,2007					ng
RECOI school	MMENDATION: (Summary) Approve and adopt Ordin zones.	ance altering maxir	num prima facie	e speed lim	its in certain
Amour	nt and Source of Funding: NA			F&A Bud	lget:
Severa the sch	FIC EXPLANATION:  I changes are recommended for school speed zones which a cool zoned street segments to establish the recommended spang of all school speed zones, including all changes, is contains.	eed limit. This ame	endment is inclu	ded in Tab	les 1 2 and 3 A
Table 1	lists new School Speed Zones which have been installed a	nd/or changed follo	wing the compl	etion of tra	ffic studies.
Table 2	lists all new School Speed Zones that are recommended for	removal due to sch	ool closing or scl	nool bounda	ary adjustments.
Table 3	lists all School speed zones and includes the above installa	itions and removals	S.		
It is rec	ommended that City Council approve the School Speed Zor	nes – 20 MPH date	d Inly 2007		

Attachment(s) / Tables 1 \$ 2 only

xc: Marty Stein, Agenda Director Waynette Chan Gary Norman Raymond D. Chong, P.E., PTOE

David C. Worley, P.E.

REQUIRED AUTHORIZATION	CUIC ID #20RXC15	
F&A Director:	Other Authorization:	Other Authorization:  Raymond D. Chong, P.E. PTOE Deputy Director Traffic and Transportation Division
		P O TOTAL D I VISION

## Table 1 City of Houston

## Department of Public Works and Engineering Traffic and Transportation Division

23-Jul-07

Page 1 of 2

**School Speed Zones - Recommended for Installation** 

Page 1 of 2	School Speed Zones - Recommended for Installation					Council	
School Name	Prefix	Street	Suffix	Zone Limit	Direction	Action	District
BRIARGROVE		Briar Ridge		FROM A POINT 107 FT NORTH OF WILLERS WAY TO A POINT 235 FT NORTH OF SAN FELIPE	N&S	INSTALL	G
BRIARGROVE		Briarmead		FROM A POINT 30 FT SOUTH OF SAN FELIPE TO A POINT 147 FT NORTH OF WILLERS WAY	S.	INSTALL	G
BRIARGROVE		Briarmead		FROM A POINT 200 FT NORTH OF WILLERS WAY TO THE INTERSECTION OF SAN FELIPE	N.	INSTALL	G
BRIARGROVE		San Felipe		FROM A POINT 114 FT EAST OF BRIARMEAD TO A POINT 235 FT WEST OF BRIAR RIDGE	W.	INSTALL	G
BRIARGROVE		San Felipe		FROM A POINT 235 FT WEST OF BRIAR RIDGE TO A POINT 143 FT EAST OF BRIARMEAD	E.	INSTALL	G
BRUCE		Jensen		FROM A POINT 100 FT SOUTH OF EAST FREEWAY SOUITH SERVICE ROAD TO A POINT 50 FT NORTH OF BARON	S.	INSTALL	B/H/I
BRUCE		Jensen		FROM A POINT 50 FT NORTH OF BARON TO A POINT 50 FT NORTH OF EAST FREEWAY SOUTH SERVICE ROAD	N.	INSTALL	B/H/I
BRUCE		Meadow		FROM A POINT 200 FT NORTH OF HARE TO A POINT 150 FT SOUITH OF NANCE	S.	INSTALL	В/Н/І
BRUCE		Meadow		FROM A POINT 150 FT SOUTH OF NANCE TO A POINT 200 FT NORTH OF HARE	N.	INSTALL	В/Н/I
BRUCE		East Fwy	S.Service	FROM A POINT 200 FT EAST OF JENSEN TO A POINT 50 FT EAST OF MEADOW	E.	INSTALL	B/H/I
MARCELLA		Cotillion		FROM A POINT 425 FT NORTH OF ALDINE BENDER TO A POINT 990 FT NORTH OF ALDINE BENDER	N&S	INSTALL	E
MILSTEAD		Gilpin		FROM A POINT 105 FT WEST OF ROBERTS TO A POINT 400 FT EAST OF ROBERTS	E&W	INSTALL	E

## **Table 1**City of Houston

## Department of Public Works and Engineering

**Traffic and Transportation Division** 

Page 2 of 2 School Speed Zones - Recommended for Installation

23-Jul-07

Council

 School Name
 Prefix
 Street
 Suffix
 Zone Limit
 Direction
 Action
 District

 THOMPSON, RUBY
 Griggs
 Rd.
 FROM A POINT 223 FT WEST OF
 E&W
 INSTALL
 E

EAST OF LA SALETTE

TIERWESTER TO A POINT 70 FT

## **Table 2** City of Houston

## Department of Public Works and Engineering Traffic and Transportation Division

23-Jul-07

Page 1 of 2

Council

School Name	Prefix	Street	Suffix	Zone Limits	Direction	Action	DistrictI
BASTIAN		Pershing		FROM THE INTERSECTION OF CALAIS TO THE INTERSECTION OF BASTIAN	E&W	REMOVE ZONE SCHOOL CLOSED(BASTIAN)	E
BASTIAN		South Loop Ea	S.Service	FROM A POINT 60 FT WEST OF BASTIAN TO A POINT 75 FT EAST OF CALHOUN	E.	REMOVE ZONE SCHOOL CLOSED(BASTIAN)	E
BASTIAN		Calhoun		FROM A POINT 80 FT NORTH OF ARDENNES TO A POINT 105 FT NORTH OF SOUTHWIND	N&S	REMOVE ZONE SCHOOL CLOSED(BASTIAN)	E
BASTIAN		Bastian		FROM THE INTERSECTION OF PERSHING TO THE INTERSECTION OF THE SOUTH LOOP EAST SOUTH SERVICE RD	N&S	REMOVE ZONE SCHOOL CLOSED(BASTIAN)	E
BASTIAN		Ardennes		FROM THE INTERSECTION OF THE SOUTH LOOP EAST SOUTH SERVICE RD TO THE INTERSECTION OF CALHOUN	E&W	REMOVE ZONE SCHOOL CLOSED(BASTIAN)	E
BRUCE		Cage		FROM THE INTERSECTION OF I-10 SOUTH SERVICE RD TO A POINT 100 FT SOUTH OF BAER	N&S	REMOVE ZONE SCHOOL CLOSED(BRUCE ELEMENTARY)	B/H/I
BRUCE		Gregg		FROM THE INTERSECTION OF I-10 SOUTH SERVICE RD TO A POINT 97 FT NORTH OF GILLESPIE	N&S	REMOVE ZONE SCHOOL CLOSED(BRUCE ELEMENTARY)	B/H/I
BRUCE		East Fwy	S.Service	FROM A POINT 80 FT EAST OF GREGG TO A POINT 76 FT EAST OF BRINGHURST	E.	REMOVE ZONE SCHOOL CLOSED(BRUCE ELEMENTARY)	B/H/I
BRUCE		Baer		FROM THE INTERSECTION OF GREGG TO THE INTERSECTION OF BRINGHURST	E&W	REMOVE ZONE SCHOOL CLOSED(BRUCE EL;EMENTARY)	B/H/I
BRUCE		Bringhurst		FROM THE INTERSECTION OF I-10 SOUTH SERVICE RD TO A POINT 100 FT SOUTH OF BAER	N&S	REMOVE ZONE SCHOOL CLOSED(BRUCE ELEMENTARY)	B/H/I
FAIRCHILD		Cullen		FROM A POINT 300 FT SOUTH OF GALESBURG TO A POINT 300 FT NORTH OF GALESBURG	N&S	REMOVE ZONE SCHOOL CLOSED(FAIRCHIL D)	D
FAIRCHILD		Delilah		FROM A POINT 250 FT NORTH OF BRINKLEY TO A POINT 200 FT WEST OF CULLEN	N&S	REMOVE ZONE SCHOOL CLOSED(FAIRCHIL D)	D

## **Table 2**City of Houston

## **Department of Public Works and Engineering Traffic and Transportation Division**

23-Jul-07

**School Speed Zones - Recommended for Removal** 

Page 2 of 2

School Name	Prefix	Street	Suffix	Zone Limits	Direction	Action	Council DistrictI
JONES, ANSON		Mc Alpine		FROM THE INTERSECTION OF CANAL TO THE INTERSECTION OF NAVIGATION	N&S	REMOVE ZONE SCHOOL CLOSED(ANSON JONES)	Н
JONES, ANSON		Navigation		FROM A POINT 110 FT SOUTH OF CANAL TO A POINT 30 FT EAST OF N. NAGLE	E&W	REMOVE ZONE SCHOOL CLOSED(ANSON JONES)	Н
JONES, ANSON		Runnels		FROM A POINT 528 FT WEST OF JENSEN TO A POINT 346 FT EAST OF CHARTRES	E&W	REMOVE ZONE SCHOOL CLOSED(ANSON JONES)	Н
JONES, ANSON		Canal		FROM A POINT 170 FT WEST OF NAVIGATION TO POINT 25 FT WEST OF ST. CHARLES	E&W	REMOVE ZONE SCHOOL CLOSED(ANSON JONES)	Н
KALEIDOSCOPE		Glenmont		FROM A POINT 400 FT WEST OF RENWICK TO A POINT 271 FT EAST OF RAMPART	E&W	REMOVE ZONE SCHOOL CLOSED(KALEIDO SCOPE)	F
MELROSE BAPTIST		Irvington	Blvd	FROM A POINT 300 FT NORTH OF KNIGHT TO A POINT 300 FT SOUTH OF KNIGHT	N&S	REMOVE ZONE SCHOOL CLOSED(MELROS E BAPTIST)	Н
THOMPSON, RUBY		Tampa		FROM THE INTERSECTION OF DEL RIO TO THE INTERSECTION OF TIERWESTER	E&W	REMOVE ZONE SCHOOL RELOCATED(RUB Y THOMPSON)	E
THOMPSON, RUBY		Dixie	Dr.	FROM A POINT 165 FT WEST OF CULBERSON TO THE INTERSECTION OF TIERWESTER	E&W	REMOVE ZONE SCHOOL RELOCATED(RUB Y THOMPSON)	E
THOMPSON, RUBY		Culberson		FROM THE INTERSECTION OF DIXIE TO THE INTERSECTION OF TAMPA	N&S	REMOVE ZONE SCHOOL RELOCATED(RUB Y THOMPSON)	E

TO. Mayor via City Secretory	REQUEST FOR COUNCIL AC	CTION		
TO: Mayor via City Secretary	and and a first of the Division	C-t		T
Subject! Ordinance appropriating and tra Recovery Fund to the Water & Sewer Or	perating funds from the Disaster	Category #	Page 1 of 2	Agenda Item
Tropical Storm Allison	perating for expenses related to			2.1
FROM (Department or other point of orig	in)·	Origination	Agondo Dota	
Judy Gray Johnson, Director of Finance	& Administration	Date:	Agenda Date	
	) /	8/9/07	AUG	1 5 2007
& such hay	Luca	8/1/01		* 0 C991
DIRECTOR'S SIGNATURE		Council District(s	s) affected:	
		All		
	chelle Mitchell	Date and Identifi	cation of prior au	ıthorizing
i none. /13	3-221-0935	Council Action:	24. Juna 12, 200	1
		Ord. No. 2001-5	34; June 13, 200	1
RECOMMENDATION: (Summary)				
Adopt ordinance to appropriate and trans	fer funds from the Disaster Recov	very Fund to the V	Vater & Sewer C	operating for
expenses related to Tropical Storm Allison	on	•		F
Amount of Funding:			E&A Budge	W/
\$1,0	19,853		Thousand I	.11
SOURCE OF FUNDING:			X/axeul	<u>u</u>
SOURCE OF FUNDING:	[ ] General Fund [	] Grant Fund	[ ] Enterp	orise Fund
[X] Other (Specify) Disaster Reco	very Fund (Fund 2419; formerly	Fund 98D)		
SPECIFIC EXPLANATION:		Tuna (OD)		
The Disaster Recovery Fund was created	on June 13, 2001 to house funds	for the repair of	damage to City f	acilities caused
by Tropical Storm Allison. The storm in	efficted \$2,853,732 worth of property	erty damage on W	ater & Sewer S	vstem facilities
including the Southeast Water Purification	on Plant. Disaster Recovery Fund	s in the amount of	f \$1 714 872 wer	re expended for
Water and Sewer System repairs, with the	e remainder paid directly from the	e Water and Sew	er System Oper	eting Fund All
insurance and FEMA proceeds for storm	damages were denosited in the I	licaster Recovery	Fund The prop	ung runu. An
would appropriate insurance and FEMA	A proceeds in the amount of \$1	019.853 from the	a Disaster Page	work Fund and
transfer them to the Water and Sewer Sys	stem Operating Fund to offset tho	se expenditures	c Disaster Reco	very rund and
	year operating I and to offset the	se expenditures.		
Disaster Recovery Fund	d Expenses (\$1,714,87	(2)		
Insurance Proceeds (aft	•			
FEMA Proceeds	113,95			
TOTAL DUE to W&S				
	1 3	_		
cc: Marty Stein, Mayor's Office				
Arturo Michel, City Attorney				
				***************************************
F&A Director:	Other Authorization:	Othon A	horization:	
with Director.	Onei Aumorization.	Other Aut	norization:	

i. 's	REQUEST FOR COUNC	CIL ACTION			
TO: Mayor via City Secretary			·····		# 7149
Subject: Formal Bids Received for M Compressors for Various Department S28-L22109		of Air	Category #	Page 1 of 2	Agenda Item
FROM (Department or other point of ori	gin):	Origination D	ate	Agenda Date	
Calvin D. Wells	<del></del>				
City Purchasing Agent		July 10	, 2007	AUG 1	5 2007
Finance and Administration Departm	nent			nou i	g table.
DIRECTOR'S SIGNATURE	MC	Council Distr	ict(s) affected		
For additional information contact:			tification of r	orior authorizio	ng
17	ione: (713) 837-7425	Council Actio			8
	ione: (713) 247-1735				
RECOMMENDATION: (Summary) Approve an ordinance awarding a coin an amount not to exceed \$2,606,8 departments.	ontract to Precision Pnet 331.00 for maintenance a	umatics, Inc. of and repair of	on its low bio air compres	d meeting spo sors for vario	ecifications us
	20.004.00			F & A Budget	t
Estimated Spending Authority: \$2,60	0,831.00				
\$1,862,022.14 - Water & Sewer Sys \$ 744,808.86 - General Fund (1000 \$2,606,831.00 - Total SPECIFIC EXPLANATION:		300)			
The City Purchasing Agent recommendates contract, with two one-year options low bid meeting specifications for n \$2,606,831.00 for various departme upon 30-days written notice to the contraction.	to extend, for a total five naintenance and repair nts. The City Purchasin	e-year term, of air compr	to Precisior essors in a	n Pneumatics n amount no	s, Inc. on its
This project was advertised in according prospective bidders viewed the so received as outlined below:					
Company 1. CPC Maintenance 2. Precision Pneumatics, Inc. 3. Quesco Turbomachinery Services	\$2,606,8	64.90 (Did N 31.00	ot Meet Spe	cifications)	
The scope of work requires the coparts, supplies, equipment and transremedial repair services on air compontrol air flow to aeration basins at shops throughout the City.	sportation necessary to pressors. The air compr	provide prev essors are us	entive main sed to opera	tenance insp te pneumatio	ections and valves that
M/WBE Subcontracting This bid was advertised as a goal Pneumatics, Inc. has designated the					
	REQUIRED AUTHOR	RIZATION		<del></del>	NOT
F&A Director:	Other Authorization:		Other Author	rization:	
	- <del></del>			****	

0

9-9-47

Date:	Subject: Formal Bids Received for Maintenance and Repair of Air	Originator's	Page 2 of 2
7/10/2007	Compressors for Various Departments	Initials	
	S28-L22109	DP	

Name

Mckenzie Equipment

Type of Work
Provide air compressors

**Amount** \$312,819.72

and parts

The Affirmative Action Division will monitor this contract.

Buyer: David Petersen

Estimated Spending Authority				
DEPARTMENT	FY 2008	OUT YEARS	TOTAL	
Public Works & Engineering	\$25,000.00	\$1,837,022.14	\$1,862,022.14	
Parks & Recreation	\$ 2,000.00	\$ 632,808.86	\$ 634,808.86	
Solid Waste Management	\$10,000.00	\$ 40,000.00	\$ 50,000.00	
Police	\$10,000.00	\$ 50,000.00	\$ 60,000.00	
Grand Total	\$47,000.00	\$2,559,831.00	\$2,606,831.00	

TO: Mayor via City Secretary	REQUEST FOR COUNC	CIL ACTION		RCA:	# 7421
Subject: Formal Bids Received for Se	ecurity System Installation	n and	Category #	Page 1 of 2	Agenda Item
Repair Services for the General Ser			4		
S28-L22376					13
					20
FROM (Department or other point of ori	gin):	Origination I	)ate	Agenda Date	
Calvin D. Wells	5111/-	Origination i	Jace	Agenda Date	
City Purchasing Agent		July 15	, 2007		
Finance and Administration Departm	ient	•		AUG 1	L <b>5</b> 2007
DIRECTOR'S SIGNATURE		Council Distr	ict(s) affected		
Collin Dulls		All			
For additional information contact:				orior authorizin	ıg
( , -	one: (713) 247-1814	Council Actio	n:		
	one: (713) 247-1735				
RECOMMENDATION: (Summary)	unturant to DI Talaharahani				
Approve an ordinance awarding a co					
\$16,259,339.00 for security system i	nstaliation and repair se	rvices for the	General Se	rvices Depar	lment.
					4.1 <del>6</del>
				F & A Budget	
Maximum Contract Amount - 5 years	s - \$16,259,339			_	
				***************************************	
(Funding sources to be determined by	y projects)				
SPECIFIC EXPLANATION:					
The City Purchasing Agent recomm	mends that City Counc	il approve a	n ordinance	awarding a	three-vear
contract, with two one-year options					
for security system installation and re					
Services Department. The City Pu					
written notice to the contractor.			ooiiii aac ac	any and ap	on ou days
This is a work-order contract to per	form labor on a wide va	ariety of secu	urity system	installations	and repairs
citywide. GSD oversees the installat	ion and maintenance of	security syst	tems in over	300 City faci	lities, which
entails projects ranging from simple	repairs to major upgrad	es that are p	art of the Ca	apital Improve	ement Plan.
GSD will achieve time and dollar sa					
required for these projects. The co	ntract's spending autho	rity is based	on estimate	es for the five	-year term,
although expenditures will be made					
each project. Any appropriations of			ncil approva	<ol> <li>The attach</li> </ol>	ment gives
an estimated expenditure breakdowr	by project and funding	source.			
This project was advertised in accord					
prospective bidders viewed the so	licitation document on	SPD's e-bio	dding websi	te, and four	bids were
received as outlined below:					
Company	-	otal Amount	<b>.</b>		
Company 1. Preferred Technology, Inc.		7,581,841.8		- D:-IV	
2. BL Technology, Inc.		16,259,339.0		e biu)	
3. Digital Detection Corporation		20,858,267.4			
4. Security Integrators & Consulting		20,636,267.4 22,526,598.9			
1. Occurry micgrators & consulting	Ψ	,0_0,000.5			
	REQUIRED AUTHOR	IZATION			NOT
F&A Director:	Other Authorization:		Other Author	rization:	

	Subject: Formal Bids Received for Security System Installation and Repair Services for the General Services Department	Originator's Initials	Page 2 of 2
	S28-L22376	DP	

• In view of the price disparity between the low bidder and the next low bidder, the Strategic Purchasing Division (SPD) contacted the owner of BL Technology, Inc. to discuss the scope of work for this project. BL Technology, Inc.'s owner stated and confirmed in writing that its bid prices includes all costs associated with performing the work called for in the published specifications. Based on the aforementioned, the Department and SPD are confident that the recommended contractor can perform the specified work for the bid price.

The scope of work requires the contractor to provide all necessary supervision, labor, transportation, tools, equipment and supplies required to perform security system installations and repairs. The contractor shall furnish all miscellaneous supplies necessary to complete each installation or repair.

### M/WBE Subcontracting:

This bid was advertised as a goal-oriented contract with an 11% M/WBE participation level. BL Technology, Inc. has designated the below-named company as its certified M/WBE Subcontractor.

<u>Name</u>	Type of Work	<u>Amount</u>	<u>Percentage</u>
Energy Electric Supply	Purchase Supplies	\$1,760,000.00	11%

This contract will be monitored by the Affirmative Action Division.

Buyer: Douglas Moore

## **Estimated Expenditures for Labor Contract**

(\$16,259,339)

General Fund (1000)	1. Health - 2700 Evella (BARC) - CCTV System	\$60,000
\$610,000	2. Health - 3315 Delano (Riverside Health Center) - Security System	\$20,000
Belander one country and a series of the series of the series are series as a commence of the series	4. HPD - 1200 Travis - Card Access for Gang and HR Divisions	\$6,000
	6. HEC - 5320 N. Shepherd - Card Access for Records Section	\$5,000
	7. Maintenance of Security Systems over the life of the contract	\$519,000
	•	\$610,000
Fed/State/Local	PWE - 611 Walker - Install card readers on new turnstiles and tower freight elevator	\$67,000
Pass Through Fund Homeland Security	2. PWE - Renwick, Teague, Dalton & Buress - Install gate entry keypads	\$20,000
Grant (5030)	3. HPD - S. Central Cmd Station - Install security gate card readers	\$28,217
\$846,668	4. HPD - 1200 Travis - Upgrade CCTV, Card Access & Intercom Systems.	\$38,451
	5. HPD - Possible future grant projects - Security upgrades at all Command Stations (CCTV, Card Access, Gate Operators, Vehicle Barriers, etc.)	\$693,000
		\$846,668
	1. PWE - 7000 Ardmore (SCADA) - CCTV, Card Access & Security Gate	\$55,000
Water & Sewer Fund System Operating	2. PWE - Sawyer Command Center - CCTV, Access Control, Intrusion Alarm	\$500,000
Fund (8300) \$3,665,000	3. PWE - 611 Walker - CCTV, Card Access, and Bomb Blast Laminate	\$1,831,000
<b>40,000,000</b>	4. PWE - 1700 E. Crosstimbers - CCTV, Card Access, & Intrusion Alarms	\$123,000
	5. PWE - 100 Japhet - CCTV, Card Access, & Intrusion Alarms	\$123,000
	6. PWE - 811 Gillette - CCTV, Card Access, & Intrusion Alarms	\$123,000
	7. PWE - 13211 Old Westheimer - CCTV, Card Access, & Intrusion Alarms	\$135,000
	8. PWE - 5500 McCarty - CCTV, Card Access, & Intrusion Alarms	\$135,000
	9. PWE - 700 Evergreen - CCTV, Card Access, & Intrusion Alarms	\$150,000
	10. PWE - 2200 Patterson - CCTV, Card Access, & Intrusion Alarms	\$150,000
	11. PWE - 8002 Airline - CCTV, Card Access, & Intrusion Alarms	\$165,000
·	12. PWE - Maintenance of security systems over the life of the contract	\$175,000
		\$3,665,000

## **Estimated Expenditures for Labor Contract**

(\$16,259,339)

N/-1 0 0	PWE - NE Water Production Plant - CCTV & Card Access	\$1,000,000
Water & Sewer Cons. Const. Fun	2. PWE - SE Water Production Plant - CCTV & Card Access	\$1,084,671
(8500) \$6,884,671	3. PWE - 3 to 5 Wastewater sites per year - CCTV & Card Access	\$3,000,000
	4. PWE - 12 Water Towers with Microwave Links - CCTV & Card Access	\$1,800,000
ACCIONE PRINCIPE CONTRACTO DE CONTRACTO CONTRACTO DE CONTRACTO CON		\$6,884,671
HCD Community Development Bloc		\$100,000
Grant Fund (5000) \$100,000		\$100,000
Convention & Entertainment Civi	GRB - Security improvements to Card Access and CCTV Systems	\$250,000
Center Facility Revenue Fund (8601) \$250,000		\$250,000
Public Library Cons	1. FY09 - Library - Branch Library Security Improvements	\$300,000
Const. Fund (4507)	2. FY10 - Library - Branch Library Security Improvements	\$300,000
\$1,500,000	3. FY11 - Library - Branch Library Security Improvements	\$300,000
	FY12 - Library - Branch Library Security Improvements	\$300,000
	5. FY13 - Library - Branch Library Security Improvements	\$300,000
	·	\$1,500,000
Police Cons. Const	1. FY08 - HPD - SE Cmd Station - CCTV, Access Control, Entry/Exit Gates	\$621,000
Fund (4504)	2. FY09 - HPD - N. Cmd Station - CCTV, Access Control, Entry/Exit Gates	\$338,000
\$2,163,000	3. FY10 - HPD - NE Cmd Station - CCTV, Access Control, Entry/Exit Gates	\$324,000
	4. HPD - New Property Room - CCTV, Card Access & Intrusion Alarm, Turnstile	\$300,000
	5. FY11 - HPD - Westside Cmd Station - CCTV, Access Control, Entry/Exit Gates	\$580,000
	Page 2 of 3	\$2,163,000
	-	

### **Estimated Expenditures for Labor Contract**

(\$16,259,339)

<b>Municipal Courts</b>							
Technology Fee							
Fund							
(2207)							
\$150,000							

1.	Muni Cts -	1400 Lubbock -	Install CCTV	& Card Access Systems	
----	------------	----------------	--------------	-----------------------	--

\$75,000

2. Muni Cts - N. Cmd Station - Install CCTV \$ Card Access Systems

\$75,000

\$150,000

Public Health Dept. Cons. Constr. Fund (4508) \$90,000 1. Health - S. Post Oak MSC & Vinson Library - CCTV, Access Control & Intrusion Alarm

\$90,000

\$90,000

TOTAL:

\$16,259,339.00

TO: Mayor via City Secretary	REQUEST FOR COU	NCIL ACTION		
SUBJECT: Amendment to a Southeas			Page	Agenda Item
Sharing Agreement between the City of			# 24	
FROM (Department or other point of	Origination Date	Agenda		
Day automat of Dublic Modes and Engine		8/9/07	ļ	AUG 1 5 2007
Department of Public Works and Engine DIRECTOR'S SIGNATURE	eering	Council District	offootod. A	T T
Mulul Shit 890	~	Council District	anected: A	LL
Michael S. Marcotte, P.E., DEE, Directo	<i>)</i> ir			
For additional information contact:		Date and identifi	cation of p	rior authorizing
		Council action M		
Jun Chang, P.E., Senior Assistant Direct	etor		•	
Phone: (713) 837-0433				
RECOMMENDATION: (Summary)		the OFWIDD to the		
Approval of an amendment to the cost-	snaring agreement for	the SEWPP betwe	en the City o	of Houston and
the co-participants.  Amount and Source of Funding: N/A				
Amount and Source of Funding. WA				
SPECIFIC EXPLANATION:				
On May 16, 2001, the City of Housto				
production capacity and the costs of wa				
the requirements for conversion to surf				
is necessary to expand the production of MGD and perform general improvement				
vide and perform general improvement	is to the plant for renat	mity, regulatory col	ilpiiance an	u secunty.
The increased production capacity will	be shared by the City	of Houston, the (	City of Pasa	dena, the City of
Friendswood, Gulf Coast Water Autho				
share in the costs of the upgrades. T				
production capacity for each co-partici	pant. Operation and	Maintenance cost	s will contin	ue to be shared
among the participants based on their	actual taking from the	e plant and distribu	ition system	i. The estimated
cost of construction is \$135,816,822. Tof the construction contract will go to Co				9,021. The award
in the construction contract will go to oc	differ to approval in e	any calcillar year a	2000.	
The ownership of the increased produc	ction capacity and the	percentage of the	expected c	onstruction costs
will be shared as follows:			•	-
	CUIC# 20JZC325	···········		
	UIU# 2002U320			
5.0 A Diversion	K-1 A. Ab - 1:	1011	A ·	
F & A Director Ot	her Authorization:	Oti	ner Authori	zation:
An	drew F. Icken, Deputy D	rector		
	inning & Development S			

Date: Subject: Amendment to a Southeast Water Purification Plant (SEWPP) Cost Sharing Agreement between the City of Houston and the SEWPP co-participants.	Originator's Initials	Page 2 of 2
------------------------------------------------------------------------------------------------------------------------------------------------------------	--------------------------	----------------

Participant	Current Capacity Percentage	Future Capacity Percentage	Construction Cost Share
City of Houston	23.03%	34.56%	45.99%
Gulf Coast Water Authority	13.75%	15.75%	20.73%
Clear Lake City Consortium (incl. CLCWA,	20.00%	12.00%	1.23%
Johnson Space Center and City of Nassau	ı Bay)		
Clear Brook City Municipal Utility District	1.25%	1.25%	1.50%
La Porte Area Water Authority	6.50%	3.90%	0.40%
Harris County Municipal District No. 55	2.88%	1.73%	0.63%
City of Pasadena	19.58%	20.00%	20.95%
City of South Houston	3.13%	1.88%	0.19%
City of Webster	3.38%	2.03%	0.82%
City of Friendswood	5.00%	6.00%	7.47%
Baybrook Municipal Utility District No. 1	<u>1.50%</u>	<u>0.90%</u>	0.09%
	100.00%	100.00%	100.00%

It is recommended that the City Council approve this amendment to the cost-sharing agreement of the SEWPP.

cc: Marty Stein Jun Chang, P.E. Michael S. Marcotte, P.E., DEE Jeff Taylor

Andy Icken Gary Norman Bill Beauchamp

TO: Mayor via City Secretary	REQUEST FOR COU			
SUBJECT: Amendment to Water S	· · ·	<del>-</del>		Agenda Item
and the City of Pasadena for water			1 of 1	# 25
FROM (Department or other poin	t of origin):	Origination Dat	1 -	Date
Department of Public Works and E	naineerina	8/9/07		AUG 1 5 2007
DIRECTOR'S SIGNATURE	ngineering	Council District	t affected: A	III.
Mulls Mart 8	907			
Michael S. Marcotte, P.E., DEE, Di	rector			
For additional information contact:		Date and identi		
DE Coming Annial and	D:	Council action	May 16, 2001	1 2001-0417 (?)
Jun Chang, P.E., Senior Assistant I	Director			
Phone: (713) 837-0433	`			
RECOMMENDATION: (Summary	•	roon the City of U	ouston and th	o City of
Approval of an amendment to the V  Pasadena for water from the Eas			ouston and tr	ie City oi
Amount and Source of Funding:		11.	- Haranda Inc.	
Amount and Source of Funding.	IN/A			
SPECIFIC EXPLANATION:				
-				
On May 16, 2001, City Council a				
potable water to the City of Pasac				
augments water received by the C			nt with the Ci	ity of Houston for
water supplied from the Southeast \	valer Purification Plant ( S	outneast Plant ).		
7				
Due to the City of Pasadena making	g internal improvements to	its own system a	nd being a m	aior participant to
the expansion of the Southeast Pl				
water supply from the East Plant t				
Plant, this amendment will allow th	e city of Pasadena to con	tinue to take as r	much as 6 M	illion Gallons per
Day (MGD) from the East Plant, b		•		<u> </u>
exceeding the monthly maximum q				
purposes of maintenance or repai	r and line flushing at the	ordinance rate for	or contract w	ater, currently at
\$1.436/1000 gallons.				
We recommend that the City Coun	ocil approve this amendme	nt to the Water Si	upply Control	at with the City of
Pasadena.	icii approve triis amendine	iit to the vvater of	upply Contrac	ct with the City of
i adadoria.				
				_
cc: Marty Stein	Michael S. Marcotte, P.E.	•		Beauchamp
Jun Chang, P.E.	Jeff Taylor	Gary No	orman	
	CUIC# 20JZC326			
F & A Director	Other Authorization:	, O	ther Authori	zation:
	Andrew F. Icken, Deputy Di	rector		
	Planning & Development Se			

TO: Mayor via City Secretary REQUEST FOR COUNCIL ACTION SUBJECT: Indemnity and Maintenance Agreement between the City of Houston (City) Page Agenda Item # and Harris County Improvement District #3 (HCID #3) for Public Right-of-way 1 of 2 Improvements. FROM: (Department or other point of origin): **Origination Date:** Agenda Date: 8/6/07 AUG 1 5 2007 Department of Public Works and Engineering **DIRECTOR'S SIGNATURE:** Council District affected: Michael S. Marcotte, P.E. DEE C&G For additional information contact: Date and identification of prior authorizing Council action: Phone: (713) 837-7658 Carol A. Ellinger, P.E.

Senior Assistant Director **RECOMMENDATION: (Summary)** 

It is recommended that City Council pass an ordinance authorizing an Indemnity and Maintenance Agreement between the City of Houston and the Harris County Improvement District #3.

#### **Amount and Source of Funding:**

Not Applicable

PROJECT NOTICE/JUSTIFICATION: The Upper Kirby District (UKD) was created in January 1988 to focus on enhancing the quality of life for the neighborhoods and businesses in its service area. The UKD has branched into several organizations. including HCID #3, to achieve certain goals for the area. HCID#3, also called the Upper Kirby Management District, was created in June 1997 for comprehensive planning, implementation, maintenance, and operations of public improvements in the UKD.

**DESCRIPTION/SCOPE:** The improvements installed by HCID #3 include street furniture, landscaping, irrigation systems. lighting, art poles, pavers, wayfaring signs, fountains, painted sign poles, gateway structures, bridges, banner poles and banners. trees, planters, shrubbery.

LOCATION: The improvement area is located in the UKD which is bounded by Westheimer to the north, Bissonnet to the south. Shepherd to the east, and Buffalo Speedway to the west and includes the extended area along Kirby Drive from Holcombe Boulevard to SH-59. The improvement area is located in Key Map 492 and 532.

SCOPE OF THIS AGREEMENT: HCID #3 has agreed to maintain certain improvements and embellishments within the boundary of its improvement area that are beyond those already covered by existing maintenance provisions of the City Code of Ordinances. The City has agreed to allow certain improvements with the understanding that HCID #3 will assume the responsibility of maintaining the improvements. The City and HCID #3 have agreed to their respective duties and obligations concerning the ownership, operation, maintenance, repair, replacement, and cost sharing of the improvements.

**REQUIRED AUTHORIZATION** 

**CUIC ID #20CAE05** 

F&A Budget:

Other Authorization:

Eric Dargan, Deputy Director

Right-Of-Way and Fleet Maintenance Division

Other Authorization:

Andrew F. Icken, Deputy Director

Planning and Development Services Division

Date Subject:	Indemnity and Maintenance Agreement between the City of Houston (City) and Harris County Improvement District #3 (HCID #3) for Public Right-of-way Improvements.	Originator's Initials	Page 2 of <u>2</u>
---------------	------------------------------------------------------------------------------------------------------------------------------------------------------------------	--------------------------	-----------------------

#### SCOPE OF THIS AGREEMENT: (CON'T)

The HCID #3 will pay to the City \$22,000.00 for placement of temporary asphalt at the intersection of Kirby Drive at Holcombe Boulevard related to the installation of brick pavers. Should it become necessary for the City to place temporary asphalt, related to the installation of brick pavers, at other designated intersections along Kirby, then HCID #3 will pay to the City the current contract cost of such work.

### **RECOMMENDATION:**

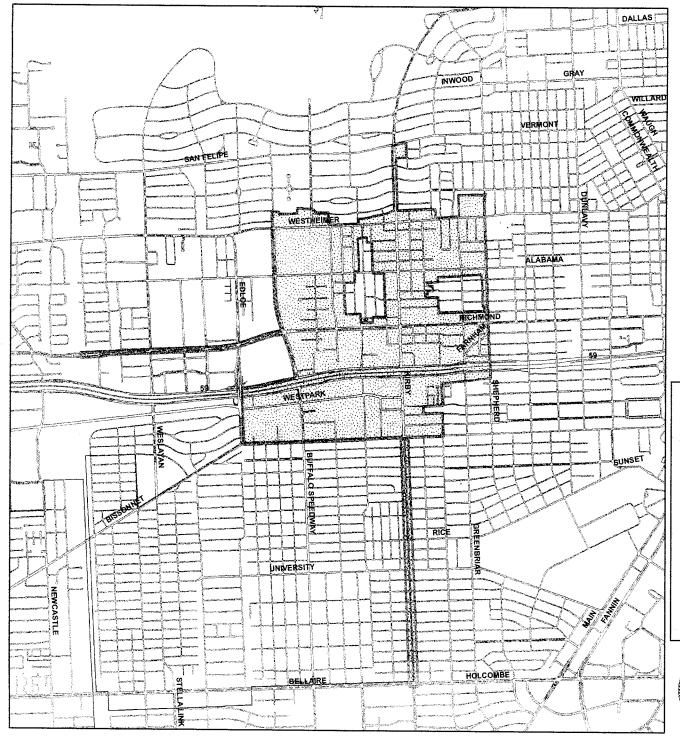
It is recommended that City Council pass an ordinance authorizing an Indemnity and Maintenance Agreement between the City of Houston and the Harris County Improvement District #3.

MSM:AFI:CAE:pl S:\pweshare\Planning Branch\TIRZ Info\HCID3\RCA City & HCID#3 06-06-07.doc

c: Susan Bandy

File: 2007-T17-04,

WBS No. M-000771-0003-4



## Vicinity Map

# Harris County Improvement District #3

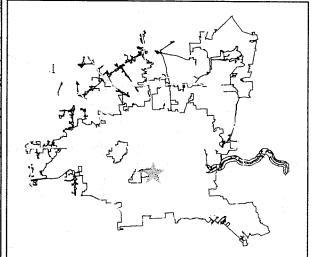
### Legend

City Limits

Upper Kirby District

Waterways

### **Locational Map**





This map represents the best information available to the City. The City does not warrant its accuracy or completeness. Field verifications should be performed as necessary.

### TO: Mayor via City Secretary

### REQUEST FOR COUNCIL ACTION

•						
BJECT: Interlocal Cost Sharing Contract between City of Houston and Harris unty Municipal Utility District No. 410 for the construction of water, sanitary wer and storm sewer lines. 00800-0103-4/ R-000800-0103-4/ M-000800-0103-4	Page 1 of <u>2</u>	Agenda Item #				
OM: (Department or other point of origin)  Origination Date:  Partment of Public Works & Engineering	Agenda	Date: AUG 1 5 2007				
Council District affects  MMUS MARCOTTE, P.E. DEE  Council District affects  Council District affects	Council District affected: E					
Additional information contact:  Chang, P.E. 3) 837-0433  Date and identification action: Ordinance #: 05-0198 Dated: 03/09/05	Ordinance #: 05-0198					
ommendation: (Summary) rove an Interlocal Cost Sharing Contract between the City and Harris County I appropriate funds.	∕lunicipal Utili	ity District No. 410				
<b>Source of Funding:</b> \$208,068.00 Water & Sewer System Consolida \$ <u>168,481.00</u> Drainage Improvement CPaper Se \$376,549.00 Total Appropriation	ted Constructives F Fund N	tion Fund No. 8500 v				

### **Specific Explanation:**

The City and Harris County Municipal Utility District No. 410 (MUD 410), an in-City municipal utility district, entered into the Utility Functions and Services Allocation Agreement on March 18, 2005. Under the Utility Functions and Services Allocation Agreement, MUD 410 will construct water, sewer and storm water facilities and dedicate these facilities to the City. The population of MUD 410 will be retail water and sewer customers of the City. MUD 410 will be reimbursed for part of its costs for construction through an interlocal agreement that is substantially the same as the City's developer participation contract. Under the Interlocal Agreement with the City, the District will design and construct the mains necessary to serve the development (water and wastewater) and dedicate them to the City in exchange for 70% reimbursement of the construction cost and 100% of the design cost. The Interlocal Agreement also provides for the City to reimburse the District 100% of the cost to design and construct storm water mains and appurtenances, up to a maximum of \$3,000.00 per lot, if the homes qualify as affordable housing (sell for less than the median price of a house in Houston). The Interlocal Agreement further allows the City to pay interest costs incurred by the District. The District will be reimbursed after 25% of the residences have been built. The district has eighteen (18) months from the date of the contract to begin construction and three (3) years from the beginning of construction to complete the number of houses necessary for reimbursement.

Harris County Municipal Utility District No. 410 proposes to construct approximately 1,974 linear feet of water line, 3,445 linear feet of sanitary sewer line and 777 linear feet of storm sewer line to serve the 76-lot subdivision, Clearview Village Section 3. The maximum amounts to be reimbursed are as follows:

ı	K	E	Q	U	I	K	E	U	1	4	U	ł	1	C	) }	₹	Z	.,	1	ľ	ľ	O	N	l:	
												 _	_			_								_	_

mill SC

20JZC265

F&A Budget:

Other Authorization:

Other Authorization:

Andrew F. Icken, Deputy Director Planning & Development Services

**SUBJECT:** Interlocal Cost Sharing Contract between City of Houston and Harris County Municipal Utility District No. 410 for the construction of water, sanitary sewer and storm sewer lines.

Originator's Initials

Page 2 of <u>2</u>

Water

70% of construction cost (including

interest & 5% contingency):

\$84,328.00

design cost:

\$10,485.00

total:

\$94,813.00

Wastewater

70% of construction cost(including

interest & 5% contingency):

\$100,730.00

design cost:

\$12,525.00

total:

\$113,255.00

Storm Sewer (Including appropriate detention)

100% of construction cost (including

interest & 5% contingency):

\$154,996.00

design cost:

\$13,485.00

total:

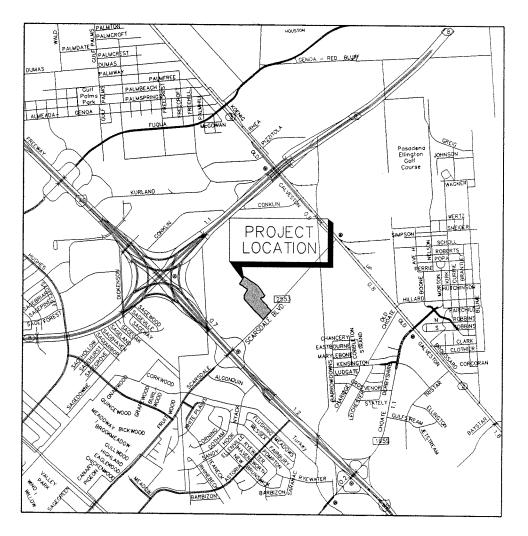
\$168,481.00

Upon approval of this agreement, MUD 410 will proceed with preparation of construction drawings and specifications for the project. The project will then be advertised by MUD 410 in accordance with state bid laws. The Department of Public Works and Engineering will inspect the construction of the mains and review the final construction cost to determine the actual amount of the City's share.

AFI:JC:MAS:tp

c: Marty Stein Craig Foster John Sakolosky

REV. 3/06



## VICINITY MAP

N.T.S. (KEY MAP #577S) TO: Mayor via City Secretary

### **REQUEST FOR COUNCIL ACTION**

SUBJECT: Contract Award for S Sliplining and Pipeb WBS# R-000266-010	ursting Methods		Page 1 of <u>2</u>	Agenda Item				
FROM (Department or other poi	int of origin):	Originat	ion Date	Agenda Date				
Department of Public Works and l	Engineering	8	3/9/07	AUG 1 5 2007				
DIRECTOR'S SIGNATURE  Michael S. Marcotte, P.E., DEE, 1		Council All	District affected:					
For additional information contact Roger B. Whitney, P.E. Senior Assistant Director	act: hone: (713) 641-9198	Date and identification of prior authorizing Council action:						
RECOMMENDATION: (Summar	y)							
Accept low bid, award construction	n contract and appropriate funds	••						
Amount and Source of Funding: \$3,767,767.00 from Water and Sewer System Consolidated Construction Fund No. 8500. This project is eligible for low interest funding through the State Revolving Fund (SRF), Tier III.								
SPECIFIC EXPLANATION: This project is part of the Neighborhood Sewer Rehabilitation Program and is required to renew/replace various deteriorated neighborhood collection systems on an emergency basis throughout the City.  DESCRIPTION/SCOPE: This project consists of Sanitary Sewer Rehabilitation by Sliplining and Pipebursting Methods. The Contract duration for this project is 540 calendar days.								
<b>LOCATION</b> : The project area is get <b>BIDS</b> : Bids were received on April			wç.					
	103, 2007. The four (4) blus ar	c as ionov						
Bidder  1. North Houston Pole L 2. PM Construction & R 3. Reliance Construction 4. Underground Technol	ehab, L.P. Services, L.P.	Bid Amount  \$3,486,165.74 \$3,515,111.80 \$3,990,887.20 \$3,991,702.58						
File/Proiect No. WW 4257-82	REQUIRED AUT	HORIZĄT	ION C	UIC# 20RBW167				
F&A Director:	Other Authorization:	J	Other Authorization:  2 y  Jeff Taylor, Deputy D  Public Utilities Divisi					

Date	Subject: Contract Award for Sanitary Sewer Rehabilitation by	Originator's	Page
	Sliplining and Pipebursting Methods	Initials	_2_ of _2
:	WRS# R-000266-0103-4	]	1

**AWARD:** It is recommended that this construction contract be awarded to North Houston Pole Line, L.P., with a low bid of \$3,486,165.74 and Addendum No. 1, dated 03/19/07, Addendum No. 2, dated 03/30/07 and Addendum No. 3, dated 04/02/07 be made part of this contract.

**PROJECT COST:** The total cost of this project is \$3,767,767.00 to be appropriated as follows:

•	Bid Amount	\$3,486,165.74
•	Contingencies	\$174,308.29
•	Project Management	\$52,292.97
•	<b>Engineering Testing Services</b>	\$55,000.00

Engineering Testing Services will be provided by Tolunay-Wong Engineers, Inc., under a previously approved contract.

<u>M/WBE PARTICIPATION</u>: The low bidder has submitted the following proposed M/WBE participation of 15% and SBE participation of 5% to satisfy the goal for this project.

MWBE - Name of Firms	Work Description	Amount	% of Contract
Advantage Manhole & Concrete Service, Inc.	Manhole Rehab.	\$248,412.00	7.13%
Deanie Hayes, Inc.	Sanitary Sewer Rehab.	\$309,945.00	8.89%
	TOTAL	\$558,357.00	16.02%
SBE - Name of Firms	Work Description	<u>Amount</u>	% of Contract
Houston Barricade and Supply, LLC	Traffic Control/Safety Equip.	. \$25,100.00	.72%
All Points Inspection Services, Inc.	Clean/Video Sewer Mains	\$115,100.00	3.30%
Anderson Dump Trucking, Inc.	Trucking Services	\$68,400.00	<u>1.96%</u>
	TOTAL	\$208,600.00	5.98%

All known rights-of-way and easements required for this project have been acquired.

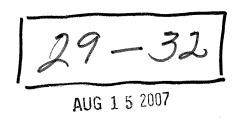
MSM:JT:RBW:JGM:FOS:jsc

cc: Marty Stein
Jeff Taylor
Susan Bandy, CPA
Velma Laws
Michael Ho, P.E.
File No. WW 4257-82

DEOUTET FOR COUNCIL				
REQUEST FOR COUNCIL ACTION  TO: Mayor via City Secretary				
SUBJECT:	Category # Pa	RCA #  genda Item#		
Ordinances granting Commercial Solid Waste Operator		XO / Sentin Atenna		
Franchises	Jon Ro.	Wing 62.50		
FROM: (Department or other point of origin):	Origination Date	Agenda Date		
Judy Gray Johnson, Director Finance and Administration	7/19/07	AUG 0 1 2007		
DIRECTOR'S SIGNATURE:	Council Districts affected:			
July Deany Johnson	Council Districts affected:  AUG 0 8 2007  ALL			
For additional information contact:		tion of prior authorizing		
Wendy E. Thomas Phone: (713) 837- 9623	Council Action: Ord. # 2002-526 – June 19, 2002			
Tina Paez Phone: (713) 837- 9630	Ord. # 2002–1166-December 18, 2002.			
RECOMMENDATION: (Summary)				
Approve an ordinance granting a Commercial Solid Waste Operator Franchise				
Amount of Funding: NA	F&	&A Budget:		
,				
SOURCE OF FUNDING: [ ] General Fund [ ] Grant Fund [ ] Enterprise Fund [ ] Other (Specify)				
SPECIFIC EXPLANATION:				
It is recommended that City Council approve an ordinance granting a Commercial Solid Waste Operator Franchise to the following solid waste operator pursuant to Article VI, Chapter 39. The proposed Franchisee is:  1. Designing Techniques, L.L.C. d/b/a Duran's Your Dumpster.Com				
The proposed ordinance grants the Franchisee the right to use the City's public ways for the purpose of collecting, hauling or transporting solid or industrial waste from commercial properties located within the City of Houston. In consideration for this grant, the Franchisee agrees to pay to the City an annual Franchise Fee equal to 4% of the company's annual gross revenue, payable quarterly. To verify Franchisee compliance with the franchise, the City has the right to inspect, and the company has the duty to maintain, required customer records during regular business hours. The franchise contains the City's standard release and indemnification, default and termination, liquidated damages and force majeure provisions. The proposed franchise terms expire on December 31, 2013.				

REQUIRED AUTHORIZATION

N.



MOTION NO. 2007 0816

MOTION by Council Member Johnson that the following items be postponed for two weeks:

Item 60 - Ordinance appropriating \$422,583.49 out of the Water and System Consolidated Construction Fund \$426,000.00 out of Homeless and Housing Consolidated Fund; approving and authorizing Developer Participation Contract between the City of Houston and Obra Homes, Inc., for Construction of Water, Sanitary Sewer and Storm Sewer

Lines for Section One of the Lake Way Village Subdivision. WBS S-000800-00M4-4/R-000800-00M4-4/M-000800-00M4-4:

Item 61 - Ordinance appropriating \$275,828.34 out of Water & Sewer System Consolidated Construction Fund and \$225,000.00 out of Drainage Improvement CPaper Series F Fund; approving and authorizing Developer Participation Contract between the City of Houston and Obra Homes, Inc., for Construction of Water, Sanitary Sewer and Storm Sewer Lines to serve Section One of the Riverbend Village Subdivision, WBS S-000800-00M2-4/R-000800-00M2-4/M-000800-00M2-4;

Item 62 - Ordinance appropriating \$420,496.01 out of Water & Sewer System Consolidated Construction Fund and approving and authorizing Developer Participation Contract between the City of Houston and Obra Homes, Inc., for Construction of Water and Sanitary Sewer Lines for Section One of South Meadow Place Subdivision, WBS S-000800-00M5-4/R-000800-00M5-

4: and

Item 63 - Ordinance appropriating \$101,975.60 out of Water & Sewer System Consolidated Construction Fund and approving and authorizing Developer Participation Contract between the City of Houston and Fafb, LLC for Construction of Water and Sewer Lines to serve the Red Robin Square Subdivision, WBS S-000800-0104-4 and R-000800-0104-4.

Seconded by Council Member Wiseman and carried.

Mayor White, Council Members Lawrence, Johnson, Edwards, Wiseman, Garcia, Brown, Lovell and Green voting aye Nays none Council Members Khan, Holm, Alvarado and Berry absent

Council Members Clutterbuck and Noriega out of the City

PASSED AND ADOPTED this 1st day of August, 2007.

Pursuant to Article VI, Section 6 of the City Charter, the effective date of the foregoing motion is August 7, 2007.

makussell
City Secretary

## TO: Mayor via City Secretary

#### **REQUEST FOR COUNCIL ACTION**

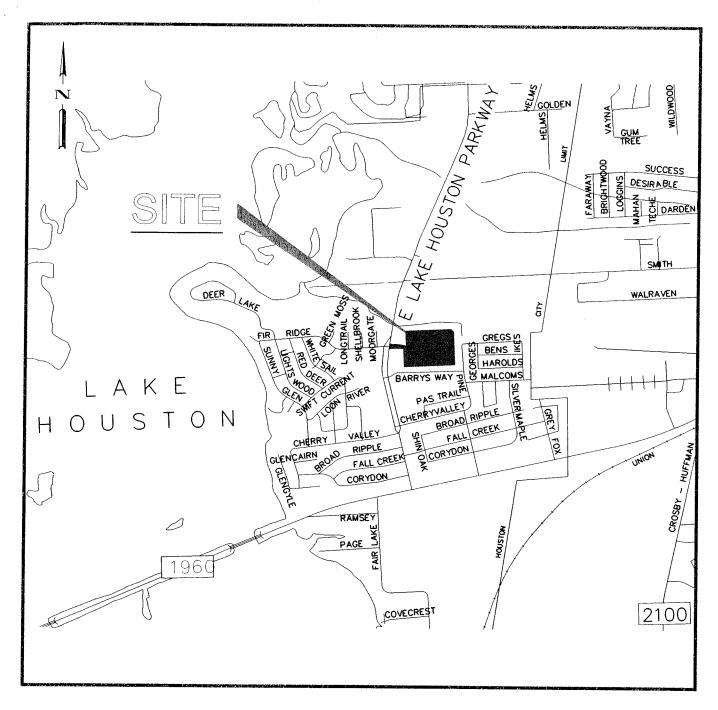
	<b>SUBJECT:</b> Developer Participat Homes, Inc., for the construction			Page 1 of 2	1 F B
	S-000800-00M4-4/ R-000800-00			1	PO 30
	FROM (Department or other po	oint of origin):	Origination Dat		da Dare AUG () 1 2007
	Department of Public Works and	Engineering	6/28/0-		JUL 1 8 2007
h	DIRECTOR'S SIGNATURE  Michael S. Marcotte, P.E., DEE,	nt61207 Director	Council District	affected: E	AUG 1 5 2007
	For additional information contact		Date and identif	fication of	prior authorizing
	Jun Chang, P.E. <b>Phone:</b> (713)	i	Council action:	ilcation of	prior authorizing
	Recommendation: (Summary)				· ·
			Ohra Hamaa In	o for the C	litu to nov 700/ of the
	Approve a Developer Participation cost to construct approximately 4	-		•	
	the cost to construct 2,050 linear				
	Section 1, and appropriate funds		: IIIE 142-101 Subu	IVISIUII, Lak	e vvay village
	Geotion 1, and appropriate rands	•			
	Amount & Source of Funding:	\$422.583.49 Water & Sewer S	vstem Consolidat	ed Constru	uction Fund No. 8500
	3	\$426,000.00 Homeless & Hou			
		\$848,583.49 Total Appropriation		ŧ	
	Specific Explanation:	Nada - f Oadhaanaa - Harataa - T			
	Article IV of Chapter 47 of the C				
	participation in the cost of the				
	Council amended Chapter 47 by				
	enter into a cost-sharing agreem	•	_		•
	the mains necessary to serve the				
	for 70% reimbursement of the co		_		•
	up to a maximum of \$3,000.00	•			• •
	price of a house in Houston). The				
	The developer will be reimbursed				
	months from the date of the conti				
	complete the number of house	es necessary for reimburseme	ent As of Febru	arv 2005	all 70% Developer
	Participation Contracts contain s				
	family, owner-occupied residence				overepinent or emigre
					•
	Obra Homes, Inc. proposes to co				
	sewer line and 2,050 linear feet		142-lot subdivisi	on, Lake V	Vay Village Section 1.
	The maximum amounts to be rein	nbursed are as follows:			
	A.				
N	*h				
	Required Authorization:	CUIC# 20JZC	<del></del>		NDT
	F & A Budget:	Other Authorization:	Other	Authorizat	ī9n:
	$m_1$ $d$	•		K	
	Here		17	1-6	
	3/			)	Domestic Division at a second
					Deputy Director
			Plannir	ng & Develo	opment Services

Date:	<b>Subject:</b> Developer Participation Contraction and Obra Homes, Inc., for the construction and storm sewer lines.	ot between City of Houston on of water, sanitary sewer	Originator's Initials	Page 2 of 2
		Water		
	70% of construction cost (including			
	interest & 5% contingency):	\$134,647.43		
	design cost:	<u>\$24,185.25</u>		
	total:	\$158,832.68		
		Wastewater		
	70% of construction cost(including			
	interest & 5% contingency):	\$223,589.81		
	design cost:	<u>\$40,161.00</u>		
	total:	\$263,750.81		
		Storm Sewer (Includin	g appropriate det	ention)
	100% of construction cost (including			,
	interest & 5% contingency):	\$362,100.00		
	design cost:	\$63,900.00		
	total:	\$426,000.00		

Upon approval of this agreement, the Developer will proceed with preparation of construction drawings and specifications for the project. The project will then be advertised by the Developer in accordance with state bid laws. The Department of Public Works and Engineering will inspect the construction of the mains and review the final construction cost to determine the actual amount of the City's share.

AFI:JC:MAS:tp

c: Marty Stein Craig Foster John Sakolosky



LAKE WAY VILLAGE, SECTION 1

### VICINITY MAP

HARRIS COUNTY KEY MAP # 338 M GIMS MAP # 5969 D & 6069 C ZIP CODE 77336 TO: Mayor via City Secretary

#### REQUEST FOR COUNCIL ACTION

SUBJECT: Developer Participation Contract between (Homes, Inc. for the construction of water, sanitary sewers-000800-00M2-4/ R-000800-00M2-4/ M-000800-00M2	er and storm sewer lines.
FROM: (Department or other point of origin)  Department of Public Works & Engineering	Origination Date:  428/07  Agenda Date:  501 1 8 2007
Director's Signature:  Michael S. Marcotte, P.E. DEE	Council District affected:  B  AUG 1 2007  AUG 1 5 2007
For additional information contact:  Jun Chang, P.E. (713) 837-0433	Date and identification of prior authorizing Council action:
Recommendation: (Summary)  Approve a Developer Participation Contract between the	e City and Obra Homes, Inc. and appropriate funds.
Amount & Source of Funding:  \$275,828.34 Wat  \$225,000.00 Drai \$500,828.34 Tota	ter & Sewer Consolidated Construction Fund No. 8500 inage Improvement CPaper Series F Fund No. 4030 in Appropriation
Specific Explanation:  Article IV of Chapter 47 of the Code of Ordinances. Ho	ouston, Texas (Houston Code) included provisions for City

Article IV of Chapter 47 of the Code of Ordinances, Houston, Texas (Houston Code) included provisions for City participation in the cost of the construction of water and sewer mains by a developer. In January, 2001, City Council amended Chapter 47 by approving Section 47-164 of the Code, providing for the City and a developer to enter into a cost-sharing agreement under which a developer of single family residences designs and constructs the mains necessary to serve the development (water and wastewater) and dedicates them to the City in exchange for 70% reimbursement of the construction cost and 100% of the design cost. The Ordinance also provides for the City to reimburse the developer 100% of the cost to design and construct storm water mains and appurtenances, up to a maximum of \$3,000.00 per lot, if the homes qualify as affordable housing (sell for less than the median price of a house in Houston). The Ordinance further allows the City to pay interest costs incurred by the developer. The developer will be reimbursed after 25% of the residences have been built. The developer has eighteen (18) months from the date of the contract to begin construction and three (3) years from the beginning of construction to complete the number of houses necessary for reimbursement. As of February, 2005, all 70% Developer Participation Contracts contain specific provisions to ensure that the projects will facilitate development of single-family, owner-occupied residences.

Obra Homes, Inc. proposes to construct approximately 2,267 linear feet of water line, 1,771 linear feet of sanitary sewer line and 2,084 linear feet of storm sewer line to serve the 75-lot subdivision, Riverbend Village Section 1. The maximum amounts to be reimbursed are as follows:

REQUIRED AUTHORIZATION:	20JZC146	NOT
F&A Budget: Abel SC	Other Authorization:	Other Authorization:

Andrew F. Icken, Deputy Director Planning & Development Services

REV. 3/06

**SUBJECT:** Developer Participation Contract between City of Houston and Obra Homes, Inc. for the construction of water, sanitary sewer and storm sewer lines.

Originator's Initials

Page 2 of <u>2</u>

Water

70% of construction cost (including

interest & 5% contingency):

\$87,412.09

design cost:

\$16,056.90

total:

\$103,468.99

Wastewater

70% of construction cost(including

interest & 5% contingency):

\$145,611.66

design cost:

\$26,747.69

total:

\$172,359.35

Storm Sewer (Including appropriate detention)

100% of construction cost (including

interest & 5% contingency):

\$192,250.00

design cost:

\$32,750.00

total:

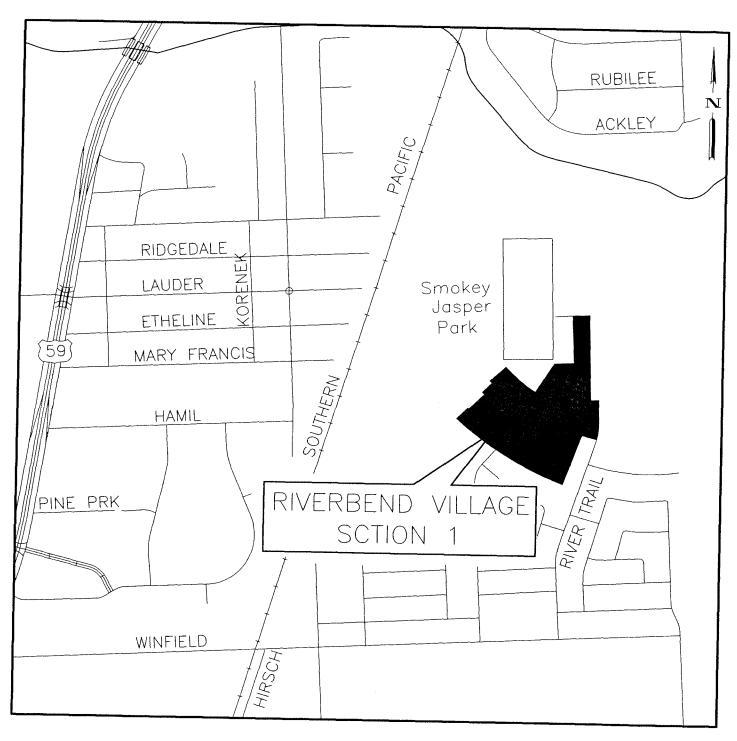
\$225,000.00

Upon approval of this agreement, the Developer will proceed with preparation of construction drawings and specifications for the project. The project will then be advertised by the Developer in accordance with state bid laws. The Department of Public Works and Engineering will inspect the construction of the mains and review the final construction cost to determine the actual amount of the City's share.

AFI:JC:MAS:tp

c: Marty SteinCraig FosterJohn Sakolosky

REV. 3/06



## VICINITY MAP

HARRIS COUNTY KEY MAP # 415 E GIMS MAP 5563 B ZIP CODE 77050

## Mayor via City Secretary REQUEST FOR COUNCIL ACTION

				T		
SUBJECT: Developer Participation Homes, Inc. for the construction of v	Contract between vater and sanitary	City of Houston and ( sewer.	Obra	Page 1 of <u>2</u>	Agenda	a tem #
S-000800-00M5-4/ R-000800-00M5	-4			3/	TOH	132
FROM: (Department or other poin	t of origin)	Origination Date:		Agenda I	Date:	
Department of Public Works & Engir	neering	6/28/0	7		<u> </u>	2007 1 000 <b>3</b>
Director's Signature:  Mulls Michael S. Marcotte, P.E. DEE	-61297	Council District a		E	AUG 1	5 2007
For additional information contact		Date and identific	cation of	f prior autl	norizing C	ouncil
Jun Chang, P.E. (713) 837-0433		action:				
Recommendation: (Summary)						
Approve a Developer Participation C cost to construct approximately 2,720 Meadow Place Section One, and approximately 2,720 Meadow Place Section O	0 linear feet of wat	ne City and Obra Homer line and 2,137 line	nes, Inc. ar feet of	for the City f sanitary s	to pay 70 <sup>o</sup> ewer line ir	% of the n South
Amount & Source of Funding: \$4	20,496.01 Water 8	& Sewer System Con	solidated	d Construct	tion Fund N ゃれ	No. 8500
Specific Explanation:			7			
Article IV of Chapter 47 of the Code participation in the cost of the const Council amended Chapter 47 by appender into a cost-sharing agreement the mains necessary to serve the exchange for 70% reimbursement of provides for the City to reimburse the appurtenances, up to a maximum of the median price of a house in Houst the developer. The developer will be eighteen (18) months from the date of construction to complete the number Developer Participation Contracts confisingle-family, owner-occupied residue.	struction of water proving Section 47 under which a development (was few the construction \$3,000.00 per lot, iston). The Ordinan reimbursed after 20 the contract to ber of houses necentain specific providences.	and sewer mains by -164 of the Code, proveloper of single familiter and wastewater) cost and 100% of the cost to design if the homes qualify ance further allows the 25% of the residence egin construction and essary for reimburser isions to ensure that	y a dever oviding for and design and con as affordate City to personate the project of the proje	eloper. In Jor the City ences designed to the City edicates the gn cost. The struct store able housin pay interespeen built.  3) years fros of Februa ects will fac	anuary, 20 and a development of the Ordinal meter meter meters income the development of	2001, City eloper to constructs e City in nce also ains and ess than curred by oper has inning of all 70% elopment
Obra Homes, Inc. proposes to con sanitary sewer line to serve the 102-lebe reimbursed are as follows:						
REQUIRED AUTHORIZATION:	20J	ZC156	<del></del>		<u> </u>	IDT
F&A Budget:  Auch SC	Other Authoriza	ition: آ ســــ	Other	Authorizat	ion:	
		-	1	v F. Icken, I		

**SUBJECT:** Developer Participation Contract between City of Houston and Obra Homes, Inc. for the construction of water and sanitary sewer.

Originator's Initials

Page 2 of <u>2</u>

Water

70% of construction cost (including

interest & 5% contingency):

\$79,588.06

design cost:

\$14,797.86

total:

\$94,385.92

Wastewater

70% of construction cost(including

interest & 5% contingency):

\$274,982.42

design cost:

\$51,127.67

total:

\$326,110.09

Storm Sewer (Including appropriate detention)

100% of construction cost (including

interest & 5% contingency):

N/A

design cost

N/A

total:

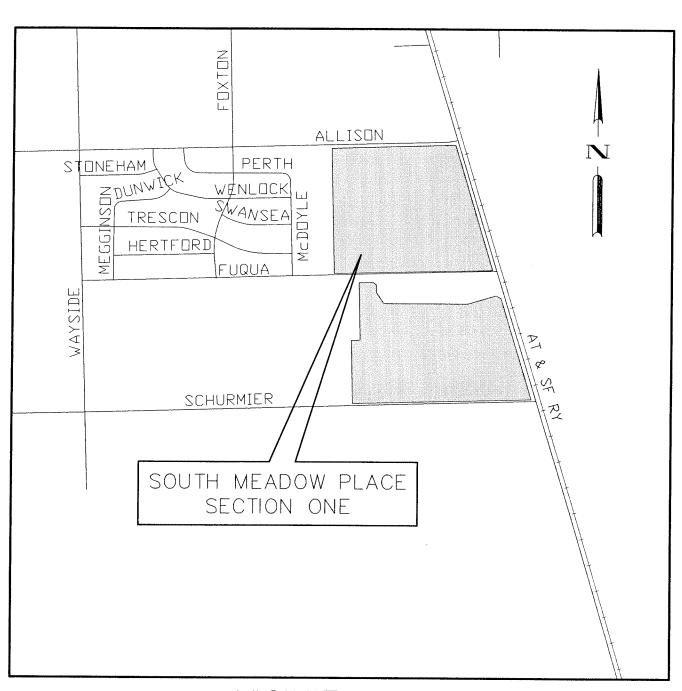
N/A

Upon approval of this agreement, the Developer will proceed with preparation of construction drawings and specifications for the project. The project will then be advertised by the Developer in accordance with state bid laws. The Department of Public Works and Engineering will inspect the construction of the mains and review the final construction cost to determine the actual amount of the City's share.

AFI:JC:MAS:tp

c: Marty Stein Craig Foster John Sakolosky

REV. 3/06



VICINITY MAP KEY MAP 574-V N.T.S.

TO: Mayor via City Secretary

#### REQUEST FOR COUNCIL ACTION

FOR COUNCIL ACTION		
City of Houston and FAFB	Page 1 of 2	Agenda-Hem #
	32	6533
Origination Date:	Agenda D	ate:
5-30-07		## 1 8 2007
		AUG 0 1 2007 AUG 1 5 2007
Date and identification of	f prior auth	orizing Council
action:		
e City and FAFB LLC. for the d 905 linear feet of sanitary se	City to pay wer line in	70% of the cost to Red Robin
Sewer System Consolidated	Construction	on Fund No. 8500
<u> </u>		
and sewer mains by a developed of the Code, providing for eloper of single family residencer and wastewater) and decost and 100% of the design of the cost to design and constitute the homes qualify as affordance further allows the City to page of the residences have begin construction and three (3) assary for reimbursement. As	loper. In Ja or the City a ences design edicates the in cost. The estruct stormable housing pay interest een built. To by years fron of Februar	anuary, 2001, City and a developer to ans and constructs are to the City in the Ordinance also a water mains and a (sell for less than costs incurred by the developer has an the beginning of the try, 2005, all 70%
	Origination Date:  5-30-07  Council District affected:  Date and identification of action:  e City and FAFB LLC. for the digost sever system Consolidated and sewer mains by a developer of single family residence and wastewater) and decost and 100% of the design of the cost to design and confit the homes qualify as affordance further allows the City to proceed the construction and three (3) as any for reimbursement. As	Origination Date: 5-30-07  Council District affected: E

FAFB LLC. proposes to construct approximately 640 linear feet of water line and 905 linear feet of sanitary sewer line to serve the 20-lot subdivision, Red Robin Square. The maximum amounts to be reimbursed are as follows:

REQUIRED AUTHORIZATION:	20JZC266	
F&A Budget:  Abul Sl	Other Authorization:	Other Authorization:

Andrew F. Icken, Deputy Director Planning & Development Services

MOT

**SUBJECT:** Developer Participation Contract between City of Houston and FAFB LLC. for the construction of water and sanitary sewer.

Originator's Initials

Page 2 of <u>2</u>

Water

70% of construction cost (including

interest & 5% contingency):

\$22,258.95

design cost:

\$3,045.30

total:

\$25,304.25

Wastewater

70% of construction cost(including

interest & 5% contingency):

\$67,414.10

design cost:

<u>\$9,257.25</u>

total:

\$76,671.35

Storm Sewer (Including appropriate detention)

100% of construction cost (including

interest & 5% contingency):

N/A

design cost

N/A

total:

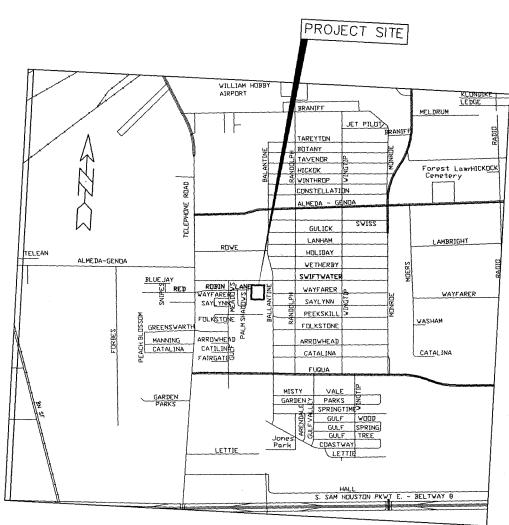
N/A

Upon approval of this agreement, the Developer will proceed with preparation of construction drawings and specifications for the project. The project will then be advertised by the Developer in accordance with state bid laws. The Department of Public Works and Engineering will inspect the construction of the mains and review the final construction cost to determine the actual amount of the City's share.

AFI:JC:MAS:tp

c: Marty Stein Craig Foster John Sakolosky

REV. 3/06



## VICINITY MAP

HARRIS COUNTY KEY MAP # 575P GIMS MAP # 5651a



MOTION NO. 2007

MOTION by Council Member Khan that the recommendation of the Finance and Administration Department, for sole source purchase of Software Maintenance and Support Services Agreement for the Information Technology Department, be adopted, and authority is hereby given to issue purchase order to Maximus, Inc., in the amount of \$80,000.00 for annual license, maintenance, and software support for the City's Fleet Management System (GEMS 2000).

Seconded by Council Member Alvarado

On 08/08/2007 the above motion was tagged by Council Member Khan.

mla

REQUEST FOR COUN	NCIL ACTION		
TO: Mayor via City Secretary			RCA# 7542
Subject: Sole Source Purchase of a Software Maintenance	and Support	Category #	Page 1 of 1 Agenda Item
Services Agreement for the Information Technology Depart	tment	5	
			33 14
FROM (Department or other point of origin):	Origination D	Date	Agenda Date
Richard Lewis	-		AUG 1 5 2007
Chief Information Officer	July 17	, 2007	VAC 0 8 5002
Information Technology	-		
DIRECTOR'S SIGNATURE Can frambed	Council Distr	ict(s) affected	
For additional information contact: <sup>l</sup>	Date and Ider	tification of p	orior authorizing
Richard Lewis Phone: (832) 393-0065	Council Actio		<u> </u>
Earl M. Lambert Phone: (832) 393-0038			
RECOMMENDATION: (Summary)		200 000 00	
Approve the Sole Source Purchase from Maximus, Inc. in the Maintenance System (GEMS2000) annual license and software.	ne amount of \$	80,000.00 1	or the City's Fleet
Maintenance System (GEMS2000) annual license and solly	ware support.		
			F & A Budget
Award Amount- \$80,000.00			_

\$80,000.00 Central Service Revolving Fund (1002)

#### **SPECIFIC EXPLANATION:**

The Information Technology Department recommends that City Council approve the sole source purchase from Maximus, Inc. in the amount of \$80,000.00 for annual license, maintenance, and software support for the City's Fleet Management System (GEMS 2000) and that authorization be given to issue a purchase order.

Maximus, Inc. is the software developer and the sole source provider for these software maintenance and support services. They have no dealer networks, distributorships, or third-party providers for software maintenance and support services.

GEMS 2000 is used to manage the City's fleet and related equipment. GEMS tracks these items from original purchase to salvage and over this life will track all vehicle work orders, maintenance and repair costs, mileage, fuel usage, location and parts inventory.

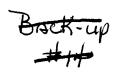
The current system is beyond end of life and requires almost daily maintenance to ensure its integrity. The IT Department is currently developing a Request for Proposal to procure a new Fleet System. The Maximus software license and support service will cover a 12-month period and will provide software updates and required software support while the City proceeds with the acquisition of a new system.

Under the terms of this agreement, the contractor will be required to provide:

- Program updates, fixes, security alerts, and critical patches
- Unlimited phone support for 12 months
- Unlimited access to support desk via e-mail for 12 months

This recommendation is made pursuant to Chapter 252, Section 252.022 (a) (7) (A) of the Texas Local Government Code for exempted procurements.

REQUIRED AUTHORIZATION NOT Other Authorization: Other Authorization:





## CITY OF HOUSTON

#### Information Technology Department

## Interoffice

Correspondence

To:

Council Members

From:

Richard F. Lewis

Chief Information Officer

VIA: Marty Stein

Date:

August 7, 2007

Subject: Response to Agenda Briefing Question

Agenda Item #14

This is in follow up to yesterday's Agenda Briefing concerning Agenda Item #14 Support and Maintenance of the City's Fleet Management System, i.e. GEMS 2000.

This system has been used for many years to manage the City's fleet operation involving over 12,000 vehicles/rolling stock. As with any system, upgrades and replacements are needed over time. During the course of FY07, at the Mayor's direction an analysis of the City's fleet was performed and a new method of funding vehicle replacements was initiated with Council's approval of the Equipment Acquisition Fund Budget for FY08.

As part of this process, the IT Department working with the Building Services Department began to review alternatives for system upgrades and/or replacements during FY07. We have decided that a request for proposal (RFP) process to be the most prudent course, as opposed to an upgrade of the current system. We anticipate that this process will require several months to receive and evaluate proposals, negotiate a contract and prepare for Council action.

During this process, it will be very important to maintain the existing system. Council approval of this item will ensure the reliability of this system as we transition to the next generation fleet management system. If you have any questions, please do not hesitate to contact me.

Sincerely,

Richard F. Lewis

Chief Information Officer

Riman Auss

REQUEST I	OR COUNCIL ACTION		
TO: Mayor via City Secretary			RCA# 7447
Subject: Reverse Auction Bids Received for Safety	Footwear for Various	Category #	Page 1 of 2 Agenda Item
Departments		4	
S07-S22322RA			134/02
FROM (Department or other point of origin):	Origination I	) Date	Agenda Date
Calvin D. Wells			AUG 1 5 2007
City Purchasing Agent	July 20	, 2007	4648246
Finance and Administration Department			MUG V -
DIRECTOR'S SIGNATURE	Council Distr	ict(s) affected	
fellung Wills	All		
For additional information contact:	Date and Idea		orior authorizing
Karen Dupont Phone: (713) 85 Desiree Heath Phone: (713) 24		n:	
Desiree Heath Phone: (713) 24  RECOMMENDATION: (Summary)	-1/22		
Approve an award to Safety Shoe Distributors, L.L	P on its low hid in an	omount not	to average #2 000 004 40
minus a commission fee (the lesser of 2% or \$20,	.r. on its low blu in an a	amount not	d reverse quetien
services required under contract with the Texas P	ocurement Center I I	C for a poi	t award amount not to
exceed \$3,882,931.46 for safety footwear for various	us departments	O., for a fier	award amount not to
			F & A Budget
Estimated Spending Authority: \$3,882,931.46			
\$2,944,926,00, Conoral Fund (4000)			
\$2,811,826.00 General Fund (1000)			
\$ 86,632.80 Fleet Management Fund (1005) \$ 43,180.00 Park Special Revenue Fund (2100)	Λ.		
\$ 103,958.40 Storm Water Utility Fund (2302)	')		
\$ 335,705.46 HAS - Revenue Fund (8001)			
\$ 501,628.80 Water & Sewer System Operating	Fund (8300)		
\$3,882,931.46	una (0000)		-
SPECIFIC EXPLANATION:			A THE RESIDENCE OF THE PARTY OF
The City Purchasing Agent recommends that Ci	v Council approve an	award to S	Safety Shoe Distributors
L.L.P. on its low bid in an amount not to exceed \$	3,902,931.46, minus a	reverse auc	tion commission fee (the
lesser of 2% or \$20,000.00) to the Texas Procure	ment Center, L.L.C., fo	r a net awa	rd amount not to exceed
\$3,882,931.46. It is further requested that author	ization be given to ma	ke purchase	es. as needed, for a 60-
month term. This award, consisting of two price li			
· · · · · · · · · · · · · · · · · · ·	sts for safety footwear;	which inclu	des, but is not limited to.
various protective and occupational shoes used t	sts for safety footwear; y the Houston Airport	which included System and	des, but is not limited to, by the Public Works &
various protective and occupational shoes used the Engineering, Police, Fire, Parks & Recreation, Fire, Parks & Recreation	sts for safety footwear; y the Houston Airport	which included System and	des, but is not limited to, by the Public Works &
various protective and occupational shoes used to Engineering, Police, Fire, Parks & Recreation, Forevertion & Entertainment Departments.	sts for safety footwear; y the Houston Airport	which included System and	des, but is not limited to, by the Public Works &

This is a price list solicitation. The best discount, which determines the low bid for a price list, is the best bid received for quantities of high-use items selected as sample pricing items based on the current needs of the Departments. The bid total for sample pricing items does not represent the total amount to be purchased; rather, this award recommendation is for the total estimated expenditures projected over the 60 month term based on the low bid submitted for the representative samples.

This project was advertised in accordance with the requirements of the State of Texas bid laws. Bids were selected using the "reverse auction" methodology, and 36 bids were received as detailed in the attached support document.

REQUIRED AUTHORIZATION

F&A Director: Other Authorization: Other Authorization:

- 1				
	Date:	Subject: Reverse Auction Bids Received for Safety Footwear for	Originator's	Page 2 of 2
	7/20/2007	Various Departments	Initials	J
		S07-S22322RA	CC	

#### **M/WBE Subcontracting:**

This bid was issued with a 3% goal for M/WBE participation. Safety Shoe Distributors, L.L.P. has designated the below-named company as its certified M/WBE subcontractor.

**COMPANY** 

**TYPE OF WORK** 

**DOLLAR AMOUNT** 

General Truck Body Mfg., Inc. General Automotive Repair

\$116,487.94

The Affirmative Action Division will monitor this award.

Item No. 2 is not being awarded.

Buyer: Casey Crossnoe

## **Estimated Spending Authority:**

DEPARTMENT	FY 08	OUT YEARS	TOTAL
POLICE	\$1,000.00	\$4,000.00	\$5,000.00
FIRE	\$475,650.00	\$1,902,600.00	\$2,378,250.00
PUBLIC WORKS & ENGINEERING	\$170,264.00	\$650,156.00	\$820,420.00
SOLID WASTE MANAGEMENT	\$33,800.00	\$133,600.00	\$167,400.00
HEALTH & HUMAN SERVICES	\$2,891.20	\$9,564.80	\$12,456.00
HOUSTON AIRPORT SYSTEM	\$67,481.09	\$268,224.37	\$335,705.46
CONVENTION & ENTERTAINMENT	\$3,000.00	\$10,000.00	\$13,000.00
PARKS & RECREATION	\$25,400.00	\$125,300.00	\$150,700.00
GRAND TOTAL	\$779,486.29	\$3,103,445.17	\$3,882,931.46

TO: Mayor via City Secretar				
SUBJECT: Ordinance authorize Bolsover Street, from Kelvin Str	zing the abandonment and sale of: (1) reet to Morningside Street; (2) a 6-foot	Category # 7	Page _1_ of _2	Agenda Item#
by 500-foot street and sidewa	lk easement along the north side of	f	1 01 2	
exchange for the conveyance to	ot by 100-foot water line easement; in the City of additional street right of way	7		
along the east side of Kelvin St	reet and the west side of Morningside	:		
angled on-street parking; and	Bolsover Street; and construction of authorize a Development Agreement			
addressing these requirements	; all located within West Houston. Parcels SY6-099A, SY6-099B, SY6-			35
099C, AY7-023A, and AY7-02	3B			43
FROM (Department or other	point of origin):	Origination Dat	e	Agenda Date
Department of Public Works and	d Engineering	8-3-		AUG 0 8 2007
DIRECTOR'S SIGNATURE:		Council District	offeeted. C	- AUG 1 5 2007
Mhen 8/3/07		Council District	arrected: C	
Michael S. Marcotte, P.E., DEE	Director	Key Map 532C	1511	
1				
For additional information co	atact:	Date and identif Council Action:	ication of pric	or authorizing
Nancy P. Collins Senior Assistant Director-Real F	<b>Phone:</b> (713) 837-0881	C.M. 2006-0956	(10/19/06)	
RECOMMENDATION: (Sum	mary) It is recommended City Councin Kelvin Street to Morningside Street;	l approve an ordinan	ce authorizing	the abandonment and
along the north side of Bolsover	Street; and, (3) a 3-foot by 100-foot v	vater line easement:	in exchange for	or a consideration of
\$1,529,146.00 plus the conveyar side of Morningside Street, from	nce to the City of additional street right Dunstan Street to Bolsover Street; and	of way along the eas	st side of Kelvi ed on-street par	n Street and the west
			or our out of pur	and the second
Development Agreement addres	sing these requirements; all located w	vithin West Houston	Addition; A.	C. Reynolds Survey.
Development Agreement addres Parcels SY6-099A, SY6-099B,	sing these requirements; all located w SY6-099C, AY7-023A, and AY7-02	vithin West Houston 3B		
Development Agreement addres	SY6-099C, AY7-023A, and AY7-02	vithin West Houston  3B	Addition; A.0  F & A Budg	
Development Agreement addres Parcels SY6-099A, SY6-099B,  Amount and Source of Funding: N/ SPECIFIC EXPLANATION:	SY6-099C, AY7-023A, and AY7-02 A	3B	F & A Budg	et:
Development Agreement addres Parcels SY6-099A, SY6-099B,  Amount and Source of Funding: N/ SPECIFIC EXPLANATION: By Council Motion 2006-0956, Council was deleted from the transaction.	SY6-099C, AY7-023A, and AY7-02  A  City Council authorized the subject tranaction. Lamesa Village, Limited, a Tex	saction. Thereafter, as limited partnersh	F & A Budg	et:  ng the reconstruction llage Holdings LLC
Development Agreement addres Parcels SY6-099A, SY6-099B,  Amount and Source of Funding: N/ SPECIFIC EXPLANATION: By Council Motion 2006-0956, Council Motion 2006-0956, Council Was deleted from the transation (Julie S. Tysor, Manager), Generation	SY6-099C, AY7-023A, and AY7-02  A  City Council authorized the subject tranaction. Lamesa Village, Limited, a Texal Partner], the property owner, plans to	saction. Thereafter, as limited partnersh combine the proper	F & A Budg  tem #7 regardi ip [Lamesa Vi y being abando	et:  ng the reconstruction llage Holdings, LLC oned and sold with its
Amount and Source of Funding:  N/  SPECIFIC EXPLANATION: By Council Motion 2006-0956, C study was deleted from the transa (Julie S. Tysor, Manager), General abutting property for future commut, and 5 of the council motion will	SY6-099C, AY7-023A, and AY7-02  A  City Council authorized the subject tranuction. Lamesa Village, Limited, a Texal Partner], the property owner, plans to nercial and mid-rise residential develop 1 be completed after City Council pass	saction. Thereafter, it is as limited partnersh combine the proper oment. As the construction of the const	F & A Budg  Item #7 regardi ip [Lamesa Vi y being abando uction requirer nesa Village, L	et:  Ing the reconstruction llage Holdings, LLC oned and sold with its ments in items 1, 2, 3, imited has submitted
Development Agreement addres Parcels SY6-099A, SY6-099B,  Amount and Source of Funding: N/  SPECIFIC EXPLANATION: By Council Motion 2006-0956, C study was deleted from the transa (Julie S. Tysor, Manager), General abutting property for future community 4, and 5 of the council motion will to the City two letters of credit (L.)	SY6-099C, AY7-023A, and AY7-02  (A  City Council authorized the subject transaction. Lamesa Village, Limited, a Texal Partner], the property owner, plans to nercial and mid-rise residential develop 1 be completed after City Council passion (CC) to cover the estimated construction	saction. Thereafter, it is as limited partnersh combine the proper oment. As the construction to the costs. Construction costs. Construction	F & A Budg  Item #7 regardi ip [Lamesa Vi y being abando uction requirer nesa Village, L n items associa	et:  Ing the reconstruction llage Holdings, LLC oned and sold with its ments in items 1, 2, 3, imited has submitted ated with the LOC in
Development Agreement addres Parcels SY6-099A, SY6-099B,  Amount and Source of Funding: N/  SPECIFIC EXPLANATION: By Council Motion 2006-0956, C study was deleted from the transa (Julie S. Tysor, Manager), Generabutting property for future comm 4, and 5 of the council motion will to the City two letters of credit (L the amount of \$55,315.00 for ite Construction items associated will construction items associated will construction items.	Exto-099C, AY7-023A, and AY7-02  A  City Council authorized the subject transaction. Lamesa Village, Limited, a Texal Partner], the property owner, plans to nercial and mid-rise residential develop 1 be completed after City Council passo OC) to cover the estimated constructions 2 and 3 must be completed within the LOC in the amount of \$86,052.	saction. Thereafter, it is as limited partnersh combine the proper oment. As the construction to the costs. Construction twelve months of the costs.	F & A Budg  Item #7 regardi ip [Lamesa Vi y being abando uction requirer nesa Village, L n items associa he effective da	et:  Ing the reconstruction llage Holdings, LLC oned and sold with its ments in items 1, 2, 3, imited has submitted ated with the LOC in the of the ordinance.
Development Agreement addres Parcels SY6-099A, SY6-099B,  Amount and Source of Funding: N/  SPECIFIC EXPLANATION: By Council Motion 2006-0956, C study was deleted from the transa (Julie S. Tysor, Manager), Generabutting property for future comm 4, and 5 of the council motion will to the City two letters of credit (L the amount of \$55,315.00 for ite Construction items associated will years of the effective date of the	Exto-099C, AY7-023A, and AY7-02  A  City Council authorized the subject transaction. Lamesa Village, Limited, a Texal Partner], the property owner, plans to nercial and mid-rise residential develop 1 be completed after City Council passo OC) to cover the estimated constructions 2 and 3 must be completed within the LOC in the amount of \$86,052. ordinance.	saction. Thereafter, it is a limited partnersh o combine the proper oment. As the construction to the construction twelve months of the construction to the construction of the construction to the construction of the construction to the construction of the constructi	F & A Budg  Item #7 regardi ip [Lamesa Vi y being abando uction requirer nesa Village, L n items associa he effective da d 5 must be co	ng the reconstruction llage Holdings, LLC oned and sold with its ments in items 1, 2, 3, imited has submitted ated with the LOC in ate of the ordinance. Ompleted within five
Development Agreement addres Parcels SY6-099A, SY6-099B,  Amount and Source of Funding: N/  SPECIFIC EXPLANATION: By Council Motion 2006-0956, C study was deleted from the transa (Julie S. Tysor, Manager), Generabutting property for future comm 4, and 5 of the council motion will to the City two letters of credit (L the amount of \$55,315.00 for ite Construction items associated will years of the effective date of the In addition to the foregoing the construction items associated will be addition to the foregoing the construction items associated will be addition to the foregoing the construction items associated will be addition to the foregoing the construction items associated will be addition to the foregoing the construction items associated will be addition to the foregoing the construction items associated will be additionable to the foregoing the construction items associated will be additionable to the foregoing the construction items associated will be additionable to the foregoing the construction items associated will be added to the foregoing the construction items associated will be added to the foregoing the construction items associated will be added to the foregoing the construction items associated will be added to the foregoing the construction items associated will be added to the foregoing the construction items as a social beautiful before the foregoing the construction items as a social beautiful beau	Exto-099C, AY7-023A, and AY7-02  A  City Council authorized the subject transaction. Lamesa Village, Limited, a Texal Partner], the property owner, plans to nercial and mid-rise residential develop I be completed after City Council passo OC) to cover the estimated constructions 2 and 3 must be completed within the LOC in the amount of \$86,052. ordinance.	saction. Thereafter, it as limited partnersh to combine the proper oment. As the construction to the construction to the construction to the construction to the construction of the construction to the construction of the const	F & A Budg  Item #7 regardi ip [Lamesa Vi y being abando uction requirer nesa Village, L n items associa he effective da d 5 must be co	ng the reconstruction llage Holdings, LLC oned and sold with its ments in items 1, 2, 3, imited has submitted ated with the LOC in ate of the ordinance. Ompleted within five
Development Agreement addres Parcels SY6-099A, SY6-099B,  Amount and Source of Funding: N/  SPECIFIC EXPLANATION: By Council Motion 2006-0956, C study was deleted from the transa (Julie S. Tysor, Manager), General abutting property for future community 4, and 5 of the council motion will to the City two letters of credit (Lethe amount of \$55,315.00 for ite Construction items associated with years of the effective date of the line addition to the foregoing the corrededication of Bolsover Street to as substantially presented to the construction items.	Eity Council authorized the subject transaction. Lamesa Village, Limited, a Texal Partner], the property owner, plans to mercial and mid-rise residential develop 1 be completed after City Council passo OC) to cover the estimated constructions 2 and 3 must be completed within the LOC in the amount of \$86,052. ordinance.  Souncil motion requires the fulfillment of the City in the event the developer's prommunity and (2) the developer's agree.	saction. Thereafter, as limited partnersh ocombine the proper oment. As the construction twelve months of the construction twelve months of the construction of the co	F & A Budg  Item #7 regardi ip [Lamesa Vi y being abando uction requirer nesa Village, L n items associa he effective da d 5 must be co ments includin d within a pres ortionate share	et:  Ing the reconstruction llage Holdings, LLC oned and sold with its ments in items 1, 2, 3, imited has submitted ated with the LOC in the of the ordinance. In ordinance, ompleted within five the cost to install the cost to install
Development Agreement addres Parcels SY6-099A, SY6-099B,  Amount and Source of Funding: N/  SPECIFIC EXPLANATION: By Council Motion 2006-0956, C study was deleted from the transa (Julie S. Tysor, Manager), General abutting property for future commed, and 5 of the council motion will to the City two letters of credit (Lethe amount of \$55,315.00 for ite Construction items associated with years of the effective date of the line addition to the foregoing the corrededication of Bolsover Street to as substantially presented to the catraffic signal at the intersection of the system.	Eity Council authorized the subject transaction. Lamesa Village, Limited, a Texal Partner], the property owner, plans to mercial and mid-rise residential develop 1 be completed after City Council passo OC) to cover the estimated constructions 2 and 3 must be completed within the LOC in the amount of \$86,052. ordinance.  Souncil motion requires the fulfillment of the City in the event the developer's promunity and (2) the developer's agree of Rice Boulevard and Morningside Str	saction. Thereafter, as limited partnersh ocombine the proper oment. As the construction twelve months of the construction twelve months of the construction of the co	F & A Budg  Item #7 regardi ip [Lamesa Vi y being abando uction requirer nesa Village, L n items associa he effective da d 5 must be co ments includin d within a pres ortionate share nditions in the	et:  Ing the reconstruction llage Holdings, LLC oned and sold with its ments in items 1, 2, 3, imited has submitted ated with the LOC in ate of the ordinance. Impleted within five the control of time to of the cost to install area change and such
Development Agreement addres Parcels SY6-099A, SY6-099B,  Amount and Source of Funding: N/  SPECIFIC EXPLANATION: By Council Motion 2006-0956, Counc	Eity Council authorized the subject transaction. Lamesa Village, Limited, a Texal Partner], the property owner, plans to nercial and mid-rise residential develop 1 be completed after City Council passo OC) to cover the estimated constructions 2 and 3 must be completed within the LOC in the amount of \$86,052. ordinance.  Souncil motion requires the fulfillment of the City in the event the developer's promunity and (2) the developer's agree of Rice Boulevard and Morningside Straffic signal during the five years follon the final approval of the contract, specific signal during the five years follong the final approval of the contract, specific signal during the five years follong the final approval of the contract, specific signal during the five years follong the final approval of the contract, specific signal during the five years follong the final approval of the contract, specific signal during the five years follong the final approval of the contract, specific signal during the five years follong the final approval of the contract, specific signal during the five years follong the final approval of the contract, specific signal during the five years follong the final approval of the contract, specific signal during the five years follong the final approval of the contract, specific signal during the five years follong the first transaction that the first transaction that the first transaction that the first transaction transaction that the first transaction transactio	saction. Thereafter, as limited partnersh ocombine the proper oment. As the construction twelve months of the construction twelve months of the construction of the co	F & A Budg  Item #7 regardi ip [Lamesa Vi y being abando uction requirer nesa Village, L n items associa he effective da d 5 must be co ments includin d within a pres ortionate share ditions in the a his transaction, use of the aba	et:  Ing the reconstruction llage Holdings, LLC oned and sold with its ments in items 1, 2, 3, imited has submitted ated with the LOC in ate of the ordinance. In ordinate of the ordinance of the cost to install area change and such area change and such ordinance on the council motion indoned parcel. The
Development Agreement addres Parcels SY6-099A, SY6-099B,  Amount and Source of Funding: N/  SPECIFIC EXPLANATION: By Council Motion 2006-0956, Counc	Eity Council authorized the subject transaction. Lamesa Village, Limited, a Texal Partner], the property owner, plans to nercial and mid-rise residential develop 1 be completed after City Council passo (OC) to cover the estimated constructions 2 and 3 must be completed within the LOC in the amount of \$86,052. ordinance.  Souncil motion requires the fulfillment of the City in the event the developer's promunity and (2) the developer's agree of Rice Boulevard and Morningside Straffic signal during the five years follow the final approval of the contract, sprong other things, a multi-level residen	saction. Thereafter, as limited partnersh ocombine the proper oment. As the construction twelve months of the construction twelve months of the construction of the co	F & A Budg  Item #7 regardi ip [Lamesa Vi y being abando uction requirer nesa Village, L n items associa he effective da d 5 must be co ments includin d within a pres ortionate share ditions in the a his transaction. use of the aba to exceed sever	et:  Ing the reconstruction llage Holdings, LLC oned and sold with its ments in items 1, 2, 3, imited has submitted ated with the LOC in ate of the ordinance. In ordinate of the ordinance ompleted within five e of the cost to install area change and such area change and such ordinance. The nlevels with a public on the property of the cost to install area change and such ordinance ordinance.
Development Agreement addres Parcels SY6-099A, SY6-099B,  Amount and Source of Funding: N/SPECIFIC EXPLANATION: By Council Motion 2006-0956, Council	Eity Council authorized the subject transaction. Lamesa Village, Limited, a Texal Partner], the property owner, plans to hercial and mid-rise residential develop. I be completed after City Council passo OC) to cover the estimated constructions 2 and 3 must be completed within the LOC in the amount of \$86,052. For dinance.  Souncil motion requires the fulfillment of the City in the event the developer's prommunity and (2) the developer's agree of Rice Boulevard and Morningside Straffic signal during the five years follon the final approval of the contract, spring other things, a multi-level resident the portion of Bolsover Street being and 21 additional on-street angled parking	saction. Thereafter, as limited partnersh combine the proper oment. As the construction twelve months of the construction twelve months of the construction of the con	F & A Budg  Item #7 regardi ip [Lamesa Vi y being abando uction requirer nesa Village, L n items associa he effective da d 5 must be co ments includin d within a pres ortionate share aditions in the a his transaction use of the aba to exceed seven 19 on-street an a Drive, or in s	et:  Ing the reconstruction llage Holdings, LLC oned and sold with its ments in items 1, 2, 3, imited has submitted ated with the LOC in ate of the ordinance. In ordinate of the ordinance of the cost to install area change and such area change and such the council motion indoned parcel. The in levels with a public gled surface parking such numbers as are
Development Agreement addres Parcels SY6-099A, SY6-099B,  Amount and Source of Funding: N/SPECIFIC EXPLANATION: By Council Motion 2006-0956, Council	Eity Council authorized the subject transaction. Lamesa Village, Limited, a Texal Partner], the property owner, plans to hercial and mid-rise residential develop 1 be completed after City Council passion. The completed after City Council passion 2 and 3 must be completed within the LOC in the amount of \$86,052. For dinance.  Souncil motion requires the fulfillment of the City in the event the developer's prommunity and (2) the developer's agree of Rice Boulevard and Morningside Straffic signal during the five years follon the final approval of the contract, spring other things, a multi-level resident the portion of Bolsover Street being a decrease and regulations at the time the parking of the time the particular transactions.	saction. Thereafter, it is as limited partnersh to combine the proper oment. As the construction twelve months of the construction twelve months of the construction o	F & A Budg  Item #7 regardi ip [Lamesa Vi y being abando uction requirer nesa Village, L n items associa he effective da d 5 must be co ments includin d within a pres ortionate share aditions in the a his transaction use of the aba to exceed seven 19 on-street an i Drive, or in s tructed. The at	et:  Ing the reconstruction llage Holdings, LLC oned and sold with its ments in items 1, 2, 3, imited has submitted ated with the LOC in ate of the ordinance. In ordinate of the ordinance ompleted within five of the cost to install area change and such area change and such the council motion indoned parcel. The in levels with a public gled surface parking such numbers as are tached Development.
Development Agreement addres Parcels SY6-099A, SY6-099B,  Amount and Source of Funding: N/SPECIFIC EXPLANATION: By Council Motion 2006-0956, Council	Eity Council authorized the subject transaction. Lamesa Village, Limited, a Texal Partner], the property owner, plans to hercial and mid-rise residential develop. I be completed after City Council passo OC) to cover the estimated constructions 2 and 3 must be completed within the LOC in the amount of \$86,052. For dinance.  Souncil motion requires the fulfillment of the City in the event the developer's promunity and (2) the developer's agree of Rice Boulevard and Morningside Straffic signal during the five years follow the final approval of the contract, spring other things, a multi-level resident the portion of Bolsover Street being and 21 additional on-street angled parking odes and regulations at the time the parengening requirements. It is therefore recovered the subject to the subject to the parengening requirements. It is therefore recovered the subject to t	saction. Thereafter, it is as limited partnersh to combine the proper oment. As the construction twelve months of the construction twelve months of the construction o	F & A Budg  Item #7 regardi ip [Lamesa Vi y being abando uction requirer nesa Village, L n items associa he effective da d 5 must be co ments includin d within a pres ortionate share aditions in the a his transaction use of the aba to exceed seven 19 on-street an i Drive, or in s tructed. The at	et:  Ing the reconstruction llage Holdings, LLC oned and sold with its ments in items 1, 2, 3, imited has submitted ated with the LOC in ate of the ordinance. In ordinate of the ordinance ompleted within five of the cost to install area change and such area change and such the council motion indoned parcel. The in levels with a public gled surface parking such numbers as are tached Development.
Development Agreement addres Parcels SY6-099A, SY6-099B,  Amount and Source of Funding: N/SPECIFIC EXPLANATION: By Council Motion 2006-0956, Council Motion 4, and 5 of the council motion will to the City two letters of credit (Louncil Motion 10 the City two letters of credit (Louncil Motion 10 the Construction items associated with years of the effective date of the In addition to the foregoing the council motion of Bolsover Street to as substantially presented to the council at the intersection of change warrants installation of a talso provides that council will, of developer's project consists of, and pedestrian plaza on all or a part of spaces on Morningside Drive and permitted under applicable City consists addresses all of the foregoing the council will, of the foregoing the council will, of the spaces on Morningside Drive and permitted under applicable City consists of the foregoing the council will, of the foregoing the council will, of the spaces on Morningside Drive and permitted under applicable City consists of the foregoing the council will, of the foregoing the council will, of the foregoing the council will will be consistent to the council wi	Eity Council authorized the subject transection. Lamesa Village, Limited, a Texal Partner], the property owner, plans to all Partner], the property owner and to complete after City Council passo OC) to cover the estimated construction and 3 must be completed within the LOC in the amount of \$86,052. For a condinance.  Souncil motion requires the fulfillment of the City in the event the developer's proper face Boulevard and Morningside Straffic signal during the five years follow the final approval of the contract, spring other things, a multi-level resident the portion of Bolsover Street being a decrease and regulations at the time the partner going requirements. It is therefore receive Development Agreement.	saction. Thereafter, I cas limited partnersh combine the proper of ment. As the construction twelve months of the construction twelve months of the construction of th	Tem #7 regarditip [Lamesa Vily being abandouction requirernesa Village, Lonitems associated for the effective day of the effective day the effective day in	et:  Ing the reconstruction llage Holdings, LLC oned and sold with its ments in items 1, 2, 3, imited has submitted ated with the LOC in ate of the ordinance. In ordinate of the ordinance ompleted within five of the cost to install area change and such area change and such the council motion indoned parcel. The in levels with a public gled surface parking such numbers as are tached Development.
Development Agreement addres Parcels SY6-099A, SY6-099B,  Amount and Source of Funding: N/SPECIFIC EXPLANATION: By Council Motion 2006-0956, Council Motion 2006-0956, Council Motion 2006-0956, Council Motion 2006-0956, Council Motion (Julie S. Tysor, Manager), General abutting property for future commediated to the City two letters of credit (Letthe amount of \$55,315.00 for ite Construction items associated with years of the effective date of the In addition to the foregoing the construction of Bolsover Street to as substantially presented to the catraffic signal at the intersection of change warrants installation of a talso provides that council will, of developer's project consists of, an pedestrian plaza on all or a part of spaces on Morningside Drive an permitted under applicable City can be desired addresses all of the form and the City Secretary to attest the space of the council will and the City Secretary to attest the space of the council will are permitted under applicable City can be desired addresses all of the form and the City Secretary to attest the council will and the City Secretary to attest the council will and the City Secretary to attest the council will and the City Secretary to attest the council will and the City Secretary to attest the council will and the City Secretary to attest the council will and the City Secretary to attest the council will and the City Secretary to attest the council will and the City Secretary to attest the council will and the City Secretary to attest the council will and the City Secretary to attest the council will and the City Secretary to attest the council will and the City Secretary to attest the council will and the city Secretary to attest the council will and the city Secretary to attest the council will and the city Secretary to attest the council will and the city Secretary to attest the council will and the city Secretary to attest the city Secretary to attest the city of the ci	City Council authorized the subject transection. Lamesa Village, Limited, a Texal Partner], the property owner, plans to the completed after City Council passes OC) to cover the estimated constructions 2 and 3 must be completed within the LOC in the amount of \$86,052. ordinance.  Souncil motion requires the fulfillment of the City in the event the developer's promunity and (2) the developer's agree of Rice Boulevard and Morningside Straffic signal during the five years follon the final approval of the contract, spring other things, a multi-level resident the portion of Bolsover Street being and 21 additional on-street angled parking odes and regulations at the time the parregoing requirements. It is therefore receive Development Agreement.	saction. Thereafter, I cas limited partnersh combine the proper of ment. As the construction twelve months of the construction twelve months of the construction of th	tem #7 regardi ip [Lamesa Vi y being abando uction requirer nesa Village, L n items associa he effective dad 5 must be comments including d within a presortionate share additions in the abatto exceed several Drive, or in structed. The attraction authorize to CUIC	ng the reconstruction llage Holdings, LLC oned and sold with its ments in items 1, 2, 3, imited has submitted ated with the LOC in ate of the ordinance. It is of the confidence of the cost to install area change and such a public gled surface parking such numbers as are tached Development the Mayor to execute
Development Agreement addres Parcels SY6-099A, SY6-099B,  Amount and Source of Funding: N/SPECIFIC EXPLANATION: By Council Motion 2006-0956, Council	City Council authorized the subject transection. Lamesa Village, Limited, a Texal Partner], the property owner, plans to mercial and mid-rise residential develop. I be completed after City Council passo OC) to cover the estimated constructions 2 and 3 must be completed within the LOC in the amount of \$86,052. ordinance.  Souncil motion requires the fulfillment of the City in the event the developer's promunity and (2) the developer's agree of Rice Boulevard and Morningside Straffic signal during the five years follon the final approval of the contract, spring other things, a multi-level resident the portion of Bolsover Street being and 21 additional on-street angled parking design requirements. It is therefore receive Development Agreement.  REQUIRED AUTHORIZ	saction. Thereafter, it is limited partnersh to combine the proper oment. As the construction to the construction to the construction to the construction of the const	tem #7 regardi ip [Lamesa Vi y being abando uction requirer nesa Village, L n items associa he effective dad 5 must be comments including d within a presortionate share aditions in the abatto exceed several Drive, or in structed. The attraction authorize in CUIC	ng the reconstruction llage Holdings, LLC oned and sold with LC oned and sold with its ments in items 1, 2, 3, imited has submitted ated with the LOC in ate of the ordinance. It is of the ordinance of the cost to install area change and such a public gled surface parking such numbers as are tached Development the Mayor to execute

Date:	Subject: Ordinance authorizing the abandonment and sale of: (1) Bolsover Street, from Kelvin Street to Morningside Street; (2) a 6-foot-by 500-foot street and sidewalk easement along the north side of Bolsover Street; and, (3) a 3-foot by 100-foot water line easement; in exchange for the conveyance to the City of additional street right of way along the east side of Kelvin Street and the west side of Morningside Street, from Dunstan Street to Bolsover Street; and construction of angled on-street parking; and authorize a Development Agreement addressing these requirements; all located within West Houston Addition; A.C. Reynolds Survey. Parcels SY6-099A, SY6-099B, SY6-099C, AY7-023A, and AY7-023B	Originator's Initials	Page 2 of 2
-------	---------------------------------------------------------------------------------------------------------------------------------------------------------------------------------------------------------------------------------------------------------------------------------------------------------------------------------------------------------------------------------------------------------------------------------------------------------------------------------------------------------------------------------------------------------------------------------------------------------------------------------------------------------------------------------------------------------------------------------	--------------------------	-------------

Lamesa Village, Limited has complied with the council motion requirements, has accepted the City's offer, and has rendered payment in full. The City's offer was based upon the highest value established by independent appraisals received by the City.

The City will abandon and sell to Lamesa Village, Limited:

Parcel SY6-099A

25,000-square-foot portion of Bolsover Street

\$1,550,806.00

Parcel SY6-099B

3,000-square-foot street and sidewalk easement

\$180,000.00

Parcel SY6-99C

300-square-foot water line easement

\$9,000.00

TOTAL ABANDONMENTS

\$1,739,806.00

In exchange, Lamesa Village, Limited will pay

Cash

\$1,529,146.00

Plus convey to the City:

Parcel AY7-023A

2,200-square-foot right of way

\$132,000.00

Parcel AY7-023B

1,311-square-foot right of way

\$78,660.00

#### TOTAL CASH AND CONVEYANCE

\$1,739,806.00

Therefore, it is recommended City Council approve an ordinance authorizing the abandonment and sale of: (1) Bolsover Street, from Kelvin Street to Morningside Street; (2) a 6-foot-by 500-foot street and sidewalk easement along the north side of Bolsover Street; and, (3) a 3-foot by 100-foot water line easement; in exchange for a consideration of \$1,529,146.00 plus the conveyance to the City of additional street right of way along the east side of Kelvin Street and the west side of Morningside Street, from Dunstan Street to Bolsover Street; and construction of angled on-street parking; all located within West Houston Addition; A.C. Reynolds Survey. It is also recommended City Council authorize the Mayor to execute and the City Secretary to attest the Development Agreement. The proceeds associated with the street parcels (\$1,520,146.00) will be deposited in the Limited Use Roadway & Mobility Capital Fund (Fund 4034) and will be used for project(s) specifically targeting the area surrounding the abandoned portion of Bolsover Street, i.e. Morningside Street improvements. The proceeds associated with the water line parcel (\$9,000.00) will be deposited into the W & S System Operating Fund (Fund 8300).

MSM:NPC:psm

c: Raymond D. Chong, P.E., PTOE Daniel W. Krueger, P.E. Reid K. Mrsny, P.E. Marty Stein Jeff Taylor MOTION by Council Member Khan that the recommendation of the Director of the Department of Public Works and Engineering, reviewed and approved by the Joint Referral Committee, on request from D. Reed Phillips of R. G. Miller Engineers, Inc., 12121 Wickchester Lane, Suite 200, Houston, Texas 77079, on behalf of Lamesa Village, Ltd., for the abandonment and sale of: (1) Bolsover Street and a 6-foot-wide sidewalk and street easement, from ±180.1 feet east of Kelvin Street to a point ±179.3 feet west of Morningside Street; and (2) a 3-foot by 100-foot water line easement; all located within West Houston Addition, A.C. Reynolds Survey, Parcels SY6-099A, SY6-099B, SY6-099C, AY7-023A and AY7-023B, be adopted as follows:

- 1. The City abandon and sell: (1) Bolsover Street, from Kelvin Street to Morningside Street, (2) a 6-foot-by 500-foot street and sidewalk easement along the north side of Bolsover Street, and (3) a 3-foot by 100-foot water line easement, in exchange for the conveyance to the City of additional street right of way along the east side of Kelvin Street and the west side of Morningside Street, from Dunstan Street to Bolsover Street, and construction of angled on-street parking, all located within West Houston Addition, A.C. Reynolds Survey. The City will require a reversion of Bolsover Street, or other legally binding assurance, to ensure that the project is developed within a prescribed period as substantially presented to the community;
- 2. The applicant be required to: (a) cut, plug, and abandon the 8-inch water line within Bolsover Street and (b) relocate the existing storm sewer inlets in Bolsover Street into Morningside Street, all at no cost to the City and under the proper permits, and pay the depreciated value of the water line being abandoned;
- The applicant be required to eliminate the appearance of the public street at the intersections of Bolsover Street and Kelvin Street and Bolsover Street and Morningside Street;

- 4. The applicant be required to install left turn bays in the existing City right of way at the north/south approaches along Kelvin Street and Morningside Street at their intersection with Rice Boulevard and implement all other mitigation measures contained in the August 18, 2006 traffic study performed by Traffic Engineers, Inc. The applicant must perform all work under the proper permits and at no cost to the City;
- The applicant be required to construct a minimum 4-foot-wide sidewalk along Kelvin Street and Morningside Street, from Bolsover Street and Dunstan Street in compliance with the Americans with Disabilities Act requirements;
- 6. The applicant be required to provide a Letter of Credit or other legally binding assurance to the City, for a five-year period effective upon the physical closure of Bolsover Street, that the applicant will pay the proportionate share of the cost to install a traffic signal in the event traffic conditions in the area change and such change warrants installation of a traffic signal at Rice Boulevard and Morningside Street as determined by the City Traffic Engineer;
- 7. The applicant, in conjunction with the City of Houston, be required to hire a consultant to conduct a reconstruction study recommending several reconstruction alternatives along Morningside Street, from Rice Boulevard to Sunset Street, and for which the applicant will receive a partial offset against the street abandonment cost in consideration for conducting the study for recommendations associated with various public improvements the study may suggest;
- 8. The applicant be required to obtain a letter of no objection from each of the privately owned utility companies for the street and the street and sidewalk easement being abandoned and sold;
- 9. The applicant be required to furnish the Department of Public Works and Engineering with a durable, reproducible (Mylar) survey plat and field notes of the affected property;
- 10. The Legal Department be authorized to prepare the necessary transaction documents; and
- 11. Mr. Travis Cooper and Ms. Vannessa Hendrickson, independent real estate appraisers, are hereby appointed to establish the value, inasmuch as the value of the property interests is expected to exceed \$25,000.00.

Seconded by Council Member Alvarado

Council Member Clutterbuck moved to amend the above motion to provide that Council will, on the final approval of the contract, specify the approved use of the abandoned parcel.

Seconded by Council Member Lawrence

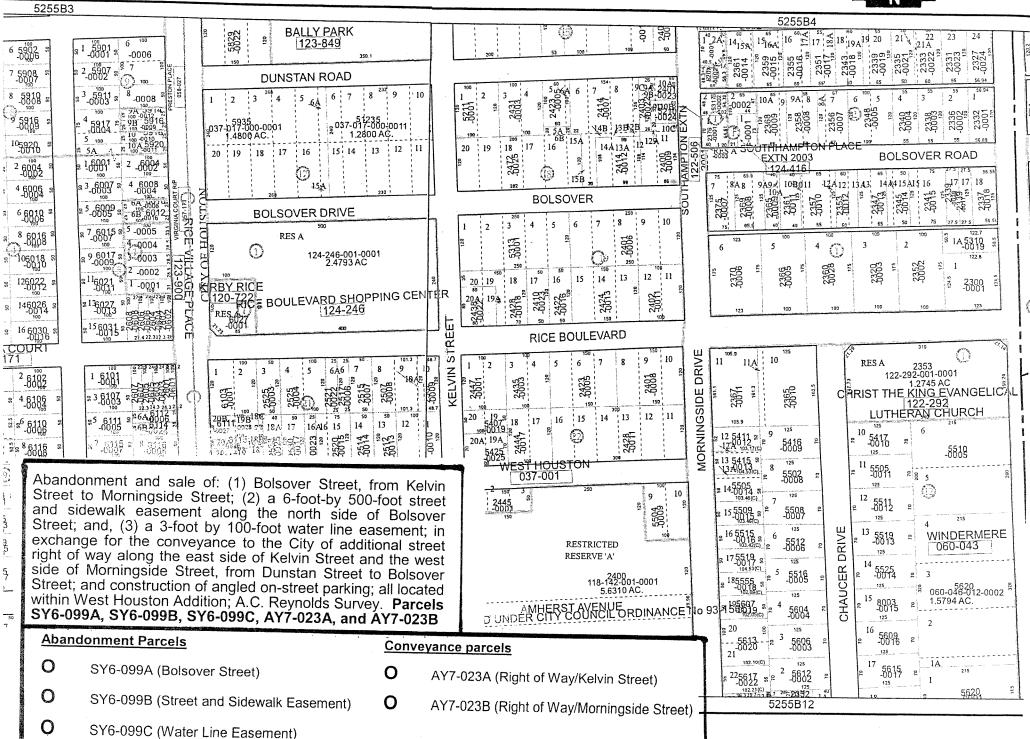
VOTE ON MOTION TO AMEND:
Mayor White, Council Members Lawrence, Clutterbuck,
Edwards, Wiseman, Khan, Holm, Garcia, Brown, Lovell,
Green and Berry voting aye
Nays none
Council Members Johnson, Alvarado and Sekula-Gibbs
absent
MOTION TO AMEND CARRIED

VOTE ON MAIN MOTION AS AMENDED:
Mayor White, Council Members Lawrence, Clutterbuck,
Edwards, Wiseman, Khan, Holm, Garcia, Brown, Lovell,
Green and Berry voting aye
Nays none
Council Members Johnson, Alvarado and Sekula-Gibbs
absent
MAIN MOTION AS AMENDED CARRIED

PASSED AND ADOPTED this 18th day of October, 2006.

Pursuant to Article VI, Section 6 of the City Charter, the effective date of the foregoing motion is October 24, 2006.

matusell City Secretary



	TO: Mayor via City Secretary REQU	IEST FOR COUNC	L ACTION				
	SUBJECT: Purchase Agreement between the (Buyer) and the City of Houston (Seller) for the Street, being an aggregate of 6.7212 acres of foot wide easement for ingress and egress.	e property at 3550 \	Nest Dallas		Page 1 of	Agen.	da Item
	FROM (Department or other point of origin General Services Department						
Y.	DIRECTOR'S SIGNATURE:	Jergales	Council Dist	rict affected:	D	AUG 1	5 2007
For additional information contact:  Jacquelyn L. Nisby 713-247-1814  Date and identification of prior authorizing Counc action: Ord. #63-1688, 11/5/63; Ord. #64-0101, 1/21/64; Ord. #64-1029, 6/10/64; Ord. #72-1527, 8/24/72; Ord. #96-0414, 5/1/96					4;		
	<b>RECOMMENDATION:</b> Approve and authorize a Purchase Agreement between the Foundation for the Retarded (Buyer) and the City of Houston (Seller) for 6.7212 acres of land, more or less, and a 30-foot wide easement for ingress and egress located at 3550 West Dallas Street for a purchase price of \$6,000,000.00.						
	Amount and Source Of Funding: Revenue:	: \$6,000,000.00		F&A Budget			
	SPECIFIC EXPLANATION: The City propose Center Serving Persons with Mental Retardation Retarded, a Texas non-profit corporation (the	on (the "Center") to t	ne Center's sup	porting organiz	ation, the		
	This tract is the subject of a number of leases and amendments between the City and the Center: one, covering .72 acres, is an expired \$1 per year lease under which the Center has a "first and preferential right" upon expiration; a second, covering acre, is a 30-year \$1 per year lease which expires in 2026; a third, covering 5 acres, is a 99-year \$1 per year lease which expires in 2062. This sale will settle certain disputes between the City and the Center regarding the validity and enforceability of these leases and the Center's right to occupy the property.					overing 1 se which	
	This sale is in consideration of the execution of a promissory note in the amount of \$6,000,000.00 to the City by the Foundation, as well as for the Foundation's promise to formulate a capital improvements program for the development and possible expansion of the property. The Center agrees to provide services to the mentally retarded and to manage and operate facilities on the property in connection therewith. Payments on the note are not due for three years. After three years, interest only at 5% is due, and at the end of 15 years all principal and interest will be due. The property will be deed restricted to providing services to the mentally retarded for three years after closing. In the event the Foundation sells the property, the Foundation must use the net proceeds to provide services to the mentally retarded for ten years after closing. The Foundation waives all claims against the City, including environmental claims, and agrees to indemnify the City from losses resulting from the Foundation's or the Center's negligence in operating the property after closing.					nent and lage and ter three be deed sells the closing.	
	This sale is in accordance with Section 272.00° to sell land to an independent foundation for d specifically authorizes cities to support mental	levelopment, and w	ith Article 9, Se	ection 13 of the	Texas C	onstitutio	n, which
	Therefore, the General Services Department recommends that City Council approve and authorize a Purchase Agreement with the Foundation for 6.7212 acres of land, more or less, and a 30-foot wide easement for ingress and egress located at 3550 West Dallas Street for a purchase price of \$6,000,000.00.						
	The proceeds of this sale will be deposited in the General Fund.						
	IZD:BC:JLN:ddc xc: Marty Stein, Jacquelyn L. Nisby, Anna Ru	ussell		· Ť			
		REQUIRED AUT	<b>HORIZATION</b>		· GCL	JIC ID# 2	5 BC 03
	General Services Department:  Oth  Forest R. Christy, Jr.  Director, Real Estate Division	ner Authorization:		Other Autho	rization:		

#### To: Mayor via City Secretary

#### REQUEST FOR COUNCIL ACTION

10. mayor via only occidenty	NEGOLOTTON COON	JIL ACTIO	IA			
SUBJECT: Ordinance approving and authorizing the creation of the Contractor Responsibility Fund, pursuant to Ordinance 2007-534 and Executive Order 1-7, regarding health benefits for employees of City contractors and bidders on certain City contracts  Category  Agerida Item 137						
FROM (Department or other point of Health and Environmental Policy	f origin): Mayor's Office of	Originati July 3	on Date: 1, 2007	Agenda Date: /AUG 0 8 2007		
DIRECTOR'S SIGNATURE: Elena	Marks Alna Neagles/168	Council I	District affe	cted: AUG 1 5 2007		
For additional information contact: Phone:	Phyllis Epps – 713.247.2852 Velma Laws – 713.837.9015	Date and Council a	action:	on of prior authorizing		
RECOMMENDATION: (Summary)	Adopt ordinance to create the Co collection and disbursement of fun	ontractor R ds collecte	esponsibility d through the	Fund, an account for the Pay or Play program.		
Amount of Funding:	N/A		F & A Bud	lget:		
SOURCE OF FUNDING: N/A						
SPECIFIC EXPLANATION:		······				
offer certain employees a minimused to offset the costs of provarea, via the Pay or Play prograeach regular hour of work performed program shall be deposited in tother purpose except to defray the Houston area.  The funds may be used for the formal state of the form	viding health care to uninsure am. Contractors that elect to ormed by covered employee the Contractor Responsibility he costs of providing health c	ed people comply s. All pa Fund, w	e in the H by paying ayments to which shall	ouston/Harris County will contribute \$1 for o the City under this not be used for any		
to decrease the number of 2. To provide support to safe	that the funds will be used to	uston are nbers of t support	ea. the Harris the costs o	County Healthcare of providing services		
Funds will be distributed at least collected exceeds \$50,000.	annually and may be distribut	ted more	frequently	if the amount		
				(continued)		
	REQUIRED AUTHORIZATIO	N				
F & A Director:	Other Authorization:	Ot	her Authori	zation:		

# BACK-UP #18

#### Jefferson, Pat - CSC

From:

Stein, Marty - MYR

Sent:

Wednesday, August 08, 2007 8:29 AM

To:

Bell, Mallory G - CNL; Brown, Chris - CNL; Cardenas, Max- CNL; Dorfman, Katie - CNL; Douglass, Tim - CNL; Garces, Graciana - CNL; Garibay, Giovanni - CNL; Greenspan, Jerome

- CNL; Hernandez, Benjamin - CNL; Hunt, Amanda - CNL; Jefferson, Pat - CSC; Layton, Linda - CNL; Mattox, Damon - CNL; Moses, Shannan - CNL; Nobles, CNL; Mattox, Damon - CNL; Moses, Chl.; Moses, Chl.;

Shannan - CNL; Stewart, Estelle N. - CNL; Weesner, Sherry - CNL; Yancy, Amy - CNL

Cc:

Crinejo, Marta - MYR; Kelly, Karen - MYR; Ortega, Stella - MYR

Subject:

AGENDA BACK-UP #28

The effective date for "Pay or Play" ordinance is July 1 for eligible contracts that havenot already gone out for bid.

TO: Mayor via City Secretary

### REQUEST FOR COUNCIL ACTION

		Revi	ised HCD (		Dominio	n CDC	
SUBJECT: An ordinance approving and authorizing a \$700,000 contract between the City of Houston and Dominion Community Development "  Corporation, using Federal HOME funds to assist in the development of 10 affordable single-family houses in the Acres Homes Houston Hope area.							Item 48
	FROM (Department or other point of or	igin):	Origination	Date:	Agenda I	Date:	2007
Housing and Community Development Department 08/03/07						AG 0 8 5	907
жb	DIRECTOR'S SIGNATURE:  Richard S. Celli, Director	Woll.	Council Dis "B'	strict affe " CM Jai		son	
	ł		Date and id Council act			or authoriz	ing
	RECOMMENDATION: (Summary) The Department recommends approva and Dominion Community Development affordable single-family houses in the A	nt Corporation, using Federal I	HOME fund	contract b	etween t st in the d	he City of I levelopme	Houstor ent of 10
	Amount of Funding: \$700,000				F&A Bud	dget:	
	SOURCE OF FUNDING [ ] G	eneral Fund [ ] Grant	Fund	[ ]	 Enterpris	e Fund	
	[X] Other (Specify) HOME FUND Gra	nt Funds (5000)					
	SPECIFIC EXPLANATION:		<u> </u>			, ,,, <u>,</u> ,,,,	
Dominion Community Development Corporation (Dominion CDC) is a 501(c) 3 nonprofit corporation certi Community Housing Development Organization (CHDO).					tion certifi	ed as a	
The Housing and Community Development Department, (HCDD) proposes providing a total of \$700,000 to Dom CDC in Federal HOME funds to assist in the development of 10 affordable single-family houses. The \$700,000 be in the form of a grant. HCDD will require that there be an interim construction lender that finances the cost of construction less the subsidy from the HOME funds, to include all lots costs to include carry and all non HOME elicosts. The HCDD construction subsidy will be \$70,000 per house.						000 will	
7	Specific home sites are: LTS 14, 15, 16 I LTS 35, 36, 37 I	BLK 13; LT 17 BLK 13; LT33 BLK BLK 13; TR A BLK 13.	I 13; LT 34 B	BLK 13;			. <
	All homes will be located in Council Dis	strict "B".					
The development will be known as "Dominion Affordable Housing I." The sites must comply with HUD's environme regulations. The newly constructed houses will be sold to families whose annual incomes do not exceed 80% of and who will occupy the property as their principal residence.					mental of AMI,		
	The City will allow the CHDO (Dominion CDC) to retain the proceeds generated from this CHDO development action provided that Dominion CDC performs as required under the contract and provided that Dominion CDC uses proceeds from the sale of the houses to conduct HOME-eligible activities in the Acres Homes Houston Hope and HOME Regulations do not apply to use of the proceeds.						ses the
		REQUIRED AUTHORIZATION	 ON				
Ī	F&A Director:	Other Authorization:	т	Other Au	thorizatio	on:	

Date **Subject:** An ordinance approving and authorizing a \$700,000 contract Originator's Page between the City of Houston and Dominion Community Development 08/03/07 Initials 2 of 2 Corporation, using Federal HOME funds to assist in the development of 10 affordable single-family houses in the Acres Homes Houston Hope area The development is consistent with the City's Consolidated Plan to provide affordable housing for low-income residents. HCDD secured HUD's approval of this contract before being submitted to City Council. The plan to give Dominion CDC funds to assist in the development of 10 affordable single-family houses in the Acres Homes Houston Hope area was published for 30 days in the local newspaper. There was no citizen or community opposition to the Dominion CDC development. On November 29, 2006, the Housing and Community Development Committee recommended this item for favorable Council consideration. The Department recommends approval of an ordinance approving and authorizing a \$700,000 contract between the City of Houston and Dominion CDC, using Federal HOME Housing Funds to assist in the development of 10 affordable single-family houses in the Acres Homes Houston Hope area. RSC:DHS:MEB

REQUEST FOR COUNCIL ACTION					
TO: Mayor via City Secretary			•	RCA# 7528	
Subject: Appropriate funds and auth	norize issuance of purcha	se orders to	Category #	Page 1 of 3 Agenda I tem	
DYONYX, L.P. and the Texas Prod		r Phase	4 & 5		
Three of the Network Implementati	on Project			29 110	
				0/44	
FROM (Department or other point of o	rigin):	Origination I	Date	Agenda Date	
Calvin D. Wells					
City Purchasing Agent		July 23	3, 2007	A <del>UG 0 8 200</del> 7	
Finance and Administration Depart	ment			AUG 1 5 2007	
DIRECTOR'S SIGNATURE	ll_	Council Distr	rict(s) affected	2 0 2007	
For additional information contact:		All	, , e , , e		
	Phone: (832) 393-0065	Council Action		prior authorizing	
	Phone: (832) 393-0003			2 Ordinance 2005-1064	
RECOMMENDATION: (Summary)	none. (002) 090-0004	Ordinario	C 2000-1202	Ordinance 2005-1004	
Appropriate funds and authorize iss	suance of purchase order	s to DYONY	XIP and	the Texas Procurement	
Center, LLC in an amount not to ex	ceed \$7.053.840.00 for n	hase three o	f the networ	k implementation project	
	μ.,,,			K implementation project.	
Chanding Authority \$7.053.940.00				F & A Budget	
Spending Authority: \$7,053,840.00					
\$3,823,840.00 Equipment Acquisition	on Fund (1800)				
\$2,900,000.00 Combined Utility Sys		5)	/		
\$ 300,000.00 Convention & Entert			)		
\$ 30,000.00 Houston Airport Sys	tem Revenue Fund (800	1)	,		
\$7,053,840.00 Total	•	,		WBS X-680011	
SPECIFIC EXPLANATION:					
The City Purchasing Agent recomn	nends that City Council a	ppropriate fu	nds and ap	prove purchase orders to	
DYONYX, L.P. and the Texas	Procurement Center, L	LC in an	aggregate	amount not to exceed	
\$7,053,840.00 for Phase 3 of a tl	nree-phase project to up	grade the C	ity data ne	twork to provide greater	
capacity for new, more robust tech	nology, to improve secur	ity and to avo	oid system o	outages that will increase	
without this IT investment.		•	•		
Background					
In May of 2003, the City Council at	ithorized an initial networ	rk assessmei	nt by Getror	pics of 1/11 City locations	
to determine the stability and secur					
in August 2003, revealing that 90%					
and switches) were past the produ	ct and of life and no lon	gor cuppede	hla Tha a	red components (routers	
that the City lacked standardized	notwork againment wit	ger supporta	ole. The as	ssessment also revealed	
that the City lacked standardized	here feeters resulted in	n io diliere	nı vendor p	products serving various	
departments. The combination of t					
downtime, costly support, security					
deficiencies also threatened the					
Integrated Case Management Syste		esource Plan	ning (ERP/S	SAP) and HPD's Network	
Security Pre-Convergence Impleme	ntation (NSPCI).				
In response to the assessment	findings Council authoria	zed Getronio	cs to proce	ed with development of	
a network master plan. In Decembe	r 2003, City Council appr	oved an ame	endment (Or	dinance 2003-1185) and	
appropriated \$355,000 for a networ	k master plan and desig	n phase. Fol	lowina the c	completion of this Master	
	,	,	90	prederior and madel	
	DEOHIDED ATOM	TO A COT ONE			
F&A Director:	REQUIRED AUTHOR Other Authorization:	IZATION	Other Auth	rization	
i all Director.	Onio Authorization:		Other Author	ization;	

Phase Three of the Network Implementation Project FR
------------------------------------------------------

Plan in July 2004, ITD moved forward with a competitive proposal process for the implementation of a phased network upgrade.

#### Competitive Procurement, Evaluation, & Selection

ITD issued the Network Implementation (NIP) RFP in August 2004 through the City's catalog vendor purchasing program. The Texas Procurement Center (TPC) performed the procurement at a negotiated rate of 3% for all phases of the work. TPC's 3% service fee is included in the total allocation for this purchase. Ten proposals were received and a rigorous vendor selection process began in September 2004. First round evaluations included eight proposals, as two proposals were determined to be non-responsive. Second round evaluations included four semi-finalist vendors who were invited to present to the evaluators and included lengthy question and answer sessions. The third round included price negotiations with the finalist, DYONYX LP, who was selected as the "Best Value" Contractor.

#### Phase 1 Implementation

The entire scope of work for the Network Implementation Project is a three-phase approach to upgrade 1500 existing network devices at 450 sites. Phase 1 funding was provided from 2004 Equipment Acquisition Funds approved by City Council Ordinance 2003-1252. In November 2004, DYONYX was issued a Purchase Order for Phase 1 in the amount of \$2,553,523.59 including hardware, services and procurement fees to upgrade 2 core facilities and 47 HPD sites. As of this date, DYONYX has performed in an exemplary manner and has completed all tasks in Phase 1 to the City's satisfaction.

#### **Phase 2 Implementation**

It was important for this project continue without pause for project continuity and reasons articulated in the Background Section above. Phase 2 was approved by Council Ordinance 2005-1064 on September 14, 2005 in the amount of \$4,559,810.00 The Scope of Work for Phase 2 included 202 sites within the following departments: remaining HPD sites, Fire, Health, Parks and administrative departments (Mayor's Office, City Council, Affirmative Action, Legal, Controller, ITD, City Secretary, HR, Housing, PDD, F&A, Courts, and BSD). Phase 2 was completed in the scheduled fourteen months by DYONYX under budget.

The remaining \$338,175 has been applied to planning, site remediation and design for Phase 3.

#### Phase 3 Implementation

Phase 3 started in March at the completion of Phase 2 by means of a Change Order with remaining Phase 2 funds. Phase 3 includes the network upgrade and implementation of all remaining City departments, including Public Works and Engineering, the Library, Convention and Entertainment, Airport System, and Solid Waste departments. It also includes any site exceptions from the previous two phases such as new facilities under construction. Phase 3 is the largest network implementation to date due in part to PWE which is the largest department in City of Houston. Careful planning has provided an estimate of \$7,053,840.00 for Phase 3 including services, equipment purchase and build-out, selected site remediation and fees.

It is important that the project continues and phase 3 begins without delay. This will ensure avoidance of system outages, improve needed security and provide the technology required for important City strategic initiatives including wireless connectivity and self-service requirements within water customer service.

The use of DYONYX for this phase in the network upgrade implementation is consistent with the selection made under the RFP process described above. While the purchase is being made directly from DYONYX

Date: 7/23/2007	Subject: Appropriate funds and authorize issuance of purchase orders to DYONYX, L.P. and the Texas Procurement Center, LLC for Phase Three of the Network Implementation Project	Originator's Initials FR	Page 3 of 3
under the str	hts catalogue purchasing law instead of through a third part	u aantus atau this shows	:

under the state catalogue purchasing law instead of through a third-party contractor, this phase is part of the implementation contemplated when the original RFPs were issued and evaluated.

#### M/WBE Participation

The original RFP and subsequent contract award included a 35% M/WBE participation goal. DYONYX's minority partner selected for the NIP project was Datasors Consulting and others for Phase 2. DYONYX has achieved an 89% participation level in Phase 1 and an approximate 41% level in Phase 2. The M/WBE participation level is well in excess of the 35% goal and will continue.

TO: Mayor via City Secretary

#### REQUEST FOR COUNCIL ACTION

To: salayor via Oity Secretary	NEQUEST F	OR COUNCIL ACTION	•			
SUBJECT: Developer Participation (Loop Partners, Ltd. for the construction)			Page 1 of <u>1</u>	Agenda	Item #	
S-000802-0051-4/ R-000802-0051-4				40	<b>多学</b>	
FROM: (Department or other point	of origin)	Origination Date:	Agenda I	Date:		
Department of Public Works & Engin	eering	5/31/07	***	A <del>UC 0 8 2</del> AUG 1 5	<del>007</del>	
Director's Signature: Multiple Multiple Signature: Michael S. Marcotte, P.E. DEE	-23az	Council District affect	c <b>ted:</b> A	nou 1 )	2007	
For additional information contact  Jun Chang, P.E. (713) 837-0433	:	Date and identification:	on of prior auti	horizing Co	ouncil	
Recommendation: (Summary) Approve a Developer Participation Coapproximately 150 linear feet of wate Fleming Loop Subdivision, and approximately 150 linear feet of water fleming Loop Subdivision, and approximately 150 linear feet of water fleming Loop Subdivision, and approximately 150 linear feet of water fleming Loop Subdivision, and approximately 150 linear feet of water fleming Loop Subdivision, and approximately 150 linear feet of water fleming Loop Subdivision, and approximately 150 linear feet of water fleming Loop Subdivision, and approximately 150 linear feet of water fleming Loop Subdivision, and approximately 150 linear feet of water fleming Loop Subdivision, and approximately 150 linear fleming Loop Subdivision	r lines and 288 lines					
Amount & Source of Funding: \$430,448.45 Water & Sewer System Consolidated Construction Fund No. 8500						
Specific Explanation:  Article IV of Chapter 47 of the Code of Ordinances, Houston, Texas (Houston Code) includes provisions for City participation in the cost of construction of water and sewer mains by a developer. Under Section 47-164 of the Houston Code, the City and the Developer may enter into a cost-sharing agreement under which the Developer designs and constructs the mains and dedicates them to the City for 30% reimbursement of the construction cost.						
Fleming Loop Partners, Ltd. proposes to construct approximately 150 linear feet of water lines and 288 linear feet of sanitary sewer lines to serve their development, Fleming Loop Subdivision. The estimated construction cost is \$1,434,828.15 (including a 5% contingency), thereby making \$430,448.45 the City of Houston's maximum contribution. Plans for the extension have been approved by the Department of Public Works and Engineering. Before payment is made to the Developer, the Department of Public Works and Engineering will inspect the lines and review the final construction cost to determine the actual amount of the City's share, which cannot exceed \$430,448.45.						
The proposed construction consists of water and sanitary sewer trunk lines that will run along Hempstead Highway and the Northbound Frontage Road of the 610 West Loop and will bring utility services only to the property line.						
cc: Marty Stein Craig Foste	er John Sako	olosky	·			
REQUIRED AUTHORIZATION:	20JZ(	C260				
F&A Budget:	Other Authorizati	A	Andrew F. Icker Planning & Deve	n, Deputy D	1	



# VICINITY MAP

KEY MAP # 452W HOUSTON, TX 77008

	d for Sanitary Sewer Cleaning and pection in Support of Rehabilitation 66-0108-4		Page 1 of <u>2</u>	Agenda Item # 4/5
FROM (Department or oth	er point of origin):	Origina	tion Date	Agenda Date
Department of Public Works and Engineering  DIRECTOR'S SIGNATURE  DIRECTOR'S SIGNATURE  Council District affected: All  Michael S. Marcotte, P.E., DEE, Director				AUG 0 8 2007
				AUG 1 5 2007
For additional information Roger B. Whitney, P.E. Senior Assistant Director	Phone: (713) 641-9198	Date an Council	d identification of plaction:	prior authorizing
RECOMMENDATION: (Su Accept low bid, award const	truction contract, and appropriate f	ùnds.		
Amount and Source of Fur	nding: \$1,069,642.00 from Water	and Sewer Sy	ystem Consolidated	F&A Budget:
Revolving Fund (SRF), Tier	O. This project is eligible for low in III.	1/1/01	g through the State	Aubel

**BIDS:** Four (4) bids were received on April 12, 2007 for this project as follows:

<u>Bidder</u>	Bid Amount
<ol> <li>CleanServe, Inc.</li> <li>Specialized Maintenance Services, Inc.</li> <li>Chief Solutions, Inc.</li> <li>Shumaker-Harvey Equipment Co., Inc., dba She-Co, Inc.</li> </ol>	\$999,663.96 \$1,044,307.97 \$1,128,045.67 \$1,188,496.08

File/Proiect No. WW 4277-34	REQUIRED AUT	THORIZATION CUIC# 20RBW168	
F&A Director:	Other Authorization:	Other Authorization:	गव
		Jeff Taylor, Deputy Director Public Utilities Division	

Date	Subject: Contract Award for Sanitary Sewer Cleaning and Television Inspection in Support of Rehabilitation	Originator's Initials	Page _2_ of _2
	WBS# R-000266-0108-4		

**AWARD:** It is recommended that this construction contract be awarded to CleanServe, Inc. with a low bid of \$999,663.96 and Addendum No. 1, dated 03/20/07 and Addendum No. 2, dated 04/02/07 be made part of this contract.

**PROJECT COST:** The total cost of this project is \$1,069,642.00 to be appropriated as follows:

•	Bid Amount	\$999,663.96
•	Contingencies	\$49,983.20
•	Project Management	\$14,994.84
•	<b>Engineering Testing Services</b>	\$5,000.00

Engineering Testing Services will be provided by QC Laboratories, Inc., under a previously approved contract.

M/WBE PARTICIPATION: No M/WBE participation goal has been established for this project.

All known rights-of-way and easements required for this project have been acquired.

MSM:JT: RBW:JGM:FOS:jsc

cc: Marty Stein
Jeff Taylor
Susan Bandy, CPA
Velma Laws
Michael Ho, P.E.
File No. WW 4277-34

, , , , , , , , , , , , , , , , , , ,	Top covinci	CEVAN			
REQUEST	FOR COUNCIL A	CTION		DCA #	
SUBJECT:		Category #	Page 1 of 1	RCA # Agenda Item#	
	/aste Operator	Category #	rage ror r	Agenda Item#	
Franchises	acto operator	:	42-43	00-61	
FROM: (Department or other point of origin):			Origination Date Agenda Date		
Judy Gray Johnson, Director			July 30, 2007 AUG 9 8 2007		
Finance and Administration			AUG 1 5 2007		
DIRECTOR'S SIGNATURE:	Council Districts affected:				
Judy Dray Johnson	ALL				
For additional information confact:	Date and identification of prior authorizing				
Wendy E. Thomas Phone: (713) 837- 96	Council Action: Ord. # 2002-526 – June 19, 2002;				
Tina Paez Phone: (713) 837- 96	Ord. # 2002–1166-December 18, 2002.				
RECOMMENDATION: (Summary)				· · · · · · · · · · · · · · · · · · ·	
Approve ordinances granting Commercial Solid Waste Operator Franchises					
Amount of Funding:		F &A Budget:		t:	
NA					
SOURCE OF FUNDING: [ ] General Fund [ ] Grant Fund [ ] Enterprise Fund [ ] Other (Specify)					
SPECIFIC EXPLANATION:					
It is recommended that City Council approve two ordinances granting Commercial Solid Waste Operator Franchises to the following solid waste operators pursuant to Article VI, Chapter 39. The proposed Franchisees are:					
Aggregate Haulers I, L.P.     Veolia ES Technical Solutions, L.L.C.					
The proposed ordinances grant the Franchisee	s the right to us	e the Citv	's public wavs	for the nurnose of	

The proposed ordinances grant the Franchisees the right to use the City's public ways for the purpose of collecting, hauling or transporting solid or industrial waste from commercial properties located within the City of Houston. In consideration for this grant, each Franchisee agrees to pay to the City an annual Franchise Fee equal to 4% of their annual gross revenue, payable quarterly. To verify Franchisee compliance with the franchise, the City has the right to inspect, and the company has the duty to maintain, required customer records during regular business hours. The franchise contains the City's standard release and indemnification, default and termination, liquidated damages and force majeure provisions. The proposed franchise terms expire on December 31, 2013.

Fin

REQUIRED AUTHORIZATION

F&A Director: