AGENDA - COUNCIL MEETING - TUESDAY - OCTOBER 16, 2007 - 1:30 P. M. COUNCIL CHAMBER - SECOND FLOOR - CITY HALL 901 BAGBY - HOUSTON, TEXAS

PRAYER AND PLEDGE OF ALLEGIANCE	- Council Member	Edwards
---------------------------------	------------------	---------

1:30 P. M. - ROLL CALL

ADOPT MINUTES OF PREVIOUS MEETING

2:00 P. M. - PUBLIC SPEAKERS - Pursuant to City Council Rule 8, City Council will hear from members of the public; the names and subject matters of persons who had requested to speak at the time of posting of this Agenda are attached; the names and subject matters of persons who subsequently request to speak may be obtained in the City Secretary's Office

5:00 P. M. - RECESS TO 6:00 P.M.

HEARING - 6:00 P.M.

1. **PUBLIC HEARING** on the proposal to establish a tax rate of \$.64375/\$100 of value for Tax Year 2007

RECONVENE

WEDNESDAY - OCTOBER 17, 2007 - 9:00 A. M.

DESCRIPTIONS OR CAPTIONS OF AGENDA ITEMS WILL BE READ BY THE CITY SECRETARY PRIOR TO COMMENCEMENT

MAYOR'S REPORT - Julia Ideson Building

CONSENT AGENDA NUMBERS 2 through 41A

MISCELLANEOUS - NUMBERS 2 through 6

- 2. ORDINANCE **AMENDING SECTION 16-63 OF THE CODE OF ORDINANCES**, **HOUSTON**, **TEXAS**, relating to appointment and confirmation of Adjudication Hearing Officers for Parking and Other Violations
- a. REQUEST from Mayor for confirmation of the appointment or reappointment of the following to serve as **ADJUDICATION HEARING OFFICERS**, for two year terms:

MR. MANUEL BARRERA. - Full-Time
MR. A. ROBERT HINOJOSA - Full-Time
MR. JOSE LOPEZ II - Part-Time
MS. BEVERLY A. SPENCER - Part-Time
MR. DON R. BYRNES - Part-Time
MR. GERARDO CANTU - Part-Time
MS. SYLVIA G. CASTILLO - Part-Time
MR. JOHN PAUL BARNICH - Part-Time

- 3. REQUEST from Mayor for confirmation of the appointment of MR. JOHN PAUL BARNICH, Part-Time to serve as ADJUDICATION HEARING OFFICER for the Photographic Traffic Signal Enforcement Program for a two year term
- 4. REQUEST from Mayor for confirmation of the appointment of **MS. MEG A. OSWALD** as Full-Time **MUNICIPAL COURT JUDGE** for a two year term
- 5. RECOMMENDATION from Director Department of Convention & Entertainment Facilities for the designation of a residential parking permit area and related parking regulations in the Super Neighborhood of University Place **DISTRICT C CLUTTERBUCK**
- 6. RECOMMENDATION from Director Department of Convention & Entertainment Facilities to amend the parking regulations to extend the residential parking permit hours for an existing permit area in the Super Neighborhood of Midtown **DISTRICT D EDWARDS**

ACCEPT WORK - NUMBERS 7 through 10

- 7. RECOMMENDATION from Director General Services Department for approval of final contract amount of \$526,919.00 and acceptance of work on contract with **CARRERA CONSTRUCTION**, **INC** for Hermann Park Electrical Upgrade, WBS F-504D05-0011-4 4.96% over the original contract amount **DISTRICT D EDWARDS**
- RECOMMENDATION from Director General Services Department for approval of final contract amount of \$7,565,731.00 and acceptance of work on contract with SPAWGLASS CONSTRUCTION CORPORATION for Westside Command Station Repair Project, WBS G-000020-0005-4 - 5.74% under the original contract amount - <u>DISTRICT G - HOLM</u>
- RECOMMENDATION from Director Department of Public Works & Engineering for approval of final contract amount of \$821,147.84 and acceptance of work on contract with TJ & T ENTERPRISES, INC for Local Drainage Improvement Projects: Ruiz Street Storm Sewer Outfall Replacement and Regg Drive Ditch Rehabilitation, WBS M-000126-00S6-4 - 1.13% over the original contract amount - <u>DISTRICTS D - EDWARDS and H - GARCIA</u>
- 10. RECOMMENDATION from Director Department of Public Works & Engineering for approval of final contract amount of \$4,437,053.66 and acceptance of work on contract with HUFF & MITCHELL, INC for Garden Villas Storm Sewer Improvements, WBS M-000226-0001-4 2% under the original contract amount DISTRICT I ALVARADO

PROPERTY - NUMBER 11

11. RECOMMENDATION from Director Department of Public Works & Engineering, reviewed and approved by the Joint Referral Committee, on request from Robert C. Orr, Jr. and Paul J. Dobrowski, for abandonment and sale of a 15-foot wide alley from Fowler Street to Parker Street, between Lots 1 through 6 and 7 through 12, Block 44, in the Brunner Addition, Parcel SY8-014 DISTRICT H - GARCIA

PURCHASING AND TABULATION OF BIDS - NUMBERS 12 through 15

- 12. **FISHER SCIENTIFIC** for RIT Group Search System Kits for Fire Department \$78,841.00 Grant Fund
- 13. **METRO FIRE APPARATUS** for Large Capacity Positive Pressure Ventilation Device for Fire Department \$82,200.79 Grant Fund
- 14. **AMEND MOTION #2006-977**, **10/24/06**, **TO PURCHASE** additional Perennial Rye Grass Seed for Parks & Recreation Department, awarded to **PRO ALLIANCE** \$58,716.00 General and Parks Special Revenue Funds
- 15. LAWRENCE MARSHALL DEALERSHIPS for Automotive, Caterpillar Diesel Replacement Parts and Repair Services for Various Departments \$504,671.00 General and Fleet Management Funds

RESOLUTIONS AND ORDINANCES - NUMBERS 16 through 41A

- 16. RESOLUTION approving the issuance and sale by Houston Housing Finance Corporation of Multifamily Housing Revenue Bonds (Regency Park Apartments) Series 2007 and approving the Official Statement with respect to such bonds
- 17. ORDINANCE **AMENDING CHAPTER 7 OF THE CODE OF ORDINANCES**, **HOUSTON**, **TEXAS**, relating to Metal Recycling Entities, Secondhand Metal Dealers, and Secondhand Dealers; containing other provisions relating to the foregoing subject; providing an effective date; providing for severability
- 18. ORDINANCE **AMENDING SECTION 18-103 OF THE CODE OF ORDINANCES**, **HOUSTON**, **TEXAS**, relating to Electronic Filing of Campaign Finance Reports to correct a Scrivener's Error
- 19. ORDINANCE **AMENDING THE CITY OF HOUSTON FIRE CODE** relating to requirements for atrium buildings; containing other provisions relating to the foregoing subject; providing an effective date; providing for severability
- 20. ORDINANCE finding and determining that public convenience and necessity no longer require the continued use of the Former Scarsdale Municipal Utility District Wastewater Treatment Plant, 12047 Ryewater Drive and the adjacent 15 to 30 foot wide access easement extending south to Ryewater Drive (Parcels S95-050A and S95-050B), located in the August Whitlock Survey, A-795, Houston, Harris County, Texas, containing an aggregate of 51,407 square feet of land, more or less; vacating and abandoning said tracts of land to the Lutheran Education Association of Houston, sole abutting owner, in consideration of owner's payment of \$51,407.00 and other consideration to the City **DISTRICT E WISEMAN**

RESOLUTIONS AND ORDINANCES - continued

- 21. ORDINANCE finding and determining that public convenience and necessity no longer require the continued use of Excess fee-owned right-of-way located at 4200 North Freeway, (Parcel SY7-031), being out of Lot 38, Block 2 of the Pine Grove Addition, Houston, Harris County, Texas, containing 3,103 square feet of land, more or less; vacating and abandoning said tract of land to James Coney Island, Inc., abutting owner, in consideration of owner's payment of \$27,927.00 and other consideration to the City **DISTRICT H GARCIA**
- 22. ORDINANCE finding and determining that public convenience and necessity no longer require the continued use of Prospect Avenue Street right of way from Fannin Street to San Jacinto Street, containing an aggregate of 0.287 acre, more or less, Parcels SY7-039 and SY7-063, located in the MacGregor and DeMerrit's Southmore Addition, Section 2, J. Christy Survey, A-212, Houston, Harris County, Texas; vacating and abandoning said tracts of land to Saint Paul's United Methodist Church and Grayco Lui Museum Investment 2006 LP, abutting owners, in consideration of each owner's payment of \$268,750.00 and other consideration to the City **DISTRICT D EDWARDS**
- 23. ORDINANCE appropriating \$400,000.00 out of TIRZ Affordable Housing Fund 2409 and adopting Administrative Guidelines for the Workforce Housing Downpayment Assistance Program to assist persons earning from 80% to 110% of area median income to purchase new affordable housing in areas selected by the Mayor for revitalization
- 24. ORDINANCE approving and authorizing an agreement between the City of Houston and HOUSTON AREA COMMUNITY DEVELOPMENT CORPORATION to provide \$50,000.00 in Federal Home Investment Partnerships ("HOME") Funds to cover operating expenses associated with the development of a 57 unit single room occupancy complex located at 1414 Congress DISTRICT I ALVARADO
- 25. ORDINANCE consenting to the addition of 29.270 acres of land to **NEW CANEY MUNICIPAL UTILITY DISTRICT**, for inclusion in its district; consenting to the partial transfer of Certificates of Convenience and Necessity Nos. 12894 and 20859 for the land to the New Caney Municipal Utility District's Certificates of Convenience and Necessity Nos. 11969 and 20575 in connection therewith
- 26. ORDINANCE authorizing the Mayor to make certain arrangements and procure certain supplies and services not provided under Election Services and Translation Agreements in connection with the City of Houston General and Run-Off Elections to be held in 2007; authorizing the payment of certain costs of such election Not to exceed \$300,000.00 General Fund
- 27. ORDINANCE altering and establishing maximum prima facie speed limits in certain zones in the City of Houston; containing findings and other provisions relating to the foregoing subject; providing a repealer; containing a savings clause; providing for severability; declaring certain conduct to be unlawful and providing a penalty
- 28. ORDINANCE approving and authorizing first amendment to contract between the City of Houston and **GULF COAST CONCESSIONS AND CATERING** for Food and Beverage Concessions at Brock Park Golf Course and Sharpstown Park Golf Course Revenue **DISTRICTS B JOHNSON and F KHAN**

RESOLUTIONS AND ORDINANCES - continued

- 29. ORDINANCE approving and authorizing second amendment to Lease Agreement between INLAND AMERICAN RETAIL MANAGEMENT, LLC, a Delaware Limited Liability Company, as landlord, and the City of Houston, Texas, as tenant, for 3,090 square feet of leased space at 11430 Interstate 10 East, Suite 340, Houston, Harris County, Texas, at a monthly rental of \$3,090.00 from November 1, 2007 through October 31, 2008 and at a monthly rental of \$3,862.50 from November 1, 2008 through October 31, 2013, for the Women, Infants and Children (WIC) Program of the Health and Human Services Department DISTRICT E WISEMAN
- 30. ORDINANCE appropriating \$740,693.00 out of Water & Sewer System Consolidated Construction Fund and approving and authorizing Interlocal Agreement among the City of Houston, Reinvestment Zone Number Two, and the Midtown Redevelopment Authority for the Parker District Project, WBS S-000521-00VZ-4 R-000521-00VZ-4 **DISTRICT D EDWARDS**
- 31. ORDINANCE approving the issuance of Bonds and Notes by the Memorial City Redevelopment Authority <u>DISTRICTS A LAWRENCE and G HOLM</u>
- 32. ORDINANCE appropriating \$200,000.00 out of Airports Improvement Fund and approving and authorizing agreement for Professional Architectural Services between the City of Houston and OSBORN & VANE ARCHITECTS, INC for Miscellaneous Projects with the Houston Airport System; Proj. No. 615C; WBS A-000138-0016-3-01 DISTRICTS B JOHNSON; E WISEMAN and I ALVARADO
- 33. ORDINANCE appropriating \$200,000.00 out of Airports Improvement Fund and approving and authorizing agreement for Professional Engineering Services between the City of Houston and CONCEPT ENGINEERS, INC for Miscellaneous Projects with the Houston Airport System; Proj. No. 615J; WBS A-000138-0017-3-01 DISTRICTS B JOHNSON; E WISEMAN and I ALVARADO
- 34. ORDINANCE appropriating \$976,000.00 out of Houston Airport System Consolidated 2001 Non AMT Construction Fund and approving and authorizing Amendment No. 1 to Professional Engineering Services Contract between the City of Houston and RATNALA & BAHL, INC for Extension of Taxiway "NC" from Taxiway "NG" to Taxiway "NJ" at George Bush Intercontinental Airport/Houston (Project No. 575; WBS A-000397-0001-3-01-01) DISTRICT B JOHNSON
- 35. ORDINANCE appropriating \$1,893,656.15 out of Street & Bridge Consolidated Construction Fund; awarding contract to **METRO CITY CONSTRUCTION**, **L.P**. for Safe Sidewalk Program-E2, WBS N-00610A-00E2-4; setting a deadline for the bidder's execution of the contract and delivery of all bonds, insurance, and other required contract documents to the City; holding the bidder in default if it fails to meet the deadlines; providing funding for engineering testing, project management, construction management, and contingencies relating to construction of facilities financed by the Street & Bridge Consolidated Construction Fund **DISTRICTS B JOHNSON** and I ALVARADO
- 36. ORDINANCE appropriating \$839,437.92 out of Street & Bridge Consolidated Construction Fund; awarding contract to **CAAN CONSTRUCTION SERVICES**, **INC** for Safe Sidewalk Program-E3, WBS N-00610A-00E3-4; setting a deadline for the bidder's execution of the contract and delivery of all bonds, insurance, and other required contract documents to the City; holding the bidder in default if it fails to meet the deadlines; providing funding for engineering testing, project management, construction management, and contingencies relating to construction of facilities financed by the Street & Bridge Consolidated Construction Fund **DISTRICTS F KHAN and G HOLM**

RESOLUTIONS AND ORDINANCES - continued

- 37. ORDINANCE appropriating \$3,853,274.00 out of Water & Sewer System Consolidated Construction Fund; awarding contract to **PM CONSTRUCTION & REHAB, L.P.** for Sanitary Sewer Rehabilitation by Sliplining and Pipe Bursting Methods, WBS R-000266-0105-4; setting a deadline for the bidder's execution of the contract and delivery of all bonds, insurance, and other required contract documents to the City; holding the bidder in default if it fails to meet the deadlines; providing funding for engineering and testing, project management, and contingencies relating to construction of facilities financed by the Water & Sewer System Consolidated Construction Fund
- 38. ORDINANCE appropriating \$3,797,956.00 out of Water & Sewer System Consolidated Construction Fund; awarding contract to **PM CONSTRUCTION & REHAB, L.P.** for Sanitary Sewer Rehabilitation by Sliplining and Pipe Bursting Methods, WBS R-000266-0106-4; setting a deadline for the bidder's execution of the contract and delivery of all bonds, insurance, and other required contract documents to the City; holding the bidder in default if it fails to meet the deadlines; providing funding for engineering and testing, project management, and contingencies relating to construction of facilities financed by the Water & Sewer System Consolidated Construction Fund
- 39. ORDINANCE awarding construction contract to **THE GONZALEZ GROUP, LP** for Renovation of Kashmere Multi-Service Center, WBS H-000053-0001-4; setting a deadline for the bidder's execution of the contract and delivery of all bonds, insurance, and other required contract documents to the City; holding the bidder in default if it fails to meet the deadlines; providing funding for engineering and testing services, air quality monitoring, construction management, and contingencies relating to construction of facilities financed out of the Federal Government-Grants Fund \$3,053,000.00 CDBG Fund **DISTRICT B JOHNSON**
- 40. ORDINANCE appropriating \$53,835.00 out of Street & Bridge Consolidated Construction Fund, \$235,448.00 out of Fire Consolidated Construction Fund, \$674,919.00 out of Parks Consolidated Construction Fund, \$129,079.00 out of Solid Waste Consolidated Construction Fund, \$325,351.00 out of Police Consolidated Construction Fund, \$421,425.00 out of Public Library Consolidated Construction Fund, \$16,673.00 out of Public Health Consolidated Construction Fund, \$402,478.00 out of General Improvements Consolidated Construction Fund and \$181,116.00 out of the PWE_W & S System Consolidated Construction Fund for Project Management Costs
- 41. ORDINANCE authorizing the creation of Reimbursement of Equipment/Projects Fund; appropriating \$973,558.00 out of Reimbursement of Equipment/Projects Fund and \$1,935,797.00 out of Equipment Acquisition Consolidated Fund for Purchase of Automobiles, Vans, Utility Vehicles, and Light-Duty Trucks for Various Departments \$2,756,239.00 Equipment Acquisition Consolidated, Enterprise, Stormwater, Grant and Revenue Funds
- a. PHILPOTT MOTORS, LTD. \$4,430,822.00 and PFPP, L.P. d/b/a PLANET DODGE \$1,234,772.00 for Automobiles, Vans, Utility Vehicles and Light-Duty Trucks for Various Departments

END OF CONSENT AGENDA

CONSIDERATION OF MATTERS REMOVED FROM THE CONSENT AGENDA

MATTERS HELD - NUMBERS 42 and 43

42. ORDINANCE establishing the north and south sides of the 2300 block of Wordsworth Boulevard within the City of Houston as a special minimum lot size requirement area pursuant to Chapter 42 of the Code of Ordinances, Houston, Texas - <u>DISTRICT C - CLUTTERBUCK</u>

POSTPONED BY MOTION #2007-985, 10/3/07

This was Item 40 on Agenda of October 3, 2007

43. ORDINANCE finding and determining that public convenience and necessity no longer require the continued use of the remaining portion of a 12-foot-wide alley adjacent to Lots 5 through 9, Block 3, located within the Settegast and Dodge Addition, comprising Parcel Numbers SY5-069 and SY6-033, and of the 12-foot-wide alley, along the east property line of Lot 12, Block 1, located within the Courtyards at Lillian, comprising Parcel Number SY6-034, vacating and abandoning (i) Parcel Number SY5-069 to UR Properties I, L.P., the abutting owner, in consideration of its payment of \$53,130.00 and other consideration to the City, (ii) Parcel Number SY6-033 to Steve Houck, the abutting owner, in consideration of the payment of \$10,500.00, and other consideration to the City, and (iii) Parcel Number SY6-034 to Paul John Siwek and wife, Georgianna Liesz Siwek, the abutting owners, in consideration of the payment of \$44,520.00, and

TAGGED BY COUNCIL MEMBER GARCIA

This was Item 19 on Agenda of October 10, 2007

other consideration to the City - DISTRICT H - GARCIA

MATTERS TO BE PRESENTED BY COUNCIL MEMBERS - Council Member Green first

ALL ORDINANCES ARE TO BE CONSIDERED ON AN EMERGENCY BASIS AND TO BE PASSED ON ONE READING UNLESS OTHERWISE NOTED, ARTICLE VII, SECTION 7, CITY CHARTER

NOTE - WHENEVER ANY AGENDA ITEM, WHETHER OR NOT ON THE CONSENT AGENDA, IS NOT READY FOR COUNCIL ACTION AT THE TIME IT IS REACHED ON THE AGENDA, THAT ITEM SHALL BE PLACED AT THE END OF THE AGENDA FOR ACTION BY COUNCIL WHEN ALL OTHER AGENDA ITEMS HAVE BEEN CONSIDERED

CITY COUNCIL RESERVES THE RIGHT TO TAKE UP AGENDA ITEMS OUT OF THE ORDER IN WHICH THEY ARE POSTED IN THIS AGENDA. ALSO, AN ITEM THAT HAS BEEN TAGGED UNDER CITY COUNCIL RULE 4 (HOUSTON CITY CODE §2-2) OR DELAYED TO ANOTHER DAY MAY BE NEVERTHELESS CONSIDERED LATER AT THE SAME CITY COUNCIL MEETING

NOTICE OF MEETING

OF THE

CITY COUNCIL OF THE CITY OF HOUSTON

NOTICE is hereby given that a Regular Meeting of the City Council of the City of Houston will be held TUESDAY, OCTOBER 16, 2007 at 1:30 p.m. and WEDNESDAY, OCTOBER 17, 2007 at 9:00 a.m. with the reading of the descriptions, captions or titles of the agenda items by the City Secretary to begin not earlier than 60 minutes before the scheduled commencement, in the Council Chamber, Second Floor, City Hall, 901 Bagby, for the purpose of conducting the regular business and affairs of the City of Houston listed on the attached Agenda.

WITNESS my official signature this the 12th day of OCTOBER, 2007.

City Secretary	

CERTIFICATE

I certify that the attached notice of med	eting was posted	d on th	e Bulletin Board of the City Hall
of the City of Houston, Texas, on OCTOBER	12, 2007 at	:	p.m.
by	У		
fo	or Anna Russell City Secretary		

MOTION NO. 2007 0966

MOTION by Council Member Khan that the recommendation of the Director of the Department of Finance and Administration, that the City Council receive the 2007 Appraisal Roll Information, Certification of the Anticipated Collection Rate and Appoint Representatives to Calculate the Effective and Rollback Tax Rates, be adopted, and the 2007 Appraisal Roll Information and the certification of the anticipated collection rate for "Truth-in-Taxation" purposes are hereby received by the City Council and Sylvia Shaw, Jennifer Chen and James Bell are hereby appointed to calculate and publish the City's Effective and Rollback Tax Rates in accordance with the "Truth-in-Taxation" provisions of the State Tax Code.

Seconded by Council Member Alvarado and carried.

Mayor White, Council Members Lawrence, Johnson, Clutterbuck, Edwards, Wiseman, Khan, Holm, Garcia, Alvarado, Brown, Lovell, Noriega, Green and Berry voting aye Nays none

PASSED AND ADOPTED this 3rd day of October, 2007.

Pursuant to Article VI, Section 6 of the City Charter, the effective date of the foregoing motion is October 9, 2007.

City Secretary

makusell

R	REQUEST FOR COUNCIL AC	TION			
SUBJECT: Ordinance amending S	Section 16-63 of the Code of	Category	Page		Agenda Item
Ordinances, Houston, Texas, rel	lating to appointment and				# 🥎
confirmation of adjudication hearing	officers.				
FROM (Department or other point	of origin):	Origination Da	ate:	Age	nda Date:
Municipal Courts Judicial Departmen	nt i	October 11, 20	07	0	CT 1 7 2007
DIRECTOR'S SIGNATURE:		Council Distri	ct affect	ed:	·
Jo Roots a Mar.)		ALL		
Berta A. Mejia, Director and Presidin	ng Judge				
For additional information contact		Date and iden	tificatio	n of p	orior
	713-247-2736	authorizing Co	ouncil a	ction	:
·		_			
RECOMMENDATION:					
Adopt ordinance amending Sect	tion 16-63 of the Code of Or	dinances relatir	ng to ap	point	ment and
confirmation of adjudication hearing	ng officers.				
Amount and source of funding:	N/A			F8	A Budget:
EXPLANATION:					
· ·					
The proposed amendment of Se	ection 16-63 of the Code of O	rdinances chang	ges the	appoi	ntment and
confirmation process for adjudica	tion hearing officers that hear	parking and oth	er violat	ions	so that their
appointment and confirmation con					
hearing officers that hear appeals		•		9	aajaaroaron
meaning officers that hear appears	of rea light carriera violations.				
	REQUIRED AUTHORIZAT				~~~
F&A Director:	Other Authorization:	Other Autho	rization:		

Sec. 16-63. Adjudication hearing officers.

- (a) The municipal courts judicial department shall employ one or more Adjudication hearing officers who shall be designated as follows: such officers shall be appointed by the mayor and confirmed by the city council for a term of two years, which term shall begin as of the date the appointment is confirmed by the city council. An adjudication hearing officer shall continue in office after his term has expired until he is reappointed or his successor has been appointed and qualified; provided, that no holdover period, regardless of duration, shall ever be deemed a reappointment of any adjudication hearing officer. If any office becomes vacant during a term, then a qualified person shall be appointed and confirmed for a new two-year term beginning on the date of appointment. Adjudication hearing officers shall be subject to removal at any time by the mayor without the consent of the city council. Adjudication hearing officers shall be subject to assignment by the presiding judge of the municipal courts.
- (b) Staff required for the support of the adjudication hearing officer's functions shall be provided by the clerk of the municipal courts.
- $(b \ \underline{c})$ Adjudication hearing officers shall have the authority to administer oaths and to issue orders compelling the attendance of witnesses and production of documents.
- (e \underline{d}) An order compelling the attendance of witnesses or production of documents may be enforced by the municipal courts judicial department.

City of Houston, Texas, Ordinance No. 2007-____

AN ORDINANCE AMENDING SECTION 16-63 OF THE CODE OF ORDINANCES, HOUSTON, TEXAS, RELATING TO APPOINTMENT AND CONFIRMATION OF ADJUDICATION HEARING OFFICERS FOR PARKING AND OTHER VIOLATIONS; CONTAINING OTHER PROVISIONS RELATING TO THE FOREGOING SUBJECT; PROVIDING FOR SEVERABILITY; AND DECLARING AN EMERGENCY.

* * * * *

BE IT ORDAINED BY THE CITY COUNCIL OF THE CITY OF HOUSTON, TEXAS:

Section 1. That Section 16-63 of the Code of Ordinances, Houston, Texas, is hereby amended to read as follows:

"Sec. 16-63. Adjudication hearing officers.

- (a) Adjudication hearing officers shall be designated as follows: such officers shall be appointed by the mayor and confirmed by the city council for a term of two years, which term shall begin as of the date the appointment is confirmed by the city council. An adjudication hearing officer shall continue in office after his term has expired until he is reappointed or his successor has been appointed and qualified; provided, that no holdover period, regardless of duration, shall ever be deemed a reappointment of any adjudication hearing officer. If any office becomes vacant during a term, then a qualified person shall be appointed and confirmed for a new two-year term beginning on the date of appointment. Adjudication hearing officers shall be subject to removal at any time by the mayor without the consent of the city council. Adjudication hearing officers shall be subject to assignment by the presiding judge of the municipal courts.
- (b) Staff required for the support of the adjudication hearing officer's functions shall be provided by the clerk of the municipal courts.
- (c) Adjudication hearing officers shall have the authority to administer oaths and to issue orders compelling the attendance of witnesses and production of documents.
- (d) An order compelling the attendance of witnesses or production of documents may be enforced by the municipal courts judicial department."

Section 2. That, if any provision, section, subsection, sentence, clause, or phrase of this Ordinance, or the application of same to any person or set of circumstances, is for

L.D. File No.

any reason held to be unconstitutional, void or invalid, the validity of the remaining portions of this Ordinance or their application to other persons or sets of circumstances shall not be affected thereby, it being the intent of the City Council in adopting this Ordinance that no portion hereof or provision or regulation contained herein shall become inoperative or fail by reason of any unconstitutionality, voidness or invalidity of any other portion hereof, and all provisions of this Ordinance are declared to be severable for that purpose.

Section 3. That there exists a public emergency requiring that this Ordinance be passed finally on the date of its introduction as requested in writing by the Mayor; therefore, this Ordinance shall be passed finally on such date and shall take effect immediately upon its passage and approval by the Mayor; however, in the event that the Mayor fails to sign this Ordinance within five days after its passage and adoption, it shall take effect in accordance with Article VI, Section 6, Houston City Charter.

PASSED AND ADOPTED this _	day of	, 2007.
APPROVED this day	y of	_, 2007.
	Mayor of the City of Hous	ston
Pursuant to Article VI, Section 6, foregoing Ordinance is	, Houston City Charter, th 	e effective date of the
	City Secretary	
Prepared by Legal Dept. LWS:asw 10/12/2007 Senior Assistan Requested by Berta Mejía, Director and Presidin	It City Attorney g Judge, Municipal Courts Judi	cial Department



Office of the Mayor City of Houston Texas



COPY TO EACH ME	MEER OF COUNCIL:
CITY SECRETARY:	10-3-07
COUNCIL MENDER:	DATE

September 27, 2007

The Honorable City Council Chief Judge Berta Mejia

Re: Appointments of Full-Time and Part-Time Adjudication Hearing Officers

Dear Council Members and Judge Mejia:

Pursuant to Houston Code of Ordinances, Chapter 45, I am appointing or reappointing the following individuals to serve as Adjudication Hearing Officers for two-year terms beginning immediately upon approval by Council:

Names	Full or Part-Time
Manuel Barrera	Full-Time
A. Robert Hinojosa	Full-Time
Jose R. Lopez, II	Part-Time
Beverly A. Spencer	Part-Time
Don R. Byrnes	Part-Time
Gerardo Cantu	Part-Time
Sylvia G. Castillo	Part-Time
John Paul Barnich	Part-Time

The résumés are attached for your review.

Sincerely,

Bill White Mayor

BW:CC:jsk

Attachments

cc: Marty Stein, agenda director



Office of the Mayor City of Houston Texas



COPY TO SACY ST	OF COUNCIL:
CITY SECOND	10-3-07
	DATE
COUNCIL MEMBER	

September 27, 2007

The Honorable City Council Chief Judge Berta Mejia

Re: Appointment of Part-Time Adjudication Hearing Officer for the Photographic Traffic Signal Enforcement Program

Dear Council Members and Judge Mejia:

Pursuant to Senate Bill 1119, which will be effective immediately, and the proposed revisions to Article XIX, Chapter 45 of the Houston Code of Ordinances, I am appointing the following individual to serve as Adjudication Hearing Officer for the Photographic Traffic Signal Enforcement Program for two-year term beginning immediately upon approval by Council:

Names	Full or Part-Time
John Paul Barnich	Part-Time

The résumé is attached for your review.

Sincerely,

Bill White Mayor

BW:CC:jsk

Attachments

cc: Marty Stein, agenda director





Office of the Mayor City of Houston Texas



COPY TO EACH MES	MED OF COMO!
CITY SECRETARY:	10-3-07
	DATE
COUNCIL MEMBER:	

September 28, 2007

The Honorable City Council Chief Judge Berta Mejia

Re: Appointment to City of Houston Full-Time Municipal Court Judge

Dear Council Members and Judge Mejia,

By this letter, I am appointing Meg A. Oswald as full-time Municipal Court Judge, subject to Council confirmation. Ms. Oswald shall serve a two-year term beginning immediately upon approval by Council.

Her résumé is attached for your review.

Sincerely,

Bill White Mayor

BW:CC:jsk

Attachment

cc: Marty Stein, agenda director



TO: Mayor via City Secretary	REQUEST FOR COUNCIL A	CTION		_
TO: Mayor via City Secretary	ntial manisima a supplit area and		RCA #	
SUBJECT: Designation of a reside related parking regulations in the Su	ential parking permit area and	Category #	Page 1 of	Agenda Item#
Place.	their ineignborhood or othersity		4	5
FROM: (Department or other point	of origin).	Origination D		1 1 2 2 4
Dawn R. Ullrich, Director	or origin.	Origination D	ate	Agenda Date
Department of Convention and Ente	ertainment Facilities	October 8, 20	nn7	OCT 1 7 2007
DIRECTOR'S SIGNATURE:		Council Distri		
	r willich	ों में कारोगी हर तर वर्ष हर न	www.	C
For additional information contact:		Date and iden	tification of p	rior authorizing
Liliana Rambo	Phone: 713-853-8193	Council Action		: 14, 2001
Maria Irshad	Phone: 713-853-8270		•	2001-0759
RECOMMENDATION: (Summary) That City Council adopt a motion au Neighborhood of University Place.	thorizing the designation of one r	esidential park	king permit ar	ea in the Super
Amount of Funding:			F &A Budge	t:
Not Applicable				
SOURCE OF FUNDING: [] Ge	eneral Fund [] Grant Fund	[] Enter	rprise Fund	
[] Other (Specify) SPECIFIC EXPLANATION:				
In August 2001, City Council approvauthorizing the designation of residuarking is deemed a problem for residuary control of the council approvauthorizing the designation of the council approvauthorization and council approvauthorization approvauthorization and council approvauthorization and council approvauthorization and council approvauthorization approvauthori	dential parking permit areas in	neighborhood	s where exc	de of Ordinances essive commuter
It is recommended that the following parking at the times of day and day Convention and Entertainment Face Engineering (Traffic Engineering Braugust 2, 2007, and all outstanding in	ys of the week specified in the ilities Department (Parking Mar anch) reviewed the application.	attachment wi nagement Divi The require	II require a v sion), and P	valid permit. The
The findings and related regulations 2000 block of Sheridan, both side		d.		
The designation will be effective 60 residents of on-street parking regula Parking Management will issue pern regulations.	ations, post signs and review re	esident vehicle	parking per	mit applications
The maps attached show the propose	ed locations and previously appro	oved areas in t	he vicinity, if	any.
cc: Marty Stein, Agenda Director Arturo Michel, City Attorney	Richard Smith	n, Public Works	s (Traffic Eng	ineering)
	REQUIRED AUTHORIZATION	ON		
F&A Director	Other Authorization	Other A	uthorization	
		ould A		
		1		

Designation of Residential Parking Permit Areas: Findings

Application 051507-28-115

Permit Area and Restrictions Proposed by Applicant:

2000 block of Sheridan, from MacArthur to McClendon, both sides, Monday through Thursday, 8 am to 5 pm, Friday, 8 am to 4 pm.

Findings:

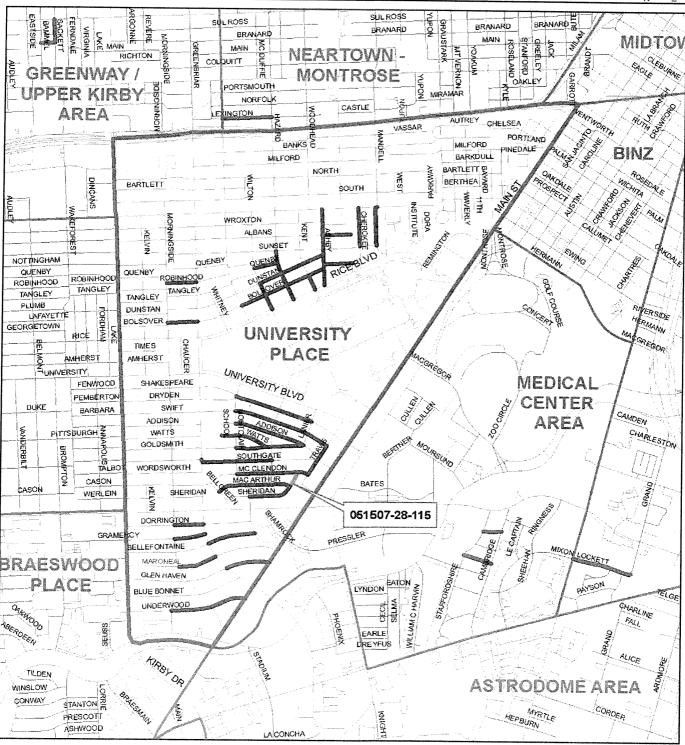
Testimony from Parking Management and Public Works – Traffic Engineer's office and the public at the August 2, 2007 hearing leads the Parking Official to find:

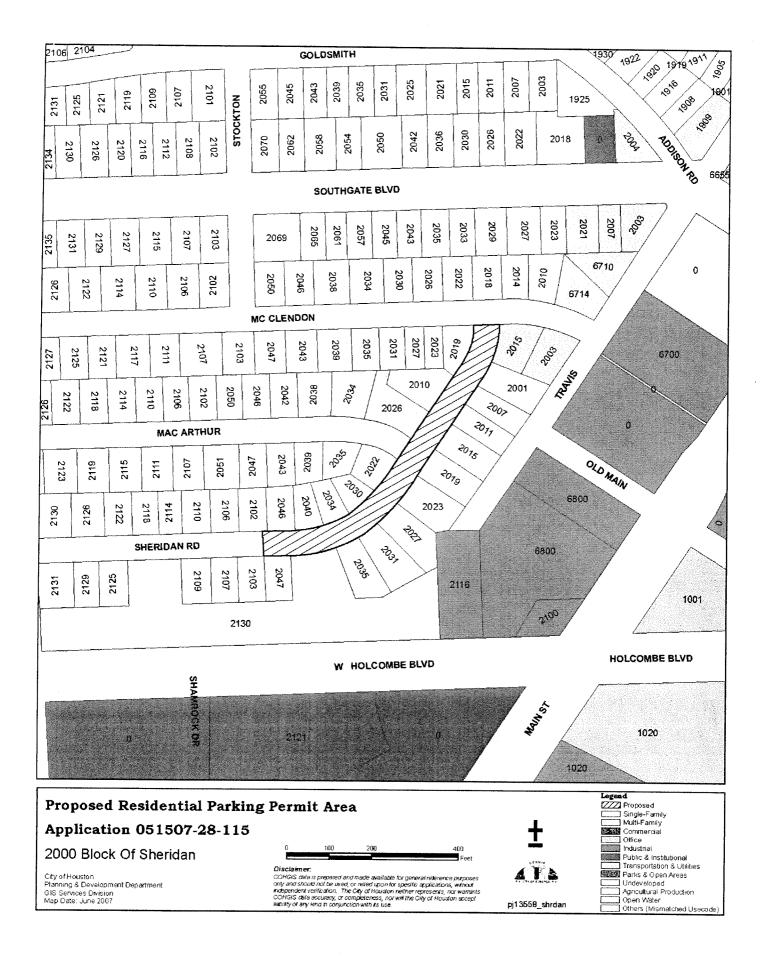
- Existing 'No Parking' restriction results in no on-street parking for residents; these restrictions were enacted to mitigate effects from commuter parking generated from the Medical Center, including traffic congestion, reduced safety and residential quality on the block.
- A parking survey was not required because of existing "No Parking" restrictions for the block.
- Neighborhood support is demonstrated by 66.67 percent of residents (out of 9 households affected) signing the petition in favor of the permit area and no negative public comments received.
- One resident opposed the petition and provided written comments at the public hearing.
- The posting of a parking permit area is the most cost-effective manner to resolve the parking problem.

Recommendations: Designate a Residential Parking Permit Area on both sides of the 2000 block of Sheridan, between MacArthur and McClendon, with regulations requiring a valid residential parking permit to park curbside from 9 am to 4 pm, Monday through Friday.

10/10/2007

Residential Parking Permit Areas Legend UNIVERSITY PLACE (SN#28) Existing Areas Proposed Areas Proposed Areas 0 1,000 2,000 4p00 051507-28-115: 2000 Sheridan City of Houston Planning & Devolopment Department GIS Services Division Map Date: August 2007 Disclaimer. COHGIS data is prepared and made available for general reference purposes only and should not be used, or relied upon for specific applications, without and permeter vertication. The City of Houston neither preparent, nor warrants COHGIS data accuracy, or completeness, nor will the City of Houston accept liability of any kind in conjunction with its use. pi13672_1





TO: Moyor via City Socretory	REQUEST FOR COUNCIL A	CTION	504	
TO: Mayor via City Secretary		T	RCA#	
SUBJECT: Extension of the reside Super Neighborhood of Midtown.		Category #	Page 1 of 4	Agenda Item#
FROM: (Department or other point of	of origin):	Origination D	ate	Agenda Date
Dawn R. Ullrich, Director				*** * * 0007
Department of Convention and Ente	rtainment Facilities	October 8, 20		OCT 1 7 2007
DIRECTOR'S SIGNATURE:	Melrih	Council Distr	icts affected:	
For additional information contact:		Date and iden	tification of n	rior authorizing
Liliana Rambo 🤇	Phone: 713-853-8193	Council Actio		
Maria Irshad	Phone: 713-853-8270	!		Motion 2003-1417
RECOMMENDATION: (Summary)		WAR AND THE TOTAL		
That City Council adopt a motion am	nending the parking regulations to	o extend the re	esidential par	king permit hours
for an existing permit area in the Sup Amount of Funding:	ber Neighborhood of Midtown.		T	
Not Applicable			F &A Budge	et:
	eneral Fund [] Grant Fund	[] Ente	rprise Fund	
	· · · · · · · · · · · · · · · · · · ·	i j Ente	i prise i unu	
[] Other (Specify)	-			
SPECIFIC EXPLANATION:				
In August 2001, City Council approvauthorizing the designation of residuation is deemed a problem for residuestion was designated by City Council approva	dential parking permit areas in sidents. To date, 77 permit area:	neighborhood	ds where exc	cessive commuter
It is recommended that the regulation 6:00 p.m. to 4:00 a.m., Monday thr Sunday. The Convention and Enter Works and Engineering (Traffic Engineering was held on August 2, and maps of the area are attached.	ough Sunday. Current hours a tainment Facilities Department ineering Branch) reviewed the a	are 9:00 p.m. (Parking Man pplication to a	to 2:00 a.m., agement Divi mend the hou	, Monday through ision), and Public urs. The required
The designation will be effective 60 residents of on-street parking regula Parking Management will, after 60 da	tions, update signs and review i	resident vehicl	e parking per	e City will notify rmit applications.
The maps attached show the propose	ed locations and previously appr	oved areas in	the vicinity, if	any.
cc: Marty Stein, Agenda Director Arturo Michel, City Attorney	Richard Smith	h, Public Work	s (Traffic Eng	gineering)
	REQUIRED AUTHORIZATION	ON		
F&A Director	Other Authorization	Other A	uthorization	
TO DIOCOLO	Other Authorization	Other A	umonzation	

Designation of Residential Parking Permit Areas: Findings

Application 032807-62-110

Permit Area and Restrictions Proposed by Applicant:

2500 Bagby, between Bremond and McGowen, west side, proposed restrictions from 6 pm to 4 am on Monday through Sunday.

Findings:


Testimony from the Parking Management Division, approval by the Public Works and Engineering – Traffic Engineering Division, and the public at the August 2, 2007 hearing leads the Parking Official to find:

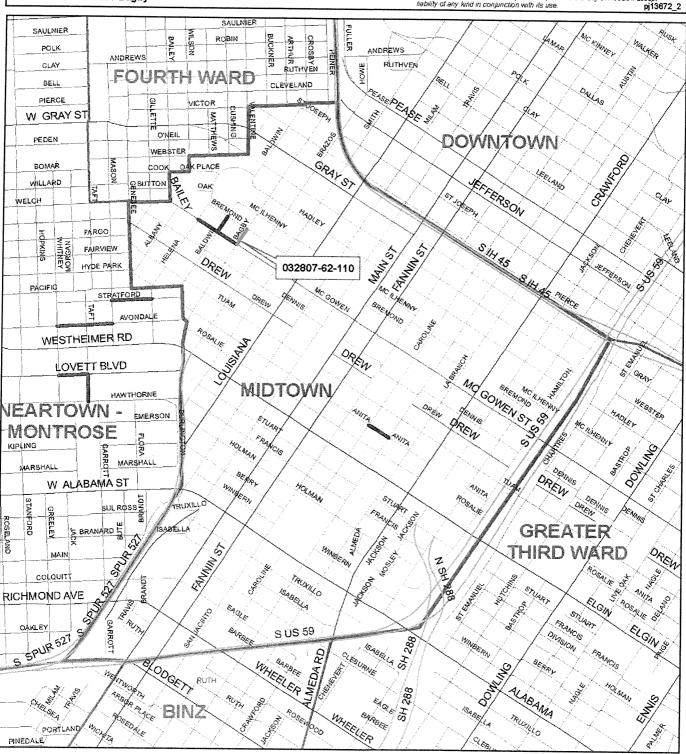
- A parking problem continues to exist outside the hours of the current parking permit regulations of 9 pm to 2 am, Monday through Sunday.
- More than 60 percent of the 10 available parking spots were occupied. More than 25 percent of cars parked curbside were commuter vehicles generated by patrons of retail establishments.
- Excessive commuter parking on the block creates traffic congestion and reduces safety and residential quality.
- Neighborhood support is demonstrated by 75 percent of residents (out of 8 households affected) signing the petition in favor of the permit area.
- No oral testimony in opposition was received at the August 2, 2007 hearing.
- Expanding the hours of the parking permit area is the most cost-effective way to resolve the parking problem.

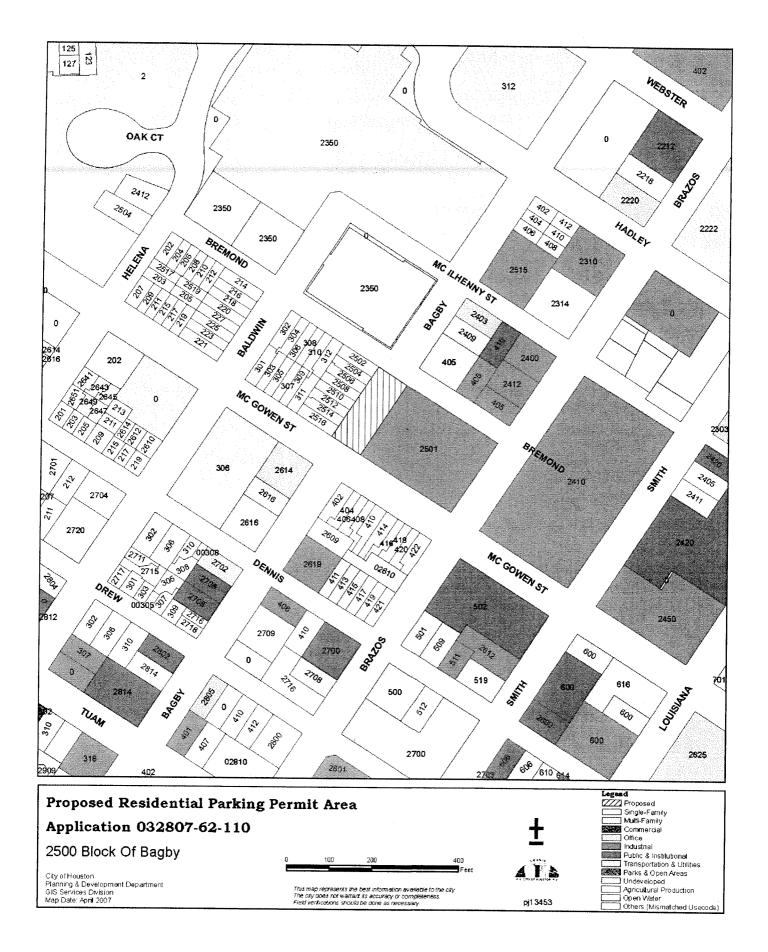
Parking Official Recommendation:

Expand the hours of the existing Residential Parking Permit Area on the west side of the 2500 block of Bagby to 6 pm to 4 am, Monday through Sunday.

10/10/2007







MOTION by Council Member Quan that the recommendation of the Director of the Planning and Development Department, for the designation of five residential parking permit areas and related parking regulations in the Super Neighborhoods of University Place, Midtown and Medical Center, be adopted, and the following five areas are hereby designated residential parking permit areas where on-street parking at the respective times of day and days of the week specified will require a valid permit:

Both sides of the 5500 block of Kent with regulations requiring a valid residential parking permit to park curbside from 9am to 4pm, Monday through Friday;

North side of the 300 block of McGowen with regulations requiring a valid residential parking permit to park curbside from 9pm to 2am, Monday through Sunday;

South side of the 400 block of McGowen (Bagby to Brazos) with regulations requiring a valid residential parking permit to park curbside from 9pm to 2am, Monday through Sunday;

West side of the 2500 block of Bagby with regulations requiring a valid residential parking permit to park curbside from 9pm to 2am, Monday through Sunday; and

Both sides of the 1900 block of Canterbury with regulations requiring a valid residential parking permit to park curbside from 9am to 4pm, Monday through Friday.

Seconded by Council Member Vasquez and carried.

Mayor Brown, Council Members Tatro, Galloway, Goldberg, Edwards, Wiseman, Ellis, Keller, Vasquez, Alvarado, Parker, Quan, Sekula-Gibbs and Berry voting aye Nays none

Council Member Robinson absent on personal business

PASSED AND ADOPTED this 25th day of November, 2003.

Pursuant to Article VI, Section 6 of the City Charter, the effective date of the foregoing motion is December 1, 2003.

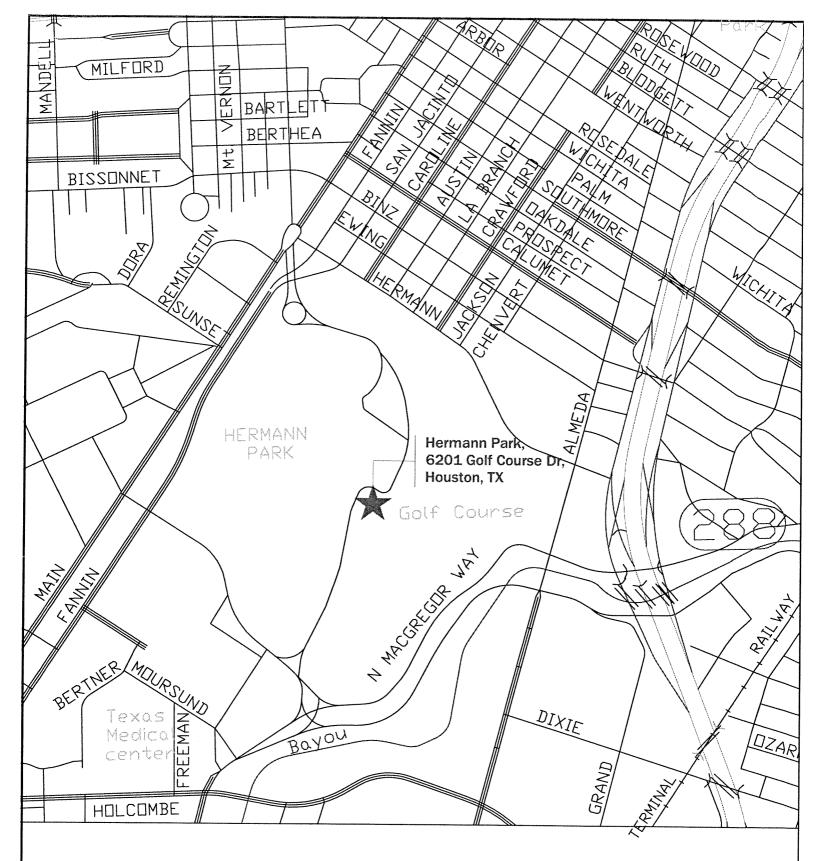
City Secretary

TO: Mayor via City Secretary REQUEST FOR COUNCIL ACTION SUBJECT: Accept Work Page Agenda Carrera Construction, Inc. 1 of 1 Hermann Park Electrical Upgrade Item, WBS # F-504D05-0011-4 FROM (Department or other point of origin): **Origination Date Agenda Date** General Services Department 10.09.07 OCT 1 7 2007 Council District(s) affected: **DIRECTOR'S SIGNATURE:** Issa Z. Dadoush, P.E. / 577 For additional information contact: Date and identification of prior authorizing Jacquelyn L. Nisby Phone: 713-247-1814 Council action: Ordinance No. 2006-0720; dated June 28,2006 Pass a motion approving the final contract amount of \$526,919.00, accept the work, RECOMMENDATION: and authorize final payment. Amount and Source of Funding: No Additional Funding Required F&A Budget: **Previous Funding:** \$559,690.00 Parks Consolidated Construction Fund 421 SPECIFIC EXPLANATION: The General Services Department recommends that City Council approve the final contract amount of \$526,919.00 or 4.96% over the original contract amount, accept the work and authorize final payment to Carrera Construction, Inc. PROJECT LOCATION: 6201 Golf Course Drive (533A) PROJECT DESCRIPTION: This project upgraded the central electrical control panel for Herman Park. The scope of work consisted of renovation of the existing west block building; replacement of the old existing switchgear with new modern switchgear; construction of a loading dock for access and abatement of the storage room floor in the clubhouse building. CONTRACT COMPLETION AND COST: The contractor completed the work within the contract time, plus an additional 123 days approved by Change Orders 1-3. The final cost of the project, including Change Orders 1-3 is \$526,919.00, an increase of \$24,919.00 over the original contract amount. The project design consultant and construction manager was M2L and Associates. PREVIOUS CHANGE ORDERS: Change Order 1 provided additional cost due to incorrect wage rates. Change Order 2 installed and reconfigured additional fencing around the service building. Change Order 3 installed an alarm for the building, rerouted power supply to the panel, and added an electrical recloser controller and transformer to existing equipment. IZD:WTH:JLN:LJ:ps C: Marty Stein, Mark Ross, Velma Laws; James Tillman IV; Jacquelyn L. Nisby; Dan Pederson REQUIRED AUTHORIZATION **CUIC ID # 25WTH52 General Services Department:** Other Authorization: Parks and Recreation Department: NOT Wendy Heger Wendy Teas Heger, AIA

Joe Turner

Director

Chief of Design & Construction Division F&A 011.A REV. 3/94 7530-0100403-00



Hermann Park Electrical Upgrade 6201 Golf Course Dr., Houston, TX

COUNCIL DISTRICT "D"

KEYMAP No. 533A

TO: Mayor via City Secretary

REQUEST FOR COUNCIL ACTION

Page	Agenda Item
1 of 2	Januarioni,
	X
G	T 1 7 2007
orior authori	zing
. 2004	
1-607 505 5	
t of \$7,565,7	31.00, accept the
F & A Budget:	
· « A Budy	Jet.
	Agenda Da

SPECIFIC EXPLANATION: On January 25, 2005, City Council awarded a Design/Build contract to SpawGlass Construction Corporation for the Westside Command Station Repairs. The project advanced in five phases. SpawGlass submitted five Guaranteed Maximum Price (GMP) proposals for construction services for a total amount of \$8,051,618.00. The General Services Department recommends that City Council approve the final construction amount of \$7,589,096.00 or -5.74 of the original construction amount, accept the work, and authorize final payment to SpawGlass Construction Corporation.

PROJECT LOCATION: 3203 South Dairy Ashford (488Z)

PROJECT DESCRIPTION: The scope of work for construction removed the existing foundation and sub-soils; repaired all damaged structural members, floor slab, foundation, utilities, and HVAC system; replaced the ground floor to its original condition and installed piers to create a structured slab. Removed the interior slab portion of the first level, including sub soils, to provide a void, reinforced with concrete, and installed structural slab. Constructed interior of the first floor to meet the needs of the Houston Police Department. Constructed a floodwall surrounding the electrical room and emergency generator yard (including building transformer). Relocated underground electrical to overhead and installed a floodwater pumping station to remove water from within the electrical area.

PREVIOUS HISTORY AND PROJECT SCOPE: On May 17, 2006, City Council appropriated an additional \$450,000 to the contract to provide for additional design and construction services, which included installation of a smoke purge system, additional fire sprinklers, build out for Harris County jail requirements, electrical conduit and under-slab fire alarm wiring, and installation of flood protection for the electrical supply/distribution room.

REQUIRED AUTHORIZATION CUIC # 25WTH41 General Services Department: **Houston Police Department:** NOT

Wendy Teas Heger, AIA

Chief of Design & Construction Division

Harold L. Hurtt Chief of Police

	Date:	Subject:	Accept Work		
	·		SpawGlass Construction Corporation Westside Command Station Repair Project WBS No. G-000020-0005-4	Originators Initials WKW	Page 2 of 2
- {				1	1

CONTRACT COMPLETION AND COST: SpawGlass completed the work within the contract time, plus an additional 120 days approved by Change Order 2. The final cost of construction, including Change Orders 1-3 is \$7,589,096.00, a decrease of \$462,522 from the original construction amount.

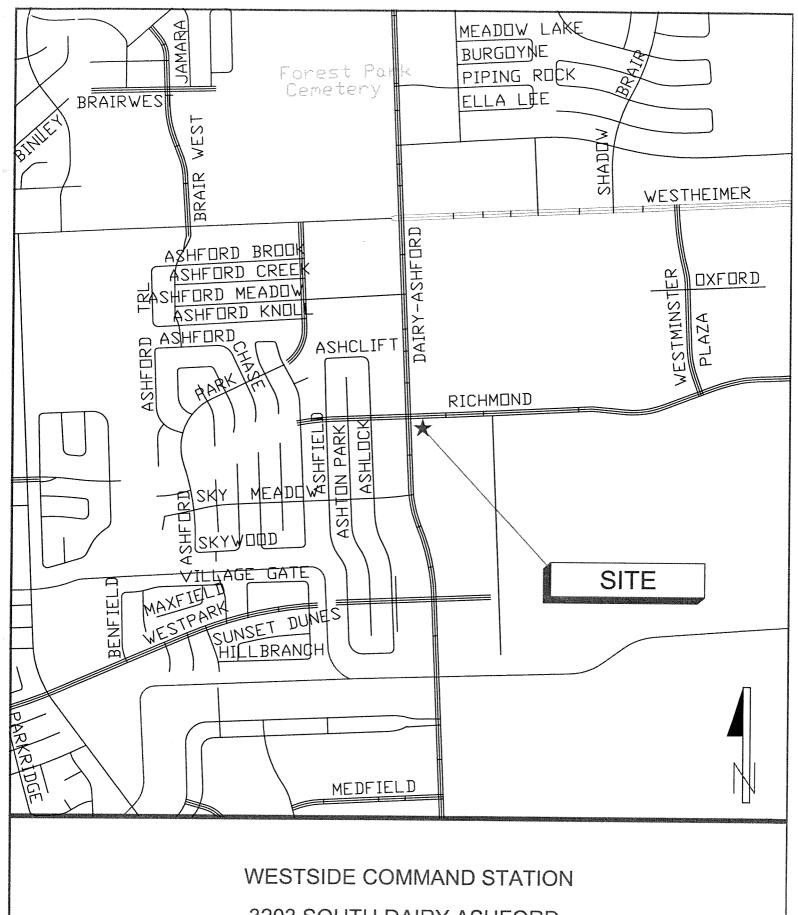
PREVIOUS CHANGE ORDERS: Change Order 1 was a deductive change order that deleted the floodwall and associated work to bring the project into budget. Change Order 2 added 120 days for installation of flood protection of the electrical supply/distribution room to localize flood mitigation. Change Order 3 constructed and installed an equipment counter, speakers in bullet resistant glass separating front desk officers from the general public in lobby, keypad locksets to limit access from lobby to secured areas, and repaired the second floor men's restroom.

M/WBE PARTICIPATION: The M/WBE goal for construction services was 17%. SpawGlass achieved 16.37% M/WBE participation and received a satisfactory rating. The Council Committee on Minority/Women Business Enterprise and Small Contractor Development and Contract Compliance reviewed this matter on October 8, 2007 and voted to recommend it to City Council.

IZD:WTH:JLN:MCP:WKW:maw

CC:

Issa Z. Dadoush
Jacquelyn L. Nisby
Marty Stein
Assistant Chief Kirk Munden
Joseph Kurian A/A
Kim Nguyen A/A
James Tillman
File

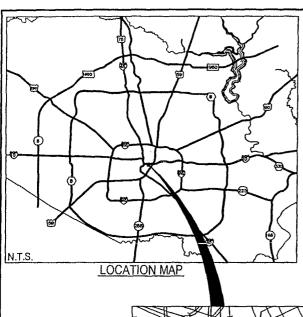


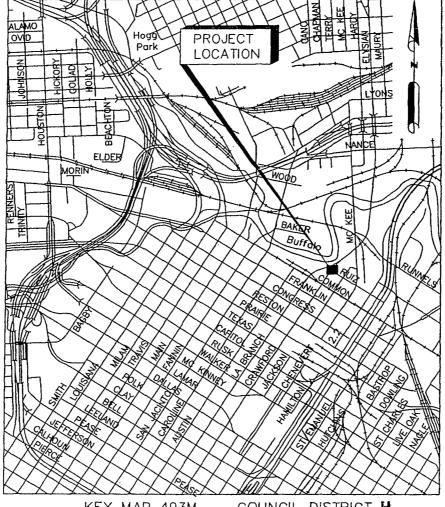
3203 SOUTH DAIRY ASHFORD

COUNCIL DISTRICT "G"

KEY MAP NO. 488Z

CUID ITOT- Assert XV-1-C-	Y I D' Y	Y	G	T =	
SUBJECT: Accept Work for Outfall Replacement and Reg				Page 1 of 1	Agenda Item #
					9
FROM (Department or othe	r point of origin):	Orig	ination Date	1	Agenda Date
Department of Public Works	and Engineering		10-10-0	•	OCT 1 7 2007
DIRECTOR'S SIGNATURE:	A	Cou	ncil District affecte	d:	
1 muls Mr	5100505		D, H		JM.
Michael S. Marcotte, P.E., DI		a a sa	D, 11		
For additional information	entact:		and identification	of prior au	thorizing
		Cour	ncil action:		
J. Timothy Lincoln, P.E.	Commence of the commence of th				
Senior Assistant Director	Phone: (713) 83		#2006-509 dated 05		
RECOMMENDATION: (Sum			ntract Amount of \$82	21,147.84 v	which is 1.13% over the
original Contract Amount, acc	*				
Amount and Source of Fund Total original appropriation of	-		ents Commercial Pa	ner Series F	Frund No. 49R
					, 1 and 110. 47K.
SPECIFIC EXPLANATION:					
PROJECT NOTICE/JUSTIFIC	CATION: This project was	part of the Storm	Drainage Capital Im	provement	Program (CIP) and was
required to provide drainage in	mprovements to alleviate fl	looding at the sub	ect locations.		8 ()
DECORPTION/COOPE, The	D. '- C44'-4	. 1 . 64			
DESCRIPTION/SCOPE: The an existing storm sewer outfa	Kuiz Street project consiste	ed of the installati	on of a new storm ser	wer trunk sy existing of	stem and replacement of
appurtenances. Omega Engine					
& T Enterprises, Inc. with an o				1	J
LOCATION. The musical lace	tions out to Callaria.				
LOCATION: The project loca	tions are as follows:				
	Locations		Key Map	<u> </u>	Council District
1. Ruiz Street: From Crawford			493M		Н
2. Regg Ditch: From West Or	em Drive to Tidewater Dri	ve	572J		D
CONTRACT COMPLETION A	AND COST: The Contract	tor, TJ & T Enter	rprises, Inc., has con	npleted the	work under the subject
Contract. The project was com	pleted within the Contract	Time. The final	cost of the project,	including o	verrun and underrun of
estimated bid quantities and pr	eviously approved Change	Order No.1 is \$8	321,147.84, an increa	ase of \$9,14	17.84 or 1.13% over the
original Contract Amount.					
The increase cost is a result of J	oreviously approved Chang	re Order No. 1 and	d differences betwee	n nlanned a	nd measured quantities
This increase is primarily due t					
No. 23 – Remove and dispose	of reinforced concrete slop	e paving (all thic	kness), which were	necessary to	complete the Work.
MANDE DADTICIDATION, TE	one was no M/WDE coal C				
M/WBE PARTICIPATION: Th	ere was no IVI/ WBE goal to	or this project.			
MSM:DWK:JTL:JAK:JM:ha					
)					
ce: Michael Ho, P.E. Vo	elma Laws Craig Foster	· · · · · · · · · · · · · · · · · · ·			5051-01 - CLOSEOUT
E& A Budget:	T	ED AUTHORIZA		С	UIC ID# 20JM08
F&A Budget:	Other Authorization:	Other A	authorization:		NOT
		W	UUK		
			* ~~/ }_	morame of the same	
		1	W. Krueger, P.E., De		tor
		Enginee	ring and Constructio	n Division	





N.T.S.

KEY MAP 493M

COUNCIL DISTRICT H

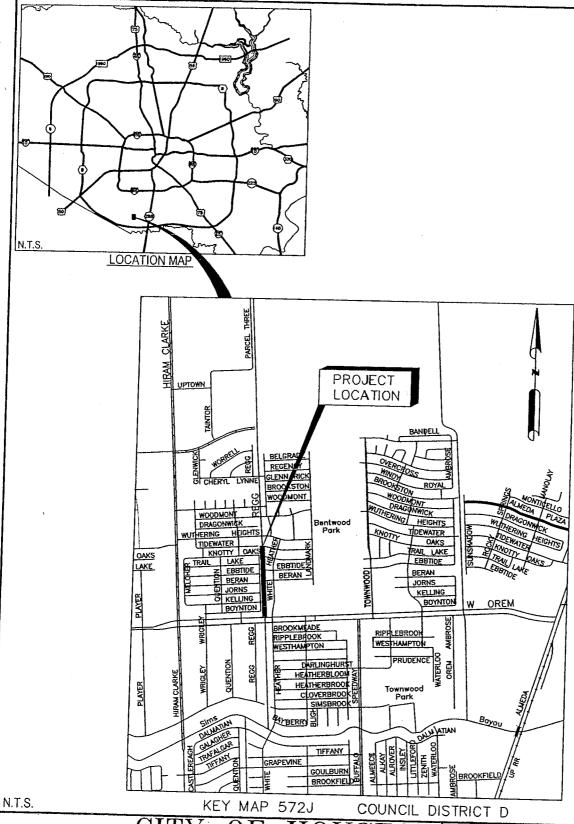
DEPARTMENT OF PUBLIC WORKS AND ENGINEERING

LOCAL DRAINAGE PROJECTS
(GFS NO. M-0126-S6-3, FILE NO. SM5051-01)
RUIZ STREET STORM SEWER OUTFALL REPLACEMENT



PROJECT LOCATION
MAP

APRIL, 2006





DEPARTMENT OF PUBLIC WORKS AND ENGINEERING

LOCAL DRAINAGE PROJECTS (GFS NO. M-0126-S6-3, FILE NO. SM5051-01) REGG DRIVE DITCH REHABILITATION



OMEGA ENGINEERS, INC.

PROJECT LOCATION MAP

APRIL, 2006

Centerpoint Energy – Bracing Existing Power Poles, which were not necessary to complete the work.

Other Authorization:

F&A Director:

<u>M/WBE PARTICIPATION</u>: The M/WBE goal for this project is 17.00%. According to Affirmative Action and Contract Compliance Division, the actual participation was 17.05%. Contractor's M/WBE performance evaluation was satisfactory.

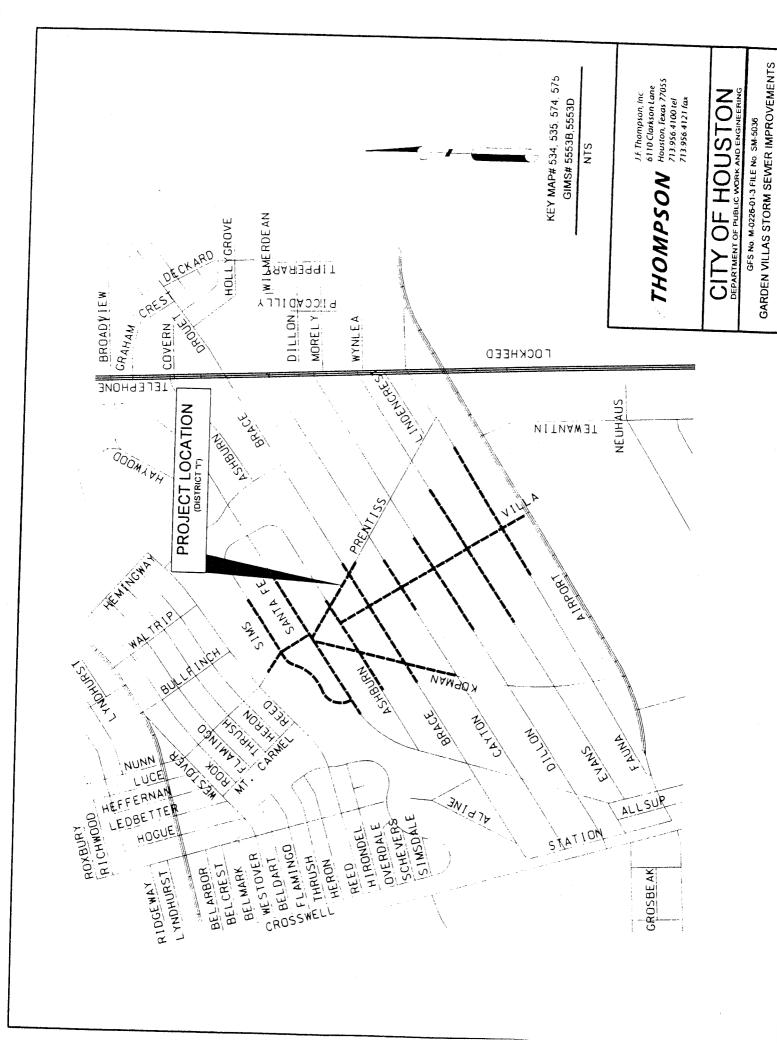
Other Authorization:

Daniel W. Krueger, P.E., Deputy Director Engineering and Construction Division

CUIC ID # 20HA02

REQUIRED AUTHORIZATION

SUBJECT WBS No.	Γ: Accept Work for Garden V M-000226-0001-4.	illas Storm Sewer Improvements,	Originator's Initials	Page 2 of 2
ISM:JTL:JK:SA:h	la \PROJECT FOLDER\M-0226-01-3-GardenVillas\Closeout\R6	CA\RCA - Closeout.doc		2 01 2
elma Laws	Michael K. Ho, P.E.	Craig Foster	File No.: SM5036-21.0	



VICINITY MAP

TO: Mayor via City Secretary	REQUEST FO	R COUNC	IL ACTION				
SUBJECT: Request for the all alley from Fowler Street to Pa and 7 through 12, Block 44, i	oandonment and sale of a 15 orker Street, between Lots 1	-foot-wide	Category # 7	Page	Agenda Item #		
014	a the Brainer Fradition. 12	n cer 318-			11		
FROM (Department or other	point of origin):		Origination Da	<u> </u> te	Agenda Date		
		es a servició	10-11		OCT 1 7 2007		
Department of Public Works as		***************************************			001111001		
DIRECTOR'S SIGNATURE			Council District				
Michael S. Marcotte, P.E., DEI	-			P5M			
For additional information co			Key Map: 492H				
	(140		Date and identification:	fication of prid	or authorizing		
Nancy P. Collins Senior Assistant Director-Real	Phone: (713) 837-0881						
RECOMMENDATION: (Summary) It is recommended City Council approve a council motion outhorizing the							
abandonment and sale of a 15 through 12, Block 44, in the Br	-100t-wide alley from Fow	ler Street to	Parker Street, be	etween Lots 1	through 6 and 7		
Amount and Source of Funding: Not Appli	aabla			F & A Budg	et:		
SPECIFIC EXPLANATION:							
Robert C. Orr, Jr. and Paul J abandonment and sale of a 15-through 12, Block 44, in the Br construct a three-story mixed us	-foot-wide alley from Fowl unner Addition. Robert C.	er Street to Orr, Jr. and	Parker Street, be Paul J. Dobrows	etween Lots 1 ki. the abutting	through 6 and 7		
This transaction is Part One of council motion acknowledging transaction requirements include forward a subsequent recomme and sale. The Joint Referral Co	the concept of the subject ling those enumerated belondation to City Council rec	t request. w, the Deputesting pas	Upon the applicate partment of Public sage of an ordinal	nt satisfactorily C Works and I	y completing all Engineering will		
1. The City abandon and sell a through 12, Block 44, in the	15-foot-wide alley from For Brunner Addition;	wler Street	to Parker Street, b	etween Lots 1	through 6 and 7		
2. The applicant be required to (Mylar) survey plat and field	furnish the Department of notes of the affected proper	Public Wor	ks and Engineerin	ng with a durat	ole, reproducible		
3. The applicant be required to manhole in Parker Street to and (b) construct an 8-inch s intersection of Lillian Street and under the proper permits;	the manhole in Fowler Streamitary sewer line from the and Fowler Street. All of the	et and pay t subject alle	the depreciated va v south to the 18-	llue for the sar	nitary sewer line		
psm\sy8-014.rc1.doc	REQUIRED AU	THORIZA	TION	CUIC #20PS	SM8896		
F&A Director:	Other Authorization:		her Authorization	n:			
			LL.				
			Sto	es_			
			drew F. Icken, De nning and Develo		Division		
		1 14	and Develo	burent per vices	DIMISIOII		

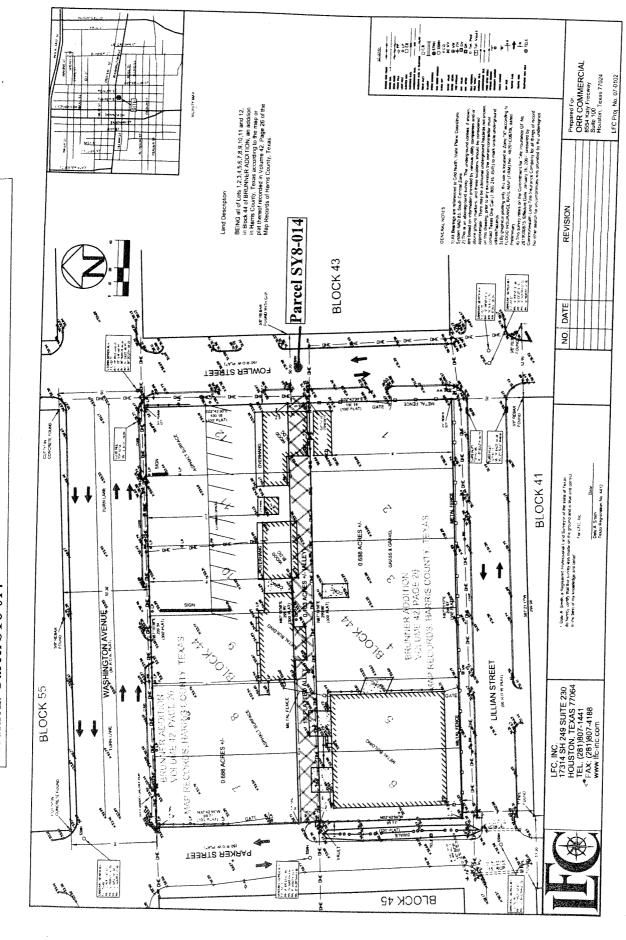
			·	
-14	•	Subject: Request for the abandonment and sale of a 15-foot-wide alley from Fowler Street to Parker Street, between Lots 1 through 6 and 7 through 12, Block 44, in the Brunner Addition. Parcel SY8-014	Initials	Page
- 1				

- 4. The applicant be required to cut, plug, and abandon the 1-inch water line in subject alley from Fowler Street west to its terminus and pay the depreciated value for the water line. The foregoing item must be completed at no cost to the City and under the proper permits;
- 5. The applicant be required to prepare drawings that show all public utilities (sanitary sewer and water) that are to be abandoned, relocated, and constructed as part of this project and submit drawings to the Office of the City Engineer for plan review and approval. A copy of the council motion shall be attached to the plan set when it is submitted for plan review;
- 6. In the interest of expediting the abandonment and sale process, the applicant may choose to provide the City with a Letter of Credit (LOC), subject to the City's concurrence, covering the estimated construction cost for work required in Items 2 and 3 above in lieu of performing such work prior to finalization of the ordinance for this transaction. Should this option be selected, the applicant will be required to provide a LOC showing the City of Houston as beneficiary and in the amount of the estimated construction cost approved by the City. The LOC will be for a specific time period which may be less than but not longer than twelve months from the effective date of the ordinance for the transaction. Upon the applicant's satisfactory completion of the construction-related work as evidenced by written inspection clearance/approval by the Office of the City Engineer, PWE, at the applicant's request the City will release the LOC;
- 7. The applicant be required to obtain a letter of no objection from each of the privately owned utility companies for the alley being abandoned and sold;
- 8. The Legal Department be authorized to prepare the necessary transaction documents; and
- 9.Inasmuch as the value of the property interest is expected to exceed \$25,000.00, that the City Council appoint the following two independent real estate appraisers to establish the value Michael Copland and Frank Flores.

MSM:NPC:psm

c: Phil Boriskie
Marlene Gafrick
Daniel W. Krueger, P.E.
Arturo G. Michel
Marty Stein
Jeff Taylor

Request for the abandonment and sale of a 15-foot-wide alley from Fowler Street to Parker Street, between Lots 1 through 6 and 7 through 12, Block 44, in the Brunner Addition. Parcel SY8-014



10. Mayor via City Secretary REQUEST FOR		1011		
SUBJECT: The Houston Fire Department requests approval purchase of RIT Group Search System Kits utilizing funds		Category #	Page 1 of 1	Agenda Item
FROM (Department or other point of origin): The Houston Fire Department		10-12-07	OC Agenda	T 1 7 2007 Date
DIRECTOR'S SIGNATURE:		Council District	affected	•
Phil Boriskie, Fire Chief	hig	All		
For additional information contact:		Date and identifauthorizing Cou		
Captain Karen DuPont 713.247.4049		0		
RECOMMENDATION: (Summary) The Fire Chief recommends that Council Approve Search System Kits.	the HGAC co	ntract purchase	of RIT (Group
Amount of Funding \$78,841.00	F & A Budge	et:		
SOURCE OF FUNDING: [] General Fund	[XX] Grant	Fund [1 Entern	rise Fund
[] Other (Specify) Fund 5030 (UASI 2005 grasses) SPECIFIC EXPLANATION: The Houston Fire Department recommends Co Group Search kits from Fisher Scientific utilizing to the purchase of this search aid is consistent with the purchase of this search aid is consistent with the purchase of this search aid is consistent with the purchase of this search aid is consistent with the purchase of this search aid is consistent with the purchase of this search aid is consistent with the purchase of this search aid is consistent with the purchase of this search aid is consistent with the purchase of this search aid is consistent with the purchase of this search aid is consistent with the purchase of this search aid is consistent with the purchase of the purchase of this search aid is search aid in the purchase of th	uncil approve he HGAC Cont	ract and UASI	2005 gra	int funds.
The purchase of this search aid is consistent wis safe as possible while performing a search for implement this type of search system was made review reports of firefighter deaths and near mis (IDLH) environments are typically low to no visib assist search crews in maintaining crew integrity crew. It is ideally designed for large spaces such will allow crews to range farther apart and still be	victims in host after reviewing is reports. Imi ility, hot and to by providing a as warehouse:	tile environmen g NFPA recomi mediate Dange oxic environmer direct link betw s, large box sto	its. The mendation of the tender to Life on the tender	decision to ons, incident and Health s device will Captain and
Each kit consists of one 200 foot Primary line maked Kevlar. The Primary line carries a temperature ratensile strength. The kit also includes three retrathe Primary line by carabiner. Each retractable lipolyester covered in Kevlar. The device carworkmanship.	ting of 860 deg actable lines. I ne is 20 feet lo	grees Fahrenhe Each line clips ong, 6mm in dia	it and a individua ameter a	7600 pound ally onto the and made of
REQUIRED AU				
F&A Director Other Authoriza	tion:	Other Autho	rization:	

TO: Mayor via City Secretary REQUEST FOR COUNCIL ACTION

2 34	SUBJECT: The Houston Fire Department requests Council ap purchase of a large capacity Positive Pressure Ver through HGAC.	proval for the ntilation device	Category #	Page 1 of 1	Agenda Item	
	FROM (Department or other point of origin): Houston Fire Department	29	0-12-07	0CT Agenda	1 7 2007 Date	
NG	DIRECTOR'S SIGNATURE: Fire Chief Phil Boriskie	hi	ouncil District All	affected	1:	
•	For additional information contact: Captain Karen DuPont 713.247.4049		ate and identif thorizing Cou			
	RECOMMENDATION: (Summary) The Fire Chief recommends the approval of request for the purchase a large capacity ventilation device utilizing the HGAC contract and UASI grant funds.					
	Amount of Funding \$82,200.79	F & A Budget:				
	SOURCE OF FUNDING: [] General Fund	[xx] Grant F	und [] Enter	orise Fund	
	[] Other (Specify) Fund 5030 (UASI 2005 gran	t fund)				
	SPECIFIC EXPLANATION:			\		
	The Houston Fire Department recommends Coupositive pressure ventilation (PPV) device from Meand UASI grant funds.	ncil approve t etro Fire Appar	he purchase atus, utilizing	of a la the HG	rge capacity AC Contract	
	The PPV device will be used for ventilation of high-rise buildings, large open warehouse or mall type spaces to quickly and efficiently remove smoke and gases. It is trailer mounted and does not add any appreciable maintenance cost to the fleet. Trailer mounting also facilitates being towed by a variety of prime movers already within our fleet and allows the unit to be re-positioned manually to reach points that are difficult to access.					
	The PPV device features a six-blade propeller and is fabricated of solid carbon fiber material. It is at least forty eight inches in diameter and has a 160Hp engine with multiport fuel injection. Additionally, It has a hand held remote control that controls, throttle, pitch, elevation, tilt, rotation, strobe and lighting. The fan unit can be elevated to reach above grade openings. The PPV device comes with a two year warranty on the entire unit.					
	REQUIRED AUT	HORIZATION	71/1 day			
	F&A Director Other Authorization		Other Autho	rization:		

R

•					
	REQUEST FOR COUN	CIL ACTION			
TO: Mayor via City Secretary				RC	A# 7633
Subject: Amend Council Motion No. 2006-0977, passed 10/24/2006 to Purchase Additional Perennial Rye Grass Seed for the Parks & Recreation Department S23-N22039-A1		Category #	Page 1 of 1	Agenda Item	
FROM (Department or other partment or other part	point of origin):	Origination Date		Agenda Date	
	Purchasing Agent October 09, 2007 oce and Administration Department		OCT 1 7 2007		
DIRECTOR'S SIGNATURE	Wille	Council Distr B, D, F, G,			
For additional information con Daniel Pederson	tact: Phone: (713) 845-1248	Date and Idea		orior authoriz	ing
Ray DuRousseau	Phone: (713) 247-1735	Council Motion 2006-0977, passed October 24			October 24,
RECOMMENDATION: (Summare Amend Council Motion No. seed for a total increase of	mary) 2006-0977, passed October 24, \$58,716.00 for the Parks & Recr	2006, to purc eation Depart	hase additic ment.	onal perennia	al rye grass
Award Amount: \$58,716.00)			F & A Budge	et

\$14,839.00 - Parks General Fund (1000) \$43,877.00 - Parks Special Revenue Fund (2100)

\$58,716.00 - Total

SPECIFIC EXPLANATION:

The City Purchasing Agent recommends that City Council amend Council Motion No. 2006-0977, passed October 24, 2006, to purchase additional perennial rye grass seed for a total increase of \$58,716.00 for the Parks & Recreation Department and that authorization be given to issue a purchase order to the awarded supplier, Pro Alliance. These seeds will be used for the annual winter seeding of Brock Park Golf Course, Gus Wotham Park Golf Course, Memorial Park Golf Course, Sharpstown Park Golf Course, Law Park Golf Course, and Hermann Park.

In September 2006, as a result of advertising this bid in accordance with the requirements of the State of Texas bid laws, bids were received from six suppliers of perennial rye grass seeds. The bid document included a provision that allows the City to request additional perennial rye grass seeds through November 1, 2007 provided the supplier agrees to honor its original bid. Pro Alliance has agreed, in writing, to honor its original unit prices for the two types of perennial rye grass seed.

This purchase consists of 50,500 pounds of perennial rye grass blend with Pizzazz/Paragon turf type and 5,300 pounds of Poa Trivialis greens blend with Stardust. The specified varietal seed blends have a high tolerance for stress, shade, traffic and reduced drought tolerance levels. The weather conditions this year have been consistent with last year's conditions. Therefore, the Department elected not to change the seed blend and exercise its option to purchase additional perennial rye grass seed at the same prices it paid last year. By doing so, it is projected that the City will save as much as 8.78% per pound as well as save the administrative costs associated with re-bidding this requirement.

Buyer: Roy Breaux

	REQUIRED AUTHORIZA	TION	(1/0)
F&A Director:	Other Authorization:	Other Authorization:	*****

	_	
1	$\overline{}$	
- 1		
13	K.	
	_	

	REQUEST I	FOR COUNC	CIL ACTION			
TO: Mayor via City Secretary	•				RCA	# 7531
Subject: Formal Bids Received f				Category #	Page 1 of 2	Agenda Item
Replacement Parts and Repair	Services for Vario	ous Departn	nents	4		
S36-S22365						1 1
						/3
FROM (Department or other point	of origin).	I	Origination I) ata	Agenda Date	
Calvin D. Wells	or origin).		Origination 1	rate		
City Purchasing Agent			October (12 2007	nct 1	7 2007
Finance and Administration Dep	partment		000000	32, 2007		
DIRECTOR'S SIGNATURE	, di il		Council Distr	ict(s) affected		
V / / / / / / / / / / / / / / / / / / /	112		All	ici(s) affecteu		
For additional information contact:				tification of r	rior authorizin	1σ
Øan Gutierrez	Phone: (713) 83	7-9214	Council Actio		71 101 autil01 1211	15
Desiree Heath	Phone: (713) 24					
RECOMMENDATION: (Summary			······································			
Approve an award to Lawrence		thins on its l	low hid in an	amount not	to exceed \$5	504 671 00
for automotive Caternillar diese	l replacement par	ts and rena	ir services fo	r various de	nartmente	004,071.00
To automotivo, outorpinar diese	for automotive, Caterpillar diesel replacement parts and repair services for various departments.					
					F & A Budget	-
Estimated Spending Authority:	\$504,671.00				1 Co / L Duage	•
	, , , , , , , , , , , , , , , , , , , ,					
\$385,416.00 General Fund (1)	000)	***************************************				
\$119,255.00 Fleet Managemei						
\$504,671.00 Total	(,					
SPECIFIC EXPLANATION:			+	· · · · · · · · · · · · · · · · · · ·		
The City Purchasing Agent r	ecommends that	City Cour	ncil approve	an award	to Lawrence	Marchall a
Dealerships on its low bid in	an amount not	to exceed	\$504 671 0) for autom	notive Cator	pillar diacal
replacement parts and repair so	ervices for various	s denartme	nte It is fur	thor reques	tod that auth	pilial ulesel
given to make purchases, as n	eeded for a 60-n	nonth torm	This awar	d consists s	f cutomotivo	Onzation be
diesel replacement parts: which	eeded, for a 00-ri	nonui teimi.	i ilis awan	u consists o	i automotive	, Caterpillar
diesel replacement parts; which	i includes, but ar	e not limite	ed to, injecto	or pumps, s	olenoid oil va	alues, turbo
chargers, seals, gaskets, and b	ells to be used by	y the Public	vvorks & E	ngineering, i	Parks & Reci	reation, and
Solid Waste Management Depa	rtments to mainta	in and repa	ır Caterpillar	diesel engir	nes used in v	ehicles and
equipment citywide. This award	l also includes a 🖁	\$182,702.00) labor comp	onent for th	ose services	that cannot
be performed by City Maintenan	ce personnel.					
This is a price list solicitation.	The best discount	which dete	rmines the I	ow bid for a	price list is t	the best bid
received for quantities of high-u	se items selected	l as sample	pricing item	s based on	the current n	eeds of the
Department. The bid total for	sample pricing ite	ems does n	ot represent	the total a	mount to be	purchased:
rather, this award recommendat	ion is for the total	estimated of	expenditures	projected o	ver the 60-m	onth period
based on the low bid submitted	or the representat	tive sample	s.	. ,	v	
	·	•				
This project was advertised in a	ccordance with th	e requirem	ents of the S	tate of Texa	s bid laws	Twenty-one
prospective bidders viewed the	solicitation docu	ument on S	SPD's e-bide	dina wehsit	and three	hids were
received as outlined below:			o. D o o b.a.	anig wobon	s, and thice	bids were
COMPANY	SAMI	PLE PRICI	1G			
1. Lawrence Marshall Dea						
2. Chastangs Bayou City Fo						
3. CBM Fleet Services LLC	· •					
J. ODIVI FIEEL SELVICES ELC	\$4,62	.7.91				
	#5 #4 V # 14==					
F&A Director:		D AUTHORI	ZATION	0.1		
T&A DIRECTOR:	Other Authoriza	auon:		Other Author	ization:	

Date: Subject: Formal Bids Received for Automotive, Caterpillar Diesel Replacement Parts and Repair Services for Various Departments S36-S22365	Originator's Initials VK	Page 2 of 2
---	--------------------------------	-------------

M/WBE Subcontracting:

This bid was issued with an 11% goal for M/WBE participation. Lawrence Marshall Dealerships has designated the below-named company as its certified M/WBE subcontractor. The supplier will use the towing service to transport City vehicles for repair services.

NAME

TYPE OF WORK

DOLLAR AMOUNT

Dave's Wrecker Service

Towing Services

\$55,513.81

The Affirmative Action Division will monitor this award.

Buyer: Valerie Player-Kaufman

Estimated Spending Authority

Department	FY08	Out Years	Total
Solid Waste Management	\$39,236.00	\$196,180.00	\$235,416.00
Parks & Recreation	\$20,000.00	\$130,000.00	\$150,000.00
Public Works & Eng	\$15,000.00	\$104,255.00	\$119,255.00
TOTAL	\$74,236.00	\$430,435.00	\$504,671.00

HCD07-192

TO: Mayor via City Secretary REQUES	ST FOR COUNCIL ACTION	07-Regen	icy Park /	Apart mer	nts
SUBJECT: Resolution approving issual	9 1		Page	Agenda Item	
Finance Corporation of tax-exempt mul	ids to		1 of <u>2</u>	#	
finance acquisition, construction and ed	quipping of Regency Park				1/2
Apartments.					10
FROM (Department or other point of orig	gin):	Origination		Agenda D	ate
Richard Celli, Director	Richard Celli, Director		5-07	_	
Housing and Community Development	Department			00	T 1 7 2007
DIRECTOR'S SIGNATURE:			strict affect man - Dis		
For additional information contact:		Date and ic	dentification	on of prio	r authorizing
Renee Carrington, Assistant Dir	ector	Council ac			
Phone: 713-868-8338			Non	e	
RECOMMENDATION: (Summary)					
Adoption of a Resolution Approving Issu	uance by Houston Housing F	inance Co	rporation	of one ser	ries of Multifamily
Housing Revenue Bonds for Regency F	Park Apartments in an amoui	nt not to ex	ceed \$14	,000,000.	
Amount of Funding:				F&A Bud	get:
There is no City fu	unding or liability.				
SOURCE OF FUNDING [] Go	eneral Fund [] Gran	t Fund	[]	Enterprise	Fund
[X] Other (Specify) Multifamily Ho	using Revenue Bonds				
SPECIFIC EXPLANATION:					
The City has created the Houston Housi					
persons of low and moderate income wi					
Apartments, LP, a Texas limited partner					
Development, L.L.C., whose managers					
Henson Investments, Inc., Resolution R the Corporation for bond financing to ac					an application to
line corporation for bond financing to ac	duile, constituct and equip is	legency i a	iik Apaitii	icilis.	
Regency Park Apartments is a 252-ur	nit multifamily housing proje	ct. It will	be locate	d in Cou	ncil District F at
10600 Southdown Trace Trail, Houston					
bonds, the Borrower elected to set aside					
not exceed 60% of the area median in	ncome. On September 13,	2007, the	Texas De	epartment	of Housing and
Community Affairs approved four percer			ct. The B	onds will b	oe secured by the
Trust Estate as described under the Ind	enture with respect to the Bo	onds.			·
The Degree wer is a subject of the s	and the projection of the	A france Dec			
The Borrower is a private, for-profit entity	and the project is not exemp	t from the p	ayment of	ad valore	m property taxes.
	REQUIRED AUTHORIZAT	ION			
F&A Director:	Other Authorization:		Other Au	ıthorizatio	on:

Date 09-25-07

Subject: A Resolution approving issuance of bonds for Regency Park Apartments project.

Originator⊡s Initials

Page <u>2</u> of <u>2</u>

On August 21, 2007, the Corporation held a public hearing as required by federal tax law. On September 25, 2007, the Corporation's Board of Directors approval a resolution authorizing the issuance of tax-exempt bonds in an aggregate principal amount not to exceed \$14,000,000.

Although the City has no obligation or liability with respect to the Bonds, Federal tax law and the Corporation's Articles of Incorporation and Bylaws require City Council approval prior to the sale and delivery of such Bonds to the initial purchaser. Under the Corporation's Articles of Incorporation and Bylaws City Council approval of the official statement with respect to the bonds is required.

The Department recommends that City Council adopt the resolution to authorize the issuance of the Bonds. This agenda item has been submitted to the Housing and Community Development Committee for review at its October 9, 2007 meeting.

RC:RC

City Secretary Mayor's Office Legal Department

	TO: Mayor via City Secretary REQUEST FOR SUBJECT: An ordinance amending Chapter 7 of the Cod Ordinances, Houston, Texas relating to Metal Recycling E Second-Hand Metal Dealers and Second-Hand Dealers	le of	CIL ACTION Category #	Page 1 of 2	Agenda Item	
FROM (Department or other point of origin): Harold L. Hurtt, Chief of Police Houston Police Department		Origination Date October 10, 2007 OCT			ate / / 1 7 2007	
14.	DIRECTOR'S SIGNATURE:	Coun	cil District affe	cted: All		
	For additional information contact: Ceaser Moore, Captain Approved by: Joseph A. Fenninger, Deputy Director Phone: 713-308-0989 Phone: 713-308-1708	Ord #79-1036, 6/29/79; Ord 76-271, 2/17/76				
	RECOMMENDATION: (Summary) Approve an ordinance amending Chapter 7 of the Code of Ordinances, Houston, Texas, relating to metal recycling entities, second-hand metal dealers and second-hand dealers.					
	Amount and Source of Funding: None		F & A Budg	et:		
	SPECIFIC EXPLANATION: The Chief of Police recommends that City Council approve an ordinance amending Chapter 7 of the Code of Ordinances, Houston, Toxas, rolating to motal recycling antition, accord hand motal declars and accord hand.					

Ordinances, Houston, Texas, relating to metal recycling entities, second-hand metal dealers and second-hand dealers.

Modifications to the ordinance are as follows:

- 1. Sec. 7-58(a)(3) This section is amended to exclude the thumbprint impression from the electronic transmission requirement.
- 2. Sec. 7-58(a)(4) This is a clerical revision changing a semi-colon to a colon.
- 3. Sec. 7-58(a)(4) The forms of acceptable identification that the seller must provide to the dealer under SB 1154 are a driver's license, a state ID, or a U.S. military ID card. This section is amended to reflect those forms of identification.
- 4. Sec. 7-58(a)(11) This subsection is added to comply with the requirements of SB 1154 which requires a person selling regulated material to a metal recycling entity to provide documentation evidencing ownership or authority to sell the material or requires the person to sign a written statement saving the same.
- 5. Sec. 7-60(a) Subsection (a) is amended to reflect SB 1154 requirements pertaining to the 72 hour hold. The 72 hour holding period does not include weekends or holidays.
- 6. Sec. 7-60(b) A new subsection (b) is added to reflect that a peace officer with reasonable suspicion can require an entity to hold material longer than 72 hours, per SB 1154.
- 7. Former Sec. 7-60(b) This subsection pertaining to the requirement to tag or label each item maintained for 72 hours is deleted.

REQUIRED AUTHORIZATION		
F&A Director:	Other Authorization:	Other Authorization:

17 OCT 17 2007

REDLINE

"ARTICLE III. METAL RECYCLING ENTITIES, SECONDHAND METAL DEALERS AND SECONDHAND DEALERS

Sec. 7-51. Definitions.

The following words, terms and phrases, when used in this article, shall have the meanings ascribed to them in this section, except where the context clearly indicates a different meaning:

Building construction materials means copper pipe, tubing, or wiring, aluminum wire, aluminum siding, plumbing supplies, electrical supplies, window glass, window frames, doors, door frames, downspouts, gutters, lumber, air conditioning units and other similar materials.

Chief of police means the chief of police for the City of Houston and such persons as he may designate to perform his duties under this article.

Clear thumbprint impression means an intentional recording of the friction ridge detail on the volar pads of the thumb.

Director means the director of the finance and administration department or his designee.

Licensee means a person who holds a license to conduct business as a scrap metal processor or secondhand dealer.

Metal recycling entity means anyone, who from a fixed location engages in the business of utilizing machinery or equipment for the processing of or manufacturing of iron, steel or nonferrous metallic scrap and whose principal product is scrap iron, scrap steel or nonferrous metallic scrap for remelting purposes.

Minor means any person under 18 years of age.

Real-time electronic web-based database means an electronic filing system in which data is organized by fields and records and that is capable of transmitting a file or responding to input immediately via the internet.

Scrap metal means a direct product or byproduct of any form of a manufactured, shaped, or processed iron, steel, aluminum, brass, copper, lead, tin, zinc, or other nonferrous metallic material.

Secondhand metal dealer means a person who operates or maintains a scrap metal yard or other place in which used or previously purchased metal items or scrap metal is collected or kept for shipment, sale, or transfer.

Secondhand dealer means anyone who engages in the business of buying, selling, trading or otherwise dealing in used items, other than metal items.

Show means any display and offering of used items for sale or trade by more than one dealer at a single location.

Used means any items, goods, products, wares, chattels, or articles of any sort which have previously been owned by someone other than the manufacturer, or a dealer whose business it is to sell such items, goods, products, wares, chattels, or articles when new to the consumer.

Sec. 7-52. Article inapplicable to automotive dealers.

This article shall not apply to businesses licensed as automotive dealers under chapter 8, article II of this Code or pawnshops as defined by state law.

Sec. 7-53. Administrative rules.

The director and the chief of police shall promulgate rules and regulations to administer the provisions of this ordinance. Such rules and regulations shall not conflict with any applicable provisions of this Code. All rules and regulations so promulgated shall be kept on file for public inspection at the office of the city secretary, the office of the chief of police and the office of the director. A copy of the rules and regulations shall be provided to any person upon payment of the fees prescribed by law. Failure to comply with any of the promulgated rules or regulation established under this subsection shall be grounds for the revocation of or the refusal to issue or renew any license required of the owner or operator of a metal recycling, secondhand metal or secondhand business under this Code. The revocation or suspension of any permit shall not prohibit the imposition of a criminal penalty, and the imposition of a criminal penalty shall not prevent the revocation or suspension of a license under this article.

Sec. 7-54. License required; posting of license.

No person shall operate as a metal recycling entity, secondhand metal dealer, or secondhand dealer or own any such business without a license as herein provided. Any person who engages in more than one business described herein at the same location must obtain a license only for his principal business activity and not for the other businesses. The provisions of section 7-58, requiring that certain records be kept, apply to all businesses carried on at a single location. A separate license shall be required for each permanent location of any such business. The license shall be posted in a conspicuous place upon the licensed premises.

Sec. 7-55, Bond.

- (a) The director shall require that an applicant for a metal recycling entity or secondhand metal dealer license file a bond with the application. The bond must be:
 - (1) Satisfactory to the director;
 - (2) In the amount of \$5,000 for each license;
 - (3) Issued by a surety qualified to do business in this state; and
 - (4) Valid at the time of the application and remain in effect during the entire term of the license.
- (b) The aggregate liability of the surety may not exceed the amount of the bond.
- (c) The bond must be in favor of the city for the use of the city and the use of a person who has a cause of action under this article against the metal recycling entity or secondhand metal dealer.
 - (d) The bond must be conditioned on:
 - (1) The metal recycling entity's or secondhand metal dealer's compliance with this article and rules adopted under this article; and
 - (2) The payment of all amounts that become due to the city or to another person under this article.

Sec. 7-56. Application for and issuance or refusal of license.

- (a) Any person desiring a license required by this article shall make application therefor in writing to the director on an application form provided for that purpose. On the application the applicant shall set forth:
 - (1) The full name and residential address of the applicant;
 - (2) A statement indicating whether the applicant is a citizen of the United States or an alien legally residing in the United States;
 - (3) The applicant's social security number or business' federal tax identification number;
 - (4) The full name and address of each partner if the applicant is a partnership;
 - (5) The full name and address of each officer and director if the applicant is a corporation;
 - (6) The fixed and permanent location where the business is to be conducted and proof of his ownership of the private property or a written statement including the name, address and telephone number of the property owner or authorized agent, granting permission for operation of the business at the proposed location where his business will be in operation. If the property owner is a partnership or corporation, the statement shall include the name, address, and telephone number of one of the partners or one of the principals prior to issuance of any license;
 - (7) The regular days and hours of operation;
 - (8) The applicant's date of birth, place of birth, and each address where he has resided in the five years immediately preceding his application;
 - (9) A statement of whether the individual applicant, any partner in a partnership, or any officer or director of a corporation, has been arrested, charged, or convicted for any criminal offense in this state or any other state or country. If he has been arrested or jailed for any such offense, he shall set out the offense for which he was arrested, jailed, or imprisoned, the date of the arrest or confinement, and the place, court

and case number of the case.

- (10) A statement that neither he nor any business partner, nor, in the case of a corporation, any corporate officer or director, has had a license under this chapter or any preceding city ordinance governing the businesses described herein revoked;
- (11) The signature of the applicant;
- (12) A sworn and notarized statement that all matters stated in the application are true and correct;
- (13) Evidence that he is at least 18 years of age by presentation of valid identification, including a photograph showing the face of the applicant, in the form of:
 - A current driver's license from Texas or another state within the United States;
 - An identification card issued by the Texas Department of Public Safety; or
 - c. A current passport <u>United States military identification</u> <u>card;</u>
- (14) Such other information as the director finds relevant.
- (b) The director shall review and approve the application and issue a license unless he finds:
 - (1) The information provided in the application is incomplete, materially false or incorrect or the applicant has failed in any material way to comply with this article and applicable rules and regulations; and
 - (2) The applicant has had a license revoked during the preceding one year period.
- (c) In the event that the director rejects or refuses to issue an application, the provisions of section 7-75 shall apply.

Sec. 7-57. License fees; use of license at shows.

(a) The license fee for a metal recycling entity, a secondhand metal

dealer or a secondhand dealer with any permanent place of business within the city shall be \$250 yearly, payable prior to the issuance of the license. Such license, unless revoked as provided herein, shall be valid for one year from the date of issuance and shall be subject to renewal from year to year.

- (b) Each licensee with a permanent business location in the city may use the license for that business when attending shows at other locations in the city.
- (c) Any dealer described herein who desires to sell items at shows in the city, but who does not maintain a permanent place of business in the city, must apply for and secure a license for each location. License fees for shows shall be \$10 per day.
- (d) Notwithstanding any other provisions of this article, the license fee shall be \$50 yearly for any secondhand dealer who deals exclusively in:
 - Used books, magazines and other printed documents;
 - (2) Used phonographic records, magnetic audio tapes, audio discs or other recordings of sound which do not include recordings of visual images; and/or
 - (3) Used items of clothing, except those made in whole or in part from fur, but not in any other items, goods, products, wares, clothes or articles which are subject to regulation under this article. The said license fee shall be paid prior to the issuance of the license or renewal thereof.

A license issued under this subsection shall be conspicuously marked to indicate that the business is authorized to deal only in the items listed in this subsection.

Sec. 7-58. Records required to be kept by metal recycling entities, and secondhand metal dealers.

(a) The provisions of this section apply to all businesses carried on at a single location. With the exception of the sale or transfer of aluminum cans, a metal recycling entity or secondhand metal dealer shall keep at his place of business a record in a real-time electronic web-based database, in a form and method approved by the chief of police, in which he shall enter daily, in English, a full description of each transaction in which personal property is purchased or otherwise received at his place of

business. Such description shall include:

- (1) The date and time of receipt of any item;
- (2) The full name and current address of the person or place of business from whom each item was received;
- (3) A clear thumbprint impression of the person from whom each item is received, which shall be excluded from the requirement for electronic transmission set forth in subsection (b) of this section but shall be maintained by the metal recycling entity or secondhand metal dealer for not less than 3 years and made available to the director in accordance with rules promulgated by the director for administration of this article and peace officers in accordance with rules promulgated by the chief of police for administration of this article;
- (4) Verified evidence that the person transferring, selling or otherwise giving the items is at least 18 years of age by presentation of valid identification, including a photograph of the face of person transferring, selling or otherwise giving the item, in the form of:
 - a. A current driver's license from Texas or another state within the United States:
 - An identification card issued by the Texas Department of Public Safety; or
 - c. A current passport. <u>United States military identification card.</u>
- (5) A description of the motor vehicle and/or trailer or other mode of transportation in or on which each item received was carried to, delivered or transported to the metal recycling entity, secondhand metal dealer, or secondhand dealer's place of business, including state and license plate number, if applicable;
- (6) The individual transaction number assigned by the licensee to each item received;
- (7) A description of the items received as part of the transaction including, where customary in the business, the size, weight,

material, length, capacity, and any other designations or descriptions customarily employed in the sale and purchase of such items;

- (8) A digital photograph of each item received;
- (9) If the item received is a junked, abandoned or wrecked automotive vehicle, documentation of ownership and any other information required for receipt of such vehicles as provided in state or federal laws or regulations and any provision of this Code;
- (10) The name or employee number of the employee who facilitates or conducts the transaction; and
- (11) Whether the person either:
 - a. Presented a written document evidencing that the person is the legal owner or is lawfully entitled to sell the regulated material; or
 - b. Signed a written statement that the person is the legal owner of or is lawfully entitled to sell the regulated material offered for sale.
- (b) The real-time electronic web-based database described in subsection (a) of this section shall be created and maintained by the police department. The metal recycling entity, or secondhand metal dealer shall forward the required record and descriptions set forth in subsection (a) of this section, excluding the thumbprint, to the police department electronically to the designated police department web site before the close of business on each day on which the metal recycling entity or secondhand metal dealer is open for business. Failure to comply with any provision of this section shall be grounds for the revocation of or the refusal to issue or renew any license required of a metal recycling entity or secondhand metal dealer under this Code. Any person violating any provision of this section shall be punished as provided by section 1-6 of this Code.
- (c) The metal recycling entity or secondhand metal dealer, his agents or employees shall obtain a consecutively numbered receipt from the seller or transferor of the property. Such receipt shall be dated on the actual date of the transaction and shall list the items sold or otherwise transferred. A printed version of the record input and transmitted to the real-time electronic web-based database as described in this section shall

satisfy this requirement. An accurate copy or record of receipts obtained shall be retained for a period of not less than three years.

- (d) A metal recycling entity or secondhand metal dealer shall, upon request, submit and exhibit the various business records that are required to be maintained under this section for inspection or copying by any peace officer or authorized inspector of the director. Failure to maintain or to so permit the examination or copying of such records when requested shall be a misdemeanor.
- (e) Each transaction shall be recorded via video device, and each recording medium shall be maintained for a period of one year from the date of the latest transaction recorded thereon. A metal recycling entity or secondhand metal dealer shall post a notice in each place of business regarding the recording of the transaction via video device pursuant to specifications established by the director and the chief of police. The director shall specify the information to be set out on the notice, the size of the print, the colors, and the location where the notice shall be placed. Failure to comply with any provision of this section shall be grounds for the revocation of or the refusal to issue or renew any license required of a metal recycling entity or secondhand metal dealer under this Code. Any person violating any provision of this section shall be punished as provided by section 1-6 of this Code.

Sec. 7-59. Stock to be open for examination.

The stock or inventory of any metal recycling entity, secondhand metal dealer, or secondhand dealer that is openly displayed and available to the public shall at any time during ordinary business hours be accessible for examination by any peace officer or authorized inspector of the director's office. Failure to comply with any provision of this section shall be grounds for the revocation of or the refusal to issue or renew any license required of a metal recycling entity, secondhand metal dealer or secondhand dealer under this Code. Any person violating any provision of this section shall be punished as provided by section 1-6 of this Code.

Sec. 7-60. Articles <u>placed on hold</u> to be retained at least 72 hours; tag; exceptions.

(a) 72 hour hold. Notwithstanding the provisions of subsections (b) and (c) of this section, Nno metal recycling entity, or secondhand metal dealer shall sell, dismantle, deface or in any manner alter or dispose of any item purchased or otherwise received by him at his licensed place of business for 72 hours after receipt, excluding weekends and holidays. provided that he is not required to keep aluminum cans for more than 24

hours. During such 72-hour period, all items of property shall be stored or displayed at the dealer's business location, in the exact form received, and in a manner so as to be identifiable from the description entered in the database. Such property shall not be kept in such a manner so as to prevent or impede its examination.

(b) A peace officer who has reasonable suspicion to believe that an item of regulated material in the possession of a metal recycling entity or a secondhand metal dealer is stolen may place the item on hold in the manner provided by Section 1956.037 of the Occupations Code.

Tag. In addition to the requirements set forth in subsection (a) of this section, a metal recycling entity or secondhand metal dealer shall affix or otherwise attach a tag or label to each item maintained for a minimum of 72 hours under the provisions of this section that includes the date of receipt of the item to which the tag or label is attached, the name and address of the person or place of business from whom such item was received, and the corresponding individual transaction number from the database maintained under section 7-58 of this chapter. Failure to comply with any provision of this section shall be grounds for the revocation of or the refusal to issue or renew any license required of a metal recycling entity or secondhand metal dealer under this Code. Any person violating any provision of this section shall be punished as provided by section 1-6 of this Code.

- (c) Exceptions. A metal recycling entity is not required to comply with the provisions of this section if the metal recycling entity verifies that the person or entity seeking to sell or otherwise transfer the metal items has one of the following licenses or permits to establish that he is a manufacturing, industrial, commercial, retail, or other seller that sells regulated material in the ordinary course of its business:
 - (1) The metal items are not in their original packaging, in which case the metal recycling entity must comply with section 7-67 of this Code, and
 - The metal recycling entity verifies that the person or entity seeking to sell or otherwise transfer the metal items has a A valid city-issued metal recycling entity or secondhand metal dealer license, which the metal recycling entity or secondhand metal dealer shall record by photocopying the license or recording the license number in connection with the sale and maintain for a period of not less than three years; or

- (3)(2) The metal recycling entity verifies that the person or entity seeking to sell or otherwise transfer the metal items has a A valid city-issued construction, demolition, or electrical, plumbing or heating, ventilation, air conditioning (HVAC) permit, which the metal recycling entity or secondhand metal dealer shall record by photocopying the permit or recording the project number located on the permit in connection with the sale and maintain for a period of not less than three years-; or
- (3) A valid state-issued professional license or a sales tax identification number issued by the Texas Comptroller which the metal recycling entity or secondhand metal dealer shall record by photocopying the license and tax identification number, or recording the license number and tax identification number in connection with the sale and maintain for a period of not less than three years.

Sec. 7-61. Purchasing or receiving goods of minors.

- (a) No metal recycling entity, secondhand metal dealer, or secondhand dealer shall purchase or otherwise receive in the course of his business, any item, ownership of which is claimed by any minor, or which may be in the possession of or under control of a minor, unless:
 - (1) The minor is accompanied by his parent or guardian, who shall state in writing, that such transaction is taking place with such parent's or guardian's full knowledge and consent; or
 - (2) The only items offered for sale by the minor are aluminum cans.
- (b) It shall be the duty of such metal recycling entity, secondhand metal dealer, or secondhand dealer to preserve and keep on file, and available for inspection, such written statements of consent for a period of not less than three years.

Sec. 7-62. Change in business <u>name or address</u>.

Should any licensee <u>change the name of his business or move</u> his place of business from the place designated in such license to a new address, he shall immediately give written notice <u>make application</u> to the director <u>for a new license and pay the full license fee</u>. <u>If the new site and surety bond</u>, if applicable, are approved by the director, a new license

reflecting the new business name or address shall be issued. and have the change noted on his license. A fee of \$2 payable to the director is hereby levied for such change. The original license must be surrendered to the director at the time the amended license is issued to the licensee.

Sec. 7-63. Revocation of license on verified complaint.

- (a) Upon written verified complaint filed by any person with the director setting out facts alleging that any licensee under this article has, since the license was granted, violated the provisions of this chapter or any health regulation of the city or the state, or any state or federal statute involving the criminal offense of theft, or the provisions of section 37.09 or 37.10 of the Texas Penal Code or that the licensee falsified his original application for a license, the director shall investigate the allegations.
- (b) Such complaints shall be investigated, heard, determined, and shall be subject to appeal as provided in section 7-25 as applicable to antique dealers.

Sec. 7-64. Acceptance of property suspected stolen; peace officer requested holds; violation.

- (a) It shall be the duty of every metal recycling entity, secondhand metal dealer or secondhand dealer, his agents or employees to report immediately to the police department, by filing a formal complaint, any offer to sell to the metal recycling entity, secondhand metal dealer or secondhand dealer, his agents or employees, property that such metal recycling entity, secondhand metal dealer or secondhand dealer, his agents or employees have actual knowledge is stolen or by reasonable diligence should know is stolen, together with the identity, when known, and description of the person or persons making such offer. Such metal recycling entity, secondhand metal dealer or secondhand dealer, his agents, or employees, shall also report any property acquired by the metal recycling entity, secondhand metal dealer or secondhand dealer that the metal recycling entity, secondhand metal dealer or secondhand dealer, his agents or employees, subsequently determine or reasonably suspect to be stolen property, and the metal recycling entity, secondhand metal dealer or secondhand dealer, his agents or employees, shall furnish such other information as might be helpful to the police in investigating the matter.
- (b) Notwithstanding the provisions of section 7-60 of this article, it shall be the duty of every metal recycling entity, secondhand metal dealer or secondhand dealer, his agents or employees to hold all suspected stolen property in a secure place for 60 days upon request by a peace

officer. The metal recycling entity, secondhand metal dealer or secondhand dealer, his agents or employees, may not process or remove the property from the dealer's or entity's premises before the sixtieth day after receipt of the request from a peace officer to hold the property unless:

- (1) The item is released into a peace officer's care, custody and control at an earlier time;
- (2) A peace officer releases the hold on the property upon an earlier date;
- (3) A peace officer makes a written request to extend the holding period for up to 24 months from the date the request is received; or
- (4) A court orders release of the property.
- (c) Failure to comply with any provision of this section shall be grounds for the revocation of or the refusal to issue or renew any license required of a metal recycling entity, secondhand metal dealer or secondhand dealer under this Code. Any person violating any provision of this section shall be punished as provided by section 1-6 of this Code.

Sec. 7-65. Acceptance of building construction materials.

- (a) It shall be unlawful for any metal recycling entity or secondhand metal dealer to receive, sell, dismantle, deface or in any manner alter or dispose of any building construction material received by him at his licensed place of business unless he complies with the provisions of sections 7-58 through 7-62 and 7-64 of this Code.
- (b) It shall be unlawful for any metal recycling entity or secondhand metal dealer to receive, sell, dismantle, deface or in any manner alter or dispose of any building construction material received by him at his licensed place of business unless prior to receiving, selling, dismantling, defacing or in any manner altering or disposing of any building construction material, the metal recycling entity or secondhand metal dealer:
 - (1) Records, along with the description of the property, the serial number, or other identifying characteristics of each part or piece of building construction material; and
 - (2) Obtains a written, signed statement from the seller attesting

to lawful ownership of the property, a receipt from the lawful owner, or a written, signed statement from the lawful owner of the property providing that the seller has authorization to sell or otherwise transfer that property.

Sec. 7-66. Government or utility property.

- (a) It shall be unlawful for any metal recycling entity or secondhand metal dealer, his agents or employees to purchase or receive an item of property, including but not limited to street signs, traffic signals, manhole covers, road and bridge guard rails, street light poles and fixtures, on which are written or affixed the words "Property of the City of Houston" or other words or markings demonstrating ownership by the city except in the following circumstances:
 - (1) Where the person offering such property for sale is an employee of the city authorized by the director to make such a sale and provides the metal recycling entity or secondhand metal dealer, his agents or employees, his agents or employees with a written authorization from the city treasurer for the sale of such property; or
 - (2) Where the person offering such property for sale presents at the time of such offer a valid receipt from the director evidencing the purchase of such property by the person offering such property.
- (b) It shall be unlawful for any metal recycling entity or secondhand metal dealer, his agents or employees to purchase or receive an item of property that is marked with any form of the name or initials of a governmental agency, including but not limited to the State of Texas and the United States of America and their agencies and political subdivisions or that the metal recycling entity or secondhand metal dealer, his agents or employees know or should reasonably be expected to know belongs to a governmental agency, including but not limited to street signs, traffic signals, manhole covers, road and bridge guard rails, street light poles and fixtures, except:
 - (1) Where the person offering such property for sale is an employee of the governmental agency authorized by that agency to make such a sale and provides the metal recycling entity or secondhand metal dealer, his agents or employees with a written authorization from the agency for the sale of such property; or

- (2) Where the person offering such property for sale presents at the time of such offer a valid receipt from the governmental agency evidencing the purchase of such property by the person offering such property.
- (c) It shall be unlawful for any metal recycling entity or secondhand metal dealer, his agents or employees to purchase or receive an item of property that is marked with any form of the name or initials of an electrical, telephone, cable, or other public utility company or that the metal recycling entity or secondhand metal dealer, his agents or employees know or should reasonably be expected to know belongs to a public utility unless the person offering such property for sale presents at the time of such offer a valid receipt from the public utility company evidencing the purchase of such property by the person offering such property.

Sec. 7-67. Acceptance of property in original packaging.

It shall be unlawful for any metal recycling entity, secondhand metal dealer or secondhand dealer, his agents or employees to purchase or receive an item of property in its original packaging unless the person offering such item presents a receipt or proof of purchase for that property.

Sec. 7-68. Acceptance of property inscribed with company name.

It shall be unlawful for any metal recycling entity or secondhand metal dealer, or his agents or employees, to purchase or receive an item of property that is marked with any form of the name or initials of a private company or that the metal recycling entity or secondhand metal dealer knows or should reasonably be expected to know belongs to a private company unless the person offering such property for sale presents at the time of such offer a written, signed statement from the seller attesting to lawful ownership of the property, a receipt from the lawful owner, or a written, signed statement from the lawful owner of the property providing that the seller has authorization to sell or otherwise transfer that property.

Sec. 7-69. Acceptance of property delivered by shopping cart.

It shall be unlawful for any metal recycling entity, secondhand metal dealer or secondhand dealer, his agents or employees to purchase or receive an item of property that is transported to the metal recycling entity, secondhand metal dealer or secondhand dealer's place of business by a shopping cart that is marked with any form of the name or initials of a private company or that the metal recycling entity, secondhand metal dealer or secondhand dealer knows or should reasonably be expected to know belongs to a private company unless the person operating the

shopping cart presents at the time of transportation of property to the metal recycling entity, secondhand metal dealer or secondhand dealer presents a valid receipt from the owner of the shopping cart evidencing the purchase of the shopping cart by the person operating the shopping cart.

Sec. 7-70. Acceptance of air conditioning unit parts.

It shall be unlawful for any metal recycling entity, secondhand metal dealer or secondhand dealer, his agents or employees to purchase or receive any central air conditioning unit parts from any person offering such property for sale unless the person presents a valid city-issued HVAC permit, state-issued professional license, or a permit issued by the city to a homeowner for the installation, alteration, or repair of an air-conditioning system at a particular address. This provision shall not apply to window air conditioning units.

Sec. 7-7071. Exemptions--From license fee.

An organization engaged in a business described herein, but which has qualified as nonprofit and which is exempt from taxation under the provisions of Section 501(c)(3) of Title 26 (Internal Revenue Code) of the United States Code, must obtain a license as required herein; provided, however, that such organization shall be exempt from paying the license fee required herein. All other provisions of this article apply to such organizations.

Sec. 7-7172. Inapplicability of certain chapter provisions.

Notwithstanding any other provision of this article that might be construed to the contrary, the provisions of sections 7-58 and 7-60 of this Code shall not be applicable to the sale, receipt, transfer or holding of:

- (1) Used books, magazines and other printed documents;
- (2) Used phonograph records, magnetic audio tapes, audio discs or other recordings of sound which do not include recordings of visual images; and
- (3) Used items of clothing, except those made in whole or in part from fur.

Sec. 7-7273. Operation of yards used by secondhand dealers.

(a) Compliance. All lots or tracts of land used for the purpose of

carrying on the business or trade of a secondhand dealer or used for open storage by a secondhand dealer shall comply with the requirement of this section.

- (b) Removal of flammable liquids from vehicles. All gasoline, gasohol and diesel fuel shall be completely drained and removed from any junked, wrecked or abandoned automotive vehicle before the vehicle is placed in any yard owned or operated by a secondhand dealer. All flammable liquids drained from any vehicle shall be stored in a safe manner and in strict accordance with the city Fire Code.
- (c) Fencing, wall requirements. Every yard owned or operated by a secondhand dealer within the city shall be completely surrounded and enclosed by a solid fence or wall as follows:
 - (1) Any side of such yard which extends generally parallel to, and within 100 feet of any public street right-of-way shall be bounded by a solid fence or wall at least eight feet in height.
 - (2) All sides of such yard not included in item (1) above shall be bounded by a solid fence or wall at least six feet in height.
 - (3) The term "solid" as used herein shall mean constructed and maintained so that the outer surface thereof is continuous and without interstices, gaps, spaces or holes. This shall not be construed to prohibit any spaces or gaps left by a properly constructed and maintained chain link fence with strips or slats as hereinafter provided.
- (d) Construction, maintenance of fence or wall. Every fence or wall herein required shall be constructed and maintained as follows:
 - (1) All fences shall be constructed of wood, masonry, corrugated sheet metal, chain link, or any combination thereof; provided, however, that any one side shall be bounded by a fence or wall constructed of only one of the above materials.
 - (2) Chain link fences shall be constructed of galvanized chain link fencing with wood or metal slats or strips run through all links of the chain link fence.
 - (3) All fences or walls shall extend downward to within three inches of the ground and shall test plumb and square at all times.

- (4) All fences or walls shall be constructed in compliance with all applicable provisions of the Construction Code.
- (e) Use of wall, door of building as part of fence or wall. Any part of a fence or wall required by subsection (c) hereof may consist, in whole or in part, of a solid wall and door, or walls and doors of any completely enclosed building on said premises, if such wall or door meets all construction requirements hereinabove set forth.
- (f) Gates at openings in enclosure. Openings in the prescribed enclosure which are necessary to permit reasonable access to such yards shall be equipped with a solid gate or gates, constructed and maintained in accordance with the requirements for a fence or wall hereinabove set forth. Such gates shall be closed and securely locked at all times except during normal daytime business hours.
- (g) Use of premises outside enclosure. It shall be unlawful for any owner, operator, his agents or employees, to display, store or work on any junked or wrecked automotive vehicle, or the parts, accessories or junk therefrom or any other new or used metal materials outside of or above the herein required fence or wall.
- (h) Arrangement of materials. All automotive vehicles, parts and other materials located in or on the premises of any yard owned or operated by a secondhand dealer in the city shall be so arranged to allow reasonable access to, and inspection of, the premises by authorized fire, neighborhood protection and police officials of the city.
- (i) Control of vegetation. It shall be unlawful for the owners or operators of any yard used by a secondhand dealer to allow grass or other vegetation to grow to a height of more than nine inches above the ground.
- (j) Compliance with regulations and ordinances. All yards used by a secondhand dealer must at all times be in full compliance with all city ordinances regarding health and safety, including specifically, without limitation, all requirements of the Fire Code.
- (k) *Improved surface*. All lots or tracts of land used as a yard by a secondhand dealer must have an all-weather surface of concrete, asphalt, black-top, stone, macadam, limestone, iron ore, gravel, shell, slag or other hard fill surface and appropriate drainage.
- (I) Storage of materials. Any materials stored in a yard owned and operated by a secondhand dealer must be stored at least six inches above

the improved surface of the yard. The requirements of this subsection shall not apply to any materials stored wholly inside a building.

(m) Violations and penalties. Failure to comply with any provision of this section shall be grounds for the revocation of or the refusal to issue or renew any license required of a secondhand dealer under this Code. Any person violating any provision of this section shall be punished as provided by section 1-6 of this Code.

Sec. 7-7374. Operation of yards used by metal recycling entities and secondhand metal dealers; hours for purchasing materials.

- (a) Compliance. All lots or tracts of land used for the purpose of carrying on the business or trade of metal recycling entities or secondhand metal dealers shall comply with the requirement of this section.
- (b) Removal of flammable liquids from vehicles. All gasoline, gasohol and diesel fuel shall be completely drained and removed from any junked, wrecked or abandoned automotive vehicle before the vehicle is placed in any yard owned or operated by a metal recycling entity or secondhand metal dealer in the city. All flammable liquids drained from any vehicle shall be stored in a safe manner and in strict accordance with the city Fire Code.
- (c) Fencing, wall requirements. Every equipment and inventory storage and processing yard owned or operated by a metal recycling entity or secondhand metal dealer within the city shall be completely surrounded and enclosed by a solid fence or wall as follows:
 - (1) Any side of such yard which extends generally parallel to, and within 100 feet of any public street right-of-way shall be bounded by a solid fence or wall at least six feet in height.
 - (2) All sides of such yard not included in item (1) above shall be bounded by a solid fence or wall at least six feet in height.
 - (3) The term "solid" as used herein shall mean constructed and maintained so that the outer surface thereof is continuous and without interstices, gaps, spaces or holes. This shall not be construed to prohibit any spaces or gaps left by a properly constructed and maintained chain link fence with strips or slats as hereinafter provided.
 - (d) Construction, maintenance of fence or wall. Every fence or wall

herein required shall be constructed and maintained in good repair as follows:

- (1) All fences shall be constructed of wood, masonry, corrugated sheet metal, chain link, or any combination thereof; provided, however, that any one side shall be bounded by a fence or wall constructed of only one of the above materials.
- (2) Chain link fences shall be constructed of galvanized chain link fencing with wood or metal slats or strips run through all links of the chain link fence.
- (3) All fences or walls shall extend downward to within three inches of the ground and shall test plumb and square at all times.
- (4) All fences or walls shall be constructed in compliance with all applicable provisions of the Construction Code.
- (e) Use of wall, door of building as part of fence or wall. Any part of a fence or wall required by subsection (c) hereof may consist, in whole or in part, of a solid wall and door, or walls and doors of any completely enclosed building on said premises, if such wall or door meets all construction requirements hereinabove set forth.
- (f) Gates at openings in enclosure. Openings in the prescribed enclosure which are necessary to permit reasonable access to such yards shall be equipped with a gate or gates, constructed and maintained in accordance with the requirements for a fence or wall hereinabove set forth. Such gates shall be closed and securely locked at all times except during normal business hours.
- (g) Use of premises outside enclosure. It shall be unlawful for an owner, operator, his agents or employees, to display, store or work on any junked or wrecked automotive vehicle, or the parts, accessories or junk therefrom or any other new or used metal materials outside of the herein required fence or wall.
- (h) Arrangement of materials. All automotive vehicles, parts and other materials located in or on the premises of any yard owned or operated by a metal recycling entity or secondhand metal dealer in the city shall be so arranged to allow reasonable access to, and inspection of, the premises by authorized fire, health and police officials and the neighborhood protection official of the city. No materials shall be stored at

a height greater than six feet within ten feet of the fence required herein.

- (i) Control of vegetation. It shall be unlawful for the owners or operators of any yard used by a metal recycling entity or secondhand metal dealer to allow grass or other vegetation to grow to a height of more than nine inches above the ground.
- (j) Compliance with regulations and ordinances. All yards used by a metal recycling entity or secondhand metal dealer must at all times be in full compliance with all city ordinances regarding health and safety, including specifically, without limitation, all requirements of the city Fire Code.
- (k) Improved surface. All lots or tracts of land used as a yard by a metal recycling entity or secondhand metal dealer must have an all-weather surface of concrete, asphalt, black-top, stone, macadam, limestone, iron ore, gravel, shell, slag or other hard fill surface and appropriate drainage. This subsection shall not include those areas of a yard which are utilized for purposes of inventory storage and processing.
- (I) Vector and rodent control. Any materials stored in a yard owned and operated by a metal recycling entity or secondhand metal dealer must be stored at in a manner which will allow adequate vector and rodent control measures. An owner or operator shall provide for vector and rodent control at least once within a 90-day period or more frequently as needed.
- (m) Violations and penalties. Failure to comply with any provisions of this section shall be grounds for the revocation of or the refusal to issue or renew any license required of a metal recycling entity or secondhand metal dealer under this Code. Any person violating any provision of this section shall be punished as provided by section 1-6 of this Code.
- (n) A metal recycling entity or secondhand metal dealer may only purchase regulated material from the general public on Monday through Friday between the hours of 6:00 a.m. and 7:00 p.m. and Saturday between the hours of 9:00 a.m. and 5:00 p.m.

Sec. 7-7475. Rejection; refusal to renew; revocation; hearing; penalty.

(a) Grounds for rejection, refusal to renew or revocation. The director may reject an original application, or an application for a renewal of any existing license, if, as a result of inspections by the police department, the finance and administration department, or other city

department, it appears that the applicants' place of business is not in compliance with or violates any provision of this article. Failure to comply with any provisions of this Code shall be grounds for the rejection of an original application, renewal or revocation of any license required of a metal recycling entity, secondhand metal dealer or secondhand dealer under this article. Any person violating any provision of this article shall be punished as provided by section 1-6 of this Code.

- (b) *Notice*. If the director rejects an application, refuses to renew or revokes any license issued under this article to a metal recycling entity, secondhand metal dealer or secondhand dealer for failure to comply with any provision of this article, the director shall give written notice by certified mail to the applicant at the address stated in the application of the metal recycling entity, secondhand metal dealer or secondhand dealer. The written notice shall specifically set forth the reasons for the rejection, refusal or revocation.
- (c) Appeal. The metal recycling entity, secondhand metal dealer or secondhand dealer shall have 30 days from the date of the mailing of the notice of rejection, refusal or revocation of his license to appeal the rejection, refusal or revocation of the license to the director. Upon receipt of such notice, the director shall notify the metal recycling entity, secondhand metal dealer or secondhand dealer of the date and time of the hearing, to be held at the earliest time practicable.

(d) Hearings.

- (1) All hearings shall be held before a hearing officer appointed by the director, who shall not designate any person to perform the duties of hearing officer under this section who has prior knowledge of the circumstances regarding the rejection, refusal, or revocation of the license. The hearing officer may, prior to the hearing, receive a copy of the notice given to the applicant or license holder.
- (2) An assistant city attorney may be present at the hearing to advise the hearing officer as to procedural matters; however, the attorney shall not participate in any determination of the facts.
- (3) All hearings shall be conducted under rules established by the director that are consistent with the informal nature of the proceedings; provided, however, the following rules shall apply to all hearings:
 - a. All parties shall have the right to representation by an

- attorney licensed to practice in Texas though an attorney is not required.
- b. Each party may present witnesses in his own behalf.
- c. Each party has the right to cross examine all witnesses.
- d. Only evidence presented before the hearing officer at the hearing shall be considered in rendering the decision.
- (4) The hearing officer may affirm or reverse a license rejection, refusal to renew or a license revocation. The decision of the hearing officer shall be final and shall be delivered in writing to the applicant or license holder in the same manner as a notice under subsection (b) of this section.

Sec. 7-7576. Abatement of operations for unlawful operation of a metal recycling, secondhand metal, or secondhand business.

- (a) Declaration; notice. The continued ownership and operation of or engaging in a business that participates in buying, selling, trading or otherwise dealing in new or used metal in violation of this article is declared to be a public nuisance where (1) the metal recycling entity, secondhand metal dealer or secondhand dealer is convicted three or more times for violations under this article in a 24 month period, (2) the director finds and determines that the owner or operator habitually violates the provisions of this article and that issuance of citations and subsequent convictions for violations of this article are no longer adequate remedies to address unlawful operations, and (3) that pursuit of a civil action will promote preservation and protection of property of the city or its inhabitants. Whenever the existence of a public nuisance under this section shall come to the knowledge of the director, the director shall cause a written notice, as provided in subsection (b) of this section, to be sent to the owner identifying the business in violation of this article and directing that the unlawful activity cease within a reasonable time to be determined by the director.
 - (b) Notice.
 - (1) The notice under this section must be given:
 - a. Personally to the owner in writing;

- b. By letter addressed to the registered agent of the partnership or corporation for service of process, or to the individual owner at the owner's latest address according to the records of the director.
- c. If personal service cannot be obtained:
 - (i) By publication at least once;
 - (ii) By posting the notice on or near the front door of each building on the property to which the violation relates; or
 - (iii) By posting the notice on a placard attached to a stake driven into the ground on the property to which the violation relates.
- (2) If the director mails a notice to a property owner in accordance with subsection (a) of this section, and the United States Postal Service returns the notice as "refused" or "unclaimed," the validity of the notice is not affected, and the notice is considered as delivered.
- (3) A notice provided under this section shall state that the owner is entitled to request a hearing to be held in the manner described in section (c) of this section.
- (c) Abatement hearing. The owner subject to abatement under this section may request a hearing by notifying the director within ten (10) days following the date the city mails the required notice under subsection (b) of this section. The hearing shall be conducted in accordance with the procedures set forth in section 7-74(d) of this Code by a hearing official designated by the director for the purpose of determining whether the metal recycling entity, secondhand metal dealer or secondhand dealer has operated his business in violation of this article and the criteria set out in subsection (a) of this section are satisfied. At the hearing, the owner and the director may present any evidence relevant to the proceedings. If the hearing official determines that the metal recycling entity, secondhand metal dealer or secondhand dealer has operated his business in violation of this article or any other provision of this Code affecting metal recycling entity, secondhand metal dealer or secondhand dealer, and that the criteria set out in subsection (a) of this section for the designation of public nuisance have been satisfied, the hearing official shall issue an order so stating and direct that the owner cease the unlawful operations.

- (d) Abatement by city; expenses and liens. If the owner fails to timely cease unlawful operations within 10 business days of the hearing official's order, then the city attorney shall be authorized to exercise all other remedies available to the city relating to the subject matter hereof as set out in subsection (e) of this section.
- (e) Remedies cumulative, civil enforcement, other action not limited. The procedures set forth in this section are cumulative of all other remedies available to the city relating to the subject matter hereof. Exercise of this remedy shall not be a bar against, nor a prerequisite for, taking any other available actions. Specifically, the city attorney may institute any legal action to enforce this ordinance or enjoin or otherwise cause the abatement of any condition described in this article, as well as for the recovery of all expenses incurred in connection therewith, including without limitation administrative and legal expenses, attorneys fees and costs, and for civil penalties as provided by law. The city attorney is hereby authorized to file a civil suit in a court of competent jurisdiction to prevent the violation of any of the provisions of this article. This remedy shall be cumulative and in addition to any other remedies.

Secs. 7-7677--7-80. Reserved."

TO: Mayor via City Secretary REQUEST FOR COUNCIL ACTION

CUD IFOT A	31E 770 11014		
SUBJECT: An ordinance amending Chapter 7 of the Code of	Category #	Page	A
Ordinary and the second of	Category #	raye	Agenda Item
Ordinances, Houston, Texas relating to Metal Recycling Entities.		2 of 2	ш
Cocond Hand Matal Day		1 2 01 2	#
Second-Hand Metal Dealers and Second-Hand Dealers		1	ļ
		ļ	ŀ

SPECIFIC EXPLANATION: (Continued)

- 8. **Sec. 7-60(c)** This subsection pertains to the exceptions to the 72 hour holding requirement. It is amended to reflect the exception in SB 1154 which provides that the 72 hour hold is not required if the seller is a business that sells regulated material in the ordinary course of its business.
- 9. Sec. 7-60(c)(1) Exception (1) under the 72 hour hold, pertaining to items in their original packaging, is omitted because it is not an exception under SB 1154.
- 10. **Sec. 7-60(c)(2)** Formerly Subsection (c)(3), is amended by adding that the 72 hour holding period does not apply if the entity verifies that a person has a valid city-issued plumbing or HVAC permit.
- 11. Sec. 7-60(c)(3) This section is added to provide that a 72 hour hold does not apply if the entity verifies that a person selling material has a state issued professional license or tax identification number.
- 12. **Sec. 7-62** This section pertaining to change in business address is amended to provide for a change in business name as well. It provides that an entity must submit a new application and, if applicable, a bond and pay the full license fee. It also provides that the original license must be surrendered to the director upon issuance of the amended license.
- 13. **Sec. 7-70** This section is added to provide that it is unlawful for any metal recycling entity, secondhand metal dealer or secondhand dealer, his agents or employees to purchase or receive central air conditioning unit parts from any person offering such property for sale unless the person presents a valid city-issued HVAC permit, state-issued professional license, or a permit issued by the city to a homeowner for the installation, alteration, or repair of an air-conditioning system at a particular address.
- 14. **Sec. 7-74(n)** This section is amended to add hours for purchasing materials. State SB 1154 provides that a municipality *may* establish hours during which an entity may purchase regulated material. It also specifically provides that an entity may *not* purchase regulated material from the general public more than 15 consecutive hours in one day or later than 9 p.m. As recommended by F&A, Sec. 7-73(n) provides that a recycling entity or secondhand metal dealer may only purchase from the general public on Monday through Friday between 6 a.m. and 7 p.m., and Saturday between 9 a.m. and 5 p.m.

HLH:MD:CM:tkc

REQUEST FOR COUNCIL ACTION

SUBJECT: Ordinance amendia added Article VI relating to the ele reports to the Code of Ordinances	006-1239 that paign finance	Category #	Page 1 of 1	Agenda Item #				
FROM (Department or other point of orig	gin):	Or	igination Date	Agenda [Date			
Legal Dep	partment	een van taan suurin en tan oor meesti taa saasta ka saasta saasta saasta saasta saasta saasta saasta saasta sa	10-11-07 OCT 1 7 2007					
DIRECTOR'S SIGNATURE:		Со	Council District affected:					
1 hm			All					
For additional information contact: Don Cheatham Phone: (713) 437-6738			te and identification uncil action: Ord. 2006-123					
RECOMMENDATION: (Summary) That an ordinance be adopted amending Section 18-103 of the Code of Ordinances to correct a typographical error.								
Amount of Funding:		F & A Budget:						
SOURCE OF FUNDING:	[] General Fund	[] Grant Fund	d []En	terprise F	ınd			
SPECIFIC EXPLANATION: Ordinance 2006-1239 was passed by City Council on December 13, 2006, for the purpose of adding Article VI to Chapter 18 of the Code of Ordinances. The new Article VI required the electronic filing of campaign finance reports by candidates for City elective office. Subsection (a) of Section 18-103, added by Ordinance 2006-1239 contains a typographical error in that the first line, as relevant here, reads "Except as provided in subsection (b) of this section," when in fact, it should have made reference to subsection (c) in that particular reference. This was a typographical error and is corrected in the proposed ordinance. It is recommended that City Council pass the proposed ordinance to correct the typographical error contained in Section 18-103 (a), as explained above.								
F&A Director:	REQUIRED AUT							
. C. Director.	Other Authorization:		Other Authoriz	zation:				

REDLINE

Sec. 18-103. Electronic filing required; exceptions

- (a) Except as provided in subsection (b) (c) of this section, a report required to be filed under this article shall be filed with the city secretary in electronic format utilizing the system provided by the city. Updates, corrections or amendments to any report shall be filed in like manner. The report shall be in a format approved by the Texas Ethics Commission.
- (b) Each report shall contain all information required by Chapter 254, Texas Election Code. In addition, each report shall include the occupation and employer of each person making one or more political contributions that in the aggregate exceed \$500.00 in a reporting period.
- (c) A filer shall be exempt from the requirement set forth in subsection (a) of this section if the filer:
 - (1) Delivers to the city secretary an affidavit stating that the filer, or the person with whom the filer contracts, does not use computer equipment to keep the current records of political contributions, political expenditures, or persons making political contributions to the filer and the filer or committee does not, in a calendar year, accept political contributions that in the aggregate exceed \$20,000.00 or make political expenditures that in the aggregate exceed \$20,000.00; or
 - (2) Is an individual not acting in concert with another person who makes one or more direct expenditures in a campaign for an election from the individual's own property that exceeds \$100.00 on any one or more candidates or measures if the individual complies with Chapter 254, Texas Election Code, as if the individual were a campaign treasurer of a political committee and the individual receives no reimbursement for the expenditures.

The affidavit required in item (1) of this subsection shall conform to all requirements set forth in Chapter 254, Texas Election Code, and be filed with each report that is not filed electronically as required by this article.

City	of	Houston,	Texas,	Ordinance	No.	2007-	•
							the state of the s

AN ORDINANCE AMENDING SECTION 18-103 OF THE CODE OF ORDINANCES, HOUSTON, TEXAS, RELATING TO ELECTRONIC FILING OF CAMPAIGN FINANCE REPORTS TO CORRECT A SCRIVENER'S ERROR; CONTAINING OTHER PROVISIONS RELATING TO THE FOREGOING SUBJECT; PROVIDING FOR SEVERABILITY; AND DECLARING AN EMERGENCY.

BE IT ORDAINED BY THE CITY COUNCIL OF THE CITY OF HOUSTON, TEXAS:

Section 1. That Subsection (a) of Section 18-103 of the Code of Ordinances, Houston, Texas, is hereby amended to read as follows:

"(a) Except as provided in subsection (c) of this section, a report required to be filed under this article shall be filed with the city secretary in electronic format utilizing the system provided by the city. Updates, corrections or amendments to any report shall be filed in like manner. The report shall be in a format approved by the Texas Ethics Commission."

Section 2. That, if any provision, section, subsection, sentence, clause, or phrase of this Ordinance, or the application of same to any person or set of circumstances, is for any reason held to be unconstitutional, void or invalid, the validity of the remaining portions of this Ordinance or their application to other persons or sets of circumstances shall not be affected thereby, it being the intent of the City Council in adopting this Ordinance that no portion hereof or provision or regulation contained herein shall become inoperative or fail by reason of any unconstitutionality, voidness or invalidity of any other portion hereof, and all provisions of this Ordinance are declared to be severable for that purpose.

Section 3. That there exists a public emergency requiring that this Ordinance be passed finally on the date of its introduction as requested in writing by the Mayor; therefore, this Ordinance shall be passed finally on such date and shall take effect immediately upon its passage and approval by the Mayor; however, in the event that the Mayor fails to sign

L.D. File No.

this Ordinance within five days after its passage and adoption, it shall take effect in accordance with Article VI, Section 6, Houston City Charter.

PASSED AND ADOPTED this	day of	, 2007.
APPROVED this da	ay of	, 2007.
	Mayor of the City	of Houston
Pursuant to Article VI, Section 6 foregoing Ordinance is	6, Houston City Cha	arter, the effective date of the
	City Secretary	
^	,	
Prepared by Legal Dept. RDC:asw 07/23/2007 Senior Assistant	Medinan	W/4
RDC:asw 07/23/2007 Senior Assistar Requested by Arturo G. Michel, City Attorney	nt City Attorney	ST

TO: Mayor via City Secretary REQUEST FOR COUNCIL ACTION

	<u>-</u>				
SUBJECT: Amendment to the City of Ho	ouston Eiro Codo off	ootina "Atrium"	Category #	Page	Agenda
style buildings between three	e and six stories.	soung Amum		1 of 1	Item
EDOM (D					
FROM (Department or other City of Houston	point of origin): on Fire Department			l ogt	1 7 2007
	ar a bopartmont		10-11-07	Agenda	
DIRECTOR'S SIGNATURE:			Council Distric	t affected	<u>.</u>
Fire Chief Phil Boriskie) - 03 P	4			
For additional information co	ntact:		All Date and identi	fication o	of nrior
			authorizing Co		
Captain Karen DuPont 713					
RECOMMENDATION: (Sun	ımary)				
Approve Ordinance to amend	the City of Houston	Fire Code			
The state of the s	a till only of Floudier	11 110 0000			
Amount of Funding None Required		F & A Budg	et:		
•					
SOURCE OF FUNDING: [] General Fund	[] Grant F	und []	Enterpr	ise Fund
[] Other (Specify)					
SPECIFIC EXPLANATION:				· · · · · · · · · · · · · · · · · · ·	
The Fire Chief recommends	adonting the proposi	ed amendmen	t (Annendiy I) t	o the Cit	v of Houston
Fire Code. The amended Fi	re Code will require	existing "Atric	ım" style buildir	ngs betw	een 3 and 6
stories to install a fire protecti	on system in accord	ance with NFF	PA 72 or NFPA	13.	
Specific Code requirements a	and the compliance	echodulos aro	clearly listed in	Annand	iv I Caatian
I104. Building owners will ha	ve the option of cho	osing between	an alerting svs	stem of d	etectors and
alerting devices placed through	ghout the building ar	nd tied to a cei	ntral alarm pane	el; or a fi	re protection
system utilizing an overhead	sprinkler system. T	he amendme	nt sets benchm	arks of t	wo, five and
seven years based on the sys	stem the building ow	ner cnooses to	instail.		
Upon passage, building owne	rs will be required to	provide a lett	er of intent on c	r before	July1, 2008,
formalizing their choice of fire	protection system w	vith the Fire Ma	arshall. The bu	ilding ow	ner's choice
of system will define the benc	nmarks for complian	ice for that par	ticular building.		
This ordinance will affect build	dings between 3 and	d 6 stories with	n an open centr	al shaft	design. The
central shaft goes from groun	nd to ceiling and all	corridors and	balconies fron	t the ope	en area. All
"Atrium" style buildings currer future will be required to comp	itly in the City Limits	and any build	ngs located in a	areas an	nexed in the
ratare will be required to comp	ny with this ordinand	e.			
	REQUIRED AU	THORIZATION	The second secon		
F&A Director	Other Authoriza	tion:	Other Author	orization	
		N.H			
		v			



Council Committee on Public Safety and Homeland Security

Council Member Adrian Garcia CHAIR

District H

Toni Lawrence

Vice Chair District A

Carol Alvarado District I

Ada Edwards District D

Melissa Noriega At-Large Postion 3

Sue Lovell At-Large Postion 2

MJ Khan District F

Addie Wiseman District E

COMMITTEE RECOMMENDATION

October 8, 2007

Review changes to the Scrap Metal Ordinance – Michele Austin, Legal, Captain Ceaser Moore and Sgt. Mike McGinty, HPD. Recommendation to send to Council with Committee approval with a change in Sec. 7-56 (13)(c) to read A Military ID passed.



Review Mid-Rise Ordinance – Chief Phil Boriskie, District Chief Perry Schindewolf, HFD. Recommendation to send to Council with Committee approval passed.

Review HFD False Alarm Ordinance – Chief Phil Boriskie and Asst. Chief Matejka. No motion was made at this time to allow for industry input.

Public Safety Radio Project Update – Richard Lewis, IT and Tom Sorley, IT. No motion was made at this time. This was an update given by IT.

Adrian Garcia, Chair

AN ORDINANCE AMENDING THE CITY OF HOUSTON FIRE CODE RELATING TO REQUIREMENTS FOR ATRIUM BUILDINGS; CONTAINING OTHER PROVISIONS RELATING TO THE FOREGOING SUBJECT; PROVIDING AN EFFECTIVE DATE; PROVIDING FOR SEVERABILITY; AND DECLARING AN EMERGENCY.

* * * * *

BE IT ORDAINED BY THE CITY COUNCIL OF THE CITY OF HOUSTON, TEXAS;

Section 1. That the City of Houston Fire Code, which was adopted by Ordinance 2003-738 and previously amended by Ordinances Nos. 2004-1015, 2005-859, 2005-1267, 2006-825, and 2006-888, is hereby amended as follows:

A. Section 101.2.1 is hereby amended to read as follows:

"101.2.1 Appendices. Provisions in the appendices shall not apply unless specifically adopted. Appendices A, B, C, D, E, F, G, H, I, and J are hereby adopted and made part of this code."

B. A new Appendix I is added to read as set forth in Exhibit A, attached hereto.

Section 2. That, if any provision, section, subsection, sentence, clause, or phrase of this Ordinance, or the application of same to any person or set of circumstances, is for any reason held to be unconstitutional, void or invalid, the validity of the remaining portions of this Ordinance or their application to other persons or sets of circumstances shall not be affected thereby, it being the intent of the City Council in adopting this Ordinance that no portion hereof or provision or regulation contained herein shall become inoperative or fail by reason of any unconstitutionality, voidness or invalidity of any other portion hereof, and all provisions of this Ordinance are declared to be severable for that purpose.

	Section 3. That there exists a public emergency requiring that this Ordinance be
	passed finally on the date of its introduction as requested in writing by the Mayor; therefore,
	this Ordinance shall be passed finally on such date and shall take effect January 1, 2008.
	PASSED AND APPROVED this day of, 2007.
	Mayor of the City of Houston
7	Prepared by Legal Dept. KO: asw 06/15/2007 Assistant City Attorney Requested by Phil Boriskie, Chief, Houston Fire Department L.D. File No. 0390700393001

Appendix I AUTOMATIC SPRINKLER SYSTEMS, FIRE ALARM AND DETECTION SYSTEMS IN EXISTING NON HIGH-RISE ATRIUM BUILDINGS

SECTION 1101 GENERAL

I101.1 Purpose. The purpose of this appendix chapter is to provide a reasonable degree of safety to persons occupying existing atrium buildings by providing for the installation of automatic sprinkler systems or fire alarm and detection systems in buildings that do not already have such systems in compliance with this appendix.

I101.2 Application. This appendix chapter shall apply to existing atrium buildings within the corporate limits of the jurisdiction on January 1, 2008, and any atrium buildings annexed into the corporate limits after that date.

Exception: The provisions of this appendix shall not apply to the following:

- 1. Atrium buildings built in accordance with Section 1717 as added to the *City of Houston Building Code* by Ordinance 81- 879 or subsequent versions of that Section.
- 2. Existing high-rise buildings, as defined in Appendix J.

SECTION 1102 DEFINITION

I102.1 Definition. The following term shall, for the purpose of this appendix, have the meaning ascribed in this section.

ATRIUM. An opening connecting three or more stories other than enclosed stairways, elevators, hoistways, escalators, plumbing, electrical, air-conditioning or other equipment, which is closed at the top and not defined as a mall. Stories, as used in this definition, do not include balconies within assembly groups or mezzanines that comply with Section 505 of the *Building Code*.

SECTION 1103 FIRE PROTECTION AND DETECTION SYSTEMS

I103.1 Required. All existing atrium buildings shall be equipped with one of the following:

- 1. An automatic and manual fire alarm system in accordance with NFPA 72 and smoke detectors installed in every room exceeding 40 square feet as well as all common areas according to the compliance schedule set forth in Section I104.
- 2. An automatic sprinkler system with total coverage throughout the building in accordance with NFPA 13 and with the capability to alarm all occupants throughout the building using

alarm notification appliances as required by Section 907. Such sprinkler system shall be installed according to the compliance schedule set forth in Section I104.

SECTION 1104 COMPLIANCE SCHEDULE

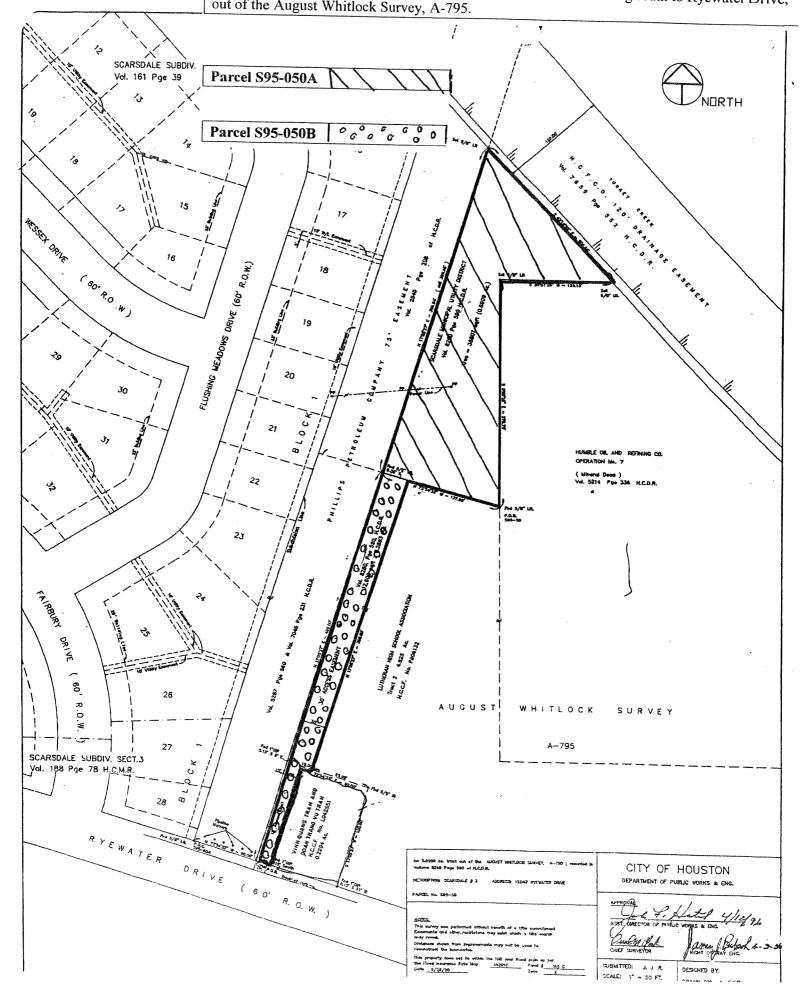
I104.1 Letter of intent. On or before July 1, 2008, or within six months after the date of annexation of the building into the jurisdiction, owners of existing atrium buildings shall provide the code official with a letter expressing the owner's intent to comply with this section.

I104.2 Compliance check points. Except as provided by this section, owners of existing atrium buildings shall comply with the following schedule:

- 1. If the owner chooses to install an alarm system and smoke detectors in accordance with subsection 1 of Section I103.1, the total square footage of the building shall be equipped with an operational automatic and manual fire alarm system and smoke detectors on or before January 1, 2010, or within two years of annexation into the jurisdiction.
- 2. If the owner chooses to install a sprinkler system in accordance with subsection 2 of Section I103.1:
 - 2.1 Fifty percent of the building shall be equipped with an operational automatic sprinkler system with the capability to alarm all occupants throughout the building on or before January 1, 2013, or within five years of annexation of the building into the jurisdiction.
 - 2.2 The total square footage of the building shall be equipped with an operational automatic sprinkler system with the capability to alarm all occupants throughout the building on or before January 1, 2015, or within seven years of annexation of the building into the jurisdiction.

·y	TO: Mayor via City Secretary	y REQUEST	FOR COUN	CIL ACTION			
	SUBJECT: Ordinance author tract of land, located at 12047 I 30-foot-wide access easement of the August Whitlock Survey 050B	rizing the sale of a 3 Ryewater Drive, and extending south to Ry, A-795. Parcels S9	38,807-square-f the adjacent 15 yewater Drive,	Coot Category - to # 7	Page 1 of <u>1</u>	Agenda Item #	
	FROM (Department or other	r point of origin):		Origination Dat		Agenda Date	
	Department of Public Works ar	nd Engineering		10 - 11 -	07	OCT 1 7 2007	
,	DIRECTOR'S SIGNATURE			Council District	affected: E		
\int_{0}^{∞}	mulul & Onto	060 82		10	∂		
U	Michael S. Marcotte, P.E., DER	E, Director	Key Map 617A				
	For additional information con Nancy P. Collins Senior Assistant Director-Real	Phone: (713) 837-0 Estate	Date and identification:	C.M. 2006-1	113 (12/6/06)		
	RECOMMENDATION: (Sur 38,807-square-foot tract of land extending south to Ryewater Dr	d, located at 12047 R	Lyewater Drive,	and the adjacent 15- t	o 30-foot-wid	e access easement	
	Amount and				F & A Budg		
ŀ	Source of Funding: Not Applie SPECIFIC EXPLANATION:					***************************************	
	By Council Motion 2006-1113, City Council authorized the subject transaction. The Lutheran Education Association of Houston, the sole abutting property owner, plans to use the subject property for school ball fields.						
	The Lutheran Education Association offer, and has rendered payment	ation of Houston has t	complied with t	he council motion requ	irements, has	accepted the City's	
	The City will sell to The Luthera	an Education Associ	ation of Housto	on:			
	Parcels S95-050A						
l	38,807-square-foot tract of land		\$38,807.00				
	Parcel S95-050B		0.10				
	15- to 30-foot-wide access easen	nent	\$12,600.00				
	TOTAL ABANDONMENT		<u>\$51,407.00</u>				
	Therefore, it is recommended Cirlocated at 12047 Ryewater Drive out of the August Whitlock Surv	e, and the adjacent 15.	n ordinance aut - to 30-foot-wid	horizing the sale of a 3 le access easement exte	8,807-square- ending south to	foot tract of land, Ryewater Drive,	
	MSM:NPC:dob						
	c: Marlene Gafrick Daniel W. Krueger, P.E. Marty Stein Jeff Taylor						
	s:\dob\s95-050.rc2.doc				CU	IC #20DOB007	
-		1	ED AUTHOR			_ 1300,	
	F&A Director:	Other Authorizati	ion:	Other Authorization	x.,		
				QH1			
				Andrew F. Icken, Dep Planning and Develop		s Division	
<u></u>			I	-6 20.010		~ ~ 1,101011	

SUBJECT: Request for the sale of a 38,807-square-foot troot of land, located at 12047 Ryewater Drive, and the sign of the August Whitlock Survey, A-795.



MOTION by Council Member Khan that the recommendation of the Director of the Department of Public Works and Engineering, reviewed and approved by the Joint Referral Committee, on request from David A. Sommermeyer of the Lutheran Education Association of Houston, (the sole abutting property owner) for the sale of a 38,807-square-foot tract of land, located at 12047 Ryewater Drive, and the adjacent 15- to 30-foot-wide access easement extending south to Ryewater Drive, out of the August Whitlock Survey, A-795, Parcel Nos. S95-050A and S95-050B, be adopted as follows:

- The City sell a 38,807-square-foot tract of land, located at 12047 Ryewater Drive, and the adjacent 15- to 30-foot-wide access easement extending south to Ryewater Drive, out of the August Whitlock Survey, A-795; and
- 2. The Legal Department be authorized to prepare the necessary transaction documents.

Seconded by Council Member Alvarado and carried.

Acting Mayor Pro Tem Council Members Berry, Lawrence, Johnson, Clutterbuck, Khan, Holm, Garcia, Alvarado, Brown, Lovell and Green voting aye Nays none Mayor White, Council Members Edwards and Wiseman absent Acting Mayor Pro Tem Council Member Berry presiding

PASSED AND ADOPTED this 6th day of December, 2006.

Pursuant to Article VI, Section 6 of the City Charter, the effective date of the foregoing motion is December 12, 2006.

madusell City Secretary

TO: Mayor via City Secretary REQUEST FOR COUNCIL ACTION SUBJECT: Ordinance authorizing the abandonment and sale of 3,103-Category Page Agenda Item # square-feet of excess fee-owned right-of-way, located at 4200 North #7 1 of _1 Freeway, in the Pine Grove Addition. Parcel SY7-031 FROM (Department or other point of origin): **Origination Date** Agenda Date Department of Public Works and Engineering 10-11-07 OCT 1 7 2007 DIRECTOR'S SIGNATURE: Council District affected: H Auchils antiog or Michael S. Marcotte, P.E., DEE, Director Key Map 453K For additional information contact: Date and identification of prior authorizing Council Action: C.M. 2006-1073 (11/29/06) Nancy P. Collins Phone: (713) 837-0881 Senior Assistant Director-Real Estate **RECOMMENDATION:** (Summary) It is recommended City Council approve an ordinance authorizing the abandonment and sale of 3,103-square-feet of excess fee-owned right-of-way, located at 4200 North Freeway, in the Pine Grove Addition. Parcel SY7-031 Amount and F & A Budget: Source of Funding: Not Applicable **SPECIFIC EXPLANATION:** By Council Motion 2006-1073, City Council authorized the subject transaction. James Coney Island, Inc., the property owner, plans to use the subject property for ingress, egress, and vehicle parking, for which it is currently leasing the property from the City. James Coney Island, Inc. has complied with the council motion requirements, has accepted the City's offer, and has rendered payment in full. The City will abandon and sell to James Coney Island, Inc: Parcel SY7-031 3,103-square-foot tract of land \$27,927.00 TOTAL ABANDONMENT \$27,927.00 Therefore, it is recommended City Council approve an ordinance authorizing the abandonment and sale of 3,103-square-feet of excess fee-owned right-of-way, located at 4200 North Freeway, in the Pine Grove Addition. MSM:NPC:dob c: Marlene Gafrick Daniel W. Krueger, P.E. Marty Stein Jeff Taylor s:\dob\sy7-031.rc2.doc **CUIC #20DOB018**

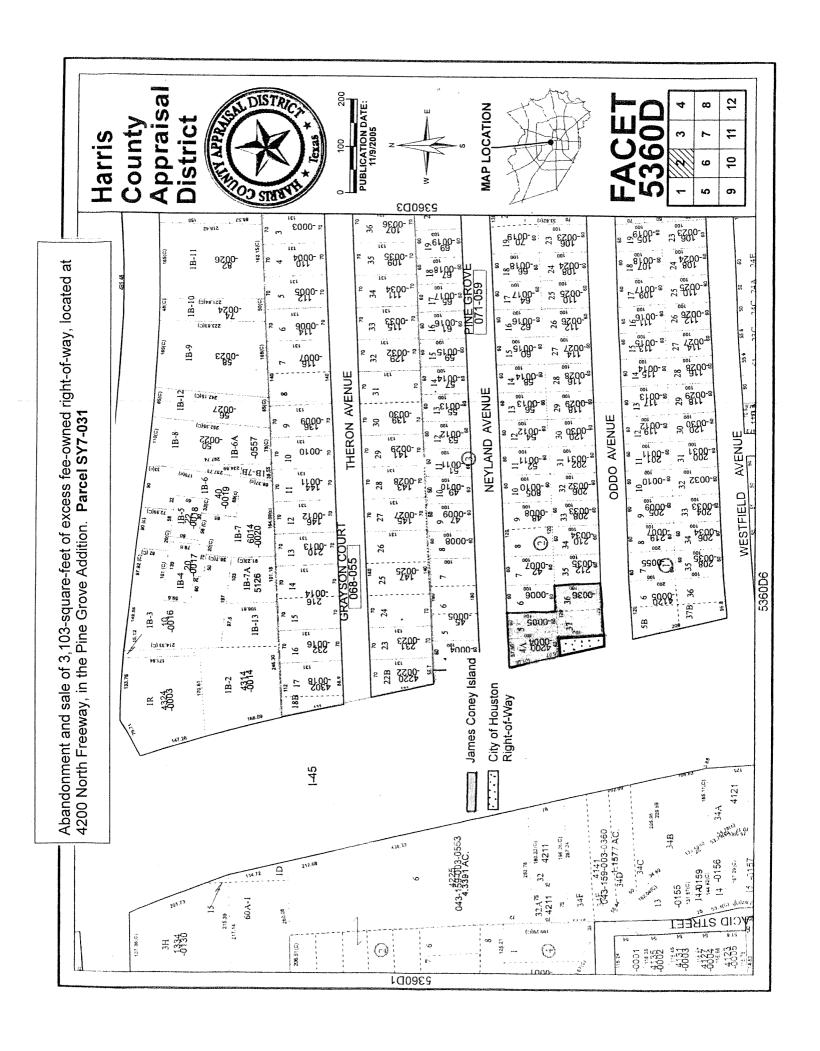
F&A Director:

Other Authorization:

Other Authorization:

Andrew F. Icken, Deputy Director
Planning and Development Services Division

F&A 011.A Rev. 3/94 7530-0100403-00



MOTION by Council Member Alvarado that the recommendation of the Director of the Department of Public Works and Engineering, reviewed and approved by the Joint Referral Committee, on request from Darrin Straughan, President, James Coney Island, Inc., for the abandonment and sale of ±3,141 square-feet of excess fee-owned street right-of-way, located at 4200 North Freeway, in the Pine Grove Addition, Parcel SY7-031, be adopted as follows:

- The City abandon and sell ±3,141 square-feet of excess fee-owned street right-of-way, located at 4200 North Freeway, in the Pine Grove Addition;
- 2. The applicant be required to obtain a letter of no objection from each of the privately owned utility companies for the street right-of-way being abandoned and sold;
- 3. The applicant be required to furnish the Department of Public Works and Engineering with a durable, reproducible (Mylar) survey plat and field notes of the affected property;
- 4. The Legal Department be authorized to prepare the necessary transaction documents; and
- 5. Mr. Michael Copland and Mr. Frank Flores, independent real estate appraisers, are hereby appointed to establish the value, inasmuch as the value of the property interest is expected to exceed \$25,000.00.

Seconded by Council Member Green and carried.

Mayor White, Council Members Lawrence, Johnson, Clutterbuck, Edwards, Wiseman, Holm, Garcia, Alvarado, Brown, Lovell, Green and Berry voting aye Nays none

Council Member Khan absent on personal business

PASSED AND ADOPTED this 29th day of November, 2006.

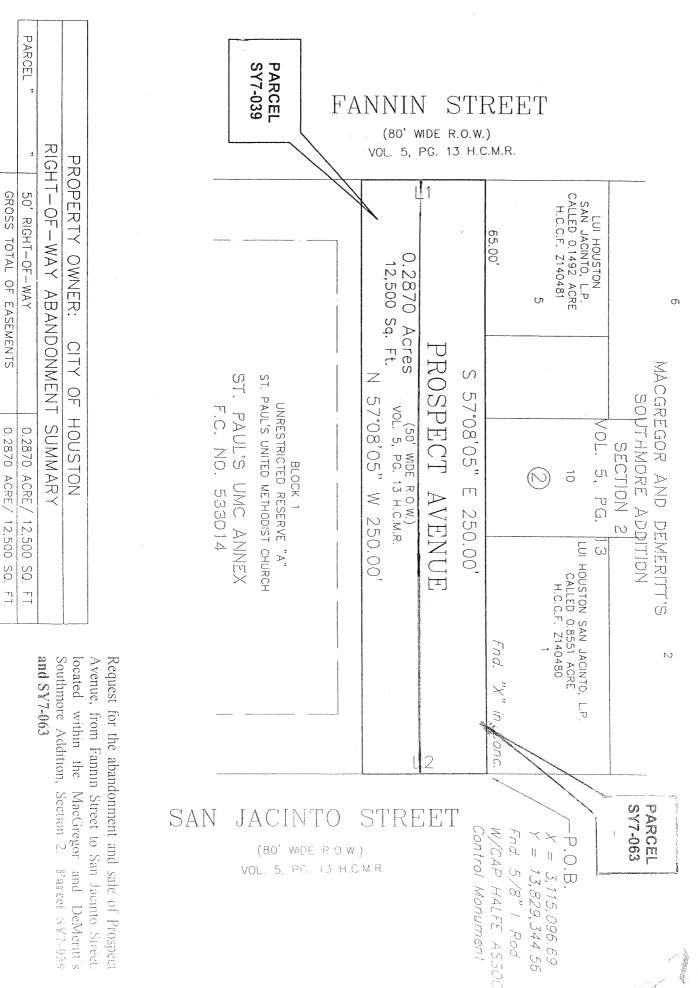
Pursuant to Article VI, Section 6 of the City Charter, the effective date of the foregoing motion is December 5, 2006.

City Secretary

madreell

TO: Mayor v	ia City Secretar	REQUEST FOR	R COUNCIL	ACTION			
Prospect Av within the M	enue, from Fanni	orizing the abandonment in Street to San Jacinto Str Meritt's Southmore Addition	and sale of	Category # 7	Page _1_ of _2_	Agenda Item #	
						22	
FROM (Dep	partment or othe	r point of origin):		Origination Dat	e	Agenda Date	
Department of	of Public Works a	nd Engineering		10-10	07	OCT 1 7 2007	
DIRECTOR	'S SIGNATURI	· /•		Council District	affected: D		
Michael S. M.	leShetie Iarcotte, P.E., DE	00807			PS M		
	al information c			Key Map 493W			
Nancy P. Col		Phone: (713) 837-0881	(rupo)	Date and identif Council Action: C.M. 2007-0239	_	or authorizing	
RECOMMENDATION: (Summary) It is recommended City Council approve an ordinance authorizing the abandonment and sale of Prospect Avenue, from Fannin Street to San Jacinto Street, located within the MacGregor and DeMeritt's Southmore Addition, Section 2. Parcels SY7-039 and SY7-063							
Amount and Source of Funding: Not Applicable						et:	
SPECIFIC F	SPECIFIC EXPLANATION:						
By Council Motion 2007-0239, City Council authorized the subject transaction. St. Paul's United Methodist Church, (Fred Hofheinz, Member/Legal Counsel), an abutting owner, plans to combine its portion of the street being abandoned and sold into its church campus. Grayco LUI Museum Investment 2006 LP [Grayco Museum GP LLC, a Texas Limited Liability company {Grayco Partners LLC, a Texas limited liability company (John J. Gray, III, President), Sole Member}, General Partner], the other abutting property owner, plans to combine its portion of the street being abandoned and sold with its abutting property to facilitate the construction of an apartment complex. St. Paul's United Methodist Church and Grayco LUI Museum Investment 2006 LP have complied with the council motion							
requirements,	have accepted the	City's offer, and have rend	ered paymen	t in full.	impired with the	e council motion	
The City will:	abandon and sell	o St. Paul's United Method	list Church:				
Parcel SY7-03 6,250-square-1	<mark>39</mark> foot portion of Pro	spect Avenue		\$268,75	0.00		
The City will a	abandon and sell t	o Grayco LUI Museum Inv	estment 2006	LP:			
Parcel SY7-06 6,250-square-f	63 Oot portion of Pro	spect Avenue		\$268,75	0.00		
TOTAL ABA	NDONMENTS	•••••	••••••••	······································	<u>\$537</u>	<u>50 0.00</u>	
s:\psm\sy7-039	O.rc2.doc				CUI	C #20PSM203	
		REQUIRED AT	JTHORIZA'	TION			
F&A Director	·:	Other Authorization:		drew F. Icken, Dep	2		
				nning and Develop		Division	

Oate:	Subject: Ordinance authorizing the abandonment and sale of Prospect Avenue, from Fannin Street to San Jacinto Street, located within the MacGregor and DeMeritt's Southmore Addition, Section 2. Parcels SY7-039 and SY7-063	Originator's Initials	Page of
Therefore, it is recom Fannin Stre	commended City Council approve an ordinance authorizing the abandonet to San Jacinto Street, located within the MacGregor and DeMeritt's	nment and sale of P Southmore Addit	rospect Avenuion, Section 2
Raymond D. Daniel W. Ki Marty Stein Jeff Taylor	Chong, P.E., P.T.O.E. rueger, P.E.		



Avenue, from Fannin Street to San Jacinto Street Request for the abandonment and sale of Prospect MacGregor and DeMenti's Parcel SV7-939

MOTION by Council Member Khan that the recommendation of the Director of the Department of Public Works and Engineering, reviewed and approved by the Joint Referral Committee, on request from Jeanie Forbis of Brown & Gay Engineers, Inc, 10777 Westheimer Road, Suite 400, Houston, Texas 77042, on behalf of St. Paul's United Methodist Church (Fred Hofheinz, Member/Legal Counsel), for the abandonment and sale of Prospect Avenue, from Fannin Street to San Jacinto Street, located within the MacGregor and DeMeritt's Southmore Addition, Section 2, Parcel SY7-039 and SY7-063, be adopted as follows:

- The City abandon and sell Prospect Avenue, from Fannin Street to San Jacinto Street, located within the MacGregor and DeMerritt's Southmore Addition, Section 2;
- 2. The applicant be required to: (a) cut, plug, and abandon the existing 2-inch water line located in Prospect Avenue and relocate any existing service connections to the 8-inch water line in Fannin Street or San Jacinto Street, (b) relocate the two active fire hydrants located in Prospect Avenue into Fannin Street and San Jacinto Street respectively, (c) cut, plug, and abandon the existing 24-inch storm sewer located in Prospect near the intersection of Fannin Street and relocate the two storm sewer inlets into the Fannin Street right of way, and (d) cut, plug, and abandon the existing 24-inch storm sewer located in Prospect Avenue near the intersection of San Jacinto Street and relocate the two storm sewer inlets into the San Jacinto Street right of way, all at no cost to the City and under the proper permits;

- 3. The applicant be required to: (a) eliminate the appearance of the public street at its intersection with San Jacinto Street and if the street will be used for vehicular traffic, reconstruct the street to look like a driveway, (b) obtain a letter of no objection from METRO stating it has no issues with the abandonment and sale of this street and incorporating any requirements or conditions it may have, (c) upon completion of this transaction, notify the Parking Management Division, Convention and Entertainment Facilities Department, so the parking meters can be removed and salvaged, and (d) upon completion of this transaction, notify the Traffic and Transportation Division, Department of Public Works and Engineering, so any traffic signs can be removed and salvaged:
- The applicant be required to obtain a letter of no objection from each of the privately owned utility companies for the street being abandoned and sold;
- The applicant be required to furnish the Department of Public Works and Engineering with a durable, reproducible (Mylar) survey plat and field notes of the affected property;
- 6. The Legal Department be authorized to prepare the necessary transaction documents; and
- Ms. Jasmine Quinerly and Mr. Samuel Stewart, independent real estate appraisers, are hereby appointed to establish the value, inasmuch as the value of the property interest is expected to exceed \$25,000.00.

Seconded by Council Member Alvarado and carried.

Mayor White, Council Members Lawrence, Johnson, Clutterbuck, Edwards, Wiseman, Khan, Holm, Garcia, Alvarado, Brown, Lovell, Green and Berry voting aye Nays none

PASSED AND ADOPTED this 28th day of February, 2007.

Pursuant to Article VI, Section 6 of the City Charter, the effective date of the foregoing motion is March 6, 2007.

City Secretary

unatusell

UCD07-188

REQUEST FOR COUNCIL ACT		10 l	1-100
SUBJECT: Ordinance adopting Administrative Guidelines for the	Category	Page	Agenda Item
Workforce Housing Downpayment Assistance Program and appropriating funds		1 of	
FROM (Department or other point of origin):	Origination Da	ate:	Agenda Date:
Housing and Community Development	October 8, 20		OCT 17 2007
DIRECTOR'S SIGNATURE:	Council Distri	ct affor	
6 Kell SCII	Council Distri	ALL	iea.
For additional information contact:	Date and iden	tificatio	n of prior
713-868-8305	authorizing Co	ouncil a	ction:
RECOMMENDATION:			
Approve ordinance appropriating \$400,000 out of the TIRZ Af Administrative Guidelines for the Workforce Housing Downpayment	fordable Housi ent Assistance	ng Fund Program	d and adopting
Amount and source of funding: \$400,000 TIRZ Affordable Hou	sing Fund (240	9)	F&A Budget:
EXPLANATION:			
areas that have been designated by the Mayor for revitalizassistance programs that use federal funds and target lower incomposed would provide assistance to potential homebuyers earning from adjusted for family size. HCDD will administer the program in a Administrative Guidelines. The guidelines specify the amount of assistance at \$30,000 per a closing costs and certain pre-paid items. The applicant must occur residence for 10 years, and the sales price of the house may not a Funding for the program would come from an appropriation of Housing Fund.	come applicants 180% to 110% accordance with applicant, to be cupy the proper exceed \$150,00	s, the proof area of the attention used for the state of	roposed program i median income dached proposed or downpayment, is or her principal
Attachment: WHDAP Administrative Guidelines			
REQUIRED AUTHORIZATIO)N		
-&A Director: Other Authorization:	Other Authori	zation.	

Administrative Guidelines for the Workforce Housing Downpayment Assistance Program

The City of Houston (City) Housing and Community Development Department (HCDD) has designed the Workforce Housing Downpayment Assistance Program to provide Houston residence the opportunity to purchase a new home in any area/neighborhood designated by the Mayor of Houston for revitalization. This program will provide families whose gross annual income are 80-110 percent of Houston's median income with downpayment, closing cost and pre-paid items assistance. The level of assistance provided to each approved applicant will be \$30,000. HCDD staff will administer the program according to the procedures and guidelines set forth in this document.

SECTION I - Applicant Requirements

The following criteria must be met in order for a family to qualify for the assistance:

- 1. The applicant must occupy the property as his/her principal residence during the affordability period of ten (10) years.
- 2. The applicant's combined anticipated family income must fall between 80 110% of Houston's area median income adjusted for family size (see Exhibit A). The following documentation must be provided by all persons over eighteen years of age living in the future property in order to properly determine the families income:
 - a. A written Verification of Employment (VOE) and three (3) calendar months of paycheck stubs dated within ninety (90) days of file submission.
 - b. Copy of all award letters, income verification forms and/or third party verification forms to verify all sources of income such as child support, social security, social security supplemental income (SSI), pension, annuities, etc.
 - c. The last two (2) years of completed tax returns including all schedules, W-2's or 1099's. However, if the applicant is self employed three (3) years of completed tax returns are required.
 - d. Three (3) calendar months of bank statements dated within ninety (90) days of file submission.
 - e. Copies of all household members state issued driver's license, Social Security Card(s), and/or Permanent/Temporary Resident Alien Card(s).
 - f. Verification of Deposits (VOD), bank statements and/or cashier's check to verify that the borrower has at least \$1000 in reserves. The borrower cannot have more than \$50,000 in liquid assets (excluding retirement accounts).
 - g. Provide birth certificates or legal documentation of adoption or guardianship for all household members seventeen (17) years of age or under.

- h. If applicable, addition documents/statements from the applicant(s) related to marital status, i.e., divorce decree, legal separation documents, and/or death certificate.
- i. If the applicant income is considered to have overtime, seasonal work, tips, etc., the applicant will have to submit from their employer a minimum of three (3) years average for the work described above. The amount obtained by income averaging will be added to the applicant's projected gross annual income.
- 3. Demonstrate the ability to obtain a mortgage loan and sustain ownership over the period of affordability. Similar to any normal mortgage loan, applicant must meet the credit and underwriting criteria established by the participating Affordable Lending Partner (ALP) providing the loan.
- 4. The applicant must complete at least eight (8) hours of homebuyer education from any Participating HUD Approved Housing Counseling Agency. It is the responsibility of the applicant to pay all costs incurred with signing up for a homebuyer education course. The Participating HUD Approved Housing Counseling Agency will prepare a Counseling Certificate and present it to the applicant after the course completed.
- 5. The applicant's back ratio or DTI for the loan cannot exceed 45% and the PITI must be included in the total monthly payment.
- 6. The applicant cannot owe the City or any of its' facilities.
- 7. All loan types available to the Lender the applicant's can use such as conventional, portfolio, FHA, VA or other types. However, adjustable rate mortgages are not acceptable.
- 8. The applicant's interest rate cannot exceed 8%. However, the borrower may pay up to 3% of the loan amount towards discount points and permanent interest rate buy-downs.
- 9. The borrower must invest at least \$500 into the transaction plus have at least \$1,000, but not more than \$50,000, in reserves (excluding retirement accounts). The cost of the appraisal, credit report, inspection, earnest money and/or cash brought to closing qualifies under this requirement.

SECTION II - Property Eligibility Criteria

Financial assistance is restricted to the purchase of new homes in any area/neighborhood designated by the Mayor of Houston The selected property must be the applicant's principal residence in order to be eligible for funds. Properties assisted with funds must be free from any defects that pose a danger to the health or safety of occupants before transfer of ownership. The property must follow the criteria listed below in order to qualify for assistance.

1. The sales price for the property cannot exceed \$150,000.

- 2. The property must be in full compliance with the City's new construction codes and if applicable any state requirements for new construction, including documentation that the structure complies with energy efficiency requirements as contained in Chapter 11 of the state's International Residential Code (IRC). Prior to the commitment of funds, HCDD Inspection Services Section will conduct an independent inspection on the property.
- 3. The property must be occupied as the principal residence by the homebuyer throughout the full affordability period (10 years) commencing on the date of closing.

Section III - Loan Financing and Closing Requirements

The property must be occupied as the principal residence by the applicant throughout the loan maturity period commencing on the date of closing. A Second Lien Deed of Trust will be obtained to secure Homebuyer's compliance with the affordability period and all other requirements of this program. The applicant will also execute the Second Loan Note.

The Second Lien Deed of Trust and Loan Note will require an affordability period. Payments on the loan are to be "deemed paid" if there is no change in use and/or occupancy during the loan affordability period (10 years). Should a change in ownerships (including foreclosure) or occupancy occur during the loan affordability period a prorated amount would immediately become due and payable to the City.

A. Program Loan

The terms for assistance require 0% interest, deferred payment loan. There are four (4) key requirements to this "Soft Second" loan:

- The loan is not assumable.
- Owner financing is not acceptable under this program.
- No cash out home equity loan.
- Subordination of the city's soft-second lien is at sole discretion of the city. Requests for subordination must be submitted to the city for review and approval. Such request will be considered only acceptable changes to the interest rate and/or term, and be subordinate.

B. Closing Cost

- Closing cost will be limited to actual cost.
- The ALP may charge no more than one percent (1%) origination fee or \$500 whichever is greater.
- In addition to the ALP loan origination fee described above, all ALP fees that are not paid to

a third party are limited to \$650.

- Participating Realtor fees are not eligible closing costs.
- Mortgage wholesale or broker transaction fees paid by the applicant are limited to \$650.

C. Liens

The only liens to be placed on the property purchased through HCDD will be the ALP's First Lien Deed of Trust and the City's Second Lien Deed of Trust. There will be no third lien recorded related to the purchase of property without prior written approval of the HCDD Director. Violations can result in ALP debarment from participation in HAP.

D. Homebuyer Assistance Program Closing Procedures

Once HCDD has received a **complete** file, an evaluation of the information will be performed in order to determine the prospective homebuyer's eligibility for assistance and the amount of financial assistance required to facilitate the purchase of the housing unit. If the file is not complete upon receipt, the ALP will be notified and give the opportunity to submit the required information. If for any reason the prospective homebuyer does not qualify for financial assistance, a letter of explanation will be sent to the ALP and homebuyer. The ALP and prospective homebuyer will be given an opportunity to provide additional pertinent information and then re-submit the file. The review process will be the same for the re-submitted file. When an applicant is certified as eligible for the GNND Program and the amount of financial assistance has been determined, then HCDD will utilize the step-by-step closing procedure as follows:

- 1. ALP will be notified via fax/telephone of approval or deficiencies within fifteen (15) business days of HCDD receipt of a complete application.
- 2. HCDD Inspection Services Section will perform an inspection(s) on the property within three (3) business days of HCDD receipt of a complete application.
- 3. If the file has been approved, HCDD will fax a copy of the client approval letter with the loan amount to the ALP and title company. HCDD will request the preliminary HUD I, first page of First Lien Deed of Trust and Schedule A & B of the title commitment from the ALP. HCDD will review the HUD I to determine if charges are eligible pursuant to the program guidelines. HCDD will notify the ALP of the outcome of the review.
- 4. During the HUD I review process; HCDD will prepare the Second Lien Deed of Trust, Loan Note, and Closing Instructions.
- 5. Once the HUD I has been accepted, HCDD will contact the appropriate title company to pick up a check and all prepared and executed documents.
- 6. After closing, the title company will submit to HCDD the original recorded and executed

Second Lien Deed of Trust, Loan Note, HUD I Settlement Statement and a copy of the ALPs recorded First Loan Note and Deed of Trust. It should be noted that the HUD I, first page of First Lien Deed of Trust and Schedule A & B of Title Commitment must be received at HCDD by 10:00 a.m. if the file is scheduled to close the next business day. No exceptions will be made. These Guidelines incorporate the following documents which will be utilized to administer the Workforce Housing Downpayment Assistance Program and which are attached hereto as **Appendix I**:

- a. Loan Note for Workforce Housing Downpayment Assistance Program (Deferred Payment)
- b. Second Lien Deed of Trust for Workforce Housing Downpayment Assistance Program

Section V - Sex Offenders

No financial assistance will be provided to persons who are registered sex offenders. HCDD is authorized, without further resort to City Council, to adopt internal procedures to enforce the above-stated prohibition.

REQUIRED AUTHORIZATION

F&A Director: Other Authorization: Other Authorization:

TO: Mayor via City Secretary	REQUEST FOR COUNCIL A	ACTION			
SUBJECT: Petition for the City's colland to New Caney Municipal Utili	ty District and the nortial trans		itegory	Page	Agenda Item
Certificate of Convenience and Ne annexation tract to New Caney M	cessity No. 12894 and 20850	for the		1 of <u>1</u>	#
Convenience and Necessity No. 1196	9 and 20575. (Key Map No. 297-A	, B, C)			25
FROM (Department or other point	of origin):	Origination		Agenda	Date OOT 1 7 20
Department of Public Works and Eng	neering		4-07	ar areas	
DIRECTOR'S SIGNATURE	-1 2002	Council Di	strict affec		
Michael S. Marcotte, P.E., DEE For additional information contact					
	: 	Date and id Council ac	dentification	n of prior	authorizing
Jun Chang, P.E. Senior Assistant Director Phon	(740) 000 0 111	o danon do	tion.		
RECOMMENDATION: (Summary)					
The petition for the addition of 29 270	acres of land to New Caney Muni	icipal Utility D	District and	partial trans	sfer of Certificates
Certificates of Convenience and Neces			New Caney	Municipal	Utility District
Amount of Funding:	REQUIRED			F&ABı	ıdget:
SOURCE OF FUNDING: []	General Fund [] Grant	Fund [] Enterp	rise Fund	
[] Other (Specify)					
SPECIFIC EXPLANATION:					
New Caney Municipal Utility District by	as notitioned the Otto CII				
New Caney Municipal Utility District hat the city's extraterritorial jurisdiction, to provide water and sanitary sewer serven					
12894 and 20859. The district is reque	esting city council approve the	ougn Certifica	ate of Conv	enience an	d Necessity Nos.
11969 and 20575. This will give the annexation tract.	district the authority to legally	provide water	er and san	itary sewei	r services to the
The Utility District Review Committee potable water distribution, storm water	has evaluated the application w	ith respect to	a		
potable water distribution, storm water	conveyance, and other public se	rvices.	wastewate	er collectio	n and treatment,
The district is located in the vicinity of acres, thus yielding a total of 9 127 27	f FM 1485, White Oak Creek, an	d Caney Cre	ek. The dis	strict desir	es to add 20 270
Treatment Plant, which is owned and o	perated by the district. The near	the New Cane	∋y Municipa		
Utility District is White Oak Creek which	flows into Caney Creek and fina	illy into Lake	image facili Houston.	ty for New	Caney Municipal
Potable water is provided by the district	By executing the Petition for C	onsent the d	listrict has	oknowlod -	no al Alondo III. I
for the construction of water conveyar must be approved by the City of Housto	ice, wastewater conection and	storm water	collection	systems w	ithin the district
The Utility District Review Committee Convenience and Necessity Nos. 1289 Certificates of Convenience and Necessity Nos.			nd partial New Cane	transfer of	Certificates of
Certificates of Convenience and Necess	ity Nos. 11969 and 20575 be app	roved.	non Cunc	y wantep	a Cullty District
Attachments					
cc: Marty Stein Marlene Gafrick	Jeff Taylor Dan Krueger Jac	k Sakoloskv			
Bill Zrioka Waynette Chan D	eborah McAbee Gary Norman				
	DECLUDES				
F & A Director	REQUIRED AUTHORIZATIO Other Authorization:	N 2	20JZC313		
	A GA		Other A	uthorizatio	on:
J. W.	Andrew E later				
-+20	Andrew F. Icken Deputy Director				
	Planning & Development Se	rvices Div.			



CITY OF HOUSTON



Department of Public Works and Engineering Water District Consent Application Form	
Application Accepted as Complete (to be completed by PW&E) 05-29-07A11:49 RCVD^	\ <u>0</u>
Application is hereby made for consent of the City of Houston to the creation/ addition of 29.270 acres to under the provisions of 51 Texas Water Code. New Caney Municipal Utility District	
Attorney: Top G DS	1
Attorney: Jon C. Pfennig Address: PO Box 269, Baytown TX Zip: 77522-0269 Phone 832-556 0050	
Engineer: LJA Engineering & Surveying, Inc. Address: Houston, Texas Owners: William E. Dark, President of White Oak Developers, Inc. Address: Genroe Here.	
Conroe Texas Zip: 77385 Phone: (281) 367-119 (If more than one owner, attach additional page. List all owners of property within the District)	4
Survey N/A OUTSIDE CITY X NAME OF COUNTY (S) Montgomery Abstract N/A	
Geographic Location: List only major streets, bayous or creeks:	
North of: FM 1485 East of: White Oak Creek West of: Caney Creek	
Total Acreage of District: 9098 WATER DISTRICT DATA Existing Plus Proposed Land 9/27, 27 Development Breakdown (Percentage) for tract being considered for annexation:	
Single Family Residential 878 Multi-Family Residential 28 Commercial 108 Industrial 18 Institutional 0	
Sewage generated by the District will be served by a : District Plant Regional Plant Sewage Treatment Plant Name: New Caney M.U.D. Sewer Plant	
NPDES/TPDES Permit No: WQ0012274001 TCEQ Permit No: RN - 10279837	
Rev. 6/2006	

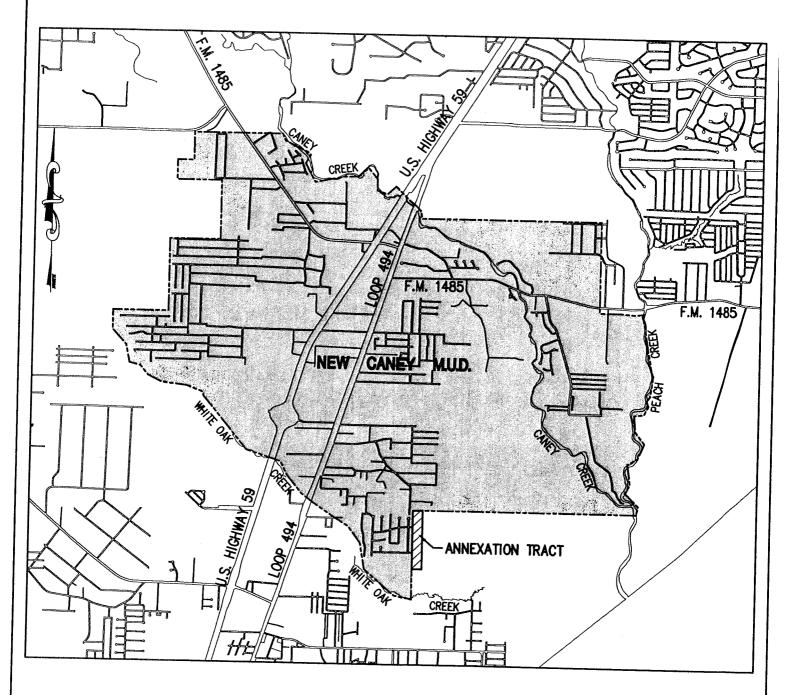


CITY OF HOUSTON



Department of Public Works and Engineering Water District Consent Application Form

Existing Capacity (MGD): 1.062	Ultimate Capacity (MGD): 2.0			
Size of treatment plant site: 9 square fee	t/acres.			
If the treatment plant is to serve the District o	nly, indicate the permitted capacity of the plant: _	MGD.		
If the treatment plant is to serve other District capacity of the plant. List all Districts served,	s or properties (i.e. regional), please indicate total or to be served, within the plant and their allotted	permitted capacities		
(If more than two Districts - attach additional	page):			
Total permitted capacity:	MGD of (Regional Plant).			
Name of District:	MGD Capacity Allocation			
or property owner(s)				
Name of District:	MGD Capacity Allocation			
Well Permit No: Existing Capacity:	f.U.D. Water Treatment Plant #3 – 21700 McCleskey Rd, New			
	Well(s): <u>3850</u>	GPM		
	Booster Pump(s): 7900	GPM		
	Tank(s): 1,763,000	МĠ		
Ultimate Capacity:	Well(s): 5,000	GPM		
	Booster Pump(s): 10,000	GPM		
•	Tank(s): 2,430,000	MG		
Cincoff City Diant City Diant #1?	cres/Plant#2-1 acre#Blant#3-1aggag			
	YESSA TAME T GOTSEPTUICAS TOASIE	re lecuacies.		
Comments or Additional Information:				
		•		
Rev. 6/2006	2			



NEW CANEY MUNICIPAL UTILITY DISTRICT VICINITY MAP

N.T.S.

255 R,V KEY MAP:

256 E,F,G,H,J,K,L,M,N,P,Q,R,S,T,U,V,X,Y,Z

257 J,K,L,N,P,Q,S,T,U,W,X,Y 296 C,D,G,H

297 A,B,C

GIMS MAP: 5673 A,B,D

5772 A,B,C,D 5773 A,B,C,D 5872 A 5873 A,C

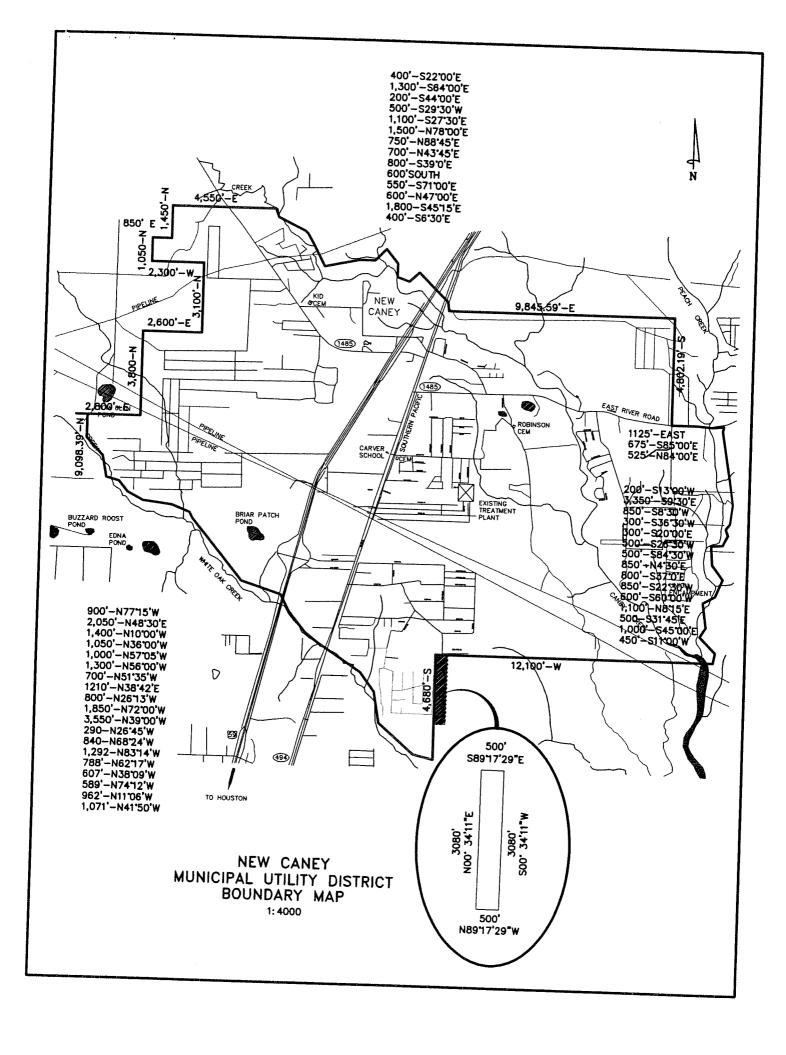
LA

Engineering & Surveying, Inc.
East Houston Office
11821 East Freeway, Suite 400
Houston, Texas 77029

Phone 713 450 1300
Fax 713 450 1385

JOB No. 208-0000 EXHIBIT No. XX

EXHIBIT--VICINITY MAP (1: 5000)



ΥO: Mayor via City Secretary

REQUEST FOR COUNCIL ACTION

X	

SUBJECT: An ordinance authorizing the Mayor to obtain additional supplies and services for the City's November 6, 2007 General Election, including any possible run-off election, and allocating funds for that purpose. Category # 1 of # # 2 lection					Agenda Item	
FROM (Department or other point of	origin):	Origination Date Agenda Date 10/11/07			ate	
Legal Department		OCT 1 7 2007			1 7 2007	
DIRECTOR'S SIGNATURE:		Council District affected:				
b / //		All				
For additional information contact: Larry Schenk Phone: 713.247.2770		Date and identification of prior authorizing Council action:				
RECOMMENDATION: (Summary) Adopt an ordinance authorizing the Mayor to procure additional supplies and services as needed in connection with the City's November 6, 2007 General Election and any run-off election and allocating funds for that purpose.						
Amount of Funding: \$150,000/\$150,000 (Supplemental A	Allocation) F & A Budge	t:				
SOURCE OF FUNDING:	[X] General Fund [] Grant	Fund	[]En	terprise Fu	nd .	
[] Other (Specify) Fund 1000				71.1.1.2.x		
SPECIFIC EXPLANATION: The proposed ordinance authorizes the Mayor to obtain miscellaneous supplies and services as needed for the City's November 6, 2007 General Election, and any run-off election, that are not covered under the City's election services agreements with Harris, Fort Bend, and Montgomery Counties or its translation contract with MasterWord Services. This may include the cost of posting and publishing required election notices, overtime for certain City personnel as needed, and miscellaneous services, supplies, and printing costs. The proposed ordinance allocates \$300,000 from the funds budgeted for election expenses.						
G:\GENERAL\YSC\ELEC07-Nov\RCA-Supply Ex	penditure Ordinance 2.wpd					
REQUIRED AUTHORIZATION F&A Director: Other Authorization: Other Authorization:						
		Julier	,			

TO: Mayor via City Secretary REQUEST FOR COUNCIL ACTION

SUBJECT: Approval and adoption of the City of Houston Regular Ordinance	r Speed Zone Category	Page Agenda 1 of 1 Item #27	
FROM (Department or other point of origin): Department of Public Works and Engineering	Origination Date	Agenda Date OCT 1 7 2007	
DIRECTOR'S SIGNATURE: Mulls Onto coops Michael S. Marcotte, P.E., DEE, Director	Council Districts at	fected:	
For additional information contact: Date and Identification		ion of prior authorizing	
Sam Acheson Phone: (713) 837-0545 Traffic and Transportation Division	Ordinance # 2007-0705 Dated June 13, 2007		
RECOMMENDATION: (Summary) Approve and adopt a new Reg	jular Speed Zone Ordinan	ce.	
Amount and Source of Funding: N/A		F&A Budget:	

SPECIFIC EXPLANATION:

Houston City Council adopts the City's Regular Speed Zone Ordinance on a periodic basis to establish the limits and directions for regular speed zones throughout the City. This ordinance was most recently adopted on June 13, 2007 (Ordinance #2007-705). Since that time the City has received requests from the Texas Department of Transportation requesting changes to the speed limits of certain streets and frontage roads. These requested changes are based on traffic studies that TXDOT conducted and are for streets and frontage roads over which TXDOT has control. Additionally, Westview Drive was recently widened from two to four lanes and a related traffic study by the Public Works Department indicated that the speed limit should be raised. Attached is a listing of those changes requested by TXDOT and the Public Works Department.

Table 1 lists new Regular Speed Zones which have been installed and/or changed following the completion of traffic studies.

Table 2 is a listing of all Regular Speed Zones and includes the above installations and /or changes.

It is recommended that City Council approve the Regular Speed Zones dated September 2007.

Attachments

xc: Marty Stein, Agenda Director Waynette Chan Gary Norman Raymond D. Chong David C. Worley,P.E.

F&A Director: Other			CUIC ID 20RXC17
Other	Authorization:	Other Authoriz Raymond D. C Traffic and Tra	mble of the second

TABLE 1 CITY OF HOUSTON DEPARTMENT OF PUBLIC WORKS AND ENGINEERING TRAFFIC ENGINEERING BRANCH REGULAR SPEED ZONES CHANGES

STREET: MAIN	ZONE LIMITS: 2798 FT EAST OF SOUTH POST OAK RD TO THE WEST CITY LIMIT	EXISTING SPEED 50MPH	PROPOSED SPEED 55MPH	<u>CMD:</u> C/D
MAIN STREET NORTH SERVICE RD	370 FT EAST OF WEST BELLFORT TO 740 FT WEST OF FARIS	NEW	40MPH	C/D
MAIN STREET NORTH SERVICE RD	950 FT EAST OF HIRAM CLARKE TO 1320 FT WEST OF HIRAM CLARKE	NEW	40MPH	C/D
MAIN STREET NORTH SERVICE RD	1511 FT EAST OF S POST OAK RD TO 2006 FT WEST OF S POST OAK RD	NEW	40MPH	C/D
MAIN STREET NORTH SERVICE RD	924 FT EAST OF FORT BEND TOLL RD(CHIMNEY ROCK) TO 845 FT WEST OF FORT BEND TOLL RD(CHIMNEY ROCK)	NEW	40MPH	C/D
MAIN STREET NORTH SERVICE RD	1002 FT EAST OF HILLCROFT TO 740 FT WEST OF HILLCROFT	NEW	40MPH	C/D
MAIN STREET NORTH SERVICE RD	740 FT EAST OIF FONDREN TO HARRIS/FORT BEND COUNTY LINE	NEW	40MPH	C/D
MAIN STREET SOUTH SERVICE RD	HARRIS/FORT BEND CIOUNTY LINE TO 740 FT EAST OF FONDREN RD	NEW	40MPH	C/D
MAIN STREET SOUTH SERVICE RD	740 FT WEST OF HILLCROFT TO 1002 FT EAST OF HILLCROFT	NEW	40MPH	C/D

TABLE 1 CITY OF HOUSTON DEPARTMENT OF PUBLIC WORKS AND ENGINEERING TRAFFIC ENGINEERING BRANCH REGULAR SPEED ZONES CHANGES

STREET:	ZONE LIMITS:	EXISTING SPEED	PROPOSED SPEED	CMD:
MAIN STREET SOUTH SERVICE RD	845 FT WEST OF FORT BEND TOLL ROAD(CHIMNEY ROCK) TO 924 FT EAST OF FORT BEND TOLL ROAD(CHIMNEY	NEW	40MPH	C/D
MAIN STREET SOUTH SERVICE RD	2006 FT WEST OF S POST OAK RD TO 151 FT EAST OF S POST OAK RD	1 NEW	40MPH	C/D
MAIN STREET SOUTH SERVICE RD	1320 FT WEST OF HIRAM CLARKE TO 950 FT EAST OF HIRAM CLARKE	NEW	40МРН	C/D
MAIN STREET SOUTH SERVICE RD	740 FT WEST OF FARIS TO 370 FT EAST OF WEST BELLFORT	NEW	40MPH	C/D
SOUTH SAM HOUSTON PKWY WEST,NORTH SERVICE RD	SOUTHWEST FREEWAY TO RICEVILLE SCHOOL RD	50МРН	45MPH	С
SOUTH SAM HOUSTON PKWY WEST,SOUTH SERVICE RD	SOUTHWEST FREEWAY TO RICEVILLE SCHOOL RD	50МРН	45MPH	С
WEST SAM HOUSTON PKWY SOUTH EAST SERVICE RD	SOUTHWEST FREEWAY TO 317 FT SOUTH OF BRIAR FOREST	50МРН	45MPH	G
WEST SAM HOUSTON PKWYSOUTH,WEST SERVICE RD	317 FT SOUTH OF BRIAR FOREST TO CENTERLINE OF SOUTHWEST FREEWAY	50MPH	45MPH	G
WESTVIEW DR	CONRAD SAUER TO SHADOWDALE	30МРН	35MPH	A

Page No 3

26-Sep-07

TABLE 1

CITY OF HOUSTON

DEPARTMENT OF PUBLIC WORKS AND ENGINEERING TRAFFIC ENGINEERING BRANCH REGULAR SPEED ZONES CHANGES

STREET:ZONE LIMITS:EXISTING
SPEEDPROPOSED
SPEEDCMD:WEST VIEW DRWEST SAM HOUSTON PARKWAY SOUTH
WEST SERVICE ROAD TO BRITTMORE30MPH35MPHA

REQUEST FOR COUNCIL ACTION TABLE 2 F.Y.I TO: Mayor via City Secretary SUBJECT: Approval and adoption of the City of Houston Regular Speed Zone Category Page Agenda Ordinance 1 of 1 FROM (Department or other point of origin): **Origination Date Agenda Date** Department of Public Works and Engineering OCT 1 7 2007 D DIRECTOR'S SIGNATURE: Muhils Ontowood **Council Districts affected:** Michael S. Marcotte, P.E., DEE, Director All Districts For additional information contact: Date and Identification of prior authorizing Council Action: Sam Acheson Phone: (713) 837-0545 Ordinance # 2007-0705 Traffic and Transportation Division Dated June 13, 2007 **RECOMMENDATION:** (Summary) Approve and adopt a new Regular Speed Zone Ordinance. Amount and Source of Funding: N/A F&A Budget:

SPECIFIC EXPLANATION:

Houston City Council adopts the City's Regular Speed Zone Ordinance on a periodic basis to establish the limits and directions for regular speed zones throughout the City. This ordinance was most recently adopted on June 13, 2007 (Ordinance #2007-705). Since that time the City has received requests from the Texas Department of Transportation requesting changes to the speed limits of certain streets and frontage roads. These requested changes are based on traffic studies that TXDOT conducted and are for streets and frontage roads over which TXDOT has control. Additionally, Westview Drive was recently widened from two to four lanes and a related traffic study by the Public Works Department indicated that the speed limit should be raised. Attached is a listing of those changes requested by TXDOT and the Public Works Department.

Table 1 lists new Regular Speed Zones which have been installed and/or changed following the completion of traffic studies.

Table 2 is a listing of all Regular Speed Zones and includes the above installations and /or changes.

It is recommended that City Council approve the Regular Speed Zones dated September 2007.

Attachments

xc: Marty Stein, Agenda Director Waynette Chan Gary Norman Raymond D. Chong David C. Worley, P.E.

	REQUIRED AL	THORIZATION	CUIC ID 20RXC17
F&A Director:	Other Authorization:	Other Authori Raymond D. Traffic and Tr	nolly

Page No 1 26-Sep-07

TABLE 2 CITY OF HOUSTON

DEPARTMENT OF PUBLIC WORKS AND ENGINEERING

TRAFFIC ENGINEERING BRANCH

STREET:	ZONE LIMITS:	DIR:	SPEED:
SECTION 1A	CITY MAXIMUM SPEEDS		
AIRLINE DRIVE	FROM THE CENTERLINE OF N. MAIN TO THE CENTERLINE OF E. CANINO	N&S	35
AIRLINE DRIVE	FROM THE CENTERLINE OF WEST RD TO THE CENTERLINE OF ALDINE BENDER	N&S	35
AIRPORT BLVD	FROM THE CENTERLINE OF THE SOUTH FREEWAY TO THE CENTERLINE OF ALMEDA RD.	E&W	45
AIRPORT BLVD	FROM A POINT 500 FT EAST OF THE CENTERLINE OF THE GULF FWY TO THE CENTERLINE OF MARTIN LUTHER KING	E&W	40
AIRPORT BOULEVARD	FROM THE CENTERLINE OF MARTIN LUTHER KING TO THE SOUTH FWY	E&W	35
ALABONSON	FROM THE CENTERLINE OF W. LITTLE YORK TO THE NORTH CITY LIMITS	N&S	35
ALDINE BENDER ROAD	FROM THE CENTERLINE OF THE NORTH FWY TO THE CENTERLINE OF WEST HARDY	E&W	45
ALDINE BENDER ROAD	FROM THE WEST PROPERTY LINE OF JOHN F. KENNEDY BLVD TO A POINT 350 FT WEST OF THE WEST PROPERTY LINE OF VICKERY DR	E&W	45
ALDINE-WESTFIELD	FROM THE CENTERLINE OF GREENS BAYOU TO THE CENTERLINE OF JENSEN DR	N&S	35
ALDINE-WESTFIELD	FROM THE CENTERLINE OF GREENS RD TO THE CENTERLINE OF GREENS BAYOU	N&S	45

Page No 2 26-Sep-07

TABLE 2

CITY OF HOUSTON

DEPARTMENT OF PUBLIC WORKS AND ENGINEERING

TRAFFIC ENGINEERING BRANCH

STREET:	ZONE LIMITS:	DIR:	SPEED:
ALIEF CLODINE	FROM THE EAST PROPERTY LINE OF BUGLE TO A POINT 600 FT WEST OF SYNOTT	E&W	35
ALLEN GENOA	FROM THE CENTERLINE OF THE LAPORTE FWY TO THE CENTERLINE OF SOUTHMORE	N&S	45
ALLEN GENOA	FROM A POINT 2000 FT SOUTH OF HERNANDEZ TO THE CENTERLINE OF GENOA-RED BLUFF RD	N&S	35
ALLEN PARKWAY	EXCLUDING FROM DESIGNATION AND DE-TERMINATION HEREBY MADE THE SERVICE RD RUNNING ALONG THE SOUTH SIDE OF ALLEN PKWY BETWEEN WAUGH DR AND HEINER ST		
ALLEN PARKWAY	FROM THE CENTERLINE OF S. SHEPHERD TO THE CENTERLINE OF THE NORTH FREEWAY	E&W	40
ALLEN PARKWAY	FROM THE CENTERLINE OF THE NORTH FREEWAY TO THE CENTERLINE OF BAGBY	E&W	35
ALLENDALE ROAD	FROM THE CENTERLINE OF GALVESTON RD TO THE CENTERLINE OF ALLEN GENOA	E&W	35
ALLISON ROAD	FROM THE CENTERLINE OF MYKAWA TO THE CENTERLINE OF ALMEDA GENOA RD	E&W	35
ALLUM	FROM THE CENTERLINE OF S. POST OAK RD TO THE CENTERLINE OF HIRAM CLARKE	E&W	40
ALMEDA GENOA	FROM THE CENTERLINE OF THE GULF FWY TO THE CENTERLINE OF TELEPHONE	E&W	40

Page No 3 26-Sep-07

TABLE 2

CITY OF HOUSTON

DEPARTMENT OF PUBLIC WORKS AND ENGINEERING TRAFFIC ENGINEERING BRANCH

STREET:	REGULAR SPEED ZONES ZONE LIMITS:	DIR:	SPEED:
ALMEDA GENOA	FROM THE CENTERLINE OF TELEPHONE TO THE CENTERLINE OF ALMEDA RD	E&W	45
ALMEDA GENOA	FROM THE CENTERLINE OF N. BROADWAY TO THE CENTERLINE OF GALVESTON RD	E&W	35
ALMEDA ROAD	FROM THE CENTERLINE OF CAMDEN TO THE CENTERLINE OF OLD SPANISH TRAIL	N&S	40
ALMEDA ROAD	FROM THE CENTERLINE OF OLD SPANISH TRAIL TO THE CENTERLINE OF HOLLY HALL	N&S	45
ALMEDA ROAD	FROM THE CENTERLINE OF CLOVER LN TO THE SOUTH CITY LIMIT	N&S	45
ALMEDA SCHOOL ROAD	FROM THE SOUTH CITY LIMIT TO THE CENTERLINE OF ALMEDA GENOA RD	N&S	35
ALTOONA	FROM THE CENTERLINE OF LIBERTY RD TO THE CENTERLINE OF TIFFIN	N&S	35
ANDERSON ROAD	FROM THE CENTERLINE OF CAMPDEN HILL RD TO THE CENTERLINE OF HIRAM CLARKE	E&W	35
ANDERSON ROAD	FROM THE CENTERLINE OF S. POST OAK TO THE CENTERLINE OF CAMPDEN HILL RD	E&W	40
ANTOINE	FROM THE CENTERLINE OF W. LITTLE YORK TO THE CENTERLINE OF MEMORIAL DR	N&S	35

Page No 4 26-Sep-07

TABLE 2 CITY OF HOUSTON

DEPARTMENT OF PUBLIC WORKS AND ENGINEERING

TRAFFIC ENGINEERING BRANCH

STREET:	ZONE LIMITS:	DIR:	SPEED:
AQUEDUCT ROAD	FROM THE CENTERLINE OF GARRETT RD TO THE CENTERLINE OF NORTH LAKE HOUSTON PKWY	N&S	35
KATY FWY, NORTH SERVICE RD	FROM THE EAST CITY LIMITS OF SPRING VALLEY VILLAGE TO THE CENTERLINE OF N. POST OAK RD	W	45
ASTORIA BOULEVARD	FROM THE CENTERLINE OF BEAMER TO A POINT 250 FT WEST OF BINGHAMPTON	E&W	35
ATASCOCITA ROAD	FROM A POINT 550 FT EAST OF ATASCOCITA SHORES DR TO A POINT 300 FT EAST OF GRAY FOX	E&W	55
ATTWATER	FROM THE CENTERLINE OF EAST HOUSTON TO THE CENTERLINE OF MESA RD	E&W	45
BARKER CYPRESS ROAD	FROM THE CITY LIMITS JUST NORTH OF THE KATY FWY TO A POINT 1192 FT NORTH OF SAUMS RD	N&S	40
BARKER CYPRESS ROAD	FROM A POINT 1490 FT SOUTH OF THE SOUTH SIDE OF THE KATY FWY TO A POINT 900 FT SOUTH OF THE SOUTH SIDE OF THE KATY FWY	N&S	35
BAUMAN ROAD	FROM THE CENTERLINE OF RITTENHOUSE RD TO THE CENTERLINE OF TIDWELL RD	N&S	35
BAY AREA BOULEVARD	FROM THE CENTERLINE OF GALVESTON RD TO THE CENTERLINE OF RESEDA DRIVE	N&S	35
BAY AREA BOULEVARD	FROM THE CENTERLINE OF RESEDA DRIVE TO THE CENTERLINE OF MIDDLEBROOK	N&S	40

Page No 5 26-Sep-07

TABLE 2

CITY OF HOUSTON

DEPARTMENT OF PUBLIC WORKS AND ENGINEERING

TRAFFIC ENGINEERING BRANCH

STREET:	ZONE LIMITS:	DIR:	SPEED:
BEAMER ROAD	FROM THE CENTERLINE OF HALL RD TO THE CENTERLINE OF SAGEDOWNE	E&W	35
BEAMER ROAD	FROM THE CENTERLINE OF FUQUA TO THE CENTERLINE OF KIRKFAIR	N&S	35
BEAUMONT ROAD	FROM THE CENTERLINE OF N MCCARTY TO GREENS BAYOU	E&W	55
BEECHNUT	FROM THE CENTERLINE OF THE RR TRACKS IN THE 4200 BLOCK OF BEECHNUT 1320 FT EAST OF NEW CASTLE TO A POINT 1300 FT WEST OF DAIRY ASHFORD	E&W	35
BELLAIRE BOULEVARD	FROM THE CENTER LINE OF CHIMNEY ROCK TO A POINT 420 FT EAST OF PUERTA VISTA	E&W	35
BELLFORT AVENUE	FROM THE CENTERLINE OF THE SOUTH FWY TO THE CENTERLINE OF THE GULF FWY	E&W	35
BENDER RD	FROM THE CENTERLINE OF LEE RD TO THE EASTEX FWY WEST SERVICE RD	E&W	35
BENDER RD	FROM THE EASTEX FWY EAST SERVICE RD TO THE CENTERLINE OF OLD HUMBLE RD	E&W	35
BENNINGTON	FROM THE CENTERLINE OF HOMESTEAD TO A POINT 300 FT EAST OF HOFFMAN	W	40
BENNINGTON	FROM A POINT 400 FT EAST OF HOFFMAN TO THE CENTERLINE OF HOMESTEAD	E	40

Page No 6 26-Sep-07

TABLE 2

CITY OF HOUSTON

DEPARTMENT OF PUBLIC WORKS AND ENGINEERING TRAFFIC ENGINEERING BRANCH

	REGULAR SPEED ZONES		
STREET:	ZONE LIMITS:	<u>DIR:</u>	<u>SPEED:</u>
BERRY RD	FROM THE CENTERLINE OF AIRLINE TO THE CENTERLINE OF JENSEN	E&W	35
BINGLE RD	FROM THE CENTERLINE OF SPRING BRANCH CREEK TO THE CENTERLINE OF HEMPSTEAD RD.	N&S	35
BINGLE RD	FROM THE CENTERLINE OF HEMPSTEAD RD. TO THE CENTERLINE OF W. LITTLE YORK	N&S	40
BIRNAMWOOD	FROM THE CENTERLINE OF FARRELL TO THE CENTERLINE OF FM 1960 EAST	N&S	40
BISSONNET	FROM THE CENTERLINE OF RENWICK TO THE CENTERLINE OF OLD RICHMOND RD	E&W	35
BISSONNET	FROM THE CENTERLINE OF KIRBY TO THE CENTER LINE OF ACADEMY	E&W	35
BISSONNET	FROM THE CENTERLINE OF MAPLERIDGE TO THE CENTERLINE OF ALDER	E&W	35
BLACKHAWK	FROM THE CENTERLINE OF ALMEDA GENOA RD TO THE CENTERLINE OF FUQUA	N&S	40
BLALOCK	FROM THE CENTERLINE OF CLAY RD TO THE CENTERLINE OF HEMPSTEAD RD	N&S	40
BLALOCK	FROM THE CENTERLINE OF OLD KATY RD TO THE CENTERLINE OF CLAY RD	N&S	35

Page No 7 26-Sep-07

TABLE 2

CITY OF HOUSTON

DEPARTMENT OF PUBLIC WORKS AND ENGINEERING

TRAFFIC ENGINEERING BRANCH

	REGULAR SPEED ZONES		
STREET:	ZONE LIMITS:	DIR:	SPEED:
BLODGETT	FROM THE CENTERLINE OF SCOTT TO THE CENTERLINE OF DELANO	E&W	35
BLUE RIDGE	FROM THE CENTERLINE OF MCHARD TO A POINT 400 FT SOUTH OF ROCKERGATE	N&S	35
BOONE RD	FROM THE CENTERLINE OF BELLAIRE BLVD TO THE CENTERLINE OF BISSONNET	N&S	35
BRAESWOOD	FROM THE CENTERLINE OF FANNIN TO THE CENTERLINE OF N. MACGREGOR DR	E&W	35
BREEN	FROM THE CENTERLINE OF N. HOUSTON ROSSLYN TO THE CENTERLINE OF THE RAILROAD TRACKS IN THE 7300 BLOCK OF BREEN 630 FT WEST OF GALAYDA	E&W	35
BRIAR FOREST DR	FROM THE CENTER LINE OF STATE HIGHWAY 6 TO THE CENTERLINE OF MEMORIAL DRIVE	E&W	35
BRIARPARK	FROM THE CENTERLINE OF WESTHEIMER TO THE CENTERLINE OF WESTPARK	N&S	35
BRITTMOORE	FROM THE CENTERLINE OF OLD KATY RD TO THE CENTERLINE OF HAMMERLY	N&S	40
BRITTMOORE	FROM THE CENTERLINE OF HAMMERLY TO A POINT 360 FT NORTH OF TIDEWATER (THE NORTHERN CITY LIMITS)	N&S	45
BROADWAY	FROM THE CENTERLINE OF HOCKLEY TO THE CENTERLINE OF AIRPORT BLVD	N&S	35

Page No 8 26-Sep-07

TABLE 2

CITY OF HOUSTON

DEPARTMENT OF PUBLIC WORKS AND ENGINEERING

TRAFFIC ENGINEERING BRANCH

STREET:	ZONE LIMITS:	<u>DIR:</u>	SPEED:
BROYLES	FROM THE CENTERLINE OF TIFFIN TO THE CENTERLINE OF CRANE	N&S	35
BUFFALO SPEEDWAY	FROM THE CENTERLINE OF W. HOLCOMBE TO THE CENTERLINE OF W. BELLFORT	N&S	35
BUFFALO SPEEDWAY	FROM THE CENTERLINE OF WESTHEIMER TO THE CENTERLINE OF BISSONNET	N&S	35
BUFFALO SPEEDWAY	FROM THE CENTERLINE OF W. FUQUA TO THE CENTERLINE OF W. OREM	N&S	35
CALHOUN	FROM THE CENTERLINE OF GRIGGS TO A POINT 2656 FT NORTH OF WHEELER	N&S	35
CAMPBELL RD	FROM THE CENTERLINE OF CLAY RD TO THE CENTERLINE OF HEMPSTEAD RD	N&S	35
CAVALCADE	FROM THE CENTERLINE OF THE NORTH FWY TO THE CENTERLINE OF HOMESTEAD	E&W	35
CHIMNEY ROCK	FROM THE CENTERLINE OF WESTHEIMER TO THE CENTERLINE OF EVERGREEN	N&S	35
CHIMNEY ROCK	FROM THE CENTERLINE OF MEMORIAL DR TO THE CENTERLINE OF SPRING BRANCH CREEK	N&S	35
CHIMNEY ROCK	FROM THE CENTERLINE OF MAPLE TO THE CENTERLINE OF MAIN	N&S	35

Page No 9 26-Sep-07

TABLE 2

CITY OF HOUSTON

DEPARTMENT OF PUBLIC WORKS AND ENGINEERING

TRAFFIC ENGINEERING BRANCH

STREET:	ZONE LIMITS:	DIR:	SPEED:
CLAY RD	FROM A POINT 1800 FT WEST OF BRITTMOORE TO THE CENTERLINE OF HEMPSTEAD RD	E&W	40
CLAY RD	FROM A POINT 1800 FT WEST OF BRITTMOORE TO THE CENTERLINE OF HICKORY DOWNS	E&W	45
CLEAR LAKE CITY BLVD	FROM THE CENTERLINE OF GALVESTON RD TO THE CENTERLINE OF SPACE CENTER BLVD	E&W	45
CLEAR LAKE CITY BLVD	FROM THE CENTERLINE OF EL DORADO TO THE CENTERLINE OF MIDDLEBROOK	E&W	35
CLEAR LAKE CITY BLVD	FROM THE CENTERLINE OF SPACE CENTER BLVD TO THE CENTERLINE OF EL DORADO	E&W	40
CLEAR LAKE CITY BLVD	FROM THE CENTERLINE OF GALVESTON RD TO THE CENTERLINE OF THE GULF FWY	E&W	50
CLEARWOOD	FROM THE CENTERLINE OF THE GULF FWY WEST SERVICE RD TO THE CENTERLINE OF ALMEDA GENOA RD	N&S	40
CLINTON DR	FROM THE CENTERLINE OF JENSEN DR TO THE CENTERLINE OF STAFF SGT. MACARIO GARCIA	E&W	35
CLINTON DR	FROM A POINT 300 FT EAST OF THE CENTERLINE OF ENTRANCE TO PORT OF HOUSTON GATE 8 TO A POINT 280 FT WEST OF THE PORT OF HOUSTON ELEVATOR GATE	E&W	40
CLINTON DR	FROM A POINT 280 FT WEST OF THE PORT OF HOUSTON ELEVATOR GATE TO THE EAST CITY LIMIT OF HOUSTON	E&W	45

Page No 10 26-Sep-07

TABLE 2

CITY OF HOUSTON

DEPARTMENT OF PUBLIC WORKS AND ENGINEERING TRAFFIC ENGINEERING BRANCH

REGULAR SPEED ZONES				
STREET:	ZONE LIMITS:	<u>DIR:</u>	SPEED:	
CLUB CREEK	FROM THE CENTERLINE OF COUNTRY CREEK TO THE CENTERLINE OF THE SOUTHWEST FWY WEST SERVICE RD	E&W	35	
COLLINGSWORTH	FROM THE CENTERLINE OF THE EASTEX FWY TO THE CENTERLINE OF LOCKWOOD	E&W	35	
CONKLIN	FROM THE CENTERLINE OF EAST SAM HOUSTON PKWY SOUTH TO THE CENTERLINE OF GALVESTON RD	E&W	45	
CONRAD SAUER	FROM THE CENTERLINE OF OLD KATY RD TO THE CENTERLINE OF LONG POINT RD	N&S	35	
COOK RD	FROM THE CENTERLINE OF BISSONNET TO THE CENTERLINE OF ALIEF CLODINE RD	N&S	35	
COURT RD	FROM THE CENTERLINE OF S. POST OAK RD TO THE CENTERLINE OF CHIMNEY ROCK	E&W	35	
CROSSTIMBERS	FROM THE CENTERLINE OF YALE STREET TO THE CENTERLINE OF FULTON	E&W	35	
CULLEN	FROM THE CENTERLINE OF POLK TO THE CENTERLINE OF N. MACGREGOR WAY	N&S	35	
CULLEN	FROM THE CENTERLINE OF OLD SPANISH TRAIL TO THE CENTERLINE OF E OREM	N&S	40	
CULLEN	FROM THE CENTERLINE OF E OREM TO THE CENTERLINE OF FUQUA	N&S	45	

Page No 11 26-Sep-07

TABLE 2

CITY OF HOUSTON

DEPARTMENT OF PUBLIC WORKS AND ENGINEERING

TRAFFIC ENGINEERING BRANCH

STREET:	REGULAR SPEED ZONES	DIR:	SPEED:
	ZONE LIMITS:		SPEED:
DACOMA	FROM THE CENTERLINE OF HEMPSTEAD ROAD TO THE CENTERLINE OF THE NORTHWEST FWY	E&W	35
DAIRY ASHFORD	FROM THE CENTERLINE OF THE KATY FWY TO THE CENTERLINE OF THE BUFFALO BAYOU	N&S	35
N. DAIRY ASHFORD	FROM THE CENTERLINE OF THE KATY FWY TO THE CENTERLINE OF N. ELDRIDGE PKWY	E&W	35
DIXIE DR	FROM THE CENTERLINE OF MYKAWA TO THE CENTERLINE OF CHAFFIN	E&W	35
DIXIE DR	FROM THE CENTERLINE OF ALMEDA TO THE CENTERLINE OF TIERWESTER	E&W	30
DIXIE FARM RD	FROM THE CENTERLINE OF BEAMER RD TO THE CENTERLINE OF THE GULF FWY WEST SERVICE RD	E&W	50
DURHAM	FROM THE CENTERLINE OF WHITE OAK BAYOU TO DICKSON TO	S	35
E. ALMEDA	FROM THE CENTERLINE OF ALMEDA RD TO THE CENTERLINE OF RICK	N&S	35
E. CROSSTIMBERS	FROM THE CENTERLINE OF FULTON TO THE CENTERLINE OF THE EASTEX FWY WEST SERVICE RD	E&W	35
E. EDGEBROOK	FROM THE CENTERLINE OF S. SHAVER TO THE CENTERLINE OF GALVESTON RD	E&W	35

Page No 12 26-Sep-07

TABLE 2

CITY OF HOUSTON

DEPARTMENT OF PUBLIC WORKS AND ENGINEERING

TRAFFIC ENGINEERING BRANCH

REGULAR SPEED ZONES					
STREET:	ZONE LIMITS:	DIR:	SPEED:		
E. HARDY	FROM THE CENTERLINE OF E. CROSSTIMBERS TO THE CENTERLINE OF HALLS BAYOU	N	40		
E. HOUSTON RD	FROM THE CENTERLINE OF LIBERTY RD TO A POINT 300 FT SOUTH OF DOCKAL	N&S	40		
E. HOUSTON RD	FROM A POINT 300 FT SOUTH OF DOCKAL TO THE CENTERLINE OF MESA	N&S	35		
E. LAKE HOUSTON PKWY	FROM THE CENTERLINE OF FIR RIDGE TO THE CENTERLINE OF SMITH RD	N&S	35		
E. LITTLE YORK	FROM THE CENTERLINE OF NORTHLINE TO THE CENTERLINE OF AIRLINE	E&W	35		
E. LOCKWOOD	FROM THE CENTERLINE OF LOCKWOOD TO THE CENTERLINE OF LIBERTY RD	N&S	35		
E. NAVIGATION BLVD	FROM THE CENTERLINE OF HARRISBURG TO THE CENTERLINE OF 77TH STREET	N&S	35		
E. OREM DR.	FROM THE CENTERLINE OF MYKAWA RD TO THE CENTERLINE OF MARTIN LUTHER KING BLVD.	E&W	40		
E. OREM DR.	FROM THE CENTERLINE OF MARTIN LUTHER KING BLVD TO THE CENTERLINE OF CULLEN BLVD.	E&W	35		
E. PARKER	FROM THE CENTERLINE OF THE NORTH FREEWAY EAST SERVICE ROAD TO THE CENTERLINE OF AIRLINE DRIVE	E&W	35		

Page No 13 26-Sep-07

TABLE 2

CITY OF HOUSTON

DEPARTMENT OF PUBLIC WORKS AND ENGINEERING

TRAFFIC ENGINEERING BRANCH

REGULAR SPEED ZONES				
STREET:	ZONE LIMITS:	<u>DIR:</u>	SPEED:	
E. RICHEY	FROM THE CENTERLINE OF FM 1960 EAST TO THE CENTERLINE OF ALDINE WESTFIELD	N&S	40	
E. T C JESTER	FROM THE CENTERLINE OF ELLA TO THE CENTERLINE OF JUDIWAY	N&S	40	
E. T C JESTER	FROM THE CENTERLINE OF ELLA BLVD TO THE CENTERLINE OF TIMBERGROVE	N&S	35	
E. TIDWELL RD	FROM THE CENTERLINE OF AIRLINE TO THE CENTERLINE OF LITTLE WHITE OAK BAYOU	E&W	35	
EAST FWY, NORTH SERVICE RD	FROM THE EAST CITY LIMIT TO THE CENTERLINE OF OATES	W	40	
EAST FWY, NORTH SERVICE RD	FROM THE CENTERLINE OF GELLHORN TO THE CENTERLINE OF WOOLWORTH	W	40	
EAST FWY, NORTH SERVICE RD	FROM THE CENTERLINE OF LOCKWOOD TO THE CENTERLINE OF MEADOW	W	35	
EAST FWY, SOUTH SERVICE RD	FROM THE CENTERLINE OF JENSEN TO THE CENTERLINE OF LOCKWOOD	E	35	
EAST FWY, SOUTH SERVICE RD	FROM THE CENTERLINE OF KRESS TO THE CENTERLINE OF GELLHORN	E	40	
EAST FWY, SOUTH SERVICE RD	FROM THE CENTERLINE OF THE EAST LOOP NORTH , EAST SERVICE RD TO THE EAST CITY LIMIT	Е	40	

Page No 14 26-Sep-07

TABLE 2 CITY OF HOUSTON

DEPARTMENT OF PUBLIC WORKS AND ENGINEERING

TRAFFIC ENGINEERING BRANCH

STREET:	ZONE LIMITS:	DIR:	SPEED:
EAST LOOP NORTH, EAST SERVICE RD	FROM THE CENTERLINE OF MARKET TO THE CENTERLINE OF THE EAST FWY SOUTH SERVICE RD	N	45
EAST LOOP NORTH, WEST SERVICE RD	FROM THE CENTERLINE OF MARKET TO THE CENTERLINE OF THE EAST FWY SOUTH SERVICE RD	S	45
EAST SAM HOUSTON PKWY SOUTH, EAST SERVICE RD	FROM THE CENTERLINE OF THE GULF FWY TO THE CENTERLINE OF GENOA RED BLUFF	N	45
EAST SAM HOUSTON PKWY SOUTH, WEST SERVICE RD	FROM THE CENTERLINE OF GENOA RED BLUFF TO THE CENTERLINE OF THE GULF FWY	S	45
EASTEX FWY,EAST SERVICE ROAD	FROM THE CENTERLINE OF THE SAN JACINTO RIVER BRIDGE TO THE MONTGOMERY/HARRIS COUNTY LINE	N	40
EASTEX FWY,EAST SERVICE ROAD	FROM THE MONTGOMERY/HARRIS COUNTY LINE TO THE CENTERLINE OF NORTHPARK DR	N	55
EASTEX FWY, EAST SERVICE RD	FROM THE REINHART BAYOU (16500 EASTEX FWY) TO THE CENTERLINE OF ALDINE BENDER	N	50
EASTEX FWY, EAST SERVICE RD	FROM THE CENTERLINE OF PARKER RD TO THE CENTERLINE OF KELLEY STREET	N	45
EASTEX FWY, EAST SERVICE RD	FROM THE CENTERLINE OF THE NORTH LOOP EAST, SOUTH SERVICE RD TO THE CENTERLINE OF LEE STREET	N	40
EASTEX FWY,WEST SERVICE ROAD	FROM THE MONTGOMERY/HARRIS COUNTY LINE TO THE CENTERLINE OF THE SAN JACINTO RIVER BRIDGE	S	40

Page No 15 26-Sep-07

TABLE 2 CITY OF HOUSTON

DEPARTMENT OF PUBLIC WORKS AND ENGINEERING

TRAFFIC ENGINEERING BRANCH

STREET:	ZONE LIMITS:	DIR:	SPEED:
EASTEX FWY, WEST SERVICE ROAD	FROM THE CENTERLINE OF NORTHPARK DR TO THE MONTGOMERY/HARRIS COUNTY LINE	S	55
EASTEX FWY, WEST SERVICE RD	FROM THE CENTERLINE OF CAVALCADE TO THE CENTERLINE OF LIBERTY	S	40
EASTEX FWY, WEST SERVICE RD	FROM THE CENTERLINE OF PARKER TO THE CENTERLINE OF KELLEY STREET	S	50
EASTEX FWY, WEST SERVICE RD	FROM THE CENTERLINE OF WILL CLAYTON PKWY TO THE CENTERLINE OF ALDINE BENDER	S	50
EASTEX FWY, HOV LANE (SOUTHBOUND)	FROM A POINT 1750 FT SOUTH OF WILL CLAYTON PKWY TO HOUSTON CITY LIMITS AT ALDINE BENDER	S	65
EASTEX FWY, HOV LANE (SOUTHBOUND)	FROM THE HOUSTON CITY LIMITS AT LANGLEY TO A POINT 3530 FT NORTH OF TIDWELL	S	65
EASTEX FWY, HOV LANE (SOUTHBOUND)	FROM A POINT 3530 FT NORTH OF TIDWELL TO A POINT 1571 FT SOUTH OF TIDWELL	S	45
EASTEX FWY, HOV LANE (SOUTHBOUND)	FROM A POINT 1571 FT SOUTH OF TIDWELL TO A POINT 9350 FT SOUTH OF KELLEY STREET	S	65
EASTEX FWY, HOV LANE (NORTHBOUND)	FROM A POINT 9350 FT SOUTH OF KELLEY STREET TO A POINT 1571 FT SOUTH OF TIDWELL	N	65
EASTEX FWY, HOV LANE (NORTHBOUND)	FROM A POINT 1571 FT SOUTH OF TIDWELL TO A POINT 3530 FT NORTH OF TIDWELL	N	45

Page No 16 26-Sep-07

TABLE 2 CITY OF HOUSTON

DEPARTMENT OF PUBLIC WORKS AND ENGINEERING

TRAFFIC ENGINEERING BRANCH

STREET:	ZONE LIMITS:	DIR:	SPEED:
EASTEX FWY, HOV LANE (NORTHBOUND)	FROM A POINT 3530 FT NORTH OF TIDWELL TO HOUSTON CITY LIMITS AT LANGLEY	N	65
EASTEX FWY, HOV LANE (NORTHBOUND)	FROM THE HOUSTON CITY LIMITS AT ALDINE BENDER TO A POINT 1750 FT SOUTH OF WILL CLAYTON PKWY	N	65
EASTEX FWY, HOV LANE (NORTHBOUND)	FROM A POINT 1750 FT SOUTH OF WILL CLAYTON PKWY TO THE CENTERLINE OF MCKAY STREET	N	45
EASTHAVEN	FROM THE CENTERLINE OF WINKLER TO THE GULF FRWY EAST SERVICE RD	N&S	35
EDGEBROOK	FROM THE CENTERLINE OF THE GULF FWY TO THE CENTERLINE OF GALVESTON RD	E&W	35
EL CAMINO REAL	FROM THE CENTERLINE OF GEMINI TO THE CENTERLINE OF EL DORADO BLVD	N&S	35
EL CAMINO REAL	FROM THE CENTERLINE OF EL DORADO BLVD TO THE CENTERLINE OF CLEAR LAKE CITY BLVD	N&S	40
EL DORADO BLVD	FROM THE CENTERLINE OF GULF FWY EAST SERVICE RD TO THE CENTERLINE OF GALVESTON RD	E&W	40
EL DORADO BLVD	FROM THE CENTERLINE OF GALVESTON RD TO THE CENTERLINE OF CLEAR LAKE CITY BLVD	E&W	35
ELDRIDGE PARKWAY	FROM A POINT 60 FEET NORTH OF THE CENTERLINE OF WESTHEIMER ROAD TO THE CENTERLINE OF BUFFALO BAYOU	N & S	35

Page No 17 26-Sep-07

TABLE 2

CITY OF HOUSTON

DEPARTMENT OF PUBLIC WORKS AND ENGINEERING

TRAFFIC ENGINEERING BRANCH

STREET:	ZONE LIMITS:	DIR:	SPEED:
ELDRIDGE PARKWAY	FROM THE CENTERLINE OF CRICKET WOOD TO THE CENTERLINE OF ALIEF CLODINE	N&S	35
ELGIN	FROM THE CENTERLINE OF CULLEN TO THE CENTERLINE OF SOUTH FWY	E&W	35
ELLA BLVD	FROM THE CENTERLINE OF W. 11TH TO THE CENTERLINE OF CREEKMONT	N&S	35
ELLA BLVD	FROM THE CENTER LINE OF GEARS RD TO THE CENTER LINE OF NORTH SAM HOUSTON PKWY WEST, SOUTH SERVICE RD	N&S	35
ELLA BLVD	FROM THE CENTERLINE OF RUSHCREEK TO A POINT 1000 FT NORTH OF RANKIN RD	N&S	40
ELYSIAN ST	FROM THE CENTERLINE OF MOP ST TO THE CENTERLINE OF THE NORTH LOOP EAST	N	35
ELYSIAN ST	FROM THE CENTERLINE OF BROOKS ST TO THE CENTERLINE OF MOP ST	N&S	35
EMNORA	FROM THE CENTERLINE OF CAMPBELL RD TO THE CENTERLINE OF HOLLISTER	E&W	35
ENCLAVE PKWY	FROM THE CENTERLINE OF ELDRIDGE PKWY TO THE CENTERLINE OF BRIAR FOREST DR	N&S	35
ERNESTINE	FROM THE CENTERLINE OF CLAY TO THE GULF FWY EAST SERVICE RD	S	35

Page No 18 26-Sep-07

TABLE 2

CITY OF HOUSTON

DEPARTMENT OF PUBLIC WORKS AND ENGINEERING TRAFFIC ENGINEERING BRANCH

STREET:	ZONE LIMITS:	DIR:	SPEED:
FAIRBANKS-N. HOUSTON	FROM THE NORTHWEST FWY, EAST SERVICE RD TO THE CENTERLINE OF HEMPSTEAD RD	N&S	40
FALCON PASS	FROM THE CENTERLINE OF SPACE CENTER TO THE CENTERLINE OF KRUEGER WAY	E&W	35
FANNIN	FROM THE CENTERLINE OF S. BRAESWOOD TO THE CENTERLINE OF GREENBRIAR	N&S	35
FANNIN	FROM THE CENTERLINE OF GREENBRIAR TO THE CENTERLINE OF SOUTH LOOP WEST	N&S	40
FANNIN	FROM THE CENTERLINE OF HOLMES RD TO THE CENTERLINE OF FELDMAN	N&S	40
FARRELL	FROM THE CENTERLINE OF ALDINE WESTFIELD RD TO THE CENTERLINE OF HUMBLE WESTFIELD RD	N&S	45
FEDERAL RD	FROM A POINT 410 FT NORTH OF GREENS BAYOU DRIVE TO THE CENTERLINE OF THE EAST FREEWAY NORTH SERVICE ROAD	N&S	40
FEDERAL RD	FROM THE CENTERLINE OF THE EAST FREEWAY SOUTH SERVICE ROAD TO THE CITY LIMIT OF GALENA PARK	N&S	35
FM1959	FROM THE GULF FREEWAY EAST SERVICE ROAD TO GALVESTON RD	E&W	50
FM1960 EAST	FROM A POINT 501 FT EAST OF ATASCOCITA SHORES DR TO A POINT 163 FT EAST OF GRAY FOX DR	E&W	55

Page No 19 26-Sep-07

TABLE 2

CITY OF HOUSTON

DEPARTMENT OF PUBLIC WORKS AND ENGINEERING

TRAFFIC ENGINEERING BRANCH

	REGULAR SI EED ZONES		
STREET:	ZONE LIMITS:	<u>DIR:</u>	SPEED:
W. FM 1960	FROM A POINT 290 FT EAST OF GILDER TO THE CENTERLINE OF THE BURLINGTON NORTHERN RAILROAD TRACKS	E&W	40
FM1960 EAST-HUMBLE BYPASS	FROM A POINT 237 FT EAST OF CARVER TO A POINT 2250 FT EAST OF CARVER	E&W	50
FM1960 EAST (SPUR B1960)	FROM A POINT 142 FT WEST OF MOONSHINE HILL RD TO A POINT 1346 FT EAST OF MOONSHINE HILL RD	E&W	50
FM1960 WEST, NORTH SERVICE RD	FROM THE CENTERLINE OF BRETON RIDGE TO THE CENTERLINE OF MILLS RD	W	35
FM1960 WEST, SOUTH SERVICE RD	FROM THE CENTERLINE OF MILLS RD TO THE CENTERLINE OF BRETON RIDGE	E	35
FM2351	FROM THE CENTERLINE OF THE GULF FWY TO THE CENTER LINE OF BEAMER RD	E&W	55
FONDREN	FROM THE CENTERLINE OF MAIN TO THE CENTERLINE OF W. FUQUA	N&S	45
FONDREN	FROM THE CENTERLINE OF WESTHEIMER TO THE CENTERLINE OF MAIN	N&S	35
FOUNTAINVIEW	FROM THE CENTERLINE OF WOODWAY TO THE CENTERLINE OF SAN FELIPE	N&S	35
FULTON	FROM THE CENTERLINE OF CAVALCADE TO THE CENTERLINE OF CROSSTIMBERS	N&S	35

Page No 20 26-Sep-07

TABLE 2

CITY OF HOUSTON

DEPARTMENT OF PUBLIC WORKS AND ENGINEERING

TRAFFIC ENGINEERING BRANCH

REGULAR SPEED ZONES				
STREET:	ZONE LIMITS:	<u>DIR:</u>	<u>SPEED:</u>	
FUQUA	FROM THE CENTERLINE OF TELEPHONE RD TO THE CENTERLINE OF BLACKHAWK	E&W	40	
FUQUA	FROM THE CENTERLINE OF BLACKHAWK TO THE CENTERLINE OF FEATHERWOOD	E&W	35	
FUQUA	FROM THE CENTERLINE OF FEATHERWOOD TO THE CENTERLINE OF GALVESTON RD	E&W	40	
FURMAN RD	FROM THE CENTERLINE OF ALMEDA GENOA TO THE CENTERLINE OF FUQUA	N&S	40	
GALVESTON RD	FROM THE NORTH CITY LIMITS OF WEBSTER TO THE SOUTH CITY LIMITS OF SOUTH HOUSTON	N&S	50	
GALVESTON RD	FROM THE NORTH CITY LIMITS OF SOUTH HOUSTON TO A POINT 500 FT SOUTH OF THE RAILROAD UNDERPASS NORTH OF BROOKGLEN	N&S	45	
GALVESTON RD	FROM THE CENTERLINE OF ALLENDALE RD TO THE CENTERLINE OF BROADWAY	N&S	40	
GEARS RD	FROM THE CENTERLINE OF THE NORTH FWY WEST SERVICE RD TO THE CENTERLINE OF GREENS BAYOU	E&W	35	
GELLHORN	FROM THE CENTERLINE OF THE NORTH LOOP EAST, SOUTH SERVICE RD TO THE CENTERLINE OF MARKET ST	N&S	35	
GEMINI AVE	FROM THE CENTERLINE OF EL CAMINO REAL TO THE CENTERLINE OF SATURN LANE	N&S	35	

Page No 21 26-Sep-07

TABLE 2

CITY OF HOUSTON

DEPARTMENT OF PUBLIC WORKS AND ENGINEERING

TRAFFIC ENGINEERING BRANCH

STREET:	ZONE LIMITS:	DIR:	SPEED:
GENOA-RED BLUFF	FROM THE CENTERLINE OF GALVESTON RD TO THE SOUTH CITY LIMITS OF PASADENA	E&W	40
GESSNER	FROM THE CENTER LINE OF BUFFALO BAYOU TO THE CENTERLINE OF VANDERPOOL	N&S	35
GESSNER	FROM THE CENTERLINE OF CLAY RD TO THE CENTERLINE OF THE NORTHWEST FWY	N&S	40
GESSNER	FROM THE CENTERLINE OF BOHEME TO THE CENTERLINE OF CLAY RD	N&S	35
ALMEDA ROAD	FROM A POINT 1162 FT SOUTH OF HOLMES ROAD TO THE CENTERLINE OF CLOVER LN	N&S	50
ALMEDA ROAD	FROM THE CENTERLINE OF HOLLY HALL TO A POINT 1162 FT SOUTH OF HOLMES ROAD	N&S	35
GRAND PLAZA DR	FROM THE CENTER LINE OF GREENS PKWY TO A POINT 600 FT WEST OF THE CENTER LINE OF ELLA BLVD	N&S	35
GRAND PLAZA DR	FROM A POINT 600 FT WEST OF THE CENTER LINE OF ELLA BLVD TO THE CENTERLINE OF GREENS CROSSING BLVD	E&W	35
GREENBEND BLVD	FROM THE CENTER LINE OF GRAND PLAZA DR TO THE CENTER LINE OF NORTH SAM HOUSTON PKWY WEST, NORTH SERVICE RD	N&S	35
GREENBRIAR	FROM THE CENTERLINE OF MAIN TO THE CENTERLINE OF FANNIN	N&S	35

Page No 22 26-Sep-07

TABLE 2 CITY OF HOUSTON

DEPARTMENT OF PUBLIC WORKS AND ENGINEERING

TRAFFIC ENGINEERING BRANCH

STREET:	ZONE LIMITS:	DIR:	SPEED:
GREENS CROSSING BLVD	FROM THE CENTER LINE OF W. GREENS RD TO THE CENTERLINE OF NORTH SAM HOUSTON PKWY WEST, NORTH SERVICE RD	N&S	35
GREENS PKWY	FROM THE CENTERLINE OF FALL LAKE DR TO THE CENTER LINE OF GEARS RD	N&S	35
GREENS PKWY	FROM THE CENTERLINE OF W. GREENS RD (EAST INTERSECTION) TO THE CENTERLINE OF GREENS CROSSING BLVD	N&S	35
GREENS PKWY	FROM THE CENTERLINE OF GREENS CROSSING BLVD TO THE CENTERLINE OF FALL LAKE DR	E&W	35
GREENS RD	FROM THE CENTERLINE OF J F KENNEDY BLVD TO THE CENTERLINE OF THE EASTEX FWY, EAST SERVICE RD	E&W	50
GREENS RD	FROM THE CENTERLINE OF ALDINE WESTFIELD TO THE CENTERLINE OF J F KENNEDY BLVD	E&W	45
GREENS RD	FROM THE CENTERLINE OF THE RAILROAD TRACKS (THE CITY LIMIT LINE) 2590 FT EAST OF WAY FOREST TO A POINT 790 FT EAST OF WAY FOREST	E&W	45
GREENS RD	FROM A POINT 790 FT EAST OF WAY FOREST TO THE CENTERLINE OF THE NORTH FWY, EAST SERVICE RD	E&W	35
GREENSMARK DR	FROM THE CENTER LINE OF GEARS RD TO THE DEAD END 500 FT WEST OF CROWN PARK DR	E&W	35
GREENSPOINT DR	FROM THE CENTERLINE OF GREENS RD TO THE CENTERLINE OF NORTHPOINT	N&S	35

Page No 23 26-Sep-07

TABLE 2

CITY OF HOUSTON

DEPARTMENT OF PUBLIC WORKS AND ENGINEERING

TRAFFIC ENGINEERING BRANCH

	REGULAR SPEED ZONES		
STREET:	ZONE LIMITS:	<u>DIR:</u>	SPEED:
GRIGGS RD	FROM THE CENTERLINE OF LAWNDALE TO THE CENTERLINE OF LONG DRIVE	N&S	40
GRIGGS RD	FROM THE CENTERLINE OF LONG DRIVE TO THE CENTERLINE OF OLD SPANISH TRAIL	E&W	35
GRISBY	FROM THE INTERSECTION OF KATY FREEWAY SOUTH SERVICE ROAD TO THE CENTERLINE OF ADDICKS HOWELL	E&W	35
GROESCHKE RD	FROM THE CENTERLINE OF ADDICKS SATSUMA TO A POINT 645 FT EAST OF LONGHORN	E&W	45
GULF FWY, EAST SERVICE RD	FROM THE CENTERLINE OF DOWLING TO THE CENTERLINE OF WOODRIDGE	N	40
GULF FWY, EAST SERVICE RD	FROM THE CENTERLINE OF THE SOUTH LOOP EAST, SOUTH SERVICE RD TO THE CENTERLINE OF HOWARD-BELLFORT	N	40
GULF FWY, EAST SERVICE RD	FROM THE CENTERLINE OF HOWARD-BELLFORT TO THE CENTERLINE OF EL DORADO BOULEVARD	N	45
GULF FWY, WEST SERVICE RD	FROM THE CENTERLINE OF DOWLING TO THE CENTERLINE OF WOODRIDGE	S	40
GULF FWY, WEST SERVICE RD	FROM THE CENTERLINE OF ARNIM TO THE CENTERLINE OF HOWARD-BELLFORT	S	40
GULF FWY, WEST SERVICE RD	FROM THE CENTERLINE OF HOWARD-BELLFORT TO THE CENTERLINE OF EL DORADO BOULEVARD	S	45

Page No 24 26-Sep-07

TABLE 2 CITY OF HOUSTON

DEPARTMENT OF PUBLIC WORKS AND ENGINEERING

TRAFFIC ENGINEERING BRANCH

STREET:	REGULAR SI EED ZONES	DIR:	SPEED:
GULF FWY, HOV LANE	ZONE LIMITS: FROM A POINT 2640 FT SOUTH OF SCARSDALE TO A	N	35
(NORTHBOUND)	POINT 930 FT SOUTH OF SCARSDALE		
GULF FWY, HOV LANE (NORTHBOUND)	FROM A POINT 930 FT SOUTH OF SCARSDALE TO THE CENTERLINE DOWLING STREET (END OF HOV LANE)	N	60
GULF FWY, HOV LANE (SOUTHBOUND)	FROM A POINT 250 FT SOUTH OF DOWLING TO A POINT 100 FT SOUTH OF THE SOUTH LOOP EAST	S	60
GULF FWY, HOV LANE (SOUTHBOUND)	FROM A POINT 100 FT SOUTH OF THE SOUTH LOOP EAST TO A POINT 1000 FT SOUTH OF THE SOUTH LOOP EAST	S	50
GULF FWY, HOV LANE (SOUTHBOUND)	FROM A POINT 1000 FT SOUTH OF THE SOUTH LOOP EAST TO A POINT 1125 FT SOUTH OF SCARSDALE	S	60
GULF FWY, HOV LANE (SOUTHBOUND)	FROM A POINT 1125 FT SOUTH OF SCARSDALE TO A POINT 2640 FT SOUTH OF SCARSDALE (END OF HOV LANE)	S	35
HALL RD	FROM THE CENTERLINE OF TELEPHONE RD TO THE CENTERLINE OF KINGSPOINT	E&W	35
HAMBLEN ROAD	FROM THE CENTERLINE OF RIVER BEND DRIVE TO EASTEX FWY CONNECTING RD	E&W	35
HAMMERLY	FROM THE CENTERLINE OF ANTOINE TO THE CENTERLINE OF BRITTMOORE	E&W	35
HARDY	FROM THE CENTERLINE OF THE NORTH LOOP EAST TO THE CENTERLINE OF THE HARDY TOLL RD	N&S	40

Page No 25 26-Sep-07

TABLE 2

CITY OF HOUSTON

DEPARTMENT OF PUBLIC WORKS AND ENGINEERING

TRAFFIC ENGINEERING BRANCH

REGULAR SPEED ZONES				
STREET:	ZONE LIMITS:	DIR:	SPEED:	
HARDY	FROM THE CENTERLINE OF THE HARDY TOLL RD TO THE CENTERLINE OF CROSSTIMBERS	N&S	35	
HARDY	FROM THE CENTERLINE OF MOP ST TO THE CENTERLINE OF THE NORTH LOOP EAST	S	35	
HARRISBURG	FROM THE CENTERLINE OF MIDDLETON TO THE CENTERLINE OF E. NAVIGATION	E&W	35	
HARRISBURG	FROM THE CENTERLINE OF DOWLING TO THE CENTERLINE OF MIDDLETON	E&W	40	
HARVEY WILSON ST	FROM THE CENTERLINE OF LOCKWOOD DR TO THE CENTERLINE OF CLINTON DR	E&W	35	
HARWIN	FROM THE CENTERLINE OF THE SOUTHWEST FWY WEST SERVICE ROAD TO THE CENTER LINE OF BUGLE	E&W	35	
HEATHROW FOREST	FROM THE CENTERLINE OF JOHN F KENNEDY BLVD TO THE CENTERLINE OF ALDINE BENDER	ALL	40	
HEATHROW FOREST	FROM THE CENTERLINE OF ALDINE BENDER TO THE CENTERLINE OF NORTH SAM HOUSTON PKWY EAST	N&S	45	
HEIGHTS BLVD	FROM THE CENTERLINE OF 20TH ST TO THE CENTERLINE OF WASHINGTON AVE	N&S	35	
HEMPSTEAD RD	FROM THE CENTER LINE OF WEST SAM HOUSTON PARKWAY NORTH, EAST SERVICE ROAD TO THE CENTERLINE OF CLARK RD	N&S	50	

Page No 26 26-Sep-07

TABLE 2

CITY OF HOUSTON

DEPARTMENT OF PUBLIC WORKS AND ENGINEERING

TRAFFIC ENGINEERING BRANCH

REGULAR SPEED ZONES				
STREET:	ZONE LIMITS:	<u>DIR:</u>	SPEED:	
HEMPSTEAD RD	FROM THE CENTERLINE OF CLARK RD TO THE CENTERLINE OF W. 11TH	N&S	40	
HEMPSTEAD RD	FROM THE CENTERLINE OF W. 11TH TO THE CENTERLINE OF WASHINGTON AVE	N&S	35	
HERCULES	FROM THE CENTERLINE OF EL CAMINO REAL TO THE CENTERLINE OF SATURN	N&S	35	
HILLCROFT	FROM THE CENTERLINE OF MAIN TO THE CENTERLINE OF W. FUQUA	N&S	45	
HILLCROFT	FROM THE CENTERLINE OF WESTHEIMER TO THE CENTERLINE OF MAIN	N&S	35	
HIRAM CLARKE	FROM A POINT 500 FT NORTH OF SIMSBROOK TO THE CENTERLINE OF ANDERSON RD	N&S	35	
HIRAM CLARKE	FROM THE CENTERLINE OF MAIN TO A POINT 500 FT NORTH OF SIMSBROOK	N&S	45	
HIRSCH RD	FROM THE CENTERLINE OF CRANE TO THE CENTERLINE OF THE NORTH LOOP EAST, NORTH SERVICE RD	N&S	35	
HIRSCH RD	FROM THE CENTERLINE OF BUFFALO BAYOU TO THE CENTERLINE OF GUNTER	N&S	35	
HIRSCH RD	FROM THE NORTH CITY LIMIT TO A POINT 500 FT N OF THE CENTERLINE OF JUNE ST	N&S	40	

Page No 27 26-Sep-07

TABLE 2

CITY OF HOUSTON

DEPARTMENT OF PUBLIC WORKS AND ENGINEERING

TRAFFIC ENGINEERING BRANCH

REGULAR SPEED ZONES				
STREET:	ZONE LIMITS:	DIR:	<u>SPEED:</u>	
HOLCOMBE BLVD	FROM THE CENTERLINE OF S. BRAESWOOD TO THE CENTERLINE OF OLD SPANISH TRAIL	E&W	35	
W.HOLCOMBE BLVD	FROM THE EAST CITY LIMIT OF SOUTHSIDE PLACE TO THE CENTERLINE OF KIRBY	E&W	35	
HOLLISTER	FROM THE CENTERLINE OF PINEMONT TO THE CENTERLINE OF W. TIDWELL	N&S	35	
HOLLISTER	FROM THE CENTERLINE OF W. TIDWELL TO THE CENTERLINE OF W. LITTLE YORK	N&S	40	
HOLLY HALL	FROM THE CENTERLINE OF ALMEDA RD TO A POINT 250 FT WEST OF THE CENTERLINE OF THE SOUTH FWY, WEST SERVICE RD	E&W	35	
HOLMES RD	FROM THE CENTERLINE OF MAIN ST TO THE CENTERLINE OF KIRBY	E&W	50	
HOLMES RD	FROM THE CENTERLINE OF KIRBY TO THE CENTERLINE OF ALMEDA RD	E&W	45	
HOLMES RD	FROM THE CENTERLINE OF ALMEDA RD TO THE CENTERLINE OF THE SOUTH FWY	E&W	40	
HOLMES RD	FROM THE CENTERLINE OF THE SOUTH FWY TO THE CENTERLINE OF CULLEN	E&W	45	
HOLMES RD	FROM THE CENTERLINE OF CULLEN TO THE CENTERLINE OF SOUTH LOOP EAST, EAST OF CULLEN	E&W	35	

Page No 28 26-Sep-07

TABLE 2

CITY OF HOUSTON

DEPARTMENT OF PUBLIC WORKS AND ENGINEERING

TRAFFIC ENGINEERING BRANCH

STREET:	REGULAR SPEED ZONES	DIR:	SPEED:
HOMESTEAD	ZONE LIMITS: FROM THE CENTERLINE OF LIBERTY RD TO THE	N&S	40
	CENTERLINE OF WINFIELD		
HOWARD DR	FROM THE CENTER LINE OF THE GULF FWY TO THE CENTERLINE OF ALLENDALE	E&W	35
HUGHES RD	FROM THE CENTERLINE OF THE SOUTH BELT TO THE CENTERLINE OF SAGEKING	N&S	35
HUMBLE-HUFFMAN RD	FROM A POINT 150 FT WEST OF SHERWELL TO A POINT 1350 FT EAST OF SHERWELL	E&W	55
HUMBLE-WESTFIELD	FROM A POINT 150 FT EAST OF CARVER TO A POINT 50 FT WEST OF WHITAKER	E&W	45
	TI WEST OF WINTINGER		
IMPERIAL VALLEY	FROM THE CENTERLINE OF ALDINE BENDER TO THE	N&S	35
	CENTERLINE OF BRIARWILLOW		
INDUSTRIAL RD	FROM THE CENTERLINE OF FEDERAL RD TO A POINT	E&W	40
	1000 FT EAST OF FEDERAL RD		
INDUSTRIAL RD	FROM A POINT 1000 FT EAST OF FEDERAL RD TO A POINT	W	40
	700 FT EAST OF MILES (SOUTH HALF OF ROADWAY IS IN COUNTY)		
IRVINGTON	FROM THE CENTERLINE OF FULTON TO THE CENTERLINE OF W HARDY	N&S	35
	OLIVIERE OF WHARD!		
JENSEN DR	FROM THE CENTERLINE OF VINTAGE TO THE NORTH	N&S	35
	CITY LIMIT		

Page No 29 26-Sep-07

TABLE 2

CITY OF HOUSTON

DEPARTMENT OF PUBLIC WORKS AND ENGINEERING

TRAFFIC ENGINEERING BRANCH

STREET:	ZONE LIMITS:	DIR:	SPEED:
JOHN F KENNEDY BLVD	FROM THE CENTERLINE OF GREENS RD TO THE CITY LIMIT 120 FT SOUTH OF THE NORTH SAM HOUSTON PKWY EAST, SOUTH SERVICE RD	N&S	45
JOHN F KENNEDY BLVD	FROM A POINT 480 FT SOUTH OF THE NORTH SAM HOUSTON PKWY EAST, SOUTH SERVICE RD TO THE SOUTH SIDE OF ALDINE BENDER RD	N&S	45
JOHN F KENNEDY BLVD	FROM THE CENTERLINE OF S. TERMINAL RD TO THE CENTERLINE OF GREENS RD	N&S	50
JOHN F KENNEDY, EAST SERVICE RD	FROM A POINT 1000 FT NORTH OF GREENS RD TO A POINT 2 MILES NORTH OF GREENS RD	N	45
JOHN F KENNEDY, WEST SERVICE RD	FROM A POINT 3000 FT NORTH OF GREENS RD TO A POINT 1 MILE NORTH OF GREENS RD	S	45
KATY FWY, HOV LANE (WESTBOUND)	FROM A POINT 6700 FT WEST OF WASHINGTON AVE TO A POINT 100 FT WEST OF WEST SAM HOUSTON PARKWAY NORTH	W	60
KATY FWY, HOV LANE (WESTBOUND)	FROM A POINT 100 FT WEST FT OF THE CENTERLINE OF WEST SAM HOUSTON PARKWAY NORTH TO A POINT 2100 FT WEST OF STATE HIGHWAY 6	W	65
KATY FWY, HOV LANE (EASTBOUND)	FROM A POINT 2100 FT WEST OF STATE HIGHWAY 6 TO A POINT 100 FT WEST OF THE CENTERLINE OF WEST SAM HOUSTON PARKWAY NORTH	E	65
KATY FWY, HOV LANE (EASTBOUND)	FROM A POINT 100 FT WEST OF THE CENTERLINE OF WEST SAM HOUSTON PARKWAY NORTH TO A POINT 6700 FT WEST OF WASHINGTON AVE	E	60
KATY FWY, NORTH SERVICE RD	FROM THE WEST CITY LIMITS TO THE CENTERLINE OF STATE HIGHWAY 6	W	50

Page No 30 26-Sep-07

TABLE 2

CITY OF HOUSTON

DEPARTMENT OF PUBLIC WORKS AND ENGINEERING

REGULAR SPEED ZONES

TRAFFIC ENGINEERING BRANCH

STREET:	ZONE LIMITS:	DIR:	SPEED:
KATY FWY, NORTH SERVICE RD	FROM THE CENTERLINE OF STATE HIGHWAY 6 TO THE CENTERLINE OF N. ELDRIDGE	W	55
KATY FWY, NORTH SERVICE RD	FROM THE CENTERLINE OF N. ELDRIDGE PKWY TO THE CENTERLINE OF WEST SAM HOUSTON PARKWAY NORTH	W	50
KATY FWY, NORTH SERVICE RD	FROM THE CENTERLINE OF THE WEST SAM HOUSTON PARKWAY NORTH TO THE WEST CITY LIMITS OF SPRING VALLEY VILLAGE	W	45
KATY FWY, NORTH SERVICE RD	FROM THE CENTERLINE OF RADCLIFF TO THE CENTERLINE OF PATTERSON	W	35
KATY FWY, NORTH SERVICE RD	FROM THE CENTERLINE OF STUDEMONT TO THE CENTERLINE OF YALE	W	45
KATY FWY, SOUTH SERVICE RD	FROM THE CENTERLINE OF STATE HIGHWAY 6 TO THE CENTERLINE OF N. ELDRIDGE	E	55
KATY FWY, SOUTH SERVICE RD	FROM THE WEST CITY LIMITS TO THE CENTERLINE OF STATE HIGHWAY 6	E	50
KATY FWY, SOUTH SERVICE RD	FROM THE CENTERLINE OF N. ELDRIDGE TO THE CENTERLINE OF WEST SAM HOUSTON PARKWAY NORTH	E	50
KATY FWY, SOUTH SERVICE RD	FROM THE EAST CITY LIMITS OF HUNTER'S CREEK VILLAGE TO THE CENTERLINE OF N. POST OAK RD	E	45
KATY FWY, SOUTH SERVICE RD	FROM THE CENTERLINE OF RADCLIFF TO THE CENTERLINE OF PATTERSON	Е	35

Page No 31 26-Sep-07

TABLE 2

CITY OF HOUSTON

DEPARTMENT OF PUBLIC WORKS AND ENGINEERING

TRAFFIC ENGINEERING BRANCH

STREET:	ZONE LIMITS:	DIR:	SPEED:
KATY FWY, SOUTH SERVICE RD	FROM THE CENTERLINE OF STUDEMONT TO THE CENTERLINE OF YALE	E	45
KATY FWY-LOUSIANA CONNECTING RDWY	FROM THE CENTERLINE OF FRANKLIN TO THE CENTERLINE OF NORTH FWY	N	40
KATY FWY-SMITH ST CONNECTING RDWY	FROM THE CENTERLINE OF NORTH FWY TO THE CENTERLINE OF FRANKLIN ST	S	40
KATY RD	FROM THE CENTERLINE OF WASHINGTON TO THE CENTERLINE OF N. POST OAK	E&W	40
KELLEY ST	FROM THE CENTERLINE OF LOCKWOOD TO THE CENTERLINE OF THE NORTH LOOP EAST, NORTH SERVICE RD	E&W	40
KELLEY ST	FROM THE CENTERLINE OF HARDY TO THE CENTERLINE OF LOCKWOOD	E&W	35
KEMPWOOD	FROM THE CENTERLINE OF HEMPSTEAD RD TO THE CENTERLINE OF GESSNER	E&W	35
KENSWICK DR	FROM THE CENTERLINE OF VOLTA DR TO A POINT 500 FT NORTH OF WILL CLAYTON PARKWAY	N&S	45
KENSWICK DR	FROM A POINT 500 FT NORTH OF WILL CLAYTON PARKWAY TO THE CENTERLINE OF WILL CLAYTON PARKWAY	N&S	35
KENSWICK DR	FROM THE CENTERLINE OF HUMBLE-WESTFIELD RD/FM 1960A TO THE CENTERLINE OF VOLTA DR	N&S	35

Page No 32 26-Sep-07

TABLE 2

CITY OF HOUSTON

DEPARTMENT OF PUBLIC WORKS AND ENGINEERING

TRAFFIC ENGINEERING BRANCH

STREET:	REGULAR SI EED ZONES	DIR:	SPEED:
KINGWOOD DR	ZONE LIMITS: FROM THE CENTERLINE OF SORTERS MCCLELLAN RD TO		
KINGWOOD DK	THE CENTERLINE OF W. LAKE HOUSTON PKWY	E&W	40
KINGWOOD DR	FROM THE CENTERLINE OF W. LAKE HOUSTON PKWY TO THE CENTERLINE OF WILLOW TERRACE DRIVE	E&W	45
KINGWOOD PLACE DR	FROM THE CENTERLINE OF ROYSTON RD TO THE CENTERLINE OF KINGWOOD MEDICAL/BENTFORD DR	N&S	35
KINGWOOD PLACE DR	FROM THE CENTERLINE OF NORTH PARK RD TO THE CENTERLINE OF ROYSTON RD	N&S	40
KIRBY DR	FROM THE CENTERLINE OF THE SOUTH LOOP WEST TO THE CENTERLINE OF HOLMES RD	N&S	40
KIRBY DR	FROM THE CENTERLINE OF SHEPHERD TO THE CENTERLINE OF THE SOUTH LOOP WEST	N&S	35
KIRKPATRICK BLVD	FROM THE CENTERLINE OF THE NORTH LOOP EAST TO THE CENTERLINE OF LEY RD	N&S	40
KIRKWOOD	FROM THE CENTERLINE OF WESTHEIMER ROAD TO THE CENTERLINE OF RICHMOND AVE .	N&S	35
KLECKLEY	FROM THE CENTERLINE OF ALMEDA GENOA TO THE CENTERLINE OF KINGS POINT	N&S	35
KNIGHT RD	FROM THE CENTERLINE OF FANNIN TO THE CENTERLINE OF THE SOUTH LOOP WEST, NORTH SERVICE RD	N&S	35

Page No 33 26-Sep-07

TABLE 2

CITY OF HOUSTON

DEPARTMENT OF PUBLIC WORKS AND ENGINEERING

TRAFFIC ENGINEERING BRANCH

STREET:	ZONE LIMITS:	DIR:	SPEED:
KNIGHT RD	FROM THE CENTERLINE OF THE SOUTH LOOP WEST, SOUTH SERVICE RD TO THE CENTERLINE OF ALMEDA RD	N&S	40
KUYKENDAHL	FROM THE NORTH FWY WEST SERVICE RD TO THE CENTERLINE OF W. RANKIN	N&S	40
KUYKENDAHL	FROM THE CENTERLINE OF W. RANKIN TO A POINT 450 FT NORTH OF DEMONTROND	N&S	45
LA PORTE FWY, NORTH SERVICE RD	FROM THE PASADENA CITY LIMIT TO THE CENTERLINE OF THE SOUTH LOOP EAST	W	40
LA PORTE FWY, NORTH SERVICE RD	FROM THE CENTERLINE OF THE SOUTH LOOP EAST TO THE CENTERLINE OF LAWNDALE	W	35
LA PORTE FWY, SOUTH SERVICE RD	FROM THE CENTERLINE OF THE SOUTH LOOP EAST TO THE PASADENA CITY LIMITS	Е	40
LA PORTE FWY, SOUTH SERVICE RD	FROM THE CENTERLINE OF LAWNDALE TO THE SOUTH LOOP EAST	Е	35
LA SALETTE	FROM THE CENTERLINE OF ALICE TO THE CENTERLINE OF OLD SPANISH TRAIL	N&S	35
LANG RD	FROM THE CENTERLINE OF BINGLE RD TO THE CENTERLINE OF HEMPSTEAD RD	N&S	35
LANGFIELD	FROM THE CENTERLINE OF W. TIDWELL TO THE CENTERLINE OF W. LITTLE YORK	N&S	35

Page No 34 26-Sep-07

TABLE 2 CITY OF HOUSTON

DEPARTMENT OF PUBLIC WORKS AND ENGINEERING

TRAFFIC ENGINEERING BRANCH

STREET:	ZONE LIMITS:	DIR:	SPEED:
LAURA KOPPE	FROM THE CENTERLINE OF JENSEN TO THE CENTERLINE OF HOMESTEAD	E&W	35
LAWNDALE	FROM THE CENTERLINE OF TELEPHONE RD TO THE CENTERLINE OF EVERGREEN	E&W	35
LAWNDALE	FROM THE CENTERLINE OF EVERGREEN TO THE PASADENA CITY LIMITS	E&W	40
LEE RD	FROM THE CENTERLINE OF THE N. SAM HOUSTON PKWY EAST, NORTH SERVICE RD TO THE CENTERLINE OF HUMBLE WESTFIELD	N&S	45
LEY RD	FROM A POINT 1250 FT EAST OF LAS CRUCES TO THE EAST CITY LIMIT	E&W	45
LEY RD	FROM THE CENTERLINE OF HOMESTEAD TO A POINT 1250 FT EAST OF LAS CRUCES	E&W	35
LIBERTY RD	FROM THE CENTERLINE OF N MCCARTY TO THE CENTERLINE OF NORTH LOOP EAST	E&W	45
LIBERTY RD	FROM THE CENTERLINE OF THE NORTH LOOP EAST TO THE CENTERLINE OF LOCKWOOD	E& W	40
LITTLE YORK	FROM THE CENTERLINE OF MESA TO THE CENTERLINE OF HIRSCH	E&W	45
LITTLE YORK	FROM THE CENTERLINE OF AIRLINE TO THE CENTERLINE OF E. ALDINE WESTFIELD	E&W	35

Page No 35 26-Sep-07

TABLE 2

CITY OF HOUSTON

DEPARTMENT OF PUBLIC WORKS AND ENGINEERING

TRAFFIC ENGINEERING BRANCH

REGULAR SPEED ZONES				
STREET:	ZONE LIMITS:	DIR:	SPEED:	
LITTLE YORK	FROM THE CENTERLINE OF HALLS BAYOU TO THE CENTERLINE OF BENTLEY	E&W	35	
LOCKWOOD DR	FROM THE CENTERLINE OF CANAL TO THE CENTERLINE OF SONORA	N&S	35	
LOCKWOOD DR	FROM THE CENTERLINE OF HERSHE TO THE CENTERLINE OF THE NORTH LOOP EAST	N&S	35	
LOCKWOOD DR	FROM THE CENTERLINE OF BENNINGTON TO THE CENTERLINE OF TIDWELL	N&S	35	
LONG DR	FROM THE CENTERLINE OF MYKAWA RD TO THE CENTERLINE OF TELEPHONE RD	E&W	35	
LONG POINT RD	FROM THE CENTERLINE OF HEMPSTEAD RD TO THE CENTERLINE OF GESSNER	E&W	35	
LOOP 494	FROM THE CENTERLINE OF EASTEX FREEWAY EAST SERVICE ROAD TO THE MONTGOMERY/HARRIS COUNTY LINE	N&S	45	
LOOP 494	FROM THE MONTGOMERY/HARRIS COUNTY LINE TO THE CENTER LINE OF KINGWOOD DR, (THE NORTH CITY LIMIT)	N&S	50	
MAIN	FROM THE CENTERLINE OF MONTROSE BLVD TO THE CENTERLINE OF OLD SPANISH TRAIL	E&W	35	
MAIN	FROM THE INTERSECTION OF OLD SPANISH TRAIL TO A POINT 422 FT EAST OF WEST BELLFORT	E&W	40	

Page No 36 26-Sep-07

TABLE 2

CITY OF HOUSTON

DEPARTMENT OF PUBLIC WORKS AND ENGINEERING

TRAFFIC ENGINEERING BRANCH

STREET:	REGULAR SPEED ZONES ZONE LIMITS:	DIR:	SPEED:
MAIN	FROM A POINT 422 FT EAST OF WEST BELLFORT TO THE WEST CITY LIMIT	E&W	55
MAIN	FROM A POINT 2798 FT EAST OF SOUTH POST OAK RD TO THE WEST CITY LIMIT	E&W	50
MAIN STREET NORTH SERVICE RD	FROM A POINT 950 FT EAST OF HIRAM CLARKE TO A POINT 1320 FT WEST OF HIRAM CLARKE	W	40
MAIN STREET NORTH SERVICE RD	FROM POINT 1002 FT EAST OF HILLCROFT TO A POINT 740 FT WEST OF HILLCROFT	W	40
MAIN STREET NORTH SERVICE RD	FROM A POINT 740 FT EAST OF FONDREN TO THE HARRIS/FORT BEND COUNTY LINE	W	40
MAIN STREET NORTH SERVICE RD	FROM A POINT 924 FT EAST OF FORT BEND TOLL ROAD(CHIMNEY ROCK) TO A POINT 845 FT WEST OF FORT BEND TOLL ROAD(CHIMNEY ROCK)	W	40
MAIN STREET NORTH SERVICE RD	FROM A POINT 1511 FT EAST OF S POST OAK RD TO A POINT 2006 FT WEST OF POST OAK RD	W	40
MAIN STREET NORTH SERVICE RD	FROM A POINT 370 FT EAST OF WEST BELLFORT TO A POINT 740 FT WEST OF FARIS	W	40
MAIN ST NORTH SERVICE RD	FROM A POINT 422 FT EAST OF WEST BELLFORT AVE TO A POINT 844 FT WEST OF WEST BELLFORT AVE.	W	45
MAIN ST NORTH SERVICE RD	FROM A POINT 2956 FT EAST OF HIRAM CLARKE TO A POINT 2428 FT EAST OF WILLOWBEND BLVD	W	45

Page No 37 26-Sep-07

TABLE 2 CITY OF HOUSTON

DEPARTMENT OF PUBLIC WORKS AND ENGINEERING

TRAFFIC ENGINEERING BRANCH

STREET:	ZONE LIMITS:	DIR:	SPEED:
MAIN ST NORTH SERVICE RD	FROM A POINT 739 FT EAST OF HIRAM CLARKE RD TO A POINT 1531 FT WEST OF HIRAM CLARKE RD	W	45
MAIN ST SOUTH SERVICE RD	FROM A POINT 844 FT WEST OF WEST BELLFORT AVE. TO A POINT 422 FT EAST OF WEST BELLFORT AVE.	Е	45
MAIN ST SOUTH SERVICE RD	FROM A POINT 2956 FT EAST OF HIRAM CLARKE TO A POINT 2428 FT EAST OF WILLOWBEND BLVD	E	45
MAIN STREET SOUTH SERVICE RD	FROM A POINT 740 FT WEST OF FARIS TO A POINT 370 FT EAST OF WEST BELLFORT	Е	40
MAIN STREET SOUTH SERVICE RD	FROM A POINT 1320 FT WEST OF HIRAM CLARKE TO A POINT 950 FT EAST OF HIRAM CLARKE	E	40
MAIN STREET SOUTH SERVICE RD	FROM A POINT 2006 FT WEST OF S POST OAK RD TO A POINT 1511 FT EAST OF POST OAK RD	E	40
MAIN STREET SOUTH SERVICE RD	FRONM A POINT 845 FT WEST OF FORT BEND TOLL ROAD(CHIMNEY ROCK) TO A POINT 924 FT EAST OF FORT BEND TOLL ROAD(CHIMNEY ROCK)	Е	40
MAIN STREET SOUTH SERVICE RD	FROM A POINT 740 FT WEST OF HILLCROFT TO A POINT 1002 FT EAST OF HILLCROFT	E	40
MAIN ST SOUTH SERVICE RD	FROM THE FORT BEND/HARRIS COUNTY LINE(BELTWAY 8) TO A POINT 740 FT EAST OF FONDREN	Е	40
MAIN ST SOUTH SERVICE RD	FROM A POINT 1531 FT WEST OF HIRAM CLARKE RD TO A POINT 739 FT EAST OF HIRAM CLARKE RD	Е	45

Page No 38 26-Sep-07

TABLE 2

CITY OF HOUSTON

DEPARTMENT OF PUBLIC WORKS AND ENGINEERING

TRAFFIC ENGINEERING BRANCH

order.	REGULAR SPEED ZONES	DID	COPPED
STREET:	ZONE LIMITS:	DIR:	<u>SPEED:</u>
MANGUM RD	FROM THE CENTERLINE OF PINEMONT TO THE CENTERLINE OF HEMPSTEAD	N&S	35
MARKET ST	FROM THE CENTERLINE OF THE EAST FWY TO A POINT 500 FT EAST OF MILES RD	E&W	45
MARKET ST	FROM A POINT 500 FT EAST OF MILES RD TO THE EAST CITY LIMIT OF JACINTO CITY	E&W	35
MARKET ST	FROM THE CENTERLINE OF THE EAST LOOP NORTH FWY TO THE CENTERLINE OF MCCARTY	E&W	35
MARKET ST	FROM THE WEST CITY LIMIT OF JACINTO CITY TO THE CENTERLINE OF THE EAST LOOP NORTH FWY	E&W	45
MARTIN LUTHER KING	FROM THE CENTERLINE OF WHEELER TO THE CENTERLINE OF ALMEDA GENOA	N&S	35
MAXEY RD	FROM A POINT 410 FT NORTH OF GREENS BAYOU DRIVE TO THE CENTERLINE OF THE EAST FWY	N&S	35
MAXEY RD	FROM THE CENTERLINE OF WALLISVILLE RD TO A POINT 410 FT NORTH OF GREENS BAYOU DRIVE	N&S	45
MCCARTY ST	FROM THE CENTERLINE OF WALLISVILLE RD TO THE CENTERLINE OF THE EAST FREEWAY	N&S	45
N.MCCARTY ST	FROM THE CENTERLINE OF LIBERTY RD TO THE CENTERLINE OF WALLISVILLE RD	N&S	45

Page No 39 26-Sep-07

TABLE 2

CITY OF HOUSTON

DEPARTMENT OF PUBLIC WORKS AND ENGINEERING

TRAFFIC ENGINEERING BRANCH

REGULAR SPEED ZONES				
STREET:	ZONE LIMITS:	DIR:	SPEED:	
MCCARTY ST	FROM THE CENTERLINE OF THE EAST FWY TO THE CENTERLINE OF CLINTON DR	N&S	35	
MCHARD RD	FROM A POINT 700 FT EAST OF QUAIL GLEN TO A POINT 200 FT WEST OF GREEN QUAIL	E&W	45	
MEMORIAL DRIVE	FROM THE CENTERLINE OF ADDICKS SATSUMA TO THE CENTERLINE OF N. ELDRIDGE PARKWAY	E&W	40	
MEMORIAL DRIVE	FROM THE CENTERLINE OF N. ELDRIDGE PARKWAY TO THE WEST CITY LIMIT OF BUNKER HILL VILLAGE	E&W	35	
MEMORIAL DRIVE	FROM THE EAST CITY LIMIT OF HUNTERS CREEK VILLAGE TO THE CENTERLINE OF N. POST OAK RD	E&W	35	
MEMORIAL DRIVE	FROM THE CENTERLINE OF N. POST OAK RD TO THE CENTERLINE OF CRESTWOOD	E&W	40	
MEMORIAL DRIVE	FROM THE CENTERLINE OF CRESTWOOD TO A POINT 800 FT EAST OF DETERING	E&W	35	
MEMORIAL DRIVE	FROM A POINT 800 FT EAST OF DETERING TO A POINT 625 FT WEST OF BAGBY	E&W	50	
MEMORIAL DRIVE	FROM A POINT 625 FT WEST OF BAGBY TO THE CENTERLINE OF BAGBY	E	40	
MESA	FROM THE NORTH CITY LIMITS TO THE CENTERLINE OF LEY RD	N&S	35	

Page No 40 26-Sep-07

TABLE 2

CITY OF HOUSTON

DEPARTMENT OF PUBLIC WORKS AND ENGINEERING

TRAFFIC ENGINEERING BRANCH

REGULAR SPEED ZONES				
STREET:	ZONE LIMITS:	<u>DIR:</u>	SPEED:	
MESA	FROM THE CENTERLINE OF LEY RD TO THE CENTERLINE OF MCCARTY	N&S	50	
MIDDLEBROOK	FROM THE CENTERLINE OF BAY AREA BLVD TO THE CENTERLINE OF CLEAR LAKE CITY BLVD	N&S	40	
MILLS BRANCH DR	FROM THE CENTERLINE OF DUNNAM PLACE TO THE CENTERLINE OF KINGWOOD DR	N & S	35	
MILLS BRANCH DR	FROM THE CENTERLINE OF FORD ROAD TO THE CENTERLINE OF DUNNAM PLACE	N & S	45	
MONROE	FROM THE CENTERLINE OF THE GULF FWY TO THE CENTERLINE OF AIRPORT BLVD	N&S	40	
MONROE	FROM THE CENTERLINE OF ALMEDA GENOA TO THE CENTERLINE OF FUQUA	N&S	40	
MONROE	FROM THE CENTERLINE OF WINKLER TO THE CENTERLINE OF GULF FWY	N&S	35	
MONROE	FROM THE CENTERLINE OF AIRPORT BOULEVARD TO THE CENTERLINE OF ALMEDA GENOA	N&S	45	
MONTROSE	FROM THE CENTERLINE OF WESTHEIMER TO THE CENTERLINE OF ALLEN PKWY	N&S	35	
МОР	FROM THE CENTERLINE OF HARDY TO THE CENTERLINE OF ELYSIAN	S	35	

Page No 41 26-Sep-07

TABLE 2

CITY OF HOUSTON

DEPARTMENT OF PUBLIC WORKS AND ENGINEERING

TRAFFIC ENGINEERING BRANCH

	REGULAR SPEED ZUNES		
STREET:	ZONE LIMITS:	DIR:	SPEED:
MOUNT HOUSTON RD	FROM THE CENTERLINE OF HIRSCH RD TO THE CENTERLINE OF DANFORD	E&W	35
MYKAWA RD	FROM THE CENTERLINE OF LONG DRIVE TO THE CENTERLINE OF SOUTHCREST	N&S	40
MYKAWA RD	FROM THE CENTERLINE OF SOUTHCREST TO THE SOUTH CITY LIMITS	N&S	45
N. BRAESWOOD	FROM THE CENTERLINE OF GREENWILLOW TO THE CENTERLINE OF S. BRAESWOOD	E&W	35
N. BRAESWOOD	FROM THE BRIDGE CONNECTING N. BRAESWOOD TO S. BRAESWOOD 300 FT EAST OF KIRBY DR TO THE CENTERLINE OF RAILROAD TRACKS IN THE 4100 BLOCK OF N. BRAESWOOD 1360 FT WEST OF ACADEMY	E&W	35
N. BRAESWOOD	FROM THE CENTERLINE OF N. STADIUM DR TO THE BRIDGE CONNECTING N. BRAESWOOD TO S. BRAESWOOD 300 FT EAST OF KIRBY DR	W	35
N. DURHAM	FROM THE CENTERLINE OF NORTH SHEPHERD DR. TO THE CENTERLINE OF WHITE OAK BAYOU	S	35
N. ELDRIDGE PARKWAY	FROM THE CENTERLINE OF THE BUFFALO BAYOU TO THE CENTERLINE OF THE KATY FREEWAY	N&S	35
N. ELDRIDGE PARKWAY	FROM THE CENTERLINE OF THE KATY FREEWAY TO A POINT 2600 FT NORTH OF CLAY RD	N&S	50
N. GESSNER	FROM THE CENTERLINE OF SHOAL CREEK TO THE CENTERLINE OF TOMBALL PKWY, WEST SERVICE ROAD	N&S	45

Page No 42 26-Sep-07

TABLE 2

CITY OF HOUSTON

DEPARTMENT OF PUBLIC WORKS AND ENGINEERING

TRAFFIC ENGINEERING BRANCH

REGULAR SPEED ZONES				
STREET:	ZONE LIMITS:	<u>DIR:</u>	SPEED:	
N. GREEN RIVER	FROM THE CENTERLINE OF PALO ALTO TO THE CENTERLINE OF LEY RD	E&W	45	
N. GREEN RIVER	FROM THE CENTERLINE OF PALO ALTO TO THE CENTERLINE OF EAST HOUSTON	E&W	35	
N. HOUSTON ROSSLYN	FROM THE CENTERLINE OF W. LITTLE YORK TO THE CENTERLINE OF ANTOINE	N&S	45	
N. HOUSTON ROSSLYN	FROM A POINT 528 FT SOUTH OF SMILINGWOOD TO THE CENTERLINE OF W. LITTLE YORK	N&S	40	
N. KIRKWOOD	FROM THE CENTERLINE OF THE KATY FWY TO THE CENTERLINE OF BUFFALO BAYOU	N&S	35	
N. MACGREGOR DR	FROM THE CENTERLINE OF BRAESWOOD TO THE CENTERLINE OF ALMEDA RD	E&W	35	
N. MACGREGOR WAY	FROM THE CENTERLINE OF ARDMORE TO THE CENTERLINE OF ALMEDA DR	W	35	
N. MACGREGOR WAY	FROM THE CENTERLINE OF CALHOUN TO THE CENTERLINE OF ARDMORE	E&W	35	
N. POST OAK RD	FROM THE CENTERLINE OF HEMPSTEAD RD TO THE CENTERLINE OF MEMORIAL	N&S	35	
N. SHEPHERD	FROM THE CENTERLINE OF THE KATY FWY TO THE CENTERLINE OF W. 30TH	N	35	

Page No 43 26-Sep-07

TABLE 2

CITY OF HOUSTON

DEPARTMENT OF PUBLIC WORKS AND ENGINEERING

TRAFFIC ENGINEERING BRANCH

STREET:	REGULAR SPEED ZONES	DIR:	SPEED:
N. SHEPHERD	ZONE LIMITS: FROM THE CENTERLINE OF W. 30TH TO THE CENTERLINE OF NORTHEW ROAD	N&S	35
N. SHEPHERD	FROM THE CENTERLINE OF NORTHEW RD TO THE CENTERLINE OF THE NORTH FWY	N&S	45
N. VICTORY	FROM THE CENTERLINE OF BANJO TO THE CENTERLINE OF WHEATLEY	W	35
N. WAYSIDE	FROM THE CENTERLINE OF AVE W TO THE CENTERLINE OF CLINTON	N&S	40
N. WAYSIDE	FROM THE CENTERLINE OF CLINTON TO THE CENTERLINE OF THE EAST FWY	N&S	45
N. WAYSIDE	FROM THE CENTERLINE OF EAST FWY TO THE CENTERLINE OF CABOT	N&S	40
N. WAYSIDE	FROM THE CENTERLINE OF CABOT TO THE CENTERLINE OF LITTLE YORK	N&S	50
N. YORK	FROM THE CENTERLINE OF NAVIGATION TO THE CENTERLINE OF BUFFALO BAYOU	N&S	35
NANCE	FROM THE CENTERLINE OF GREGG TO THE CENTERLINE OF JENSEN	E&W	35
NAOMI	FROM THE CENTERLINE OF ALMEDA TO THE CENTERLINE OF FANNIN	E&W	35

Page No 44 26-Sep-07

TABLE 2

CITY OF HOUSTON

DEPARTMENT OF PUBLIC WORKS AND ENGINEERING

TRAFFIC ENGINEERING BRANCH

	REGULAR SPEED ZONES		
STREET:	ZONE LIMITS:	DIR:	SPEED:
NAVIGATION	FROM THE CENTERLINE OF ENGEL TO THE CENTERLINE OF WAYSIDE	E&W	35
NEWCASTLE	FROM THE CENTERLINE OF THE SOUTHWEST FWY, EAST SERVICE RD TO THE CENTERLINE LINE OF GLENMONT	N&S	35
NORMANDY	FROM THE CENTERLINE OF MARKET ST TO THE CENTERLINE OF GREENS BAYOU	N&S	35
NORTH FWY, EAST SERVICE RD	FROM THE CENTERLINE OF N. MAIN TO THE NORTH LOOP EAST, SOUTH SERVICE RD	N	40
NORTH FWY, EAST SERVICE RD	FROM THE NORTH LOOP EAST, NORTH SERVICE RD TO THE CENTERLINE OF W. GULF BANK	N	40
NORTH FWY, EAST SERVICE RD	FROM THE CENTERLINE OF W. GULF BANK TO A POINT 800 FT NORTH OF GREENS RD	N	45
NORTH FWY, EAST SERVICE RD	FROM THE CENTERLINE OF RANKIN RD TO A POINT 3100 FT NORTH OF RANKIN RD	N	50
NORTH FWY, WEST SERVICE RD	FROM THE CENTERLINE OF RANKIN RD TO A POINT 3100 FT NORTH OF RANKIN RD	S	50
NORTH FWY, WEST SERVICE RD	FROM THE CENTERLINE OF W. GULF BANK TO A POINT 800 FT NORTH OF GREENS RD	S	45
NORTH FWY, WEST SERVICE RD	FROM THE CENTERLINE OF W. GULF BANK TO THE CENTERLINE OF CROSSTIMBERS	S	40

Page No 45 26-Sep-07

TABLE 2 CITY OF HOUSTON

DEPARTMENT OF PUBLIC WORKS AND ENGINEERING

TRAFFIC ENGINEERING BRANCH

STREET:	ZONE LIMITS:	DIR:	SPEED:
NORTH FWY, WEST SERVICE RD	FROM THE CENTERLINE OF N. MAIN TO THE CENTERLINE OF LINK RD	S	40
NORTH FWY, HOV LANE (SOUTHBOUND)	FROM THE HOUSTON CITY LIMITS AT DOMINION PARK TO THE HOUSTON CITY LIMITS AT RANKIN RD	S	60
NORTH FWY, HOV LANE (SOUTHBOUND)	FROM THE HOUSTON CITY LIMITS AT GREENS RD TO A POINT 350 FT NORTH OF QUITMAN	S	60
NORTH FWY, HOV LANE (SOUTHBOUND)	FROM A POINT 350 FT NORTH OF QUITMAN TO THE CENTERLINE OF COMMERCE (END OF HOV LANE)	S	45
NORTH FWY, HOV LANE (NORTHBOUND)	FROM A POINT 3000 FT SOUTH OF HOGAN TO A POINT 1800 FT SOUTH OF HOGAN	N	45
NORTH FWY, HOV LANE (NORTHBOUND)	FROM A POINT 1800 FT SOUTH OF HOGAN TO A POINT 1900 FT SOUTH OF MAIN	N	35
NORTH FWY, HOV LANE (NORTHBOUND)	FROM A POINT 1900 FT SOUTH OF MAIN TO THE HOUSTON CITY LIMITS AT GREENS RD	N	60
NORTH FWY, HOV LANE (NORTHBOUND)	FROM THE HOUSTON CITY LIMITS AT RANKIN RD TO THE HOUSTON CITY LIMITS AT DOMINION PARK	N	60
NORTH LOOP EAST CONNECTING RAMP TO EASTEX FWY	NORTH LOOP EAST BOUND TO EASTEX FWY NORTHBOUND	NE	35
NORTH LOOP EAST, NORTH SERVICE RD	FROM THE CENTERLINE OF FULTON TO THE CENTERLINE OF CHAPMAN	W	45

Page No 46 26-Sep-07

TABLE 2

CITY OF HOUSTON

DEPARTMENT OF PUBLIC WORKS AND ENGINEERING

TRAFFIC ENGINEERING BRANCH

STREET:	ZONE LIMITS:	DIR:	SPEED:
NORTH LOOP EAST, NORTH SERVICE RD	FROM THE CENTERLINE OF WAVERLY TO THE CENTERLINE OF JENSEN DR	W	45
NORTH LOOP EAST, NORTH SERVICE RD	FROM THE CENTERLINE OF HIRSCH TO THE CENTERLINE OF LOCKWOOD	W	45
NORTH LOOP EAST, NORTH SERVICE RD	FROM THE CENTERLINE OF N. WAYSIDE TO THE CENTERLINE OF KELLEY	W	45
NORTH LOOP EAST, NORTH SERVICE RD	FROM THE CENTERLINE OF N. MCCARTY TO THE CENTERLINE OF GELLHORN	W	45
NORTH LOOP EAST, SOUTH SERVICE RD	FROM THE CENTERLINE OF FULTON TO THE CENTERLINE OF HARDY	E	45
NORTH LOOP EAST, SOUTH SERVICE RD	FROM THE CENTERLINE OF HIRSCH TO THE CENTERLINE OF LOCKWOOD	E	45
NORTH LOOP EAST, SOUTH SERVICE RD	FROM THE CENTERLINE OF KELLEY TO THE CENTERLINE OF N. WAYSIDE	E	45
NORTH LOOP EAST, SOUTH SERVICE RD	FROM THE CENTERLINE OF N. MCCARTY TO THE CENTERLINE OF GELLHORN	E	45
NORTH LOOP WEST, NORTH SERVICE RD	FROM THE CENTERLINE OF AIRLINE TO THE CENTERLINE OF DIRECTOR'S ROW	W	45
NORTH LOOP WEST, SOUTH SERVICE RD	FROM THE CENTERLINE OF AIRLINE TO THE CENTERLINE OF W. 18TH	E	45

Page No 47 26-Sep-07

TABLE 2

CITY OF HOUSTON

DEPARTMENT OF PUBLIC WORKS AND ENGINEERING

TRAFFIC ENGINEERING BRANCH

	REGULAR SPEED ZONES		
STREET:	ZONE LIMITS:	DIR:	SPEED:
NORTH PARK DR	FROM A POINT 1228 FT WEST OF HIDDEN PINES DRIVE TO THE CENTERLINE OF W. LAKE HOUSTON PKWY	E&W	45
NORTH PARK DR	FROM THE CENTERLINE OF SORTERS MCCLELLAN ROAD TO THE CENTERLINE OF LOOP 494	E&W	40
NORTH PARK DR.	FROM THE CENTERLINE OF W. LAKE HOUSTON PKWY TO THE CENTERLINE OF MILLS BRANCH DR	E&W	40
NORTH SAM HOUSTON PKWY EAST, NORTH SERVICE RD	FROM A POINT 280 FT EAST OF W. HARDY TO THE CENTERLINE OF THE NORTH FWY	W	45
NORTH SAM HOUSTON PKWY EAST, NORTH SERVICE RD	FROM A POINT 4000 FT EAST OF OLD HUMBLE RD TO THE CENTERLINE OF OLD HUMBLE RD	W	50
NORTH SAM HOUSTON PKWY EAST, SOUTH SERVICE RD	FROM THE CENTER LINE OF MORALES STREET TO A POINT 1100 FT EAST OF VICKERY	E	45
NORTH SAM HOUSTON PKWY EAST, SOUTH SERVICE RD	FROM THE CENTERLINE OF LEE RD TO THE CENTERLINE OF OLD HUMBLE RD	E	45
NORTH SAM HOUSTON PKWY EAST, SOUTH SERVICE RD	FROM THE CENTERLINE OF OLD HUMBLE RD TO A POINT 4000 FT EAST OF OLD HUMBLE RD	E	50
NORTH SAM HOUSTON PKWY EAST, SOUTH SERVICE RD	FROM THE CENTERLINE OF THE NORTH FWY TO A POINT 280 FT EAST OF W. HARDY	Е	45
NORTH SAM HOUSTON PKWY WEST, NORTH SERVICE RD	FROM THE CENTERLINE OF THE NORTH FWY TO A POINT 600 FT WEST OF ELLA BLVD	W	50

Page No 48 26-Sep-07

TABLE 2 CITY OF HOUSTON

DEPARTMENT OF PUBLIC WORKS AND ENGINEERING

TRAFFIC ENGINEERING BRANCH

STREET:	REGULAR SPEED ZONES <u>ZONE LIMITS:</u>	DIR:	SPEED:
NORTH SAM HOUSTON PKWY WEST, SOUTH SERVICE RD	FROM THE CENTERLINE OF THE NORTH FWY TO A POINT 600 FT WEST OF ELLA BLVD	E	50
NORTH STADIUM DR	FROM THE CENTERLINE OF S. BRAESWOOD TO THE NORTH PROPERTY LINE OF THE DOMED STADIUM	N&S	35
NORTHDALE	FROM THE CENTERLINE OF DIXIE TO THE CENTERLINE OF BELLFORT	N&S	35
NORTHWEST FWY, EAST SERVICE RD	FROM THE CENTERLINE OF DIRECTOR'S ROW TO THE CENTERLINE OF W. 34TH	N	45
NORTHWEST FWY, EAST SERVICE RD	FROM THE CENTERLINE OF W 34TH TO THE CENTERLINE OF GESSNER	N	50
NORTHWEST FWY, WEST SERVICE RD	FROM THE CENTERLINE OF GESSNER TO CENTERLINE OF W. 34TH	S	50
NORTHWEST FWY, WEST SERVICE RD	FROM THE CENTERLINE OF W. 34TH TO THE CENTERLINE OF W. 18TH	S	45
NORTHWEST FWY, HOV LANE (SOUTHBOUND)	FROM THE HOUSTON CITY LIMITS AT GESSNER TO A POINT 675 FT NORTH OF W. 43RD	S	65
NORTHWEST FWY, HOV LANE (SOUTHBOUND)	FROM A POINT 675 FT NORTH OF W. 43RD TO A POINT 600 FT SOUTH OF DACOMA	S	60
NORTHWEST FWY, HOV LANE (SOUTHBOUND)	FROM A POINT 600 FT SOUTH OF DACOMA TO A POINT 540 FT NORTH OF W. 18TH	S	35

Page No 49 26-Sep-07

TABLE 2

CITY OF HOUSTON

DEPARTMENT OF PUBLIC WORKS AND ENGINEERING

TRAFFIC ENGINEERING BRANCH

STREET:	ZONE LIMITS:	DIR:	SPEED:
NORTHWEST FWY, HOV LANE (SOUTHBOUND)	FROM A POINT 540 FT NORTH OF W. 18TH TO A POINT 2600 FT SOUTH OF HEMPSTEAD	S	55
NORTHWEST FWY, HOV LANE (SOUTHBOUND)	FROM A POINT 2600 FT SOUTH OF HEMPSTEAD TO A POINT 175 FT NORTH OF OLD KATY RD	S	45
NORTHWEST FWY, HOV LANE (SOUTHBOUND)	FROM A POINT 175 FT NORTH OF OLD KATY RD TO THE NORTHWEST TRANSIT CENTER	S	35
NORTHWEST FWY, HOV LANE (NORTHBOUND)	FROM A POINT 175 FT NORTH OF OLD KATY RD TO A POINT 140 FT NORTH OF W. 18TH	N	55
NORTHWEST FWY, HOV LANE (NORTHBOUND)	FROM A POINT 140 FT NORTH OF W. 18TH TO A POINT 540 NORTH OF W. 18TH	N	45
NORTHWEST FWY, HOV LANE (NORTHBOUND)	FROM A POINT 540 FT NORTH OF W. 18TH TO A POINT 1080 FT SOUTH OF DACOMA	N	35
NORTHWEST FWY, HOV LANE (NORTHBOUND)	FROM A POINT 1080 FT SOUTH OF DACOMA TO A POINT 1630 FT NORTH OF W. 43RD	N	60
NORTHWEST FWY, HOV LANE (NORTHBOUND)	FROM A POINT 1630 FT NORTH OF W. 43RD TO THE HOUSTON CITY LIMITS AT GESSNER	N	65
OATES RD	FROM THE CENTERLINE OF BEAUMONT RD TO THE CENTERLINE OF THE EAST FWY	N&S	40
OLD KATY RD	FROM THE WEST CITY LIMIT OF HOUSTON TO THE WEST LIMIT OF SPRING VALLEY VILLAGE	E&W	35

Page No 50 26-Sep-07

TABLE 2

CITY OF HOUSTON

DEPARTMENT OF PUBLIC WORKS AND ENGINEERING

TRAFFIC ENGINEERING BRANCH

STREET:	ZONE LIMITS:	DIR:	SPEED:
OLD SPANISH TRAIL	FROM THE CENTERLINE OF MAIN TO A POINT 845 FT EAST OF GREENBRIAR	E&W	35
OLD SPANISH TRAIL	FROM A POINT 845 FT EAST OF GREENBRIAR TO THE CENTERLINE OF ALMEDA	E&W	40
OLD SPANISH TRAIL	FROM THE CENTERLINE OF GRIGGS TO THE CENTERLINE OF TELEPHONE ROAD	E & W	40
OLD SPANISH TRAIL	FROM THE CENTERLINE OF ALMEDA TO THE CENTERLINE OF GRIGGS	E&W	35
OREM DR.	FROM THE CENTERLINE OF TELEPHONE RD TO THE CENTERLINE OF MYKAWA RD	E&W	45
WEST HOUSTON CENTER BLVD	FROM THE CENTERLINE OF WESTHEIMER TO THE CENTERLINE OF ALIEF CLODINE	N&S	35
PARK PLACE BLVD	FROM THE CENTERLINE OF TELEPHONE RD TO THE CENTERLINE OF GALVESTON RD	E&W	35
PARK ROW BLVD	FROM THE CENTERLINE OF ADDICKS SATSUMA TO THE CENTERLINE OF BARKER CYPRESS	E&W	35
PATTERSON RD	FROM THE CENTERLINE OF ADDICKS FAIRBANKS TO THE CENTERLINE OF ADDICKS SATSUMA	E&W	45
PEARLAND PARKWAY	FROM THE CENTERLINE OF SOUTH SAM HOUSTON PARKWAY EAST SOUTH SERVICE ROAD TO THE CITY LIMIT AT THE CENTERLINE OF CLEAR CREEK	N&S	50

Page No 51 26-Sep-07

TABLE 2

CITY OF HOUSTON

DEPARTMENT OF PUBLIC WORKS AND ENGINEERING

TRAFFIC ENGINEERING BRANCH

REGULAR SPEED ZONES				
STREET:	ZONE LIMITS:	<u>DIR:</u>	SPEED:	
PINELOCH	FROM THE CENTERLINE OF GALVESTON RD TO THE CENTERLINE OF SPACE CENTER	E&W	35	
PINEMONT	FROM THE CENTERLINE OF ELLA BLVD TO THE CENTERLINE OF N. SHEPHERD DR	E&W	35	
PINEMONT	FROM THE CENTERLINE OF HEMPSTEAD RD TO THE CENTERLINE OF ELLA BLVD	E&W	40	
POLK	FROM THE CENTERLINE OF HUGHES TO THE CENTERLINE OF WAYSIDE	E&W	35	
POST OAK BLVD	FROM THE CENTERLINE OF WEST LOOP SOUTH TO THE CENTERLINE OF RICHMOND AVE	N&S	35	
PROVIDENCE	FROM THE CENTERLINE OF HARDY TO THE CENTERLINE OF VINE	W	35	
RANDON RD	FROM THE CENTERLINE OF MANGUM RD TO THE CENTERLINE OF W. 43RD ST	N&S	35	
RANKIN RD	FROM THE CENTERLINE OF THE EASTEX FWY WEST SERVICE RD TO THE CENTERLINE OF HIGHMORE	E&W	45	
REED RD	FROM THE CENTERLINE OF MARTIN LUTHER KING TO THE CENTERLINE OF SOUTH FWY	E&W	40	
REED RD	FROM THE CENTERLINE OF SOUTH FWY TO THE CENTERLINE OF ALMEDA RD	E&W	45	

Page No 52 26-Sep-07

TABLE 2

CITY OF HOUSTON

DEPARTMENT OF PUBLIC WORKS AND ENGINEERING

TRAFFIC ENGINEERING BRANCH

STREET:	REGULAR SPEED ZONES	DIR:	SPEED:
RENWICK	ZONE LIMITS: FROM THE CENTERLINE OF BEECHNUT TO THE	N&S	35 35
	CENTERLINE OF WESTPARK	nas	33
RESWEBER ST	FROM THE CENTERLINE OF BROOKS ST TO THE CENTERLINE OF RUIZ ST	N&S	45
REVEILLE RD	FROM THE CENTERLINE OF TELEPHONE RD TO THE CENTERLINE OF THE GULF FWY	N&S	40
RICEVILLE SCHOOL RD	FROM THE CENTERLINE OF W. BELLFORT TO THE W. SAM HOUSTON PKWY SOUTH, NORTH SERVICE RD	N&S	35
RICHMOND AVE	FROM THE CENTERLINE OF MONTROSE TO A POINT 450 FT EAST OF ELDRIDGE PARKWAY	E&W	35
RICHMOND AVE	FROM A POINT 430 FT EAST OF PANAGARD TO THE CENTERLINE OF WESTHEIMER	E&W	35
RODGERDALE RD	FROM THE CENTERLINE OF WESTHEIMER RD TO THE CENTERLINE OF BELLAIRE BLVD	N&S	35
ROSSLYN RD	FROM THE CENTERLINE OF JUDIWAY TO THE CENTERLINE OF DUBARRY	N&S	40
RUSHCREEK DR.	NORTH FREEWAY WEST SERVICE ROAD TO SPEARS RD.	E&W	35
S. 69TH	FROM THE CENTERLINE OF POLK TO THE CENTERLINE OF HARRISBURG	N	40

Page No 53 26-Sep-07

TABLE 2

CITY OF HOUSTON

DEPARTMENT OF PUBLIC WORKS AND ENGINEERING

TRAFFIC ENGINEERING BRANCH

REGULAR SPEED ZONES					
STREET:	ZONE LIMITS:	DIR:	SPEED:		
S. 75TH ST.	FROM THE CENTERLINE OF GRIGGS TO THE CENTERLINE OF DALLAS	N&S	35		
S. BRAESWOOD	FROM THE CENTERLINE OF THE WEST LOOP SOUTH, EAST SERVICE ROAD TO THE CENTERLINE OF BISSONNET	E&W	35		
S. BRAESWOOD	FROM THE CENTERLINE OF N. STADIUM TO THE CENTERLINE OF FANNIN	E&W	35		
S. BRAESWOOD	FROM THE CENTERLINE OF KIRBY TO THE CENTERLINE OF N. STADIUM	E	35		
S. BRAESWOOD	FROM THE CENTERLINE OF KIRBY TO THE CENTERLINE OF GREENWILLOW	E&W	35		
S.DAIRY ASHFORD	FROM THE CENTERLINE OF THE BUFFALO BAYOU TO THE CENTERLINE OF W. BELLFORT	N&S	35		
S. GESSNER	FROM THE CENTERLINE OF BUFFALO BAYOU TO THE CENTERLINE OF THE W. SAM HOUSTON PKWY, NORTH SERVICE RD	N&S	35		
S. HEIGHTS BLVD	FROM THE CENTERLINE OF WASHINGTON TO THE CENTERLINE OF WAUGH DR	N&S	35		
S. KIRKWOOD	FROM THE CENTERLINE OF ALIEF CLODINE RD TO A POINT 675 FT NORTH OF SCOTTSDALE	N&S	35		
S. LAKE HOUSTON PKWY	FROM THE CENTERLINE OF WALLISVILLE ROAD TO THE NORTH CITY LIMITS OF HOUSTON	N&S	55		

Page No 54 26-Sep-07

TABLE 2

CITY OF HOUSTON

DEPARTMENT OF PUBLIC WORKS AND ENGINEERING

TRAFFIC ENGINEERING BRANCH

STREET:	REGULAR SPEED ZUNES	nin.	ODEED.
SIREEI.	ZONE LIMITS:	DIR:	<u>SPEED:</u>
S. LOCKWOOD DR	FROM THE CENTERLINE OF CANAL TO THE CENTERLINE OF CLAY	N&S	35
S. LOCKWOOD DR	FROM THE CENTERLINE OF CLAY TO THE GULF FWY EAST SERVICE RD	N	35
S. MACGREGOR WAY	FROM THE CENTERLINE OF THE SOUTH FWY TO THE CENTERLINE OF ALMEDA	Е	35
S. POST OAK RD	FROM A POINT 440 FT SOUTH OF WEST BELLFORT TO THE CENTERLINE OF MAIN	N&S	35
S. POST OAK RD	FROM THE CENTERLINE OF MAIN TO THE CENTERLINE OF W. OREM	N&S	40
S. POST OAK RD	FROM THE CENTERLINE OF W. OREM TO THE CENTERLINE OF MCHARD RD	N&S	35
S. POST OAK RD, EAST SERVICE RD	FROM A POINT 800 FT SOUTH OF W. BELLFORT TO THE CENTERLINE OF S. BRAESWOOD	N	45
S. POST OAK RD, WEST SERVICE RD	FROM THE CENTERLINE OF S. BRAESWOOD TO A POINT 800 FT SOUTH OF W. BELLFORT	S	45
S. POST OAK RD EXTENSION	FROM A POINT 426 FT NORTH OF W. BELLFORT TO THE CENTERLINE OF THE SOUTH LOOP WEST	N	50
S. POST OAK RD EXTENSION	FROM A POINT 440 FT SOUTH OF W. BELLFORT TO A POINT 426 FT NORTH OF W. BELLFORT	N	35

Page No 55 26-Sep-07

TABLE 2

CITY OF HOUSTON

DEPARTMENT OF PUBLIC WORKS AND ENGINEERING

TRAFFIC ENGINEERING BRANCH

	REGULAR SPEED ZONES		
STREET:	ZONE LIMITS:	DIR:	SPEED:
S. POST OAK RD EXTENSION	FROM A POINT 1990 FT SOUTH OF THE SOUTH LOOP WEST TO A POINT 440 FT SOUTH OF W. BELLFORT	S	45
S. POST OAK RD EXTENSION	FROM THE CENTERLINE OF THE SOUTH LOOP WEST TO A POINT 1990 FT SOUTH OF THE SOUTH LOOP WEST	S	55
S. RICE AVE	FROM THE CENTERLINE OF W. ALABAMA TO THE CENTERLINE OF ELM	N&S	35
S. RICHEY RD	FROM HOUSTON'S EAST CITY LIMIT AT PASADENA TO HOUSTON'S SOUTH CITY LIMIT AT THE CITY LIMIT OF S. HOUSTON	E&W	35
S. SHAVER RD	FROM THE CENTERLINE OF GALVESTON RD TO THE CENTERLINE OF THE GULF FWY	E&W	45
S. SHAVER RD	FROM THE CENTERLINE OF GALVESTON RD TO THE EAST CITY LIMIT	N&S	40
S. VICTORY	FROM THE CENTERLINE OF WHEATLEY TO THE CENTERLINE OF ALABONSON	E&W	35
S. VICTORY	FROM THE CENTERLINE OF BANJO TO THE CENTERLINE OF WHEATLEY	E	35
S. VOSS	FROM THE CENTERLINE OF WESTHEIMER TO THE SOUTH CITY LIMIT OF HUNTERS CREEK VILLAGE	N&S	35
S. WAYSIDE	FROM THE CENTERLINE OF HARRISBURG TO THE CENTERLINE OF TELEPHONE ROAD	N&S	40

Page No 56 26-Sep-07

TABLE 2

CITY OF HOUSTON

DEPARTMENT OF PUBLIC WORKS AND ENGINEERING

TRAFFIC ENGINEERING BRANCH

REGULAR SPEED ZONES				
STREET:	ZONE LIMITS:	<u>DIR:</u>	SPEED:	
S. WAYSIDE	FROM THE CENTERLINE OF TELEPHONE ROAD TO THE CENTERLINE OF DIXIE	N &S	35	
SABO RD	FROM THE CENTERLINE OF FUQUA TO THE CENTERLINE OF SOUTH SAM HOUSTON PARKWAY EAST	N&S	35	
SAGE RD	FROM THE CENTERLINE OF S. RICE AVE TO THE CENTERLINE OF SAN FELIPE	N&S	35	
SAMPSON	FROM THE CENTERLINE OF POLK TO THE CENTERLINE OF NAVIGATION	S	35	
SAN FELIPE	FROM THE CENTERLINE OF THE WEST LOOP SOUTH, WEST SERVICE RD TO THE CENTERLINE OF WOODWAY	E&W	35	
SATURN LANE	FROM THE CENTERLINE OF BAY AREA BLVD TO THE CENTERLINE OF HERCULES	N&S	35	
SATURN LANE	FROM THE CENTERLINE OF HERCULES TO THE CENTERLINE OF NASA RD 1	N&S	45	
SAUMS	FROM THE CENTERLINE OF BARKER CYPRESS TO THE CENTERLINE OF WEST PARKVIEW DR	E&W	40	
SCARSDALE	FROM THE CENTERLINE OF THE GULF FWY WEST SERVICE RD TO THE CENTERLINE OF SAGEGLEN	E&W	35	
SCARSDALE	FROM THE CENTERLINE OF GALVESTON RD TO THE CENTERLINE OF THE GULF FWY EAST SERVICE RD	E&W	50	

Page No 57 26-Sep-07

TABLE 2

CITY OF HOUSTON

DEPARTMENT OF PUBLIC WORKS AND ENGINEERING

TRAFFIC ENGINEERING BRANCH

REGULAR SPEED ZONES				
STREET:	ZONE LIMITS:	DIR:	SPEED:	
SCOTT	FROM THE CENTERLINE OF POLK TO THE CENTERLINE OF SOUTH ACRES	N&S	35	
SELINSKY	FROM THE CENTERLINE OF MARTINDALE TO THE CENTERLINE OF JUTLAND	E&W	35	
SHARMON RD	FROM THE CENTER LINE OF GREENS PKWY TO A POINT 760 FT SOUTH OF GREENS PKWY	N&S	35	
SHEA	FROM THE CENTERLINE OF VINE TO THE CENTERLINE OF N. MAIN	W	35	
SHEPHERD	FROM THE SOUTH END OF THE OVERPASS AT BUFFALO BAYOU TO THE CENTERLINE OF DICKSON	N&S	35	
SHEPHERD	FROM THE CENTERLINE OF DICKSON TO THE CENTERLINE OF THE KATY FREEWAY	N	35	
SHERWOOD FOREST	FROM THE CENTERLINE OF OLD KATY RD TO THE CENTERLINE OF CHATTERTON	N&S	35	
SMITH RD	FROM THE CENTERLINE OF E. LAKE HOUSTON PKWY TO A POINT 2600 FT EAST OF E. LAKE HOUSTON PKWY	E&W	40	
SORTERS MCCLELLAN ROAD	FROM THE CENTERLINE OF MCCLELLAN CIRCLE TO A POINT 170 FT NORTH OF ROYSTON DR	N&S	45	
SORTERS MCCLELLAN ROAD	FROM THE CENTERLINE OF THE EASTEX FWY TO THE CENTERLINE OF MCCLELLAN CIRCLE	E&W	35	

Page No 58 26-Sep-07

TABLE 2

CITY OF HOUSTON

DEPARTMENT OF PUBLIC WORKS AND ENGINEERING

TRAFFIC ENGINEERING BRANCH

STREET:	ZONE LIMITS:	DIR:	SPEED:
SOUTH ACRES DR	FROM THE CENTERLINE OF MYKAWA TO THE CENTERLINE OF CULLEN	E&W	35
SOUTH FWY, EAST SERVICE RD	FROM THE CENTERLINE OF WHEELER TO THE CENTERLINE OF S. MACGREGOR	N	35
SOUTH FWY, EAST SERVICE RD	FROM THE CENTERLINE OF HOLCOMBE TO THE CENTERLINE OF YELLOWSTONE	N	35
SOUTH FWY, EAST SERVICE RD	FROM THE CENTERLINE OF HOLLY HALL TO THE CENTERLINE OF SOUTH LOOP EAST NORTH SERVICE RD	N	35
SOUTH FWY, EAST SERVICE RD	FROM THE CENTERLINE OF HOLMES RD TO THE CENTERLINE OF BELLFORT	N	35
SOUTH FWY, EAST SERVICE RD	FROM A POINT 1584 FT SOUTH OF OREM DRIVE TO A POINT 1584 FT NORTH OF OREM DRIVE	N	35
SOUTH FWY, EAST SERVICE RD	FROM A POINT 1584 FT SOUTH OF ALMEDA GENOA TO A POINT 1584 FT NORTH OF ALMEDA GENOA	N	35
SOUTH FWY , WEST SERVICE RD	FROM A POINT 1584 FT NORTH OF OREM DRIVE TO A POINT 1584 FT SOUTH OF OREM DRIVE	S	35
SOUTH FWY , EAST SERVICE RD	FROM THE CENTERLINE OF ALMEDA GENOA TO THE CENTERLINE OF FELLOWS RD	N&S	50
SOUTH FWY , WEST SERVICE RD	FROM A POINT 1584 FT NORTH OF ALMEDA GENOA TO A POINT 1584 FT SOUTH OF ALMEDA GENOA	S	35

Page No 59 26-Sep-07

TABLE 2 CITY OF HOUSTON

DEPARTMENT OF PUBLIC WORKS AND ENGINEERING

TRAFFIC ENGINEERING BRANCH

	REGULAR SPEED ZUNES		
STREET:	ZONE LIMITS:	<u>DIR:</u>	SPEED:
SOUTH FWY, WEST SERVICE RD	FROM THE CENTERLINE OF HOLMES RD TO THE CENTERLINE OF BELLFORT	S	35
SOUTH FWY, WEST SERVICE RD	FROM THE CENTERLINE OF WHEELER TO THE CENTERLINE OF S. MACGREGOR	S	35
SOUTH FWY, WEST SERVICE RD	FROM THE CENTERLINE OF HOLCOMBE TO THE CENTERLINE OF YELLOWSTONE	S	35
SOUTH FWY, WEST SERVICE RD	FROM THE CENTERLINE OF HOLLY HALL TO THE CENTERLINE OF THE SOUTH LOOP EAST	S	35
SOUTH LOOP EAST, NORTH SERVICE RD	FROM THE CENTERLINE OF THE GULF FWY, EAST SERVICE RD TO THE LA PORTE FWY SOUTH SERVICE RD	W	45
SOUTH LOOP EAST, NORTH SERVICE ROAD	FROM THE CENTERLINE OF WOODRIDGE TO THE CENTERLINE OF LONG DR	W	45
SOUTH LOOP EAST, NORTH SERVICE ROAD	FROM THE CENTERLINE OF MYKAWA TO THE CENTERLINE OF HOLMES	W	45
SOUTH LOOP EAST, NORTH SERVICE RD	FROM THE CENTERLINE OF SCOTT TO THE CENTERLINE OF SPRINGHILL	W	45
SOUTH LOOP EAST, SOUTH SERVICE RD	FROM THE CENTERLINE OF CANNON TO THE CENTERLINE OF SCOTT	E	45
SOUTH LOOP EAST, SOUTH SERVICE RD	FROM THE CENTERLINE OF HOLMES TO THE CENTERLINE OF MYKAWA	E	45

Page No 60 26-Sep-07

TABLE 2

CITY OF HOUSTON

DEPARTMENT OF PUBLIC WORKS AND ENGINEERING

TRAFFIC ENGINEERING BRANCH

	REGULAR SPEED ZUNES		
STREET:	ZONE LIMITS:	DIR:	SPEED:
SOUTH LOOP EAST, SOUTH SERVICE RD	FROM THE CENTERLINE OF LONG DR. TO THE CENTERLINE OF WOODRIDGE	E	45
SOUTH LOOP EAST, SOUTH SERVICE RD	FROM THE CENTERLINE OF THE GULF FWY, EAST SERVICE RD TO THE LA PORTE FWY, SOUTH SERVICE RD	Е	45
SOUTH LOOP WEST, NORTH SERVICE RD	FROM THE CENTERLINE OF ALMEDA TO THE CENTERLINE OF THE WEST LOOP SOUTH FWY	W	45
SOUTH LOOP WEST, SOUTH SERVICE RD	FROM THE CENTERLINE OF THE WEST LOOP SOUTH FWY TO THE CENTERLINE OF ALMEDA	Е	45
SOUTH SAM HOUSTON PKWY EAST, NORTH SERVICE RD	FROM A POINT 500 FT WEST OF BLACKHAWK TO THE CENTERLINE OF CULLEN BLVD	W	50
SOUTH SAM HOUSTON PKWY EAST, NORTH SERVICE RD	FROM THE CENTERLINE OF THE GULF FWY TO THE CENTERLINE OF KIRKVILLE	W	50
SOUTH SAM HOUSTON PKWY EAST, SOUTH SERVICE RD	FROM THE CENTERLINE OF THE GULF FREEWAY TO THE CENTERLINE OF KIRKVILLE	E	50
SOUTH SAM HOUSTON PKWY EAST, SOUTH SERVICE RD	FROM A POINT 500 FEET WEST OF BLACKHAWK TO THE CENTERLINE OF CULLEN BLVD	. E	50
SOUTH SAM HOUSTON PKWY WEST, NORTH SERVICE RD	FROM THE CENTERLINE OF RICEVILLE SCHOOL RD TO THE CENTERLINE OF THE SOUTHWEST FREEWAY	W	45
SOUTH SAM HOUSTON PKWY WEST, NORTH SERVICE RD	FROM THE CENTERLINE OF MAIN TO THE CENTERLINE OF RIDGECROFT	W	50

Page No 61 26-Sep-07

TABLE 2

CITY OF HOUSTON

DEPARTMENT OF PUBLIC WORKS AND ENGINEERING

TRAFFIC ENGINEERING BRANCH

STREET:	ZONE LIMITS:	DIR:	SPEED:
SOUTH SAM HOUSTON PKWY WEST, SOUTH SERVICE RD	FROM THE CENTERLINE OF THE SOUTHWEST FWY TO THE CENTERLINE OF RICEVILLE SCHOOL RD	Е	45
SOUTH SAM HOUSTON PKWY WEST, SOUTH SERVICE RD	FROM THE CENTERLINE OF MAIN TO THE CENTERLINE OF RIDGECROFT	Е	50
SOUTHWEST FWY HOV LANE (EASTBOUND)	FROM A POINT 1700 FT SOUTH OF BELLFORT TO A POINT 770 FT NORTH OF STANCLIFF	Е	70
SOUTHWEST FWY HOV LANE (EASTBOUND)	FROM A POINT 770 FT NORTH OF STANCLIFF TO A POINT 1690 FT WEST OF THE WEST LOOP SOUTH	Е	65
SOUTHWEST FWY HOV LANE (EASTBOUND)	FROM A POINT 1690 FT WEST OF WEST LOOP SOUTH TO A POINT 1790 FT EAST OF WEST LOOP SOUTH	Е	45
SOUTHWEST FWY HOV LANE (EASTBOUND)	FROM A POINT 1790 FT EAST OF WEST LOOP SOUTH TO A POINT 1000 FT WEST OF SOUTH SHEPHERD	E	60
SOUTHWEST FWY HOV LANE (WESTBOUND)	FROM A POINT 1000 FT WEST OF SHEPHERD TO A POINT 1460 FT EAST OF WEST LOOP SOUTH	W	60
SOUTHWEST FWY HOV LANE (WESTBOUND)	FROM A POINT 1460 FT EAST OF WEST LOOP SOUTH TO A POINT 1935 FT WEST OF WEST LOOP SOUTH	W	45
SOUTHWEST FWY HOV LANE (WESTBOUND)	FROM A POINT 1935 FT WEST OF WEST LOOP SOUTH TO A POINT 800 FT EAST OF HILLCROFT	W	60
SOUTHWEST FWY HOV LANE (WESTBOUND)	FROM A POINT 800 FT EAST OF HILLCROFT TO A POINT 1700 FT SOUTH OF BELLFORT	W	65

Page No 62 26-Sep-07

TABLE 2

CITY OF HOUSTON

DEPARTMENT OF PUBLIC WORKS AND ENGINEERING

TRAFFIC ENGINEERING BRANCH

REGULAR SPEED ZONES				
STREET:	ZONE LIMITS:	<u>DIR:</u>	SPEED:	
SOUTHWEST FWY, EAST SERVICE RD	FROM THE CENTERLINE OF CHIMNEY ROCK TO THE FORT BEND COUNTY LINE	N	45	
SOUTHWEST FWY, EAST SERVICE RD	FROM THE CENTERLINE OF KIRBY DR. TO THE CENTERLINE OF WESTPARK DR	N	45	
SOUTHWEST FWY, EAST SERVICE RD	FROM THE CENTERLINE OF S. SHEPHERD TO THE CENTERLINE OF KIRBY DR.	N	40	
SOUTHWEST FWY, WEST SERVICE RD	FROM THE CENTERLINE OF S. SHEPHERD TO THE CENTERLINE OF KIRBY DR.	S	40	
SOUTHWEST FWY, WEST SERVICE RD	FROM THE CENTERLINE OF KIRBY DR. TO THE CENTERLINE OF NEWCASTLE	S	45	
SOUTHWEST FWY, WEST SERVICE RD	FROM THE CENTERLINE OF S. RICE TO THE FORT BEND COUNTY LINE	S	45	
SPACE CENTER BLVD	FROM A POINT 1343 FT SOUTH OF W. LINKAGE RD TO THE CENTERLINE OF GENOA RED BLUFF ROAD	N&S	40	
SPUR 5, EAST SERVICE ROAD	FROM THE CENTERLINE OF OLD SPANISH TRAIL (OST) TO THE GULF FREEWAY	N	50	
SPUR 5, WEST SERVICE ROAD	FROM THE GULF FREEWAY TO THE CENTERLINE OF OLD SPANISH TRAIL (OST)	S	50	
STANCLIFF	FROM THE CENTERLINE OF THE SOUTHWEST FWY WEST SERVICE RD TO THE CENTERLINE OF WILCREST	E&W	35	

Page No 63 26-Sep-07

TABLE 2

CITY OF HOUSTON

DEPARTMENT OF PUBLIC WORKS AND ENGINEERING

TRAFFIC ENGINEERING BRANCH

STREET:	ZONE LIMITS:	DIR:	SPEED:
STAFF SGT. MACARIO GARCIA DR	FROM THE CENTERLINE OF HARRISBURG TO THE CENTERLINE OF AVE W	N	40
STATE HWY 6	FROM A POINT 898 FT SOUTH OF CLAY RD TO THE CENTERLINE OF PINE FOREST	N&S	50
STATE HWY 6	FROM THE CITY LIMIT(LONGENBAUGH) TO A POINT 898 FT SOUTH OF CLAY RD	N&S	40
STATE HWY 6	FROM THE CENTERLINE OF PINE FOREST LANE TO THE CENTERLINE OF PARK ROW	N&S	55
STATE HWY 6	FROM THE CENTERLINE OF PARK ROW TO THE CITY LIMIT(BEECHNUT)	N&S	45
STELLA LINK RD	FROM THE CENTERLINE OF MAIN ST TO THE CITY LIMIT OF SOUTHSIDE PLACE	N&S	35
STUDEMONT	FROM THE CENTERLINE OF THE WHITE OAK BAYOU TO THE CENTERLINE OF ALLEN PKWY	N&S	35
SYNOTT RD	FROM THE CENTERLINE OF WESTHEIMER TO THE CENTERLINE OF BELLAIRE BLVD	N&S	35
SYNOTT RD	FROM THE CENTERLINE OF BELLAIRE BLVD TO A POINT 100 FT SOUTH OF WILDE GLEN	N&S	40
SYNOTT RD	FROM KEEGANS BAYOU TO THE CENTER LINE OF W. BELLFORT AVENUE	N&S	45

Page No 64 26-Sep-07

TABLE 2

CITY OF HOUSTON

DEPARTMENT OF PUBLIC WORKS AND ENGINEERING

TRAFFIC ENGINEERING BRANCH

REGULAR SPEED ZONES				
STREET:	ZONE LIMITS:	DIR:	SPEED:	
T C JESTER	FROM THE CENTERLINE OF WHITE OAK BAYOU TO THE CENTERLINE OF WASHINGTON AVE	N&S	35	
T C JESTER	FROM THE CENTERLINE OF W. 43RD TO THE CENTERLINE OF VICTORY DRIVE	N&S	35	
TANNER RD	FROM THE CENTERLINE OF GESSNER TO THE CENTERLINE OF CAMPBELL RD	E&W	40	
TANNER RD	FROM THE CENTERLINE OF GESSNER TO TRIWAY	E&W	35	
TELEPHONE RD	FROM THE CENTERLINE OF GULF FWY SOUTH SERVICE RD TO THE INTERSECTION OF AIRPORT BLVD	N&S	35	
TELEPHONE RD	FROM THE INTERSECTION OF AIRPORT BLVD TO THE SOUTH CITY LIMITS	N&S	45	
TIDWELL RD	FROM THE CENTERLINE OF AIRLINE TO THE EAST CITY LIMIT	E&W	40	
TOMBALL PKWY, EAST SERVICE RD	FROM THE CENTERLINE OF THE RAILROAD TRACKS IN THE 16300 BLOCK OF TOMBALL PKWY 11300 FT NORTH OF HIGHLIFE DR TO THE CENTERLINE OF GRANT RD	N	50	
TOMBALL PKWY, WEST SERVICE RD	FROM THE CENTERLINE OF GRANT RD TO THE CENTERLINE OF THE RAILROAD TRACKS IN THE 16300 BLOCK OF TOMBALL PKWY 11300 FT NORTH OF HIGHLIFE DR	S	50	
TURNING BASIN DR	FROM THE CENTERLINE OF FLAGSHIP TO THE CENTERLINE OF INDUSTRIAL	N&S	45	

Page No 65 26-Sep-07

TABLE 2

CITY OF HOUSTON

DEPARTMENT OF PUBLIC WORKS AND ENGINEERING

TRAFFIC ENGINEERING BRANCH

STREET:	REGULAR SPEED ZONES ZONE LIMITS:	DIR:	SPEED:
UVALDE ST	FROM THE NORTH CITY LIMIT TO THE CENTERLINE OF THE EAST FWY	N&S	35
VETERANS MEMORIAL	FROM THE CENTERLINE OF W. MOUNT HOUSTON TO THE CENTERLINE OF N. SHEPHERD	N&S	45
VICKERY	FROM THE CENTERLINE OF NORTH SAM HOUSTON PARKWAY EAST TO THE CENTERLINE OF GREENS RD	N&S	40
VICTORY	FROM A POINT 400 FT WEST OF STUEBNER-AIRLINE TO THE CENTERLINE OF BANJO	E&W	35
W. 11TH ST	FROM THE CENTERLINE OF HEMPSTEAD TO THE CENTERLINE OF N. SHEPHERD	E&W	35
W. 18TH ST	FROM THE CENTERLINE OF ELLA TO THE CENTERLINE OF MANGUM RD	E&W	35
W. 34TH ST	FROM THE CENTERLINE OF N. SHEPHERD TO THE CENTERLINE OF HEMPSTEAD RD	E&W	35
W. 43RD	FROM THE CENTERLINE OF ELLA TO THE CENTERLINE OF BINGLE	E&W	35
W. 43RD	FROM THE CENTERLINE OF BINGLE TO THE CENTERLINE OF HEMPSTEAD RD	E&W	40
W. AIRPORT BLVD	FROM THE CENTERLINE OF CHIMNEY ROCK TO A POINT 175 FT EAST OF RAVENSWORTH	E&W	35

Page No 66 26-Sep-07

TABLE 2

CITY OF HOUSTON

DEPARTMENT OF PUBLIC WORKS AND ENGINEERING

TRAFFIC ENGINEERING BRANCH

	REGULAR SPEED ZONES				
STREET:	ZONE LIMITS:	<u>DIR:</u>	SPEED:		
W. ALABAMA	FROM THE CENTERLINE OF WESLAYAN TO THE CENTERLINE OF KIRBY DR.	E&W	35		
W. BAY AREA BLVD	FROM THE CENTERLINE OF GULF FREEWAY WEST SERVICE ROAD TO THE CENTERLINE OF HERITAGE COLONY CT.	E&W	40		
W. BELLFORT AVE	FROM THE CENTERLINE OF THE SOUTH FREEWAY TO THE CENTERLINE OF BUFFALO SPEEDWAY	E&W	35		
W. BELLFORT AVE	FROM THE CENTERLINE OF STELLA LINK TO A POINT 1080 FT WEST OF SYNOTT RD.	E&W	35		
W. CAVALCADE	FROM THE CENTERLINE OF THE NORTH FWY TO THE CENTERLINE OF N. MAIN	E&W	35		
W. CROSSTIMBERS	FROM THE CENTERLINE OF YALE TO THE CENTERLINE OF N. SHEPHERD	E&W	35		
W. EL DORADO	FROM THE CENTERLINE OF THE GULF FREEWAY WEST SERVICE ROAD TO THE CENTERLINE OF BEAMER ROAD	E&W	40		
W. FUQUA	FROM THE CENTERLINE OF FONDREN TO THE CENTERLINE OF BLUE RIDGE ROAD	E&W	35		
W. FUQUA	FROM THE CENTERLINE OF ALMEDA RD TO THE CENTERLINE OF S. POST OAK RD	E&W	40		
W. GREENS LOOP	FROM A POINT 770 FT WEST OF THE CENTER LINE OF GREENS CROSSING BLVD TO THE CENTERLINE OF GEARS RD	E&W	35		

Page No 67 26-Sep-07

TABLE 2

CITY OF HOUSTON

DEPARTMENT OF PUBLIC WORKS AND ENGINEERING

TRAFFIC ENGINEERING BRANCH

	REGULAR SPEED ZONES		
STREET:	ZONE LIMITS:	<u>DIR:</u>	SPEED:
W. GREENS RD	FROM THE CENTERLINE OF THE NORTH FWY EAST SERVICE RD TO A POINT 770 FT WEST OF THE CENTER LINE OF GREENS CROSSING BLVD	E&W	35
W. GULF BANK	FROM A POINT 450 FT WEST OF GREEN LAWN TO THE CENTERLINE OF W. MONTGOMERY RD	E&W	40
W. GULF BANK	FROM THE CENTERLINE OF SWEETWATER TO THE NORTH FWY EAST SERVICE RD	E&W	35
W.HARDY	FROM A POINT 360 FT NORTH OF LANGWICK TO THE CENTERLINE OF THE N. SAM HOUSTON PKWY EAST	N&S	40
W. HARDY	FROM THE CENTERLINE OF N. SAM HOUSTON PKWY EAST TO THE CENTERLINE OF ALDINE BENDER	N&S	45
W. HARDY	FROM THE CENTERLINE OF HALLS BAYOU TO THE CENTERLINE OF E. CROSSTIMBERS	S	40
W.HOLCOMBE BLVD	FROM THE CENTERLINE OF KIRBY DR TO THE CENTERLINE OF MAIN	E&W	35
W. LAKE HOUSTON PKWY	FROM THE CENTERLINE OF GARDENWOOD DRIVE TO THE CENTERLINE OF THE SAN JACINTO RIVER	N & S	40
W. LAKE HOUSTON PKWY	FROM A POINT 1115 FT NORTH OF THE CENTERLINE OF BRONCROFT TO A POINT 4770 FT NORTH OF BRONCROFT AT THE SOUTH RIGHT-OF-WAY OF THE RAILROAD TRACKS OVERPASS BRIDGE	N&S	45
W. LITTLE YORK RD	FROM THE CENTERLINE OF THE NORTHLINE TO THE CENTERLINE OF N. HOUSTON ROSSLYN	E&W	35

Page No 68 26-Sep-07

TABLE 2

CITY OF HOUSTON

DEPARTMENT OF PUBLIC WORKS AND ENGINEERING

TRAFFIC ENGINEERING BRANCH

	REGULAR SPEED ZONES		
STREET:	ZONE LIMITS:	DIR:	SPEED:
W. LITTLE YORK RD	FROM THE CENTERLINE OF N. HOUSTON ROSSLYN TO A POINT 615 FT WEST OF LANGFIELD	E&W	40
W. LITTLE YORK RD	FROM THE CENTERLINE OF HEMPSTEAD ROAD TO THE WEST CITY LIMIT OF HOUSTON	E&W	40
W. MONTGOMERY	FROM THE CENTERLINE OF W. TIDWELL RD TO THE NORTH CITY LIMITS 70 FT NORTH OF W GULF BANK	N&S	35
W. MONGOMERY	FROM THE CENTERLINE OF N.HOUSTON ROSSLYN RD. TO THE CENTERLINE OF ANTOINE	N&S	50
W MOUNT HOUSTON RD	FROM THE CENTERLINE OF SWEETWATER TO THE CENTERLINE OF NORTH FREEWAY	E&W	35
W. OREM DR	FROM THE CENTERLINE OF ALMEDA TO THE CENTERLINE OF FONDREN	E&W	40
W.PARKER	FROM THE CENTERLINE OF NORTH FREEWAY WEST SERVICE ROAD TO THE CENTERLINE OF N. SHEPHERD	E&W	35
W.RANKIN RD	FROM THE CENTERLINE OF SPEARS RD TO A POINT 200 FT EAST OF THE NORTH FWY EAST SERVICE RD	E&W	40
W.T C JESTER	FROM THE CENTERLINE OF THE WHITE OAK BAYOU TO THE CENTERLINE OF W. 43RD	N&S	35
W.TIDWELL RD	FROM THE CENTERLINE OF LITTLE WHITE OAK BAYOU TO THE CENTERLINE OF N. SHEPHERD	E&W	35

Page No 69 26-Sep-07

TABLE 2

CITY OF HOUSTON

DEPARTMENT OF PUBLIC WORKS AND ENGINEERING

TRAFFIC ENGINEERING BRANCH

REGULAR SPEED ZONES				
STREET:	ZONE LIMITS:	DIR:	SPEED:	
W.TIDWELL RD	FROM THE CENTERLINE OF N. SHEPHERD TO THE CENTERLINE OF T.C. JESTER	E&W	40	
W.TIDWELL RD	FROM THE CENTERLINE OF T.C. JESTER TO THE CENTERLINE OF HEMPSTEAD	E&W	35	
W.TIDWELL RD	FROM THE CENTERLINE OF HEMPSTEAD TO THE CENTERLINE OF CAMPBELL	E&W	40	
WACO	FROM THE CENTERLINE OF GUNTER TO THE CENTERLINE OF LIBERTY RD	N&S	35	
WALLISVILLE RD	FROM THE CENTERLINE OF GREENS BAYOU TO A POINT 500 FT EAST OF THE RAILROAD TRACKS IN THE 7600 BLOCK OF WALLISVILLE RD	E&W	45	
WALLISVILLE RD	FROM A POINT 500 FT EAST OF THE RAILROAD TRACKS IN THE 7600 BLOCK OF WALLISVILLE RD TO THE CENTERLINE OF SAKOWITZ	E&W	35	
WASHINGTON AVE	FROM THE CENTERLINE OF HEMPSTEAD RD TO THE CENTERLINE OF KATY FWY	N&S	35	
WASHINGTON AVE	FROM THE CENTERLINE OF ARNOT TO THE CENTERLINE OF KATY FWY	N	35	
WATONGA	FROM THE CENTERLINE OF MANGUM TO THE CENTERLINE OF T.C. JESTER	N&S	35	
WAUGH DR	FROM THE CENTERLINE OF ALLEN PKWY TO THE CENTERLINE OF WASHINGTON	N&S	35	

Page No 70 26-Sep-07

TABLE 2

CITY OF HOUSTON

DEPARTMENT OF PUBLIC WORKS AND ENGINEERING

TRAFFIC ENGINEERING BRANCH

STREET:	ZONE LIMITS:	DIR:	SPEED:
WAYSIDE	FROM THE CENTERLINE OF AVE W TO THE CENTERLINE OF HARRISBURG	S	40
WESLAYAN	FROM THE CENTERLINE OF BISSONNET TO THE CENTERLINE OF WESTHEIMER	N&S	35
WEST LOOP NORTH, EAST SERVICE RD	FROM THE CENTERLINE OF BUFFALO BAYOU TO THE CENTERLINE OF MEMORIAL DR	N	45
WEST LOOP NORTH, EAST SERVICE RD	FROM THE CENTERLINE OF OLD KATY RD TO THE CENTERLINE OF W. 18TH ST	N	45
WEST LOOP NORTH, WEST SERVICE RD	FROM THE CENTERLINE OF BUFFALO BAYOU TO THE CENTERLINE OF MEMORIAL DR	S	45
WEST LOOP NORTH, WEST SERVICE RD	FROM THE CENTERLINE OF W. 18TH ST TO THE CENTERLINE OF HEMPSTEAD ROAD	S	45
WEST LOOP SOUTH, EAST SERVICE RD	FROM THE NORTH CITY LIMIT OF BELLAIRE TO THE CENTERLINE OF WESTPARK	N	45
WEST LOOP SOUTH, EAST SERVICE RD	FROM THE CENTERLINE OF RICHMOND AVE. TO THE CENTERLINE OF BUFFALO BAYOU	N	45
WEST LOOP SOUTH, EAST SERVICE RD	FROM THE SOUTH CITY LIMIT OF BELLAIRE TO THE CENTERLINE OF S. BRAESWOOD	N	45
WEST LOOP SOUTH, WEST SERVICE RD	FROM THE NORTH CITY LIMIT OF BELLAIRE TO THE CENTERLINE OF WESTPARK	S	45

Page No 71 26-Sep-07

TABLE 2

CITY OF HOUSTON

DEPARTMENT OF PUBLIC WORKS AND ENGINEERING

TRAFFIC ENGINEERING BRANCH

REGULAR SPEED ZONES				
STREET:	ZONE LIMITS:	<u>DIR:</u>	SPEED:	
WEST LOOP SOUTH, WEST SERVICE RD	FROM THE CENTERLINE OF BUFFALO BAYOU TO THE CENTERLINE OF POST OAK BLVD.	S	45	
WEST LOOP SOUTH, WEST SERVICE RD	FROM THE SOUTH CITY LIMIT OF BELLAIRE TO THE CENTERLINE OF S. BRAESWOOD	S	45	
WEST RD	FROM THE CENTERLINE OF NORTH FWY TO THE CENTERLINE OF AIRLINE	E&W	40	
WEST SAM HOUSTON PKWY SOUTH EAST SERVICE RD	FROM A POINT 317 FT SOUTH OF BRIAR FOREST TO THE CENTERLINE OF BUFFALO BAYOU	N	40	
WEST SAM HOUSTON PKWY NORTH, EAST SERVICE RD	FROM THE CENTERLINE OF OLD KATY RD TO THE NORTH CITY LIMITS(HEMPSTEAD RD)	N	45	
WEST SAM HOUSTON PKWY NORTH, EAST SERVICE RD	FROM THE CENTERLINE OF BUFFALO BAYOU TO THE CENTERLINE OFOLD KATY RD	N	40	
WEST SAM HOUSTON PKWY NORTH, EAST SERVICE RD	FROM THE CENTERLINE OF KIMBERLEY TO THE CENTERLINE OF BOHEME	N	35	
WEST SAM HOUSTON PKWY NORTH, EAST SERVICE RD	FROM THE CENTERLINE OF BOHEME TO THE CENTERLINE OF BRIAR HILL DR	N	40	
WEST SAM HOUSTON PKWY SOUTH, EAST SERVICE RD	FROM THE CENTERLINE OF THE SOUTHWEST FWY TO A POINT 317 FT SOUTH OF BRIAR FOREST	N	45	
WEST SAM HOUSTON PKWY NORTH, WEST SERVICE RD	FROM THE NORTH CITY LIMIT(HEMPSTREAD RD) TO THE CENTERLINE OF OLD KATY RD	S	45	

Page No 72 26-Sep-07

TABLE 2

CITY OF HOUSTON

DEPARTMENT OF PUBLIC WORKS AND ENGINEERING

TRAFFIC ENGINEERING BRANCH

STREET:	ZONE LIMITS:	DIR:	SPEED:
WEST SAM HOUSTON PKWY NORTH, WEST SERVICE RD	FROM THE CENTERLINE OF OLD KATY ROAD TO THE CENTERLINE OF BUFFALO BAYOU	S	40
WEST SAM HOUSTON PKWY SOUTH, WEST SERVICE RD	FROM THE CENTERLINE OF BUFFALO BAYOU TO 317 FT SOUTH OF BRIAR FOREST	S	40
WEST SAM HOUSTON PKWY SOUTH, WEST SERVICE RD	FROM A POINT 317 ST SOUTH OF BRIAR FOREST TO THE CENTERLINE OF THE SOUTHWEST FREEWAY	S	45
WESTCOTT	FROM THE CENTERLINE OF ARNOT TO THE CENTER LINE OF MEMORIAL DR	N&S	35
WESTCOTT	FROM THE CENTERLINE OF THE KATY FWY SOUTH SERVICE RD TO THE CENTERLINE OF ARNOT	S	35
WESTHEIMER	FROM THE CENTERLINE OF BUFFALO SPDWY TO THE CENTERLINE OF RODGERDALE	E&W	35
WESTHEIMER	FROM THE CENTERLINE OF RODGERDALE TO A POINT 220 FT EAST OF ELDRIDGE PKWY	E&W	40
WESTHEIMER	FROM A POINT 600 FT WEST OF ELDRIDGE PKWY TO CENTERLINE OF RICHMOND AVE	E&W	40
WESTHEIMER	FROM THE CENTERLINE OF RICHMOND AVE TO A POINT 240 FT NORTH OF S. RICHMOND	E&W	55
WESTHEIMER PKWY	FROM THE CENTERLINE OF WESTHEIMER RD TO THE WESTERN CITY LIMITS	E&W	40

Page No 73 26-Sep-07

TABLE 2

CITY OF HOUSTON

DEPARTMENT OF PUBLIC WORKS AND ENGINEERING

TRAFFIC ENGINEERING BRANCH

CONTRACTOR	REGULAR SPEED ZONES		
STREET:	ZONE LIMITS:	<u>DIR:</u>	SPEED:
WESTPARK	FROM THE CENTERLINE OF KIRBY TO THE CENTERLINE OF EDLOE	E&W	35
WESTPARK	FROM THE CENTERLINE OF EDLOE TO THE CENTERLINE OF S. GESSNER	E&W	40
WESTPARK	FROM THE CENTERLINE OF S. GESSNER TO THE CENTERLINE OF WILCREST	E&W	35
WESTVIEW DR	FROM THE INTERSECTION OF CONRAD SAUER TO THE INTERSECTION OF SHADOWDALE	E&W	35
WESTVIEW DR	FROM THE INTERSECTION OF THE WEST SAM HOUSTON PARKWAY SOUTH TO THE INTERSECTION OF BRITTMORE	E&W	35
WESTVIEW	FROM THE CENTERLINE OF N. POST OAK TO THE CENTERLINE OF WIRT RD	E&W	35
WESTVIEW	FROM THE INTERSECTION OF CAMPBELL ROAD TO THE INTERSECTION OF BLALOCK	E&W	35
WHEATLEY	FROM THE CENTERLINE OF CREEKMONT TO THE CENTERLINE OF W. LITTLE YORK	N&S	35
WHEELER	FROM THE CENTERLINE OF OLD SPANISH TRAIL TO THE CENTERLINE OF TELEPHONE	E&W	35
WILCREST	FROM THE CENTERLINE OF THE BUFFALO BAYOU TO THE CENTERLINE OF SOUTHWEST FREEWAY WEST SERVICE ROAD	N&S	35

Page No 74 26-Sep-07

TABLE 2

CITY OF HOUSTON

DEPARTMENT OF PUBLIC WORKS AND ENGINEERING

TRAFFIC ENGINEERING BRANCH

	REGULAR SI EED ZONES		
STREET:	ZONE LIMITS:	DIR:	SPEED:
WILCREST	FROM THE CENTERLINE OF THE SOUTHWEST FREEWAY EAST SERVICE ROAD TO THE CENTERLINE OF ROARK ROAD	N&S	45
WILL CLAYTON PKWY	FROM THE CENTERLINE OF J.F. KENNEDY BLVD TO THE CENTERLINE OF THE EASTEX FWY WEST SERVICE RD	E&W	50
WILLOWBEND BLVD	FROM THE CENTERLINE OF STELLA LINK TO THE CENTERLINE OF W. BELLFORT	E&W	35
WINDFERN	FROM THE NORTH CITY LIMIT TO THE CENTERLINE OF HEMPSTEAD	N&S	35
WINKLER	FROM THE CENTERLINE OF HOWARD TO THE CITY LIMIT OF THE CITY OF S. HOUSTON	N&S	35
WIRT RD	FROM THE CENTERLINE OF THE KATY FWY TO THE CENTERLINE OF KEMPWOOD	N&S	35
WITTE RD	FROM THE CENTERLINE OF NEUENS RD TO THE CENTERLINE OF OLD KATY RD	N&S	35
WOODFOREST BLVD	FROM THE CENTERLINE OF JOHN RALSTON RD TO THE CENTERLINE OF MAXEY	E&W	35
WOODFOREST BLVD	FROM THE CENTERLINE OF MAXEY TO GREENS BAYOU, THE EAST CITY LIMIT	E&W	40
WOODLAND HILLS DRIVE	FROM THE CENTERLINE OF NORTHPARK DR TO END OF STREET AT RIVER GROVE PARK	N&S	35

Page No 75 26-Sep-07

TABLE 2

CITY OF HOUSTON

DEPARTMENT OF PUBLIC WORKS AND ENGINEERING

TRAFFIC ENGINEERING BRANCH

STREET:	ZONE LIMITS:	<u>DIR:</u>	SPEED:
WOODWAY	FROM THE CENTERLINE OF S. VOSS TO THE CENTERLINE OF THE WEST LOOP NORTH	E&W	35
WOODWAY	FROM THE CENTERLINE OF THE WEST LOOP NORTH TO THE CENTERLINE OF MEMORIAL DR	E&W	40
WORLD HOUSTON PKWY	FROM THE CENTERLINE OF VICKERY TO THE CENTERLINE OF JOHN F KENNEDY BLVD	E&W	45
YALE ST.	FROM THE CENTERLINE OF W. HAMILTON TO THE CENTERLINE OF THE NORTH LOOP	N&S	35
YELLOWSTONE	FROM THE CENTERLINE OF CULLEN TO THE SOUTH FWY EAST SERVICE RD	E&W	35
YORK	FROM THE CENTERLINE OF POLK TO THE CENTERLINE OF NAVIGATION	N	35
YORKTOWN	FROM THE CENTERLINE OF SAN FELIPE TO THE CENTERLINE OF WESTHEIMER	N&S	35

DEPARTMENT OF PUBLIC WORKS AND ENGINEERING				
	TRAFFIC ENGINEERING BRANCH			
STREET:	REGULAR SPEED ZONES <u>ZONE LIMITS:</u>	DIR:	SPEED:	
SECTION 1B	CITY MINIMUM SPEEDS			

FROM A POINT 800 FT EAST OF DETERING TO A POINT

625 FT WEST OF BAGBY

TABLE 2

E&W

40

CITY OF HOUSTON

Page No 76

26-Sep-07

MEMORIAL DRIVE

Page No 77 26-Sep-07

TABLE 2

CITY OF HOUSTON

DEPARTMENT OF PUBLIC WORKS AND ENGINEERING

TRAFFIC ENGINEERING BRANCH

	REGULAR SI EED ZONES		
STREET:	ZONE LIMITS:	DIR:	SPEED:
SECTION 2A	STATE MAXIMUM SPEEDS		
GULF FWY COLLECTOR ROADWAY	FROM THE CENTER LINE OF BRAZOS ST TO A POINT 300 FT SOUTH OF THE CAPITOL AVE BRIDGE ON THE COLLECTOR ROADWAY WHICH CONNECTS WITH PIERCE ST	S	40
GULF FWY COLLECTOR ROADWAY	FROM THE CENTERLINE OF DELANO ST TO A POINT 300 FT EAST OF THE CENTERLINE OF DOWLING ST FOR WESTBOUND TRAFFIC ON THE SECTION OF THE GULF FWY WHICH CONNECTS WITH PEASE AND CALHOUN STS	W	35
GULF FWY COLLECTOR ROADWAY	FROM THE CENTER LINE OF DOWLING ST AT THE CONNECTION OF JEFFERSON ST TO THE CENTERLINE OF DELANO ST	E	40
GULF FWY COLLECTOR ROADWAY	FROM THE CENTERLINE OF HOWE ST TO A POINT 300 FT SOUTH OF THE CAPITOL AVE BRIDGE ON THE COLLECTOR ROADWAY WHICH CONNECTS WITH PEASE ST	N	40
GULF FWY COLLECTOR ROADWAY	FROM THE CENTERLINE OF W. DALLAS TO THE CENTERLINE OF BRAZOS ST ON THAT SECTION OF THE GULF FWY WHICH CONNECTS WITH JEFFERSON ST	S	40
GULF FWY COLLECTOR ROADWAY	FROM THE CENTERLINE OF BRAZOS ST EXTENDING NORTH ACROSS JEFFERSON ST TO THE CENTERLINE OF W. DALLAS ON THAT SECTION OF THE GULF FWY WHICH CONNECTS WITH JEFFERSON ST	S	40
GULF FWY-HOUSTON AVE CONNECTING ROADWAY	FROM THE CENTERLINE OF BRAZOS STREET BRIDGE TO THE COLLECTOR ROADWAY WHICH CONNECTS WITH PIERCE	N	40
GULF FWY-HOUSTON AVE CONNECTING ROADWAY	FROM THE COLLECTOR ROADWAY WHICH CONNECTS WITH PEASE TO THE CENTERLINE OF W CAPITOL AVE BRIDGE	N	40
SOUTHWEST FWY MILAM,WEST SERVICE RD	FROM THE CENTERLINE OF W. ALABAMA TO THE CENTERLINE OF OAKLEY	S	35

Page No 78	TABLE 2		
26-Sep-07	CITY OF HOUSTON		
	DEPARTMENT OF PUBLIC WORKS AND ENG	INEERING	
	TRAFFIC ENGINEERING BRANCH		
	REGULAR SPEED ZONES		
STREET:	ZONE LIMITS:	DIR:	SPEED:
SOUTHWEST FWY	FROM THE CENTERLINE OF SUL ROSS TO THE	N	35

TRAVIS, WEST CENTERLINE OF GARROTT

SERVICE RD

TO: Mayor via City Secretary	6REQUEST FOR COUNCIL		N		
Subject: Ordinance approving the Fin Contract #54463 for the operation of and Sharpstown Park Golf Courses.	food and beverage concessions at	Brock	Category #	Page 1 of 1	Agenda Item
FROM (Department or other point of o	rigin):	Origin	ation Date:	Agenda Date	
Houston Parks and Recreation Departmen	t		ber 8, 2007	1	1 7 2007
No for turn	er, Director	Counci District	! District(s) af s B & F	fected:	
	aria Padilla, 713-845-8055 oug Earle, 713-845-8075	Counci	Action:	on of prior autho	_
RECOMMENDATION: (Summary):					-
The Houston Parks and Recreation Department (HPARD) recommends that City Council approve an Ordinance extends Revenue Contract for the operation of food and beverage concessions at Brock and Sharpstown Park Golf Courses for a of six (6) months from October 22, 2007 to April 20, 2008.					e extending the rses for a period
Amount of Funding: No funding requi	red			F&A Budge	t:
SPECIFIC EXPLANATION:					
Houston Parks and Recreation Depa Brock and Sharpstown Park Gol Concessions and Catering. The curre Therefore, this is not taggable. Gulf Coast Concessions and Caterin and Sharpstown Park Golf Courses contract for an additional 6 months Department to evaluate responses to contract to replace the Original Agree	g has agreed to continue operation for the extension period as the (October 22, 2007 to April 21, Request for Proposal # 551-T22 ement. Closing date for bids on the contract	ing the private, 2008) 2563 address RFP	food and been concession will allow sertised by the is November	verage concess naire. Extending sufficient time the City and ne	ober 21, 2007. ions at Brock g the current for the Parks gotiate a new
During the 6-month extension period permits relating to concession sales at to allow Gulf Coast Concessions at Payments made to the City by the C\$1,600.00 in installments from Month at Sharpstown Golf Course to offset the and Catering shall otherwise continue Course and 20.0% of its gross reconstruction.	nd Catering to withhold a total Concessionaire for concession of haly Payments made to the City be the expense of renewing required to remit to the City 15.0% of iteipts for concessions at Sharps	peration of \$1 peration the Country the Co	trses. The Pa 1,600.00 in as at Brock oncessionair es and perm	arks Departments frolf Course a for concession of Course at the forconcession of the forces of the forces of the force of	nt has agreed from Monthly and a total of on operations Concessions
F&A Director:	REQUIRED AUTHORIZATI	ON			
A CAL DIRECTOR.	Other Authorization:		Other Author	ization:	

TO: Mayor via City Secretary REQUEST FOR COUNCIL ACTION SUBJECT: Second Amendment to Lease Agreement at 11430 Page Agenda Item Interstate 10 East, Suite 340 1 of 1 with Inland American Retail Management LLC for the Women, Infants and Children Program of the Department of Health and Human Services FROM (Department or other point of origin): **Origination Date Agenda Date** General Services Department 10-4-07 OCT 1 7 2007 **DIRECTOR'S SIGNATURE:** Council District affected: E Issa Z. Dadoush, P.E. For additional information contact: Date and identification of prior authorizing council action: Ordinance No. 2001-598, 06/27/2001 Ordinance No. 2001-946, 10/17/2001 RECOMMENDATION: Approve and authorize Second Amendment to Lease Agreement with Inland American Retail Management LLC, for the leased space at 11430 Interstate 10 East, Suite 340, for the Women, Infants and Children (WIC) Program of the Department of Health and Human Services and allocate Amount and Source Of Funding: F&A Budget: Federal State Local – Pass Through Fund (5030) – WIC Grant \$268,830.00 Initial Base Term SPECIFIC EXPLANATION: The General Services Department recommends that City Council approve a Second Amendment to Lease Agreement with Inland American Retail Management LLC for 3,090 square feet of leased space at 11430 Interstate 10 East, Suite 340, for the Department of Health and Human Services (DHHS) WIC Program. DHHS has leased this space since October 19, 2001. There are no city-owned facilities that can accommodate this operation. The proposed Second Amendment will extend the lease term to a six-year base term with two three-year renewal options at the current market rate. The new lease term will commence on November 1, 2007 and expire on

October 31, 2013 with the following new monthly rental:

\$3,090.00 (\$1.00 psf per month/\$12 psq per year/) from November 1, 2007 through October 31, 2008; and \$3,862.50 (\$1.25 psf per month/ \$15.00 psq per year) from November 1, 2008 through October 31, 2013.

The landlord will provide improvements to the leased premises and contribute a tenant improvement allowance of up to \$2,000.00 and DHHS will pay the balance. The landlord will be responsible for water and sewage and provide maintenance and DHHS will be responsible for utilities and janitorial services.

The original lease commenced on October 19, 2001 and will expire on October 31, 2007, at a monthly rental of \$3,090.00 (\$1.00 psf per month/\$12 psq per year). The First Amendment corrected a drafting error in the lease to shift the responsibility for payment of utilities from the landlord to DHHS.

All other terms and conditions of the original lease remain the same during the initial lease term.

IZD:BC:JLN:RB:ddc

xc: Marty Stein, Anna Russell, Jacquelyn L. Nisby and Fred Maier

	REQUIRED AUTHORIZATION	CUIC ID# 25 RB 19
General Services Department:	Other Authorization:	Department of Health and Human
Forest R. Christy, Jr., Director		Services: Stephen L. Williams, M.Ed., M.P.A.
Real Estate Division		Director

F &A 011.A Rev. 3/940

Mayor via City Secretary TO:

REQUEST FOR COUNCIL ACTION

	SUBJECT: Interlocal Agreement bet Number Two, and the Mic S-000521-00VZ-4, R-0003	ween the City of Houston, Reinvestm town Redevelopment Authority. 521-00VZ-4	ent Zone	Category	Page 1 of <u>1</u>	Agenda Item #		
	FROM (Department or ot		Originatio	n Date	Agenda	Date 7 2007		
2	Department of Public World DIRECTOR'S SIGNATURE Much Michael S. Marcotte, P.E.,	62502	Council Di D	strict affected:				
	For additional information Carol A. Ellinger, PE Senior Assistant Director	or authorizi -389 04/01/1	i ng 1996, and					
	RECOMMENDATION: (Summary) Approve an ordinance authorizing an Interlocal Agreement between the City of Houston, Reinvestment Zone Number Two, a Midtown Redevelopment Authority and appropriate the funds.							
	Amount and Source of Funding: \$740,693.00 from Water and Sewer System Consolidated Construction Fund No. 8500 (\$271,736.30 from S-000521-00VZ-4, and \$468,956.70 from R-000521-00VZ-4).							
	SCOPE OF THIS AGREEMENT: This Agreement is to allow for coordination of planned infrastructure improvements by Reinvestment Zone Number Two, Midtown Redevelopment Authority, and the City of Houston. Reinvestment Zone Number Two and Midtown Redevelopment Authority will incorporate the design and construction of certain water lines and sewer lines, which the City of Houston desires to improve, as part of their street paving project. This coordination of construction will minimize disruption to area residents and businesses. The City of Houston will be participating through this interlocal agreement to fund the design and construction of water and sewer lines in the Parker District. The Midtown Redevelopment Authority and Reinvestment Zone Number Two are providing all other funding and are constructing streets, storm lines, storm inlets and leads, and streetscape items. The City will assume ownership, maintenance, and repairs upon completion and acceptance of construction.							
N F	DESCRIPTION/SCOPE: The area to be reconstructed and improved is located in the Baldwin Park area bound by streets Albany, Helena, and Baldwin from McGowen to Tuam. On April 1, 1996 Ordinance No. 96-389 approved an agreement between the City, the Midtown Reinvestment Zone Number Two, and the Midtown Redevelopment Authority. An amendment to the agreement was approved by perform certain activities relating to development and redevelopment of the Midtown area as described in the agreement.							
4 T	OCATION: The improvement area is locate	d in the Midtown area bounded by Pierce ap reference grids are 493 P, T, and U.				İ		
- 1	EQUIRED AUTHORIZATION	<u> </u>						
Other Authorization: Other Authorization: Other Authorization: Andrew F. Icken, Deputy Director Planning and Development Services Division Other Authorization: Jeff Taylor, Deputy Director Public Utility Division								
F&A 01	1.A REV. 3/94							

1 December 1 7. M. 1 m. 1 m. 1 m.	Page 2_ of _2
-----------------------------------	------------------

RECOMMENDATIONS: Approve an ordinance authorizing an Interlocal Agreement between the City of Houston, Reinvestment Zone Number Two, and Midtown Redevelopment Authority and appropriate \$740,693.00 for the City's cost for participation in this project.

MSM:AFI: CAE: PL

S:\pweshare\Planning Branch\TIRZ Info\TIRZ 02 Midtown

C: Jun Chang, PE
Dan Krueger
Marty Stein
Robert Fiederlein
Craig Foster
File No. 2007-T02-04

Midtown TIRZ Waterways City Limits Legend ELYSIAN TIERWESTER Houston SPUR 527 SAWYER WESTHEIMER LOVETT MONTROSE WILLARD RICHMOND DUNLAVY

TIRZ # 2 Midtown Redevelopment Authority

Locational Map

This map represents the best information available to the City. The City does not warrant its accuracy or completeness. Field verifications should be performed as necessary.

TO: Mayor via City Secretary SUBJECT: Approval of an ordinan	REQUEST FOR COUNCIL			
up to \$10 million in Authority obl Redevelopment Authority dba Authority.	ligations by the Memorial City	. 1	Page 1 of <u>1</u>	Agenda Iten
FROM: (Department or other po Finance & Administration	int of origin):	Origination D October 1, 20	Date 07	Agenda Pate 1 7 20
DIRECTOR'S SIGNATURE:	Dhusen	Council Distr A and G	icts affected	:
Robert Fiederlein Pho	one: 713.837.9857 one: 713.437.6491	Date and ider authorizing C 7/21/99 Ord. 9 8/14/02 Res. 0	ouncil Actio 9-759; 8/11/9	prior n: 99 Ord. 99-852;
RECOMMENDATION: (Summary That City Council approve an ordin the Memorial City Redevelopment	ance authorizing the issuance	of up to \$10 mill elopment Autho	ion in Authori ority.	ty obligations by
Amount and Source of Funding: No Funding	ng Required		F & A Budge	et
To implement its FY 2008 City Cour Redevelopment Authority dba TIR2 financing to fully fund its current year an agreement between the City of H and the Memorial City Redevelopment to \$3 million in Authority obligation Authority will need to issue up to \$1 Approval of this ordinance will allow needed to support its activities with drainage construction projects. Incorportion of Gessner Road and in a joint to Long Point. Construction of both	r design and construction plans louston Reinvestment Zone Nu ent Authority (the "Tri-Party Agr ns (notes and/or bonds). To i 0 million in Authority obligation of the Authority to issue up to \$1 th respect to redevelopment of the lought among these projects is	ty (the "Authority is. On August 14 imber Seventeer reement") author implement its Fins. O million in oblight the Zone, which a joint project was to recommend to the tenter recommend.	") will need to , 2002, City Co n, the City of F izing the Auth Y 2008 budge pations to pro- ch include, n	o shortly obtain ouncil approved douston, Texas, ority to issue up et and CIP the vide the capital najor road and
cc: Marty Stein, Agenda Director Anna Russell, City Secretary Deborah McAbee, Senior As Arturo Michel, City Attorney	•			
	REQUIRED AUTHORIZ	ZATION		***************************************
F&A Director:	Other Authorization:	Other A	uthorization	4

7530-0100403-000

SUBJECT: Professional Architectural Services Contract with Osborn Architects, Inc. for Miscellaneous Projects with the Houston Airport Project No. 615C; WBS # A-000138-0016-3-01.	n Pr 1/2	Category # 9	Page 1 of 2	Agenda Item #
FROM (Department or other point of origin): Houston Airport System		tion Date per 18, 2007	Agenda 8GT	Date 1 7 2007
DIRECTOR'S SIGNATURE: Kase		District affect E & I	ted:	
For additional information contact: Eric R. Potts Phone: 281-233-1999 John S. Kahl 281-233-1941	Date and Council Non		of prior a	authorizing
AMOUNT & SOURCE OF FUNDING: CIP A-0138.57.2 \$200,000.00 Airports Improvement Fund (8011	Prior app None	oropriations:		
RECOMMENDATION: (Summary) Enact an ordinance to approve a Professional Architectural Services appropriate the necessary funds to finance the cost of these services.	Contract wit	h Osborn & V	ane Archit	ects, Inc. and
SPECIFIC EXPLANATION:				
A Professional Architectural Services Contract has been prepared with miscellaneous projects, such as remodeling of office areas, roof replace conformance with the American Disabilities Act (ADA) at George Bus Hobby Airport, and Ellington Field.				
Total compensation for architectural services associated with this contra miscellaneous architectural projects will be covered under this contract which will not exceed the appropriated sum of \$200,000.00.	act is \$200,000 and each will	0.00. It is antic be separately r	cipated that regotiated,	t several the total of
This contract is necessary to provide for architectural services for further Houston Airport System can continue to respond quickly to the needs of	er architectural	l design work a public and the	and ensures	that the
M/WBE PARTICIPATION				

The Office of Affirmative Action & Contract Compliance has established a 7.5% M/WBE goal for this project and will be met by the following certified firms:

	REQUIRED AUTHORIZA	TION	A
F&A Budget:	Other Authorization:	Other Authorization:	-MO
F&A 011.A REV. 12/94 7530-0100403-00			

September 18, 2007	Subject: Professional Architectural Services Contract with Osborn & Vane Architects, Inc. for Miscellaneous Projects with the Houston Airport System; Project No. 615C; WBS # A-000138-0016-3-01.	Originator's Initials RLN	Page 2 of 2

Firm	Type of Work	Amount	% ofContract
Infrastructure Associates, Inc.	Consulting, Planning & Construction Services	\$ 11,260.00	5.63 %
B & E Reprographics, Inc. Redline Courier Express, Inc.	Reproduction Courier/Delivery Service	\$ 2,240.00 \$ 1,500.00	1.12 % 0.75 %
	Total	\$ 15,000.00	7.50 %

RMV: ERP: JSK: RLN: JDW

Atta	chments
cc:	Ms. Marty Stein
	Mr. Anthony W. Hall, Jr.
	Mr. Arturo G. Michel
	Ms. Velma Laws
	Mr. Richard M. Vacar
	Ms. Sara S. Culbreth
	Mr. Dave Arthur
	Ms. Ellen Erenbaum
	Mr. Eric R. Potts
	Mr. John S. Kahl
	Mr. Frank D. Crouch
	Mr. Adil Godiwalla
	Mr. Carlos Ortiz
	Ms. Kathy Elek
	Mr. Dara Umrigar
	Ms. Janice D. Woods
	Mr. Richard Fernandez
	Mr. J. Goodwille Pierre

T 0:	Mayor	via	City	Secretary
-------------	-------	-----	------	-----------

REQUEST FOR COUNCIL ACTION

615J; WBS # A-000138-0017-3-0			Category # 9	Page 1 of 2	Agenda Item #
FROM (Department or other po	int of origin):	Origina	tion Date	Agenda) Date
Houston Airport System DIRECTOR'S SIGNATURE:	N		per 18, 2007	1 -	CT 1 7 2007
DIRECTOR'S SIGNATURE:	alum	Council	Dietriet - 65		
L. C.			District affec E, & I	ted:	
6.					
For additional information contaction R. Potts Apr Pho		Date and	d identificatio	n of prior	authorizing
John S. Kahl	one: 281/233-1999 281/233-1941	Council No	action:		
AMOUNT & SOURCE OF FUNDI	NG:	Drior on			
CIP A-0138.34.2 \$200,000.00	Airports Improvement Fund (8011)	No:	oropriations: ne		
RECOMMENDATION: (Summar	1)				
Enact an ordinance to approve a P the necessary funds to finance the	rofessional Engineering Services Controcost of these services.	ract with (Concept Engine	ers, Inc. a	nd appropriate
SPECIFIC EXPLANATION:					
Intercontinental Airport/Houston, V Total compensation for engineering	es Contract has been prepared with Conting services, foundation analyses, bridgwilliam P. Hobby Airport, and Ellington services associated with this contract is ll be covered under this contract and eated sum of \$200,000,00.	ge evaluati Field.	on and upgrad	es at Bush	
Generally, the services required con					
1. Site investigations;	C				
2. Condition surveys;					
3. Evaluation and recommendation	of repair alternatives; and				
4. Preparation of construction docu					
	structural engineering design and evalu	ation of a	ll aspects of the	e airport in	frastructure.
	REQUIRED AUTHORIZATIO	٧			- 1
F&A Budget:	Other Authorization:		her Authoriza	tion:	NDI

F&A 011.A REV. 12/94 7530-0100403-00

1	Subject: Professional Engineering Services Contract with Concept Engineers, Inc. for Miscellaneous Projects with the Houston Airport System Project No. 615J; WBS # A-000138-0017-3-01.	Originator's Initials	Page 2 of 2
		RLN	

M/WBE PARTICIPATION

The Office of Affirmative Action & Contract Compliance has established a 7.5% M/WBE goal for this project and will be met by the following certified firms:

Firm	Type of Work	Amount	% of <u>Contract</u>
Civil Tech Services	Typographic Surveying Services	\$ 7,500.00	3.75 %
Union Printers, Inc. Burnett's Package Express	Printing/Supplies Courier/Delivery Total	\$ 4,000.00 <u>\$ 3,500.00</u> \$15,000.00	2.00 % 1.75 % 7.50 %

RMV: ERP: JSK: RLN: JDW

Attachments

cc: Ms. Marty Stein

Mr. Anthony W. Hall, Jr.

Mr. Arturo G. Michel

Ms. Velma Laws

Mr. Richard M. Vacar

Ms. Sara S. Culbreth

Mr. Dave Arthur

Ms. Ellen Erenbaum

Mr. Eric R. Potts

Mr. John S. Kahl

Mr. Frank D. Crouch

Mr. Adil Godiwalla

Mr. Carlos Ortiz

Ms. Kathy Elek

Mr. Dara Umrigar

Ms. Janice D. Woods

Mr. Richard Fernandez

Mr. J. Goodwille Pierre

	REQUEST FOR COUNCIL	ACTION			
	SUBJECT : Amendment No. 1 to the Professional Engineering Services with Ratnala & Bahl, Inc. for Extension of Taxiway "NC", from Taxiway to Taxiway "NJ" at George Bush Intercontinental Airport/Houston; Proj 575; WBS # A-000397-0001-3-01-01; Contract No. 55700.	60 TO22	Category # 9	Page 1 of 2	Agenda Iten #
	FROM (Department or other point of origin):	Original	tion Date	Amondo	
	Houston Airport System		per 18, 2007	Agenda	Date
		Septeme	Jei 18, 2007	OCT	1 7 2007
	DIRECTOR'S SIGNATURE: Kae	Council	District affect		
1	h	Journey	"B"	ea:	
7	Jan		_		
	For additional information contact:	Date and	d idontification	- f !	41
	Eric R. Potts (P) Phone: 281-233-1999	Council	d identification	or prior a	uthorizing
0	John S. Kahl 281-233-1941		19 (O) 02/11/04		
7	Adil Godiwafla 281-233-1934		()		
ľ	AMOUNT & SOURCE OF FUNDING:	Prior and	propriations:		
	CIP No. A-0397.06.2 \$976,000.00 Airport System Consolidated 2001		97.02.2\$4	24.000 4	:
	Non AMT Fund (8202)	Consolid	ated 2001 Non	AMT Fund	irport System 1 (549)
					· · · · ·
	RECOMMENDATION: (Summary)				
	Enact an ordinance to approve Amendment No. 1 to the Professional Eng. Inc. and appropriate the necessary funds to finance the cost of these services.	gineering S	Services Contra	ct with Rat	tnala & Rahi
1	and appropriate the necessary runds to finance the cost of these service	es			, suili,

SPECIFIC EXPLANATION:

On February 11, 2004, the City entered into a Contract in the amount of \$424,000.00 with Ratnala & Bahl, Inc. for the Extension of Taxiway "NC" from Taxiway "NG" to Taxiway "NJ" at George Bush Intercontinental Airport/Houston. Services performed to date have included preparation of design and construction documents for the Taxiway Extension.

This amendment will provide additional engineering services in connection with the original scope of services and miscellaneous electrical and drainage work beyond what was anticipated in the original scope of work.

It is requested that Council approve Amendment No.1 in the amount of \$976,000.00 which will provide for the following:

- Modification of the Existing Airport Lighting Remote Control System (ALRCS).
- Upgrade the Runway Guard Light (RGL) system to support redundant ALRCS.
- Provide new duct bank and fiber infrastructure for ALRCS backbone redundant ring.
- Improve drainage on east side of the centerline of Taxiway "ND" and between Taxiway "NB" and north apron.

	REQUIRED AUTHORIZAT	ION	. 5>
F&A Budget:	Other Authorization:	Other Authorization:	MI

Subject: Amendment No. 1 to the Professional Engineering Services Contract with Ratnala & Bahl, Inc. for Extension of Taxiway "NC", from Taxiway "NG" to Taxiway "NJ" at George Bush Intercontinental Airport/Houston; Project No. 575; WBS # A-000397-0001-3-01-01; Contract No. 55700.	Originator's Initials BS	Page 2 of 2

DBE PARTICIPATION:

The Disadvantaged Business Enterprise (DBE) goal for Amendment No. 1 is twenty-four percent (24%) and will be met by the following certified firms:

Firm	Type of Work			Amount	9/ of Courts 4
Landtech Consultants, Inc. Ferguson Consulting, Inc.	Surveying /Cadd Electrical	Total	\$ \$ \$	69,101.00 174,054.00 243,155.00	% of Contract 7.08 % 17.83 % 24.91 %

Ratnala & Bahl, Inc. is currently achieving 38.74% participation on their 24% goal.

A total of \$1,400,000.00 (original contract and proposed Amendment No. 1) is in support of construction costs estimated at \$14,000.000.00

RMV: ERP: AG: BS: JDW

Attachments

cc: Ms. Marty Stein

Mr. Anthony W. Hall, Jr.

Mr. Arturo G. Michel

Ms. Velma Laws

Mr. Richard M. Vacar

Ms. Sara S. Culbreth

Mr. Dave Arthur

Ms. Ellen Erenbaum

Mr. Eric R. Potts

Ms. Kathy Elek

Mr. Carlos Ortiz

Mr. Frank D. Crouch

Mr. John S. Kahl

Mr. Adil Godiwalla

Mr. Dara N. Umrigar

Ms. Janice D. Phillips

Mr. Richard Fernandez

Mr. J. Goodwille Pierre

()) · · · · · · · · · · · · · · · · ·				
TO: Mayor via City Secre	tary REQUEST For Safe Sidewalk Program-	OR COUNCIL ACTION		
WBS No. N-006	610A-00E2-4.	LZ.	Page 1 of 2	Agenda Item #
,				35
FROM: (Department or other		Origination Date:	Agenda	Date:
Department of Public Works	and Engineering	10-4-07	0	CT 1 7 ZU07
DIRECTOR'S SIGNATURE:	na anadologica and anadologica and anadologica and anadologica and anadologica and anadologica and anadologica	Council District affected:	SP	
Michael S. Marcotte, P.E. DE	•	B&I	<i>31</i>	
For additional information cor Reid K. Mrsny, P.E. Senior Assistant Director	Phone: (713) 837-0452	Date and identification of p Council action:	rior autho	rizing
RECOMMENDATION: (Summa Accept low bid, award constru	rry) ction Contract and appropria	ate funds.		
Amount and Source of Funding No. 4506.	g: \$1,893,656.15 from t	the Street and Bridge Consoli	dated Cor	nstruction Fund
PROJECT NOTICE/JUSTIFICAT health, safety, and welfare of p	ION: This project is part of the	e Safe Sidewalk Program and	d is require	ed to address the
DESCRIPTION/SCOPE: This p wheelchair ramps; and constru	roject consists of removing cting new 4 1/2-inch concret	g existing damaged or non- e sidewalks and wheelchair r	compliant	sidewalks, and
The Contract duration for this p				Consultants, Inc.
LOCATION: The work sites are Grids.				
BIDS: Bids were received on M	May 10, 2007. The five bids	are as follows:		
Bidder 1. Metro City Construction, 2. Total Contracting Limite 3. Southern Customs, INC 4. ACM Contractors, INC. 5. Jerdon Enterprise, L.P.	d ·	Bid Amount \$1,515,418.30 \$1,520,650.40 \$1,597,115.70 \$1,649,765.90 \$ 2,733,339.40)))	
REQUIRED AUTHORIZATION		CUI'C#	20-MAM10	No
F&A Budget: Aulil Sh	Other Authorization:	Other Authorization: Daniel W. Krueger, P.E., Engineering and Construct	Deputy Di	rector
V 1/06				

	30	T			
8	Date	Subject:	Contract Award for Safe Sidewalk Program-E2. WBS No. N-00610A-00E2-4.	Originator's Initials	Page 2 of <u>2</u>

<u>AWARD:</u> It is recommended that this construction Contract be awarded to Metro City Construction, L.P. with a low bid of \$1,515,418.30 and that Addendum Number 1 be made a part of this Contract.

PROJECT COST: The total cost of this project is \$1,893,656.15 to be appropriated as follows:

•	Bid Amount	\$1,515,418.30
•	Contingencies	\$75,770.92
•	Engineering and Testing Services	\$60,000.00
•	Project Management	\$151,541.83
•	Construction Management	\$90,925.10

Engineering and Testing Services will be provided by HTS, Inc. Consultants under a previously approved contract. Construction Management Services will be provided by City of Houston.

M/WBE PARTICIPATION: The low bidder has submitted the following proposed program to satisfy the 14% MBE goal, 5% WBE goal and 3% SBE goal for this project.

MBE - Name of Firms 1. Rebar Supply Company 2. D. Solis Trucking	Work Description Rebar Supplier Hauling	Amount \$75,880.00 \$136,268.00	% of Contract 5.0% 9.0%
	TOTAL	\$212,148.00	14.0%
WBE - Name of Firms 1. D. Solis Trucking	Work Description Hauling	<u>Amount</u> \$78,732.00	% of Contract 5.2%
	TOTAL	\$78,732.00	5.2%
SBE - Name of Firms 1. PRV Services, Inc.	Work Description Concrete Installation	Amount \$60,000.00	% of Contract 4.0%
	TOTAL	\$60,000.00	4.0%

MSM:DWK:RKM:MAM:SP

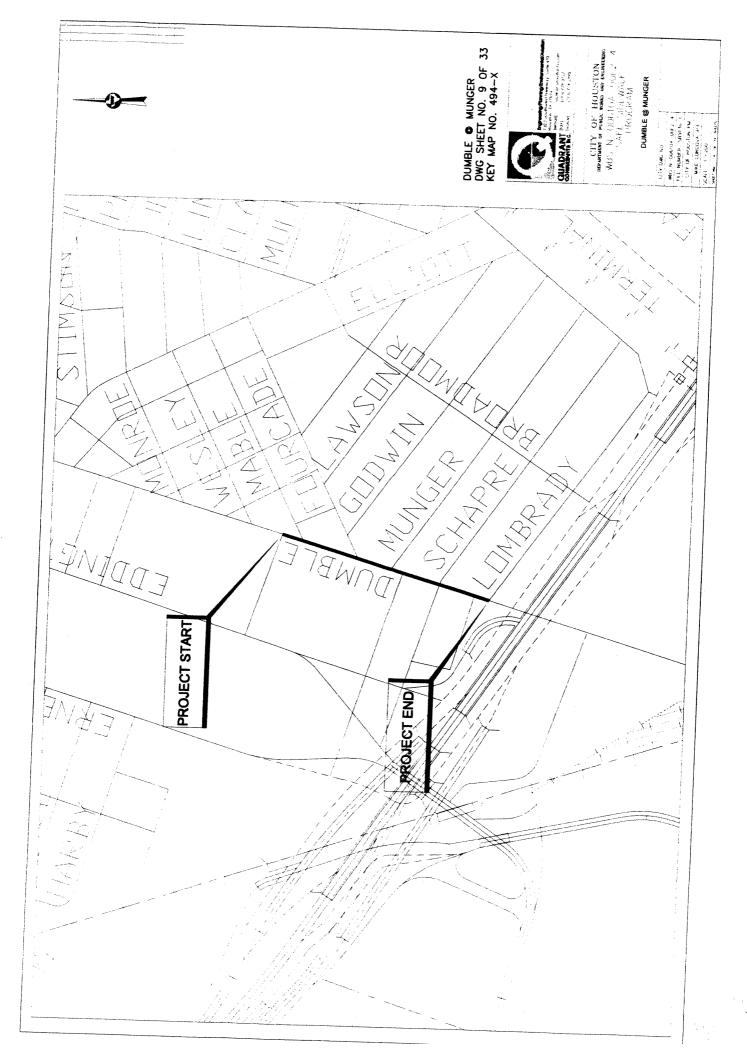
C: Daniel W. Krueger, P.E.
Marty Stein
Susan Bandy
Velma Laws
Michael Ho, P.E.
Craig Foster

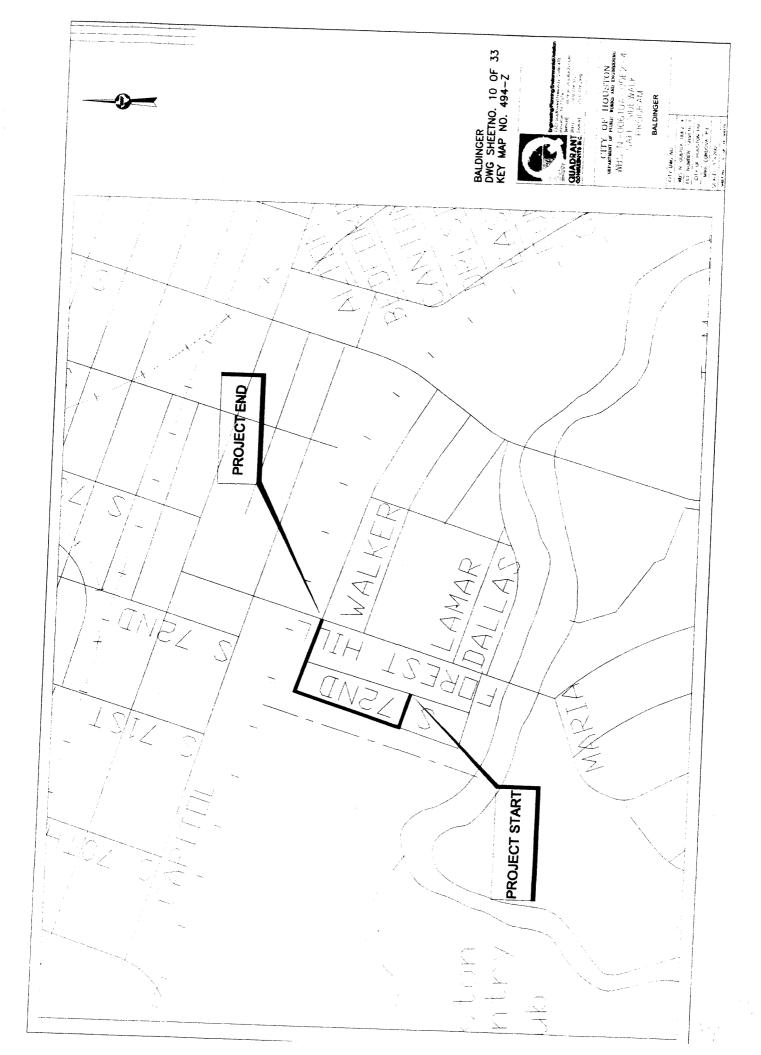
WBS No. N-00610A-00E2-4

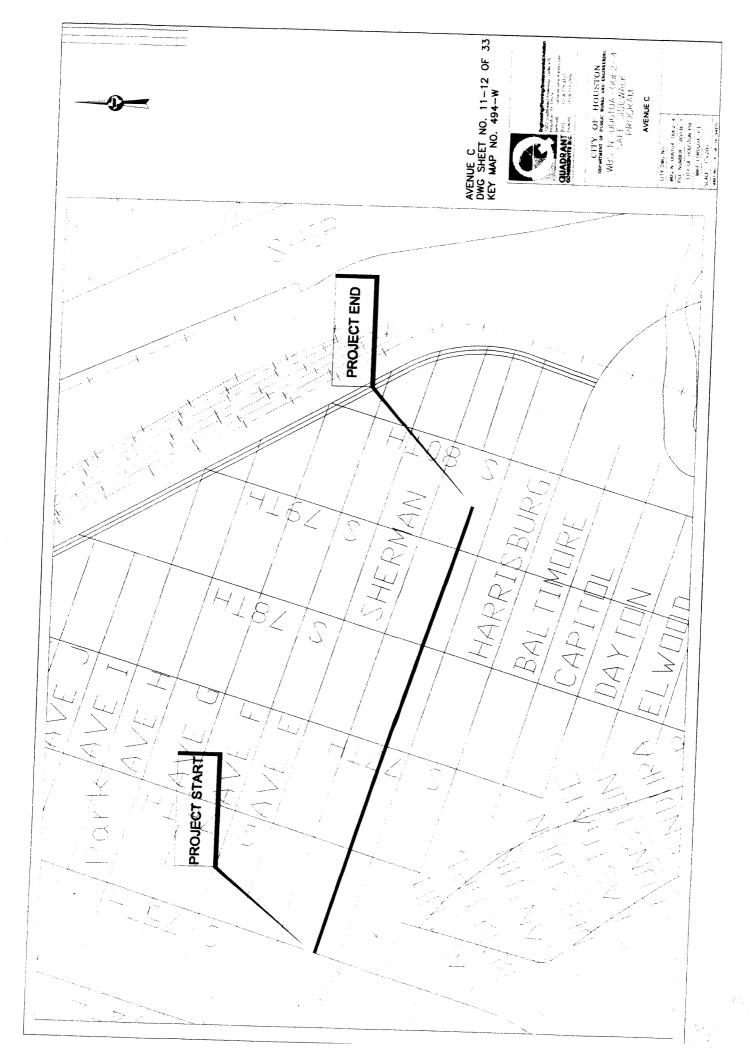
3.7 Advertisement/Bid/Award Records

		RAYMONDVILLE DWG SHEET NO. 4 OF 33 KEY MAP NO. 534-S	A PAN REP. SHY. TO A COLUMN AND A DEPARTMENT NO.LSON IN THE A DEPARTMENT NO.LSON IN THE ADMINISTRATION OF THE	RAYMONOVILE TOTAL THE AND THE AND TOTAL THE AND THE AND TOTAL THE AND TOTAL THE AND TOTAL THE AND TOTAL THE AND THE AND THE AND
Shady Lane	3	FOLGER SCHILUER	PROJECT END	W
WILLE I	1 <u>M</u> MAA	Y Y	HARLEX	7HS
	P A K K E K	HITCHCOC CHI DFR	PRIEST) DE A
ESLETE D	<i>N</i>	ENIGT		
			44 4	

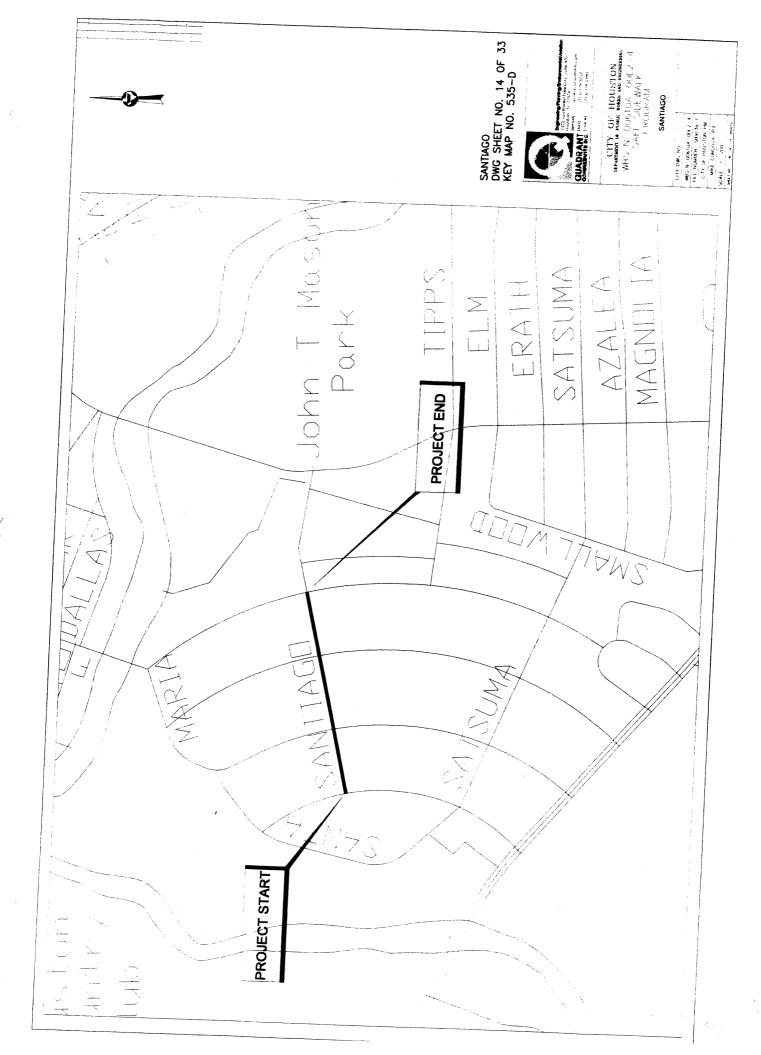
	SHERMAN DWG SHEET NO. 5-8 OF 33 KEY MAP NO. 534	CLIN OF HOUSE ON THE COMMENT OF THE	SHERMAN OTF CHE AG Man Begins aga 4 Man Man Shi 54 Off to man shi 54
WALTEN STATES OF THE STATES OF	CAPITAL STAND		L DALLOS
HAPRICA CHARLES CONTRACTOR OF THE CONTRACTOR OF	To the second se	MIRAGLEN	Houston (Country)
DONNING S	H199 S		BRODK SIDE
	May Park		

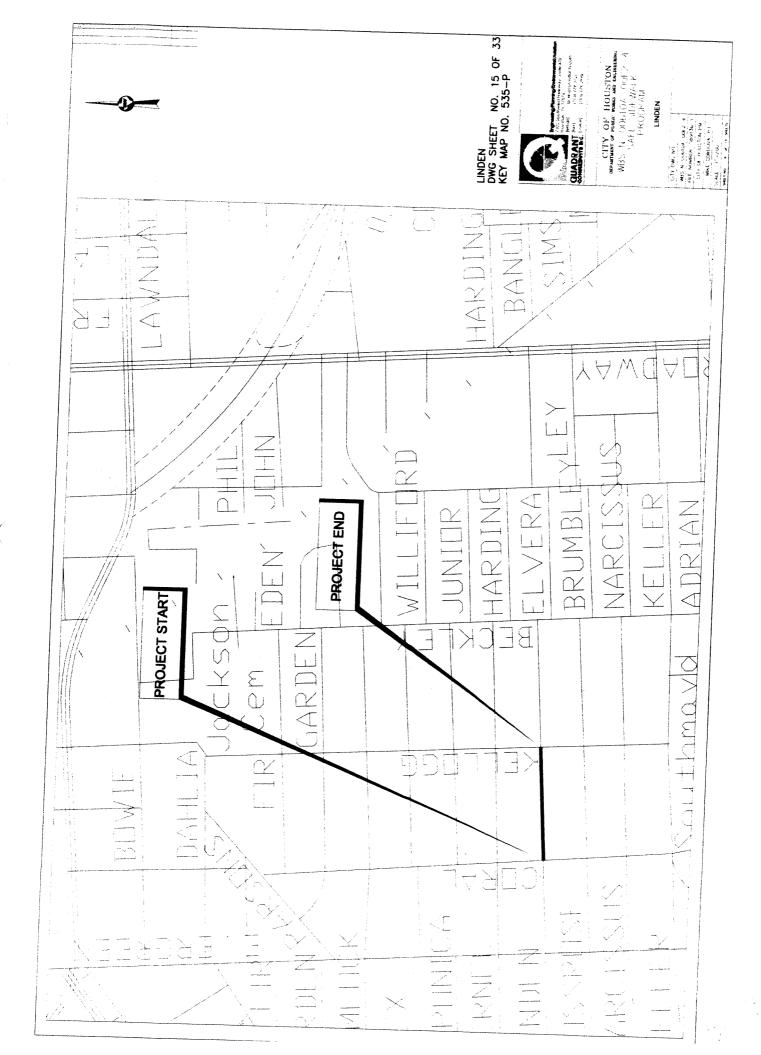


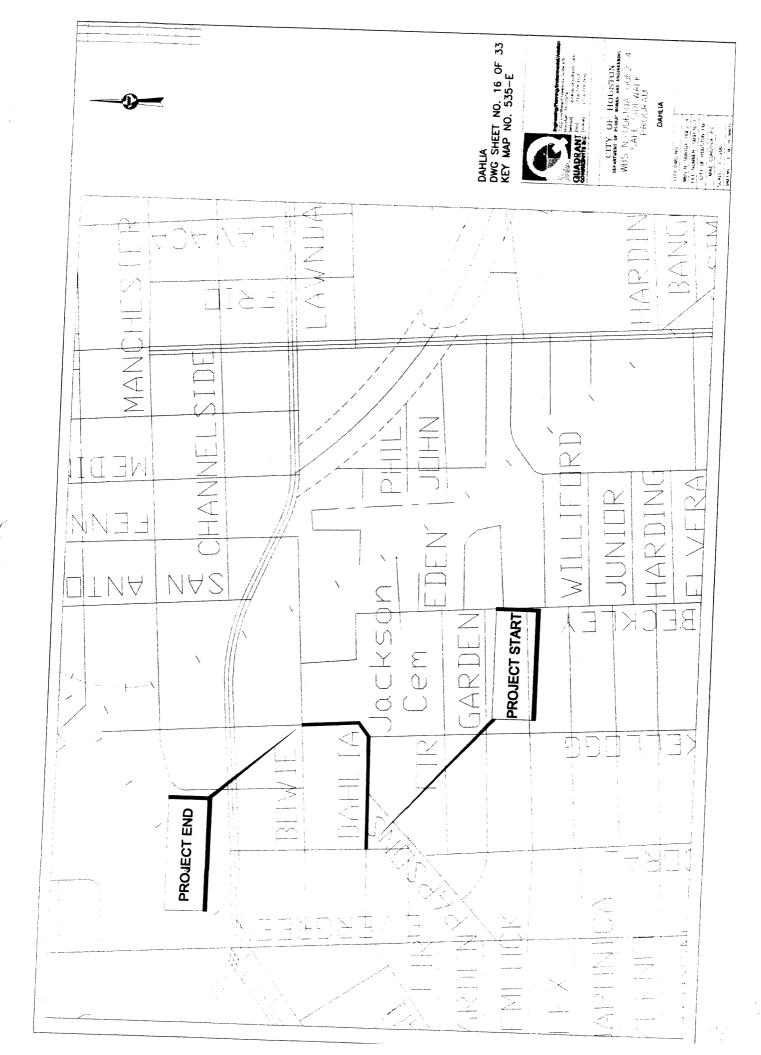


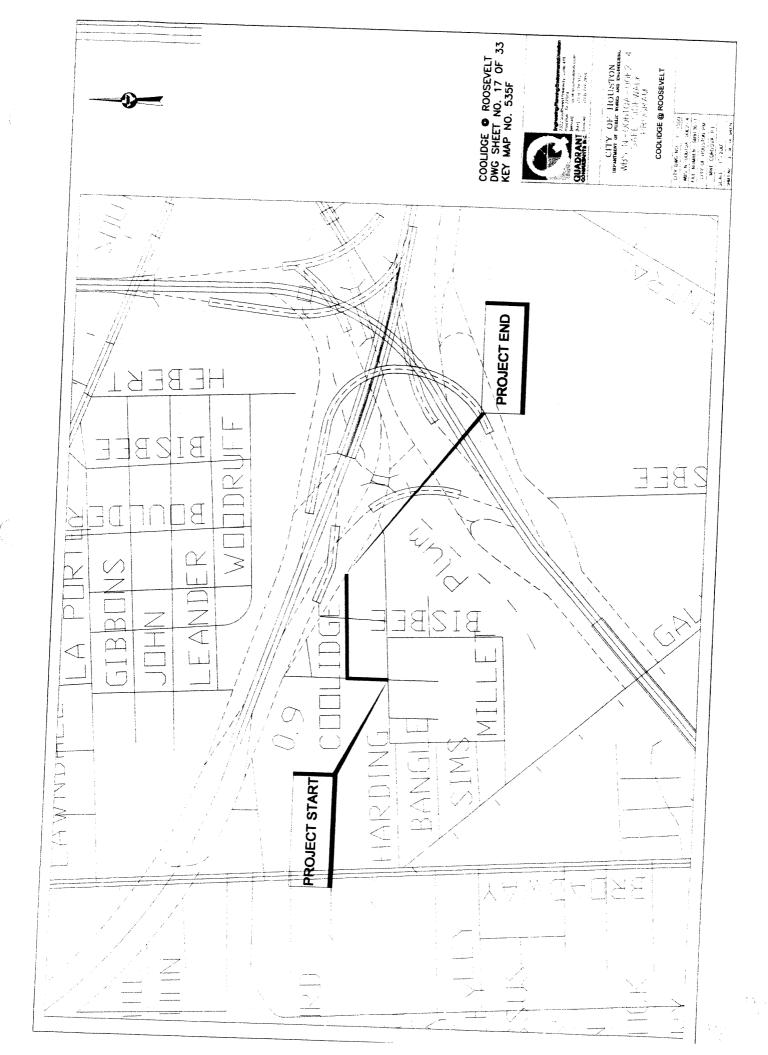


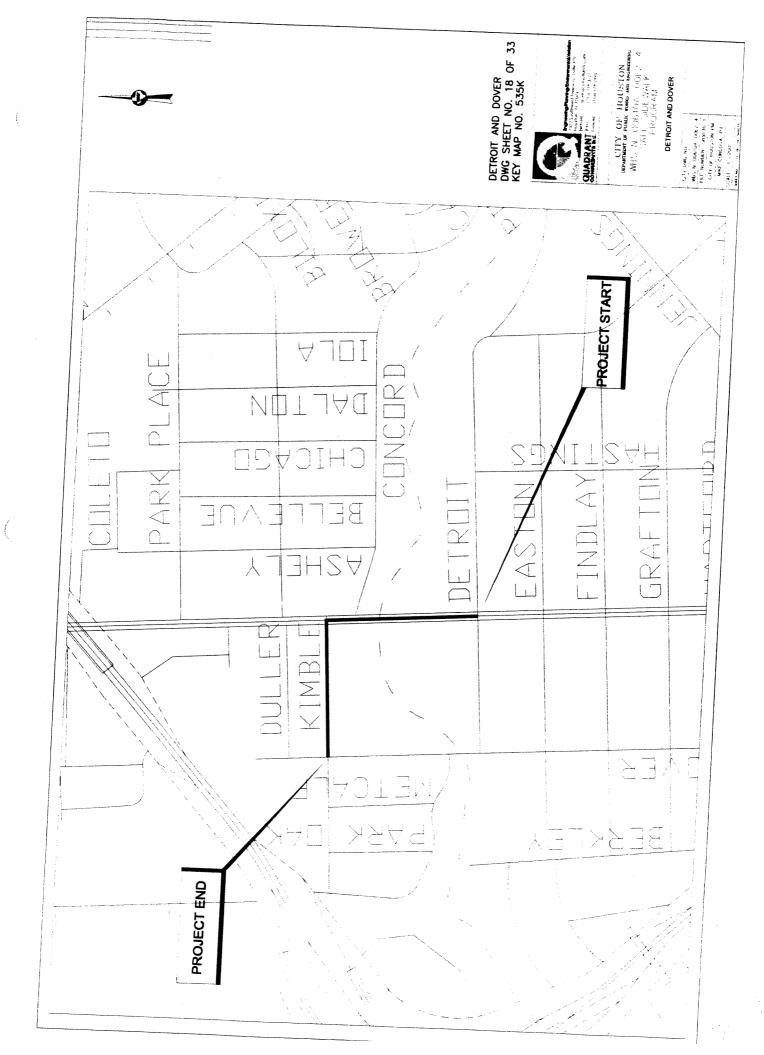
















TO: Mayor via City Secret	arv REQUEST F	OR COUNCIL AC	TION		
√r	or Safe Sidewalk Program I			Page 1 of <u>2</u>	Agenda Item#
FROM: (Department or other p	oint of origin):	Origination Da	ate:	Agenda	Date:
Department of Public Works a	nd Engineering	10-4-	-07	1	T 1 7 2007
DIRECTOR'S SIGNATURE:		Council Distric	ct affected:	SP	
Michael S. Marcotte, P.E. DEE	Y	F&G		ا ر	
For additional information cont Reid K. Mrsny, P.E. F Senior Assistant Director	act: Phone: (713) 837-0452	Date and ident Council action	ification of p :	rior autho	rizing
RECOMMENDATION: (Summar Accept low bid, award construction)	y) ction Contract and appropri	ate funds.			
Amount and Source of Funding			Construction	Fund No.	. 4506.
PROJECT NOTICE/JUSTIFICATI	ON: This project is part of the destrians.	ne Safe Sidewalk F	Programs and	d is require	ed to address the
DESCRIPTION/SCOPE: This praccessible ramps and construc	oject consists of removal tion of new 4-1/2-inch cond	of existing dama crete sidewalks an	aged or non d accessible	-complian ramps.	t sidewalks and
An Interlocal Agreement is to be reimburse the City for the additi agreement to address future ma	e prepared and executed wo	ith the Energy Co	mui al a u 8.4 a u		strict to naintenance
The Contract duration for this pro	oject is 180 calendar days.	This project was d	lesigned by C	Quadrant (Consultants Inc
LOCATION: The work sites are Grids.					
BIDS: Bids were received on M	lay 10, 2007. The six þids	are as follows:			
Bidder 1. CAAN Construction Server 2. GLM Contracting, L.P. 3. Total Contracting Limited 4. ACM Contractors,Inc. 5. Tikon Group Inc. 6. Southern Customs,Inc.			Bid Amou \$668,956.9 \$698,282.3 \$792,920. \$844,592.3 \$1,024,861. \$1,262,265.	95 35 15 35 35	
REQUIRED AUTHORIZATION		20-MAM11		•	MOT
F&A Budget:	Other Authorization:	Other Authori	ization		

Daniel W. Krueger, P.E., Deputy Director Engineering and Construction Division REV. 3/06

Date
Subject: Contract Award for Safe Sidewalk Program E-3. W.B.S. No. N-00610A-00E3-4.

Originator's Initials 2 of 2

<u>AWARD:</u> It is recommended that this construction Contract be awarded to CAAN Construction Services, Inc. with a low bid of \$668,956.95 and that Addendum Number 1 be made a part of this Contract.

PROJECT COST: The total cost of this project is \$839,437.92 to be appropriated as follows:

•	Bid Amount	\$668,956.95
•	Contingencies	\$33,447.85
•	Engineering and Testing Services	\$30,000.00
•	Project Management	\$66,895.70
•	Construction Management	\$40,137.42

Engineering and Testing Services will be provided by Bandy & Associate, Inc. under a previously approved contract number.

Construction Management Services will be provided by City of Houston.

M/WBE PARTICIPATION: No MWBE participation is required for this project.

MSM:DWK:RKM:MAM:SP

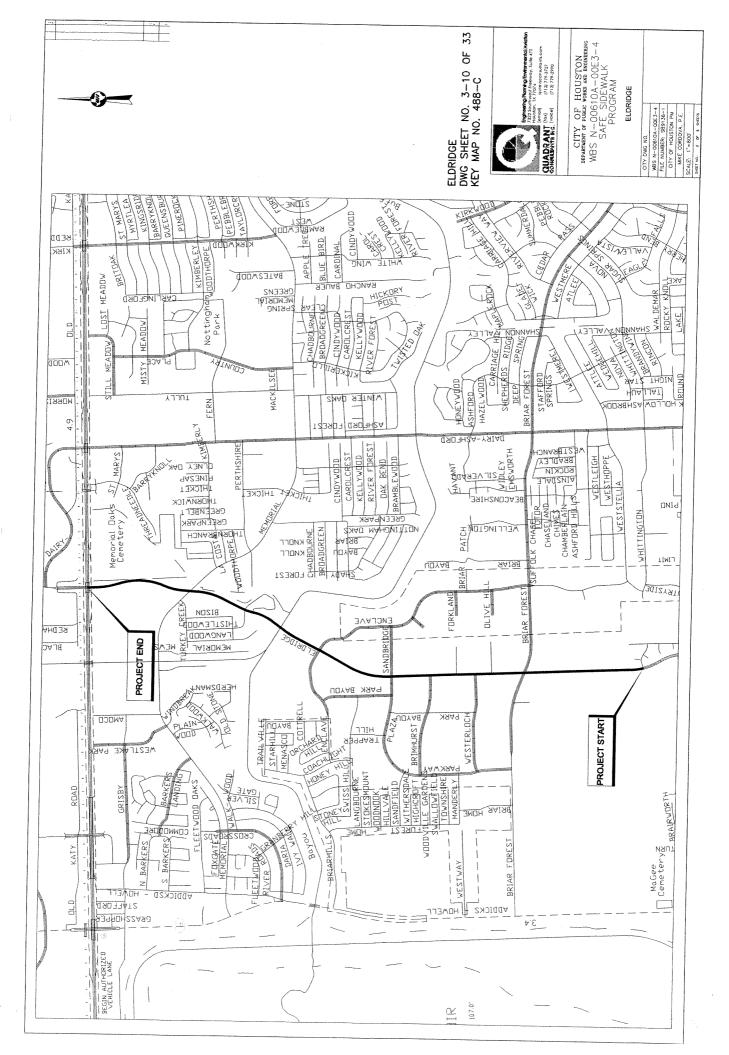
c: Daniel W. Krueger, P.E.

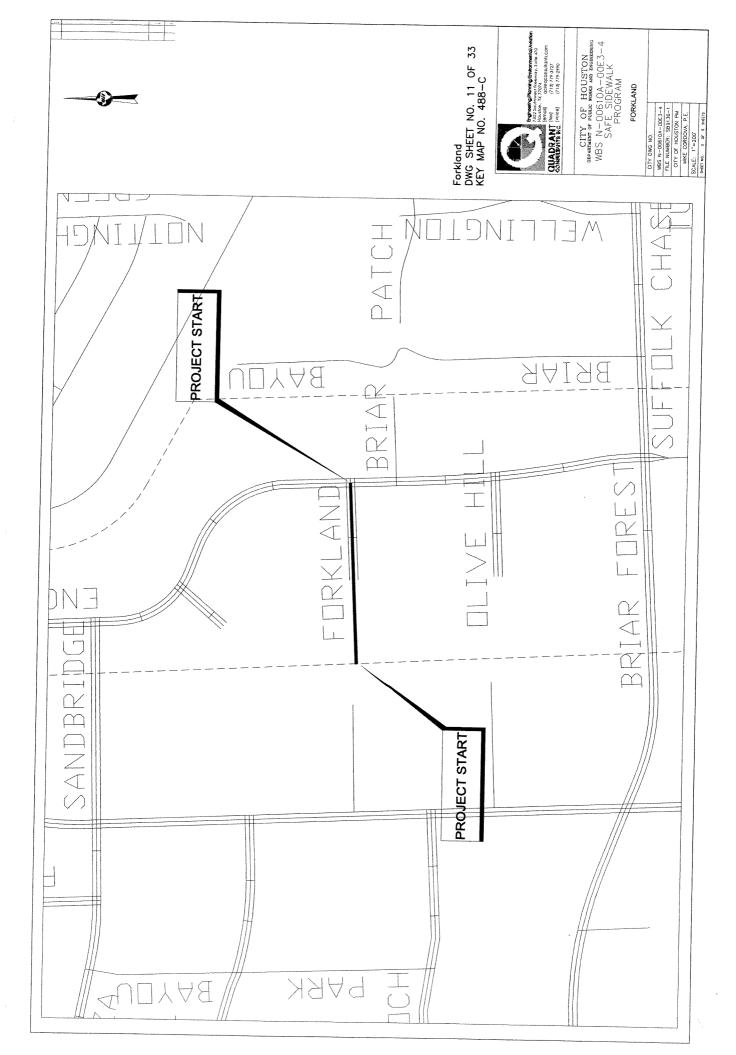
Marty Stein Susan Bandy Velma Laws Michael Ho, P.E. Craig Foster

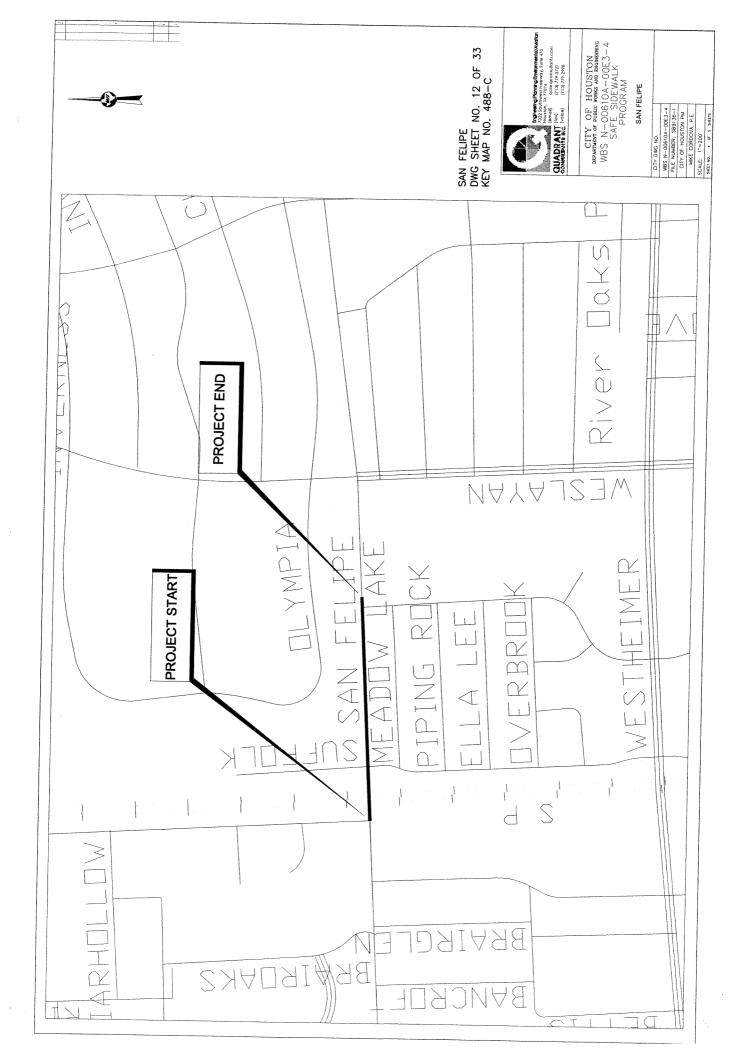
WBS No. N-00610A-00E3-4

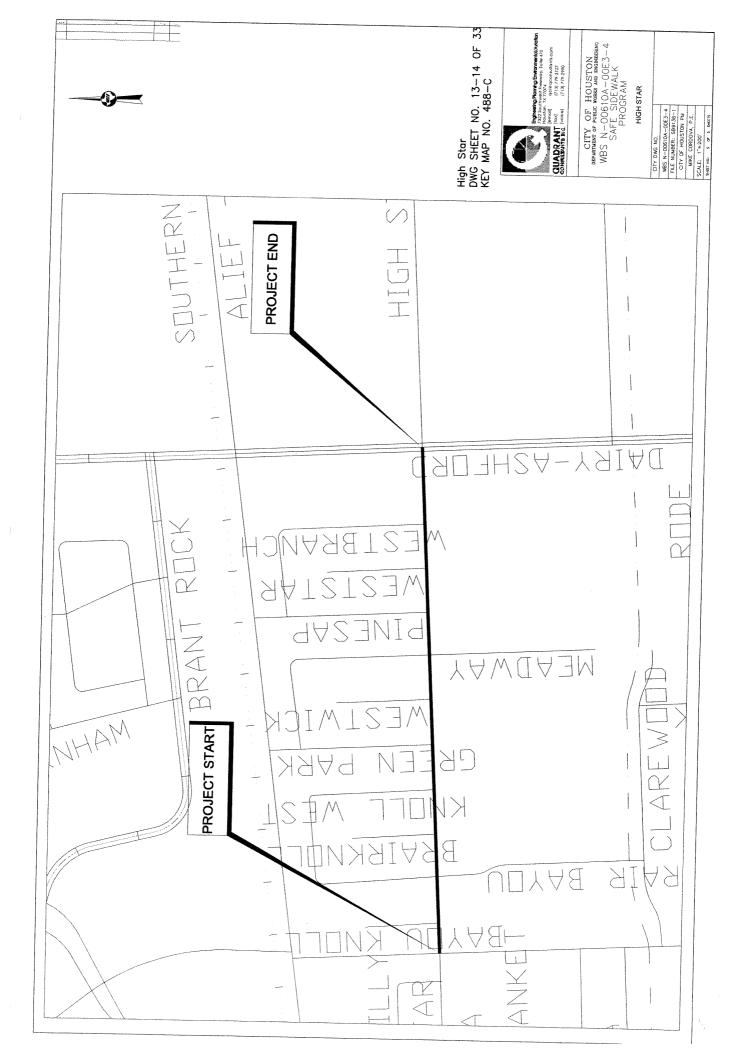
3.7 Advertisement/Bid/Award Records

 $S: \label{lem:condition} S: \label{lem:condi$









SUBJECT: Contract Award for Sanitar Sliplining and Pipe Burstin WBS# R-000266-0105-4	y Sewer Rehabilitation by g Methods	Page 1 of 2	Agenda Item #		
FROM (Department or other point of o	origin): Or	igination Date	Agenda Date		
Department of Public Works and Engine	eering	10-10-07	OCT 1 7 2007		
DIRECTOR'S SIGNATURE Director Michael S. Marcotte, P.E., DEE, Director	All	uncil District affected	:		
For additional information contact: Yogesh Mehta, P.E. Acting Senior Assistant Director Phone:	Col	e and identification ouncil action:	f prior authorizing		
RECOMMENDATION: (Summary)					
Accept low bid, award construction contract, and appropriate funds.					
Amount and Course and					
onor deficit and 100. 8500. This project	3,274.00 from Water and Sew et is eligible for low interest fu	er System Consolidated nding through the State	F&A Budget:		
Revolving Fund (SRF), Tier III. SPECIFIC EXPLANATION: This project	et is part of the Neighborh	nding through the State	Miselse		
DESCRIPTION/SCOPE: This project con	et is eligible for low interest fu	nding through the State od Sewer Rehabilitation an emergency basis through	on Program and is required bughout the City.		
Revolving Fund (SRF), Tier III. SPECIFIC EXPLANATION: This project renew/replace various deteriorated neighbor DESCRIPTION/SCOPE: This project concontract duration for this project is 540 cal	et is eligible for low interest further is part of the Neighborhood or hood collection systems on a sists of sanitary sewer rehabiliendar days.	nding through the State od Sewer Rehabilitation an emergency basis through	on Program and is required bughout the City.		
Revolving Fund (SRF), Tier III. SPECIFIC EXPLANATION: This project renew/replace various deteriorated neighbor contract duration for this project is 540 callacter. The project area is generally	et is eligible for low interest further than the series of the Neighborhood or hood collection systems on a sists of sanitary sewer rehabited and the series of the City Limits.	nding through the State	on Program and is required bughout the City.		
Revolving Fund (SRF), Tier III. SPECIFIC EXPLANATION: This project renew/replace various deteriorated neighbor contract duration for this project is 540 callaboration. The project area is generally	et is eligible for low interest further than the series of the Neighborhood or hood collection systems on a sists of sanitary sewer rehabited and the series of the City Limits.	nding through the State	on Program and is required bughout the City. d pipe bursting methods.		
Revolving Fund (SRF), Tier III. SPECIFIC EXPLANATION: This project renew/replace various deteriorated neighbor contract duration for this project is 540 call LOCATION: The project area is generally BIDS: Three (3) bids were received on July	et is part of the Neighborhood corhood collection systems on a sists of sanitary sewer rehabile endar days. bounded by the City Limits. y 5, 2007 for this project as for the collection in th	od Sewer Rehabilitation of semergency basis through the state of sewer Rehabilitation of the sewer Rehabilitation	on Program and is required bughout the City. In the control of th		

File/Project No. WW 4257-84	CUIC# 20R				
F&A Director:	Other Authorization:	Other Authorization:	NOT		

	Date	Subject: Contract Award for Sanitary Sewer Rehabilitation by Sliplining and Pipe Bursting Methods	Originator's	Page 2 of 2
F		WBS# R-000266-0105-4	705	2 01 2

AWARD: It is recommended that this construction contract be awarded to PM Construction & Rehabilitation, L.P. with a low bid of \$3,566,454.30, and that Addendum No. 1, dated 07/02/2007 be made part of this contract.

PROJECT COST: The total cost of this project is \$3,853,274.00 to be appropriated as follows:

•	Bid Amount	\$3,566,454.30
•	Contingencies	\$178,322.72
•	Project Management	\$53,496.98
•	Engineering Testing Services	\$55,000.00

Engineering Testing Services will be provided by Aviles Engineering Corporation under a previously approved contract.

M/WDBE PARTICIPATION: The low bidder has submitted the following proposed MBE participation of 14%, WBE participation of 5%, and SBE participation of 3% to satisfy the goal for this project.

MBE - Name of Firms	Work Description	Amount	% of Contract
Deanie Hayes, Inc. Chief Solutions, Inc. T. Gray Utility & Rehab Co., LLC	Supplies Clean & TV Sewer Lines MH Rehab. TOTAL	\$213,987.26 \$142,658.17 <u>\$142,658.17</u> \$499,303.60	6.00% 4.00% <u>4.00%</u> 14.00%
WBE - Name of Firms	Work Description	<u>Amount</u>	% of Contract
CBL Industries, LLC	Asphalt Paving TOTAL	\$178,322.72 \$178,322.72	5.00% 5.00%
SBE - Name of Firms	Work Description	Amount	% of Contract
5M Rope & Supply, LLC	Supplies TOTAL	\$106,993.63 \$106,993.63	3.00% 3.00%

All known rights-of-way and easements required for this project have been acquired.

MSM:JT:YM:JGM:FOS:mf

cc: Marty Stein
Jeff Taylor
Susan Bandy, CPA
Velma Laws
Michael Ho, P.E.
File No. WW 4257-84

TO: Mayor via City Secretary

REQUEST FOR COUNCIL ACTION

			F	ubho Utilities Divi	sion
		/ Addionization,		Other Authorization:	101
	de/Proiect No. WW 4257-85 A Director:	REQUIRED AUTH Other Authorization:			CUIC# 20RBW184
\$3,010,830.30					
					V
	3. Underground Techno	logies, Inc.	\$3,558,338.48 \$3,818,856,30		
	 PM Construction & F North Houston Pole I 	Rehab, L.P.		\$3,514,513.0	
	<u>Bidder</u>			Bid Amount	
B	SIDS: Three (3) bids were receive	d on July 12, 2007 for this projec	t as follo	ws:	
L	OCATION: The project area is go	enerally bounded by the City Lim	its.		
<u>E</u>	DESCRIPTION/SCOPE : This project is	ject consists of sanitary sewer re 540 calendar days.	habilitati	on by sliplining and p	pipe bursting methods. The
r	SPECIFIC EXPLANATION: This renew/replace various deteriorated	s project is part of the Neighborhood collection systems	orhood S s on an er	ewer Rehabilitation mergency basis throug	Program and is required to ghout the City.
Ι,	Amount and Source of Funding Construction Fund No. 8500. Thi Revolving Fund (SRF), Tier III.	: \$3,797,956.00 from Water and s project is eligible for low intere	est fundin	ystem Consolidated g through the State	F&A Budget:
F	Accept low bid, award construction				
	RECOMMENDATION: (Summa	ry)			
-	Yogesh Mehta, P.E. Acting Senior Assistant Director I	Phone: (713) 641-9152		N/A	
	For additional information con		Date an Counci	d identification of p	orior authorizing
M	DIRECTOR'S SIGNATURE Michael S. Marcotte, P.E., DEE,	0207 Director	Counci All	I District affected:	
	Department of Public Works and	Engineering		10-10-01	OCT 1 7 2007
	FROM (Department or other po	- ,	í	ation Date	Agenda Date
	SUBJECT: Contract Award for Sliplining and Pipe WBS# R-000266-0	Sanitary Sewer Rehabilitation by Bursting Methods 106-4	,	Page 1 of 2	Agenda Item #

	Date	Subject: Contract Award for Sanitary Sewer Rehabilitation by	Originator's	Paga
		Sliplining and Pipe Bursting Methods	Initials	Page 2 of 2
_		WBS# R-000266-0106-4	7-5	_ J

<u>AWARD:</u> It is recommended that this construction contract be awarded to PM Construction & Rehabilitation, L.P. with a low bid of \$3,514,513.05, and that Addendum No. 1, dated 07/02/2007 be made part of this contract.

PROJECT COST: The total cost of this project is \$3,797,956.00 to be appropriated as follows:

•	Bid Amount	\$3,514,513.05
•	Contingencies	\$175,725.65
•	Project Management	\$52,717.30
•	Engineering Testing Services	\$55,000.00

Engineering Testing Services will be provided by Professional Service Industries, Inc. under a previously approved contract.

M/WDBE PARTICIPATION: The low bidder has submitted the following proposed MBE participation of 14%, WBE participation of 5%, and SBE participation of 3% to satisfy the goal for this project.

MBE - Name of Firms	Work Description	Amount	% of Contract
Deanie Hayes, Inc. Chief Solutions, Inc. Standard Cement Materials, Inc.	Supplies Clean & TV Sewer Lines MH Rehab. TOTAL	\$210,870.78 \$140,580.52 \$140,580.52 \$492,031.82	6.00% 4.00% <u>4.00%</u> 14.00%
WBE - Name of Firms	Work Description	<u>Amount</u>	% of Contract
CBL Industries, LLC	Asphalt Paving TOTAL	\$175,725.65 \$175,725.65	5.00% 5.00%
SBE - Name of Firms	Work Description	Amount	% of Contract
5M Rope & Supply, LLC	Supplies TOTAL	\$105,435.39 \$105,435.39	3.00% 3.00%

All known rights-of-way and easements required for this project have been acquired.

MSM:JT:YM:JGM:FOS:mf

cc: Marty Stein Jeff Taylor

Susan Bandy, CPA

Velma Laws

Michael Ho, P.E.

File No. WW 4257-85

Mayor via City Secretary REQUEST FOR COUNCIL ACTION SUBJECT: Award Construction Contract The Gonzalez Group, LP. Page Agenda Renovation of Kashmere Multi-Service Center 1 of 2 **Item** WBS No. H-000053-0001-4 FROM (Department or other point of origin): General Services Department Origination Date Agenda Date 10-11-07 OCT 1 7 2007 **DIRECTOR'S SIGNATURE:** Council District: Issa Z. Dadoush, P.E. For additional information contact: Date and identification of prior authorizing Jacquelyn L. Nisby Phone: 713-247-1814 Council action: RECOMMENDATION: Award construction contract and allocate funds for the project. **Amount and Source of Funding** \$ 3,053,000.00 - Federal Government - Grant Funded (5000) CDBG F&A Budget: SPECIFIC EXPLANATION: The General Services Department (GSD) recommends that City Council award a construction contract to The Gonzalez Group, L.P. on the low bid amount of \$3,328,515.00 to provide construction services for renovation of the Kashmere Multi-Service Center for the Houston Department of Health and Human Services (HDHHS). The requested appropriation of \$3,053,000.00 provides funding for FY08 construction costs, and fully funds the 10% contingency, engineering testing, construction management services, and air monitoring portions of the contract. GSD is requesting a 10% contingency to address unforeseen conditions that are typically inherent in the renovation of aged facilities. The remaining construction costs of \$771,251.00 will be appropriated during the first quarter of FY09. PROJECT LOCATION: Kashmere Multi-Service Center 4802 Lockwood (454U) PROJECT DESCRIPTION: This facility was originally constructed in 1984. Since that time, the building has deteriorated substantially. The scope of work consists of a building addition, new roof, structural modifications, plumbing repairs, building code and ADA updates, HVAC replacement including replacement of all ductwork, installation of a new fire alarm and sprinkler system, and reconfiguration of interior spaces. The senior citizen's area is being expanded due to heavy usage by the community. The contract duration for this project is 375 calendar days. The design consultant for this project is Kirksey. The following three bids were received on April 12, 2007: BIDS: <u>Bidder</u> **Total Bid Amount** 1. The Gonzalez Group, LP. \$ 3,328,515.00 2. Division One Construction, L.P. \$ 3,574,000.00 CBIC Construction & Development, L.P. 3. (non-responsive bid) REQUIRED AUTHORIZATION CUIC ID # 25CONS02

Wendy Teas Heger, AIA

Chief of Design and Construction Division

General Services Department

Richard Celli, Director Department of Housing and **Community Services**

Stephen L. Williams, M.ED, MPA, Director

Department of Health and Human Services

	Date	SUBJECT: Award Construction Contract The Gonzalez Group, LP.	Originator's	Page
	*	Renovation of Kashmere Multi-Service Center WBS No. H-000053-0001-4	Initials	2 of 2
9	ΔWΔRΓ): It is recommended that City Council and the	LJC	

AWARD: It is recommended that City Council award the construction contract to The Gonzalez Group, L.P. and allocate funds for the project, including \$85,000.00 for construction management services under the existing contract with Kirksey, \$29,000.00 for air quality monitoring under the existing contract with Environmental Consulting Services, and \$48,884.50 for engineering testing services under the existing contract with Alliance Laboratories, Inc.

FUNDING SUMMARY FY 2008:

\$ \$	2,557,264.00 332,851.50	Construction Contract Services 10% Contingency
\$	2,890,115.50	Total Contract Services
\$	48,884.50	Engineering Testing
	29,000.00	Air quality monitoring
\$	85,000.00	Construction Management
\$	3,053,000.00	Total Funding

FUNDING SUMMARY FY 2009:

Summit Steel Fabricators, Inc.

Firm (MBE)

\$ 771,251.00	Construction Contract Services
\$ 0.00	Contingency
\$ 771,251.00	Total Funding

Scope of Work

CONSTRUCTION GOALS: An MBE goal of 14%, SBE goal of 5%, and WBE goal of 5% have been established for this contract. The contractor has submitted the following certified subcontractors to achieve the goals:

Amount

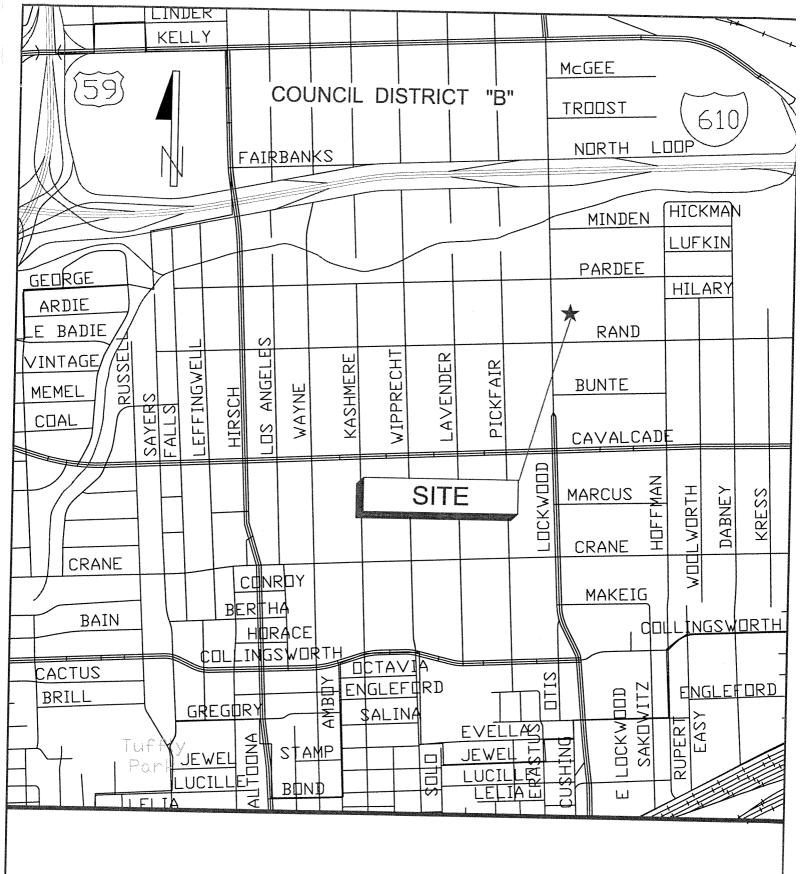
% of Contract

Firm (SBE)	Scone of Work		A 4	•
IOIAL		\$	176,000.00	5.29%
Ranger Glass TOTAL	Glazing/ Storefront	\$ \$	55,000.00 121,000.00	1.65% 3.64%
MEK Interiors & Floors, Inc.	Flooring			
Firm (WBE)	Scope of Work		Amount	% of Contract
TOTAL		\$	563,675.00	16.93%
Houston Electrical Concepts	Electrical	\$	463,675.00	13.93%
Summit Steel Fabricators, Inc	Steel	\$	100,000.00	3.00%

Firm (SBE)	Scope of Work		<u>Amount</u>	% of Contract
Chavez Services Companies, Inc. A & L Services, Inc. Ameritek Design, Inc. TOTAL	Drywall/ Acoustical HVAC Plumbing Millwork	\$ \$ \$	48,584.00 121,000.00 35,000.00 204,584.00	1.46% 3.64% 1.05% 6.15%

IZD:WTH:RAV:JLN:LJC:lc

c: Marty Stein, Issa Z. Dadoush P.E., Stephen L. Williams, Jacquelyn L. Nisby, James Tillman, Joseph Kurian, Kim Nguyen,



KASHMERE MULTI-SERVICES CENTER
4802 LOCKWOOD

COUNCIL DISTRICT "B"

KEY MAP NO. 454U

Director

	- wayor via City Secretary	REQUEST FOR	COUNCIL ACTION						
	SUBJECT: Appropriate Funds Project Management FY08 CIP Projects	Costs		Page 1 of 1	Agenda Item				
	FROM (Department or other point of	of origin):	Origination Date		10				
	General Services Department		9. 28.		Agenda Date				
	DIRECTOR'S SIGNATURE:				OCT 1 7 2007				
1	D Issa Z. Dadoush, P.E.	Yan oud 9/11/07	Council District(s	s) affected: All					
		713- 247-1814	Date and identific Council action: r	none					
	RECOMMENDATION: Appropriate bo CIP projects managed by the General	ond funds in the amount o Services Department.	of \$2,466,045.00 for	project manage	ment services associated with				
	Amount and Source of Funding:				F & A Budget:				
	\$ 53,835.00 Street & Bridge Consolidated Con	struction Fund (4500)			Mill 5l				
	φ 323,331.00 Police Consolidated Ci	onstruction Fund (4504)	•		50				
	\$ 421,425.00 Public Library Consolid \$ 16,673.00 Public Health Consolid \$ 403,478.00 Consolid	dated Construction Fund	(4507)						
	9 402,470.00 General improvements	Consolidated Construct	ion Fund (4500)						
•	\$ 181,116.00 PWE-W & S System Consolidated Construction Fund (4509) \$ 25,721.00 C&E - Civic Center Facility Revenue Fund (8601)								
1 '	\$2,466,045.00 Total Appropriation	mity Revenue Fund (860	1)						
1	SPECIFIC EXPLANATION: The Gene	ral Services Deportment							
	SPECIFIC EXPLANATION: The Gene the CIP Salary Recovery Fund (Fund 10 Improvement Plan (CIP) projects for the	001) to cover reimbursat	recommends that (ble project managen	City Council app nent costs for F	propriate \$2,466,045.00 to				
	Improvement Plan (CIP) projects for the	e City departments listed	below.		1 2000 Capital				
-	The requested appropriation will reimbu provided by architects, engineers, proje	rse the CIP Salary Reco	very Fund for the a	ctual cost of pro	icat management				
	provided by architects, engineers, projects to manage design and constructions.	ct managers and admini	strators in FY08. The	hese employees	pect management services provide labor and				
6	costs are derived from FY07 timesheets	and solome motors -l-	rit projects and assi	ociated contract	ts. Project management				
. 6	employees reduces the City's overall op	erational budget and pro	vides citizens with a	a better adminis	ry of salaries for City tration of general funds				
L	ZD:WTH:JLN:wth				er general langs.				
		RECUIPED	AUTHORIZATION						
C	General Services Department:	Houston Public Libr		T.,	CUIC#25WTH47				
	1/ / 1/2	A A	ary.	Houston Poli	ce Department:				
	Menay Ager								
	Vendy Teas Heger, AIA	July Dis		11/1/10	V A				
	chief of Design & Construction Division	Rhea Brown Lawson,	Ph.D., Director	Harold I Hurt	t, Chief of Police				
Н	ouston Fire Department:	Department of Healtl	ո & Human	Solid Waste N	Management Department:				
	00.00.0/	Services:			2				
1	I'm Samb of	141 21	12 3	Tor	XChe				
Р	hil Boriskie, Fire Chief	Stephen L. Williams, E	Maya Director	11					
P	ublic Works & Engineering	Parks and Recreation	Department:	Harry Hayes, E					
Do Z	epartment:		· separament.	Facilities Department	nd Entertainment				
\mathcal{Z}	R and		-		- Griefit,				
U	Julul Muty rorg			Dark	Merch				
¥£. \1:	7	Tof Turne		DUWN	- vous a				
Di.	chael S. Marcotte, P.E., D.E.E., rector	Joe Turner, Director	(Dawn Ullrich D	irector				

Dawn Ullrich, Director

	REQUEST FOR COUN	CIL ACTION						
TO: Mayor via City Secretary				RCA	# 7606			
Subject: Amend Council Motion	on No. 2007-0260, Passed 3/7	'2007 to	Category #	Page 1 of 2	Agenda Item			
Purchase Additional Automo	biles, Vans, Utility Vehicles and	d Light-Duty	1 & 4		. A			
Trucks for Various Departme		/	11.1114					
S27-N22152A2								
FROM (Department or other poi	int of origin):	Origination Date		Agenda Date	<u></u>			
Calvin D. Wells								
City Purchasing Agent		October 02, 2007			1 7 2007			
Finance and Administration D	Department				1 / 200/			
DIRECTOR'S SIGNATURE		Council Distr	rict(s) affected					
Muin 2h	Illy	All						
V .	For additional information contact:				Date and Identification of prior authorizing			
Ray DuRousseau	Phone: (713) 247-1735	Council Action:						
	Phone:			CM Nos. 2007-0260, 03/07/07 & 2007-0476,				
			05/	09/07				

RECOMMENDATION: (Summary)

Approve an ordinance authorizing 1) the creation of the Reimbursement of Equipment/Projects Fund (Fund 1850), 2) the appropriation of \$973,558.00 out of the Reimbursement of Equipment/Projects Fund (Fund 1850), 3) the appropriation of \$1,935,797.00 out of the Equipment Acquisition Consolidated Fund (Fund 1800); and 4) amend Council Motion No. 2007-0260, passed March 7, 2007, to purchase additional automobiles, vans, utility vehicles and light-duty trucks for a total increase of \$5,665,594.00 for various departments.

Award Amount - \$5,665,594.00

See Attachment No. 1 for Source of Funding

SPECIFIC EXPLANATION:

The City Purchasing Agent recommends that City Council approve an ordinance authorizing 1) the creation of the Reimbursement of Equipment/Projects Fund (Fund 1850), 2) the appropriation of \$973,558.00 out of the Reimbursement of Equipment/Projects Fund (Fund 1850), 3) the appropriation of \$1,935,797.00 out of the Equipment Acquisition Consolidated Fund (Fund 1800), and 4) amend Council Motion No. 2007-0260, passed March 7, 2007, which was previously amended by Council Motion No. 2007-0476, passed May 9, 2007, to purchase additional automobiles, vans, utility vehicles and light-duty trucks, as listed below, for a total increase of \$5,665,594.00 for various departments, and that authorization be given to issue purchase orders to the awarded suppliers as shown below. These vehicles will be used citywide by Department personnel to conduct City business and provide services to the citizens of Houston.

Philpott Motors, Ltd.: Amend award to purchase Item No. 1, thirty intermediate, 4-door, hybrid-electric sedans; Item No. 5, a full-size, 4-door, rear-wheel drive sedan; Item No. 9, forty-seven light-duty, 4-door, hybrid-electric, utility vehicles; Item 11, two light-duty, 4-door, utility vehicles; Item No. 12, five heavy-duty, 4-door, utility vehicles; Item 14, five full-size, 7200-lb. Gross Vehicle weigh Rating (GVWR), extended-length, cargo vans; Item 15, eight full-size, 9400-lb. GVWR, extended length, cargo vans; Item No. 19, fourteen 1/2-ton regular cab, short-bed, gasoline-powered, pickup trucks; Item No. 21, six 1/2-ton extended cab, short-bed, gasoline-powered, pickup trucks; Item No. 22, ninety-four 3/4-ton, regular cab, long-bed, gasoline-powered, pickup trucks; Item No. 26, fourteen 8600-lb. GVWR, regular cab, gasoline-powered, cabs & chassis, four mounted with truck bodies; and Item No. 29, nine 13,000-lb., crew cab, diesel-powered, cabs & chassis mounted with truck bodies in the amount of \$4,430,822.00.

	REQUIRED AUTHÓRIZA	TION	(2) / 100
F&A Director:	Other Authorization:	Other Authorization:	9/10

15+t

F & A Budget

Date: 10/2/2007	Subject: Amend Council Motion No. 2007-0260, Passed 3/7/2007 to Purchase Additional Automobiles, Vans, Utility Vehicles and Light-Duty Trucks for Various Departments	Originator's Initials LR	Page 2 of 2
	S27-N22152A2	DAY.	

PFPP, L.P., d/b/a Planet Dodge: Amend award to purchase Item No. 4, seventy-seven full-size, 4-door, front-wheel drive sedans in the amount of \$1,234,772.00.

The vehicles that will be purchased with funding from the Equipment Acquisition Consolidated Fund (Fund 1800) are included in the adopted FY2008 Equipment Acquisition Plan.

In January 2007, as a result of advertising this bid in accordance with the requirements of the State of Texas bid laws, bids were received from six vehicle suppliers. The bid document included a provision that allows the City to purchase additional vehicles through March 7, 2008, provided the contractors agree to honor the original prices. Philpott Motors, Ltd. and PFPP, L.P., d/b/a Planet Dodge have agreed, in writing, to honor their original bid prices for the vehicles requested in this award.

These vehicles will meet the EPA's current emission standards for low emission vehicles. They will come with a full three-year/36,000-mile bumper-to-bumper warranty, and the life expectancy is seven years or 100,000 miles. For vehicle usage and replacement details, see Attachment No. 2, Equipment Justification Summary.

Buyer: Louis Reznicek

Attachments:

- 1. Source of Funding
- 2. Equipment Justification Summary
- 3. M/WBE Zero Percentage Goal Document Approved by the Affirmative Action Division



CITY OF HOUSTON Finance and Administration Department

Bill White

Mayor

Judy Gray Johnson Director P.O. Box 1561 Houston, Texas 77251-1561

T. 713-837-9941 F. 713-837-9826 www.houstontx.gov

To:

Mayor Bill White

City Council

From:

Judy Gray Johnson, Director

Finance and Administration

Date:

October 12, 2007

#41

Cc:

Annise Parker, Controller

Subject: Council Agenda Item # -

October 17, 2007 -Creation of Fund 1850

The purpose of this memo is to add explanation for approval of a new fund within the cluster of funds that are currently funded with Commercial Paper Series E.

The proposed Fund 1850, Reimbursement of Equipment/Projects Fund, would operate similar to the current Fund 1800, Consolidated Equipment Acquisition Fund. Currently, Fund 1800 is used to fund the Equipment Acquisition Plan as approved by the Mayor and City Council. By having Fund 1800 set up as a funded program by fiscal year, we are able to more readily monitor the planned versus actual expenditures. We are proposing the creation of Fund 1850 to be used primarily to segregate the growing number of projects/expenditures that are to be reimbursed by the departments, tax increment reinvestment zones, or other outside sources. Currently, these acquisitions are funded through Fund 1800. Some examples of this type of reimbursable are the purchase of Heavy Equipment by Solid Waste to be paid for by operational savings. Others include the integrated Case Management System by Municipal Courts, Parking Meters for Convention and Entertainment and the purchase by HPD of 100 additional marked units. These expenditures, while funded with Series E Commercial Paper, are to be repaid by the respective departments. Fund 1850 would also be funded from Series E Commercial Paper. however by creating this new fund, we can segregate the approved Equipment Acquisition Plan acquisitions from those purchases that are not part of the plan and are to be reimbursed.

By segregating reimbursable acquisitions into a separate fund, we can more easily and clearly identify, reconcile, bill and collect these reimbursable expenditures. Additionally, it provides a greater degree of transparency in the overall utilization of the Commercial Paper Series E Program.

SOURCE OF FUNDING S27-N22152-A2 RCA 7606

FUND NO.	FUND NAME	AWARD AMOUNT
1800-07	FY07 - Equipment Acquisition Consolidated Fund	\$208,760.00
1800-08	FY08 - Equipment Acquisition Consolidated Fund	\$1,935,797.00
1850	Reimbursement of Equipment/Projects Fund	\$973,558.00
2002	Health Special Revenue Fund	\$55,083.00
2201	Police Special Services	\$183,992.00
2203	Asset Forfeiture Fund - Justice	\$176,396.00
2300	Sign Administration Fund	\$46,092.00
2301	Building Inspection Fund	\$553,104.00
2302	Stormwater Fund	\$72,458.00
5030	Federal State Local - Pass Through Fund**	\$59,379.00
8012	HAS-AIR Capital Outlay Fund	\$343,974.00
8305	PWE-Combined Utility System General Purpose Fund	\$973,497.00
8700	Parking Management Operating Fund	\$83,504.00
	TOTAL AWARD	\$5,665,594.00

^{**} Biowatch Monitoring Grant

^{**} H-GAC Clean Waters Grant

BID ITEM NO./ DESCRIPTION	REQUISITION NO.	QTY	DEPARTMENT FLEET USAGE	EQUIPMENT REPLACEMENT		
No. 1/ Series 358E, Hybrid-Electric, Intermediate Sedan	10036749	1	Fire Department This vehicle will be used citywide by the Department's Fire Prevention and other non-emergency staff positions to provide service to the citizens of Houston.	Shop No. 22807	<u>Age-Yrs.</u> 13	<u>Mileage</u> 186,665
	10033791	10	Fire Department These vehicles will be used citywide by the Department's Fire Prevention and other non-emergency staff positions to provide service to the citizens of Houston.	Shop No. 22853 22855 23565 23566 23567 23568 23569 23571 23573 23574	Age-Yrs. 13 13 13 13 13 13 13 13 13 1	Mileage 119,202 142,451 105,391 126,721 149,253 148,008 97,634 126,013 142,377 141,941
	10034217	2	Solid Waste Management These vehicles will be used citywide by Department personnel to respond to safety and emergency situations, and to inspect service centers on a daily basis.	Shop No. 24602 27653	Age-Yrs. 12 10	Mileage 124,724 236,361
	10032208	2	General Services These vehicles will be used citywide by the Department as pool/assigned vehicles for personnel to conduct City business.	units and fue	Age-Yrs. 8 8 cles are dedicate availability has, problematic, c	s been
	10031539	3	General Services These vehicles will be used citywide by the Department as pool/assigned vehicles for personnel to conduct City business.	Shop No. 26930 24632 25655	Age-Yrs. 10 12 11	Mileage 112,317 83,269 97,000

BID ITEM NO./ DESCRIPTION	REQUISITION NO.	QTY	DEPARTMENT FLEET USAGE	EQUI	PMENT REPLA	CEMENT
No. 1/ Series 358E, Hybrid-Electric, Intermediate Sedan	10030178	1	Houston Airport System This vehicle will be used at the George Bush Intercontinental Airport by the Department as a pool vehicle for personnel to conduct City business.	<u>Shop No.</u> 28987	Age-Yrs. 9	<u>Mileage</u> 92,960
	10028729	2	Health & Human Services These vehicles will be used citywide in the Department's Emergency Medical Services Inspection Program to transport inspectors and grant associated equipment.	Additions to These vehic inspectors.	the Fleet les required for	two new
	10030214	1	Convention & Entertainment Facilities This vehicle will be used citywide by the Department to transport its Parking Enforcement Officers.	<u>Shop No.</u> 27529	Age-Yrs. 10	<u>Mileage</u> 90,000
	10030216	1	Convention & Entertainment Facilities This vehicle will be used citywide by the Department to transport its Parking Enforcement Officers.	<u>Shop No.</u> 27554	Age-Yrs. 10	<u>Mileage</u> 91,000
	10030252	1	Convention & Entertainment Facilities This vehicle will be used citywide by the Department to transport its Parking Enforcement Officers.	<u>Shop No.</u> 28554	Age-Yrs. 9	<u>Mileage</u> 66,000

BID ITEM NO./ DESCRIPTION	REQUISITION NO.	QTY	DEPARTMENT FLEET USAGE	EQUII	PMENT REPLA	CEMENT
No. 1/ Series 358E, Hybrid-Electric, Intermediate Sedan	10030695	1	Convention & Entertainment Facilities This vehicle will be used citywide by the Department to transport administrative staff for field location investigations, and to attend meetings and presentations for Civic and Homeowner Associations.	Shop No. 27542	Age-Yrs. 10	Mileage 66,091
	10032338	2	Finance & Administration These vehicles will be used citywide by the Department to transport Commercial Permitting & Enforcement investigators to monitor business facilities to ensure compliance with City Code of Ordinances.	Shop No. 26916 26919	<u>Age-Yrs.</u> 10 10	<u>Mileage</u> 134,262 155,600
	10032370	1	Finance & Administration This vehicle will be used citywide by the Department to transport Regulatory Affairs investigator to monitor vehicles for hire (taxicabs, limousines, charter buses) to ensure compliance with City Code of Ordinances.	<u>Shop No.</u> 30054	Age-Yrs. 8	<u>Mileage</u> 85,501
	10032143	2	Information Technology These vehicles will be used citywide by the Department to transport its infrastructure technical personnel to City facilities to support the telephone network system.	<u>Shop No.</u> 24031 17942	Age-Yrs. 12 16	<u>Mileage</u> 99,990 139,763

BID ITEM NO./ DESCRIPTION	REQUISITION NO.	QTY	DEPARTMENT FLEET USAGE	EQUIPMENT REPLACEMENT		CEMENT
ITEM NO. 4/	10034322	65	Police Department	Shop No.	Ago Vro	Milenee
SERIES 373B,	10001022	00	1 once Department	20204	<u>Age-Yrs.</u> 14	Mileage
FULL SIZE RWD,			These vehicles will be used	22533	13	77,958
6-CYLINDER			citywide by the Department as	22535	13	118,740
SEDAN			unmarked units for its	22536		119,482
OLD/ III			investigative officers to carry	22549	13	107,570
			out their assigned duties.	22579	13 13	87,135
			out their assigned duties.	22612	13	108,374
				24095	12	97,681
				24094	12	157,187
				24090	12	147,187
				24089	12	105,692
				24089	12	97,140
				24063	12	108,229
				24104	12	113,830
				24055	12	92,715
				24133	12	100,528
				24058	12	100,132
				24110		82,719
				24111	12	117,511
				24054	12 12	127,622
				24131	12	110,533
				24152		130,730
		1		24155	12 12	91,380
		l		24761		88,058
				24834	12	81,426
				33862*	12	105,465
				24117	12	138,189
				23953	12	75,765
				24156	12 12	134,736
				24038	12	89,430
				23952	12	105,462
				23958	12	65,621
				23964	12	138,181 79,903
				23968	12	184,163
				23974	12	78,273
				23976	12	46,332
		1		23977	12	129,660
				24019	12	115,815
				23988	12	163,548
				23997	12	131,377
				24000	12	178,150
				24005	12	112,676
				24017	12	99,999
				24035	12	149,566
				24018	12	87,174
				23925	12	127,027
				24022	12	101,849
		1		23987	12	163,172
				26002	11	141,814
				* Seized Vehic		141,014
				Seizeu veni	ンロロ	

BID ITEM NO./	REQUISITION	QTY	DEPARTMENT	EQUI	PMENT REPLA	CEMENT
DESCRIPTION	NO.		FLEET USAGE			
ITEM NO. 4/	10034322		Police Department	Shop No.	Age-Yrs.	Mileage
SERIES 373B,	Continued			26003	11	106,352
FULL SIZE RWD,				26007	11	198,763
6-CYLINDER				26008	11	130,954
SEDAN				26013	11	95,451
				25992	11	130,505
				26014	11	142,657
				26032	11	109,665
				26009	11	191,921
				26000	11	87,133
				25998	11	80,671
				25993	11	80,680
				25990	11	104,204
				25989	11	100,762
				26033	11	124540
				26096	11	109,185
				25988	11	115,870
	10026861	11	Police Department	Shop No.	<u>Age-Yrs.</u>	<u>Mileage</u>
				25973	11	132,663
			These vehicles will be used	25995	11	144,510
			citywide by the Department as	26092	11	197,831
			unmarked units for its	26046	11	103,425
			investigative officers to carry	25970	11	118,656
			out their assigned duties.	28482	11	151,978
				26220	11	126,648
				26107	11	93,270
				26105	11	79,311
				26091	- 11	119,702
				26086	11	92,578
	10031095	1	Houston Airport System	<u>Shop No.</u> 31505	Age-Yrs. 6	<u>Mileage</u> 98,444
			This vehicle will be used at the George Bush Intercontinental			
			Airport by the Department's			
			Public Safety personnel			
			providing security and			
			responding to emergencies.			
ITEM NO. 5/ SERIES 374C,	10031019	1	Police Department	Shop No. 18772	Age-Yrs.	Mileage 169,961
FULL SIZE,			This vehicle will be used		3	100,001
RWD, 8-			citywide by the Department as			
CYLINDER			an unmarked unit for an			
SEDAN			Assistant Police Chief to carry			
			out assigned duties.			
ITEM NO. 9/	10029371	1	Houston Airport System	Shop No.	Age-Yrs.	Mileage
SERIES 660E,		.		27096	10	93,667
HYBRID			This vehicle will be used at		10	30,007
ELECTRIC,		1	William P. Hobby Airport by			
UTILITY			facilities inspector personnel			
VEHICLE			for daily maintenance			
			inspections.			***************************************

BID ITEM NO./ DESCRIPTION	REQUISITION NO.	QTY	DEPARTMENT FLEET USAGE	EQUIPMENT REPLACEMENT
ITEM NO. 9/ SERIES 660E, HYBRID ELECTRIC, UTILITY VEHICLE	10029421	1	Houston Airport System This vehicle will be used at the George Bush Intercontinental Airport by the Department's Public Safety personnel providing security and responding to emergencies.	<u>Shop No.</u> <u>Age-Yrs.</u> <u>Mileage</u> 31406 7 92,681
	10029513	1	Houston Airport System This vehicle will be used at Ellington Field Airport by the Department to transport Airport Manager in the performance of assigned duties	<u>Shop No.</u> <u>Age-Yrs.</u> <u>Mileage</u> 31409 7 87,022
	10029582	3	Houston Airport System These vehicles will be assigned to the Department's motor pool and will be used at the airports to transport employees performing assigned duties.	Shop No. Age-Yrs. Mileage 29003 9 76,346 31413 7 69,854 29175 9 86,482
	10029612	1	Houston Airport System This vehicle will be used at the William P. Hobby Airport by Public Safety personnel providing security.	Shop No. Age-Yrs. Mileage 30139 8 92,998
	10029862	1	Houston Airport System This vehicle will be used at the George Bush Intercontinental Airport by Security Inspectors for field audits and other security needs.	Addition to the Fleet This vehicle will be assigned to the Airport Security Control, Command and Communications Section, which currently, does not have an assigned vehicle.
	10029951	3	Public Works & Engineering These vehicles will be used citywide to transport Fleet Maintenance personnel inspecting vehicles and equipment being repaired by City contractors.	Shop No. Age-Yrs. Mileage 22791 13 110,015 27574 10 111,941 23150 13 112,227

BID ITEM NO./ DESCRIPTION	REQUISITION NO.	QTY	DEPARTMENT FLEET USAGE	EQUIPMENT REPLACEMENT
ITEM NO. 9/ SERIES 660E,	10030688	1	Houston Airport System	Addition to the Fleet
HYBRID ELECTRIC, UTILITY VEHICLE			This vehicle will be used at George Bush Intercontinental, William P Hobby, and Ellington Field Airports as a pool vehicle to transport the Department's Construction Project Team within and between airports to monitor construction activities.	This vehicle will be assigned to the Department's Construction Project Team, which currently does not have an assigned vehicle.
	10030870	1	Health & Human Services This vehicle will be used citywide by the Department's Administrative Services Section as a pool vehicle to deliver mail and support personnel in the performance of assigned tasks.	<u>Shop No.</u> <u>Age-Yrs.</u> <u>Mileage</u> 24636 12 159,558
	10030922	1	Public Works & Engineering This vehicle will be used citywide by the Department to transport Pubic Utilities Division employees for inspections and investigations of wastewater and storm drainage requirements for new and existing developments.	<u>Shop No.</u> <u>Age-Yrs.</u> <u>Mileage</u> 21193 14 104,952
	10030929	6	Public Works & Engineering These vehicles will be used citywide by the Department's Office of the City Engineer employees for daily inspections and field visits of various projects handled by this office.	Shop No. Age-Yrs. Mileage 25658 11 171,834 25659 11 154,600 26271 11 151,500 26269 11 160,342 27070 10 155,537 27071 10 146,285
	10030945		Public Works & Engineering These vehicles will be used citywide by the Department's Sign Administration employees for inspections and investigations to ensure compliance with the City of Houston Sign Codes.	Shop No. Age-Yrs. Mileage 30868 7 94,007 30725 7 107,065

BID ITEM NO./ DESCRIPTION	REQUISITION NO.	QTY	DEPARTMENT FLEET USAGE	EQUI	PMENT REPLA	CEMENT
DESCRIPTION ITEM NO. 9/ SERIES 660E, HYBRID ELECTRIC, UTILITY VEHICLE	NO. 10030967	18	FLEET USAGE Public Works & Engineering These vehicles will be used citywide by the Department's Construction Inspection employees for inspections and investigations to ensure compliance with the City of Houston Building Codes.	Shop No. 23157 28742 28739 28753 28526 28755 28746 28740 29528 29527 29529 30863 30589 30856 30866 30862 30851 30854	Age-Yrs. 13 9 9 9 9 9 9 9 7 7 7 7 7	Mileage 82,001 106,979 130,700 116,247 100,154 111,900 86,296 80,987 118,202 101,332 90,271 118,231 117,277 108,371 105,907 102,891 93,994 93,940
	10031049	1	Houston Airport System This vehicle will be used at George Bush Intercontinental, William P Hobby, and Ellington Field Airports as a pool vehicle to transport the Department's Marketing, Communications and Community Affairs staff within and between airports, and throughout the City of Houston.	<u>Shop No.</u> 30136	Age-Yrs. 8	Mileage 86,776
	10031125	1	Public Works & Engineering This vehicle will be used citywide by the Department for the transportation of the Street Maintenance management staff in the performance of assigned tasks.	Shop No. 23163	Age-Yrs. 14	<u>Mileage</u> 60,496
	10031536	2	Health & Human Services These vehicles will be used citywide in the Department's Environmental Health Division to transport employees and grant associated equipment.	inspection ac	Fleet ehicles are requ tivities mandate g ("Biowatch") P	d by the Whole

BID ITEM NO./	REQUISITION	QTY	DEPARTMENT	EOU	DMENT DEDLA	CEMENT
DESCRIPTION	NO.	Q I I	FLEET USAGE	EQUI	PMENT REPLA	CEMENI
ITEM NO. 9/ SERIES 660E, HYBRID ELECTRIC, UTILITY VEHICLE	10031610	1	General Services This vehicle will be used citywide by the Department to transport personnel managing and overseeing daily activities at City facilities.	<u>Shop No.</u> 22932	Age-Yrs. 14	<u>Mileage</u> 146,286
	10032713	2	Public Works & Engineering These vehicles will be used		ere are six vehic	
			citywide by the Department as pool vehicles to transport Real Estate employees in the performance of assigned duties.	vehicles are	es, and these ad required to incre and efficiency.	lditional ease
ITEM NO. 11/ SERIES 663B, 4- DOOR, UTILITY VEHICLE	10030977	2	Public Works & Engineering These vehicles will be used citywide by the Department's Public Utilities Division to transport maintenance employees for the inspection and repair of utility valves and utility lines.	Shop No. 18511 21500	<u>Age-Yrs.</u> 16 14	<u>Mileage</u> 171,324 121,200
ITEM NO. 12/ SERIES 665C, HEAVY-DUTY, 4- DOOR, UTILITY VEHICLE	10029418	2	Houston Airport System These vehicles will be used 24 hours, 7 days a week at the George Bush Intercontinental Airport to transport Operations Section personnel performing airfield and landside inspections, and responding to emergencies and routine incidents involving the public and airport tenant personnel.	Shop No. 34311 34652	Age-Yrs. 6 3	Mileage 72,755 73,841
	10033348		Solid Waste Management This vehicle will be used citywide by the Department to transport maintenance personnel responding to safety issues and emergency situations, and performing daily inspections of refuse collection centers.	<u>Shop No.</u> 22502	Age-Yrs. 13	<u>Mileage</u> 141,499

BID ITEM NO./ DESCRIPTION	REQUISITION NO.	QTY	DEPARTMENT FLEET USAGE	EQUI	PMENT REPLA	CEMENT
ITEM NO. 12/ SERIES 665C, HEAVY-DUTY, 4- DOOR, UTILITY VEHICLE	10034297	2	Solid Waste Management These vehicles will be used citywide by the Department to transport maintenance personnel responding to safety issues and emergency situations, and performing daily inspections of refuse collection centers.	<u>Shop No.</u> 25087 29032	Age-Yrs. 12 10	Mileage 230,688 149,863
ITEM NO. 14/ SERIES 685C, FULL SIZE, CARGO VAN	10031182	3	General Services These vehicles will be used citywide by the Department as mobile work stations to transport employees, equipment, and tools for maintenance services at City facilities.	Shop No. 18395 19421 25480	Age-Yrs. 16 14 11	Mileage 115,596 76,430 77,056
	10031529	1	Library This vehicle will be used citywide by the Department to deliver library materials and supplies to City libraries, and transport salvage and surplus materials.	Shop No. 29242	Age-Yrs. 9	<u>Mileage</u> 103,244
	10031582	1	Library This vehicle will be used citywide by the Department to deliver library materials and supplies to City libraries, and transport salvage and surplus materials.	<u>Shop No.</u> 29243	<u>Age-Yrs.</u> 9	<u>Mileage</u> 107,484
ITEM NO. 15/ SERIES 687C, EXTENDED, CARGO VAN	10029971	8	Police Department These vehicles will be used citywide by the Department to transport prisoners to/from City and County jails. They will also be used in sting operations, riots, or demonstrations where the Department may make mass arrests.	Shop No. 20175 21593 21595 21596 21611 21612 21872 25078	Age-Yrs. 14 14 14 14 14 14 14 14 14	Mileage 71,234 73,370 95,152 69,079 104,468 76,800 41,000 55,913

BID ITEM NO./ DESCRIPTION	REQUISITION NO.	QTY	DEPARTMENT FLEET USAGE	EQUIPMENT REPLACEMENT		
ITEM NO. 19/ SERIES 855C, 1/2-TON, SHORT BED, PICKUP TRUCK	10029907	1	Health & Human Services This vehicle will be used citywide in the Department's Environmental Health Division to transport employees and grant-associated equipment.	Addition to the Fleet This new vehicle is required for the inspection activities mandated by the Fat, Oil, and Grease ("FOG") Inspection Program.		
	10030864	3	Public Works & Engineering These vehicles will be used citywide by the Department's Construction Group to transport employees performing construction inspections, attending site meetings, and investigating and answering customer complaints during and after normal working hours.	Shop No. Age-Yrs. Mileage 24629 12 149,753 21099 14 96,250 26268 11 139,315		
	10030980	7	Public Works & Engineering These vehicles will be used citywide by the Department's Public Utilities Division to transport employees performing maintenance on drinking water wells, pumps, valves, and motors; and the wastewater treatment collection system and facilities.	Shop No. Age-Yrs. Mileage 18102 16 154,312 19385 15 170,022 18099 16 182,579 17320 17 103,136 23082 13 166,812 23633 13 165,479 24886 12 154,457		
	10031096	2	Public Works & Engineering These vehicles will be used citywide by the Department's Engineering Branch to transport employees tasked with the daily inspection of City Construction projects.	Additions to the Fleet These additional vehicles are required to provide transportation for two newly-hired inspectors.		
	10031594	1	Health & Human Services This vehicle will be used citywide in the Department's Environmental Health Division to transport employees and grant-associated equipment.	Addition to the Fleet This new vehicle is required for the inspection activities mandated by the Houston-Galveston Area Council Clean Waters Program.		

BID ITEM NO./	REQUISITION	QTY	DEPARTMENT	FOU	IPMENT REPLA	CEMENT
DESCRIPTION	NO.		FLEET USAGE		WENT KEI EA	CEMENT
ITEM NO. 21/ SERIES 862C, 1/2-TON, EXTENDED CAB, PICKUP TRUCK	10029597	1	Houston Airport System This vehicle will be used at the William P. Hobby Airport by the Department to transport maintenance employees, equipment and supplies to various work sites.	<u>Shop No.</u> 27097	Age-Yrs. 10	<u>Mileage</u> 85,246
	10031091	1	Public Works & Engineering This vehicle will be used citywide by the Department's Street & Bridge Maintenance Branch to transport employees and equipment in street resurfacing operations.	Shop No. 23173	Age-Yrs. 13	<u>Mileage</u> 153,626
	10031129	3	Public Works & Engineering These vehicles will be used citywide by the Department's Storm Sewer Maintenance Branch to transport field supervisors that conduct daily field investigations and manage field operations.	Shop No. 28199 28858 21371	<u>Age-Yrs.</u> 9 9 14	Mileage 220,878 172,523 138,962
	10031166	1	Public Works & Engineering This vehicle will be used citywide by the Department's Geo-Environmental Services Branch to transport an employee that will perform inspection and testing services to assure quality of materials.		ne Fleet nal vehicle is requ n for a newly-hir	
ITEM NO. 22/ SERIES 872C, 3/4-TON, REGULAR CAB, PICKUP TRUCK	10029980		Houston Airport System This vehicle will be used at the William P. Hobby Airport by the Department to transport employees, equipment, and supplies to various facilities for janitorial services.	<u>Shop No.</u> 16672	Age-Yrs. 18	<u>Mileage</u> 87,223

REQUISITION	QTY	DEPARTMENT FLEET USAGE	EQUIPMENT REPLACEMENT		
10029954	20	Public Works & Engineering	Shop No.	Age-Yrs.	Mileage
			l .		128,226
			1		131,611
i		, ,	1		187,177
		1	li .		181,040
			ł .		109,740
			I.		153,092
			1		135,627
		vehicles.			111,233
			1		141,803
					100,156
			1		104,059
			li .		108,997
					102,188
			1		114,611
			•		113,033
			1		100,887
					104,710
					97,634
			I .		153,230
			21499	14	100,546
10030972	49	Public Works & Engineering	Shop No.	Age-Yrs.	Mileage
			į		172,282
					157,050
					127,826
					203,295
			1		111,430
	į		i .		177,546
					136,111
ļ			1		166,334
					170,335
					161,231
			1		198,050
		and sewer infrastructure.			140,166
					164,223
					176,481
					196,944
					195,836
			I .		90,624
					142,940
					198,998
			1		170,502
					188,599
	I		l .		191,833
	}				190,945
					225,419
	1				184,833
	ĺ				174,524
			24905	12	138,925
	NO. 10029954	NO. 10029954 20	NO. 10029954 20 Public Works & Engineering These vehicles will be used citywide by the Department's Fleet Maintenance Branch to transport employees, tools, and parts to provide minor road service repairs to City vehicles.	NO. FLEET USAGE	NO. FLEET USAGE

BID ITEM NO./ DESCRIPTION	REQUISITION NO.	QTY	DEPARTMENT FLEET USAGE	EQUI	EQUIPMENT REPLACEMEN	
ITEM NO. 22/	10030972			Shop No.	Age-Yrs.	Mileage
SERIES 872C,	CONTINUED			22971	13	165,938
3/4-TON,				25800	11	159,205
REGULAR CAB,				26318	11	160,053
PICKUP TRUCK				27331	10	161,926
THORSE TROOPS				28979	9	201,429
				29259	9	210,840
				21385	14	180,653
				17347	17	118,404
				19387	15	123,075
				18093	16	112,981
				18107	16	111,733
				21397	14	136,094
				24815	12	182,896
				25797	11	155,429
				26323	11	170,031
				27329	10	168,887
				27329	10	165,021
				21384	14	156,155
				25796	11	· ·
				23212	13	146,154
				1		159,405
				24806	12	196,971
				26325	11	156,832
	10031184	5	General Services	Shop No. 17237	Age-Yrs. 17	Mileage 175,860
			These vehicles will be used	18274	16	
				19645	15	161,568
			citywide by the Department as			137,258
			mobile work stations to	19647	15 14	120,430
			transport employees,	21612	14	98,942
			equipment, and tools for			
			maintenance services at City facilities.			
			raomico.			
	10034264	13	Solid Waste Management	Shop No.	Age-Yrs.	<u>Mileage</u>
				21354	14	128,019
			These vehicles will be used	23122	13	169,405
			citywide by the Department to	25002	12	211,558
			transport management	25010	12	189,489
			personnel that manage and	26501	11	168,390
			perform daily inspections of	26503	11	138,675
			the City's solid waste	27017	10	198,163
			collection routes. These	27018	10	192,131
			vehicles will also be used to	27075	10	169,761
			respond to safety issues and	27076	10	316,389
		ĺ	emergency situations.	27081	10	205,555
			and a second sec	27082	10	177,312
				27083	10	248,977
					, ,	2 10,011

BID ITEM NO./	REQUISITION	QTY	DEPARTMENT	FOU	PMENT REPLA	CEMENT
DESCRIPTION	NO.	QII	FLEET USAGE	EQUI	PINIENI KEPLA	CEMENI
ITEM NO. 22/ SERIES 872C, 3/4-TON, REGULAR CAB, PICKUP TRUCK	NO. 10034265	6	These vehicles will be used citywide by the Department to transport management personnel that manage and perform daily inspections of the City's solid waste collection routes. The vehicles are also used to respond to safety issues and emergency situations.	Shop No. 27640 30051 30685 31019 21020 21021	Age-Yrs. 10 8 8 7 7	Mileage 211,437 157,617 225,912 143,125 178,261 163,977
ITEM NO. 26/ SERIES 870C, GASOLINE- POWERED, CAB & CHASSIS	10031185 Mounted with Truck Bodies	2	General Services These vehicles will be used citywide by the Department as mobile work stations for transporting personnel, building materials, equipment and tools.	Shop No. 23559 23743	Age-Yrs. 13 13	Mileage 201,310 174,453
	10031613 Mounted with Truck Bodies	2	General Services These vehicles will be used citywide by the Department as mobile work stations for transporting personnel, building materials, equipment and tools.	Shop No. 25104 25762	Age-Yrs. 12 11	Mileage 189,543 188,434
	10031597	6	Health & Human Services These cabs & chassis, when mounted with City-owned animal cages, will be used citywide by the Department's Bureau of Animal Regulations & Care personnel for transporting animals from field locations to the shelter.	Shop No. 28707 28708 30067 30068 30708 32140	Age-Yrs. 9 9 8 8 7 6	Mileage 104,825 127,517 110,192 106,432 91,203 115,269
	10034581	4	Health & Human Services These cabs & chassis, when mounted with City-owned animal cages, will be used citywide by the Department's Bureau of Animal Regulations & Care personnel for transporting animals from field locations to the shelter.	expand the E and provide staff position	Fleet onal vehicles are Department's cur transportation fo s approved by C opted Budget Am	rent program r additional ity Council.

BID ITEM NO./ DESCRIPTION	REQUISITION NO.	QTY	DEPARTMENT FLEET USAGE	EQUIPMENT REPLACEMENT		
ITEM NO. 29/ SERIES 875D, DIESEL- POWERED, CREW CAB, CAB & CHASSIS	10031474 Mounted with Truck Bodies	9	Parks & Recreation These vehicles will be used citywide by the Department to transport work crews and equipment to various worksites to mow parks and esplanades, and to pickup trash.	Shop No. 21540 21541 21545 26676 26677 26680 26678 27344 28171	Age-Yrs. 14 14 10 10 10 10 10 10 9	Mileage 105,521 117,234 105,819 108,636 91,754 115,315 97,503 99,253 98,522



CITY OF HOUSTON

Interoffice

Finance & Administration Department Strategic Purchasing Division (SPD)

Correspondence

To: Kevin M. Coleman, C.P.M. Assistant Purchasing Agent	From: Nancy Reingold
, isomani i di onasnig i igoni	Date: 10/24/06
	Subject: MWBE Participation Form
I am requesting a <u>waiver</u> of the MWBE Goal: Yes 🔀	No Type of Solicitation: Bid Proposal
I am requesting a MWBE goal below 11% (To be completed by SPD, a	und prior to advertisement): Yes No No
I am requesting a revision of the MWBE Goal: Yes	lo Original Goal: % New Goal: %
If requesting a revision, how many solicitations were received	:
Solicitation Number: S24-N22152	Estimated Dollar Amount: \$4,000,000.00
Anticipated Advertisement Date: 11/3/2006	Solicitation Due Date: 11/30/2006
Goal On Last Contract: some items	Was Goal met: Yes ☐ No ☒
If goal was not met, what did the vendor achieve: See note below Name and Intent of this Solicitation: Automobiles, Vans, Utility Vehicles and Light-Duty Trucks for	or Various Departments
Rationale for requesting a Waiver or Revision (Zero percent go. (To be completed by SPD)	al or revision after advertisement):
Vehicles are manufactured and sent to local dealers to clean ar The only opportunity for M/WBE participation is in the install certified M/WBE company that installs bodies and other after- request a revised zero goal for the \$1,304,298.00 awarded to P good faith effort. Baby Jack Ford achieved approximately 5%	ation of after-market options. There is only one market options. On the previous contract, we had to hilpott Motors, Ltd. based on documentation of a
Concurrence:	
Mandy R. Rewgold (SPD Initiator Velma Laws, Director *Affirmative Action	Kevin M. Coleman, C.P.M. Assistant Purchasing Agent

* Signature is required, if the request is for zero percent MWBE participation, or to revise the MWBE goal.



MOTION NO. 2007 0985

MOTION by Council Member Clutterbuck that the following item be postponed for two weeks:

Item 40 - Ordinance establishing the north and south sides of the 2300 block of Wordsworth Boulevard within the City of Houston as a special minimum lot size requirement area pursuant to Chapter 42 of the Code of Ordinances, Houston, Texas

Seconded by Council Member Khan and carried.

Mayor White, Council Members Lawrence, Johnson, Clutterbuck, Edwards, Wiseman, Khan, Holm, Garcia, Alvarado, Brown, Lovell, Noriega and Green voting aye Nays none Council Member Berry absent

PASSED AND ADOPTED this 3rd day of October, 2007.

Pursuant to Article VI, Section 6 of the City Charter, the effective date of the foregoing motion is October 9, 2007.

City Secretary

TO: Mayor via City Secretary	REQUEST FOR COUNCIL ACTION					
SUBJECT: Ordinance designat	ting the 2300 block of Wordsworth		Category	Dago	q.	1 14-
Boulevard, north and south side	s, between Morningside Drive and		#	Page 1 of	1,	Agenda Ite
Greenbriar Drive as a Special M	linimum Lot Size Area		"	101_	14	#2/44
FROM (Department or other		Origina	diam Data	<u> </u>		
Marlene L. Gafrick, Director		05/31/20	tion Date	1		a Date
Planning and Development Department	artment	U3131120	JU /		001	1,7,2007
				ļ	1	1 7001
DIRECTOR'S SIGNATURE:		Council	District affe	ected:		
Mangage A	(Carrell)	C				
For additional information con	· Marie					
		Date an	d identificat	ion of p	rior a	uthorizing
Pi	hone:713.837.7858	Council	action:N/A	_		8
RECOMMENDATION: (Sum	mary) Approval of an ordinance de	signatine	the 2300 bl	ook of	Wand	
	ics. Delween Worningsida Orivo one	3 Greenh	; ine 2300 pj riar Drive e	OCK OF	words	sworth
Size Area, pursuant to Chapter	r 42 of the Code of Ordinances.	1 OLCCID	mar Drive a	s a Spe	cial M	inimum Lot
	of Gramanees.					
Amount and				T 0 .		
Source of Funding:				F & A	Budge	et:
-						
SPECIFIC EXPLANATION: 1	in accordance with G vi 42 104 a					
of Lot 16 Block 3 of the Window	n accordance with Section 42-194 of	the Code	of Ordinance	es, the p	propert	ty owner of
i i i i i i i i i i i i i i i i i i i	HICLE CHIRLIVISION INTRIPARA AN ANNION	tran tau 41	1			
J J	CH DIVICAIN WELE THEAT THE HOUSTON I	Ulannın a l				
Area.	mend that the City Council establish	the Specia	al Minimum	Lot Siz	e Rear	irement
Alca.						
It is recommended that the City Co	ouncil adomt and I'	_				
as to commended that the City Co	ouncil adopt an ordinance establishing	g a Specia	al Minimum	Lot Size	e of 7,	320 sf.
MLG:jh						
Attachments: Planning Commis	sion's Approval, Special Minimum Lo	ot Siza A	mmlinest. T			
of the area, Protest Letters		ot Size A	pplication, E	vidence	of sup	pport, Map
xc: Marty Stein, Agenda Directo	or					
Anna Russell, City Secretary	<i>'</i>					
Arturo G. Michel, City Attor	ney					
Deborah McAbee, Land Use	Division, Legal Department					
 						
73	•					
	DEOLUDED ATTOCK					
F & A Director:	REQUIRED AUTHORIZAT					
	Other Authorization:	Ot	her Authori	zation:		
28-A 011 A DEW 2/04						1

F&A 011.A REV. 3/94 7530-0100403-00

Special Minimum Lot Size Area No. 236 Planning Commission Approval

Planning Commission Evaluation:

Satisfies	Does Not Satisfy	Criteria
X		SMLSA includes all property within at least one block face and no more than two opposing block faces;
		The application is for the 2300 block of Wordsworth Boulevard, north and south sides.
X		At least 60% of the proposed SMLSA is developed with or is restricted to not more than two single-family residential (SFR) units per lot;
		88% of the proposed application area is developed with not more than two SF residential units per property.
	X	Demonstrated sufficient evidence of support;
		Petition signed by owners of 50% of the SMLSA.
x		Establishment of the SMLSA will further the goal of preserving the lot size character of the area; and,
		A minimum lot size of 7,320 sq ft exists on twelve (12) lots in the blockface.
X		The proposed SMLSA has a lot size character that can be preserved by the establishment of a special minimum lot size, taking into account the age of the neighborhood, the age and architectural features of structures in the neighborhood, existing evidence of a common plan or scheme of development, and such other factors that the director, commission or city council, respectively as appropriate, may determine relevant to the area.
	i	The subdivision was platted in 1926. The houses originate from the 1930's. The establishment of a 7,320 sf minimum lot size will preserve the lot size character of the area.

The minimum lot size for this application was determined by finding the current lot size that represents a minimum standard for at least 70% of the application area.

Twelve (12) out of twenty (20) lots (representing 72% of the application area) are at least 7,320 square feet in size.

The Special Minimum Lot Size Area meets the criteria.

Carol Lewis, Chair	Date
or	
Umma Ummy	Canon
Mark A. Kilkenny, Vice Chair	Date

CITY OF HOUSTON

PLANNING & DEVELOPMENT DEPARTMENT ING LOT SIZE APPLICATION

Ø		ite this application, please of pplete shaded items.	complete ent	ire application fo	rm.	CON	PLETED
•		LOCATION			LOCA	TION EXA	AMPLE 3/2/
	NW	N	NE	NW			- / - 4/
	w 	Moers South Sing Sing Sing Sing Sing Sing Sing Sing	E	w	Can.	ne Subdivision, Block 6 face applying for vailing Lot Size	.;jog E
1 BOW	NDARY:	S	SE	sw	<u> </u>	S	SE
Stree L Odd/Ev	Block Lot r division na et name & s .ot(s) Addr en Addres	## BLK 3 LTS 13 ### WINDERMERS ### WOLDS WOR ### BEST OF BL ### STEEL TO BEST OF BL ### File no.: 23 ### Lambert: 525 Key Map: 532 - SN: 28	E LTH DCK EW ADDR	Bk 4 LTS 1-9 Lo Ca No 800		sion olden Retriev	et.:
3. CONT. Applicat Addres Cit	nt: <u>Li</u> ss: <u>2</u>	SA RISOLI 323 WORPSWOR		Phone:7	<u>13 -660 &</u>		
		touston		State:	TX	Zip:	77030
Othe Addres Cit	s:	PANIO MOERIS LSIA WATTS HOUSIDA		Phone: 713 State:	2615 3 812 1 365 1X	Fax:	73 680-26 <u>(</u> 4
4. SUBMI	TTAL REQ	UIREMENTS					
Map or Data s Signed	petition	ation form owing the address and land actual size of each lot ort from the property owner			ry		PVL BL
prevail							01/09/02

PETITION

(Date)
I,
Auso M. Risoli (Signature of petitioner)
(Printed name of petitioner)
(Address)
HOUSTON, TEXAS 77030



April 3, 2007

Marlene L. Gafrick
City of Houston
Planning and Development Dept.
611 Walker, 6th Floor
Houston, Texas 77002

Subject: Protest Notification Letter

Dear Planning & Development Dept.,

This letter is my Official Protest Letter, regarding: Minimum Lot Size Requirements Application 2300 block of Wordsworth Blvd, north and south side. For your reference, my HCAD account # is 0600430030021. Please contact me for hearing date and time.

Sincerely,

Tom Ray

Direct Line (713) 666-2647

PS: Letter for reference attached.



From: Sujoy Ghose

Romi Ghose

2322 Wordsworth St Houston, TX 77030

Ghose

Date: April 9, 2006

To:

Marlene L. Gafrick, Director

Planning & Development Department

P.O. Box 1562

Houston, TX 77251-1562

Protest Against Ordinance for Minimum Lot Size Requirement Application RE:

2300 Block of Wordsworth Blvd, north and south side, between Morningside Drive and Greenbriar Drive

Dear Marlene,

We wish to inform you that we would like to file a protest against the application that has been filed to create a minimum lot size requirement area in our neighborhood. Our property is one of the four existing properties on this street that does not meet this requirement currently. Since we have not reviewed the actual application we are unaware as to how this ordinance will affect our situation. As a result we have no choice but to file a protest until we are better informed.

Please contact us by phone at 713-664-9908 or 281-415-4918 or by email at sughose@rocketmail.com if you have any questions. Thank you.

Sincerely,

Sigoy expose

Sujoy Ghose

Comi Cherry

Romi Ghose



TELEPHONE: 713.658.2323 FACSIMILE: 713.658.1921 DIRECT LINE: 713.752.8613

CHARLES D. MAYNARD, JR.

SHAREHOLDER

A PROFESSIONAL CORPORATION
ATTORNEYS AND COUNSELORS
SINCE 1912

I7™ FLOOR
FIVE HOUSTON CENTER
1401 MCKINNEY STREET
HOUSTON, TEXAS 77010-4035

EMAIL: CMAYNARD@CRAINCATON.COM

April 12, 2007

Via Hand Delivery

Marlene L. Gafrick
Director, Planning and Development Department
City of Houston
811 Walker, 6th Floor
Houston, Texas 77002

And mail to P.O. Box 1562 Houston, Texas 77251-1562

Mr. Jason Holoubek

<u>Jason.holoubek@cityofhouston.net</u>

RE: Minimum Lot Size Requirement Application
2300 Block of Wordsworth Blvd., North and South Side (sic) between
Morningside Drive and Greenbriar Drive

Dear Ms. Gafrick and Mr. Holoubek:

I am writing on behalf of my clients, Michael I. Wheeler, et al., who are the owners of two lots located in the referenced blocks of Wordsworth Blvd., to wit: 2326 Wordsworth Blvd. and 2330 Wordsworth Blvd., containing four residential units, free standing garages and a shared driveway and swimming pool.

My clients object to the referenced minimum lot size requirement application and ask that you either reject the application or not recommend that it be adopted for the reasons set forth below.

- 1. The application was filed under the prior version of Section 42-213, which has been superseded and thus may no longer be of legal effect. If it is the City's position that it is still of legal effect, please so advise.
- 2. There are a total of twenty (20) lots fronting on Wordsworth Blvd. in the referenced block, many of which do not match the lot lines of the original plat either because they include portions of more than one lot as originally platted or

have since been subdivided, e.g. both corner lots on the west end of the block have been subdivided to create additional lots facing Morningside, the cross street, three other lots consist of portions of two of the lots as originally platted and two of the originally platted lots have been subdivided to create four lots fronting on Wordsworth. Therefore, the character of the street has already been significantly modified by modification of the original plat, subdivision and construction.

3. Your notification correspondence dated March 28, 2007 recites that "Staff review of the application and map has indicated that the minimum lot size for this application would be (8,400) square feet." This conclusion is erroneous and is not consistent with the requirements of the Code section in the following respects:

In order to recommend adoption of a minimum lot size area, the department must determine that the area "has a prevailing lot size." In determining whether there is a prevailing lot size, the Code section requires that

"seventy-five percent of the lots exclusive of corner lots in the proposed special minimum lot size area have a size that does not vary by more than ten percent from the average size of the lots with the proposed special minimum lot size area."

We are unable to calculate or verify the calculation of the "average size of the lots within the proposed special minimum lot size area" because the information contained in the application, showing certain handwritten marginalia which appear to be calculations, excludes and does not disclose the area of the corner lots. For this additional reason alone, the application is incomplete, does not comply with the requirements of the Code and should be rejected.

Notwithstanding, it is evident from the information provided that there is not a "prevailing lot size" in the subject block and the purported 8,400 square foot minimum lot size area would violate the requirements of the Code. It is not manifestly clear whether the fifth criterion is referring to all lots, inclusive of corner lots, or all lots, exclusive of corner lots, when it talks about the "average size of the lots within the proposed special minimum lot size area." However, as noted above, the size of the corner lots either was not included with or has been redacted from the application and thus it appears that the area of those lots was not considered in the calculation. Disregarding the corner lot as required by the criterion set forth in subsection 42-213(g), there are sixteen lots facing the street in the referenced block. Under the fifth criterion, 75% of those sixteen lots must "have a size that does not vary by more than 10% from the average size of the lots within the proposed special minimum lot size area." The total area of those sixteen lots is 112,320 square feet. The average size of those lots is 7,020 square feet. In other words, the area of twelve of the sixteen lots (75%) must contain no more than 7,722 square feet and no less than 6,318 square feet. Only four of

those sixteen lots lie within these parameters and thus, not only is the criterion not met, but it is so far from the mark that it is difficult to believe that the application was submitted in good faith.

If, on the other hand, the area of the corner lots is to be included in the calculation, that information is not available in the application and thus could not have been considered and cannot be verified. For reasons which are not evident, the notification lists 8,400 square feet as the "prevailing lot size". If the area of the corner lots was somehow considered by the department, notwithstanding the missing data which should have been included with the application, and the result was a prevailing lot size no larger than 8,400 square feet (in keeping with the requirement that the "minimum lot size established ... shall not be ... greater than the prevailing lot size of the area to be designated"), then the relevant parameters would be a minimum of 7,560 square feet and a maximum of 9,340 square feet. Only nine of the sixteen lots lie within those parameters (56.25%) and thus there could be no finding of a prevailing lot size.

For the foregoing reasons, the application clearly fails on its face and should have been rejected. There is nothing in the Code section authorizing the department either to waive criteria established and required by the Code or to exercise any discretion in approving a non-compliant application. Therefore, my client requests that the application be promptly referred to the Houston Planning Commission as required under subsection (f) without a favorable recommendation.

Respectfully submitted,

Charles D. Maynard, Jr.

CDM:jr

April 11, 2007

City of Houston Planning and Development Department P.O. Box 1562 Houston, Texas 77251-1562 611 Walker, 6th Floor Houston, Texas 77002

Dear Planning and Development Department:

Subject:

Minimum Lot Size Requirement Application

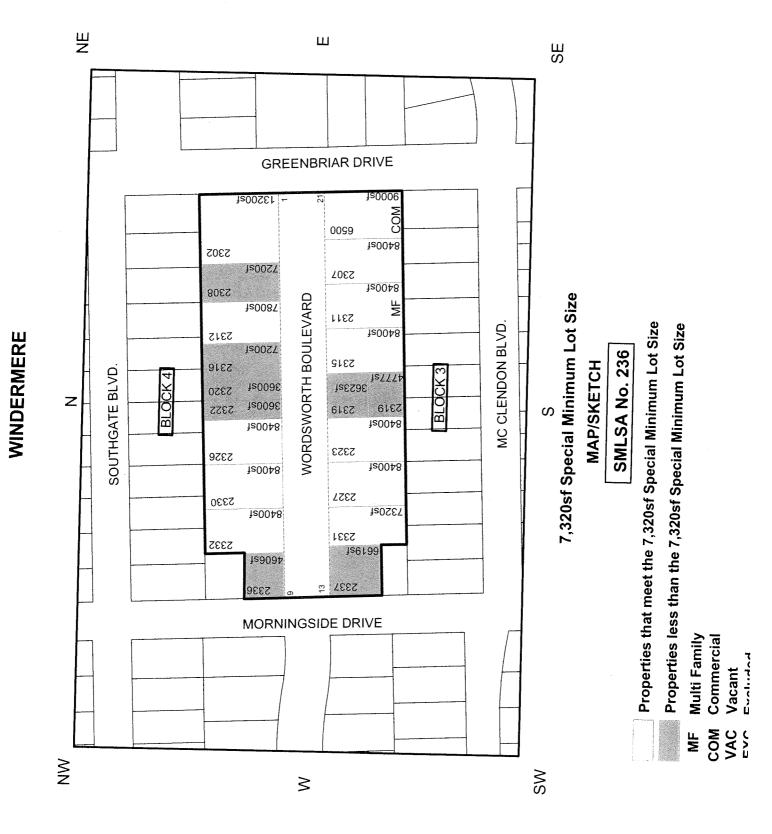
2300 block of Wordsworth Blvd, north and south side, between Morningside Drive and Greenbriar Drive

This letter is to serve as protest against this minimum lot size requirement application for the 2300 block of Wordsworth Blvd., north and south side, between Morningside Drive and Greenbriar Drive.

Sincerely,

Dr. Ferro 2302 Wordsworth st. Houston, Tx. 77030





	10: Mayor via City Secre	tary REQUEST FOR COL	INCIL ACT	FION		b
	Block 3, located within the S foot-wide alley along the eas within the Courtyards at Lilli 033, and SY6-034	orizing the abandonment and sale of or-wide alley adjacent to Lots 5 through ettegast and Dodge Addition, and the property line of Lot 12, Block 1, locian Subdivision. Parcels SY5-069, S	f the Cate th 9, # 7		Page of	Agenda Item#
	FROM (Department or oth Department of Public Works		i	nation Dat		Agenda Date OCT 1 7 2007
3/4	DIRECTOR'S SIGNATUR Mulul ≤ 01	ntion	Coun	cil District	affected: H	39
Ì	Michael S. Marcotte, P.E., DI	EE, Director	Key M	1ap 453K		
	For additional information Nancy P. Collins Senior Assistant Director-Rea	Phone: (713) 837-0881 / W	Date a	and identifical Action:	(11/20/05)	or authorizing
	Dodge Addition, and the 12-fo Lillian Subdivision. Parcels S	immary) It is recommended City Couof a 12-foot-wide alley adjacent to Loot-wide alley along the east property SY5-069, SY6-033, and SY6-034	ncil approve	an ordinan	ce authorizing t	he abandonment and ain the Settegast and ain the Courtyards at
	Amount and Source of Funding: Not App	licable			F & A Budge	et:
	property being abandoned and supplies business located at 502 the other two abutting property UR Properties I, LP, Steve Ho	O, City Council authorized the subject Officer/President), General Partner], sold into its abutting property to co 23 Washington Avenue. Steve Houck owners, plan to assemble the proper uck and Paul John Siwek and wife, epted the City's offer, and have rende	nstruct a co c and Paul Jo ty being aba	mmercial sohn Siwek andoned and	perty owners p howroom for i and wife, Georg I sold into thei	lans to assemble the its bath and kitchen gianna Liesz Siwek, r abutting property.
	The City will abandon and sell	to UR Properties I, LP:				
	Parcel SY5-069 1,518-square-foot portion of the	4	53,130.00			
	The City will abandon and sell	to Steve Houck:				
3	Parcel SY6-033 00-square-foot portion of the a	Ψ	0,500.00			
Γ	he City will abandon and sell t	to Paul John Siwek and wife, Georgia	nna Liesz S	iwek:		
	Parcel SY6-034 ,272-square-foot portion of the	alley \$4	4,520.00			·
T	OTAL ABANDONMENTS			<u>\$108</u>	,150.00	
s:	\psm\sy5-069.rc2.doc				CIUC	C#20PSM200
F.	&A Director:	REQUIRED AUTHOR)	#20FSIM200
A' (CA Director:		Other Auth	cken, Depu	ty Director	-
F&	&A 011.A Rev. 3/94		ramming and	1 Developn	nent Services I	Division

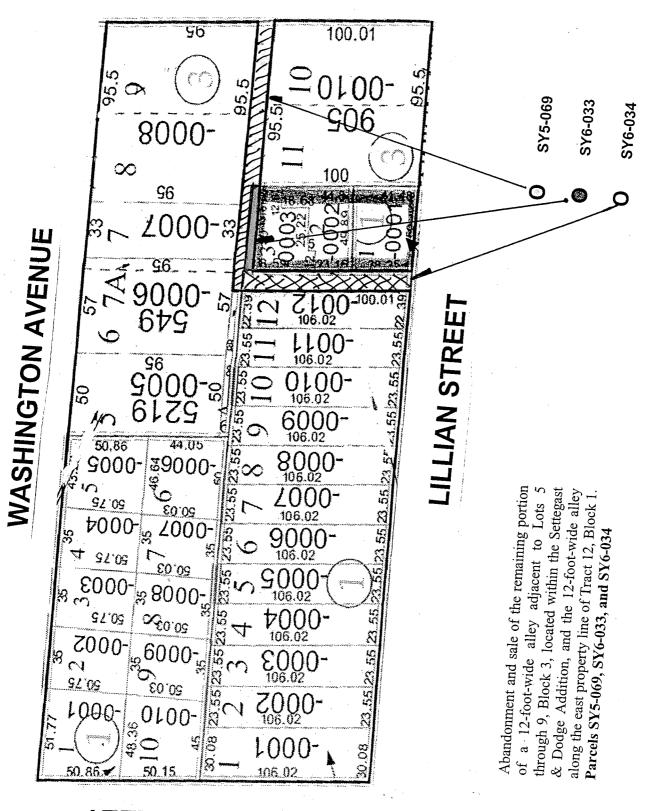
Date:	Subject: Ordinance authorizing the abandonment and sale of the remaining portion of a 12-foot-wide alley adjacent to Lots 5 through 9, Block 3, located within the Settegast & Dodge Addition, and the 12-foot-wide alley along the east property line of Tract 12, Block 1. Parcels SY5-069, SY6-033, and SY6-034		Page of
-------	--	--	---------

Therefore, it is recommended City Council approve an ordinance authorizing the abandonment and sale of the remaining portion of a 12-foot-wide alley adjacent to Lots 5 through 9, Block 3, located within the Settegast & Dodge Addition, and the 12-foot-wide alley along the east property line of Tract 12, Block 1.

MSM:NPC:psm

c: Raymond D Chong, P.E., PTOE Daniel W. Krueger, P.E. Reid K. Mrsny, P.E. Marty Stein

REINERMAN STREET



LESTER STREET

MOTION by Council Member Holm that the recommendation of the Director of the Department of Public Works and Engineering, reviewed and approved by the Joint Referral Committee, on request from Jose L. Pruneda, 5023 Washington Avenue, Houston, Texas, 77007, on behalf of U. R. Properties I L.P. [URVR, L.L.C. (Vinod Kewalramani, Chief Executive Officer/President), General Partner], for the abandonment and sale of the remaining portion of a 12-foot-wide alley adjacent to Lots 5 through 9, Block 3, located within the Settegast and Dodge Addition, and the 12-foot-wide alley along the east property line of Tract 12, Block 1, Parcel Nos. SY5-069, SY6-033 and SY6-034, be adopted, as follows:

- The City abandon and sell remaining portion of a 12-foot-wide alley adjacent to Lots 5 through 9, Block 3, located within the Settegast and Dodge Addition, and the 12-foot-wide alley along the east property line of Tract 12, Block 1;
- 2. The applicant be required to secure the written consent and participation from all of the abutting owners;
- 3. The applicant be required to (a) cut, plug, and abandon the existing 8-inch sanitary sewer line located in the alleys being abandoned and sold, (b) construct an 8-inch sanitary sewer line in Lester Street, from the 12-inch sanitary sewer line located midway between Lester Street and Rose Street, extending north ±160 feet to Lillian Street and then extending ±450 east in Lillian Street, and (c) transfer all existing connections to the existing 8-inch sanitary sewer being abandoned to the 8-inch sanitary sewer line in Washington Avenue or to the new 8-inch sanitary sewer line in Lillian Street, all at no cost to the City and under the proper permits;
- 4. The applicant be required to obtain a letter of no objection from each of the privately owned utility companies;
- 5. The applicant be required to furnish the Department of Public Works and Engineering with a durable, reproducible (Mylar) survey plat and field notes of the affected property:

- 6. The Legal Department be authorized to prepare the necessary transaction documents; and
- 7. Tom Kvinta and George Sims, independent real estate appraisers, are hereby appointed to establish the value, inasmuch as the value of the property interests is expected to exceed \$25,000.00 and Alan Dominy is hereby appointed as alternate appraiser should one of the two appointed appraisers be unable to accept the assignment.

Seconded by Council Member Alvarado and carried.

Mayor White, Council Members Lawrence, Galloway, Edwards, Wiseman, Khan, Holm, Garcia, Alvarado, Ellis, Quan, Sekula-Gibbs, Green and Berry voting aye Nays none

Council Member Goldberg out of the City on City business

PASSED AND ADOPTED this 30th day of November, 2005.

Pursuant to Article VI, Section 6 of the City Charter, the effective date of the foregoing motion is December 6, 2005.

City Secretary