CITY COUNCIL CHAMBER – CITY HALL 2nd FLOOR – TUESDAY FEBRUARY 26, 2008 - 2:00 P.M.

AGENDA

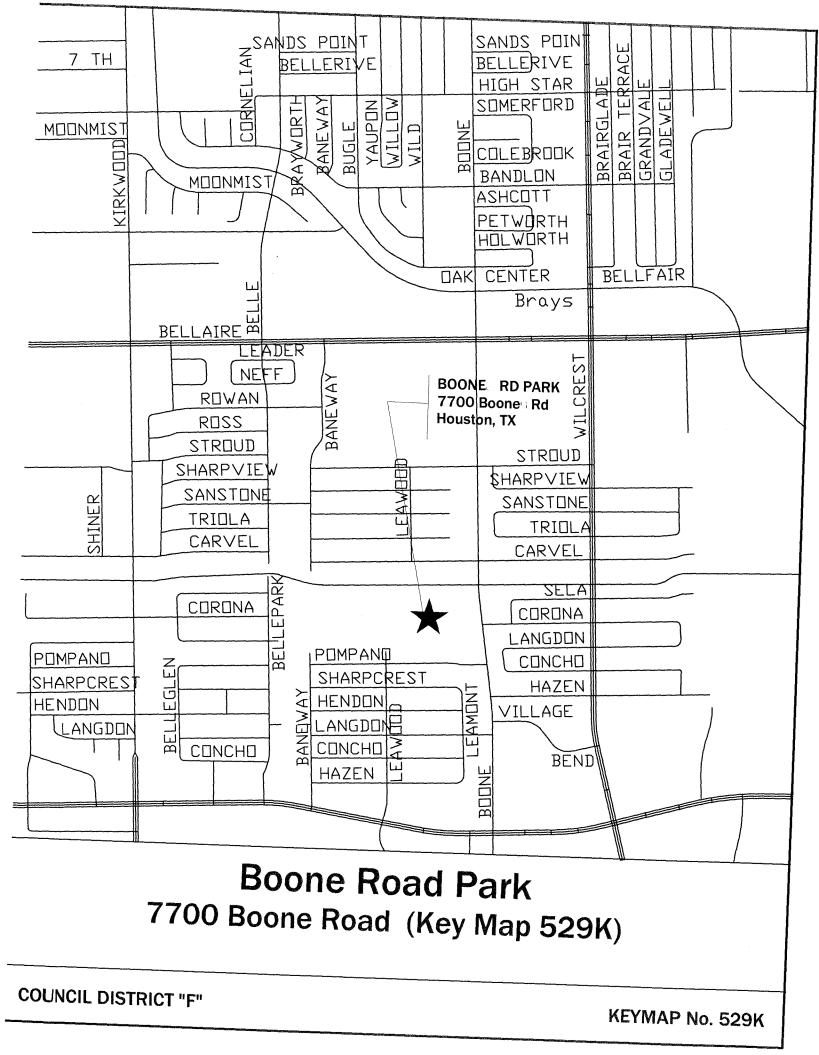
| 3MIN | 3MIN | 3MIN |
|---|--|-----------------------------------|
| MR. JEFF CAYNON – 1907 Fr | reeman – 77009 – 832-283-7582 – Fire Ordi | nance – Item |
| | NON-AGENDA | |
| 3MIN | 3MIN | 3MIN |
| MR. ANTHONY HURMAN – | 13339 Lakeside Terrance Dr. – 77044 – 281 | -454-5797 – Solid Waste pickup |
| MR. RICARDO RODRIGUEZ | – 7705 Dayton – 77011 – 281-217-7152 – N | Neighborhood Protection |
| MS. MARTHA JEAN REEVES | S – 5518 Gatewood – 77053 – 713-413-8863 | 3 – Assaulted |
| MR. MICHAEL LAMBERT - | 709 St. Charles – 77003 – 281-404-5576 – S | Soccer Stadium – Item |
| MR. STEVEN WILLIAMS – N G. I.s Missionaries – injury | Io address – No phone – 713-681-5097 - Mu African Americans | rder of Jews Prostitutes American |
| MR. JOE AMANTE – 510 Hoh | ıldale – 77091 – 713-252-4242 – HEC Towe | er |
| MR. CASEY DEWEES – 514 I | Hohldale – 77091 – 281-546-3828 – HEC To | ower |
| MS. JOAN HOLMES – 6006 D | Dellfern Dr. – 77035 – 713-723-6643 – Assis | stance |
| | YLOR - 3107 Sumpter – 77026 – 202-FA3- letal, Workers using People Children | 4511 – Behavior, Coward, |

PREVIOUS

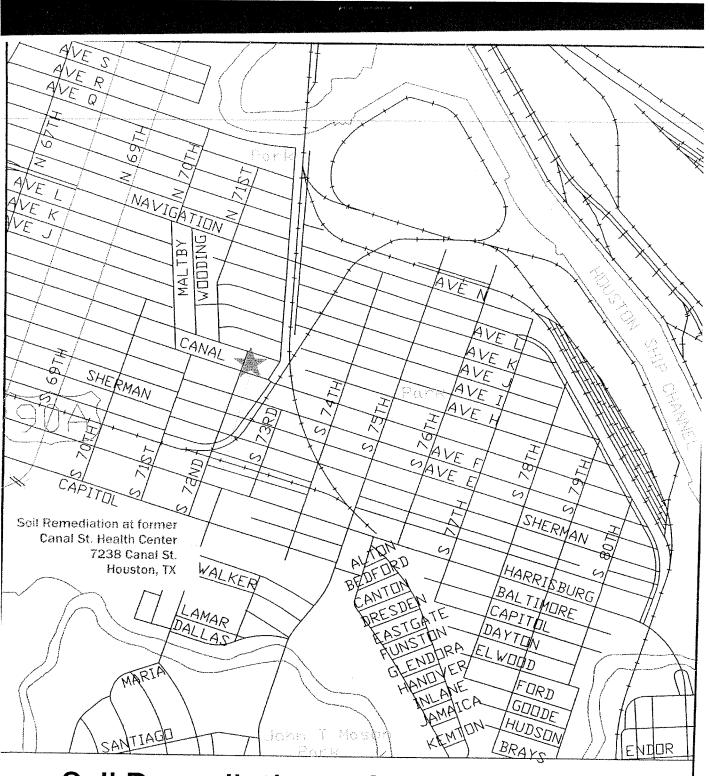
| 1MIN. | 1MIN. | 1 MIN. |
|-------|-------|--------|
| | | |

| REQUEST FOR COUNCIL | ACTIO | N | | | |
|---|---|--|--|---|--|
| TO: Mayor via City Secretary | | | | | |
| Subject: Park Renaming: Summer Street Park to Randall P. Jones Park | | Category # | Page 1 | of 1 | Agenda Item |
| FROM (Department or other point of origin): | Origin | ation Date: | Agend | a Date | |
| Houston Parks and Recreation Department | Febru | ary 18, 2008 | | | FEB 2 7 2008 |
| DIRECTOR'S SIGNATURE: | Counc | il District(s) at | ffected: | | <u> </u> |
| Joe Turner, Director | | н | | | |
| he t | | 11 | | | |
| For additional information contact: Dan Pederson, 713-845-1248 | | nd Identificati il Action: N | on of pr /A | ior autho | orizing |
| RECOMMENDATION: (Summary): | | | | | ****** |
| Approve a motion to change the name of Summer Street Park to Randal | ll P. Jone | es Park | | | |
| Amount of Funding: N/A | | | Fð | &A Budg | et: |
| SPECIFIC EXPLANATION: City Council is asked to approve a motion to rename Summer Street F 1971, Summer Street park is a 0.34-acre park located at 1600 Summer S | | | es Park. | Acquire | ed by the City in |
| Randall P. Jones had a park named in his honor (City of Houston Ordir 2007. In late 2006 HPARD received tremendous support from the Av Ward Civic Club and others to change the name of what was Randall forward with the name change HPARD made numerous attempts to unable to make contact with Mr. Jones, the department moved forwar Council approved the renaming of Randall P. Jones Park to Richard Bro | enue Co P. Jones contact rd with | mmunity Dev Park to Ricl Mr. Randall the park nam | velopme hard Bro P. Jones e chang | nt Corpo ock Park s. Becau ge. In Ja | bration, the First Before moving use HPARD was |
| In November 2007 Mr. Randall P. Jones contacted HPARD and inf Houston. To continue to honor Mr. Randall Jones HPARD recommend Summer Street Park, to Randall P. Jones Park. | | | | | |
| | | | | | |
| | | | | | |
| | | | | | |
| | | | | | |
| | | | | | |
| | | | | | |
| | | | | | |
| | | | | | |
| REQUIRED AUTHORIZ | ATION | | | | |
| F&A Director: Other Authorization: | | Other Au | thorizatio | on: | |
| | | | | | - |
| | | | | | |
| | | | | | |

| | QUEST FOR COUNCIL AC | TION | | |
|--|--|---|---|---|
| SUBJECT: Accept Work Parallax Builders, Inc. Boone Road Park WBS No. F-504B10-0010-4 | | | Page 1 of 1 | Agenda Item |
| FROM (Department or other point of origin) | : Origination Date | | Agenda D | ate |
| General Services Department | | | | FEB 2 7 2008 |
| DIRECTOR'S SIGNATURE: Issa Z. Dadoush, P.E. | Council District(s) a | iffected: F | | |
| For additional information contact: Jacquelyn L. Nisby Phone: 713-247-1814 | Date and identifica Council action: Ordinance No. 2006 | | | - |
| RECOMMENDATION: Pass a motion appro and authorize final payment. | ving the final contract amo | unt of \$764,7 | 49.32, acc | ept the work, |
| Amount and Source of Funding: No Addition Previous Funding: | nal Funding Required | F&A Budg | jet: | |
| \$834,800.00 Parks Consolidated Construction | on Fund 421 | | | |
| contract amount of \$764,749.32 or 2.50% over payment to Parallax Builders, Inc. PROJECT LOCATION: 7700 Boone Road (K PROJECT DESCRIPTION: The project provie width, expanded parking lot, improved drait furnishings and improved area lighting, and plat CONTRACT COMPLETION AND COST: The additional 215 days approved by Change Orde \$764,749.32, an increase of \$18,658.32 over t The project design consultant and construction PREVIOUS CHANGE ORDERS: Change Orde provided additional lime stabilization to the asp | Key Map 529K) ded for the demolition and inage, constructed new anted trees with irrigation. contractor completed the ers. The final cost of the pro- he original contract amour manager was Clark Conc lers1-4 added non-comper | reconstructions and volleyb work within the oject, including the optimistic state within the optimistic state of the optimist of the optist of the optimist of the optimist of the optimist of | on of aspha all courts, ne contract ng Change s, Inc. ktensions to | alt trail to a 10' provided site time, plus an Orders 1-4 is |
| existing bollards, added graffiti protection to ne IZD:FUG:JLN:LUIJ c: Marty Stein, Mark Ross, James Tillman IV, J File | | | guyen, Dar | |
| General Services Department: | Other Authorization: | Parks and F | | Department: N |
| Phil Golephbiewski, P.E. Chief of Design & Construction Division | | Joe Turner Director | e Tur | iver |
| &A 011.A REV. 3/94 530-0100403-00 | | | | |



| Development Department Phil Golembiewski, P.E. Chief of Design and Construction Division | TO: Mayor via City Secretary F | REQUEST FOR CO | UNCIL ACT | ION | - | |
|--|--|---|---|--|--------------------------------|---|
| General Services Department 2-22-06 FEB 2.7 2003 DIRECTOR'S SIGNATURE Issa Z. Dadoush, P.E Council District affected: 1 Date and identification of prior authorizing Council action: Ordinance: 06-0300; Dated: 04/05/06 Recommendation of prior authorizing Council action: Jacquelyn L. Nisby Phone: 713- 247-1814 Date and identification of prior authorizing Council action: Ordinance: 06-0300; Dated: 04/05/06 Recommendation: Phone: 713- 247-1814 Date and identification of prior authorizing Council action: Ordinance: 06-0300; Dated: 04/05/06 Amount and Source Of Funding: No Additional Funding Required F & A Budget: Previous Funding: \$94,414.25 CDBG Fund F & A Budget: SPECIFIC EXPLANATION: The General Services Department recommends that City Council approve the final contract amount of \$53,105.00, accept the work and authorize final payment to AAR Incorporated for soil remediation at the vacant site of the former Canal Street Health Center. PROJECT LOCATION: 7238 Canal Street Health Center. PROJECT DESCRIPTION: The scope of work consisted of excavation, loading, hauling and disposal of Class II non-hazardous soil, sampling, analytical testing, backfilling of structural fill and compaction, removal, hauling and disposal of concrete or cinder block sub-surface structure. CONTRACT COMPLETION AND COST: The contract mount of \$55,760.25. The total project management, construction oversight, Resepons Ac | AAR Incorporated Soil Remediation at Former Ca | anal Street Health (| Center | | Agen | ida Item 4 |
| DIRECTOR'S SIGNATURE Council District affected: I Issa Z. Dadoush, P.E. Council action: For additional information contact: Date and identification of prior authorizing Council action: Jacquelyn L. Nisby Phone: 713-247-1814 Date and identification of prior authorizing Council action: Amount and Source Of Funding: Pass a motion approving the final contract amount of \$53, 105.00, accept the work and authorize final payment. Amount and Source Of Funding: No Additional Funding Required F & A Budget: Previous Funding: \$94,414.25 CDBG Fund F & A Budget: SPECIFIC EXPLANATION: The General Services Department recommends that City Council approve the final ontract amount of \$53,105.00, accept the work and authorize final payment to AAR Incorporated for soil remediation at the vacant site of the former Canal Street Health Center. PROJECT LOCATION: 7238 Canal Street, Houston, Texas (Key Map No. 495-S) PROJECT DESCRIPTION: The scope of work consisted of excavation, loading, hauling and disposal of Class II non-hazardous soil, sampling, analytical testing, backfilling of structural fill and compaction, removal, hauling and disposal of concrete or cinder block sub-surface structure. CONTRACT COMPLETION AND COST: The contractor completed the work within the contract discuin included an additional S48,6500 for project management, construction oversight, Response Action Completion Conditional soil sampling and delineati | | in): Ori | | | Ager | |
| Issa Z. Dadoush, P.E Council District affected: 1 For additional information contact: Date and identification of prior authorizing Council action: Jacquelyn L. Nisby Phone: 713-247-1814 Date and identification of prior authorizing Council action: RECOMMENDATION: Pass a motion approving the final contract amount of \$53,105.00, accept the work and authorize final payment. F & A Budget: Amount and Source Of Funding: No Additional Funding Required F & A Budget: Previous Funding: \$94,414.25 CDBG Fund F & A Budget: SPECIFIC EXPLANATION: The General Services Department recommends that City Council approve the final contract amount of \$53,105.00, accept the work and authorize final payment to AAR Incorporated for soil remediation at the vacant sile of the former Canal Street Health Center. PROJECT LOCATION: 7238 Canal Street Health Center. PROJECT COMPLETION AND COST: The contractor completed the work within the contract time, plus 480 additional days allowed by approved Change Orders. The final cost of the project, including Change Orders 1-5 is 53, 105.00, which is 5% under the original contract amount of \$55,760.25. The total project allocation included an additional \$38,654.00 for project management, construction oversight, Response Action Completion Report, additional S38,654.00 for project management, construction oversight, Response Action Completion Report, additional S38,654.00 for project management as required by TCEQ. Those services were provided by Environmental Quality (TCEQ) to perform final reviews of the site to g | · · · · · · · · · · · · · · · · · · · | | T | **** | | FEB & 7 2000 |
| Jacquelyn L. Nisby Phone: 713- 247-1814 Concil action: Ordinance: 06-0300; Dated: 04/05/06 RECOMMENDATION: Pass a motion approving the final contract amount of \$53,105.00, accept the work and authorize final payment. Amount and Source Of Funding: No Additional Funding Required F & A Budget: Previous Funding: \$94,414.25 CDBG Fund F SPECIFIC EXPLANATION: The General Services Department recommends that City Council approve the final contract amount of \$53,105.00, accept the work and authorize final payment to AAR Incorporated for soil remediation at the vacant sile of the former Canal Street Health Center. PROJECT LOCATION: 7238 Canal Street, Houston, Texas (Key Map No. 495-S) PROJECT DESCRIPTION: The scope of work consisted of excavation, loading, hauling and disposal of Class II non-hazardous soil, sampling, analytical testing, backfilling of structural fill and compaction, removal, hauling and disposal of concrete or cinder block sub-surface structure. CONTRACT COMPLETION AND COST: The contractor completed the work within the contract time, plus 480 additional 38, 864.00 for project management, construction oversight, Response Action Completion Report, additional soil sampling and delineation of contaminated area as required by TCEQ. These services were provided by Environmental Consulting Services, Inc. under a separate contract. PREVIOUS CHANGE ORDERS: Change Orders 1-5 provided non-compensable time extensions for the Texas Commission on Environmental Quality (TCEQ) to perform final reviews of the site to grant approval for site closur | | 20/14/08 | Council D | istrict affeo | cted: i | |
| authorize final payment. Amount and Source Of Funding: No Additional Funding Required F & A Budget: Previous Funding: \$94,414.25 CDBG Fund F & A Budget: SPECIFIC EXPLANATION: The General Services Department recommends that City Council approve the final contract amount of \$53,105.00, accept the work and authorize final payment to AAR Incorporated for soil remediation at the vacant site of the former Canal Street Health Center. PROJECT LOCATION: 7238 Canal Street, Houston, Texas (Key Map No. 495-S) PROJECT DESCRIPTION: The scope of work consisted of excavation, loading, hauling and disposal of Class II non-hazardous soil, sampling, analytical testing, backfilling of structural fill and compaction, removal, hauling and disposal of concrete or cinder block sub-surface structure. CONTRACT COMPLETION AND COST: The contractor completed the work within the contract time, plus 480 additional days allowed Change Orders. The final cost of the project, including Change Orders 1-5 is \$53,105.00, which is 5% under the original contract amount of \$55,760.25. PREVIOUS CHANGE ORDERS: Change Orders 1-5 provided non-completion Report, additional sol sampling and delineation of contaminated area as required by TCEQ. Those services were provided by Environmental Quality (TCEQ) to perform final reviews of the site to grant approval for site closure. IZD:PX6:JLN:GM:FK:fk CullC#25GM160 General Services Department: Other Authorization: Housing and Community for site closure. IZD:PX6:JLN:GM:FK:fk Other Authorization: | | : 713- 247-1814 | Council ad | ction: | - | - |
| Previous Funding: \$94,414.25 CDBG Fund SPECIFIC EXPLANATION: The General Services Department recommends that City Council approve the final contract amount of \$53,105.00, accept the work and authorize final payment to AAR Incorporated for soil remediation at the vacant site of the former Canal Street Health Center. PROJECT LOCATION: 7238 Canal Street, Houston, Texas (Key Map No. 495-S) PROJECT DESCRIPTION: The scope of work consisted of excavation, loading, hauling and disposal of Class II non-hazardous soil, sampling, analytical testing, backfilling of structural fill and compaction, removal, hauling and disposal of concrete or cinder block sub-surface structure. CONTRACT COMPLETION AND COST: The contractor completed the work within the contract time, plus 480 additional 338,654.00 for project management, construction oversight, Response Action Completion Report, additional \$38,654.00 for project management, construction oversight, Response Action Completion Report, additional sampling and delineation of contaminated area as required by TCEQ. Those services were provided by Environmental Consulting Services, Inc. under a separate contract. PREVIOUS CHANGE ORDERS: Change Orders 1-5 provided non-compensable time extensions for the Texas Commission on Environmental Quality (TCEQ) to perform final reviews of the site to grant approval for site closure. IZD PREJUN CULC#25GM160 General Services Department: Other Authorization: Housing and Community Mathematical Provide Plantard Celli Previous CHANGE ORDERS: Change Orders 1-5 provided non-compensable time extensions for the Texas Commission on Environmental Quality (TCEQ) to perform final reviews of the sit | | proving the final co | ntract amou | nt of \$53,1 | 05.00, | accept the work and |
| SPECIFIC EXPLANATION: The General Services Department recommends that City Council approve the final contract amount of \$53, 105.00, accept the work and authorize final payment to AAR Incorporated for soil remediation at the vacant site of the former Canal Street Health Center. PROJECT LOCATION: 7238 Canal Street, Houston, Texas (Key Map No. 495-S) PROJECT DESCRIPTION: The scope of work consisted of excavation, loading, hauling and disposal of Class II non-hazardous soil, sampling, analytical testing, backfilling of structural fill and compaction, removal, hauling and disposal of concrete or cinder block sub-surface structure. CONTRACT COMPLETION AND COST: The contract or completed the work within the contract time, plus 480 additional days allowed by approved Change Orders. The final cost of the project, including Change Orders 1-5 is 553, 105.00, which is 5% under the original contract amount of \$55,760.25. The total project allocation included an additional \$38,654.00 for project management, construction oversight, Response Action Completion Report, additional soil sampling and delineation of contaminated area as required by TCEQ. Those services were provided by Environmental Consulting Services, Inc. under a separate contract. PREVIOUS CHANGE ORDERS: Change Orders 1-5 provided non-compensable time extensions for the Texas Commission on Environmental Quality (TCEQ) to perform final reviews of the site to grant approval for site closure. IZD:PD: IZD:PD: IZED:PD: IZD:PD: IZED:PD: IZED:PD: IZD:PD: IZED:PD: IZED:PD: IZD:PD: IZED:PD: | Amount and Source Of Funding: No Add | litional Funding Re | quired | | | F & A Budget: |
| contract amount of \$53,105.00, accept the work and authorize final payment to AAR Incorporated for soil remediation at the vacant site of the former Canal Street Health Center. PROJECT LOCATION: 7238 Canal Street Health Center. PROJECT DESCRIPTION: The scope of work consisted of excavation, loading, hauling and disposal of Class II non-hazardous soil, sampling, analytical testing, backfilling of structural fill and compaction, removal, hauling and disposal of concrete or cinder block sub-surface structure. CONTRACT COMPLETION AND COST: The contractor completed the work within the contract time, plus 480 additional days allowed by approved Change Orders. The final cost of the project, including Change Orders 1-5 is \$53, 105.00, which is 5% under the original contract amount of \$55,760.25. The total project allocation included an additional \$38,654.00 for project management, construction oversight, Response Action Completion Report, additional soil sampling and delineation of contaminated area as required by TCEQ. Those services were provided by Environmental Consulting Services, Inc. under a separate contract. PREVIOUS CHANGE ORDERS: Change Orders 1-5 provided non-compensable time extensions for the Texas Commission on Environmental Quality (TCEQ) to perform final reviews of the site to grant approval for site closure. IZD:Pus:JLN:GM:FK:fk CUIC#25GM160 General Services Department: Other Authorization: Housing and Community MOT Development Department Phil Golembiowski, P.E. Chief of Deskin, P.E. Cuic Celli JJJAW | Previous Funding: \$94,414.25 CDBG Fun | d | | | | |
| PROJECT DESCRIPTION: The scope of work consisted of excavation, loading, hauling and disposal of Class II non-hazardous soil, sampling, analytical testing, backfilling of structural fill and compaction, removal, hauling and disposal of concrete or cinder block sub-surface structure. CONTRACT COMPLETION AND COST: The contractor completed the work within the contract time, plus 480 additional days allowed by approved Change Orders. The final cost of the project, including Change Orders 1-5 is \$53,105.00, which is 5% under the original contract amount of \$55,760.25. The total project allocation included an additional \$38,654.00 for project management, construction oversight, Response Action Completion Report, additional soil sampling and delineation of contaminated area as required by TCEQ. Those services were provided by Environmental Consulting Services, Inc. under a separate contract. PREVIOUS CHANGE ORDERS: Change Orders 1-5 provided non-compensable time extensions for the Texas Commission on Environmental Quality (TCEQ) to perform final reviews of the site to grant approval for site closure. IZD:PNG:JLN:GM:FK:fk E REQUIRED AUTHORIZATION CUIC#25GM160 General Services Department: Other Authorization: Housing and Community MOT Phil Golembjewski, P.E. Chief of Design and Construction Division Mot | at the vacant site of the former Canal Street | ork and authorize fi Health Center. | nal payment f | to AAR Inco | ty Cour rporate | ncil approve the final d for soil remediation |
| non-hazardous soil, sampling, analytical testing, backfilling of structural fill and compaction, removal, hauling and disposal of concrete or cinder block sub-surface structure. CONTRACT COMPLETION AND COST : The contractor completed the work within the contract time, plus 480 additional days allowed by approved Change Orders. The final cost of the project, including Change Orders 1-5 is \$53,105.00, which is 5% under the original contract amount of \$55,760.25. The total project allocation included an additional \$38,654.00 for project management, construction oversight, Response Action Completion Report, additional soil sampling and delineation of contaminated area as required by TCEQ. Those services were provided by Environmental Consulting Services, Inc. under a separate contract. PREVIOUS CHANGE ORDERS : Change Orders 1-5 provided non-compensable time extensions for the Texas Commission on Environmental Quality (TCEQ) to perform final reviews of the site to grant approval for site closure. IZD:PVG:JLN:GM:FK:fk IZD:PVG:JLN:GM:FK:fk C: Marty Stein, Jacquelyn L. Nisby Luis Hernandez, James Tillman, IV, Gabriel Mussio, File REQUIRED AUTHORIZATION CUIC#25GM160 General Services Department: Other Authorization: Housing and Community MOT Phil Golembiewski, P.E. . Cher of Design and Construction Division Mot | PROJECT LOCATION: 7238 Canal Street, | , Houston, Texas (I | Key Map No. | 495-S) | | |
| additional days allowed by approved Change Orders. The final cost of the project, including Change Orders 1-5 is \$53,105.00, which is 5% under the original contract amount of \$55,760.25. The total project allocation included an additional \$38,654.00 for project management, construction oversight, Response Action Completion Report, additional soil sampling and delineation of contaminated area as required by TCEQ. Those services were provided by PREVIOUS CHANGE ORDERS: Change Orders 1-5 provided non-compensable time extensions for the Texas Commission on Environmental Quality (TCEQ) to perform final reviews of the site to grant approval for site closure. IZD:PNE:JLN:GM:FK:fk c: Marty Stein, Jacquelyn L. Nisby Luis Hernandez, James Tillman, IV, Gabriel Mussio, File REQUIRED AUTHORIZATION CUIC#25GM160 General Services Department: Other Authorization: Housing and Community MOT Phil Golembjewski, P.E. '. Richard Celli Director MUMU | non-hazardous soil, sampling, analytical test | ting, backfilling of s | cavation, loa tructural fill a | ading, hauli and compac | ng and tion, re | disposal of Class II moval, hauling and |
| Commission on Environmental Quality (TCEQ) to perform final reviews of the site to grant approval for site closure. IZD:P3G:JLN:GM:FK:fk c: Marty Stein, Jacquelyn L. Nisby Luis Hernandez, James Tillman, IV, Gabriel Mussio, File REQUIRED AUTHORIZATION CUIC#25GM160 General Services Department: Phil Golembielwski, P.E. Chief of Design and Construction Division Other Authorization: Housing and Community Development Department Richard Celli Director | additional days allowed by approved Change \$53,105.00, which is 5% under the original c additional \$38,654.00 for project management soil sampling and delineation of contamina | e Orders. The final contract amount of s nt, construction over ated area as requ | cost of the p \$55,760.25. sight, Respor ired by TCE | project, inclu The total pr nse Action C | uding C roject a Complet | Change Orders 1-5 is llocation included an ion Report, additional |
| c: Marty Stein, Jacquelyn L. Nisby Luis Hernandez, James Tillman, IV, Gabriel Mussio, File REQUIRED AUTHORIZATION CUIC#25GM160 General Services Department: Other Authorization: Housing and Community MOT Development Department Richard Celli Director MAMM | Commission on Environmental Quality (TCE) | Orders 1-5 provide Q) to perform final | d non-comp eviews of the | ensable tim e site to gra | ie exter int appr | nsions for the Texas roval for site closure. |
| Jacquelyn L. Nisby Luis Hernandez, James Tillman, IV, Gabriel Mussio, File REQUIRED AUTHORIZATION CUIC#25GM160 General Services Department: Uiling , Phil Golembiewski, P.E. Chief of Design and Construction Division | IZD:PSG:JLN:GM:FK:fk | | | | | |
| General Services Department: Other Authorization: Housing and Community MT Uiling . </td <td>Jacquelyn L. Nisby</td> <td>briel Mussio, File</td> <td></td> <td></td> <td></td> <th></th> | Jacquelyn L. Nisby | briel Mussio, File | | | | |
| Development Department Phil Golembiewski, P.E. Chief of Design and Construction Division | | REQUIRED AUTH | ORIZATION | | | CUIC#25GM160 |
| Chief of Design and Construction Division Director | General Services Department: | Other Authoriza | | | | |
| | | | | | R. | ISAL |



Soil Remediation at former Canal St. Health Center

7238 Canal St. Houston, TX

COUNCIL DISTRICT "I"

KEYMAP No. 495-S

| TO: Mayor via City Secretary | REQUEST | FOR COUNCIL | | | |
|--|---------------|--|--|----------------|----------------|
| SUBJECT: Accept Work KMC/TL Services, LLC/Koett Fire Alarm System Replacem Headquarters Building GFS No. H-0031-01-3 | | | n, LLC | Page 1 of 2 | Agenda Item |
| FROM (Department or other point of ori | gin): C | Drigination Dat | | Agenda [| Date |
| General Services Department | | ······································ | 5.08 | FEB 2 | 7 2008 |
| DIRECTOR'S SIGNATURE: Issa Z. Dadoush, P.E. | 2/18/08 | Council Distric | t(s) affected: D | | |
| For additional information contact: Jacquelyn L. Nisby Phone: 713-247- | 1814 | Council action: Ordinance No. 2 | fication of prior auth 003-208, dated March 003-885, dated Septe | 5, 2003 | 003 |
| RECOMMENDATION: Pass a motion a and authorize final payment. | pproving the | e final contract a | amount of \$173,098.00 |), accept th | e work, |
| Amount and Source of Funding: No Ad | ditional Fun | ding Required | F&A Budget: | | |
| Previous Funding: | | | | | |
| \$191,500.00 Public Health Consolidated C | Construction | Fund 440 | | | |
| SPECIFIC EXPLANATION: The General contract amount of \$173,098.00 or 4.87% payment to Koetter Fire Protection of House | over the orig | | | | |
| PROJECT LOCATION: 8000 North Stac | lium Drive (5 | 532M) | | | |
| PROJECT DESCRIPTION: The project with the City's building code. | replaced the | e fire alarm syst | tem with a modern sys | stem for co | mpliance |
| CONTRACT COMPLETION AND COST: additional 180 days approved by Change \$173,098.00, an increase of \$8,038.00 ov | Order 1. TI | he final cost of t | he project, including C | | • |
| The project design firm was Dabney Engir | neering LLC | | | | |
| PREVIOUS HISTORY AND PROJECT S contract to KMC/TL Services for a fire Koetter Fire Protection of Houston, LLC a | alarm syste | m replacement | at the Health Depart | tment Head | |
| F | REQUIRED | AUTHORIZATIO | ON CUI | C ID # 25C | ONS26 |
| General Services Department: | | | Department of Healt Services: | | |
| Huly H: Phil Golembiewski, P.E. | | | DIB- | | |
| Chief of Design & Construction Division | | | Stephen L. Williams, Director | W.ED, MP | ٩ |

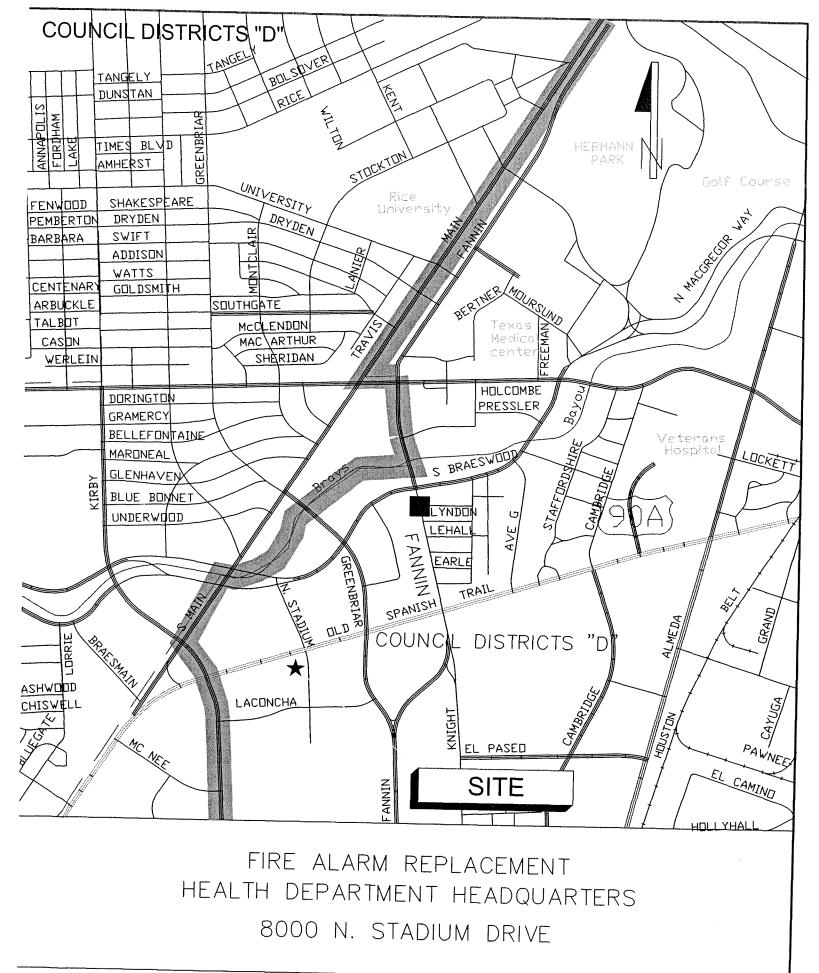
7530-0100403-

| DATE: | SUBJECT: Accept Work KMC/TL Services, LLC/Koetter Fire Protection of Houston, LLC Fire Alarm System Replacement Health Department Headquarters Building GFS No. H-0031-01-3 | Originator's Initials JBW | Page 2 of 2 |
|-------|---|---------------------------------|-----------------------|
|-------|---|---------------------------------|-----------------------|

PREVIOUS CHANGE ORDERS: Change Order 1 added 180 additional days to the contract to give Koetter Fire Protection of Houston, LLC, sufficient calendar days to perform the scope of work. Change Order 2 provided and installed a printer. Change Order 3 added damper position switches to existing smoke exhaust dampers and variable frequency drives to the stair well pressurization fans located on the first floor. Change Order 4 replaced and retested damaged damper controls at rooftop pressurization fans.

IZD:PUG:JL

c: Marty Stein; Jacquelyn L. Nisby; Fred Maier; Daniel Joseph; James Tillman IV; Kim Nguyen, File 1103



COUNCIL DISTRICTS "D"

KEY MAP NO. 532M

| TO: | Mayor | via City | Secretary |
|-----|-------|----------|-----------|
|-----|-------|----------|-----------|

| SUBJECT: Accept Work for Sanit Place Pipe Method WBS# R-000266-00R | | ıred-In- | | Page 1 of 1 | Agenda Item # 6 |
|---|---|----------------------------------|---|---------------------------|--------------------------------------|
| FROM (Department or other poir | nt of origin): | Origination | Date | Agenda | Date |
| Department of Public Works and E | ngineering | | | FE | B 2 7 2008 |
| DIRECTOR'S SIGNATURE: | irector | | trict affected: B, C, D, F, H and I | L | |
| For additional information conta | ct: | Date and id Council act | entification of prio | r authoriz | ing |
| Joseph G. Majdalani, P.E. Sr. Assistant Director Pl | none: (713) 641-9182 | Ordinance N | o. 2002-723 dated, | 08/07/200 | 2 |
| RECOMMENDATION: (Summary Pass a motion to approve the final of amount, accept the work, and author | contract amount of \$2,074,401. | 12, which is a | pproximately 0.88% | over the o | original contract |
| Amount and Source of Funding: Original appropriation of \$2,241,14 System Consolidated Construction | 45.56 for construction and conti | | n Water and Sewer | F&A Buc | lget: |
| SPECIFIC EXPLANATION: | | | | | |
| PROJECT NOTICE/JUSTIFICA place pipe method to deteriorated so | | • | vided sanitary sewer | rehabilitat | ion by cured-in- |
| DESCRIPTION/SCOPE: This pro awarded to Garver Construction, I 06/02/2003 and the project had 730 purchased by Repipe Construction, Garver Construction, Ltd. | td. with an original contract a calendar days for completion. A | mount of \$2,0 After the awar | 056,210.80. The N d of the contract, Ga | otice to Pr ver Constr | roceed date was ruction, Ltd. was |
| LOCATION: The project was loca | ated at various locations within | Council Distr | icts A, B, C, D, F, H | I and I. | |
| CONTRACT COMPLETION AN contract. The contract was complet \$18,190.32 or 0.88% over the orig anticipated. | ed within the required time. T | he final cost of | of the project is \$2,0 | 74,401.12 | , an increase of |
| M/WDBE PARTICIPATION: The Compliance Division, the actual par Action. Jun July MSM:JT:JGM:RK:FOS:mf Attachments | ticipation was 17.90%. The con | tractor was aw | | | |
| c: Velma Laws Mi Project File 4258-11 | chael Ho, P.E. Craig F REQUIRED AUTHOR | | CU | IC ID# 20 | JGM210 |
| F&A Director: | Other Authorization: | | Other Authorizatio | ay/or | - NO |
| | | | Jeff Tayloy, Deputy Public Utilities Div | | |
| 58A 011 A REV 3/94 | | | LIFORMSIRCAIRC | AAWARD CENT | D |

- Carrie

E\FORMS\RCA\RCAAWARD.GEN (Rev. 04/18/2001)

4258-11

Sanitary Sewer Rehabilitation by Cured-in-Place Pipe Methods

R-0266-R1-3 Garver Construction, Inc.

| Work Order | Key Map | Subdivision | Basin | CD |
|------------|---------|----------------------------|-------|----|
| 2 | 449L | Claymorore Business Park | WD065 | Á |
| 3 | 449Q | Hammerly Wood Busiess Park | WD065 | A |
| 4 | 449L | Claymoore Business Park | WD065 | A |
| 10 | 455J | Rosedale Gardens | HS003 | В |
| 11 | 455P | Liberty Road Manor | HS005 | В |
| 12 | 455P | Reba | HSP04 | В |
| 13 | 455T | Marcus Place | HSP03 | B |
| 14 | 454T | Home Owned Estates Sec. 2 | IB045 | B |
| 16 | 454W | Eagle | 11018 | В |
| 8 | 530Z | April Village | SW046 | С |
| 5 | 571W | Briargate | GRP03 | D |
| 9 | 533E | Ada Edwards | AS031 | D |
| 17 | 572E | Allum Acres Homes | SW010 | D |
| 6 | 529N | brookfield R/P A & Extn. | WJ276 | F |
| 7 | 453L | Colonial Gardens | 11025 | Н |
| 15 | 493A | Stude | 117 | Н |
| 1 | 535T | Glenbrook Valley | SB036 | 1 |
| | | | | |

| SUBJECT: Accept Work for Sanit Place Pipe Method WBS# R-000266-00R | | ıred-In- | Page 1 of 1 | Agenda Item # 7 |
|--|---|-----------------------------------|---|--|
| FROM (Department or other poir | nt of origin): | Origination | Date | Agenda Date |
| Department of Public Works and E | ngineering | | | FEB 2 7 2008 |
| DIRECTOR'S SIGNATURE Michael S. Marcotte, P.E., DEE, D | Dr irector | | trict affected: 3, D, E, F, G, H and | I |
| For additional information conta | ct: | Date and id Council act | entification of prio ion: | r authorizing |
| Joseph G. Majdalani, P.E. Sr. Assistant Director Ph | one: (713) 641-9182 | Ordinance N | lo. 2002-829 dated, | 09/04/2002 |
| RECOMMENDATION: (Summary Pass a motion to approve the final of accept the work, and authorize fina | contract amount of \$2,020,469. | 00, which is 0 | 0.67% over the origi | nal contract amount, |
| Amount and Source of Funding: Original appropriation of \$2,187,55 System Consolidated Construction | 51.60 for construction and cont | | n Water and Sewer | F&A Budget: |
| SPECIFIC EXPLANATION: | | | | |
| PROJECT NOTICE/JUSTIFICA place pipe method to deteriorated so | | | ided sanitary sewer | rehabilitation by cured-in- |
| DESCRIPTION/SCOPE: This pro awarded to Garver Construction, L 07/07/2003, and the project had 730 purchased by Repipe Construction, Garver Construction, Ltd. | td. with an original contract and calendar days for completion. | mount of \$2,0 After the award | 07,057.57. The No | otice to Proceed date was rver Construction, Ltd. was |
| LOCATION: The project was loca | ated at various locations within | Council Distr | icts A, B, D, E, F, C | G, H and I. |
| CONTRACT COMPLETION AN contract. The contract was complet \$13,411.43 or 0.67% over the orig anticipated. | ed within the required time. The | he final cost o | f the project is \$2,0 | 20,469.00, an increase of |
| M/WDBE PARTICIPATION: The Compliance Division, the actual par Action. MSM:JT:JGM:RK:FOS:mf Attachments c: Velma Laws Mi | | tractor was aw | | |
| Project File 4258-12 | REQUIRED AUTHOR | | CU | IC ID# 20JGM211 |
| F&A Director: | Other Authorization: | | Other Authorization Jeff Taylor, Deputy Public Utilities DA | ay or Director |

A CONTRACT

I:\FORMS\RCA\RCAAWARD.GEN (Rev. 04/18/2001)

4258-12Sanitary Sewer Rehabilitation by Cured-in-Place Pipe MethodsR-0266-R2-3Garver Construction, Ltd.

| Work Order | Кеу Мар | Subdivision | Basin | CD |
|------------|---------|---------------------------|-------|----|
| 7 | 450V | Spring Bramcj Gardens | IA028 | A |
| 4 | 373W | Greenridge North R/P | IV119 | B |
| 8 | 372V | North Green Business Park | IVI23 | В |
| 9 | 372V | SSBB | IVI23 | В |
| 11 | 455P | Liberty Road Manor | HS005 | В |
| 12 | 455P | Liberty Road Manor | NE011 | В |
| 13 | 455T | Ridgemont | HSP03 | В |
| 14 | 455K | East Houston Gardens | HS006 | В |
| 15 | 413A&D | Greenridge North Sect. 3 | NE011 | В |
| 22 | 455B | Park North Sec. 2 R/P | FB002 | В |
| 1 | 570Z | Briargate | GR003 | D |
| 2 | 571W | Briargate | GRP03 | D |
| 3 | 493P | Fairgrounds Extension | AS087 | D |
| 18 | 571F | Chadwick Manor | NE011 | D |
| 20 | 571S | Feldman Court | GR004 | D |
| 21 | 570V | Briargate Sec. 15 R/P | NE011 | D |
| 24 | 571Z | Ridgemont Sec. 2 | GR015 | D |
| 16 | 575U | Gulf Meadows Sec. 4 | NE011 | E |
| 6 | 529G | Holy Turtle Pros. Center | BW230 | F |
| 17 | 529F | Bellaire West | NE011 | F |
| 23 | 488M&H | Settegast Sec. 3 | WD017 | G |
| 10 | 454E | Archer Acres | IB075 | Н |
| 19 | 453Y | Brooke Smith | NE011 | Н |
| 5 | 493M | SSBB | IIP42 | 1 |
| | | | | |

TO: Mayor via City Secretary

REQUEST FOR COUNCIL ACTION

| | Sliplining and Pipe Bu | ccept Work for Sanitary Sewer Rehabilitation by liplining and Pipe Bursting Methods /BS# R-000266-00S2-4 | | Page 1 of 1 | Agenda # | a Item |
|---|---|--|--------------------|---|-------------------|--------------------|
| ſ | FROM (Department or other poin | t of origin): | Orig | ination Date | Agenda Date | |
| | Department of Public Works and En | ngineering | 1-31-08 FFB 2 7 20 | | | EB 2 7 2008 |
| | DIRECTOR'S SIGNATURE: Michael S. Marcotte, P.E., DEE, Di | 2102 | Cou | ncil District affected: | | |
| 13 | Michael S. Marcotte, P.E., DEE, Di | rector | A, B | , C, D, E, F, G and H | | |
| | For additional information contact: | | | and identification of prio | r author | izing |
| | Joseph G. Majdalani, P.E. Sr. Assistant Director Phone: (713) 641-9182 | | | nance No. 2002-0606 dated | , 06/26/2 | 002 |
| | RECOMMENDATION: (Summary) Pass a motion to approve the final contract amount of \$2,981,110.73, which is 3.30% over the original contract amount, accept the work, and authorize final payment. | | | | | |
| Amount and Source of Funding: No additional funding required. F&A Budge Original appropriation of \$3,132,769.57 for construction and contingencies from Water and Sewer System F&A Budge Consolidated Construction Fund No. 755. Kulture | | | | | F&A Budget: | |
| ſ | SPECIFIC EXPLANATION: | | Û | | | |
| | PROJECT NOTICE/JUSTIFICA sliplining and pipe bursting method | | | | r rehabili | tation by |
| | DESCRIPTION/SCOPE: This project was awarded to PM Cons Proceed date was 09/03/2002 and | truction & Rehab, L.P. with ar | 1 origi | nal contract amount of \$2,8 | | |
| | LOCATION: The project was lo | ocated at various locations with | in Co | uncil Districts A, B, C, D, E | E, F, G an | id H. |
| | CONTRACT COMPLETION A the contract. The contract was con of \$95,344.78 or 3.30% over the | mpleted within the required tim | e. Th | e final cost of the project is \$ | 52,981,1 1 | 10.73, an increase |
| | MWDBE PARTICIPATION: T Compliance Division, the actual Affirmative Action. | | | | | |
| | JAA UL M7 MSM:JT:JGM:RK:FOS:mf Attachments | | | | | |
| 圳 | c: Velma Laws Michael Ho | o, P.E. Craig Foster | | | | |
| ╞ | Proiect File 4257-34 | REQUIRED AUT | THOR | IZATION / MA | <u>suc h</u> | # 20.JGM193 |
| | F&A Director: | Other Authorization: | | Other Authorization: | 7y/01 | - MOI |
| | | | | Jeff Taylor, Deputy Director Public Utilities Division | br | |

I:\FORMS\RCA\RCAAWARD.GEN (Rev. 04/18/2001)

| 4257-34 | Sanitary Sewer Rehabilitation by Sliplining & Pipebursting Method |
|-------------|---|
| R-0266-S2-3 | P.M. Construction & Rehab, L.P. |

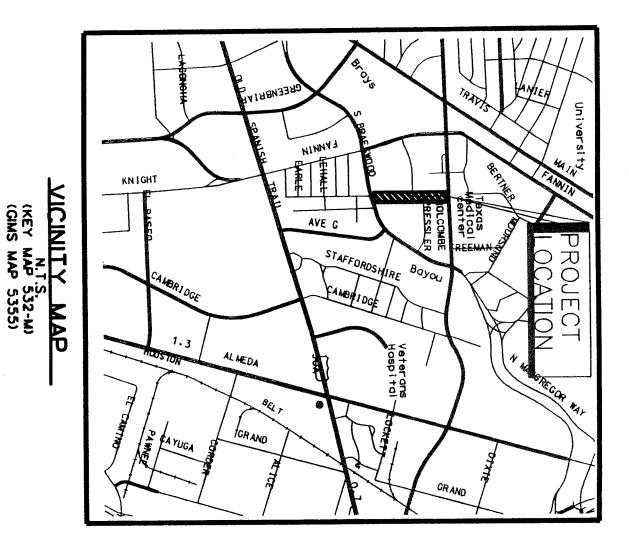
| Work Order | Key Map | Subdivision | Basin | CD |
|------------|-------------|------------------------|-------|----|
| 18 | 450Q | Sunshine Ranch Estates | NW173 | A |
| 25 | 451T | Pine Terrace | IA013 | A |
| 22 | 497A | Home Owned Estates | NE016 | В |
| 34 | 451D | Pinemont Plaza | NW148 | В |
| 11 | 571P | Windsor Village Sec. 2 | WE013 | С |
| 12 | 571P | Windsor Village | WE013 | С |
| 15 | 570D | Arbor Meadows Sec. 2 | SW005 | С |
| 16 | 531E | Westmoreland Farms | SW257 | С |
| 17 | 532G | Southgate | AS037 | С |
| 21 | 532W | Albion | SW213 | С |
| 29 | 570G | Southwest Garden Condo | SW057 | С |
| 3 | 573F | Bellaire West | AS009 | D |
| 4 | 573F | Vicksburg Place | AS009 | D |
| 5 | 573F | Scottcrest r/P | AS009 | D |
| 6 | 573M | Paradise Valley | CH008 | D |
| 7 | 573M | Kennedy Heights | CH008 | D |
| 8 | 573M | Kennedy Heights | CH008 | D |
| 9 | 493N | Weston | AS088 | D |
| 10 | 534J | MacGregor Terrace | SB177 | D |
| 19 | 534Y | Belfort Park | SB091 | E |
| 20 | 576G | Westchase R/P | WC004 | E |
| 24 | 338L | Lakewood Heights | CB002 | E |
| 1 | 529E | Bellaire West | BW232 | F |
| 2 | 529J | Bellaire West | BW232 | F |
| 23 | 490A | Memorial Hollow R/P | WD040 | G |
| 27 | 491U | Blau Homestead | SW223 | G |
| 28 | 492S | West Lane Place | AS057 | G |
| 30 | 489U | Lakecrest T/H Condo | WD028 | G |
| 14 | 452H | Shepherd Park Plaza | 11073 | Н |
| 26 | 494P | Blau Homestead | li011 | Н |
| 31 | 453G | Plymouth Place | 11026 | Н |
| 32 | 453X | Brooke Smith | llP24 | H |
| 33 | 492C | Cottage Grove Sec. 1 | ll148 | Н |
| 35 | 494C | FF Chew | IB021 | H |
| 13 | MAP MISSING | | | |

.

| o: Mayor via City Sec | retary REQUES | FOR COUNC | IL ACTION | | |
|--|--|---------------------|----------------------------|-----------------|-----------------------|
| SUBJECT: Accept Work f | or Bertner Bridge and Paving from | Holcombe to S. | Category | Page | Agenda |
| Braeswood, Package 1, He | olcombe to Brays Bayou, WBS 1 | No. N-000722- | #1,7 | 1 of 2 | Item 🖌 |
| 0001-4. | | | , | | # |
| FROM (Department or ot | her point of origin): | Origina | tion Date | Agenda Dat | |
| | | | -31-08 | - | |
| Department of Public Wor | ks and Engineering | - | I - 31 - 08 FEB 2 7 2688 | | |
| DIRECTOR'S SIGNATUR | | Counci | Council District affected: | | |
| mulsont | | | | | |
| Michael S. Marcotte, P.E., | DEE | | D | | |
| For additional informatio | Aller The Aller Al | Date an | d identificatio | on of prior au | thorizing |
| مر می از مراجع از مر مراجع از مراجع از مراج | ST SI | | l action: | | J |
| J. Timothy Lincoln, P.E. | - How was a second a | | | | |
| Senior Assistant Director | Phone: (713) 837-70 | 074 Ord. # 2 | 2003-486 dated | 1 05/21/2003 | |
| DECOMMENDATION: (9 | ummond) Deca a motion to annou | the final Contr | act A maxmt of | 1 100 C75 00 | 2 - 1 - 6 + 10/2 - 20 |
| | ummary) Pass a motion to approve | | act Amount of a | \$1,420,675.88 | or 1.61% o |
| the original Contract Amol | unt, accept the Work and authoriz | e final payment. | | | |
| Amount and Source of | Funding: No additional funding | ng required. Or | iginal appropri | ation of \$1,5 | 41,048.24 v |
| | eet and Bridge Consolidated Const | • • | • · · · | | |
| System Consolidated Fund | - | | | | |
| - | · · · · · · · · · · · · · · · · · · · | | ······ | | |
| SPECIFIC EXPLANATION | <u>6</u> | | | | |
| | | • 1, • | | 1 | ч, |
| | IFICATION: This project was requ | uired to improve | traffic flow/ cire | culation and re | duce congest |
| and eliminate potential haz | zards in the Medical Center Area. | | | | |
| | | ، • | · · · · | | |
| | This project extended and re-aligned | | | • • | |
| | h two 24-foot lanes in each direc | | | | |
| | ncludes underground storm sewe | | | | |
| | 150 calendar days allowed for con | - | project was aw | arded to Reyte | ec Construct |
| Resources, Inc., with an or | iginal Contract Amount of \$1,398 | 8,175.92. | | | |
| | | | | | |
| LOCATION: The project i | s located in the Key Map grids 53 | 32 H. | | | |
| | | | | | |
| | NAND COST: The Contractor, F | | | | |
| under the subject Contract | . The project was completed with | hin the establish | ed completion | date with 35 | additional d |
| approved by Change Order | r Nos. 1 and 2. The final cost of t | the project, inclu | ding overrun a | nd underrun c | of estimated |
| quantities and previously ap | pproved Change Order Nos. 1 and | l 2, is \$1,420,675 | .88 an increase | of \$22,499.90 | 5 or 1.61% o |
| the original Contract Amou | int. | | | | |
| | | | | | |
| The increase cost is a resu | It of differences between planned | d and measured | quantities. This | s increase is p | rimarily due |
| Change Order No. 1 – Bor | re 12" WL under Tree, Provide/N | Maintain Bike Pa | th; Change Or | der No. 2 – A | dditional Pa |
| | Bank/Manhole Conflict W/Prop 4 | | | | |
| Delay. | | | , | | |
| | | | | | |
| | | | | | |
| / | | | | | |
| | | | | | |
| | REQUIRED AL | JTHORIZATION | | CU | IC ID# 20HA |
| F&A Budget: | Other Authorization: | Other Aut | horization: | | Â |
| | | | | | |
| | | | ~ | 1/ | |
| | | | 11/1/ | 17 | |
| | | H | $V(\lambda I)$ | | |
| | | (Va | インシ | 1-2 | |

Daniel W. Krueger, P.E., Deputy Director Engineering and Construction Division

| Date: | Holcom | CT: Accept Work for hbe to S. Braeswood, F lo. N-000722-0001-4. | | Originator's Initials | Page 2 of 2 | | | |
|---------------|---|---|------------|--------------------------|-----------------|----------|--|--|
| | WBE PARTICIPATION : The M/WBE goal for this project was 17%. According to Affirmative Action and Contract | | | | | | | |
| unsatisfactor | mpliance Division, the actual participation was 11.91%. Contractor's M/WBE performance evaluation was rated satisfactory. | | | | | | | |
| | Bandy |) Michael Ho, P.E. cts/N-0722-02-3BertnerII/23.0 Close-ou | Velma Laws | Craig Foster | File No. SB9089 | CLOSEOUT | | |
| _ | | | | | | | | |
| | | | | | | | | |
| | | | | | | | | |
| | | | | | | | | |
| | | | | | | | | |
| | | | | | | | | |
| | | | | | | | | |
| | | | | | | | | |
| | | | | | | | | |
| | | | | | | | | |
| | | | | | | | | |
| | | | | | | | | |
| | | | | | | | | |
| | | | | | | | | |
| | | | | | | | | |



. ---

....

Summary of MWDBE Activities

| Project Description/#: Bertner Bridge and Pav | ving from Holcombe to South Braeswood. N-0 | 00722-0001-4 #C55972/4600004611 |
|---|---|--|
| Prime Contractor: Reytec Construction Resol | | MWDBE Goal at award of contract: 17% |
| Amount of Contract: \$1,398,175.92 | Change Orders: \$22,499.96 | Final Contract Amount : \$1,420,675.88 |
| Amount of MWDBE goal with change order: | \$241,514.89 | MWDBE actual participation: 11.91% |
| Original MWDBEs listed on RCA | | List of original MWDBE, that |
| & Letter of Intent | MWDBEs Used: | were not used: |
| Tunnels & Shafts Construction Contractors, Inc. | Fredith's Trucking | SLW Transport Xpress, Inc. |
| SLW Transport Xpress, Inc. | Traffic Maintenance & Construction, Inc. | |
| | Tunnels & Shafts Construction Contractors, Inc. | |
| | | |
| | | |
| | | |

If goal was not achieved, list the amount and percentage of shortage. Briefly state the reason given by prime why goal was not achieved and why the original MWDBEs listed in the RCA were not used:

Andrew Lucio, Reytec Construction, was contacted numerous times regarding additional information for the project as well as why Reytec Construction did not reach the goal. Mr. Lucio was asked to verify why SLW Transport Xpress was not used as well as the proper minority participation percentages for the subcontractors used since the Monthly Utilization Report did not properly reflect what was previously submitted. Mr. Lucio did not respond to the two deadlines set by the CCO. Prime finished at 11.91%, fell short 5.09% of the 17% goal.

Briefly state reason given by MWDBE why they were not used or not used to the full amount originally projected: Fredith's was the only MWDBE that exceeded the contracted minority participation, however, Tunnel & Shafts Construction, and Traffic Maintenance & Construction did not reach the goal. Traffic Maintenance is no longer in business and calls to Tunnels & Shafts Construction Contractors were not returned. Per correspondence dated May 4, 2007. SLW Transport Xpress was replaced because of scheduling conflicts, however, Fredith's Trucking was hired to replace SLW Transport Xpress.

Approved by:

Contract Compliance Section

Donald W. Black Contract Compliance Officer

Joseph Kurian, Division)Manager

October 10, 2007

Date

10/11/2007

TO: Mayor via City Secretary

| REQUEST FOR CO | DUNCIL ACTION |
|----------------|----------------------|
|----------------|----------------------|

| SUBJECT: Accept Work for Sanitary Sewer Rehabilitation by Place Pipe Method WBS# R-002013-0014-4 | Cured-In- | Page 1 of 1 | Agenda Item # / / |
|--|---------------------------------------|--|--|
| FROM (Department or other point of origin): | Origination | Date | Agenda Date |
| Department of Public Works and Engineering | | | FEB 2.7 2008 |
| DIRECTOR'S SIGNATORE: Michael S. Marcotte, P.E., DEE, Director | Council Dis C ar | strict affected: nd F | |
| For additional information contact: | Date and id Council act | entification of prio ion: | r authorizing |
| Joseph G. Majdalani, P.E.Sr. Assistant DirectorPhone: (713) 641-9182 | Ordinance N | lo. 2005-680, dated | 06/01/2005 |
| RECOMMENDATION: (Summary) Pass a motion to approve the final contract amount of \$5,173,6 accept the work, and authorize final payment. | 07.59, which is 0 |).35% over the origi | nal contract amount, |
| Amount and Source of Funding: No additional funding required original appropriation of \$5,568,660.00 for construction and construction System Consolidated Construction Fund No. 755. | | n Water and Sewer | F&A Budget: |
| SPECIFIC EXPLANATION: | | | |
| PROJECT NOTICE/JUSTIFICATION: Under this project the place pipe method to deteriorated sewer collection systems through the place pipe method to deteriorated sewer collection systems through the place pipe method. | e contractor prov ughout the City. | vided sanitary sewer | rehabilitation by cured-in- |
| DESCRIPTION/SCOPE : This project consisted of sanitary ser awarded to Insituform Technologies, Inc. with an original contr 06/29/2005 and the project had 730 calendar days for completion | act amount of \$5 | by cured-in-place pi 5,155,757.05. The 1 | pe method. The project was Notice to Proceed date was |
| LOCATION: The project was located at various locations with | in Council Distr | icts C and F. | |
| CONTRACT COMPLETION AND COST: The contractor, I contract. The contract was completed within the required time. \$17,850.54 or 0.35% over the original contract amount. Mor anticipated. | The final cost of | of the project is \$5. | 173.607.59. an increase of |
| MWDBE PARTICIPATION : The MWDBE goal for this proj Compliance Division, the actual participation was 9.86%. The c Action. MSM:JT:JGM:RK:FOS:mf Attachments | ect was 16.2%. A ontractor was aw | According to Affirm arded a "Satisfactor | ative Action and Contract y" rating from Affirmative |
| | g Foster | | |
| Project File 4258-20 REQUIRED AUTH | ORIZATION | CU | IC ID# 20JGM230 |
| F&A Director: Other Authorization: | 28 | Other Authorization Jeff Taylor, Deputy Public Utilities Div | ay/or Director |

Sec.

4258-20 R-002013-0014-4 Sanitary Sewer Rehabilitation by Cured-in-Place Pipe Methods Insituform Technologies Inc.

| Vork Order | Key Map | Subdivision | Basin | CD |
|--|----------|-----------------|-------|----|
| 2 | 531T | MEYERLAND | SW001 | C |
| 1 | 530T | EPIPHANY | SW058 | F |
| 3 | 530T | BRAEBURN VALLEY | SW058 | F |
| | | | | |
| | | | | |
| | | | | |
| | | | | |
| | | | | |
| | | | | |
| | | | | |
| ····· | | | | |
| | | | | |
| | <u> </u> | | | |
| | | | | |
| | | | | |
| | | | | |
| ۹ | | | | |
| <u></u> | | | | |
| | | | | |
| | | | | |
| | | | | |
| | | | | |
| | | | | |
| | | | | |
| | | | | |
| <u></u> | | | | |
| | | | | |
| | | | | |
| | | | ····· | |
| | | | | |
| | | | | |
| ······································ | | ······ | | |
| ······································ | | | | _ |
| | | | | |
| | | | | |
| | | | | |
| | | | | |
| | | | | |
| | L | | | |
| | | | | |
| | | | | |
| | T | | | |
| | | | | |

Image: Top Secretary REQUEST FOR COUNCIL ACTION

| TO. Mayor via City Secretary REQUEST FOR COUNCIL ACTION | l | |
|---|------------------------|---------------------------------|
| SUBJECT Accept Work for 24-inch Water Line along Post Oak Boulevard from Westheimer to IH-610. WBS. No. S-000521-0019-4. | Page 1 of 1 | Agenda Item # |
| FROM (Department or other point of origin): | Origination | Agenda Date |
| Department of Public Works and Engineering | Date | FEB 2 7 2008 |
| DIRECTOR'S SIGNATURE: Multiple 12808 Michael S. Marcotte, P.E., DEE, Director | Council Distr C & G | icts affected: |
| For additional information contact: | authorizing C | ntification of prior |
| J. Timothy Lincoln, P.E. Phone: (713) 837-7074 | Ord. # 2005-1 | 11 dated 02/09/2005 |
| Senior Assistant Director | | |
| RECOMMENDATION: (Summary) Pass a motion to approve the final Contract Amounder the original Contract Amount, accept the Work, and authorize final payment. | unt of \$3,370,5 | 03.98 which is 4.27% |
| Amount and Source of Funding: No additional funding required. Original total appropriation of \$4,046,600.00 for construction and contingencies: \$543,750.00 from Water and Sewer Contributed Capital Fund, Fund No. 733 and \$3,502 Sewer System Consolidated Construction Fund, Fund No. 755. | 2,850.00 from W | ater and F&A Budget: |
| | | |

SPECIFIC EXPLANATION:

PROJECT NOTICE/JUSTIFICATION: The City had coordinated with The Uptown Development Authority to replace City-owned water facilities located within the Post Oak right-of-way. The City Council approved the Interlocal Agreement for the project with The Uptown Development Authority on November 17, 2004 – Ordinance No. 2004-1186. Per Agreement, The Uptown Development Authority had provided necessary funding of \$181,250.00 for this project. The 24-inch water distribution line is to replace service from an existing 24-inch water line along Post Oak Boulevard form Westheimer to IH-610. As evidenced by the excessive maintenance required, the existing original water line was constructed in the 1950's and was beyond its useful life. The project was part of the City's Water Main Replacement Program.

DESCRIPTION/SCOPE: The project consisted of 5,620 linear feet of a 24-inch water line, valves and appurtenances along Post Oak Boulevard from Westheimer to IH-610. The design of the project was provided by The Uptown Development Authority with 180 calendar days allowed for construction. The project was awarded to Ramos Industries, Inc. with an original Contract Amount of \$3,520,839.80.

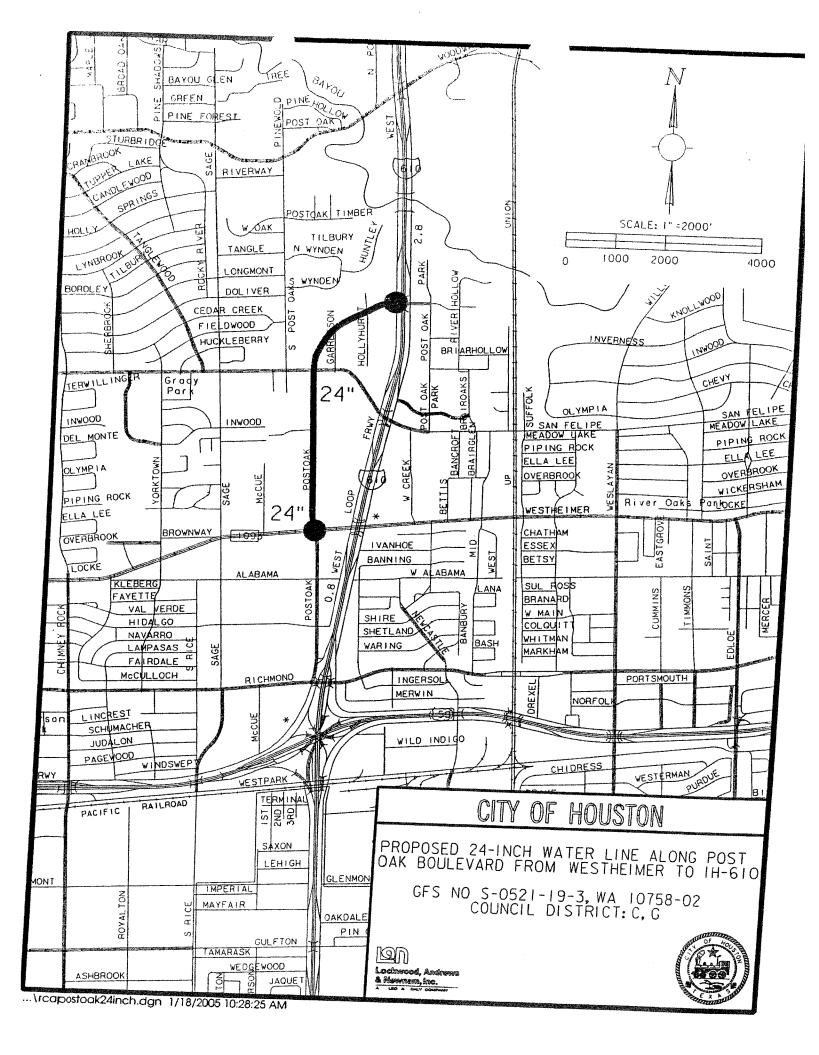
LOCATION: The project area is Post Oak Boulevard from Westheimer to IH-610. The project is located in Key Map Grids 491-Q, R, U & V.

CONTRACT COMPLETION AND COST: The Contractor, Ramos Industries, Inc. has completed the Work under the subject contract. The project was completed beyond the established completion date and Liquidated Damages in the amount of \$9,600.00 have been assessed and are reflected in the final payment to the Contractor. The final cost of the project including, Liquidated Damages, overrun and underrun of estimated bid quantities and previously approved Change Order Nos. 1through 10 is \$3,370,503.98, a decrease of \$150,335.82 or 4.27% under the original Contract Amount.

The decreased cost is due to the difference between planned and measured quantities. This decrease is primarily a result of Change Order No. 7 - Deletion of PPCA items.

<u>M/WBE PARTICIPATION</u>: M/WBE goal for this project was 17%. According to Affirmative Action and Contract Compliance Division, the actual participation was 10.33 %. The Contractor achieved an "Unsatisfactory" rating for MWDBE Compliance.

| MSM:JTL:AR:JM S:\E&C Construction\North | I:mq Sector/PROJECT FO | LDER\S-0521-19-3 (24 WL | on Post Oak)\21.0 Close Out D | ocument\RCA\RCA.DOC | | |
|--|---------------------------|--|-------------------------------|---------------------|--|---------------|
| c: Daniel W. Ki | rueger, P.E. | Velma Laws | Michael Ho, P.E | Craig Fost | er File No. 10758-0 | 2 - Closeout |
|) | | R | EQUIRED AUTH | ORIZATION | CUIC | CID# 20MZQ018 |
| F&A Director: | Je | ther Authorization ff Taylor, Deputy ublic Utilities Div | ay or- | | rueger, P.E., Deputy D and Construction Divis | |



Summary of MWDBE Activities

| Prime Contractor: Ramos Industries, Inc. | | MWDBE Goal at award of contract: 17% |
|---|--|--|
| Amount of Contract: \$3,520,839.80 | Change Orders: \$(150,335.82) | Final Contract Amount : \$3,370,503.98 |
| Amount of MWDBE goal with change order: | \$572,985.67 | MWDBE actual participation: 10.33% |
| Original MWDBEs listed on RCA | | List of original MWDBE, that |
| & Letter of Intent | MWDBEs Used: | were not used: |
| PRV Services, Inc. | Angel's Security & Associates | Sri Ana Tech, Inc. |
| Deanie Hayes, Inc. | Deanie Hayes, Inc. | Work Zone Products, Inc. |
| Sri Ana Tech, Inc. | PRV Services, Inc. | |
| Work Zone Products, Inc. | Work zone Technologies | |
| | | |
| If goal was not achieved, list the amount and | percentage of shortage. Briefly state the reason | given by prime why goal |
| was not achieved and why the original MWDE | | |
| | al by 6.67% (\$224,812.61) because the primary sub | contractor. Sri Ana Tech. Inc. with a goal of 15.62% |
| | | |
| went out of business and it was difficult to obtain | a subcontractor to work during the night schedule | |

Sri Ana Tech, Inc. went out of business. Work Zone Products, Inc. was listed as one of the MWDBE in error. It was mistaken for Work Zone Technologies.

Approved by:

5

Zonia Davila Contract Compliance Officer

6/4/0

May 31, 2007

Date

Joseph Kurian, Division Manager Contract Compliance Section

| | TO: Mayor via City Samatan | REQUEST FOR COUN | CIL ACTION | | | |
|---|---|------------------------------|----------------------|-----------------|---------------------------------------|-------------|
| | TO: Mayor via City Secretary | 4 0106 Decend leaven | 00.0004 | <u> </u> | | # 7775 |
| | Subject: Amend Council Motion 200 | 4-0106, Passed January | 28, 2004, | Category # | Page 1 of 1 | Agenda Item |
| | for Medical and Emergency Medica SC-R-6500-098-13802-A1 | a Supplies for the Fire De | epartment | 4 | | |
| | 30-A-0500-098-15002-A1 | | | | | |
| ļ | | | £ | | | 121 |
| | FROM (Department or other point of or | rigin): | Origination I | Date | Agenda Date | |
| | Calvin D. Wells | | | | | |
| | City Purchasing Agent | | February | 13, 2008 | FEB 272 | 008 |
| ļ | Administration & Regulatory Affairs | Department | | | | 000 |
| у | DIRECTOR'S SIGNATURE | | Council Distr | ict(s) affected | · · · · · · · · · · · · · · · · · · · | |
| 4 | galun SWelly | / | All | | | |
| | For additional information contact: | | | | rior authorizin | g |
| X | | Phone: (713) 247-8793 | Council Actio | | | |
| 1 | | hone: (713) 247-1722 | | 2004-0106 F | assed 01/28/ | 2004 |
| | <u>RECOMMENDATION:</u> (Summary) | | | | | |
| | Amend Council Motion 2004-0106, | passed 01/28/2004, to in | crease the av | ward amoun | t for medical a | and |
| | emergency medical supplies for the | e Fire Department from \$ | 3,149,761.92 | to \$3,937,2 | 02.40. | |
| | | | | | | |
| | | | | | | |
| + | | | | | | |
| | Coording Authority Income and Dur | | | | F & A Budget | |
| | Spending Authority Increased By: \$ | 6787,440.48 | | | | |
| - | \$797 440 48 Constal Fund (1000) | | | | | |
| | \$787,440.48 General Fund (1000) | | | | | |
| ┢ | SPECIFIC EXPLANATION: | | | | · · · · · · · · · · · · · · · · · · · | |
| | The City Purchasing Agent recomm | ands that City Council a | mond Counc | il Motion 20 | 04.0106 to in | ana a tha |
| | spending authority for modical and | lends that City Council a | | | 04-0106, to Ir | icrease the |
| | spending authority for medical and Inc. from \$3,149,761.92 to \$3,937,2 | i emergency medical su | oplies award | ed to Emerg | jency Medica | I Products, |
| | 1110. 11011 \$5,149,701.92 10 \$5,937,2 | .02.40. | | | | |
| | The additional anonding outboxity | in required to continue t | | (.) | D . | |
| | The additional spending authority | is required to continue t | ne operation | is of the Fir | e Departmen | t's Medical |
| | Emergency Services citywide until a | a new award is in place. | A new awar | d requires a | n extensive p | rocess and |
| | includes testing and evaluation of | eighty-six items used | in critical life | e-saving em | ergency resp | onses that |
| | provide for the safety and welfare of | citizens citywide. | | | | |
| | | | | | | |
| | This award was approved by Coun | cil Motion 2004-0106 for | a 25-month | period with | two one-year | options to |
| | extend in an amount not to exc | eed \$3,149,761.92. E | Expenditures | as of Feb | ruary 11, 20 | 08 totaled |
| | \$3,149,759.26. | | | | - | |
| | | | | | | |
| | This award consists of prices list | s and line items for m | edical and e | mergency r | nedical supp | lies; which |
| | includes, but is not limited to misce | llaneous drugs, intraveno | ous solutions | , pharmacei | uticals. svring | es. oxvaen |
| | masks, endotracheal tubes, glove | kits, and rescue blanke | ets used by | the Fire De | partment in | emergency |
| | medical vehicles while transporting | patients to medical faciliti | es citywide. | | | |
| | | | , | | | |
| | Buyer: Laura Marquez | | | | | |
| | •••• | | | | | |
| | Attachment: MWBE zero percent go | pal-document approved b | y the Affirma | tive Action [| Division | |
| | | | | | | |
| | | | | | | |
| | | | | | | |
| | | | | | | |
| | | | | | | |
| | | | | | | |
| | | | | | | |
| | | REQUIRED AUTHOR | IZATION | | | |
| ┢ | F&A Director: | Other Authorization: | | Other Author | ization | |
| | | | | | 12/ati011. | |



CITY OF HOUSTON

Finance & Administration Department



OCT 1 0 2003

AFFIRMATIVE ACTION

To: Calvin D. Wells – City Purchasing Agent

| From: | Maria Cruz | Goldman |
|-------|------------|---------|
| | | |

Date: October 7, 2003

Subject: M/WDBE 0% Goal Request

Bid Number:

SC-R-6500-098-13802

Is this to establish a goal for advertisement?

When are bids due?

Bids received

No

Items or Scope of Bid:

This contract covers drugs, IV systems, syringes, needles, oxygen gauges, and miscellaneous pharmaceuticals that will be used on critically injured by the EMS Division of the Fire Department and patients at Health Clinics citywide.

The total dollar value is approximately \$5,400,740.00

I am requesting approval of <u>0</u>% goal.

Justification:

All of the aforementioned are purchased by the City of Houston directly through the manufacturers, who either hold the U.S. Patents to these items or are sole-sourced and do not work through distribution channels. These manufacturers are located out of state and ship directly to the City. In previous years, SPD has been granted a 0% M/WDBE goal for this effort. The various approvals are attached hereto for your information and files.

Read and Approved:

Desiree R. Heath Division Manager

Approved:

Calvin D. Wells City Purchasing Agent

Read and Approved:

Betty Tywater Contract Compliance Officer

Approved:

Velma Laws / Director-Affirmative Action

| TO: Mayor via City Secretary Subject: Emergency Repair of a 24" Force Main for the Public Engineering Department S25-C22756 FROM (Department or other point of origin): Calvin D. Wells | : Works & | | DCI | |
|--|--|---|--|---|
| Engineering Department S25-C22756 <u>FROM (Department or other point of origin):</u> Calvin D. Wells | C VVorks & | | | # 7777 |
| S25-C22756 <u>FROM (Department or other point of origin):</u> Calvin D. Wells | | Category # | Page 1 of 2 | Agenda Iter |
| FROM (Department or other point of origin): Calvin D. Wells | | 1&4 | | |
| Calvin D. Wells | | | 1 | 8+131 |
| Calvin D. Wells | Origination I | l | | <u> </u> |
| | Origination | Jate | Agenda Date | |
| City Purchasing Agent | January 2 | 24, 2008 | | |
| Finance and Administration Department | eandary. | _ ,, _000 | FEB | 2 7 2008 |
| DIRECTOR'S SIGNATURE | Council Distr | ict(s) affected | 1 | |
| Galuin Sullel | F | | | |
| For additional information contact: | | | orior authorizi | ng |
| David GuernseyPhone: (713) 238-5241Ray DuRousseauPhone: (713) 247-1735 | Council Actio | on: | | |
| Ray DuRousseauPhone: (713) 247-1735RECOMMENDATION: (Summary) | | | | |
| Approve an ordinance authorizing the appropriation of \$330, | 094.06 out o | f the Water 8 | & Sewer Svst | tem |
| Consolidated Construction Fund (Fund 8500) and approve p | avment to Re | eliance Cons | struction Serv | vices. L.P. i |
| the total amount of \$330,094.06 for the emergency repair of | a 24" force n | nain for the F | Public Works | & |
| Engineering Department. | | | | |
| | | | | |
| Payment Amount: \$330,094.06 | | | F & A Budge | t |
| Payment Anount. \$550,094.00 | | | T | |
| \$330,094.06 Water & Sewer System Consolidated Construct | tion Fund 8 | 500 WBS R | -000019-004 | 6-40 1 |
| | | / | | 140 X 240 |
| SPECIFIC EXPLANATION: | | | | • |
| The City Purchasing Agent recommends that City Council ap | pprove an or | dinance auth | norizing the a | ppropriatio |
| of \$330,094.06 out of the Water & Sewer System Consolidation | ated Constru | ction Fund (| Fund 8500). | It is furthe |
| recommended that City Council approve payment to Reliance | e Constructi | on Services | I P in the t | total amour |
| of \$330,094.06 for the emergency repair of a 24" force main | for the Public | Works & F | naineerina D | enartment |
| | | | | opulation. |
| On September 23, 2007, water was reported to be bubbl | ing from un | der the stre | | |
| | o main waa | | et along Re | nwick Drive |
| between Gulfton and Elm. It was determined that the force | e main was | leaking. T | et along Re he Strategic | nwick Driv Purchasin |
| between Gulfton and Elm. It was determined that the force Division issued a purchase order to address the emergency. | e main was | leaking. T | et along Re he Strategic | nwick Drive Purchasine |
| between Gulfton and Elm. It was determined that the force Division issued a purchase order to address the emergency. | | leaking. T | he Strategic | Purchasin |
| between Gulfton and Elm. It was determined that the force Division issued a purchase order to address the emergency. Informal bids were taken in accordance with the requirement | | leaking. T | he Strategic | Purchasing |
| between Gulfton and Elm. It was determined that the force Division issued a purchase order to address the emergency. | | leaking. T | he Strategic | Purchasing |
| between Gulfton and Elm. It was determined that the force Division issued a purchase order to address the emergency. Informal bids were taken in accordance with the requirement five bids were received as itemized below: <u>Company</u> | | leaking. T strative Proc | he Strategic | Purchasing |
| between Gulfton and Elm. It was determined that the ford Division issued a purchase order to address the emergency. Informal bids were taken in accordance with the requirement five bids were received as itemized below: <u>Company</u> 1. Reliance Construction Services, L.P. | nts of Admini <u>otal Amoun</u> 408,556.50 | leaking. T strative Proc | he Strategic | Purchasing |
| between Gulfton and Elm. It was determined that the force Division issued a purchase order to address the emergency. Informal bids were taken in accordance with the requirement five bids were received as itemized below: <u>Company</u> 1. Reliance Construction Services, L.P. 2. Troy Construction, LLC | nts of Admini <u>otal Amoun</u> 408,556.50 423,650.00 | leaking. T strative Proc | he Strategic | Purchasin |
| between Gulfton and Elm. It was determined that the force Division issued a purchase order to address the emergency. Informal bids were taken in accordance with the requirement five bids were received as itemized below: <u>Company</u> 1. Reliance Construction Services, L.P. 2. Troy Construction, LLC 3. BRH Garver Construction | nts of Admini <u>otal Amount</u> 408,556.50 423,650.00 440,373.00 | leaking. T strative Proc | he Strategic | Purchasin |
| between Gulfton and Elm. It was determined that the force Division issued a purchase order to address the emergency. Informal bids were taken in accordance with the requirement five bids were received as itemized below: <u>Company</u> 1. Reliance Construction Services, L.P. 2. Troy Construction, LLC 3. BRH Garver Construction 4. George Construction, Inc. | nts of Admini otal Amoun 408,556.50 423,650.00 440,373.00 473,150.00 | leaking. T strative Proc | he Strategic | Purchasing |
| between Gulfton and Elm. It was determined that the force Division issued a purchase order to address the emergency. Informal bids were taken in accordance with the requirement five bids were received as itemized below: <u>Company</u> 1. Reliance Construction Services, L.P. 2. Troy Construction, LLC 3. BRH Garver Construction 4. George Construction, Inc. | nts of Admini <u>otal Amount</u> 408,556.50 423,650.00 440,373.00 | leaking. T strative Proc | he Strategic | Purchasing |
| between Gulfton and Elm. It was determined that the ford Division issued a purchase order to address the emergency. Informal bids were taken in accordance with the requirement five bids were received as itemized below: Company T 1. Reliance Construction Services, L.P. \$ 2. Troy Construction, LLC \$ 3. BRH Garver Construction \$ 4. George Construction, Inc. \$ 5. Boyer, Inc. \$ | nts of Admini otal Amoun 408,556.50 423,650.00 440,373.00 473,150.00 760,900.00 | leaking. T strative Proc <u>t</u> | he Strategic | Purchasin |
| between Gulfton and Elm. It was determined that the force Division issued a purchase order to address the emergency. Informal bids were taken in accordance with the requirement five bids were received as itemized below: Company T 1. Reliance Construction Services, L.P. \$ 2. Troy Construction, LLC \$ 3. BRH Garver Construction \$ 4. George Construction, Inc. \$ 5. Boyer, Inc. \$ The informal bids were based on a rough order of magnitud | nts of Admini otal Amount 408,556.50 423,650.00 440,373.00 473,150.00 760,900.00 e. The final | leaking. T strative Proc t | he Strategic cedures 5-2 : work came i | Purchasin and 5-4 and |
| between Gulfton and Elm. It was determined that the force Division issued a purchase order to address the emergency. Informal bids were taken in accordance with the requirement five bids were received as itemized below: <u>Company</u> 1. Reliance Construction Services, L.P. 2. Troy Construction, LLC 3. BRH Garver Construction 4. George Construction, Inc. 5. Boyer, Inc. The informal bids were based on a rough order of magnitud estimate. Therefore, the City is only obligated to pay the act | nts of Admini otal Amount 408,556.50 423,650.00 440,373.00 473,150.00 760,900.00 e. The final | leaking. T strative Proc t | he Strategic cedures 5-2 : work came i | Purchasing and 5-4 and |
| between Gulfton and Elm. It was determined that the force Division issued a purchase order to address the emergency. Informal bids were taken in accordance with the requirement five bids were received as itemized below: Company T 1. Reliance Construction Services, L.P. \$ 2. Troy Construction, LLC \$ 3. BRH Garver Construction \$ 4. George Construction, Inc. \$ 5. Boyer, Inc. \$ The informal bids were based on a rough order of magnitud | nts of Admini otal Amount 408,556.50 423,650.00 440,373.00 473,150.00 760,900.00 e. The final | leaking. T strative Proc t | he Strategic cedures 5-2 : work came i | Purchasing and 5-4 and |
| between Gulfton and Elm. It was determined that the force Division issued a purchase order to address the emergency. Informal bids were taken in accordance with the requirement five bids were received as itemized below: <u>Company</u> 1. Reliance Construction Services, L.P. 2. Troy Construction, LLC 3. BRH Garver Construction 4. George Construction, Inc. 5. Boyer, Inc. The informal bids were based on a rough order of magnitud estimate. Therefore, the City is only obligated to pay the act which is the final invoice amount of \$330,094.06. | otal Amouni 0tal Amouni 408,556.50 423,650.00 440,373.00 473,150.00 760,900.00 e. The final tual cost to F | leaking. T strative Proc t cost for the Reliance Cor | he Strategic cedures 5-2 work came instruction Se | Purchasing and 5-4 and in under the rvices, L.P. |
| between Gulfton and Elm. It was determined that the force Division issued a purchase order to address the emergency. Informal bids were taken in accordance with the requirement five bids were received as itemized below: <u>Company</u> 1. Reliance Construction Services, L.P. 2. Troy Construction, LLC 3. BRH Garver Construction 4. George Construction, Inc. 5. Boyer, Inc. The informal bids were based on a rough order of magnitud estimate. Therefore, the City is only obligated to pay the act which is the final invoice amount of \$330,094.06. The scope of work required the contractor to provide all I bonds, supervision and transportation necessary to remove a | nts of Admini <u>otal Amount</u> 408,556.50 423,650.00 440,373.00 473,150.00 760,900.00 e. The final tual cost to F abor, materi and replace 5 | leaking. T strative Proc cost for the cliance Cor als, equipm 598 linear fee | work came instruction Se ent, permits, et of 24" forc | Purchasing and 5-4 and in under the rvices, L.P. , insurance e main, 886 |
| between Gulfton and Elm. It was determined that the force Division issued a purchase order to address the emergency. Informal bids were taken in accordance with the requirement five bids were received as itemized below: <u>Company</u> 1. Reliance Construction Services, L.P. 2. Troy Construction, LLC 3. BRH Garver Construction 4. George Construction, Inc. 5. Boyer, Inc. The informal bids were based on a rough order of magnitud estimate. Therefore, the City is only obligated to pay the act which is the final invoice amount of \$330,094.06. The scope of work required the contractor to provide all I bonds, supervision and transportation necessary to remove a square yards of 10" concrete pavement, and 510 linear feet | nts of Admini <u>otal Amount</u> 408,556.50 423,650.00 440,373.00 473,150.00 760,900.00 e. The final tual cost to F abor, materi and replace 5 | leaking. T strative Proc cost for the cliance Cor als, equipm 598 linear fee | work came instruction Se ent, permits, et of 24" forc | Purchasing and 5-4 and in under the rvices, L.P. , insurance e main, 886 |
| between Gulfton and Elm. It was determined that the force Division issued a purchase order to address the emergency. Informal bids were taken in accordance with the requirement five bids were received as itemized below: <u>Company</u> 1. Reliance Construction Services, L.P. 2. Troy Construction, LLC 3. BRH Garver Construction 4. George Construction, Inc. 5. Boyer, Inc. The informal bids were based on a rough order of magnitud estimate. Therefore, the City is only obligated to pay the act which is the final invoice amount of \$330,094.06. The scope of work required the contractor to provide all I bonds, supervision and transportation necessary to remove a | nts of Admini <u>otal Amount</u> 408,556.50 423,650.00 440,373.00 473,150.00 760,900.00 e. The final tual cost to F abor, materi and replace 5 | leaking. T strative Proc cost for the cliance Cor als, equipm 598 linear fee | work came instruction Se ent, permits, et of 24" forc | Purchasin and 5-4 and in under the rvices, L.P. , insurance e main, 886 |
| between Gulfton and Elm. It was determined that the force Division issued a purchase order to address the emergency. Informal bids were taken in accordance with the requirement five bids were received as itemized below: <u>Company</u> 1. Reliance Construction Services, L.P. 2. Troy Construction, LLC 3. BRH Garver Construction 4. George Construction, Inc. 5. Boyer, Inc. The informal bids were based on a rough order of magnitud estimate. Therefore, the City is only obligated to pay the act which is the final invoice amount of \$330,094.06. The scope of work required the contractor to provide all I bonds, supervision and transportation necessary to remove a square yards of 10" concrete pavement, and 510 linear feet backfilling and restoration of the disturbed property. | ots of Admini otal Amount 408,556.50 423,650.00 440,373.00 473,150.00 760,900.00 e. The final tual cost to F abor, materi and replace 5 of concrete | leaking. T strative Proc cost for the cliance Cor als, equipm 598 linear fee | work came instruction Se ent, permits, et of 24" forc | Purchasing and 5-4 and in under the rvices, L.P. , insurance e main, 886 |
| between Gulfton and Elm. It was determined that the force Division issued a purchase order to address the emergency. Informal bids were taken in accordance with the requirement five bids were received as itemized below: <u>Company</u> 1. Reliance Construction Services, L.P. 2. Troy Construction, LLC 3. BRH Garver Construction 4. George Construction, Inc. 5. Boyer, Inc. 5. Boyer, Inc. 5. Boyer, Inc. 5. The informal bids were based on a rough order of magnitud estimate. Therefore, the City is only obligated to pay the act which is the final invoice amount of \$330,094.06. 5. The scope of work required the contractor to provide all I bonds, supervision and transportation necessary to remove a square yards of 10" concrete pavement, and 510 linear feet backfilling and restoration of the disturbed property. | ots of Admini otal Amount 408,556.50 423,650.00 440,373.00 473,150.00 760,900.00 e. The final tual cost to F abor, materi and replace 5 of concrete | leaking. T strative Proc cost for the Reliance Cor als, equipm 598 linear fee curb and gu | work came instruction Se ent, permits, et of 24" forcutter. The work | Purchasing and 5-4 and in under the rvices, L.P. , insurance e main, 886 ork included |
| between Gulfton and Elm. It was determined that the force Division issued a purchase order to address the emergency. Informal bids were taken in accordance with the requirement five bids were received as itemized below: <u>Company</u> 1. Reliance Construction Services, L.P. 2. Troy Construction, LLC 3. BRH Garver Construction 4. George Construction, Inc. 5. Boyer, Inc. The informal bids were based on a rough order of magnitud estimate. Therefore, the City is only obligated to pay the act which is the final invoice amount of \$330,094.06. The scope of work required the contractor to provide all I bonds, supervision and transportation necessary to remove a square yards of 10" concrete pavement, and 510 linear feet backfilling and restoration of the disturbed property. REQUIRED AUTHOR | ots of Admini otal Amount 408,556.50 423,650.00 440,373.00 473,150.00 760,900.00 e. The final tual cost to F abor, materi and replace 5 of concrete | leaking. T strative Proc cost for the cliance Cor als, equipm 598 linear fee | work came instruction Se ent, permits, et of 24" forcutter. The work itter. The workuter. | Purchasing and 5-4 and in under the rvices, L.P. , insurance e main, 886 |

| Date: 1/24/2008 | Subject: Emergency Repair of a 2 & Engineering Department S25-C22756 | 4" Force Main fo | or the P | ublic Works | | Origin Init T | ator's ials S | | Page 2 | of 2 |
|---------------------------|--|------------------------|----------|-------------|---------|---------------------|---------------------|--------|--------|------|
| This recomr Government | nendation is made pursuan Code for exempted procurem | t to Chapter nents. | 252, | Section | 252.022 | (a) | (2) (| of the | Texas | Loca |
| Buyer: Tom Smy | er | | | | | | | | | |
| | | | | | | | | | | |
| | | | | | | | | | | |
| | | | | | | | | | | |
| | | | | | | | | | | |
| | | | | | | | | | | |
| | | | | | | | | | | |
| | | | | | | | | | | |
| | | | | | | | | | | |
| | | | | | | | | | | |
| | | | | | | | | | | |
| | | | | | | | | | | |
| | | | | | | | | | | |
| | | | | | | | | | | |
| | | | | | | | | | | |
| | | | | | | | | | | |
| | | | | | | | | | | |
| | | | | | | | | | | |
| | | | | | | | | | | |
| | | | | | | | | | | |
| | | | | | | | | | | |
| | | | | | | | | | | |

TO: Mayor via City Secretary

| SUBJECT: | | 1 | Category | Page | | Agenda | Item |
|--|---|---|---|---|---------------------------------------|--|------------------|
| Amendments to the Police Departmer | nt Classified | | | | | | 14 |
| Personnel Ordinance FROM (Department or other point of | origin): | Origin | # 3 ation Date | 1 of Agend | 2 2 Data | # | <u> </u> |
| r Rom (Department of other point of | onginy. | Ungin | ation Date | муени | a Date | | ÷ |
| Human Resources Department | | Februa | ary 6, 2008 | | | FEB 2 | 2008 |
| DIRECTOR'S SIGNATURE: | | Counc | il District affec | ted: | | | |
| Caldudee | | | | | | | |
| For additional information contact: | | Date a | nd identificatio | n of pri | or auth | orizing | |
| CcAldendel Jul | (713) 308-1708 | Counc | il action: Amer Personnel O | | | | |
| RECOMMENDATION: (Summary) | Mired Marine I. 1997 - 1997 - 1997 - 1997 - 1997 - 1997 - 1997 - 1997 - 1997 - 1997 - 1997 - 1997 - 1997 - 199 Mired Marine I. 1997 - 1997 - 1997 - 1997 - 1997 - 1997 - 1997 - 1997 - 1997 - 1997 - 1997 - 1997 - 1997 - 1997 | 8 | | | | | |
| At the request of the Police Departme | ent. Human Resources | s puts f | orth these ame | ndment | s to the | Police | |
| Department Classified Personnel Ord | inance to add eight (8 | 3) Lieute | enant, six (6) S | ergeant | and on | e hundre | |
| Senior Police Officer positions, to del | | * · | • | | | | 1 |
| eligible recipients for the Bomb Squad | d assignment pay by e | eight (8 | and to extend | SWAT | pay to r | esponde | ers. |
| Amount of Funding: | | ***** | ***** | | Budget | | |
| FY08: | | | • • • • • • • • • | | | | |
| \$1,274,033 net (includes fringe benefit | is and is based on 10 | pay per | iods) | | | | |
| | eral Fund [] Gra | nt Fund | I []Enterp | orise Fu | nd | | |
| I F T Others | | | | | | | |
| [] Other | | | | | ***** | | |
| [] Other SPECIFIC EXPLANATION: | 9 - 10 - 9 - 9 - 9 - 9 - 9 - 9 - 9 - 9 - 9 - | | | | ******** | | |
| | partment Classified P | ersonn | el Ordinance a | re as fol | lows: | Mideland Gran - 1999au - 199 | |
| SPECIFIC EXPLANATION: | | ersonn | el Ordinance a | e as fol | lows: | <u></u> | |
| SPECIFIC EXPLANATION: Amendments to the current Police De | ns | Personn | | | | FY08 | |
| SPECIFIC EXPLANATION: Amendments to the current Police De A. Add eight (8) Lieutenant positio | ns Current # | ersonn Chang | Pro | e as fol posed # | ŧ | FY08 Cost | |
| SPECIFIC EXPLANATION: Amendments to the current Police De A. Add eight (8) Lieutenant positio | ns Current # | | Pro | posed # | ‡ 5 | | 9 |
| SPECIFIC EXPLANATION: Amendments to the current Police De A. Add eight (8) Lieutenant positio | ns Current # of Positions 190 | Chang | Pro | posed # | ‡ 5 | Cost | 9 |
| SPECIFIC EXPLANATION: Amendments to the current Police De A. Add eight (8) Lieutenant positio Classification Lieutenant | ns Current # of Positions 190 nefits. eeds to be increased a Midwest Division, whi Grime Reduction Unit, r of cases to investiga (ingwood Tactical Unit Command Center, on | Chang 8 as follo ich focu which p ative uni t; and | Pro e of Pro ws: uses on the pat promptly contacts; | posed # ositions 198 rol funct | # ion in the ins/with | <u>Cost</u> \$348,12 ne Galle esses in | ria area; an |
| SPECIFIC EXPLANATION: Amendments to the current Police De A. Add eight (8) Lieutenant position Classification Lieutenant Cost figures above includes fringe beil The number of Lieutenant positions mill • Four (4) positions will staff the • One (1) position will staff the C • one (1) position will staff the K • Two (2) positions will staff the monitor activities in the Souths | ns Current # of Positions 190 nefits. eeds to be increased a Midwest Division, whi Grime Reduction Unit, r of cases to investiga (ingwood Tactical Unit Command Center, on | Chang 8 as follor ich focu which p ative uni t; and he to mo | Pro e of P ws: uses on the pat promptly contact ts; onitor activities | posed # ositions 198 rol funct cts citize | # ion in th ns/with orthside | Cost \$348,12 he Galle esses in e and on | ria area; ⊨an |

| Date February 6, 2008 | Subject: Amendments to the Police Classified Personnel Ordina | Department ince | Originator's Initials | Page |
|---|---|---|--|---|
| B. Add six (6) Se | rgeant positions | | | |
| OI 18 0 | Current # | | Proposed # | FY08 |
| Classification | of Positions | Change | of Positions | Cost |
| Charles a such | 946 | 6 | 952 | \$230,654 |
| Sergeant Cost figures above | e includes fringe benefits. | · | | φ200,004 |
| Cost figures above The number of Se • Five (5) position • One (1) | e includes fringe benefits. geant positions needs to be increat positions will staff the 24/7 Crime is will guide and monitor the day-to position will staff the Kingwood Ta lice Officer positions and add 10 | Center, which is cu -day activities of th ctical Unit. | urrently forming. Thes ne civilian and classifie | e supervisory |
| Cost figures above The number of Se • Five (5) position • One (1) | geant positions needs to be increat positions will staff the 24/7 Crime is will guide and monitor the day-to position will staff the Kingwood Ta | Center, which is cu -day activities of th ctical Unit. | urrently forming. Thes ne civilian and classifie | e supervisory |
| Cost figures above The number of Se • Five (5) position • One (1) | geant positions needs to be increat positions will staff the 24/7 Crime is will guide and monitor the day-to position will staff the Kingwood Ta lice Officer positions and add 10 | Center, which is cu -day activities of th ctical Unit. | urrently forming. Thes ne civilian and classifie officer positions | e supervisory d analysts; and |
| Cost figures above The number of Se Five (5) position One (1) C. Delete 100 Po | rgeant positions needs to be increat positions will staff the 24/7 Crime is will guide and monitor the day-to position will staff the Kingwood Ta lice Officer positions and add 10 Current # | Center, which is cu -day activities of th ctical Unit. 0 Senior Police C | urrently forming. Thes ne civilian and classifie Officer positions Proposed # | e supervisory d analysts; and FY08 |

The reclassifications to Senior Police Officer are mandated by the Meet and Confer agreement. These changes are reflective of the age and seniority of the department.

D. Increase the maximum number of Bomb Squad Technicians

| | Current | | Proposed | FY08 | |
|----------------|-----------|--------|-----------|---------|--|
| Assignment Pay | Maximum # | Change | Maximum # | Cost | |
| Bomb Squad | 8 | 8 | 16 | \$6,837 | |

Cost figures above do not include fringe benefits.

It is recommended to increase the maximum number of employees that can be assigned to the Bomb Squad from eight (8) to sixteen (16). These employees are eligible to regularly receive an assignment pay of \$150/month. This will allow greater flexibility in responding to larger or multiple scene incidents.

E. Extend SWAT Pay to Responders

FY 08 Cost

\$18,080

Cost figures above do not include fringe benefits.

It is recommended to extend the SWAT assignment pay to responders, who are officers with specialized training to respond to SWAT and high-risk warrant calls. These officers are not regularly assigned to the SWAT Team, whose officers regularly receive a SWAT assignment pay. Rather, they have volunteered to respond to tactical calls requiring their specialized skills on an as needed basis. These officers will receive \$69.23 biweekly for any pay period that they responded to SWAT calls. This will allow the Police Department greater flexibility in responding to tactical calls, which often require additional personnel.

| | To: Mayor via City Secretar | ry REQUEST FOR CO | UNCIL A | CTION | | R |
|----|--|---|---|--|--|--|
| | SUBJECT: Ordinance authori out of the Reimbursement of Ed approving the Purchase and S Houston and Louis Macey, Trus purchase price and related er downtown blocks for municipal and sale of Jackson Street from approving the sale of the City's one-half of such street (Parcels OWNERS: Louis Macey, Tru Macey Family Properties, Ltd., Properties, Inc., a Texas corpor 204 and 219 - Parcels QY7- Properties II, Ltd., a Texas limite a Texas corporation, its sole gene - Parcels QY7-017 and QY7-01 nominee or assigns (Part of Bloc | zing the appropriation of \$15,942,042 quipment/Projects Fund (Fund 1850), sale Agreement between the City of stee, et al.; authorizing payment of the xpenses for the acquisition of five purposes; authorizing the abandonment Capitol Avenue to Rusk Avenue, and s real property interest under the east SY8-078 and SY8-074). ustee (Block 203 -Parcel QY7-015); , a Texas limited partnership, Macey ation, its sole general partner (Blocks 016 and QY7-019); Macey Family ed partnership, Macey Properties, Inc., eral partner (Block 205 and Part of 218 8A); and Louis Macey, Trustee, or his | UNCIL A Catego # 7 | | Page 1 of <u>3</u> | Agenda Item # |
| ŀ | WBS K-002008-0002-2-01 | | Origin | -4' D-4- | | |
| | FROM: (Department or other | point of origin): | - | ation Date | 08 | Agenda Date |
| ŀ | Department of Public Works | | | · / | | |
| | DIRECTOR'S SIGNATURE: | | I Counci | l District a | affected: | |
| 14 | muliom torr | r | Key Ma | ap 493R | | |
| | Michael S. Marcotte, P.E., DEE | | | | | |
| | For additional information co | ntact: | | nd identifi l Action: | cation of prior | authorizing |
| | Andrew F. Icken, Deputy Direct | tor Phone: (713) 837-0510 | Counci | A ACTION. | | |
| | Planning and Development Serv | | L | | | |
| | of Equipment/Projects Fund (Fu Macey, Trustee, et al.; authorizin for municipal purposes; and auth | Imary) ncil approve an ordinance authorizing th and 1850), approving the Purchase and ag payment of the purchase price and rela horizing the abandonment and sale of Ja real property interest under the east one | Sale Agree ated expensions of the second sec | ement betw ses for the a set from Ca | veen the City of acquisition of financial depicts of the second s | Houston and Louis we downtown blocks Rusk Avenue, and |
| ſ | Amount and \$15,942,0 | | | | F & A Budg | get: |
| | Source of Funding: Reimburse | ement of Equipment/Projects Fund (Fur | nd 1850) | | | |
| | SPECIFIC EXPLANATION: The City of Houston, continuing its program to provide for the future needs of a growing community, is acquiring property for municipal purposes in the downtown area. The proposed ordinance authorizes the purchase of five blocks in downtown Houston, comprised of Blocks 203, 204, 205, 218, and 219, South Side of Buffalo Bayou (S.S.B.B.) in Houston, Harris County, Texas for the acquisition of five downtown blocks for municipal purposes. In addition, the City will abandon Jackson Street between Capitol Avenue and Rusk Avenue to the abutting owners of Block 100, Macey Family Properties II, Ltd. | | | | | n downtown Iston, Harris Il abandon Jackson erties II, Ltd. |
| | | DEATINEN AUGUAN | | CUIC | с #20GCT019 | 4 |
| | | REQUIRED AUTHORI | ZATION | | | |
| | F&A Director: | Other Authorization: | | Andrew F | thorization: | Director nt Services Division |

| Date | SUBJECT: PROPERTY: Ordinance authorizing the appropriation of | Originator's | Page |
|------|---|--------------|----------------------|
| | \$15,942,042 out of the Reimbursement of Equipment/Projects Fund (Fund | Initials | <u>2</u> of <u>3</u> |
| | 1850), approving the Purchase and Sale Agreement between the City of | | |
| | Houston and Louis Macey, Trustee, et al.; authorizing payment of the | | |
| | purchase price and related expenses for the acquisition of five downtown | | |
| | blocks for municipal purposes; and authorizing the abandonment and sale of | | |
| | Jackson Street from Capitol Avenue to Rusk Avenue, and approving the sale | | |
| | of the City's real property interest under the east one-half of such street | | |
| | (Parcels SY8-078 and SY8-074). | | |
| | OWNERS: Louis Macey, Trustee (Block 203 -Parcel QY7-015); Macey | | |
| | Family Properties, Ltd., a Texas limited partnership, Macey Properties, Inc., a | | |
| | Texas corporation, its sole general partner (Blocks 204 and 219 - Parcels | | |
| | QY7-016 and QY7-019); Macey Family Properties II, Ltd., a Texas limited | | |
| | partnership, Macey Properties, Inc., a Texas corporation, its sole general | | |
| | partner (Block 205 and Part of Block 218 - Parcels QY7-017 and QY7- | | |
| | 018A); and Louis Macey, Trustee, or his nominee or assigns (Part of Block | | |
| | 218 - Parcel QY7-018B). | | |
| | WBS K-002008-0002-2-01 | | |

[Macey Properties, Inc. (Louis Macey, President) General Partner] and LAM Block 100, Ltd. [II LAM Ship Channel LLC, (Louis A. Macey, Manager) General Partner] and sell the City's real property interest under the east one-half of such street (Parcels SY8-078 and SY8-074) to the abutting owners of Block 100.

The Department of Public Works and Engineering negotiated with the Sellers to purchase five downtown blocks in Houston, Harris County, Texas (Blocks 203, 204, 205, 218 and 219, S.S.B.B. - Parcels QY7-015 thru QY7-019) for \$15,442,042 (approximately \$49.25 per square foot). The City determined the total fair market value of the blocks to be \$50-55 per square foot, based on appraisals by Michael Urban, MAI, SRA. The purchase price plus closing costs and related expenses will be paid from funds appropriated out of the Reimbursement of Equipment/Projects Fund (Fund 1850). The City is examining long-term funding options for the acquisitions, including but not limited to reimbursement from TIRZ #15 (East Downtown Zone). The East Downtown Zone was expanded by City Council in December 2007 in anticipation of this possibility.

The ordinance also authorizes the abandonment and sale of Jackson Street, from Capitol Avenue to Rusk Avenue. The abutting property owners, Macey Family Properties II, Ltd. [Macey Properties, Inc. (Louis Macey, President) General Partner] and LAM Block 100, Ltd. [II LAM Ship Channel LLC, (Louis A. Macey, Manager) General Partner] will acquire (a) the City's right-ofway interest in the west one-half of Jackson Street, Parcel SY8-073 and SY8-077, and (b) the City's real property interest under the east one-half of Jackson Street that abuts City-owned property, Parcel SY8-074 and SY8-078. The purchase price of Parcels SY8-073, SY8-074, SY8-077, and SY8-078 will be the fair market value as determined by appraisal obtained by the Director of the Public Works and Engineering Department or his designee. The proceeds from the abandonment and sale of Jackson Street will be used to reduce the purchase price of the acquisition of the five downtown blocks, [(Block 203 - Parcel QY7-015), (Block 204 - Parcel QY7-016), (Block 219 - Parcel QY7-019), (Block 205 - Parcel QY7-017), (part of Block 218 - Parcel QY7-018A), (part of Block 218 – Parcel QY7-018B)]. The abutting property owners plan to assemble the property being abandoned and sold into their abutting property to create a contiguous site for development. The abandonment of Jackson Street will be effective at the time the Sellers of the five blocks convey the five downtown blocks to the City and complete all requirements established by the Public Works and Engineering Department associated with the abandonment and any set forth in the Purchase and Sale Agreement. If at the time the Sellers of the five blocks convey the blocks to the City there are outstanding requirements to be completed, funds as determined by the Public Works and Engineering Department will be escrowed to cover the cost of completing those requirements.

The cost of the purchase is as follows:

| LAND: | |
|---|--------------|
| Parcels QY7-015, QY7-016, QY7-017, QY7-018A, QY7-018B, QY7-019 (Fee)\$1 | 5,442,042.00 |
| Estimated demolition costs\$ | 400,000.00 |
| Estimated closing costs | 100,000.00 |
| TOTAL CONSIDERATION, DEMOLITION COSTS, AND CLOSING COSTS\$1 | |

| Date | SUBJECT: PROPERTY: Ordinance authorizing the appropriation of | Originator's | Page |
|------|---|--------------|---------------|
| | \$15,942,042 out of the Reimbursement of Equipment/Projects Fund (Fund | Initials | <u>3 of 3</u> |
| | 1850), approving the Purchase and Sale Agreement between the City of | | |
| | Houston and Louis Macey, Trustee, et al.; authorizing payment of the | | |
| | purchase price and related expenses for the acquisition of five downtown | | |
| | blocks for municipal purposes; and authorizing the abandonment and sale of | | |
| | Jackson Street from Capitol Avenue to Rusk Avenue, and approving the sale | | |
| | of the City's real property interest under the east one-half of such street | | |
| | (Parcels SY8-073 and SY8-074). | | |
| | OWNERS: Louis Macey, Trustee (Block 203 -Parcel QY7-015); Macey | | |
| | Family Properties, Ltd., a Texas limited partnership, Macey Properties, Inc., a | | |
| | Texas corporation, its sole general partner (Blocks 204 and 219 - Parcels | | |
| | QY7-016 and QY7-019); Macey Family Properties II, Ltd., a Texas limited | | |
| | partnership, Macey Properties, Inc., a Texas corporation, its sole general | | |
| | partner (Block 205 and Part of Block 218 - Parcels QY7-017 and QY7- | | |
| | 018A); and Louis Macey, Trustee, or his nominee or assigns (Part of Block | | |
| | 218 - Parcel QY7-018B). | | |
| | WBS K-002008-0002-2-01 | | |

Therefore, it is recommended that an Ordinance be approved authorizing the appropriation of \$15,942,042.00 out of the Reimbursement of Equipment/Projects Fund (Fund 1850); approving the Purchase and Sale Agreement between the City of Houston and Louis Macey, Trustee, et al.; authorizing payment of the purchase price and related expenses for the acquisition of the five downtown blocks for municipal purposes; and authorizing the abandonment and sale of Jackson Street from Capitol Avenue to Rusk Avenue, and approving the sale of the City's real property interest under the east one-half of such street (Parcels SY8-078 and SY8-074). The parcels are as follows: Parcel QY7-015 being all of Block 203; Parcel QY7-016 being all of Block 204; Parcel QY7-017 being all of Block 205; Parcels QY7-018A and B, being all of Block 218; and Parcel QY7-019, being all of Block 219, all blocks being within the South Side of Buffalo Bayou, in Houston, Harris County, Texas.

| Lead | CITY OF HOUSTON | J | Interoffice |
|------|---|----------|-------------------------------------|
| | Office of the Mayo | | Correspondence |
| To: | City Council Members City Controller | From: | Bill White, Mayor |
| | | Date: | February 19, 2008 |
| cc: | Andy Icken, Deputy Director of Public Works Bob Christy, Director of Real Estate Michelle Mitchell, Director of Finance and Administration Arturo Michel, Legal Department Michael Moore, Chief of Staff Marty Stein, Director Agenda Briefing | Subject: | Six Square Block Site East of IH-59 |

This memo is intended to answer questions concerning the purchase of six square blocks to the east of IH-59.

How did this land transaction get started?

Activities resulting in this transaction began for two reasons. First, on the advice of the City's real estate experts, we began looking at centrally-located land available for lower prices than in the Central Business District, so the City could have options to expand services for a growing population. This was considered prudent because of favorable land availability and pricing and the goal of thinking ahead for real estate needs after we sold scattered surplus properties. Second, for over a year the City has attempted to retain in the City of Houston our soccer team, the Houston Dynamo, and a number of potential sites were considered by both the Dynamo and the City of Houston as part of this effort. We wanted to avoid the negative economic impact of a loss of the team. In addition, there have been long-time public goals of economic development in this area, which was the basis for the East Downtown TIRZ.

Has there been some agreement with the Dynamo to locate on this site?

No. The Dynamo have been consulted in connection with its site selection process, which has been extensive and thorough. So have other potential users, such as TSU. There have been many criteria which would make the East Downtown site suitable for a sports venue or other economic development activities. Those advantages include proximity to a major employment center; proximity to the expanded rail service; availability of parking; and a central location in relation to residential population centers.

However, the City has asked that the Dynamo both take responsibility for the cost of construction of the stadium and donate the stadium to the public. The Dynamo have not yet agreed to that.

Since there is no agreement with the Dynamo, why purchase the site now?

We believe that the citizens of Houston would benefit from the control of a contiguous six-block 12 acre tract. The East Downtown TIRZ was created to promote jobs and economic development in an area immediately to the east of IH-59. Redevelopment of this area requires a major catalyst, such as Discovery Green has been for the area inside IH-59 immediately to the west. Even without a Dynamo stadium, we believe there would be significant development interest, in an open and competitive process, in redeveloping this twelve-acre tract. That activity, or a soccer stadium, should increase the values of adjacent properties, allowing the TIRZ to finance the land acquisition.

Where does the public money "come from?"

The land would be acquired with commercial paper or any other appropriate short-term financing. Ultimately the land will be purchased by the TIRZ or a private entity.

As a matter of financial discipline, during this Administration we monitor whether the proceeds from the <u>sale</u> of property exceed the proceeds from the purchase of buildings and surplus property, and so far they have. As of last month, when I prepared a memo on the sale and acquisition of real property, we had sold some \$37 million in real estate. I know of at least two parcels that should sell in the next twelve months for in excess of \$20 million, and I believe that there are other transactions pending. In fact, I believe there are about 15-20 smaller parcels scheduled for sale at various prices, not included in this total.

The amounts received from the sale of real property are accounted for in the debt service model, in a separate line inserted when the City of Houston began actively managing its real estate assets several years ago. Land acquisition can be thought of as an offsetting debit. The sale of real property has not been and should not be used to support operating expenses.

Sometime after the purchase of the property, the short-term financing could be taken out by either the TIRZ or, in the absence of some public/private partnership, it might be taken out by the competitive sale of this property as part of an economic redevelopment of the area.

The economic redevelopment activity undertaken by this TIRZ is consistent with the policies for which this and several other TIRZs were enacted. There will be no cancellation of CIP projects or diversion of funds from core City services in order to finance this transaction.

Has this project been handled with much confidentiality?

Absolutely. It has been critical to obtaining a good and fair value that the City both maintain multiple options, including the option not to purchase any land, and avoid competitive speculation, which would likely drive up the cost for the City to purchase. This particular transaction, and all the alternatives considered, required consideration of many, many potential sites and has been complicated. For this reason, there could be no confidence in <u>any</u> transaction until the documents to be presented to Council are executed.

Put another way, without a good price and public accessibility in parking, the City would have walked away from this transaction or any other transaction accomplishing these purposes at any time. For this reason, until final terms are agreed to, there was little to report, except for the information contained in the attached memorandum I sent to you dated January 7,2008.



CITY OF HOUSTON

Office of the Mayor

Interoffice

Correspondence

| To: | City Council Members City Controller | From: | Bill White, Mayor |
|-----|--|-------------------|--|
| cc: | Andy Icken, Deputy Director of Public Works Joe Turner, Director of Parks and Recreation Bob Christy, Director of Real Estate Michael Moore, Chief of Staff Pat Trahan, Press Secretary Frank Michel, Director of Communications Marty Stein, Agenda Director Michelle Mitchell, Assistant Director of Finance & Administration | Date: Subject: | January 7, 2008 Acquisition and Disposition of Real Estate |

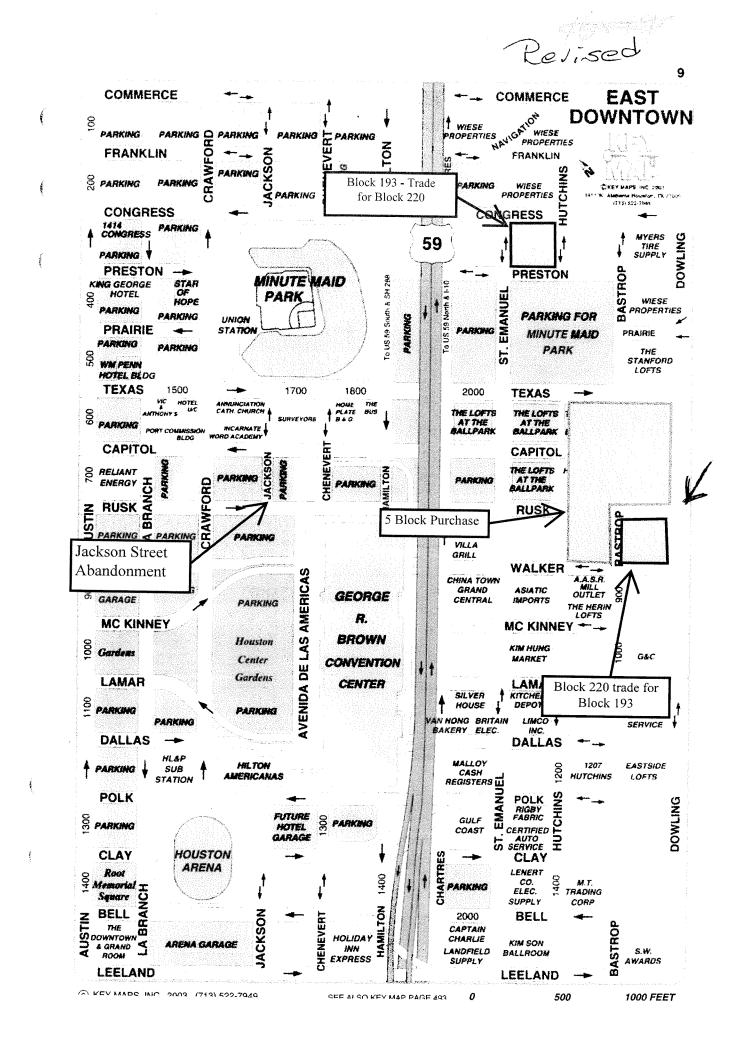
The City of Houston for the last several years has been actively managing its real estate to avoid the waste of surplus real estate in locations not needed to provide public services, while identifying land that we need to meet the needs of a growing community. In the last several years we have sold approximately \$37 million of real estate with \$7.3 million in sales pending.

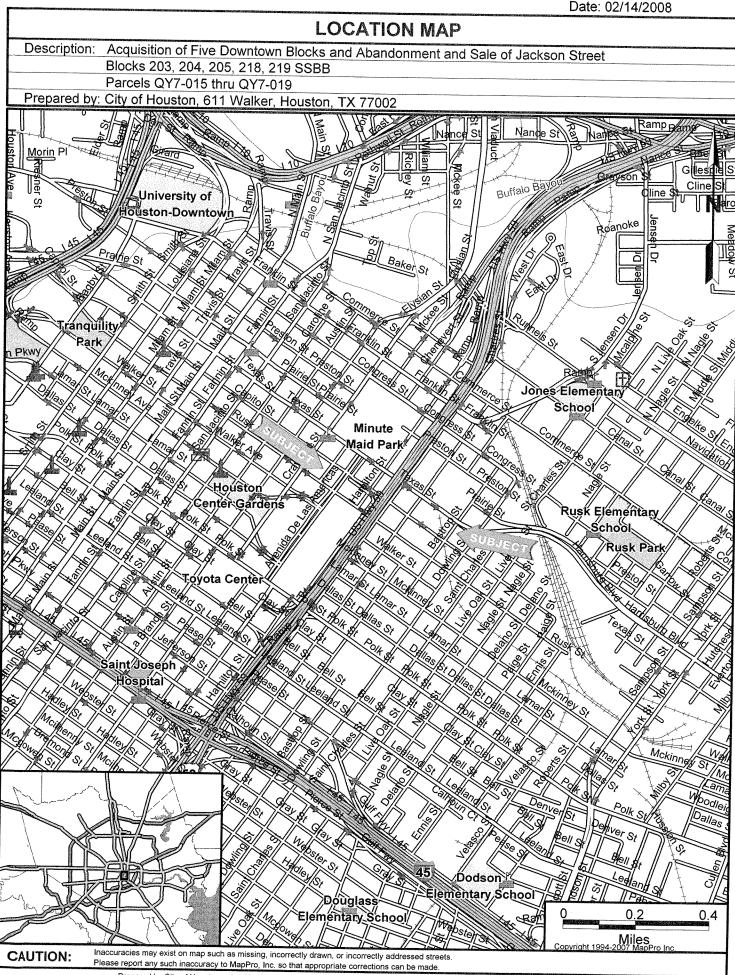
At the same time, we have purchased real estate for a variety of purposes, including the park which is to become Discovery Green, other park space, new city buildings and facilities such as the police station for District 18, the downtown fire station, etc.

The City of Houston has signed or is in the process of signing letters of intent allowing due diligence and the completion of final contract documents, subject to various terms, including Council approval, for two sites along Texas 288 and one site to the east of the Central Business District. The sites along Texas 288 would be suitable for a regional amateur sports facility; a state- and federally-funded veterans' facility; and perhaps other public purposes, with any surplus sold to defray the cost of acquisition.

The site to the east side of downtown could be suitable for the location or relocation of public facilities; a location of a professional soccer stadium; or other development of the entire parcel, should a public purpose not require the site.

We have begun to get some media inquiries concerning the letter of intent for the site to the east side of downtown and progress on reaching some agreement to find a permanent home for the Houston Dynamos. In short, there has been some progress in securing a suitable site, but a fair amount of work would need to be done with other governmental entities and the ownership of the Dynamos before we could be confident that a new soccer stadium constructed with private funds will be available in Houston.





| 10: Mayor Via City Secretary REQUEST FOR COL | JNCIL ACTION | | |
|--|---------------------------|-----------------|-----------------------|
| SUBJECT: Ordinance authorizing the conveyance of Block 193, | Category | Page | Agenda Item |
| South Side of Buffalo Bayou (Parcel SY8-071), owned by the City of | #7 | 1 of <u>2</u> | # |
| Houston, in exchange for \$250,000 and the acquisition of Block 220, | | | |
| South Side of Buffalo Bayou (Parcel QY7-020) owned by 800 | | | |
| Dowling, LP, a Texas limited partnership, Houston SPFP, LLC, its sole | | | |
| general partner; authorizing payment of related expenses for the | | | |
| acquisition of downtown Block 220, South Side of Buffalo Bayou for | | ÷ | |
| municipal purposes; and authorizing the lease-back of Block 193 from | | | |
| 800 Dowling, LP. and payments of rent due under the lease terms. | | | |
| OWNER: 800 Dowling, LP, a Texas limited partnership; Houston | | | |
| SPFP, LLC, its sole general partner; Thomas H. Schwartz, Manager. | | | 150 |
| WBS K-002008-0003-2-02 | | | 1311 |
| FROM: (Department or other point of origin): | Origination Date: | • | Agenda Date |
| | 21005 | ٤. | FEB 2 7 2008 |
| Department of Public Works and Engineering | 2.16-08 |) | 90 1 |
| DIRECTOR'S SIGNATURE: | Council District a | ffected: | |
| Mululs Mit 20508 | Ι | | |
| 011111111111111111111111111111111111111 | Key Map 493R | | |
| Michael S. Marcotte, P.E., DEE, Director | | | |
| For additional information contact: | Date and identific | ation of prior | • authorizing |
| | Council Action: | | |
| Andrew F. Icken, Deputy Director Phone: (713) 837-0510 | * | | |
| Planning and Development Services Division | | | |
| <u>RECOMMENDATION</u> : (Summary) | | | |
| It is recommended that City Council approve an ordinance authorizing the | e conveyance of Blocl | k 193, South Si | de of Buffalo Bayou |
| (Parcel SY8-071), owned by the City of Houston, in exchange for \$25 | | | |
| Buffalo Bayou (Parcel QY7-020) owned by 800 Dowling, LP, a Texas li | | | |
| partner; authorizing payment of related expenses for the acquisition of c | | | |
| municipal purposes; and authorizing the lease-back of Block 193 from 80 | 0 Dowling, LP. and p | ayments of ren | t due under the lease |
| terms. | | | |
| Amount and \$150,000 | | F & A Budg | get: |
| Source of Funding: Water and Sewer System Operating Fund (Fund 8 | 300) | | |
| | PR 2/15/08 | | |
| SPECIFIC EXPLANATION: | | | |
| The City of Houston, continuing its program to provide for the future ne | eds of a growing com | munity, is acq | uiring property for |
| municipal purposes in the downtown area. The proposed ordinance auth block in downtown Houston, bounded by Bastron, Walker, Dowling and | | | |
| - DIUCK IN DOWNIOWN HOUSION, DOUNDED BY BASTRON Walker. Dowling and | KUSK Streets and Ioc | ated in Rlock | 770 South Side of |

, bounded by Bastrop, Walker, Dowling and Rusk Streets and located in Block 220, South Side of Buffalo Bayou, Houston, Harris County, Texas in exchange for the conveyance of City-owned property located at 319 St. Emanuel, Block 193, South Side of Buffalo Bayou, Houston, Harris County, Texas.

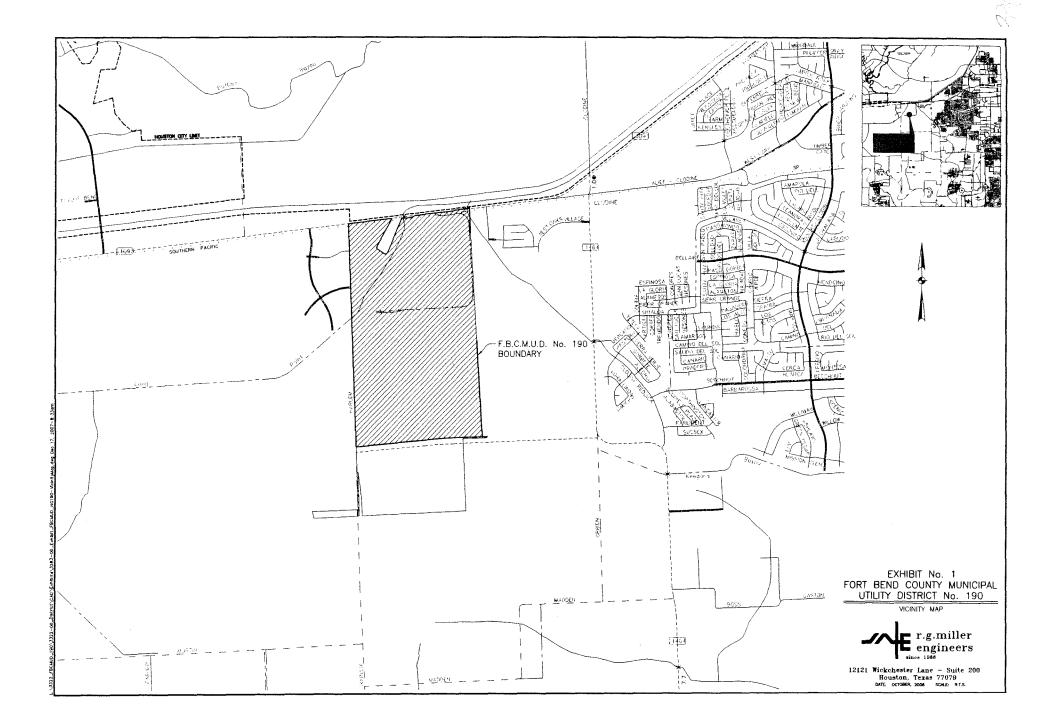
The Department of Public Works and Engineering negotiated with the Seller to acquire Block 220, South Side of Buffalo Bayou, (Parcel QY7-020), with land and improvements valued at \$2,533,000.00 (approximately \$45 per square foot) plus a cash payment of \$250,000 in exchange for the conveyance of City-owned property located at 319 St. Emanuel, Block 193, South Side of Buffalo Bayou, with land and improvements valued at \$3,525,000 (approximately \$45 per square foot). These values were based on appraisals prepared by Michael Urban, MAI, SRA. As part of the transaction, the City will lease back the property located at 319 St. Emanuel for a base period of five years with three one-year renewal options in an amount not to exceed \$1,600,000.

CUIC #20GCT020 REQUIRED AUTHORIZATION F&A Director: Other Authorization: **Other Authorization:** Andrew F. Icken, Deputy Director Planning and Development Services Division

| Date | 193, South Sid Houston, in ex Side of Buffa Texas limited authorizing pa Block 220, So and authorizing payments of re OWNER: 80 | ROPERTY: Ordinance authorizing the conveyance of B de of Buffalo Bayou (Parcel SY8-071), owned by the Cit achange for \$250,000 and the acquisition of Block 220, So lo Bayou (Parcel QY7-020) owned by 800 Dowling, L partnership, Houston SPFP, LLC, its sole general part ayment of related expenses for the acquisition of downto uth Side of Buffalo Bayou (S.S.B.B.) for municipal purpo ng the lease-back of Block 193 from 800 Dowling, LP. ent due under the lease terms. 0 Dowling, LP, a Texas limited partnership; Houston SP general partner, Thomas H. Schwartz, Manager. 08-0003-2-02 | y of Initials outh P, a ner; own ses; and | Page <u>2</u> of <u>2</u> |
|--|---|--|--|---|
| which allows zone and the r currently loca Plan to incorp | sales of such propert municipality desires o ited within the TIRZ porate the redevelopr | | operty is located within y the reinvestment zon vill adopt an amendme | a reinvestment e. Block 193 is nt to its Project |
| (Fund 8300). from Fund 83 | Estimated rental am | nses and lease-back payments will be paid from the Wate ount through the remainder of FY08 is \$50,000. Subseque | er and Sewer System (ent annual lease payme | Derating Fund nts will be paid |
| The basis of t | his exchange is as fo | llows: | | |
| Purchase Pric | e: | Title to Block 220 plus a payment by Seller to the exchanged for the City's title to Block 193, SSBB | City of \$250,000 will | be |
| Lease-Back R | ental Rates: | Years 1-5:\$175,000 perYear 6:\$225,000 perYears 7 and 8:\$250,000 perAll rental rates are to be on a "triple net" lease baswill be paid by the City to the extent required by la | year year is, (and ad valorem tax | zes |
| | | Seller shall lease Block 193 (including the improve for an initial term of 5 years; City shall have the rig extend the initial term of the lease-back for an addi and Year 8), upon giving Seller not less than 6 mon the exercise of such right and option before the exp of the term. | tional 3 years (Year 6) nths advance written n | v and Year 7, otice of |
| CITY'S REN | ΓAL PAYMENTS F | ES/CLOSING COSTS\$ Y08 <u>\$</u> TURES FY08\$ | 50,000.00 | |
| Bayou, Housto acquisition of I LP, a Texas lin acquisition of o | on, Harris County, 7 Block 220, South Sid mited partnership, H downtown Block 220 | an Ordinance be approved authorizing the conveyance of Texas (Parcel SY8-071), owned by the City of Houston, le of Buffalo Bayou, Houston, Harris County, Texas (Parce Touston SPFP, LLC, its sole general partner; authorizing 0, on the South Side of Buffalo Bayou, in Houston, Harris Dowling, LP. and payments of rent due under the lease | in exchange for \$25 I QY7-020) owned by payment of related ex County, Texas: and a | 0,000 and the 800 Dowling, penses for the uthorizing the |
| MSM:NPC:gct cc: Marty Steir | | | | |

| TO: Mayor via City Secretary REQUEST FOR CO SUBJECT: Petition for the City's consent to the creation of land as Fort Bend County Municipal Utility District No. 190 (Ko L,M) | 794.4 acres of | Category # | Page 1 of <u>1</u> | Agenda Item # |
|---|---|---|--|---|
| FROM (Department or other point of origin): | Origir | nation Date | Agenda | Date |
| | - | - 14-08 | | FEB 2 7 20 |
| Department of Public Works and Engineering | | | | TED A I LUI |
| DIRECTOR'S SIGNATURE | Coun | cil District affe | | |
| Michael S. Marcotte, P.E., DEE, Director | | | - | - |
| For additional information contact: | | Date and identification of prior aut Council action: | | r authorizing |
| Jun Chang, P.E. dc | Coun | cil action: | | |
| Senior Assistant Director Phone: (713) 837 | -0433 | | | |
| RECOMMENDATION: (Summary) | | | | |
| The petition for the creation of 794.4 acres of land as Fort Ber | nd County Munic | ipal Utility Distr | ict No. 190 | be approved. |
| Amount of Funding: | | | F&AE | Budget: |
| NONE REQUIRED | | | | - |
| | 10 | | | • |
| SOURCE OF FUNDING: [] General Fund [|] Grant Fund | [] Enter | rprise Fund | 1 |
| [] Other (Specify) | | | | |
| SPECIFIC EXPLANATION: The owners of 794.4 acres of land, located in the city Houston for consent to create a district | 's extraterritoria | jurisdiction, h | ave petitior | ned the City of |
| | ne application w yance, and other rd, West Park To vill be served by perated by the di Keegans Bayou v executing the ater conveyance, by the City of Ho | ith respect to public services off Way, Long P the Fort Bend strict. The nea which flows in Petition for Q wastewater co uston prior to th | wastewater s. d County M rest major d to Brays Ba Consent, th pllection, ar heir constru | collection and a, and FM 1464. Unicipal Utility rainage facility you and finally e district has ad storm water |
| The owners of 794.4 acres of land, located in the city Houston for consent to create a district. The Utility District Review Committee has evaluated th treatment, potable water distribution, storm water conver The district is located in the vicinity of Bellaire Bouleva The district will consist of 794.4 acres. The district w District No. 190 treatment plant that will be owned and op for Fort Bend County Municipal Utility District No. 190 is into the Houston Ship Channel. Potable water will be provided by the district. By acknowledged that all plans for the construction of wa collection systems within the district must be approved l | ne application w yance, and other rd, West Park To vill be served by perated by the di Keegans Bayou r executing the ater conveyance, by the City of Ho the subject petition | ith respect to public services of Way, Long P the Fort Bend strict. The nea which flows in Petition for C wastewater co uston prior to the on be approved | wastewater s. d County M rest major d to Brays Ba Consent, th pllection, ar heir constru | collection and a, and FM 1464. Unicipal Utility rainage facility you and finally e district has ad storm water |
| The owners of 794.4 acres of land, located in the city Houston for consent to create a district. The Utility District Review Committee has evaluated the treatment, potable water distribution, storm water conver- The district is located in the vicinity of Bellaire Bouleva The district will consist of 794.4 acres. The district will bistrict No. 190 treatment plant that will be owned and of for Fort Bend County Municipal Utility District No. 190 is into the Houston Ship Channel. Potable water will be provided by the district. By acknowledged that all plans for the construction of wa collection systems within the district must be approved I The Utility District Review Committee recommends that the Attachments cc: Marty Stein Marlene Gafrick Jeff Taylor Dan Kre | ne application w yance, and other rd, West Park To vill be served by perated by the di Keegans Bayou r executing the ater conveyance, by the City of Ho the subject petition | ith respect to public services of Way, Long P the Fort Bend strict. The nea which flows in Petition for C wastewater co uston prior to the on be approved | wastewater s. d County M rest major d to Brays Ba Consent, th pllection, ar heir constru | collection and a, and FM 1464. Unicipal Utility rainage facility you and finally e district has ad storm water |
| The owners of 794.4 acres of land, located in the city Houston for consent to create a district. The Utility District Review Committee has evaluated the treatment, potable water distribution, storm water convert The district is located in the vicinity of Bellaire Bouleva The district will consist of 794.4 acres. The district we District No. 190 treatment plant that will be owned and op for Fort Bend County Municipal Utility District No. 190 is into the Houston Ship Channel. Potable water will be provided by the district. By acknowledged that all plans for the construction of wa collection systems within the district must be approved I The Utility District Review Committee recommends that the Attachments cc: Marty Stein Marlene Gafrick Jeff Taylor Dan Kre Jack Sakolosky Bill Zrioka Waynette Chan Debo | ne application w yance, and other rd, West Park To vill be served by perated by the di Keegans Bayou r executing the ater conveyance, by the City of Ho the subject petition the subject petition ueger rah McAbee Ga | ith respect to public services of Way, Long P y the Fort Bend strict. The near which flows in Petition for Q wastewater co uston prior to the on be approved ry Norman 20JZC35 | wastewater s. oint Slough d County M rest major d to Brays Ba Consent, th ollection, ar heir constru | collection and a, and FM 1464. Unicipal Utility rainage facility you and finally e district has ad storm water iction. |
| The owners of 794.4 acres of land, located in the city Houston for consent to create a district. The Utility District Review Committee has evaluated th treatment, potable water distribution, storm water converted the district is located in the vicinity of Bellaire Bouleva The district will consist of 794.4 acres. The district will be owned and op for Fort Bend County Municipal Utility District No. 190 is into the Houston Ship Channel. Potable water will be provided by the district. By acknowledged that all plans for the construction of war collection systems within the district must be approved I The Utility District Review Committee recommends that the Attachments cc: Marty Stein Marlene Gafrick Jeff Taylor Dan Krey Jack Sakolosky Bill Zrioka Waynette Chan Debo | ne application w yance, and other rd, West Park To vill be served by perated by the di Keegans Bayou r executing the ater conveyance, by the City of Ho the subject petition the subject petition ueger rah McAbee Ga | ith respect to public services of Way, Long P y the Fort Bend strict. The near which flows in Petition for Q wastewater co uston prior to the on be approved ry Norman 20JZC35 | wastewater s. oint Slough d County M rest major d to Brays Ba Consent, th ollection, ar heir constru | collection and a, and FM 1464. Unicipal Utility rainage facility you and finally e district has ad storm water iction. |

A



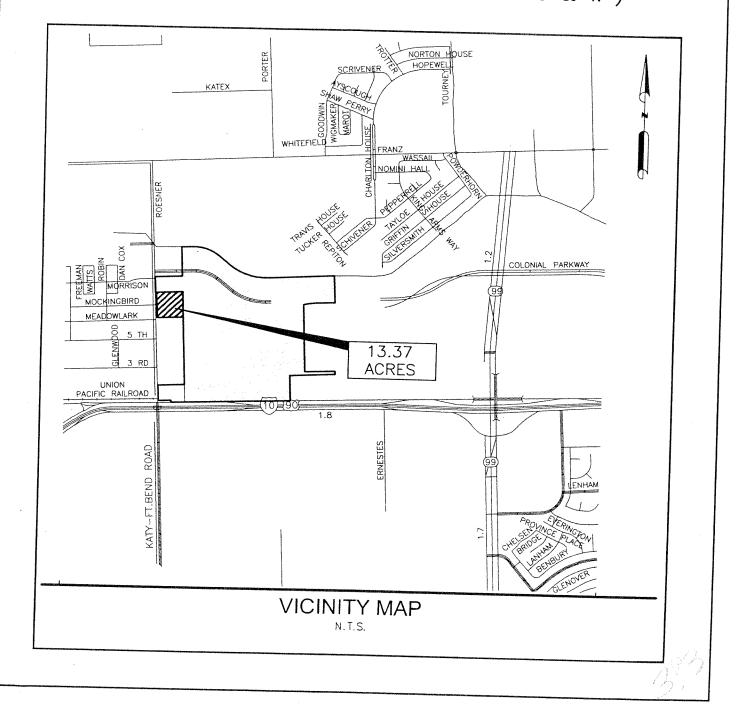
| CITY OF HOUSTON | s and Engineering | |
|--|---|---|
| Water District Consent Appl | | Till safet |
| Application Accepted as Complete (to be completed b | by PW&E) | |
| Application is hereby made for consent of the City o acres to Fort Bend County MUD No. 190 under the | provisions of <u>Chapter 5</u> | |
| Attorney: <u>Tim Austin-Allen Boone Humphries R</u> | obinson LLP | |
| Address: <u>3200 Southwest Freeway, Suite 2600, Houston, T</u> | <u>TX</u> Zip: <u>77027</u> | Phone: <u>713-860-6412</u> |
| Engineer: R.G. Miller Engineers, Inc. | | |
| Address: <u>12121 Wickchester Ln., Suite 200</u> | Zip: <u>77079</u> | Phone: <u>713-461-9600</u> |
| Owners: <u>Terravista Lakes, LLC</u> | | |
| Address: <u>1616 Voss, Suite 618, Houston, Texas</u> | Zip: <u>77057</u> | Phone: <u>713-978-5900</u> |
| (If more than one owner, attach additional p | page. List all owners of prope | erty within the District) |
| LO INSIDE CITY OUTSIDE CITY Survey Refer to District Boundary Map | OCATION NAME OF COUNTY (Abstract <u>Refer to D</u> | S) <u>Fort Bend</u> istrict Boundary Map |
| Geographic Location: List only major streets, bayous | s or creeks: | |
| North of: Bellaire Blvd. | East of: Long Point | Slough |
| South of: West Park Tollway | West of: <u>FM 1464</u> | |
| | | |
| Total Acreage of District: <u>794.4</u> | DISTRICT DATA Existing Plus Prope | osed Land |
| Development Breakdown (Percentage) for tract b | eing considered for an | nexation: |
| Single Family Residential 88 | Multi-Family Resid | ential A |
| Commercial <u>8</u> Industrial | Institutional | |
| Sewage generated by the District will be served by a | | Regional Plant |
| Sewage Treatment Plant Name: <u>FBCMUD 190 WW</u> | _ | |
| bewage freatment frank (Value, <u>FBCWIOD 190 W W</u> | | |
| NPDES/TPDES Permit No: WQ0014793001 | TCEQ Permit No: _ | |

| | | 100-000 |
|--|---|-----------------|
| CITY OF HOUSTO | Ν | |
| Department of Public Wo Water District Consent A | orks and Engineering | |
| Existing Capacity (MGD): 0 | Ultimate Capacity (MGD): 0.8 | |
| Size of treatment plant site: <u>155,509 / 3.57</u> square fe | et/acres. | |
| If the treatment plant is to serve the District only, ind | licate the permitted capacity of the plant: 0.8 | MGD. |
| If the treatment plant is to serve other Districts or pro- capacity of the plant. List all Districts served, or to be | | |
| (If more than two Districts – attach additional page): | | |
| Total permitted capacity: | MGD of (Regional Plant). | |
| Name of District: | MGD Capacity Allocation | |
| or property owner(s) | | |
| Name of District: | MGD Capacity Allocation | |
| Water Treatment Plant Name: FBCMUD 190 WP #1 | | |
| Water Treatment Plant Address: | | |
| Well Permit No: | | |
| Existing Capacity: | | |
| | Well(s): <u>0</u> | GPM |
| | Booster Pump(s): $\underline{0}$ | GPM |
| | Tank(s): 0 | MG |
| Ultimate Capacity: | Well(s): <u>1440</u> | GPM |
| | Booster Pump(s): <u>4800</u> | GPM |
| | Tank(s): 0.48 | MG |
| Size of Treatment Plant Site: <u>37,500 / 0.86</u> | squa | ure feet/acres. |
| Comments or Additional Information: | | |
| | | i |
| | | |
| Rev. 6/2006 | 2 | |

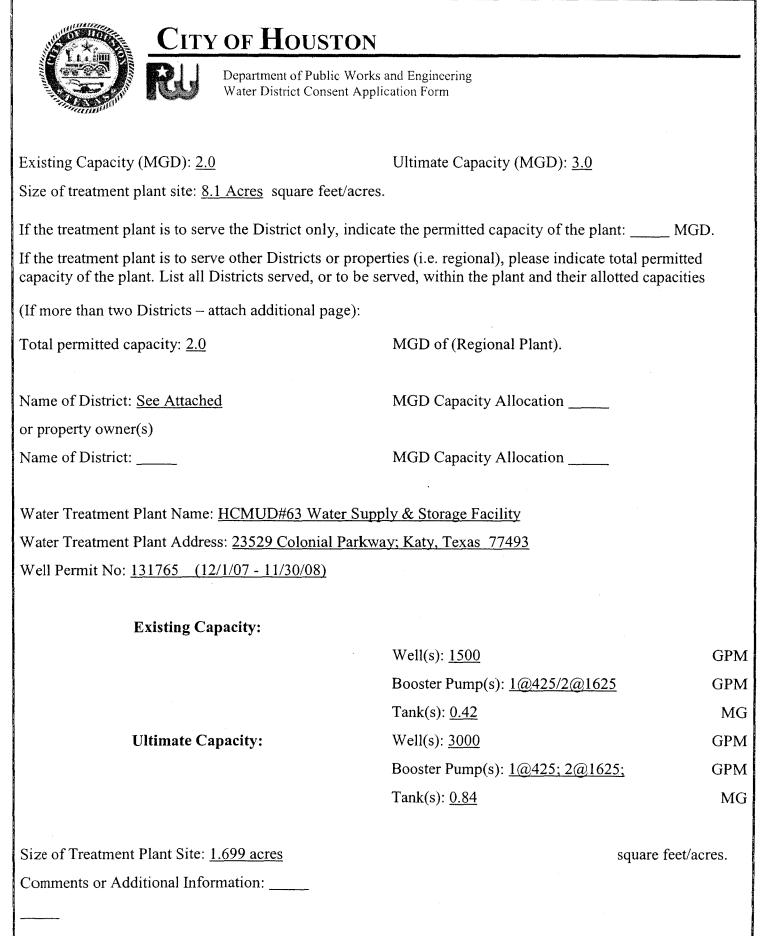
| V, Z & 445-S, W) | e City's consent to the addition of 13 Municipal Utility District No. 5 (Key M | .37 acres of Map No. 444- | Category # | Page 1 of <u>1</u> | Agenda Item # |
|---|---|--|--|---|---|
| FROM (Department or oth | her point of origin): | Origin | ation Date | Agenda | Date |
| Department of Public Works | s and Engineering | • • | 2-14-08 | 2000 B | B 2 7 2008 |
| DIRECTOR'S SIGNATUR | E | | cil District affe | | |
| amples me | 2408 | | "ЕТ | J'' | |
|) Michael S. Marcotte, P.E., D For additional informatio | n contact: | Date a | nd identificat | ion of prior | authorizing |
| | | | action: | | authonizing |
| Jun Chang, P.E. Je | | | | | |
| Senior Assistant Director RECOMMENDATION: (Set | | l | | | |
| | of 13.37 acres of land to West Harris | s County Muni | cipal Utility Dis | trict No. 5 be | approved. |
| Amount of Funding: | NONE DESURDER | | | F&AB | udget: |
| | NONE REQUIRED | | | | |
| SOURCE OF FUNDING: | [] General Fund [] | Grant Fund | [] Enter | prise Fund | |
| [] Other (Specify) | | ······ | · | | |
| SPECIFIC EXPLANATION | 1: | | | | |
| The Utility District Rev treatment, potable wate The district is located i The district desires to plant, Williamsburg Re | n the city's extraterritorial jurisdictio view Committee has evaluated the er distribution, storm water conveyar in the vicinity of Interstate 10, Katy-I add 13.37 acres, thus yielding a tot gional Sewage Authority Wastewate | application wi nce, and other Fort Bend Roa al of 315.08 ac er Treatment F | th respect to y public services d, Colonial Par res. The distri Plant. The othe | kway and Gi ct is served er districts s | and Parkway. by a regional served by this |
| plant are Hamis Court | | | 65 West Harri | s County Mu | |
| district Nos. 2 and 5, ar | y Municipal Utility District Nos. 61, 6 nd Westside Ventures. The nearest n Buffalo Bayou which flows into the H | najor drainage | facility for Wes | t Harris Cou | inicipal Utility inty Municipal |
| district Nos. 2 and 5, ar Utility District No. 5 is E Potable water is provid executing the Petition conveyance, wastewate | y Municipal Utility District Nos. 61, 6 nd Westside Ventures. The nearest n | najor drainage louston Ship C y District No. 6 owledged that | facility for Wes hannel. 3 Water Supply all plans for 1 | t Harris Cou and Storag | nty Municipal e Facility. By tion of water |
| district Nos. 2 and 5, ar Utility District No. 5 is E Potable water is provid executing the Petition conveyance, wastewate the City of Houston price | y Municipal Utility District Nos. 61, 6 nd Westside Ventures. The nearest n Buffalo Bayou which flows into the H led by Harris County Municipal Utility for Consent, the district has ackno er collection, and storm water collect | najor drainage louston Ship C y District No. 6 owledged that ction systems | facility for Wes hannel. 3 Water Supply all plans for f within the dist | t Harris Cou and Storag he construc rict must be | nty Municipal e Facility. By tion of water |
| district Nos. 2 and 5, ar Utility District No. 5 is E Potable water is provid executing the Petition conveyance, wastewate the City of Houston price | y Municipal Utility District Nos. 61, 6 nd Westside Ventures. The nearest n Buffalo Bayou which flows into the H led by Harris County Municipal Utility for Consent, the district has ackno er collection, and storm water collect or to their construction. | najor drainage louston Ship C y District No. 6 owledged that ction systems | facility for Wes hannel. 3 Water Supply all plans for f within the dist | t Harris Cou and Storag he construc rict must be | nty Municipal e Facility. By tion of water |
| district Nos. 2 and 5, ar Utility District No. 5 is E Potable water is provid executing the Petition conveyance, wastewate the City of Houston prio The Utility District Revio Attachments cc: Marty Stein Marle | y Municipal Utility District Nos. 61, 6 nd Westside Ventures. The nearest n Buffalo Bayou which flows into the H led by Harris County Municipal Utility for Consent, the district has ackno er collection, and storm water collect or to their construction. ew Committee recommends that the ene Gafrick Jeff Taylor Dan Krueg | najor drainage louston Ship C y District No. 6 owledged that ction systems | facility for Wes hannel. 3 Water Supply all plans for 1 within the dist n be approved. | t Harris Cou and Storag he construc rict must be | nty Municipal e Facility. By tion of water |
| district Nos. 2 and 5, ar Utility District No. 5 is E Potable water is provid executing the Petition conveyance, wastewate the City of Houston prio The Utility District Revio Attachments cc: Marty Stein Marle | y Municipal Utility District Nos. 61, 6 nd Westside Ventures. The nearest n Buffalo Bayou which flows into the H led by Harris County Municipal Utility for Consent, the district has ackno er collection, and storm water collect or to their construction. ew Committee recommends that the ene Gafrick Jeff Taylor Dan Krueg otte Chan Deborah McAbee Gary I | najor drainage louston Ship C y District No. 6 owledged that ction systems subject petitio ger Jack Sako Norman | facility for Wes hannel. 3 Water Supply all plans for 1 within the dist n be approved. | t Harris Cou and Storag he construc rict must be | nty Municipal e Facility. By tion of water |
| district Nos. 2 and 5, ar Utility District No. 5 is E Potable water is provid executing the Petition conveyance, wastewate the City of Houston prio The Utility District Revie Attachments cc: Marty Stein Marle Bill Zrioka Wayne | y Municipal Utility District Nos. 61, 6 nd Westside Ventures. The nearest n Buffalo Bayou which flows into the H led by Harris County Municipal Utility for Consent, the district has ackno er collection, and storm water collect or to their construction. ew Committee recommends that the ene Gafrick Jeff Taylor Dan Krueg the Chan Deborah McAbee Gary I REQUIRED AUTHOR | najor drainage louston Ship C y District No. 6 owledged that ction systems subject petitio ger Jack Sako Norman | facility for Wes hannel. 3 Water Supply all plans for 1 within the dist n be approved. losky 20JZC38: | and Storag he construc rict must be | nty Municipal e Facility. By tion of water approved by |
| district Nos. 2 and 5, ar Utility District No. 5 is E Potable water is provid executing the Petition conveyance, wastewate the City of Houston prio The Utility District Revio Attachments cc: Marty Stein Marle | A Municipal Utility District Nos. 61, 6 and Westside Ventures. The nearest m Buffalo Bayou which flows into the H led by Harris County Municipal Utility for Consent, the district has acknown er collection, and storm water collector for to their construction. ew Committee recommends that the ene Gafrick Jeff Taylor Dan Krueg ette Chan Deborah McAbee Gary I REQUIRED AUTHOR Other Authorization: | najor drainage louston Ship C y District No. 6 owledged that ction systems subject petitio ger Jack Sako Norman | facility for Wes hannel. 3 Water Supply all plans for 1 within the dist n be approved. losky 20JZC38: | and Storag he construc rict must be | nty Municipal e Facility. By tion of water approved by |
| district Nos. 2 and 5, ar Utility District No. 5 is E Potable water is provid executing the Petition conveyance, wastewate the City of Houston prio The Utility District Revie Attachments cc: Marty Stein Marle Bill Zrioka Wayne | A Municipal Utility District Nos. 61, 6 and Westside Ventures. The nearest m Buffalo Bayou which flows into the H led by Harris County Municipal Utility for Consent, the district has acknown er collection, and storm water collect or to their construction. ew Committee recommends that the ene Gafrick Jeff Taylor Dan Krueg the Chan Deborah McAbee Gary I REQUIRED AUTHOR | najor drainage louston Ship C y District No. 6 owledged that ction systems subject petitio ger Jack Sako Norman | facility for Wes hannel. 3 Water Supply all plans for 1 within the dist n be approved. losky 20JZC38: | and Storag he construc rict must be | nty Municipal e Facility. By tion of water approved by |

WEST HARRIS COUNTY MUNICIPAL UTILITY DISTRICT NO. 5

Proposed Addition of 13.37 Acres of Land (Key Map Pages No. 444-V & Z & 445-S & W)



| CITY OF HOUSTON | | |
|--|---|----------------------------|
| Department of Public Works a Water District Consent Applic | | received |
| Application Accepted as Complete (to be completed by | PW&E) | • |
| Application is hereby made for consent of the City of acres to <u>W.H.C.M.U.D. No. 5</u> under the provisions of | | |
| Attorney: <u>Young & Brooks</u> | | |
| Address: 1415 Louisiana, #500; Houston, Texas | Zip: <u>77002-7349</u> | Phone: <u>713-951-0800</u> |
| Engineer: <u>Edminster, Hinshaw, Russ & Associates</u> . | Inc. | |
| Address: <u>10555 Westoffice Drive</u> | Zip: <u>77042</u> | Phone: <u>713-784-4500</u> |
| Owners: <u>Katy Promise Joint Venture</u> | | |
| Address: <u>7670 Woodway, #160; Houston, Texas</u> | Zip: <u>77063</u> | Phone: 713-266-8990 |
| (If more than one owner, attach additional pa | ge. List all owners of property within the | he District) |
| INSIDE CITY OUTSIDE CITY Survey A.R. Connell; Henry Huston; W.C. Fratherston; C.P. Collis | CATION NAME OF COUNTY (S) <u>Harris</u> Abstract <u>1333; 1679; 1524; 1</u> | 513 (respectively) |
| Geographic Location: List only major streets, bayous | or creeks: | |
| North of: Interstate 10 | East of: <u>Katy-Ft. Bend Road</u> | |
| South of: <u>Colonial Parkway</u> | West of: <u>Grand Parkway</u> | |
| WATER DI | STRICT DATA | |
| Total Acreage of District: <u>301.71</u> | Existing Plus Proposed Land | <u>315.08</u> |
| Development Breakdown (Percentage) for tract be | ng considered for annexation: | |
| Single Family Residential 0% | Multi-Family Residential 0% | |
| Commercial 100% Industrial 0% | Institutional <u>0%</u> | |
| Sewage generated by the District will be served by a : | District Plant 🗌 Regional | Plant 🔀 |
| Sewage Treatment Plant Name: Williamsburg Region | al Sewage Authority W.W.T.P. | |
| NPDES/TPDES Permit No: <u>11598-001</u> | TCEQ Permit No: | |
| | | |
| Rev. 6/2006 | 1 | |



Rev. 6/2006

2

WILLAMSBURG REGIONAL SEWAGE ATHORITY PROPOSED EXPANSION PRO RATA SHARE

| ŧ. # et up to cyfelen cyfelon a cyffil gegyf cyfelod an a felgaeg fal fallan yn ar yw ar yw ar yw ar yw ar yw | Existing Facility Conversion | Prposed Expansion |
|---|--------------------------------|--|
| DISTRICT | Allocated Capacity (gpd) | Allocated Capacity (gpd) |
| HCMUD 61 | 460,000 | 460,000 |
| HCMUD 62 Interīln | 264,000 | 264,000 139,000 |
| HCMUD 63 Interfin | 95,000 | 95,000 103,365 |
| HCMUD 64 Franz Road, Ltd. | 420,000 | 420,000 25,000 |
| HCMUD 65 Long Lake, Ltd. Moody Porter Road, Ltd. Morton Crossing | 261,000 | 261,000 27,350 22,975 167,672 62,154 |
| WHCMUD 2 | 340,000 | 490,000 |
| WHCMUD 5 Milestone Colonial Parkway Development, Ltd. Katy's Promise | 0 | 0 118,750 183,734 |
| Westside Ventures | 160,000 | 160,000 |
| TOTAL | 2,000,000 | 3,000,000 |

y REQUEST FOR COUNCIL ACTION

HCD08-29

| SUBJECT: | | | A 1 | 100 | |
|---|--|---|---|---|---|
| 2007 Consolidated Action Plan to delete the Settega Facilities and Improvements Budget Activity and to | | Public | Category # 1,2 | Page 1 of 2 | Agenda Iten # |
| same Budget Activity. | · · · · | | lan Data | America D | |
| FROM (Department or other point of or Richard S. Celli, | rıgın): | | t ion Date / 6, 2008 | Agenda Da | |
| Housing and Community Development Department | t | | , ., | | FEB 2 7 200 |
| DIRECTOR'S SIGNATURE: | | Cound B and | il District aff | ected: | |
| | l3-865-9314 Or | counc | il action: | · | or authorizing |
| | renda Scott 3-868-8484 | | nce No. 2007 nce No. 2007 | | 12, 2007; ember 12, 200 |
| RECOMMENDATION: (Summary) The Housing and Community Development Depar 2007 Consolidated Action Plan to delete the Setter which will continue to benefit low and moderate inco | gast Water/Sewer Project and to a | s approval of an add the Lancaste | Ordinance amer r Drainage Proje | nding the CDE ct and to char | 3G Funds under t nge project locatio |
| Amount of Funding: | | | | F&A Bu | dget: |
| SOURCE OF FUNDING | General Fund [X] | Grant Fund | [] | Enterprise | Eund |
| SPECIFIC EXPLANATION: The Housing and Community Development Depart Block Grant Funds under the 2007 Consolidated Following is a recap of the Notice. | | | | | |
| The 2007 Consolidated Action Plan for the Commun | nity Development Block Grant Fun | ds is amended as | s follows: | | |
| The 2007 Consolidated Action Plan for the Commun • Delete the Settegast Water/Sewer Project | | | | amount of \$1,7 | |
| | t under the Public Facilities and Im | provement Budg | et Activity in the | | 117,163 |
| Delete the Settegast Water/Sewer Project | t under the Public Facilities and Im t under the Public Facilities and Im quired to amend components of th reallocation of funds increases or | nprovement Budg nprovement Budg ne Grant Agreem decreases the bu | et Activity in the a get Activity in the ent when (1) an udget of an activi | amount of \$1, activity is adde ty by more tha | 117,163 117,163 ed; (2) an activity in twenty-five (25 |
| Delete the Settegast Water/Sewer Project Add the Lancaster Storm Drainage Project In accordance with HUD regulations, the City is red deleted; (3) a change in the scope of an activity or of the original budget; or (4) when there is a change | t under the Public Facilities and Im t under the Public Facilities and Im quired to amend components of th reallocation of funds increases or in the purpose, location or benefic icle on Tuesday, January 15, 200 ed changes. The comment period | nprovement Budg nprovement Budg ne Grant Agreem decreases the bu ciaries of an activ 08 the public was extends from Tu | et Activity in the jet Activity in the ent when (1) an idget of an activi ity. By this amen s notified of thes esday, January | amount of \$1, activity is add ty by more tha dment, a proje e proposed cl 15, 2008 throu | 117,163 117,163 ed; (2) an activity in twenty-five (25 ict activity is delet hanges. The gh Thursday, |
| Delete the Settegast Water/Sewer Project Add the Lancaster Storm Drainage Project In accordance with HUD regulations, the City is red deleted; (3) a change in the scope of an activity or of the original budget; or (4) when there is a change and a new project activity is added. Through a Notice published in the Houston Chron public has thirty days to comment on these propose February 14, 2008. Following the citizen review | t under the Public Facilities and Im ct under the Public Facilities and Im quired to amend components of th reallocation of funds increases or in the purpose, location or benefic icle on Tuesday, January 15, 200 ed changes. The comment period period, this amendment and any Housing and Communit | nprovement Budg nprovement Budg ne Grant Agreem decreases the bu- ciaries of an activ 08 the public was extends from Tu v selected project | et Activity in the s get Activity in the ent when (1) an idget of an activi ity. By this amen s notified of thes esday, January ts are being pre | amount of \$1, activity is addi ty by more tha dment, a proje e proposed cl 15, 2008 throu isented to Cit | 117,163 117,163 ed; (2) an activity in twenty-five (25 ict activity is delet hanges. The gh Thursday, y Council for |
| Delete the Settegast Water/Sewer Project Add the Lancaster Storm Drainage Project In accordance with HUD regulations, the City is red deleted; (3) a change in the scope of an activity or of the original budget; or (4) when there is a change and a new project activity is added. Through a Notice published in the Houston Chron public has thirty days to comment on these propose February 14, 2008. Following the citizen review approval. This item was reviewed by the and received a favorable recomment. | t under the Public Facilities and Im ct under the Public Facilities and Im quired to amend components of th reallocation of funds increases or in the purpose, location or benefic icle on Tuesday, January 15, 200 ed changes. The comment period period, this amendment and any Housing and Communit | nprovement Budg nprovement Budg ne Grant Agreem decreases the bu- ciaries of an activ 08 the public was extends from Tu v selected project | et Activity in the s get Activity in the ent when (1) an idget of an activi ity. By this amen s notified of thes esday, January ts are being pre | amount of \$1, activity is addi ty by more tha dment, a proje e proposed cl 15, 2008 throu isented to Cit | 117,163 117,163 ed; (2) an activity in twenty-five (25 ict activity is delet hanges. The gh Thursday, y Council for |
| Delete the Settegast Water/Sewer Project Add the Lancaster Storm Drainage Project In accordance with HUD regulations, the City is red deleted; (3) a change in the scope of an activity or of the original budget; or (4) when there is a change and a new project activity is added. Through a Notice published in the Houston Chron public has thirty days to comment on these propose February 14, 2008. Following the citizen review approval. This item was reviewed by the and received a favorable recomment. RC: GV/BS cc: City Secretary Legal Department Mayor's Office | t under the Public Facilities and Im t under the Public Facilities and Im quired to amend components of the reallocation of funds increases or in the purpose, location or benefic icle on Tuesday, January 15, 200 ed changes. The comment period period, this amendment and any Housing and Communit mendation. | nprovement Budg nprovement Budg ne Grant Agreem decreases the bu ciaries of an activ 08 the public was extends from Tu v selected project y Developm | et Activity in the s get Activity in the ent when (1) an idget of an activi ity. By this amen s notified of thes esday, January ts are being pre | amount of \$1, activity is addi ty by more tha dment, a proje e proposed cl 15, 2008 throu isented to Cit | 117,163 117,163 ed; (2) an activity in twenty-five (25 ⁶ ict activity is delete hanges. The gh Thursday, y Council for |
| Delete the Settegast Water/Sewer Project Add the Lancaster Storm Drainage Project In accordance with HUD regulations, the City is red deleted; (3) a change in the scope of an activity or of the original budget; or (4) when there is a change and a new project activity is added. Through a Notice published in the Houston Chron public has thirty days to comment on these propose February 14, 2008. Following the citizen review approval. This item was reviewed by the and received a favorable recomment. RC: GV/BS cc: City Secretary Legal Department Mayor's Office | t under the Public Facilities and Im ct under the Public Facilities and Im quired to amend components of th reallocation of funds increases or in the purpose, location or benefic icle on Tuesday, January 15, 200 ed changes. The comment period period, this amendment and any Housing and Communit | nprovement Budg nprovement Budg ne Grant Agreem decreases the bu- ciaries of an activ 08 the public was extends from Tu v selected project y Developm | et Activity in the jet Activity in the ent when (1) an idget of an activi ity. By this amen s notified of thes esday, January ts are being pre ent Commit | amount of \$1, activity is addi ty by more tha dment, a proje e proposed cl 15, 2008 throu isented to Cit | 117,163 117,163 ed; (2) an activity in twenty-five (25% ict activity is delete hanges. The gh Thursday, y Council for ebruary 19t |

PUBLIC NOTICE

The City of Houston is proposing to reprogram Community Development Block Grant Funds under the 2007 Consolidated Action Plan to delete the Settegast Storm Drainage Project under the Public Facilities and Improvements Budget Activity and to add a new project, the Lancaster Storm Drainage Project, under the same Budget Activity. The project change also represents a change in locations, but low and moderate-income areas continue to benefit.

| Action | Activity/Project | Council <u>District (s)</u> Impacted | Scope of Work | Amount |
|--------|----------------------------------|--|--|---------------|
| Delete | Settegast Water/Sewer | В | Finance infrastructure improvements, upgrade existing water lines on five streets and finance Phase II of storm drainage design | (\$1,117,163) |
| | Lancaster Storm Drainage Project | 1 | Installation of storm drainage sewers, asphalt roadway reconstruction, curb, gutters and waterline replacement; and sanitary sewer rehabilitation | \$1,117,163 |

For additional information on the reprogramming, please contact Brenda Scott at 713-868-8300. You may also contact the Housing and Community Development Department's Website at <u>www.houstonhousing.org</u> for information.

The City of Houston is proposing to fund the following Neighborhood Facilities Projects under the Public Facilities and Improvements Budget Activity where funds have been approved for these projects in various program years. The projects are as follows:

| Applicant/Project | Project Name and Address | Council <u>District (s)</u> Impacted | Scope of Work | <u>Amount</u> |
|--------------------------------------|---|--|---|---------------|
| Houston Area Urban League | Renovation of Offices 1301 Texas Avenue Houston, Texas 77001 | All | Renovation of building to include painting, roof and HVAC replacement, etc. | \$330,000 |
| Memorial Assistance Ministries | Renovation of Community Center 1625 Blalock Road Houston, Texas 77080 | I | Expansion of parking lot at community center | \$150,000 |

For additional information on these projects, please contact Donald Sampley at (713) 868-8300. You may also access this information through the Housing and Community Development Department's Website at <u>www.houstonhousing.org</u>.

The public has thirty days (30 days) to comment on the amendment to the 2007 Plan and these proposed projects to be funded from unallocated public facilities and improvements budgets in program years where funds are available. The thirty-day period extends from Tuesday, January 15, 2008, through Thursday, February 14, 2008. Following the citizen review period, projects must be presented to City Council for approval.

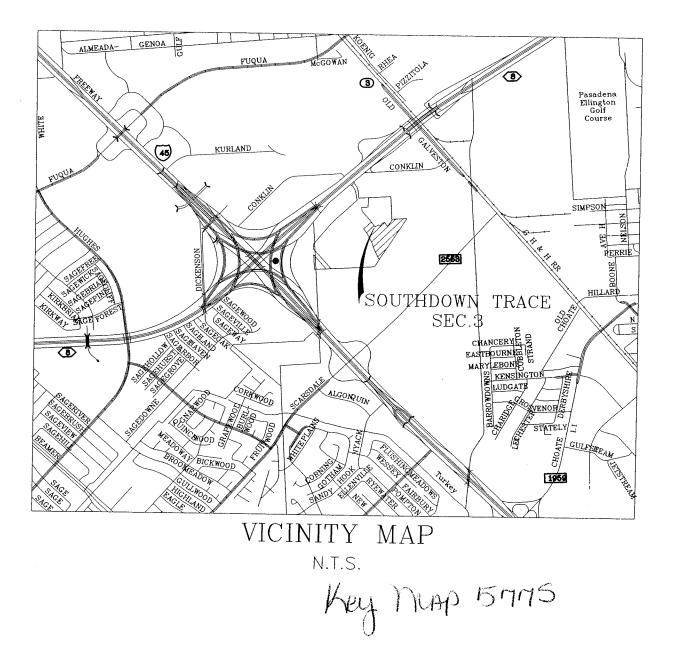
| | Forensic Science Laboratory & ng Services for the Houston F | | Category # 9 | Page 1 of 1 | Agenda Item # |
|--|--|---|---|--|---|
| FROM (Department or oth Harold L. Hurtt, Chief of Po Houston Police Department | | | nation Date ry 28, 2008 | Agenda | Date FEB 2 7 2008 |
| DIRECTOR'S SIGNATURE: Council District affected: All | | | | | |
| For additional information contact: Date and identification of prior authorizing Irma Rios, Assistant Director Phone: 713-308-2636 Approved by: 4/6/ Joseph A. Fenninger-Deputy Director Phone: 713-308-1708 | | | | | or authorizing |
| <u>RECOMMENDATION:</u> (S | Summary) rizing a contract with Internat | ional For | rensic Science | Laborator | v & Training |
| | xceed \$64,000.00 for consulti | | | | |
| | xceed \$64,000.00 for consulti | | | iston Polic | |
| Centre in an amount not to e Amount and Source of Funding: \$64,00 FY08 \$32,000.00 Out Ye SPECIFIC EXPLANATIO The Chief of Police recomm | xceed \$64,000.00 for consult 0.00 General Fund ars \$32,000.00 | ing servic | F & A Bud | ston Polic get: | ernational Forens |
| Centre in an amount not to eAmount andSource of Funding: \$64,00FY08\$32,000.00Out YeSPECIFIC EXPLANATIOThe Chief of Police recommScience Laboratory & TrainiHouston Police Department.The scope of services require | xceed \$64,000.00 for consulting 0.00 General Fund ars \$32,000.00 N: nends that City Council approving ong Centre for consulting server res the contractor to provide Il specify (1) distance determing | ove a nin ices in a | F & A Bud F & A Bud ne-month contr n amount not t raining for three | iston Polic get: ract to Inte to exceed to ee Firearm | ernational Forens \$64,000.00, for t |
| Centre in an amount not to eAmount andSource of Funding: \$64,00FY08\$32,000.00Out YeSPECIFIC EXPLANATIOThe Chief of Police recommScience Laboratory & TrainitHouston Police Department.The scope of services requinassigned training modules wit(3) consultation via E-mail a | xceed \$64,000.00 for consulting 0.00 General Fund ars \$32,000.00 N: nends that City Council approved ing Centre for consulting server res the contractor to provide 11 specify (1) distance determing nd/or telephone. | ove a nin ices in a on-site tr nation, (2 | F & A Bud F & A Bud ne-month contr n amount not t raining for thre 2) fired bullet a | ston Polic get: ract to Inte to exceed to ee Firearm and cartridg | ernational Forens \$64,000.00, for t s employees. T ge case training a |
| Centre in an amount not to e Amount and Source of Funding : \$64,00 FY08 \$32,000.00 Out Ye SPECIFIC EXPLANATIO The Chief of Police recomm Science Laboratory & Traini Houston Police Department. The scope of services requir assigned training modules wi (3) consultation via E-mail a This recommendation is made | xceed \$64,000.00 for consulting 0.00 General Fund ars \$32,000.00 N: nends that City Council approved ing Centre for consulting server res the contractor to provide 11 specify (1) distance determing nd/or telephone. | ove a nin ices in a on-site tr nation, (2 | F & A Bud F & A Bud ne-month contr n amount not t raining for thre 2) fired bullet a | ston Polic get: ract to Inte to exceed to ee Firearm and cartridg | ernational Forens \$64,000.00, for t s employees. T ge case training a |
| Centre in an amount not to e Amount and Source of Funding : \$64,00 FY08 \$32,000.00 Out Ye SPECIFIC EXPLANATIO The Chief of Police recomm Science Laboratory & Traini Houston Police Department. The scope of services requin assigned training modules wi (3) consultation via E-mail a This recommendation is mad Code for exempted procurem | xceed \$64,000.00 for consulting 0.00 General Fund ars \$32,000.00 N: nends that City Council approved ing Centre for consulting server res the contractor to provide 11 specify (1) distance determing nd/or telephone. | ove a nin ices in a on-site tr nation, (2 ction 252 | F & A Bud F & A Bud ne-month contr n amount not t raining for thre 2) fired bullet a 2.022 (a) (4) of | ston Polic get: ract to Inte to exceed to ee Firearm and cartridg | ernational Forens \$64,000.00, for t s employees. T ge case training a |

| SUBJECT: Developer Participation Contr County Municipal Utility District No. 410 for sewer and storm sewer lines. | | | Agenda Item # |
|---|---|--|--|
| | | | 20 |
| S-000800-0112-4/ R-000800-0112-4/ M-0 | | Agondo | |
| FROM: (Department or other point of o | | Agenda | FEB 2 7 2008 |
| Department of Public Works & Engineerir | | | |
| Director's Signature: Muls Matsayor Michael S. Marcotte, P.E. DEE | Council District a | E | |
| For additional information contact: | Date and identific | | |
| Jun Chang, P.E. (713) 837-0433 | action: Utility Fun Agreement. Ordina | | |
| Recommendation: (Summary) | | | |
| Approve a Developer Participation Contra No. 410 for the City to pay 70% of the cos feet of sanitary sewer line and 100% of the lot subdivision, Southdown Trace Section | to construct approximately 2,210 cost to construct 1,615 linear fee | linear feet of wate | r line, 2,965 linear |
| | 6.00 Water & Sewer System Con- 0.00 Homeless & Housing Consc 6.00 Total Appropriation | | |
| Specific Explanation: | | | |
| Article IV of Chapter 47 of the Code of C participation in the cost of the construct Council amended Chapter 47 by approvi enter into a cost-sharing agreement und the mains necessary to serve the dev exchange for 70% reimbursement of th provides for the City to reimburse the de appurtenances, up to a maximum of \$3,0 the median price of a house in Houston) the developer. The developer will be rein eighteen (18) months from the date of the construction to complete the number of Developer Participation Contracts contain of single-family, owner-occupied residence | on of water and sewer mains by g Section 47-164 of the Code, pro- r which a developer of single fam lopment (water and wastewater) construction cost and 100% of eloper 100% of the cost to design 0.00 per lot, if the homes qualify a The Ordinance further allows the bursed after 25% of the residence contract to begin construction and houses necessary for reimburser specific provisions to ensure that | y a developer. In oviding for the City illy residences des and dedicates t the design cost. and construct sto and construct sto affordable housin City to pay intere as have been built. d three (3) years fr ment. As of Febru | January, 2001, City and a developer to signs and constructs hem to the City in The Ordinance also rm water mains and ng (sell for less than st costs incurred by The developer has om the beginning of Jary, 2005, all 70% |
| Harris County Municipal Utility District No 2,965 linear feet of sanitary sewer line a Southdown Trace Section 3. The maximu | nd 1,615 linear feet of storm sewe | er line to serve the | |
| REQUIRED AUTHORIZATION: | 20JZC 384 | T | |
| F&A Budget: Ot Apulal Sha | er Authorization: | Other Authoriza | tion |

Andrew F. Icken, Deputy Director Planning & Development Services

| SUBJECT: Developer Participation Contract between C and Harris County Municipal Utility District No. 410 for th water, sanitary sewer and storm sewer lines. | - 1 | Originator's Initials | Page 2 of <u>2</u> |
|---|---|--------------------------|-----------------------|
| | Water | | |
| 70% of construction cost (including | | | |
| interest & 5% contingency): | \$70,536.00 | | |
| design cost: | \$ <u>9,705.00</u> | | |
| total: | \$80,241.00 | | |
| | Wastewater | | |
| 70% of construction cost(including | | | |
| interest & 5% contingency): | \$107,390.00 | | |
| design cost: | <u>\$14,775.00</u> | | |
| total: | \$122,165.00 | | |
| | Storm Sewer (| (Including appropriate | detention) |
| 100% of construction cost (including | \$011 000 00 | | |
| interest & 5% contingency): | \$211,333.00 | | |
| design cost: total: | <u>\$28,667.00</u> \$240,000.00 | | |
| | φ2+0,000.00 | | |
| Upon approval of this agreement, the Developer will pro specifications for the project. The project will then be ad laws. The Department of Public Works and Engineering final construction cost to determine the actual amount of | vertised by the Deve will inspect the cons | eloper in accordance v | with state bid |
| AFI:JC:MAS:fr | | | |
| c: Marty Stein Craig Foster John Sakolosky | | | |

REV. 3/06



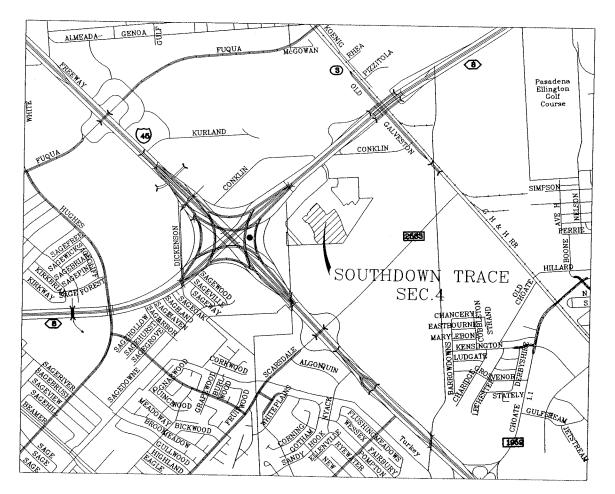
TO: Mayor via City Secretary REQUEST FOR COUNCIL ACTION

| SUBJECT: Developer Participation Contract between City of Houston and Harris County Municipal Utility District No. 410 for the construction of water, sanitary sewer and storm sewer lines. | | | | Agenda Item # | |
|---|---|--|--------------------|------------------------|--|
| S-000800-0113-4/ R-000800-0113-4/ | M-000800-0113-4 | | | 21 | |
| FROM: (Department or other point of | of origin) | Origination Date: | Agenda | a Date: | |
| Department of Public Works & Engine | ering | - | | FEB 2 7 2008 | |
| Director's Signature: Muliford S. Marcotte, P.E. DEE | | Council District at | ifected: E | | |
| For additional information contact: Jun Chang, P.E. (713) 837-0433 | | Date and identific action: Utility Fun Agreement. Ordina | ctions & Services | | |
| Recommendation: (Summary) | | | | | |
| Approve a Developer Participation Co No. 410 for the City to pay 70% of the feet of sanitary sewer line and 100% of lot subdivision, Southdown Trace Sec | cost to construct a of the cost to const | approximately 3,825 ruct 3,975 linear fee | linear feet of wat | ter line, 4,085 linear | |
| | | ss & Housing Conso | | | |
| Specific Explanation: | | | | | |
| Article IV of Chapter 47 of the Code of Ordinances, Houston, Texas (Houston Code) included provisions for City participation in the cost of the construction of water and sewer mains by a developer. In January, 2001, City Council amended Chapter 47 by approving Section 47-164 of the Code, providing for the City and a developer to enter into a cost-sharing agreement under which a developer of single family residences designs and constructs the mains necessary to serve the development (water and wastewater) and dedicates them to the City in exchange for 70% reimbursement of the construction cost and 100% of the design cost. The Ordinance also provides for the City to reimburse the developer 100% of the cost to design and construct storm water mains and appurtenances, up to a maximum of \$3,000.00 per lot, if the homes qualify as affordable housing (sell for less than the median price of a house in Houston). The Ordinance further allows the City to pay interest costs incurred by the developer. The developer will be reimbursed after 25% of the residences have been built. The developer has eighteen (18) months from the date of the contract to begin construction and three (3) years from the beginning of construction to complete the number of houses necessary for reimbursement. As of February, 2005, all 70% Developer Participation Contracts contain specific provisions to ensure that the projects will facilitate development of single-family, owner-occupied residences. | | | | | |
| Harris County Municipal Utility District 4,085 linear feet of sanitary sewer lin Southdown Trace Section 4. The max | e and 3,975 linear | feet of storm sewel | line to serve th | | |
| REQUIRED AUTHORIZATION: | 20JZ | C 385 | | | |
| F&A Budget: | Other Authorizat | tion: | Other Authoriz | ration: | |
| Aul Sl | | | Alex | | |

| Andrew | F. | lcken, | Deputy | Director |
|----------|-----|--------|---------|----------|
| Planning | 3 & | Devel | lopment | Services |

| SUBJECT: Developer Participation Contract between C | Tity of Houston | Originator's | Paga |
|---|---|-----------------------|-----------------------|
| and Harris County Municipal Utility District No. 410 for th | - 1 | Initials | Page 2 of <u>2</u> |
| water, sanitary sewer and storm sewer lines. | | | |
| | Water | | |
| 70% of construction cost (including | Water | | |
| interest & 5% contingency): | \$141,603.00 | | |
| design cost: | \$19,320.00 | | |
| total: | \$160,923.00 | | |
| | \$100,020.00 | | |
| | Wastewater | | |
| 70% of construction cost(including | | | |
| interest & 5% contingency): | \$142,046.00 | | |
| design cost: | \$19,380.00 | | |
| total: | \$161,426.00 | | |
| | | | |
| | Storm Sewer (| Including appropriate | edetention) |
| 100% of construction cost (including | | | |
| interest & 5% contingency): | \$315,736.00 | | |
| design cost: | <u>\$47,264.00</u> | | |
| total: | \$363,000.00 | | |
| | | | |
| Upon approval of this agreement, the Developer will pro | | | |
| specifications for the project. The project will then be ad laws. The Department of Public Works and Engineering | vertised by the Deve will inspect the cond | eloper in accordance | with state bid |
| final construction cost to determine the actual amount of | f the City's share. | | |
| | | | |
| | | | |
| AFI:JC:MAS:fr | | | |
| c: Marty Stein | | | |
| Craig Foster John Sakolosky | | | |
| JUHT JAKUIUSKY | | | |

REV. 3/06



VICINITY MAP

N.T.S. Key MAP 576V

TO: Mayor via City Secretary REQUEST FOR COUNCIL ACTION

| Profession | CT: A second amendment al Materials Engineering Labor puston and the Testing Labora | oratory Services Contract bet | | Category # 7 | Page 1 of 2 | Agenda Item # 22 |
|------------------------|--|---|------------------------|-------------------------------------|----------------------------------|----------------------------------|
| FROM (I | Department or other point of | f origin): | Origina | tion Date | Agenda Da | te |
| Departme | nt of Public Works and Engin | neering | | | | B 2 7 2008 |
| H DIRECT Michael S | OR'S SIGNATURE: LS ME 23208 Marcotte, P.E., DEE, Directo | or | Counci | District affec | eted: MP | |
| | ional information contact: | | | d identification action: | on of prior a | uthorizing |
| Michael K Assistant | · · · · | one: 713-837-7067 | | April 20, 2003 April 17, 2002 | | |
| Second Approvisions | MENDATION: (Summary) mendment to extend the contra relating to the City's Pay or F Airport System. | | | | | |
| | and Source of Funding: g required. | Pro | V . C | F&A B | udget: | |
| | C EXPLANATION: | | | <u> </u> | | |
| authorized recommen | ended the contract for three l in April 2002, supports the 0 ad that City Council approve a PTION/SCOPE: Materials te | City's construction of Capita second amendment to them | al Improv to extend | ement Projects the contracts | The respect for an addition | ive Departments nal three years. |
| DESCRI | <u>PTION/SCOPE</u> : Materials te g design specifications. The s | sting assures the quality co | ntrol of tl | ne City project | s and \ll com | pliance with the |
| | in the contract documents assig | | | | | |
| 1. | Associated Testing Laborator | ies, Inc.* | | Ground Technol | | |
| 3. | | on* | | HTS, Inc. Consu HVJ Associates, | | |
| 7. | | Ĩ | | Paradigm Consu | | · Teo e |
| 9. | Coastal Testing Laboratories, Earth Engineering, Inc. | Inc. * | | Professional Ser QC Laboratories | | , Inc. |
| | 3. Fugro Consultants, Inc. | Posting Inc | | Raba-Kistner Co | | |
| | Geoscience Engineering and 7 Geotest Engineering, Inc.* | resting, inc. | | Tolunay-Wong I Bureau Veritas N | - | Inc |
| | DAE and Associates, LTD., d Engineering and Testing, A T | | | Ferracon Consul | , | |
| | BE Firms | | | | T (C) | 1 (//222 |
| | Ferracon Consultants, Inc. (forme nc."); Fugro Consultants, Inc. (for | | | | a, Inc. (Iormerly | y known as "I erra |
| | | REQUIRED AUTHO | RIZATI | DN | | #20MP41 |
| F&A Dire | etor: | Other Authorization: ⊀ | ae Mi | Authorizatio | ni 1 | |
| | | Gan | | tal | vy. | |
| | | Richard M. Vacar, A. A. E. Houston Airport System | Dir. | Daniel W. Kru Engineering & | leger, P.E., Dep Construction | |

F&A011.A REV. 12/9 7530-0100403-0 2008\20-LABS Amend-extend 2008.doc S:\constr\A-ENV-SB\Testing Labs\RCA & Contract\20MP41 - Amend 20 Contracts January

 $\mathcal{F}_{\mathcal{F}}$

Date

SUBJECT: A second amendment authorizing the extension of the Professional Materials Engineering Laboratory Services Contract between the City of Houston and the Testing Laboratory Companies.

MP

LOCATION: These contracts will cover various locations throughout the City & Extra Territorial Jurisdiction.

SCOPE OF CONTRACT AND FEES: Under the terms of the contract, the testing laboratories will perform quality control of materials through testing. The testing laboratories will be paid for the tests performed, based on the established City of Houston Schedule of Fees. The cost of the testing services will be included with the award appropriation for each project.

MSM:DWK:MKH:MP:bd

Attachments

cc: Martin Buzak, ESQ. Marty Stein Waynette Chan Velma Laws Gary Norman Craig Foster File Richard M. Vacar, A.A. E. Eric R. Potts Adil Godiwalla, P.E.

| | neering Services Contract h | etween the City of Houston and | d Category | Page | Agenda |
|--|---|--|--|---|---|
| CivilTech Engineering, Inc. fo WBS NO. N-000662-0029-3; | or Intersection Redesign and File No. SB9313. | d Street Safety Improvements. | | 1 of 1 | Item # 2 |
| FROM (Department or othe | er point of origin): | Origination | Date | Agenda | Date |
| Department of Public Works a | | ĨƏ-13 | 3-07 | FEB | 2 7 2008 |
| DIRECTOR'S SIGNATURE | E:A | 1 | rict affected: | | |
| Michael S. Marcotte, P. E., D | EE EE | All | | | |
| For additional information | n contact: | Date and ide | ntification of p | prior autho | rizing |
| David C. Worley, P. E. (713) | 837-0506 | Council action | | and autility | ,, |
| <u>RECOMMENDATION</u> : (S) | ummary) | · | | | |
| That City Council authorize an | 1 Engineering Services Con | tract with CivilTech Engineeri | ng, Inc. and app | | |
| Amount and Source of Fu \$300,000.00 from Street & Br | idge Consolidated Construc | ction Fund No. 4506. | 1/30/07 | I L | F&A Budge |
| SPECIFIC EXPLANATION | ······ | U/ | | | <u> </u> |
| PROJECT NOTICE/JUSTI | | is part of the Street & Troffic (| Control Comital | Improve | nt Dec correct |
| and is needed to improve the f | low of traffic and reduce ac | ris part of the Street & Hame of | John of Capital | Improveme | ent Program |
| | ion of duffie and folded at | cidents at various locations. | | | |
| DESCRIPTION/SCOPE: T | his project consists of redes | igning on an on-call basis selec | ted intersection | ne etreat ca | ations and |
| railroad crossings to improve r | nobility and enhance safety | 7. | ica merseenor | 15, 511001 50 | cuons and |
| | | | | | |
| LOCATION : This project is | located throughout the City | | | | |
| | ioeuteu infoughout ine Chy | 7. | | - | |
| | | | | | |
| SCOPE OF CONTRACT AN | ND FEE: Under the terms | of the contract, the consultant y | vill perform Pre | eliminary D | esign, Final |
| SCOPE OF CONTRACT AN Design and Construction Phase | <u>ND FEE:</u> Under the terms e Services. The Basic Serv | of the contract, the consultant vices for this project will be neg | otiated for each | work orde | r hased on th |
| SCOPE OF CONTRACT AN Design and Construction Phase level of effort. Negotiations by | ND FEE: Under the terms e Services. The Basic Serv y this Department with the | of the contract, the consultant v ices for this project will be neg consultant have resulted in an e | otiated for each stimated Basic | work orde Services D | r based on the |
| SCOPE OF CONTRACT AN Design and Construction Phase level of effort. Negotiations by \$250,000.00. The contract also | ND FEE: Under the terms e Services. The Basic Serv y this Department with the o includes certain Addition | of the contract, the consultant v ices for this project will be neg consultant have resulted in an e al Services to be paid as lumps | otiated for each stimated Basic sum and on a re | work orde Services D imbursable | r based on th esign Fee of basis The |
| SCOPE OF CONTRACT AN Design and Construction Phase level of effort. Negotiations by \$250,000.00. The contract also Additional Services include sur | ND FEE: Under the terms e Services. The Basic Serv y this Department with the o includes certain Addition | of the contract, the consultant v ices for this project will be neg consultant have resulted in an e al Services to be paid as lumps | otiated for each stimated Basic sum and on a re | work orde Services D imbursable | r based on th esign Fee of basis The |
| SCOPE OF CONTRACT AN Design and Construction Phase level of effort. Negotiations by \$250,000.00. The contract also Additional Services include sur contract is \$50,000.00 | ND FEE: Under the terms e Services. The Basic Serv y this Department with the o includes certain Addition rveying, geotechnical inves | of the contract, the consultant v ices for this project will be neg consultant have resulted in an e al Services to be paid as lump s tigations and traffic counts. Th | otiated for each stimated Basic sum and on a re ae total Addition | work orde Services D imbursable nal Service | r based on th esign Fee of basis. The s Fee for this |
| SCOPE OF CONTRACT AN Design and Construction Phase level of effort. Negotiations by \$250,000.00. The contract also Additional Services include sur contract is \$50,000.00 <u>M/WBE INFORMATION:</u> | ND FEE: Under the terms e Services. The Basic Serv y this Department with the o includes certain Addition rveying, geotechnical inves | of the contract, the consultant v ices for this project will be neg consultant have resulted in an e al Services to be paid as lump s tigations and traffic counts. Th | otiated for each stimated Basic sum and on a re ae total Addition | work orde Services D imbursable nal Service | r based on th esign Fee of basis. The s Fee for this |
| SCOPE OF CONTRACT AND Design and Construction Phase level of effort. Negotiations by \$250,000.00. The contract also Additional Services include sur- contract is \$50,000.00 M/WBE INFORMATION: to achieve this goal: | ND FEE: Under the terms e Services. The Basic Serv y this Department with the o includes certain Addition rveying, geotechnical inves The M/WBE goal for the p | of the contract, the consultant vices for this project will be neg consultant have resulted in an e al Services to be paid as lump s tigations and traffic counts. The project is set at 24%. The Cons | otiated for each stimated Basic sum and on a re ae total Addition | work orde Services D imbursable nal Service | r based on th esign Fee of basis. The s Fee for this |
| SCOPE OF CONTRACT ANDesign and Construction Phaselevel of effort. Negotiations by\$250,000.00. The contract alsoAdditional Services include surcontract is \$50,000.00M/WBE INFORMATION:to achieve this goal:Name of Firm | ND FEE: Under the terms e Services. The Basic Serv y this Department with the o includes certain Addition rveying, geotechnical inves The M/WBE goal for the p <u>Wo</u> | of the contract, the consultant vices for this project will be neg consultant have resulted in an e al Services to be paid as lump s tigations and traffic counts. The project is set at 24%. The Cons rk Description | otiated for each stimated Basic sum and on a re he total Addition sultant has prop <u>Amount</u> | work orde Services D imbursable nal Service | r based on th esign Fee of basis. The s Fee for this llowing firm |
| SCOPE OF CONTRACT AND Design and Construction Phase level of effort. Negotiations by \$250,000.00. The contract also Additional Services include sur- contract is \$50,000.00 M/WBE INFORMATION: to achieve this goal: | ND FEE: Under the terms e Services. The Basic Serv y this Department with the o o includes certain Addition rveying, geotechnical inves The M/WBE goal for the p <u>Wo</u> s, Inc. Surv | of the contract, the consultant views for this project will be neg consultant have resulted in an e al Services to be paid as lump s tigations and traffic counts. The project is set at 24%. The Cons rk Description reying & Mapping & | otiated for each stimated Basic sum and on a re total Addition sultant has prop | work orde Services D imbursable nal Services osed the fo <u>% of Co</u> | r based on th esign Fee of basis. The s Fee for this llowing firm |
| SCOPE OF CONTRACT AN Design and Construction Phase level of effort. Negotiations by \$250,000.00. The contract also Additional Services include sur contract is \$50,000.00 M/WBE INFORMATION: to achieve this goal: <u>Name of Firm</u> 1. LandTech Consultants | ND FEE: Under the terms e Services. The Basic Serv y this Department with the origon of includes certain Addition rveying, geotechnical inves The M/WBE goal for the partment s, Inc. Surve Utility | of the contract, the consultant v ices for this project will be neg consultant have resulted in an e al Services to be paid as lump s tigations and traffic counts. Th project is set at 24%. The Cons rk Description reying & Mapping & ity Research | otiated for each stimated Basic sum and on a re te total Addition sultant has prop <u>Amount</u> \$30,000.00 | work orde Services D imbursable nal Services osed the fo <u>% of Co</u> 1 | r based on th esign Fee of basis. The s Fee for this llowing firm ontract 0% |
| SCOPE OF CONTRACT ANDesign and Construction Phaselevel of effort. Negotiations by\$250,000.00. The contract alsoAdditional Services include surcontract is \$50,000.00M/WBE INFORMATION:to achieve this goal:Name of Firm | ND FEE: Under the terms e Services. The Basic Serv y this Department with the origon of includes certain Addition rveying, geotechnical inves The M/WBE goal for the partment s, Inc. Surve Utility | of the contract, the consultant views for this project will be neg consultant have resulted in an e al Services to be paid as lump s tigations and traffic counts. The project is set at 24%. The Cons rk Description reying & Mapping & | otiated for each stimated Basic sum and on a re he total Addition sultant has prop <u>Amount</u> | work orde Services D imbursable nal Services osed the fo <u>% of Co</u> 1 | r based on th esign Fee of basis. The s Fee for this llowing firm <u>ontract</u> |
| SCOPE OF CONTRACT AND Design and Construction Phase level of effort. Negotiations by \$250,000.00. The contract also Additional Services include sur- contract is \$50,000.00 M/WBE INFORMATION: to achieve this goal: Name of Firm 1. LandTech Consultants | ND FEE: Under the terms e Services. The Basic Services y this Department with the operator of the services The Modition o includes certain Addition Addition rveying, geotechnical invest The M/WBE goal for the particular of the particula | of the contract, the consultant v ices for this project will be neg consultant have resulted in an e al Services to be paid as lump s tigations and traffic counts. Th project is set at 24%. The Cons rk Description reying & Mapping & ity Research | otiated for each stimated Basic sum and on a re total Addition sultant has prop <u>Amount</u> \$30,000.00 \$30,000.00 | work orde Services D imbursable nal Services osed the fo <u>% of Co</u> 1 | r based on th esign Fee of basis. The s Fee for this llowing firm ontract 0% |
| SCOPE OF CONTRACT AND Design and Construction Phase level of effort. Negotiations by \$250,000.00. The contract also Additional Services include sur contract is \$50,000.00M/WBE INFORMATION: to achieve this goal: Name of Firm 1. LandTech Consultants 2. KIT Professional, Inc. | ND FEE: Under the terms e Services. The Basic Services y this Department with the operation of the Department with the operation of the operation of the department with the operation of the department of the depart | of the contract, the consultant v ices for this project will be neg consultant have resulted in an e al Services to be paid as lump s tigations and traffic counts. The project is set at 24%. The Cons <u>rk Description</u> reying & Mapping & ity Research fic Studies & Traffic Counts | otiated for each stimated Basic sum and on a re te total Addition sultant has prop <u>Amount</u> \$30,000.00 | work orde Services D imbursable nal Services osed the fo <u>% of Co</u> 1 | r based on th esign Fee of basis. The s Fee for this llowing firm ontract 0% |
| SCOPE OF CONTRACT AND Design and Construction Phase level of effort. Negotiations by \$250,000.00. The contract also Additional Services include sur contract is \$50,000.00M/WBE INFORMATION: to achieve this goal: Name of Firm 1. LandTech Consultants 2. KIT Professional, Inc. | ND FEE: Under the terms e Services. The Basic Services y this Department with the operation of the Department with the operation of the operation of the department with the operation of the department of the depart | of the contract, the consultant vices for this project will be neg consultant have resulted in an e al Services to be paid as lump s tigations and traffic counts. The project is set at 24%. The Cons rk Description reying & Mapping & ity Research fic Studies & Traffic Counts -Technical Services & | otiated for each stimated Basic sum and on a re total Addition sultant has prop <u>Amount</u> \$30,000.00 \$30,000.00 | work orde Services D imbursable nal Services osed the fo <u>% of Co</u> 1 | r based on th esign Fee of basis. The s Fee for this llowing firm ontract 0% |
| SCOPE OF CONTRACT AND Design and Construction Phase level of effort. Negotiations by \$250,000.00. The contract also Additional Services include sur contract is \$50,000.00 M/WBE INFORMATION: to achieve this goal: Name of Firm 1. LandTech Consultants 2. KIT Professional, Inc. 3. ATSER, LLP | ND FEE: Under the terms e Services. The Basic Server y this Department with the error of includes certain Addition rveying, geotechnical investive The M/WBE goal for the provident of the provident of the server | of the contract, the consultant vices for this project will be neg consultant have resulted in an e al Services to be paid as lumps tigations and traffic counts. The project is set at 24%. The Cons rk Description reying & Mapping & ity Research fic Studies & Traffic Counts -Technical Services & ronmental TOTAL | otiated for each stimated Basic sum and on a re total Addition sultant has prop <u>Amount</u> \$30,000.00 \$30,000.00 \$15,000.00 \$75,000.00 | work orde Services D imbursable nal Services osed the fo <u>% of Co</u> 1 1 | r based on th esign Fee of basis. The s Fee for this llowing firm <u>ontract</u> 0% 5 <u>%</u> 5% |
| SCOPE OF CONTRACT AND Design and Construction Phase level of effort. Negotiations by \$250,000.00. The contract also Additional Services include surcontract is \$50,000.00 M/WBE INFORMATION: to achieve this goal: Name of Firm 1. LandTech Consultants 2. KIT Professional, Inc. 3. ATSER, LLP cc: Marty Stein, Waynette Cha | ND FEE: Under the terms e Services. The Basic Server y this Department with the operation of the partment of the | of the contract, the consultant vices for this project will be neg consultant have resulted in an e al Services to be paid as lumps tigations and traffic counts. The project is set at 24%. The Cons rk Description reying & Mapping & ity Research fic Studies & Traffic Counts -Technical Services & ronmental TOTAL | otiated for each stimated Basic sum and on a re total Addition sultant has prop <u>Amount</u> \$30,000.00 \$30,000.00 \$15,000.00 \$75,000.00 | work orde Services D imbursable nal Services osed the fo <u>% of Co</u> 1 1 | r based on th esign Fee of basis. The s Fee for this llowing firm <u>ontract</u> 0% 5 <u>%</u> 5% |
| SCOPE OF CONTRACT AND Design and Construction Phase level of effort. Negotiations by \$250,000.00. The contract also Additional Services include sur contract is \$50,000.00 M/WBE INFORMATION: to achieve this goal: Name of Firm 1. LandTech Consultants 2. KIT Professional, Inc. 3. ATSER, LLP | ND FEE: Under the terms e Services. The Basic Server y this Department with the operation of the partment of the | of the contract, the consultant vices for this project will be neg consultant have resulted in an e al Services to be paid as lumps tigations and traffic counts. The project is set at 24%. The Cons rk Description reying & Mapping & ity Research fic Studies & Traffic Counts -Technical Services & ronmental TOTAL | otiated for each stimated Basic sum and on a re total Addition sultant has prop <u>Amount</u> \$30,000.00 \$30,000.00 \$15,000.00 \$75,000.00 | work orde Services D imbursable nal Services osed the fo <u>% of Co</u> 1 1 | r based on th esign Fee of basis. The s Fee for this llowing firm <u>ontract</u> 0% 5 <u>%</u> 5% |
| SCOPE OF CONTRACT AN Design and Construction Phase level of effort. Negotiations by \$250,000.00. The contract also Additional Services include sur contract is \$50,000.00 M/WBE INFORMATION: to achieve this goal: <u>Name of Firm</u> LandTech Consultants KIT Professional, Inc. ATSER, LLP cc: Marty Stein, Waynette Cha LaVerne Hollins-McGlothe | ND FEE: Under the terms e Services. The Basic Server y this Department with the operation of the partment with the operating with the partment withe partment withe par | of the contract, the consultant vices for this project will be neg consultant have resulted in an e al Services to be paid as lumps tigations and traffic counts. The project is set at 24%. The Cons rk Description reying & Mapping & ity Research fic Studies & Traffic Counts -Technical Services & ronmental TOTAL | otiated for each stimated Basic sum and on a re total Addition sultant has prop <u>Amount</u> \$30,000.00 \$30,000.00 \$15,000.00 \$75,000.00 ael Ho. P.E., C | work orde Services D imbursable nal Services osed the fo <u>% of Co</u> 1 1 | r based on th esign Fee of basis. The s Fee for this llowing firm <u>ontract</u> 0% 5% 5% |
| SCOPE OF CONTRACT AND Design and Construction Phase level of effort. Negotiations by \$250,000.00. The contract also Additional Services include surcontract is \$50,000.00 M/WBE INFORMATION: to achieve this goal: Name of Firm 1. LandTech Consultants 2. KIT Professional, Inc. 3. ATSER, LLP cc: Marty Stein, Waynette Cha | ND FEE: Under the terms e Services. The Basic Services y this Department with the operation of the second secon | of the contract, the consultant vices for this project will be neg consultant have resulted in an e al Services to be paid as lumps tigations and traffic counts. The project is set at 24%. The Cons rk Description reying & Mapping & ity Research fic Studies & Traffic Counts -Technical Services & ironmental TOTAL | otiated for each stimated Basic sum and on a re total Addition sultant has prop <u>Amount</u> \$30,000.00 \$30,000.00 \$15,000.00 \$75,000.00 ael Ho. P.E., C <u>CUIC</u> | work orde Services D imbursable nal Services osed the fo <u>% of Co</u> 1 1 2: raig Foster | r based on th esign Fee of basis. The s Fee for this llowing firm <u>ontract</u> 0% 5% 5% |
| SCOPE OF CONTRACT AN Design and Construction Phase level of effort. Negotiations by \$250,000.00. The contract also Additional Services include sur contract is \$50,000.00 <u>M/WBE INFORMATION:</u> to achieve this goal: <u>Name of Firm</u> LandTech Consultants KIT Professional, Inc. ATSER, LLP cc: Marty Stein, Waynette Cha LaVerne Hollins-McGlothe | ND FEE: Under the terms e Services. The Basic Server y this Department with the operation of the partment with the operating with the partment withe partment withe par | of the contract, the consultant vices for this project will be neg consultant have resulted in an e al Services to be paid as lump s tigations and traffic counts. The project is set at 24%. The Cons rk Description reying & Mapping & ity Research fic Studies & Traffic Counts -Technical Services & fronmental TOTAL usan Bandy, Velma Laws, Mich ED AUTHORIZATION | otiated for each stimated Basic sum and on a re total Addition sultant has prop <u>Amount</u> \$30,000.00 \$30,000.00 \$15,000.00 \$75,000.00 ael Ho. P.E., C <u>CUIC</u> | work orde Services D imbursable nal Services osed the fo <u>% of Co</u> 1 1 2: raig Foster | r based on th esign Fee of basis. The s Fee for this llowing firm <u>ontract</u> 0% 5% 5% |
| SCOPE OF CONTRACT AN Design and Construction Phase level of effort. Negotiations by \$250,000.00. The contract also Additional Services include sur contract is \$50,000.00 <u>M/WBE INFORMATION:</u> to achieve this goal: <u>Name of Firm</u> LandTech Consultants KIT Professional, Inc. ATSER, LLP cc: Marty Stein, Waynette Cha LaVerne Hollins-McGlothe | ND FEE: Under the terms e Services. The Basic Server y this Department with the operation of the partment with the operating with the partment withe partment withe par | of the contract, the consultant vices for this project will be neg consultant have resulted in an e al Services to be paid as lump s tigations and traffic counts. The project is set at 24%. The Cons rk Description reying & Mapping & ity Research fic Studies & Traffic Counts -Technical Services & fronmental TOTAL usan Bandy, Velma Laws, Mich ED AUTHORIZATION | otiated for each stimated Basic sum and on a re total Addition sultant has prop <u>Amount</u> \$30,000.00 \$30,000.00 \$15,000.00 \$75,000.00 ael Ho. P.E., C <u>CUIC</u> | work orde Services D imbursable nal Services osed the fo <u>% of Co</u> 1 1 2: raig Foster | r based on th esign Fee of basis. The s Fee for this llowing firm <u>ontract</u> 0% 5% 5% |

1

| WBS NO. N-000662-0030 | 0-3; File No. SB9314. | eet Safety Improveme | f Houston and ents. | Categor | y Page 1 of 1 | Agend Item |
|---|---|--|--|---|---|---|
| FROM (Department or o | | | Origination D | Late | Agend | a Date |
| Department of Public Wor | | | 12-13 | 70 - | A GCAR | a Date EB 27 |
| DIRECTOR'S SIGNATU | | | Council Distri | | • | |
| Michael S. Marcotte, P. E. | 2 | | All | | • | |
| For additional informa | tion contact: | | Date and iden | tification o | f prior suth | orizing |
| David C. Worley, P. E. (7 | | | Council action | | | ioriizing |
| RECOMMENDATION: | | | | | | |
| | e an Engineering Services (| Contract with HNTB | Corporation an | d appropria | ate funds. | |
| Amount and Source of | Q | | 06 Dr.Du | mos | | F&A Bud |
| \$300,000.00 from Street & | Bridge Consolidated Cons | truction Fund No. 45 | 06. m L 0 12 | 13/07 | Č, | Mel |
| SPECIFIC EXPLANATI | [ON: | | - | | | \rightarrow |
| | STIFICATION: This proj | ect is part of the Stro | et & Traffic Co | introl Conit | al Improver | ant Draam |
| and is needed to improve the | he flow of traffic and reduce | e accidents at various | locations. | muor Capit | ai impioven | uent Progra |
| DESCRIPTION/SCOPE: | This project consists of re | designing on an on-c | all basis selecte | ed intersecti | ions, street s | ections an |
| | we mobility and enhance sa | | | | , | |
| LOCATION: This project | ct is located throughout the | City. | | | | |
| Design and Construction P | <u>AND FEE:</u> Under the ter hase Services. The Basic S | ervices for this project | ct will be negot | iated for ea | ch work ord | er based o |
| Design and Construction P. level of effort. Negotiation \$250,000.00. The contract Additional Services include | CAND FEE: Under the ter hase Services. The Basic S as by this Department with t also includes certain Addit e surveying, geotechnical in | ervices for this project he consultant have re ional Services to be p | ct will be negot sulted in an est paid as lump su | iated for ea imated Basi m or on a re | ch work ord ic Services I eimbursable | er based o Design Fee basis. Th |
| Design and Construction P. level of effort. Negotiation \$250,000.00. The contract Additional Services include contract is \$50,000.00 <u>M/WBE INFORMATIO</u> to achieve this goal: | hase Services. The Basic S as by this Department with t also includes certain Addit | ervices for this project he consultant have re- ional Services to be re- vestigations and traff | ct will be negot sulted in an est paid as lump su ic counts. The | iated for ea imated Basi m or on a re total Addit | ch work ord ic Services I eimbursable ional Servic | er based o Design Fee basis. The es Fee for |
| Design and Construction P level of effort. Negotiation \$250,000.00. The contract Additional Services include contract is \$50,000.00 <u>M/WBE INFORMATIO</u> to achieve this goal: <u>Name of Firm</u> | hase Services. The Basic S is by this Department with t t also includes certain Addit e surveying, geotechnical in <u>N:</u> The M/WBE goal for t | ervices for this project he consultant have re- ional Services to be re- vestigations and traff | ct will be negot sulted in an est paid as lump su ic counts. The %. The Consu | iated for ea imated Basi m or on a re total Addit | ch work ord ic Services I eimbursable ional Servic | er based o Design Fee basis. Th es Fee for ollowing f |
| Design and Construction P. level of effort. Negotiation \$250,000.00. The contract Additional Services include contract is \$50,000.00 <u>M/WBE INFORMATIO</u> to achieve this goal: <u>Name of Firm</u> 1. Western Group Co | hase Services. The Basic S has by this Department with t also includes certain Addit e surveying, geotechnical in <u>N:</u> The M/WBE goal for t | ervices for this project he consultant have re- ional Services to be provestigations and traff he project is set at 24 | ct will be negot sulted in an est paid as lump su ic counts. The %. The Consu <u>A</u> | iated for ea imated Bass m or on a re total Addit | ch work ord ic Services I eimbursable ional Servic oposed the f | er based o Design Fee basis. Th es Fee for ollowing f |
| Design and Construction P level of effort. Negotiation \$250,000.00. The contract Additional Services include contract is \$50,000.00 <u>M/WBE INFORMATIO</u> to achieve this goal: <u>Name of Firm</u> | hase Services. The Basic S has by this Department with t also includes certain Addit e surveying, geotechnical in <u>N:</u> The M/WBE goal for t | ervices for this project he consultant have re- ional Services to be provestigations and traff he project is set at 24 Work Description | ct will be negot sulted in an est baid as lump su ic counts. The %. The Consu <u>A</u> \$1 | iated for ea imated Bass m or on a re total Addit ltant has pro <u>mount</u> | ch work ord ic Services I eimbursable ional Servic oposed the f <u>% of Con</u> | er based o Design Fee basis. Th es Fee for ollowing f |
| Design and Construction P. level of effort. Negotiation \$250,000.00. The contract Additional Services include contract is \$50,000.00 <u>M/WBE INFORMATIO</u> to achieve this goal: <u>Name of Firm</u> 1. Western Group Co | hase Services. The Basic S has by this Department with t also includes certain Addit e surveying, geotechnical in <u>N:</u> The M/WBE goal for t onsultants td. | ervices for this project he consultant have re- ional Services to be provestigations and traff he project is set at 24 Work Description Surveying | ct will be negot sulted in an est baid as lump su fic counts. The %. The Consu <u>Å</u> 1 trol \$1 | iated for ea imated Bass m or on a re total Addit ltant has pro <u>mount</u> 4,400.00 | ch work ord ic Services I eimbursable ional Servic oposed the f <u>% of Con</u> 4.8% 4.8% | er based o Design Fee basis. Th es Fee for ollowing f |
| Design and Construction P. level of effort. Negotiation \$250,000.00. The contract Additional Services include contract is \$50,000.00 <u>M/WBE INFORMATIO</u> to achieve this goal: <u>Name of Firm</u> 1. Western Group Co 2. AIA Engineers, Lt | hase Services. The Basic S has by this Department with t also includes certain Addit e surveying, geotechnical in <u>N:</u> The M/WBE goal for t onsultants td. <u>S</u> ering, Inc. I | ervices for this project he consultant have re- ional Services to be proventional Services to be proventions and traff he project is set at 24 <u>Work Description</u> Surveying Signals & Traffic Cor Drainage & Utilities | ct will be negot sulted in an est paid as lump su ic counts. The %. The Consu %. The Consu <u>A</u> \$1 ntrol \$1 \$1 | iated for ea imated Bass m or on a re total Addit ltant has pro <u>mount</u> 4,400.00 4,400.00 | ch work ord ic Services I eimbursable ional Servic oposed the f <u>% of Com</u> 4.8% 4.8% 4.8% | er based o Design Fee basis. Th es Fee for ollowing f |
| Design and Construction P level of effort. Negotiation \$250,000.00. The contract Additional Services include contract is \$50,000.00 <u>M/WBE INFORMATIO</u> to achieve this goal: <u>Name of Firm</u> 1. Western Group Co 2. AIA Engineers, Lt 3. CivilTech Enginee 4. Isani Consultants, | hase Services. The Basic S as by this Department with t also includes certain Addit e surveying, geotechnical in <u>N:</u> The M/WBE goal for t consultants td. <u>S</u> ering, Inc. I Inc. I | ervices for this project he consultant have re- ional Services to be provestigations and traff he project is set at 24 <u>Work Description</u> Surveying Signals & Traffic Cor Drainage & Utilities Drainage & Utilities | ct will be negot sulted in an est paid as lump su ic counts. The %. The Consu %. The Consu \$1 htrol \$1 \$1 | iated for ea imated Bass m or on a re total Addit ltant has pro <u>mount</u> 4,400.00 4,400.00 4,400.00 | ch work ord ic Services I eimbursable ional Servic oposed the f <u>% of Com</u> 4.8% 4.8% 4.8% 4.8% | er based o Design Fee basis. Th es Fee for ollowing f |
| Design and Construction P. level of effort. Negotiation \$250,000.00. The contract Additional Services include contract is \$50,000.00 <u>M/WBE INFORMATIO</u> to achieve this goal: <u>Name of Firm</u> 1. Western Group Co 2. AIA Engineers, Lt 3. CivilTech Enginee 4. Isani Consultants, | hase Services. The Basic S as by this Department with t also includes certain Addit e surveying, geotechnical in <u>N:</u> The M/WBE goal for t consultants td. <u>S</u> ering, Inc. I Inc. I | ervices for this project he consultant have re- ional Services to be p vestigations and traff he project is set at 24 Work Description Surveying Signals & Traffic Cor Drainage & Utilities Drainage & Utilities Environmental & Geo | et will be negot sulted in an est baid as lump su fic counts. The %. The Consu \$1 htrol \$1 \$1 stechnical <u>\$1</u> | iated for ea imated Bas; m or on a re total Addit ltant has pro <u>mount</u> 4,400.00 4,400.00 4,400.00 (4,400.00 (4,400.00) | ch work ord ic Services I eimbursable ional Servic oposed the f <u>% of Con</u> 4.8% 4.8% 4.8% 4.8% 4.8% <u>4.8%</u> | er based o Design Fee basis. Th es Fee for ollowing f |
| Design and Construction P. level of effort. Negotiation \$250,000.00. The contract Additional Services include contract is \$50,000.00 <u>M/WBE INFORMATIO</u> to achieve this goal: <u>Name of Firm</u> 1. Western Group Co 2. AIA Engineers, Lt 3. CivilTech Enginee 4. Isani Consultants, 5. HVJ Associates, In | hase Services. The Basic S as by this Department with t also includes certain Addit e surveying, geotechnical in <u>N:</u> The M/WBE goal for t onsultants td. <u>S</u> ering, Inc. I Inc. I nc. H | ervices for this project he consultant have re- ional Services to be p vestigations and traff he project is set at 24 <u>Work Description</u> Surveying Signals & Traffic Cor Drainage & Utilities Drainage & Utilities Environmental & Geo | ct will be negot sulted in an est baid as lump su fic counts. The %. The Consu %. The Consu %. The Consu \$1 ntrol \$1 \$1 stotechnical \$1 TOTAL \$7 | iated for ea imated Bas; m or on a re total Addit ltant has pro <u>mount</u> 4,400.00 4,400.00 4,400.00 4,400.00 4,400.00 72,000.00 | ch work ord ic Services I eimbursable ional Servic oposed the f $\frac{\% \text{ of Cont}}{4.8\%}$ 4.8% | er based o Design Fee basis. Th es Fee for ollowing f <u>tract</u> |
| Design and Construction P. level of effort. Negotiation \$250,000.00. The contract Additional Services include contract is \$50,000.00 <u>M/WBE INFORMATIO</u> to achieve this goal: <u>Name of Firm</u> 1. Western Group Co 2. AIA Engineers, Lt 3. CivilTech Engineet 4. Isani Consultants, 5. HVJ Associates, In cc: Marty Stein, Agend | hase Services. The Basic S ns by this Department with t also includes certain Addit e surveying, geotechnical in <u>N:</u> The M/WBE goal for t onsultants td. <u>2</u> onsultants td. <u>5</u> ering, Inc. I Inc. I Inc. I a Director, Waynette Chan, a Laws, Michael Ho, P.E., o | ervices for this project he consultant have re- ional Services to be p- vestigations and traff he project is set at 24 Work Description Surveying Signals & Traffic Cor Drainage & Utilities Drainage & Utilities Environmental & Geo Gary Norman, LaVe Craig Foster, File No. | et will be negot sulted in an est baid as lump su fic counts. The %. The Consu %. The Consu %. The Consu \$1 ntrol \$1 \$1 stechnical \$1 TOTAL \$7 erne Hollins-Ma . (SB9314) | iated for ea imated Bas; m or on a re total Addit ltant has pro <u>mount</u> 4,400.00 4,400.00 4,400.00 4,400.00 4,400.00 72,000.00 | ch work ord ic Services I eimbursable ional Servic oposed the f $\frac{\% \text{ of Cont}}{4.8\%}$ 4.8% | er based o Design Fee basis. Th es Fee for ollowing f <u>tract</u> |
| Design and Construction P. level of effort. Negotiation \$250,000.00. The contract Additional Services include contract is \$50,000.00 <u>M/WBE INFORMATIO</u> to achieve this goal: <u>Name of Firm</u> 1. Western Group Co 2. AIA Engineers, Lt 3. CivilTech Engineet 4. Isani Consultants, 5. HVJ Associates, In cc: Marty Stein, Agend | hase Services. The Basic S ns by this Department with t also includes certain Addit e surveying, geotechnical in <u>N:</u> The M/WBE goal for t onsultants td. <u>2</u> onsultants td. <u>5</u> ering, Inc. I Inc. I Inc. I a Director, Waynette Chan, a Laws, Michael Ho, P.E., o | ervices for this project he consultant have re ional Services to be p vestigations and traff he project is set at 24 Work Description Surveying Signals & Traffic Cor Drainage & Utilities Drainage & Utilities Environmental & Geo | et will be negot sulted in an est baid as lump su fic counts. The %. The Consu %. The Consu %. The Consu \$1 ntrol \$1 \$1 stechnical \$1 TOTAL \$7 erne Hollins-Ma . (SB9314) | iated for ea imated Bas; m or on a re total Addit ltant has pro <u>mount</u> 4,400.00 4,400.00 4,400.00 4,400.00 2,000.00 72,000.00 cGlothen, D | ch work ord ic Services I eimbursable ional Servic oposed the f $\frac{\% \text{ of Cont}}{4.8\%}$ 4.8% | er based o Design Fee basis. Th es Fee for following f tract |
| Design and Construction P. level of effort. Negotiation \$250,000.00. The contract Additional Services include contract is \$50,000.00 <u>M/WBE INFORMATIO</u> to achieve this goal: <u>Name of Firm</u> 1. Western Group Co 2. AIA Engineers, Lt 3. CivilTech Engineet 4. Isani Consultants, 5. HVJ Associates, In cc: Marty Stein, Agend | hase Services. The Basic S ns by this Department with t also includes certain Addit e surveying, geotechnical in <u>N:</u> The M/WBE goal for t onsultants td. <u>2</u> onsultants td. <u>5</u> ering, Inc. I Inc. I Inc. I a Director, Waynette Chan, a Laws, Michael Ho, P.E., o | ervices for this project he consultant have re- ional Services to be p- vestigations and traff he project is set at 24 <u>Work Description</u> Surveying Signals & Traffic Cor Drainage & Utilities Drainage & Utilities Environmental & Geo Gary Norman, LaVe Craig Foster, File No. IRED AUTHORIZ | et will be negot sulted in an est baid as lump su fic counts. The %. The Consu %. The Consu %. The Consu \$1 ntrol \$1 \$1 stechnical \$1 TOTAL \$7 erne Hollins-Ma . (SB9314) | iated for ea imated Bas; m or on a re total Addit ltant has pro <u>mount</u> 4,400.00 4,400.00 4,400.00 4,400.00 4,400.00 22,000.00 cGlothen, D CUI | ch work ord ic Services I eimbursable ional Servic oposed the f <u>% of Con</u> 4.8% 4.8% 4.8% 4.8% 4.8% <u>4.8%</u> 24.0% Daniel Krueg | er based o Design Fee basis. Th es Fee for following f tract |
| Design and Construction P. level of effort. Negotiation \$250,000.00. The contract Additional Services include contract is \$50,000.00 <u>M/WBE INFORMATIO</u> to achieve this goal: <u>Name of Firm</u> 1. Western Group Co 2. AIA Engineers, Lt 3. CivilTech Enginee 4. Isani Consultants, 5. HVJ Associates, In cc: Marty Stein, Agend Susan Bandy, Velm | hase Services. The Basic S ns by this Department with t also includes certain Addit e surveying, geotechnical in <u>N:</u> The M/WBE goal for t onsultants td. <u>S</u> ering, Inc. I Inc. I Inc. I da Director, Waynette Chan, a Laws, Michael Ho, P.E., REQU | ervices for this project he consultant have re- ional Services to be p- vestigations and traff he project is set at 24 <u>Work Description</u> Surveying Signals & Traffic Cor Drainage & Utilities Drainage & Utilities Environmental & Geo Gary Norman, LaVe Craig Foster, File No. IRED AUTHORIZ | ct will be negot sulted in an est baid as lump su fic counts. The %. The Consu %. The Consu %. The Consu \$1 ntrol \$1 \$1 otechnical \$1 TOTAL \$7 erne Hollins-Me . (SB9314) ATION | iated for ea imated Bas; m or on a re total Addit ltant has pro <u>mount</u> 4,400.00 4,400.00 4,400.00 4,400.00 4,400.00 22,000.00 cGlothen, D CUI | ch work ord ic Services I eimbursable ional Servic oposed the f <u>% of Con</u> 4.8% 4.8% 4.8% 4.8% 4.8% <u>4.8%</u> 24.0% Daniel Krueg | er based o Design Fee basis. Th es Fee for following f tract |
| Design and Construction P. level of effort. Negotiation \$250,000.00. The contract Additional Services include contract is \$50,000.00 <u>M/WBE INFORMATIO</u> to achieve this goal: <u>Name of Firm</u> 1. Western Group Co 2. AIA Engineers, Lt 3. CivilTech Enginee 4. Isani Consultants, 5. HVJ Associates, In cc: Marty Stein, Agend Susan Bandy, Velm | hase Services. The Basic S ns by this Department with t also includes certain Addit e surveying, geotechnical in <u>N:</u> The M/WBE goal for t onsultants td. <u>S</u> ering, Inc. I Inc. I Inc. I da Director, Waynette Chan, a Laws, Michael Ho, P.E., REQU | ervices for this project he consultant have re- ional Services to be p- vestigations and traff he project is set at 24 <u>Work Description</u> Surveying Signals & Traffic Cor Drainage & Utilities Drainage & Utilities Environmental & Geo Gary Norman, LaVe Craig Foster, File No. IRED AUTHORIZ | ct will be negot sulted in an est baid as lump su fic counts. The %. The Consu %. The Consu %. The Consu \$1 ntrol \$1 \$1 otechnical \$1 TOTAL \$7 erne Hollins-Me . (SB9314) ATION | iated for ea imated Bas; m or on a re total Addit ltant has pro <u>mount</u> 4,400.00 4,400.00 4,400.00 4,400.00 4,400.00 22,000.00 cGlothen, D CUI | ch work ord ic Services I eimbursable ional Servic oposed the f <u>% of Con</u> 4.8% 4.8% 4.8% 4.8% 4.8% <u>4.8%</u> 24.0% Daniel Krueg | er based o Design Fee basis. Th es Fee for following f tract |
| Design and Construction P. level of effort. Negotiation \$250,000.00. The contract Additional Services include contract is \$50,000.00 <u>M/WBE INFORMATIO</u> to achieve this goal: <u>Name of Firm</u> 1. Western Group Co 2. AIA Engineers, Lt 3. CivilTech Enginee 4. Isani Consultants, 5. HVJ Associates, In cc: Marty Stein, Agend Susan Bandy, Velm | hase Services. The Basic S ns by this Department with t also includes certain Addit e surveying, geotechnical in <u>N:</u> The M/WBE goal for t onsultants td. <u>S</u> ering, Inc. I Inc. I Inc. I da Director, Waynette Chan, a Laws, Michael Ho, P.E., REQU | ervices for this project he consultant have re- ional Services to be p- vestigations and traff he project is set at 24 <u>Work Description</u> Surveying Signals & Traffic Cor Drainage & Utilities Drainage & Utilities Environmental & Geo Gary Norman, LaVe Craig Foster, File No. IRED AUTHORIZ | ct will be negot sulted in an est baid as lump su fic counts. The %. The Consu %. T | iated for ea imated Bass m or on a re- total Addit ltant has pro- <u>mount</u> 4,400.00 4,400.00 4,400.00 4,400.00 2,000.00 2,000.00 cGlothen, D cUI | ch work ord ic Services I eimbursable ional Servic oposed the f <u>% of Con</u> 4.8% 4.8% 4.8% 4.8% 4.8% 4.8% 24.0% Daniel Krueg | er based o Design Fee basis. Th es Fee for following f tract |

e^N.

| SUBJECT: Professional Engineerin Camp Dresser & McKee, Inc. for Improvements (Package 2). WBS N FROM (Department or other point of or Department of Public Works and Eng | Southwest Wastewater lo. R-000265-0059-3. prigin): gineering | Treatment Plant Origination Date | Page 1 of <u>2</u> Agenda | Agenda Item #25 | |
|--|--|--|---------------------------------|--------------------|--|
| | gineering | - | Agenda | | |
| Department of Public Works and End | | IN ING | | Date | |
| Department of Fublic Works and Life | | 1/3/08 | FEB | 272008 | |
| DIRECTOR'S SIGNATURE: Mull SMit 122007 Michael S. Marcotte, P.E. DEE | | Council District affected: ₿₹ C | | | |
| For additional information contact: Reid K. Mrsny, P.E. Phone: (713) Senior Assistant Director | | Date and identification of pr Council action: | ior authori | zing | |
| <u>RECOMMENDATION</u>: (Summary) | | · . | | | |
| Approve Engineering Services Contra | act with Camp Dresser a | nd McKee, Inc. and approp | riate funds | | |
| Amount and Source of Funding: \$545 No. 8500. | 5,600.00 from Water and | Sewer System Consolidate | ed Constru 18412/07 | ction Fund | |
| DESCRIPTION/SCOPE : This project existing wastewater treatment plant (N mechanical bar screens and various | NWTP) and sludge proce | essing facilities. This project | consists o | | |
| LOCATION: This project is located at | 4211 Beechnut. The provide the second s | oject is located in Key Map | Grid 531P | | |
| SCOPE OF CONTRACT AND FEE: Under the scope of the Contract, the Consultant will perform Phase I - Preliminary Design, Phase II - Final Design, Phase III - Construction Phase Services and Additional Services. Basic Services Fee for Phase I is based on the cost of time and materials with a not-to-exceed agreed upon amount. The Basic Services fees for Phase II and Phase III will be negotiated on a lump sum amount after the completion of Phase I. The negotiated maximum for Phase I Basic Services is \$16,000.00. The total Basic Services appropriation is \$396,000.00. | | | | | |
| The Contract also includes certain Additional Services to be paid either as lump sum or on a reimbursable basis. The Additional Services include surveying, operation and maintenance manual, reproduction, etc. The total Additional Services appropriation is \$100,000.00. | | | | | |
| The total cost of this project is \$545,600.00 to be appropriated as follows: \$496,000.00 for Contract services and \$49,600.00 for project management. | | | | | |
| | | | | | |
| | CUIC# 20BZ | 73 | | MOT | |
| F&A Budget: Michelle Michell | Jeff Taylor, Deputy Direc | other Authorization | P.E., De | • • | |
| REV. 3/06 | Public/Utilities Division | Engineering and | Constructi | | |

| 5 5 | | | |
|------|---|--------------|---------------|
| Date | SUBJECT: Professional Engineering Services Contract between | Originator's | Page |
| ¢ | the City and Camp Dresser & McKee, Inc. for Southwest | Initials | 2 of <u>2</u> |
| 5 | Wastewater Treatment Plant Improvements (Package 2). | pt. | |
| | WBS No. R-000265-0059-3. | | |

<u>M/WBE INFORMATION</u>: The M/WBE goal for the project is set at 24%. The Consultant has proposed the following firms to achieve this goal.

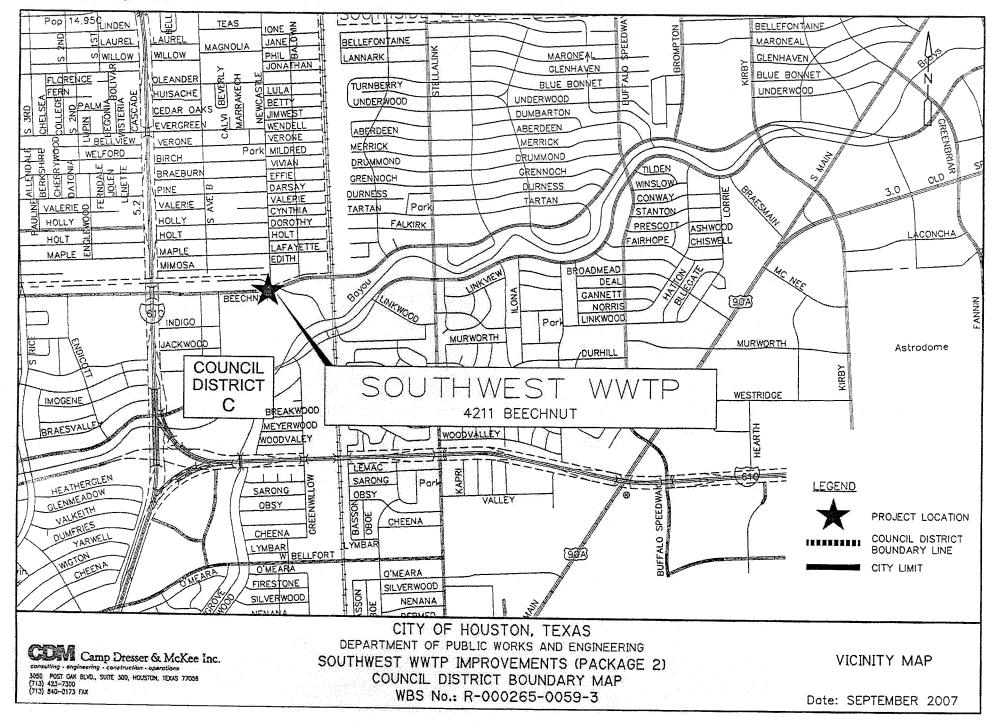
| Name of Firms | Work Description | Amount | % of Contract |
|---|--|--|---------------------------------|
| Kalluri Group, Inc. Isani Consultants, Inc. TLC Engineering, Inc. | Engineering Services Engineering Services Engineering Services | \$41,985.00 \$46,752.00 <u>\$81,197.00</u> | 8.46% 9.43% <u>16.37%</u> |
| | TOTAL | \$169,934.00 | 34.26% |

MSM:DWK:RKM:EN:BZ:pa

c: Marty Stein Susan Bandy Velma Laws Michael Ho, P.E. Craig Foster File R-0265-59-2 (1.2)

REV. 3/0

DWG: 5:\8138\Southwest WWTP\council map\COUNCIL2.dwg USER: hollandjr DATE: Sep 12, 2007 2:24pm XREFS:



| REQUEST | FOR | COUNCIL | ACTION |
|---------|-----|---------|--------|
|---------|-----|---------|--------|

| SUBJECT | | nitary Sewer Cleaning and n Support of Rehabilitation 9-4 | | | Page 1 of 2 | Agenda Item # 26 |
|---|--|---|---------------|---|----------------|---------------------|
| FROM (D | epartment or other poin | t of origin): | Origina | tion Date | Agenda | Date |
| Departme | nt of Public Works and E | ngineering | | | FEB | 272008 |
| \$ mu | DR'S SIGNATURE MUS MUE 21 2 S. Marcotte, P.E., DEE, D | | Counci All | I District affected: | | |
| For addit | ional information contac | >t: | | d identification of prio | r authoriz | ing |
| Joseph Senior As | G. Majdalani, P.E. sistant Director Ph | one: (713) 641-9198 | | N/A | | |
| RECOM | <u>IENDATION</u> : (Summary |) | | | | |
| Accept lo | w bid, award construction | contract, and appropriate func | ls. | | | |
| Construct | Amount and Source of Funding: \$871,165.00 from Water and Sewer System Consolidated Construction Fund No. 8500. This project is eligible for low interest funding through the State Revolving Fund (SRF), Tier III. | | | | | |
| renew/rep DESCRIP | SPECIFIC EXPLANATION: This project is part of the Neighborhood Sewer Rehabilitation Program and is required to renew/replace various deteriorated neighborhood collection systems on an emergency basis throughout the City. DESCRIPTION/SCOPE: This project consists of sanitary sewer cleaning and television inspection in support of rehabilitation. The contract duration for this project is 540 calendar days. | | | | | |
| LOCATIC | LOCATION: The project area is generally bounded by the City Limits. | | | | | |
| BIDS: Fo | our (4) bids were received | on May 10, 2007 for this proje | ect as follo | ows: | | |
| | Bidder Bid Amount | | | | | |
| 1. Chief Solutions, Inc. \$813,300.00 2 Specialized Maintenance \$839,700.00 3. Shumaker-Harvey Equipment Co., Inc., DBA She-Co, Inc. \$862,000.00 4. CleanServe, Inc. \$935,000.00 | | | | | | |
| File/Proid | ect No. WW 4277-35 | REQUIRED AU | THORIZA | TION | | RBW172 |
| F&A Dire | | Other Authorization: | | Other Authorization | | MOT |
| | | | | Jeff Taylor, Deputy D Public Utilities Divis | | |

| Date | Subject: Contract Award fo Television Inspect WBS# R-000266-0 | Originator's Initials | Page 2 of 2 | | | | |
|---|---|--|---------------------|-------------------|--|--|--|
| <u>AWARD</u> : It is recommended that this construction contract be awarded to Chief Solutions, Inc. with a low bid of \$813,300.00, and that Addendum No. 1, dated 04/16/2007 and Addendum No. 2, dated 05/09/2007 be made part of this contract. | | | | | | | |
| PROJECT COST: | The total cost of this project | is \$871,165.00.00 to be appropriated as follo | ws: | | | | |
| • Co • Pr | d Amount ontingencies oject Management ogineering Testing Services | \$813,300.00 \$40,665.00 \$12,200.00 \$5,000.00 | | | | | |
| Engineering Testin | g Services will be provided by | y ATSER, L.P., under a previously approved | contract. | | | | |
| M/WSBE PARTICIPATION: The low bidder has demonstrated a good faith effort to comply with the M/WBE goals of the Texas Water Development Board. No City M/WSBE participation goal has been established for this project. All known rights-of-way and easements required for this project have been acquired. | | | | | | | |
| ju ^m P MSM:JT:JGM:RK | Los :FOS:mf | | | | | | |
| cc: Marty Stein Jeff Taylor Susan Bandy, Velma Laws Michael Ho, P File No. WW | .E. | | | | | | |
| F&A 011.C REV. 1/92 7530-0100-402-00 | | I:\FORN | IS\RCA\RCAAWARD.GEN | (Rev. 04/18/2001) | | | |

| REQUEST FOR | R COUNCIL ACTION |
|-------------|------------------|
|-------------|------------------|

| SUBJECT: Contract Award for Sar Television Inspection in WBS# R-000266-0110 | n Support of Rehabilitation | | Page 1 of 2 | Agenda Item # 27 | | |
|---|--------------------------------|-----------------------------------|---|------------------------|--|--|
| FROM (Department or other point | t of origin): | Originat | ion Date | Agenda Date | | |
| Department of Public Works and Er | ngineering | | | FEB 2 7 2008 | | |
| DIRECTOR'S SIGNATURE Multe Marcotte, P.E., DEE, D | | Council District affected: All | | | | |
| For additional information contact:Date and identification of prior authorizing Council action:Joseph G. Majdalani, P.E.N/ASenior Assistant DirectorPhone: (713) 641-9182 | | | | | | |
| RECOMMENDATION: (Summary) |) | | | | | |
| Accept low bid, award construction | contract, and appropriate fund | ls. | | | | |
| Amount and Source of Funding: \$826,715.00 from Water and Sewer System Consolidated Construction Fund No. 8500. This project is eligible for low interest funding through the State Revolving Fund (SRF), Tier III.F&A Budget: Multiple | | | | | | |
| SPECIFIC EXPLANATION: This project is part of the Neighborhood Sewer Rehabilitation Program and is required to renew/replace various deteriorated neighborhood collection systems on an emergency basis throughout the City. DESCRIPTION/SCOPE: This project consists of sanitary sewer cleaning and television inspection in support of rehabilitation. | | | | | | |
| The contract duration for this project LOCATION : The project area is gen | | mits. | | | | |
| BIDS: Three (3) bids were received | on August 16, 2007 for this p | project as f | follows: | | | |
| Bidder | | | Bid Amou | <u>nt</u> | | |
| 1. Compliance EnviroSystems, L.L.C. \$771,563.50 2. CleanServe, Inc. \$979,024.00 3. Chief Solutions, Inc. \$999,424.28 | | | 00 | | | |
| File/Proiect No. WW 4277-36 | REQUIRED AU | THORIZA | TION | CUIC#20RBW175 | | |
| F&A Director: | Other Authorization: | | Other Authorizati | | | |
| | | | Jeff Taylor, Depu Public Utilities D | | | |

| Date | Subject: Contract Award for S Television Inspection WBS# R-000266-01 | Originator's Initials | Page 2 of 2 | |
|---------------------------|--|--|----------------------|-------------------|
| of \$771,563.50 | | contract be awarded to Compliance Er 07/18/2007, Addendum No. 2, dated 0 07 be made part of this contract. | | |
| PROJECT CO | ST: The total cost of this project is | \$826,715.00 to be appropriated as follows | lows: | |
| • | Bid Amount | \$771,563.50 | | |
| • | Contingencies | \$38,578.18 | | |
| • | Project Management | \$11,573.32 | | |
| • | Engineering Testing Services | \$5,000.00 | | |
| Engineering Te | esting Services will be provided by 7 | Ferracon Consultants, Inc. under a pre | viously approved cor | itract. |
| | | emonstrated a good faith effort to comp ticipation goal has been established for | | goals of the Texa |
| All known righ | ts-of-way and easements required for | or this project have been acquired | | |
| 7 III Kilowii Hgil | is-or-way and easements required it | si uns project nave been acquired. | | |
| | | | | |
| | | | | |
| | | | | |
| | | | | |
| | | | | |
| TITM | pt-Jes | | | |
| MSM:JT:JGM: | | | | |
| cc: Marty Steir | | | | |
| Jeff Taylor Susan Banc | dy, CPA | | | |
| Velma Law | | | | |
| Michael Ho File No. W | • | | | |
| | | | | |
| | | | | |

REQUEST FOR COUNCIL ACTION

| | SUBJECT: Contract Award for W Rehabilitation and Re WBS# R-000266-0115 | newal | | Page 1 of 2 | Agenda Item # 28 | |
|--------|--|----------------------------------|--------------------|---|---------------------|--|
| | FROM (Department or other poin | t of origin): | Originat | ion Date | Agenda Date | |
| | Department of Public Works and E | ngineering | | | FEB 2 7 2008 | |
| Н Л | DIRECTOR'S SIGNATURE Mulant 21 6 Michael S. Marcotte, P.E., DEE, D | | Council All | District affected: | | |
| | For additional information contac | st: | Date an Council | d identification of prio | r authorizing | |
| | Joseph G. Majdalani, P.E. Senior Assistant Director Ph | none: (713) 641-9182 | | N/A | | |
| | <u>RECOMMENDATION</u> : (Summary |) | | | | |
| | Accept low bid, award construction | n contract, and appropriate fund | ls. | | | |
| | Amount and Source of Funding: \$785,619.00 from Water and Sewer System Consolidated Construction Fund No. 8500. This project is eligible for low interest funding through the State Revolving Fund (SRF), Tier III. | | | | | |
| | SPECIFIC EXPLANATION : This project is part of the Neighborhood Sewer Rehabilitation Program and is required to renew/replace various deteriorated neighborhood collection systems on an emergency basis throughout the City. | | | | | |
| | DESCRIPTION/SCOPE : This project consists of sanitary sewer rehabilitation by point repair method. The contract duration for this project is 180 calendar days. | | | | | |
| | LOCATION : The project area is generally bounded by the City Limits. | | | | | |
| | BIDS: Two (2) bids were received | on September 6, 2007 for this | project as | follows: | | |
| | Bidder Bid Amount | | | | | |
| | 1. Standard Cement Materials, Inc.\$728,280.532. Troy Construction, L.L.P.\$760,515.75 | | | | | |
| ļ | File/Project No. WW 4235-38 | REQUIRED AU | HORIZA | TION (| CUIC# 20RBW207 | |
| | F&A Director : Budget | Other Authorization: | | Other Authorization: | Mot | |
| | This | | | Jeff Taylor, Deputy I Public Utilities Divis | | |

I:\FORMS\RCA\RCAAWARD.GEN (Rev. 04/18/2001)

| Date | Subject: Contract Award for Wastewater Collection System Rehabilitation and Renewal | Originator's Initials | Page 2 of 2 |
|------|--|--------------------------|----------------|
| | WBS# R-000266-0115-4 | | |

AWARD: It is recommended that this construction contract be awarded to Standard Cement Materials, Inc. with a low bid of \$728,280.53, and that Addendum No. 1, dated 08/21/2007 be made part of this contract.

PROJECT COST: The total cost of this project is \$785,619.00 to be appropriated as follows:

| ٠ | Bid Amount | \$728,280.53 |
|---|------------------------------|--------------|
| • | Contingencies | \$36,414.03 |
| • | Project Management | \$10,924.44 |
| • | Engineering Testing Services | \$10,000.00 |

Engineering Testing Services will be provided by Rone Engineering Services, LTD. under a previously approved contract.

M/WSBE PARTICIPATION: The low bidder has demonstrated a good faith effort to comply with the M/WBE goals of the Texas Water Development Board. No City M/WSBE participation goal has been established for this project.

All known rights-of-way and easements required for this project have been acquired.

MSM:JT:JGM:RK:FOS:mf

cc: Marty Stein Jeff Taylor Susan Bandy, CPA Velma Laws Michael Ho, P.E. File No. WW 4235-38

REQUEST FOR COUNCIL ACTION

| | SUBJECT: Construction contract with | REQUEST FOR COUNCIL ACT | | O-t- | D | A |
|----|--|--|-------------|-------------------|----------------|------------------------|
| | People Mover Phase 3, Package 1 – Util Intercontinental Airport/Houston; Projec 01. | ities Relocation at George Bush | | Category # 7 | Page 1 of 2 | Agenda Item # 29 |
| | FROM (Department or other point of | origin): | Oriai | nation Date | Agend | a Date |
| | Houston Airport System | | - | ary 1, 2008 | | |
| | I J | 0 | | | FE | B 2 7 2008 |
| | DIRECTOR'S SIGNATURE: | Kac. | Coun | cil District affe | ected: | |
| 1A | , , , , , , , , , , , , , , , , , , , | | | В | | |
| d | | Jan | | | | |
| H | For additional information contact: | | Date | and identificat | ion of pri | or authorizing |
| | Eric R. Potts Wer Phone: | 281-233-1999 | | cil action: | ion or pri | or authorizing |
| | John S. Kahl | 281-233-1941 | N/A | | | |
| | | | | | | |
| | AMOUNT & SOURCE OF FUNDING: | | | appropriation | s: | |
| | CIP No. A-0354.17.3 \$2,454,589.00 H | IAS-Consd2004AMT (8203) | N/A | | | |
| | | | | | | |
| | | | | | | |
| | RECOMMENDATION: (Summary) | | | | | |
| | Enact an ordinance to award a const appropriate the necessary funds to finan | | r, LLC | in the amour | nt of \$2,2 | 251,916.00 and |
| | SPECIFIC EXPLANATION: | 2 | | A | | |
| | PROJECT LOCATION: Terminals "A' | ' and "B" at George Bush Intercontin | iental A | Airport/Houston | l. | |
| | <u>PROJECT SUMMARY</u> : Project 536H from Terminal "B" to Terminal "A". T and the construction of temporary driv permit the construction of the guideway | his project consists of installation of ing lanes along the North Terminal | a new Road. | water line, san | itary sewe | er line, gas line |
| | The full contract term is 120 days. D Kassabaum, LP. | Design and contract document prepa | ration | was conducted | by Hellr | nuth, Obata & |
| | BIDS DATE: Bids were received on Oc | ctober 18, 2007, as follows: | | | | |
| | W. W. Webber, LLC | \$2,251,916.00 | | | | |
| | | | | | | |
| | | | | | n | . |
| | | REQUIRED AUTHORIZATION | l | | | NDT |
| | F&A Budget: | Other Authorization: | | Other Authori | zation: | |
| 1 | | | | | | |

F&A 011.AREV. 12/94 7530-0100403-00

N. AND

144-DU-536H-CONST AWARD RCA.DOC

| ENGINEERING TESTING SER Associates, Inc. under existing gen PROJECT COST: The total at \$2,251,916.00 \$ 112,596.00 \$ 56,298.00 \$ 33,779.00 \$2,454,589.00 M/WSBE PARTICIPATION: Th and 3.0% SBE goal set for this pro Firm Rozco Contracting, Inc. (MBE) Jimerson Underground, Inc. (WBF | neral geotechnical and testi mount to be appropriated i Construction Contrac 5% Construction Con 2 ½% Engineering T 1 ½% Overhead and TOTAL COST the following certified firms oject, for a total of 22.0% : | ng services Contract No. s as follows: et Services ntingency esting Services Salary Recovery for City s have been submitted to Type of Work on & Paving tin & Sanitary Sewer | 53699 Depa | 9 for \$56,298.00. rtment Il the 14.0% MB <u>Amount</u> 346,000.00 | E, 5.0% WB <u>% of Bid</u> 15.36 % |
|---|--|--|---------------|--|--|
| and 3.0% SBE goal set for this pro Firm Rozco Contracting, Inc. (MBE) | eject, for a total of 22.0% : Excavatio | Type of Work on & Paving iin & Sanitary Sewer | \$ | Amount 346,000.00 | % of Bid |
| Rozco Contracting, Inc. (MBE) | | on & Paving in & Sanitary Sewer | | 346,000.00 | 15.36 % |
| e , , , , , , , , , , , , , , , , , , , | | in & Sanitary Sewer | | · · | |
| | | Total | \$ | $\frac{220,000.00}{566,000.00}$ | <u>9.77 %</u> <u>25.13</u> % |
| RMV:ERP:JSK:RLN Attachments cc: Ms. Marty Stein Mr. Anthony W. Hall, Jr. Mr. Arturo G. Michel Ms. Velma Laws Mr. Lawrence E. Sturm | Mr. Richard M. Vacar Mr. Dave Arthur Mr. Eric R. Potts Ms. Kathy Elek Mr. Robert L. Nesbett | Mr. Carlos Ortiz Mr. Frank D. Crouch Mr. John S. Kahl Mr. Adil Godiwalla Mr. Aleks Mraovic | | | - |

MOTION NO. 2008 0132

MOTION by Council Member Clutterbuck that the following items be

postponed for two weeks:

30- 30 A-31

Item 36 - WRITTEN Motion by Council Member Clutterbuck to amend

FEB 2 7 2000

- Item 55C below: I move to amend Item 55C, revisions to Chapter 45 in section 45-163 to strike the existing number 1 and in lieu of add a new number 1 that reads: "Would require a number of off-street parking spaces pursuant to Article VIII of Chapter 26 of this Code that is greater by 100 percent or more than the number of off street parking spaces provided under the current use of the parcel;"
- Item 36A WRITTEN Motion by Council Member Lawrence to amend Item 55C below:

Replace multi family residential development in Sec. 45-163 with residential development and to add the definition of Residential to Sec. 45-162 as follows:

Residential shall mean pertaining to the use of land for premises that contain habitable rooms for nontransient occupancy and that are designed primarily for living, sleeping, cooking and eating therein. A premises that is designed primarily for living, sleeping, cooking and eating therein will be deemed to be residential in character unless it is actually occupied and used exclusively for other purposes. Hotels, suites hotels, motels and day care centers shall not be considered to be residential

- Item 36B WRITTEN Motion by Council Member Garcia to amend Item 55C below: I move to modify section 45-163(3) by omitting the words "with two-way traffic."
- Item 36C Ordinance Amending Chapter 45 of The Code of Ordinances, Houston, Texas, relating to high-density multi-family development on two-way, two-lane local and collector streets

Seconded by Council Member Khan and carried.

Mayor White, Council Members Lawrence, Johnson, Clutterbuck, Adams, Sullivan, Khan, Holm, Rodriguez, Brown, Lovell, Noriega, Green and Jones voting aye Nays none

Council Member Garcia out of the City on City business

PASSED AND ADOPTED this 13th of February, 2008.

Pursuant to Article VI, Section 6 of the City Charter, the effective date of the foregoing motion is February 19, 2008.

matussel

City Secretary



MOTION NO. 2008 0131

MOTION by Council Member Clutterbuck that the following item be postponed

for two weeks:

Item 33 - Ordinance Amending Chapter 40 of the Code of Ordinances, Houston, Texas, relating to the acceptance of existing alleys by the City

Seconded by Council Member Khan and carried.

Mayor White, Council Members Lawrence, Johnson, Clutterbuck, Sullivan, Khan, Holm, Rodriguez, Brown, Lovell, Noriega and Green voting aye Nays none Council Members Adams and Jones absent

Council Member Garcia out of the City on City business

PASSED AND ADOPTED this 13th of February, 2008.

Pursuant to Article VI, Section 6 of the City Charter, the effective date of the foregoing motion is February 19, 2008.

matusel

City Secretary

| SUBJECT: Amendment of Chapter 40, Article XV of the Code Ordinances. | e of Categ # | ory 3 | Page Agenda Item |
|--|---|--|--|
| FROM (Department or other point of origin): Department of Public Works and Engineering | Origination Date ノー ろしー C | 8 | Agenda Date FEB 0 6 - 2008 |
| DIRECTOR'S SIGNATURE: Michael S. Marcotte, Director | Council District a All | ffected: | F EB 1 3 2008 FEB 2 7 2008 |
| For additional information contact:Andrew F. IckenPhone: (713) 837-0510Deputy Director | Date and identific Council action: None | ation of prio | r authorizing |
| RECOMMENDATION: (Summary) It is recommended that City Chapter 40 of the Code of Ordinances by adding a new Divis property abutting an alley may petition the city to accept the a | ion 5 to provide a | procedure w | |
| Amount and Source of Funding: N/A | | | F&A Budget: |
| The Public Works and Engineering Department has prep approximately 130 miles of dedicated public alleys. Howev accepted as public use alleys for which public services are pro- designated as private use alleys for which public services are provided include drainage maintenance, pavement maintenance a public right of way. | ver, approximately wided, while appro not provided. Exan | v 5.6 miles o eximately 124 nples of public | f the alleys have been .4 miles of the alleys are c services which may be |
| The proposed amendment has been prepared in response existing alleys. The amendment adopts a petition process for be accepted by the City for public services. The application predubic Works and Engineering Department (PWE). The applic information identifying existing encroachments, and other Requirements for acceptance include the following: Meet the minimum standards set forth by PWE in the I use. Remove encroachments into the alley within 30 days The City is not obligated to accept any alley; determination | property owners the ocedure is initiated cant is required to relevant informat nfrastructure Design following acceptar | hat abut the a I through sub submit field su ion as speci gn Manual for nce by the Ci | alley to request the alley mittal of a petition to the urveys, title instruments, fied in the ordinance. r public alleys for public ty. |
| The ordinance states that PWE shall maintain an inventory of accessible to the public. A list of dedicated alleys that the C 2008 is attached to the ordinance as Exhibit A. The list wi corrected information is submitted to PWE for the existing all | existing alleys withi ity has accepted f Il be maintained b | n the City and or public sen | such inventory shall be vices effective January |
| The amendments were reviewed by the Regulation, Developm 17, 2008. The Committee unanimously recommended the ar | | | |
| REQUIRED AUTHORIZATION CUIC ID #20AF | 115 | | |

F&A Director:

Planning & Development Services

C 0 Andrew F. Icken **Deputy Director**

Other Authorization:

Other Authorization:

=&A 011.A REV. 3/94 7530-0100403-00

24,758.2 4



City of Houston, Texas, Ordinance No. 2008-_____

AN ORDINANCE AMENDING CHAPTER 40 OF THE CODE OF ORDINANCES, HOUSTON, TEXAS, RELATING TO THE ACCEPTANCE OF EXISTING ALLEYS BY THE CITY; CONTAINING FINDINGS AND OTHER PROVISIONS RELATING TO THE FOREGOING SUBJECT; PROVIDING FOR SEVERABILITY; AND DECLARING AN EMERGENCY.

* * * * *

WHEREAS, Sections 212.011 and 212.048 of the Texas Local Government Code provide that the approval of a plat by a municipality does not constitute acceptance of any proposed dedication for public use, and does not impose on the municipality any duty requiring the maintenance or improvement thereof; and

WHEREAS, the question of whether alleys within the City have been accepted for public use is not easily answered, and the uncertainty of status can be a source of confusion for persons owning property abutting such alleys, persons using such alleys, and persons performing utility, traffic control, and emergency services in such alleys; and

WHEREAS, alleys contribute to public welfare by providing additional access, areas for utility placement, and drainage, and by improving traffic congestion, and for these reasons should be encouraged; and

WHEREAS, it would be advisable for citizens to be able to determine the status of alleys, and whether they are for private access or public use rights-of-way; and

WHEREAS, it also would be advisable to provide a method by which abutting property owners could petition the City to accept an existing alley for public use; NOW, THEREFORE,

BE IT ORDAINED BY THE CITY COUNCIL OF THE CITY OF HOUSTON, TEXAS:

Section 1. That the findings contained in the preamble of this Ordinance are

determined to be true and correct and are hereby adopted as a part of this Ordinance.

Section 2. That Division 2 of Article XV of Chapter 40 of the Code of

Ordinances, Houston, Texas, is hereby amended by adding new Sections 40-342.1 and

40-342.2 that read as follows:

"Sec. 40-342.1. Acceptance of existing alleys for public use.

(a) *Purpose.* The purpose of this division is to provide a procedure alternative to provisions of section 40-342 of this Code whereby the owners of property abutting an alley (*'applicants'*) may petition the city to accept the alley for public purposes.

- (b) Scope. This section does not apply to:
- (1) Service drives or other routes that serve the principal purpose of providing access for a single property;
- (2) Public streets; or
- (3) Any alley that has been duly accepted by the city by any other method.

(c) No abridgement or limitation on deed restrictions. With respect to private individuals and entities, this section and/or the city's decision to accept and maintain an alley hereunder does not abridge or limit any current or future deed restrictions that apply to such alley or any easement or right of way adjacent to the alley.

(d) *Petition--form.* The applicants seeking city acceptance of an alley for public use shall submit to the city engineer a petition in the form promulgated therefor by the director of public works and engineering or his designee, who may revise the petition form from time to time as he deems appropriate.

(e) *Petition--number of applicants.* For the city engineer to consider such a petition, the minimum number of applicants required to sign the petition shall be as follows:

- (1) If the alley was dedicated to public use by a recorded plat or instrument, 51% of all persons owning property abutting the alley, on a block-by-block basis, between two streets; or
- (2) If the alley was not dedicated to the public by a recorded plat or separately recorded instrument, 100% of all persons owning property abutting the alley on a block-by-block basis, between two streets.

(f) *Petition—required accompaniments.* Along with the signed petition, the applicants must provide the following:

- (1) Copies of recorded instruments vesting title in all property owners abutting the alley;
- (2) If there are any city-owned signs or markers in the alley, photographs of such signs or markers;
- (3) If any fence, structure or other item of private property (other than property owned by private utilities) encroaches into the alley, the written agreement of the owner of such structure or property to move same, as required by subsection (i) of this section;
- (4) A list of city services to be provided in the alley that the applicants are requesting, if any;
- (5) Any other proof of ownership as deemed necessary by the city engineer; and
- (6) Upon request by the city engineer, a boundary and a topographic survey by a surveyor licensed to practice in the State of Texas showing improvements, easements, rights-of way, drainage, utilities, water lines, sanitary sewers, storm sewers, ditches, culverts, encroachments, and extent and type of pavement surface.

(g) *Standards.* In order to be accepted by the city, an alley must meet the standards set forth in the Infrastructure Design Manual, as promulgated and revised from time to time by the public works and engineering department, unless the city engineer determines that it is necessary or appropriate to alter or waive one or more standards with respect to a particular alley, if in the public interest to provide public access.

(h) Acceptance. The city is not obligated to accept any alley. The determination of whether the city will accept an alley shall be made by the city engineer, whose decision shall be final. When an application is denied, no subsequent application for acceptance of the same alley shall be eligible for consideration for at least one year, unless this limitation is waived by the city engineer for good cause. (i) *Removal of encroachments.* The owner of any fence, structure or other item of private property (other than property owned by private utilities) that encroaches into the alley shall remove same within 30 days following acceptance of the alley by the city.

Sec. 40-342.2. Inventory of alleys.

The department of public works and engineering shall make reasonable efforts to maintain an inventory of alleys within the city, to determine whether such alleys are accepted for public use or are for private access, and to maintain such inventory in a form that is accessible to the public. A copy of the inventory shall be maintained on file in the office of the city engineer."

Section 4. A list of the dedicated alleys that the City has accepted for maintenance and public use at the time of passage and approval of this Ordinance is attached as **Exhibit A** to this Ordinance.

Section 5. That, if any provision, section, subsection, sentence, clause, or phrase of this Ordinance, or the application of same to any person or set of circumstances, is for any reason held to be unconstitutional, void or invalid, the validity of the remaining portions of this Ordinance or their application to other persons or sets of circumstances shall not be affected thereby, it being the intent of the City Council in adopting this Ordinance that no portion hereof or provision or regulation contained herein shall become inoperative or fail by reason of any unconstitutionality, vainness or invalidity of any other portion hereof, and all provisions of this Ordinance are declared to be severable for that purpose.

Section 6. That there exists a public emergency requiring that this Ordinance be passed finally on the date of its introduction as requested in writing by the Mayor; however, in the event that the Mayor fails to sign this Ordinance within five days after its

- 4 -

passage and adoption, it shall take effect in accordance with Article VI, Section 6, Houston City Charter.

PASSED AND ADOPTED this the ____ day of _____, 2008.

APPROVED this the ____ day of _____, 2008.

Mayor of the City of Houston

Pursuant to Article VI, Section 6, Houston City Charter, the effective date of the foregoing Ordinance is ______.

City Secretary

APPROVED AS TO FORM:

ierlenga Assistant City Attorney Sehior

Requested by the City Council Committee on Regulation, Development on Neighborhood Protection

Houston Alleys Accepted By the City Of Houston For Maintenance

| of Parallel Streets) Parallel To Parallel To Beginning Ending Length Key Map Date Accepted* Houston Heights (3) 300 W 20th W 20th W 20th Rutland Ashland 624 452V N/A 600 W 20th W 20th W 21th Rutland Ashland 639 452V N/A 610 W 20th W 21th Rutendo Ashland 639 452V N/A 610 W 20th W 21th Rutendow Benbrook Lesue Ann 786 413Y 06/2005 N/A Stabler Carla Rittenhouse Lesue Ann 786 413Y 06/2005 3000 Essex Terrace Westgrove Weslayan Essex Green 1428 4925 07/1973 3000 Bissonnet Wroxton Shepherd GreenBriar 637 492Y 06/1923 2000 Bissonnet Wroxton Shepherd GreenBriar 637 492Y 06/1923 2000 Wroxton Albans Shapherd GreenBriar 637 | Block No. | 1 | T | 1 | T | 1 | Тт | |
|--|--------------------|---------------|--|-----------|------------|------------|---------------|----------------|
| Jouston Heights (3) View Property and Property andevery Milton Stephe | | Parallel To | Parallel To | Beginning | Ending | Length | Key Man | Date Accented* |
| 300 W 19th W 20th W 20th Rutland Ashland 624 452V N/A 600 W 20th W 21th Rutland Ashland 639 452V N/A 600 W 20th W 21th Lawerance Nshepherd 610 452V N/A 7illa del Parque (2) N/A Carla Normeadow Benbrook Lesue Ann 786 413Y 06/2005 Willowick Place (2) Carla Rittenhouse Lesue Ann 786 413Y 06/2005 3000 Essex Terrace Sesex Terrace Essex Green 1428 492S 07/1973 2000 Bissonnet Wroxton Shepherd GreenBriar 637 492Y 06/1923 2100 Bissonnet Wroxton Kent Hazard Hazard 468 492Z 06/1923 2000 Wroxton Albars Shepherd S220 06/1923 06/1923 2000 Wroxton Albars Shepherd GreenBriar 637 492Y 06/1923 2000 Wroxton Albars | | | 1 | 1 | 1 | Lengui | | Date Accepted |
| 300 W 20th W 21th Rutland Asthand 639 452.v N/A 600 W 20th W 21th Rutland Asthand 639 452.v N/A 600 W 20th W 21th Rutland N Shephard 610 452.v N/A 7 Max Carla Normeadow Benbrook Lesue Ann 786 413.y 06/2005 N/A Stabler Carla Rittenhouse Benbrook Benbrook 1428 492.S 07/1973 2700 Essex Terrace Westgrove Weslayan Essex Terrace 293 402.S 07/1973 2700 Essex Green Westgrove Weslayan Essex Terrace 293 402.S 07/1973 2100 Bissonnet Wroxton Shepherd GreenBriar 637 492.Y 06/1923 2100 Bissonnet Wroxton Kent Hazard 468 492.Z 06/1923 1900 Bissonnet Wroxton Kent Hazard 468 492.Z 06/1923 2100 Wroxton A | | | | Rutland | Ashland | 624 | 4501 | N1/ A |
| 600 W 20th W 21th Lawerance N Shepherd 610 452 N/A /illa del Parque (2) N/A Carla Normeadow Benbrook Lesue Ann 786 413Y 06/2005 N/A Stabler Carla Rittenhouse Lesue Ann 954 413Y 06/2005 Villowick Place (2) 3000 Essex Terrace Westayan Essex Terrace Essex Green 1428 492S 07/1973 2700 Essex Green Westayan Essex Terrace GreenBriar 637 492Y 06/1923 2100 Bissonnet Wroxton Shepherd GreenBriar 637 492Y 06/1923 2000 Bissonnet Wroxton Hazard Hazard 468 492Z 06/1923 1000 Bissonnet Wroxton Ashby Kent 488 492Z 06/1923 1000 Bissonnet Wroxton Ashby Kent 488 492Z 06/1923 1000 Wroxton Albans Shepherd GreenBriar 637 532D 06/1923 | | | | | | | | |
| Total: 1873 fbs, 0.35 Miles /illa del Parque (2) NA Carla Normeadow Benbrook Lesue Ann 766 413Y 06/2005 N/A Stabler Carla Rittenhouse Benbrook 954 413Y 06/2005 Villowick Place (2) 3000 Essex Terrace Westgrove Weslayan Essex Green 1428 492S 07/1973 2700 Essex Green Westgrove Weslayan Essex Green 293 492S 07/1973 2100 Bissonnet Wroxton Shepherd GreenBriar 637 492Y 06/1923 2100 Bissonnet Wroxton Shepherd GreenBriar 637 492Y 06/1923 2000 Bissonnet Wroxton Kent Hazard 468 492Z 06/1923 2000 Wroxton Albans Shepherd GreenBriar 637 532C 06/1923 2000 Wroxton Sunset Witon Shepherd 522 492Y 06/1923 2000 Wroxton Albans Shepherd 522 532D 06/1923 2000 Wroxton Albans Shepherd | | | | | | | | |
| Avia Carla N/A Stabler Normeadow Carla Benbrook Rittenhouse Lesue Ann Benbrook 786 954 132Y 413Y 413Y 06/2005 06/2005 Villowick Place (2) 3000 Essex Terrace 2700 Essex Green Westgrove Weslayan Weslayan Essex Terrace 293 1428 492S 07/1973 2000 Essex Green Westgrove Weslayan Essex Green 1428 492S 07/1973 2000 Bissonnet Wroxton Shepherd GreenBriar 637 492Y 06/1923 2000 Bissonnet Wroxton Shepherd Stepherd 522 492Y 06/1923 2000 Bissonnet Wroxton Kent Hazard 488 492Z 06/1923 1800 Bissonnet Wroxton Ashby Kent 488 492Z 06/1923 2000 Wroxton Albans Hazard Witon 5202 06/1923 2100 Wroxton Albans Shepherd 522 532D 06/1923 2100 Wroxton Albans Kent Hazard 470 532D 06/1923 2100 Wroxton Albans | 000 | VV 2011 | VV Z TUT | Lawerance | N Shepheru | | | |
| N/A Carla N/A Stabler Normeadow Carla Benbrook Rittenhouse Lesue Ann Benbrook 786 Lesue Ann Benbrook 413Y A13Y 06/2005 06/2005 Villowick Place (2) 3000 Essex Green 3000 Essex Terrace 2700 Essex Green Westgrove Westayan Westayan Essex Terrace 1428 492S 07/1973 2700 Essex Green Westgrove Westayan Westayan Essex Terrace Westayan Essex Green 1428 492S 07/1973 Couthampton (38) Uroxton Shepherd GreenBriar 637 492Y 06/1923 2000 Bissonnet Wroxton Shepherd Stez 468 492Z 06/1923 2000 Bissonnet Wroxton Albans Shepherd 522 4682Y 06/1923 1600 Bissonnet Wroxton Albans Shepherd GreenBriar 637 532C 06/1923 2000 Wroxton Albans Shepherd GreenBriar 637 532D 06/1923 2000 Wroxton Albans Kent Hazard 470 532D 06/1923 2000 Wroxton Albans Sunset | | | | | | 10tal: 187 | / 3 TIS, U.35 | Willes |
| N/A Carla N/A Stabler Normeadow Carla Benbrook Rittenhouse Lesue Ann Benbrook 786 Lesue Ann Benbrook 413Y A13Y 06/2005 06/2005 Villowick Place (2) 3000 Essex Green 3000 Essex Terrace 2700 Essex Green Westgrove Westayan Westayan Essex Terrace 1428 492S 07/1973 2700 Essex Green Westgrove Westayan Westayan Essex Terrace Westayan Essex Green 1428 492S 07/1973 Couthampton (38) Uroxton Shepherd GreenBriar 637 492Y 06/1923 2000 Bissonnet Wroxton Shepherd Stez 468 492Z 06/1923 2000 Bissonnet Wroxton Albans Shepherd 522 4682Y 06/1923 1600 Bissonnet Wroxton Albans Shepherd GreenBriar 637 532C 06/1923 2000 Wroxton Albans Shepherd GreenBriar 637 532D 06/1923 2000 Wroxton Albans Kent Hazard 470 532D 06/1923 2000 Wroxton Albans Sunset | Villa del Parque (| 2) | | | | | | |
| N/A Stabler Carla Rittenhouse Benbrook 954 413Y 06/2005 Villowick Place (2) 3000 Essex Terrace Westgrove Westgrove Weslayan Essex Terrace 293 4925 07/1973 2700 Essex Green 200 Bissonnet Wroxton Shepherd GreenBriar 637 492Y 06/1923 2100 Bissonnet Wroxton Shepherd GreenBriar 637 492Y 06/1923 2000 Bissonnet Wroxton Hazard Hazard 468 492Z 06/1923 1900 Bissonnet Wroxton Kent Hazard 468 492Z 06/1923 1900 Wroxton Albans Shepherd GreenBriar 637 532C 06/1923 2000 Wroxton Albans Hazard Wilton 470 532D 06/1923 1900 Wroxton Albans Kent Hazard 470 532D 06/1923 2000 Albans Sunset Sunset Wilton Shepherd 522 532C 06/192 | | | Normeadow | Benbrook | Lesue Ann | 786 | 413Y | 06/2005 |
| Villowick Place (2) 3000 Essex Terrace 2700 Essex Green Westgrove Weslayan Weslayan Essex Green 1428 492S 07/1973 Southampton (38) Essex Green Weslayan Essex Green 1428 492S 07/1973 2100 Essex Green Weslayan Essex Green 637 492Y 06/1923 2100 Bissonnet Wroxton Shepherd GreenBriar 637 492Y 06/1923 2000 Bissonnet Wroxton Hazard Hazard 468 492Z 06/1923 2000 Bissonnet Wroxton Kent Hazard 468 492Z 06/1923 2000 Wroxton Albans Shepherd GreenBriar 637 532C 06/1923 2000 Wroxton Albans Hazard Witon 532D 06/1923 2000 Wroxton Albans Hazard 470 532D 06/1923 2000 Wroxton Albans Kent Hazard 470 532D 06/1923 2000 Albans Sunset Milton S | N/A | Stabler | | | | | | |
| Villowick Place (2) 3000 Essex Terrace 2700 Essex Green Westgrow Westgran Westgran Essex Terrace Westgran Essex Green 1428 293 492S 492S 07/1973 07/1973 Total: 1721 fts, 0.33 Miles second Essex Terrace Westgran 1428 492S 07/1973 Total: 1721 fts, 0.33 Miles second Essex Terrace Sesex Green 637 492Y 06/1923 2000 Bissonnet Wroxton Shepherd 522 492Y 06/1923 100 Bissonnet Wroxton Hazard Hazard 468 492Z 06/1923 100 Bissonnet Wroxton Kent Hazard 468 492Z 06/1923 2000 Wroxton Albans Shepherd GreenBriar 637 532C 06/1923 2000 Wroxton Albans Hazard Wilton 470 532D 06/1923 2000 Albans Sunset Sunset Sunset Hazard 468 532D 06/1923 200 | | | | | | | | |
| 3000 Essex Terrace 2700 Weslgrove Essex Terrace Weslgrove Essex Terrace Weslgrove Essex Green Weslgrove 293 492S 492S 07/1973 07/1973 Couthampton (38) 2200 Bissonnet Wroxton Shepherd GreenBriar 637 492Y 06/1923 2000 Bissonnet Wroxton Hazard Hazard 468 492Z 06/1923 1000 Bissonnet Wroxton Kent Hazard 468 492Z 06/1923 1000 Bissonnet Wroxton Kent Hazard 468 492Z 06/1923 2000 Wroxton Albans Shepherd GreenBriar 637 532C 06/1923 2000 Wroxton Albans Shepherd GreenBriar 637 532C 06/1923 2000 Wroxton Albans Shepherd GreenBriar 637 532C 06/1923 2000 Wroxton Albans Sunset Wilton Shepherd 532D 06/1923 2000 | | | | | | | , | |
| 2700 Essex Green Weslayan Essex Terrace Essex Green 293 4925 07/1973 Total: 1721 fts, 0.33 Miles Southampton (38) 2200 Bissonnet Wroxton Shepherd GreenBriar 637 492Y 06/1923 2100 Bissonnet Wroxton Witon Shepherd 522 492Y 06/1923 1900 Bissonnet Wroxton Kent Hazard 468 492Z 06/1923 1800 Bissonnet Wroxton Ashby Kent 468 492Z 06/1923 2000 Wroxton Albans Shepherd GreenBriar 637 532C 06/1923 2000 Wroxton Albans Hazard Witon Shepherd 532D 06/1923 2000 Wroxton Albans Kent Hazard 470 532D 06/1923 2000 Albans Sunset Shepherd GreenBriar 637 532C 06/1923 2000 Albans Sunset Hazard Witon 532D 06/1923 | | | | | | | | |
| 2700 Essex Green Weslayan Essex Terrace Essex Green 293 492S 07/1973 Total: 1721 fts, 0.33 Miles Southampton (38) | 3000 | Essex Terrace | Westgrove | Weslayan | Weslayan | 1428 | 492S | 07/1973 |
| Total: 1721 fts, 0.33 Miles Southampton (38) 2200 Bissonnet Wroxton Shepherd GreenBriar 637 492Y 06/1923 2000 Bissonnet Wroxton Wilton Shepherd 522 492Y 06/1923 2000 Bissonnet Wroxton Hazard Hazard 468 492Z 06/1923 1900 Bissonnet Wroxton Kent Hazard 468 492Z 06/1923 1800 Bissonnet Wroxton Ashby Kent 468 492Z 06/1923 2200 Wroxton Albans Shepherd GreenBriar 637 532C 06/1923 1900 Wroxton Albans Hazard Wilton 470 532D 06/1923 1900 Wroxton Albans Sunset Wilton Shepherd 522 532C 06/1923 2000 Albans Sunset Sunset Hazard Wilton 470 532D 06/1923 2000 Albans Sunset Hazard Wilton 468 532D | 2700 | Essex Green | Weslayan | - | • | | | |
| Southampton (38)2200 BissonnetWroxtonShepherdGreenBriar637492Y06/19232000 BissonnetWroxtonHazardHazard468492Z06/19232000 BissonnetWroxtonKentHazard468492Z06/19231900 BissonnetWroxtonKentHazard468492Z06/19232000 WroxtonAlbansShepherdGreenBriar637532C06/19232000 WroxtonAlbansShepherdGreenBriar637532D06/19232000 WroxtonAlbansHazardWiltonShepherd522532D06/19231900 WroxtonAlbansHazardWilton532D06/19231900 WroxtonAlbansKentHazard470532D06/19232000 WroxtonAlbansSunsetShepherdGreenBriar637532C06/19232000 AlbansSunsetShepherdGreenBriar637532C06/19232000 AlbansSunsetSunsetHazardWilton468532D06/19232000 AlbansSunsetKentHazard468532D06/19232000 AlbansSunsetQuenbyShepherdGreenBriar645532C06/19232000 SunsetQuenbyShepherdGreenBriar645532C06/19232000 SunsetQuenbyHazardWiltonShepherd511532D06/19232000 QuenbyD | | | - | | | | | |
| 2200 Bissonnet Wroxton Shepherd GreenBriar 637 492Y 06/1923 2100 Bissonnet Wroxton Wilton Shepherd 522 492Y 06/1923 2000 Bissonnet Wroxton Hazard Hazard 468 492Z 06/1923 1900 Bissonnet Wroxton Kent Hazard 468 492Z 06/1923 2000 Wroxton Albans Shepherd GreenBriar 637 532C 06/1923 2000 Wroxton Albans Hazard Wilton 470 532D 06/1923 2000 Wroxton Albans Kent Hazard 470 532D 06/1923 1800 Wroxton Albans Sunset Shepherd GreenBriar 637 532C 06/1923 2000 Albans Sunset Wilton Shepherd 522 532C 06/1923 2000 Albans Sunset Wilton Shepherd | 0 (1 ()) | | | | | | - | |
| 2100 Bissonnet Wroxton Wilton Shepherd 500 4321 00/1923 2000 Bissonnet Wroxton Hazard Hazard 468 4922 06/1923 1900 Bissonnet Wroxton Kent Hazard 468 4922 06/1923 1800 Bissonnet Wroxton Ashby Kent 468 4922 06/1923 2200 Wroxton Albans Shepherd GreenBriar 637 532C 06/1923 2100 Wroxton Albans Hazard Wilton 470 532D 06/1923 1900 Wroxton Albans Kent Hazard 470 532D 06/1923 1800 Wroxton Albans Sunset Shepherd GreenBriar 637 532C 06/1923 2000 Albans Sunset Shepherd GreenBriar 637 532C 06/1923 2000 Albans Sunset Kent Hazard 468 </td <td>• •</td> <td></td> <td></td> <td></td> <td></td> <td></td> <td></td> <td></td> | • • | | | | | | | |
| 2000 Bissonnet Wroxton Hazard Hazard 468 4927 06/1923 1900 Bissonnet Wroxton Kent Hazard 468 4922 06/1923 1800 Bissonnet Wroxton Ashby Kent Hazard 468 4922 06/1923 2200 Wroxton Albans Shepherd GreenBriar 637 532C 06/1923 2100 Wroxton Sunset Wilton Shepherd 522 532D 06/1923 2000 Wroxton Albans Hazard Wilton 470 532D 06/1923 1900 Wroxton Albans Kent Hazard 470 532D 06/1923 2000 Albans Sunset Shepherd GreenBriar 637 532C 06/1923 2000 Albans Sunset Wilton Shepherd 522 532C 06/1923 1000 Albans Sunset Kent Hazard 468 532D 06/1923 2000 Sunset Quenby Shepherd GreenBriar | | | | | | | 492Y | 06/1923 |
| 1900 Bissonnet Wroxton Kent Hazard 468 4922 06/1923 1800 Bissonnet Wroxton Ashby Kent 468 4922 06/1923 2200 Wroxton Albans Shepherd GreenBriar 637 532C 06/1923 2100 Wroxton Sunset Wilton Shepherd 522 532D 06/1923 2000 Wroxton Albans Hazard Wilton 470 532D 06/1923 1900 Wroxton Albans Kent Hazard 470 532D 06/1923 1800 Wroxton Albans Sunset Shepherd GreenBriar 637 532C 06/1923 2000 Albans Sunset Shepherd GreenBriar 637 532C 06/1923 2000 Albans Sunset Wilton Shepherd 522 532C 06/1923 1800 Albans Sunset Kent Hazard 468 532D 06/1923 2000 Sunset Quenby Shepherd GreenBriar <td></td> <td></td> <td></td> <td>Wilton</td> <td>Shepherd</td> <td>522</td> <td>492Y</td> <td>06/1923</td> | | | | Wilton | Shepherd | 522 | 492Y | 06/1923 |
| 1800 BissonnetWroxtonAshbyKent468492Z06/19232200 WroxtonAlbansShepherdGreenBriar637532C06/19232100 WroxtonSunsetWiltonShepherd522532D06/19232000 WroxtonAlbansHazardWilton470532D06/19231900 WroxtonAlbansKentHazard470532D06/19231900 WroxtonAlbansKentHazard470532D06/19232000 AlbansSunsetShepherdGreenBriar637532C06/19232100 AlbansSunsetSunsetShepherd522532C06/19232000 AlbansSunsetHazardWilton468532D06/19231800 AlbansSunsetKentHazard468532D06/19232000 AlbansSunsetAshbyKent468532D06/19232000 SunsetQuenbyShepherdGreenBriar645532C06/19232000 SunsetQuenbyWiltonShepherd521532D06/19232000 SunsetQuenbyHazardWilton532D06/19232000 QuenbyRobinhoodShepherdGreenBriar705532C06/19232000 QuenbyRobinhoodShepherdGreenBriar705532C06/19232000 QuenbyDunstanHazardWilton469532D06/19232000 RobinhoodTangleyDunstan< | | | | | Hazard | 468 | 492Z | 06/1923 |
| 2200 Wroxton Albans Shepherd GreenBriar 637 532C 06/1923 2100 Wroxton Sunset Wilton Shepherd 522 532D 06/1923 2000 Wroxton Albans Hazard Wilton 470 532D 06/1923 1900 Wroxton Albans Kent Hazard 470 532D 06/1923 1800 Wroxton Albans Kent Hazard 470 532D 06/1923 2200 Albans Sunset Shepherd GreenBriar 637 532C 06/1923 2200 Albans Sunset Shepherd GreenBriar 637 532C 06/1923 2100 Albans Sunset Wilton Shepherd 522 532C 06/1923 2100 Albans Sunset Kent Hazard 468 532D 06/1923 2100 Albans Sunset Quenby Shepherd GreenBriar 645 | | | Wroxton | | Hazard | 468 | 492Z | 06/1923 |
| 2100 WroxtonSunsetWiltonShepherd522532D06/19232000 WroxtonAlbansHazardWilton470532D06/19231900 WroxtonAlbansKentHazard470532D06/19231800 WroxtonAlbansAshbyKent470532D06/19232200 AlbansSunsetShepherdGreenBriar637532C06/19232100 AlbansSunsetSunsetWiltonShepherd522532C06/19232000 AlbansSunsetHazardWilton468532D06/19231900 AlbansSunsetKentHazard468532D06/19231900 AlbansSunsetKentHazard468532D06/19231800 AlbansSunsetAshbyKent468532D06/19232200 SunsetQuenbyShepherdGreenBriar645532C06/19232200 SunsetQuenbyHazardWiltonShepherd512532D06/19232000 SunsetQuenbyHazardWilton471532D06/19232000 QuenbyRobinhoodShepherdGreenBriar705532C06/19232100 QuenbyTangleyWiltonShepherd519532D06/19232200 RobinhoodTangleyShepherdGreenBriar766532C06/19232301-2319 TangleyDunstanHazardWiltonShepherd532D06/19232 | | | | Ashby | Kent | 468 | 492Z | 06/1923 |
| 2000 WroxtonAlbansHazardWitton470532D06/19231900 WroxtonAlbansKentHazard470532D06/19231800 WroxtonAlbansAshbyKent470532D06/19232200 AlbansSunsetShepherdGreenBriar637532C06/19232100 AlbansSunsetShepherdGreenBriar637532C06/19232000 AlbansSunsetWiltonShepherd522532C06/19232000 AlbansSunsetHazardWilton468532D06/19231900 AlbansSunsetKentHazard468532D06/19232000 SunsetQuenbyShepherdGreenBriar645532C06/19232100 SunsetQuenbyWiltonShepherd521532D06/19232000 SunsetQuenbyHazardWilton471532D06/19232000 QuenbyRobinhoodShepherdGreenBriar705532C06/19232000 QuenbyTangleyWiltonShepherd519532D06/19232000 QuenbyDunstanHazardWilton469532D06/19232000 QuenbyDunstanHazardWilton469532D06/19232000 QuenbyDunstanHazardWilton469532D06/19232000 QuenbyDunstanHazardWilton469532D06/19232000 QuenbyDunstanHazar | | | Albans | Shepherd | GreenBriar | 637 | 532C | 06/1923 |
| 1900WroxtonAlbansKentHazard470532D06/19231800WroxtonAlbansAshbyKent470532D06/19232200AlbansSunsetShepherdGreenBriar637532C06/19232100AlbansSunsetWiltonShepherd522532C06/19232000AlbansSunsetWiltonShepherd522532C06/19232000AlbansSunsetHazardWilton468532D06/19231900AlbansSunsetKentHazard468532D06/19231800AlbansSunsetAshbyKent468532D06/19232200SunsetQuenbyShepherdGreenBriar645532C06/19232100SunsetQuenbyHazardWilton471532D06/19232000SunsetQuenbyHazardWilton471532D06/19232000SunsetDunstanAshbyKent300532D06/19232000QuenbyTangleyWiltonShepherd519532C06/19232100QuenbyTangleyWiltonShepherd519532D06/19232200QuenbyTangleyShepherdGreenBriar766532C06/19232200QuenbyDunstanHazardWilton469532D06/19232301-2319TangleyDunstan< | | | | Wilton | Shepherd | 522 | 532D | 06/1923 |
| 1800 Wroxton Albans Ashby Kent 470 532D 06/1923 2200 Albans Sunset Shepherd GreenBriar 637 532C 06/1923 2100 Albans Sunset Wilton Shepherd 522 532C 06/1923 2000 Albans Sunset Wilton Shepherd 522 532C 06/1923 2000 Albans Sunset Hazard Wilton 468 532D 06/1923 1900 Albans Sunset Kent Hazard 468 532D 06/1923 1800 Albans Sunset Ashby Kent 468 532D 06/1923 2200 Sunset Quenby Shepherd GreenBriar 645 532C 06/1923 2000 Sunset Quenby Hazard Wilton 471 532D 06/1923 2000 Sunset Dunstan Ashby Kent 300 532D 06/1923 <td></td> <td></td> <td></td> <td></td> <td>Wilton</td> <td>470</td> <td>532D</td> <td>06/1923</td> | | | | | Wilton | 470 | 532D | 06/1923 |
| 2200 AlbansSunsetShepherdGreenBriar637532C06/19232100 AlbansSunsetWiltonShepherd522532C06/19232000 AlbansSunsetHazardWilton468532D06/19231900 AlbansSunsetKentHazard468532D06/19231900 AlbansSunsetKentHazard468532D06/19231800 AlbansSunsetAshbyKent468532D06/19232200 SunsetQuenbyShepherdGreenBriar645532C06/19232100 SunsetQuenbyWiltonShepherd521532D06/19232000 SunsetQuenbyHazardWilton471532D06/19232000 SunsetDunstanAshbyKent300532D06/19232000 QuenbyRobinhoodShepherdGreenBriar705532C06/19232100 QuenbyTangleyWiltonShepherd519532D06/19232100 QuenbyDunstanHazardWilton469532D06/19232200 RobinhoodTangleyShepherdGreenBriar705532C06/19232301-2319 TangleyDunstanHazardWilton469532D06/19232303-233DunstanShepherdGreenBriar320532C06/19232000 TangleyDunstanShepherdGreenBriar467532D06/19232100 TangleyDunst | | | Albans | Kent | Hazard | 470 | 532D | 06/1923 |
| 2100 AlbansSunsetWiltonShepherd522532C06/19232000 AlbansSunsetHazardWilton468532D06/19231900 AlbansSunsetKentHazard468532D06/19231800 AlbansSunsetKentHazard468532D06/19232200 SunsetQuenbyShepherdGreenBriar645532C06/19232100 SunsetQuenbyShepherdGreenBriar645532C06/19232000 SunsetQuenbyWiltonShepherd521532D06/19232000 SunsetQuenbyHazardWilton471532D06/19232000 SunsetDunstanAshbyKent300532D06/19232100 QuenbyRobinhoodShepherdGreenBriar705532C06/19232100 QuenbyTangleyWiltonShepherd519532D06/19232200 RobinhoodTangleyShepherdGreenBriar766532C06/19232301- 2319 TangleyDunstanHazardWilton469532D06/19232301- 2319 TangleyDunstanShepherdGreenBriar320532C06/19232303- 2323 DunstanBolsoverWhitneyGreenBriar437532D06/19232000 DunstanBolsoverWhitneyGreenBriar437532D06/19232000 DunstanBolsoverWhitneyGreenBriar437532D06/1923 <td></td> <td></td> <td></td> <td>Ashby</td> <td>Kent</td> <td>470</td> <td>532D</td> <td>06/1923</td> | | | | Ashby | Kent | 470 | 532D | 06/1923 |
| 2000 AlbansSunsetHazardWilton468532D06/19231900 AlbansSunsetKentHazard468532D06/19231800 AlbansSunsetAshbyKent468532D06/19232200 SunsetQuenbyShepherdGreenBriar645532C06/19232000 SunsetQuenbyWiltonShepherd521532D06/19232000 SunsetQuenbyWiltonShepherd521532D06/19232000 SunsetQuenbyHazardWilton471532D06/19232000 SunsetDunstanAshbyKent300532D06/19232000 QuenbyRobinhoodShepherdGreenBriar705532C06/19232000 QuenbyTangleyWiltonShepherd519532D06/19232000 QuenbyDunstanHazardWilton469532D06/19232000 QuenbyDunstanHazardWilton469532C06/19232000 QuenbyDunstanHazardWilton469532C06/19232001 TangleyDunstanShepherdGreenBriar766532C06/19232001 TangleyDunstanShepherdWhitney486532D06/19232000 DunstanBolsoverWhitneyGreenBriar437532D06/19232000 DunstanBolsoverShepherdGreenBriar437532D06/19232000 DunstanBolsov | | | Sunset | Shepherd | GreenBriar | 637 | 532C | 06/1923 |
| 1900 AlbansSunsetKentHazard468532D06/19231800 AlbansSunsetAshbyKent468532D06/19232200 SunsetQuenbyShepherdGreenBriar645532C06/19232100 SunsetQuenbyWiltonShepherd521532D06/19232000 SunsetQuenbyHazardWilton471532D06/19232000 SunsetQuenbyHazardWilton471532D06/19232000 QuenbyRobinhoodShepherdGreenBriar705532C06/19232000 QuenbyRobinhoodShepherdGreenBriar705532D06/19232000 QuenbyTangleyWiltonShepherd519532D06/19232000 QuenbyDunstanHazardWilton469532D06/19232000 QuenbyDunstanHazardWilton469532C06/19232000 QuenbyDunstanHazardWilton469532C06/19232000 QuenbyDunstanShepherdGreenBriar766532C06/19232301- 2319 TangleyDunstanShepherdWhitney486532D06/19232303- 2323 DunstanBolsoverWhitneyGreenBriar437532D06/19232303- 2323 DunstanBolsoverShepherdWhitney464532D06/19232000 DunstanBolsoverShepherdShepherd520532D06/1923< | | | Sunset | Wilton | Shepherd | 522 | 532C | 06/1923 |
| 1800AlbansSunsetAshbyKent468532D06/19232200SunsetQuenbyShepherdGreenBriar645532C06/19232100SunsetQuenbyWiltonShepherd521532D06/19232000SunsetQuenbyHazardWilton471532D06/19232000SunsetQuenbyHazardWilton471532D06/19232000SunsetDunstanAshbyKent300532D06/19232000QuenbyRobinhoodShepherdGreenBriar705532C06/19232100QuenbyTangleyWiltonShepherd519532D06/19232000QuenbyDunstanHazardWilton469532D06/19232000QuenbyDunstanHazardWilton469532D06/19232001RobinhoodTangleyShepherdGreenBriar766532C06/19232001RobinhoodTangleyShepherdGreenBriar320532C06/19232301-2319TangleyDunstanShepherdGreenBriar320532C06/19232301-2319TangleyDunstanShepherdWiltonShepherd467532D06/19232303-2323DunstanBolsoverWhitneyGreenBriar437532D06/19232303-2323DunstanBolsoverShepherd< | | | Sunset | Hazard | Wilton | 468 | 532D | 06/1923 |
| 2200 SunsetQuenbyShepherdGreenBriar645532C06/19232100 SunsetQuenbyWiltonShepherd521532D06/19232000 SunsetQuenbyHazardWilton471532D06/19231800 SunsetDunstanAshbyKent300532D06/19232200 QuenbyRobinhoodShepherdGreenBriar705532C06/19232100 QuenbyRobinhoodShepherdGreenBriar705532D06/19232100 QuenbyTangleyWiltonShepherd519532D06/19232000 QuenbyDunstanHazardWilton469532D06/19232000 QuenbyDunstanHazardWilton469532C06/19232001 TangleyDunstanHazardWilton466532C06/19232301- 2319 TangleyDunstanShepherdGreenBriar320532C06/19232100 TangleyDunstanShepherdWhitney486532C06/19232303- 2323 DunstanBolsoverWhitneyGreenBriar437532D06/19232000 DunstanBolsoverShepherdWiltonShepherd464532D06/19232000 DunstanBolsoverWiltonShepherd520532D06/19232000 DunstanBolsoverWiltonShepherd520532D06/1923 | | | Sunset | | Hazard | 468 | 532D | 06/1923 |
| 2200 SunsetQuenbyShepherdGreenBriar645532C06/19232100 SunsetQuenbyWiltonShepherd521532D06/19232000 SunsetQuenbyHazardWilton471532D06/19231800 SunsetDunstanAshbyKent300532D06/19232200 QuenbyRobinhoodShepherdGreenBriar705532C06/19232100 QuenbyTangleyWiltonShepherd519532D06/19232000 QuenbyDunstanHazardWilton469532D06/19232000 QuenbyDunstanHazardWilton469532C06/19232000 RobinhoodTangleyShepherdGreenBriar766532C06/19232301- 2319 TangleyDunstanWhitneyGreenBriar320532C06/19232100 TangleyDunstanShepherdWiltonShepherd467532D06/19232303- 2323 DunstanBolsoverWhitneyGreenBriar437532D06/19232100 DunstanBolsoverShepherdWhitney464532D06/19232000 DunstanBolsoverShepherdShepherd520532D06/19232000 DunstanBolsoverWiltonShepherd520532D06/19232000 DunstanBolsoverWiltonShepherd520532D06/19232000 DunstanBolsoverShepherdShepherd520532D< | | | | Ashby | Kent | 468 | 532D | |
| 2100 SunsetQuenbyWiltonShepherd521532D06/19232000 SunsetQuenbyHazardWilton471532D06/19231800 SunsetDunstanAshbyKent300532D06/19232200 QuenbyRobinhoodShepherdGreenBriar705532C06/19232100 QuenbyTangleyWiltonShepherd519532D06/19232000 QuenbyDunstanHazardWilton469532D06/19232000 QuenbyDunstanHazardWilton469532C06/19232000 RobinhoodTangleyShepherdGreenBriar766532C06/19232301- 2319 TangleyDunstanWhitneyGreenBriar320532C06/19232100 TangleyDunstanShepherdWiltonShepherd467532D06/19232303- 2323 DunstanBolsoverWhitneyGreenBriar437532D06/19232000 DunstanBolsoverShepherdWhitney464532D06/19232000 DunstanBolsoverWhitneyShepherd520532D06/19232000 DunstanBolsoverWiltonShepherd520532D06/19232000 DunstanBolsoverWiltonShepherd520532D06/19232000 DunstanBolsoverWiltonShepherd520532D06/19232000 DunstanBolsoverWiltonShepherd520532D | 2200 | Sunset | | • | GreenBriar | 645 | 532C | |
| 2000 SunsetQuenbyHazardWilton471532D06/19231800 SunsetDunstanAshbyKent300532D06/19232200 QuenbyRobinhoodShepherdGreenBriar705532C06/19232100 QuenbyTangleyWiltonShepherd519532D06/19232000 QuenbyDunstanHazardWilton469532D06/19232000 QuenbyDunstanHazardWilton469532D06/19232000 RobinhoodTangleyShepherdGreenBriar766532C06/19232301- 2319 TangleyDunstanWhitneyGreenBriar320532C06/19232000 TangleyDunstanShepherdWilton466532C06/19232303- 2323 DunstanBolsoverWhitneyGreenBriar437532D06/19232000 DunstanBolsoverShepherdWhitney464532D06/19232000 DunstanBolsoverWiltonShepherd520532D06/19232000 DunstanBolsoverWiltonShepherd520532D06/19232000 DunstanBolsoverWiltonShepherd520532D06/19232000 DunstanBolsoverWiltonShepherd520532D06/19232000 DunstanBolsoverWiltonShepherd520532D06/19232000 DunstanBolsoverWiltonShepherd520532D06/1923 <td></td> <td></td> <td>-</td> <td>Wilton</td> <td>Shepherd</td> <td>521</td> <td>532D</td> <td></td> | | | - | Wilton | Shepherd | 521 | 532D | |
| 1800 SunsetDunstanAshbyKent300532D06/19232200 QuenbyRobinhoodShepherdGreenBriar705532C06/19232100 QuenbyTangleyWiltonShepherd519532D06/19232000 QuenbyDunstanHazardWilton469532D06/19232000 RobinhoodTangleyShepherdGreenBriar766532C06/19232301- 2319 TangleyDunstanWhitneyGreenBriar320532C06/19232200 TangleyDunstanShepherdWhitney486532C06/19232100 TangleyDunstanShepherdWhitney486532D06/19232303- 2323 DunstanBolsoverWhitneyGreenBriar437532D06/19232000 DunstanBolsoverShepherdWhitney464532D06/19232000 DunstanBolsoverWiltonShepherd520532D06/19232000 DunstanBolsoverWiltonShepherd520532D06/1923 | | | Quenby | | Wilton | 471 | | |
| 2200 QuenbyRobinhoodShepherdGreenBriar705532C06/19232100 QuenbyTangleyWiltonShepherd519532D06/19232000 QuenbyDunstanHazardWilton469532D06/19232200 RobinhoodTangleyShepherdGreenBriar766532C06/19232301- 2319 TangleyDunstanWhitneyGreenBriar320532C06/19232200 TangleyDunstanShepherdWhitney486532C06/19232100 TangleyDunstanShepherdWhitney486532C06/19232303- 2323 DunstanBolsoverWhitneyGreenBriar437532D06/19232000 DunstanBolsoverShepherdWhitney464532D06/19232100 DunstanBolsoverWiltonShepherd520532D06/19232100 DunstanBolsoverWiltonShepherd520532D06/1923 | | | Dunstan | Ashby | Kent | 300 | | |
| 2100 Quenby 2000 Quenby 2000 Quenby 2000 RobinhoodTangleyWiltonShepherd519532D06/19232200 RobinhoodTangleyDunstanHazardWilton469532D06/19232301- 2319 TangleyDunstanWhitneyGreenBriar766532C06/19232200 TangleyDunstanWhitneyGreenBriar320532C06/19232100 TangleyDunstanShepherdWhitney486532C06/19232100 TangleyDunstanWiltonShepherd467532D06/19232303- 2323 DunstanBolsoverWhitneyGreenBriar437532D06/19232100 DunstanBolsoverShepherdWhitney464532D06/19232100 DunstanBolsoverShepherdWhitney464532D06/19232100 DunstanBolsoverWiltonShepherd520532D06/1923200 DunstanBolsoverWiltonShepherd520532D06/1923 | | • | Robinhood | Shepherd | GreenBriar | 705 | | |
| 2000 Quenby 2200 RobinhoodDunstan TangleyHazardWilton469532D06/19232301- 2319 TangleyDunstanWhitneyGreenBriar766532C06/19232301- 2319 TangleyDunstanWhitneyGreenBriar320532C06/19232200 TangleyDunstanShepherdWhitney486532C06/19232100 TangleyDunstanShepherdWhitney486532D06/19232303- 2323 DunstanBolsoverWhitneyGreenBriar437532D06/19232000 DunstanBolsoverShepherdWhitney464532D06/19232100 DunstanBolsoverWiltonShepherd520532D06/19232100 DunstanBolsoverWiltonShepherd520532D06/1923 | | | Tangley | Wilton | Shepherd | | | |
| 2200 RobinhoodTangleyShepherdGreenBriar766532C06/19232301- 2319 TangleyDunstanWhitneyGreenBriar320532C06/19232200 TangleyDunstanShepherdWhitney486532C06/19232100 TangleyDunstanWiltonShepherd467532D06/19232303- 2323 DunstanBolsoverWhitneyGreenBriar437532D06/19232000 DunstanBolsoverShepherdWhitney464532D06/19232100 DunstanBolsoverWiltonShepherd520532D06/19232100 DunstanBolsoverWiltonShepherd520532D06/1923 | | | Dunstan | Hazard | • | | | |
| 2301- 2319 Tangley 2200 TangleyDunstanWhitneyGreenBriar320532C06/19232100 Tangley 2100 TangleyDunstanShepherdWhitney486532C06/19232303- 2323 Dunstan 2200 DunstanBolsoverWhitneyGreenBriar437532D06/19232303- 2323 Dunstan 2000 DunstanBolsoverWhitneyGreenBriar437532D06/19232100 Dunstan 2100 DunstanBolsoverShepherdWhitney464532D06/19232100 Dunstan 2000 DunstanBolsoverWiltonShepherd520532D06/1923 | | | Tangley | Shepherd | GreenBriar | | | |
| 2200 Tangley 2100 TangleyDunstanShepherdWhitney486532C06/19232303-2323 Dunstan 2200 DunstanBolsoverWhitneyGreenBriar437532D06/1923200 Dunstan 2100 DunstanBolsoverShepherdWhitney464532D06/19232100 Dunstan 2100 DunstanBolsoverWiltonShepherd520532D06/1923 | 2301-2319 | Tangley | Dunstan | Whitney | GreenBriar | | | |
| 2100 TangleyDunstanWiltonShepherd467532D06/19232303-2323 DunstanBolsoverWhitneyGreenBriar437532D06/19232200 DunstanBolsoverShepherdWhitney464532D06/19232100 DunstanBolsoverWiltonShepherd520532D06/1923 | | | Dunstan | • | | | | |
| 2303- 2323 DunstanBolsoverWhitneyGreenBriar437532D06/19232200 DunstanBolsoverShepherdWhitney464532D06/19232100 DunstanBolsoverWiltonShepherd520532D06/1923 | | | Dunstan | • | • | | | |
| 2200 DunstanBolsoverShepherdWhitney464532D06/19232100 DunstanBolsoverWiltonShepherd520532D06/19232000 DunstanDunstanBolsoverWiltonShepherd520532D06/1923 | 2303-2323 | Dunstan | Bolsover | | • | | | |
| 2100 Dunstan Bolsover Wilton Shepherd 520 532D 06/1923 | | | | • | | | | |
| | | | | • | • | | | |
| | | | | | • | | | |
| | | | ······································ | | | -+ / V | 0020 | 00/1923 |

| 1900 Dunstan | Bolsover | Kent | Hazard | 470 | 532D | 06/1923 |
|------------------------------|----------|----------------|-------------------|------------|---------------|---------|
| 1800 Dunstan | Bolsover | Ashby | Kent | 379 | 532D | 06/1923 |
| 2311-2335 Bolsover | Rice | Whitney | GreenBriar | 545 | 532C | 06/1923 |
| 2200 Bolsover | Rice | Shepherd | Whitney | 466 | 532C | 06/1923 |
| 2100 Bolsover | Rice | Wilton | Shepherd | 520 | 532D | 06/1923 |
| 2000 Bolsover | Rice | Hazard | Wilton | 470 | 532D | 06/1923 |
| 1900 Bolsover | Rice | Kent | Hazard | 470 | 532D | 06/1923 |
| 1800 Bolsover | Rice | Ashby | Kent | 249 | 532D | 06/1923 |
| | | | | Total: 18 | 824 fts, 3.57 | |
| | | | | | | |
| City Park (52) | | | | | | |
| 1510- 1528 Kew Garden | Dead End | | | 196 | 573J | 05/2004 |
| 1534- 1550 Kew Garden | Dead End | | | 196 | 573J | 05/2004 |
| 11717- 11707 Chanteloup | Dead End | | | 132 | 573J | 05/2004 |
| 11706- 1502 Chanteloup | Dead End | | | 81 | 573J | 05/2004 |
| 11723- 11733 Chanteloup | Dead End | | | 125 | 573J | 05/2004 |
| 1503-11720 Chanteloup | Dead End | | | 413 | 573J | 05/2004 |
| 11739- 11807 Chanteloup | Dead End | | | 128 | 573N | 05/2004 |
| 11802-11820 Chanteloup | Dead End | | | 187 | 573N | 05/2004 |
| 11813- 11825 Chanteloup | Dead End | | | 171 | 573N | 05/2004 |
| 11836- 11840 Chanteloup | Dead End | | | 147 | 573N | 05/2004 |
| 11831- 11839 Chanteloup | Dead End | | | 124 | 573N | 05/2004 |
| 11902- 11917 Chanteloup | Dead End | | | 162 | 573N | 05/2004 |
| 11903- 11913 Chanteloup | Dead End | | | 124 | 573N | 05/2004 |
| 11915- 11925 Chanteloup | Dead End | | | 125 | 573N | 05/2004 |
| 11918- 11932 Chanteloup | Dead End | | | 162 | 573N | 05/2004 |
| 11927- 11937 Chanteloup | Dead End | | | 124 | 573N | 05/2004 |
| 11934- 11948 Chanteloup | Dead End | | | 172 | 573N | 05/2004 |
| 11939- 11949 Chanteloup | Dead End | | | 124 | 573N | 05/2004 |
| 11950- 11964 Chanteloup | Dead End | | | 152 | 573N | 05/2004 |
| 11951- 11957 Chanteloup | Dead End | | | 124 | 573N | 05/2004 |
| 1503- 1525 Nichole Woods | Dead End | | | 235 | 573N | 05/2004 |
| 1549- 1527 Nichole Woods | Dead End | | | 230 | 573N | 05/2004 |
| 1573-1551 Nichole Woods | Dead End | | | 200 | 573N | 05/2004 |
| 11921-1502 Sanspereil | Dead End | | | 182 | 573N | 05/2004 |
| 11915- 11930 Princess Garden | Dead End | | | 125 | 573N | 05/2004 |
| 1610- 11916 Palcio Real | Dead End | | | 136 | 572R | 05/2004 |
| 1615- 1637 Nichole Woods | Dead End | | | 227 | 572R | 05/2004 |
| 1661-1639 Nichole Woods | Dead End | | | 230 | 572R | |
| 1663- 1685 Nichole Woods | Dead End | | | 230 | 572R | 05/2004 |
| 1687- 1707 Nichole Woods | Dead End | | | 230 | 572R 572R | 05/2004 |
| 11754- 11764 Jelicoe | Dead End | | | 230 148 | 572R 572R | 05/2004 |
| | | | | | 9 fts, 1.02 M | 05/2004 |
| | | City wide tota | al accented allow | | | mes |

City wide total accepted alleys length: 5.6Miles.

There are another 21 alleys which are currently being developed. This is in City Park Section 4 & 5. . Once the information become available this database will be updated.

*Date Accepted came from the Plat.

| ¢. | TO: Mayor via City Secretary | REQUEST FOR COUN | CIL ACTION | | RCA# 7734 |
|-----|---|--|--|--|--|
| | Subject: Formal Bids Received for E and Service for Various Departmen S06-S22612 | its | gine Parts | Category # 4 | Page 1 of 2 Agenda Item |
| | FROM (Department or other point of or | <u>igin):</u> | Origination I | Date | Agenda Date |
| , | Calvin D. Wells City Purchasing Agent Administration & Regulatory Affairs | Department | February | 07, 2008 | |
| Ч | DIRECTOR'S SIGNATURE | Department | Council Distr | ict(s) affected | FEB 2 7 2008 |
| 21 | Galun Drik | 00 | All | ici(s) affected | |
| | For additional information contact: | | | atification of r | prior authorizing |
| | Dan GutierrezPDesiree HeathP | hone: (713) 837-9214 hone: (713) 247-1722 | Council Actio | | |
| | <u>RECOMMENDATION:</u> (Summary) Approve an award to Mustang Macl specifications in an amount not to e various departments. | hinery Company, Ltd. db xceed \$230,400.00 for C | a Mustang C/ aterpillar eng | AT on its low ine parts an | <i>i</i> bid meeting d repair services for |
| | Estimated Spending Authority: \$230 |),400.00 | | | F & A Budget |
| | \$120,000.00 General Fund (1000) \$110,400.00 Fleet Management Fund \$230,400.00 SPECIFIC EXPLANATION: The City Purchasing Agent record Company, Ltd. dba Mustang CA \$230,400.00, for Caterpillar engine that authorization be given to make price list for various caterpillar engine injectors, fuel pumps, adapters and Management Departments to repai \$65,400.00 labor component for the This is a price list solicitation. The received for quantities of high-use in Department. The bid total for same rather, this award recommendation based on the low bid submitted for the State of the second se | mmends that City Cou T on its low bid meeti parts and repair services a purchases, as needed, gine parts which include buckets to be used by the r Caterpillar engines and repair of equipment that best discount which deter tems selected as sample ple pricing items does not is for the total estimated | ng specificat s for various for a 60-mor es, but is no he Public Wo d heavy equi cannot be pe ermines the le pricing item not represent expenditures | ions in an departments of period. t limited to, orks & Engir pment. This erformed by ow bid for a s based on the total ar | amount not to exceed s. It is further requested This award consists of a upper gasket kits, fuel neering and Solid Waste s award also includes a City personnel. price list is the best bid the current needs of the mount to be purchased: |
| | This project was advertised in acc prospective bidders downloaded th received because Mustang Machine Caterpillar Engine parts and service | e solicitation document ery Company, Ltd. dba. I | on SPD's e-t ⁄lustang CAT | bidding web | site, and two bids were |
| | COMPANY | PRICELIST PLU | IS LABOR | | |
| | Houston Freightliner Mustang Machinery Compared | | lot Meet Spe | cifications) | |
| Y | Ltd. Mustang CAT | \$8,053.83 | | | |
| 0 - | | REQUIRED AUTHOR | ZATION | | tow |
| ŀ | F&A Director: | Other Authorization: | | Other Authori | |
| | | | | | 2411011. |

A

| F | | | |
|----------|---|--------------|-------------|
| Date: | Subject: Formal Bids Received for Equipment, Caterpillar Engine | Originator's | Page 2 of 2 |
| 2/7/2008 | Parts and Service for Various Departments | Initials | |
| | S06-S22612 | TR | |

Attachment: M/WBE zero-percent goal document approved by the Affirmative Action Division

Buyer: Tywana L. Rhone

Estimated Spending Authority:

| DEPARTMENT | FY08 | OUT YEARS | TOTAL |
|----------------------------|-------------|--------------|--------------|
| Public Works & Engineering | \$22,080.00 | \$ 88,320.00 | \$110,400.00 |
| Solid Waste Management | \$ 8,000.00 | \$112,000.00 | \$120,000.00 |
| GRAND TOTAL | \$30,080.00 | \$200,320.00 | \$230,400.00 |

| | Сіт | Y OF | Hous | TON | | | Interoffice |
|--|---|-------------------------------|----------------------------------|--------------|-------------|----------------------------------|------------------------------|
| | | | istration Depo asing Division | | | | Correspondence |
| | M. Coleman | | | | | From: | Tywana L. Rhone |
| Assistar | nt Purchasii | ng Agent | | | | Date: | October 2, 2007 |
| | | | | | | Subject: | MWBE Participation Form |
| I am requesting | a <u>waiver</u> of | the MWB | E Goal: | Yes 🔀 | No 🗌 | Type of So | licitation: Bid 🛛 Proposal 🗌 |
| I am requesting | a MWBE g | oal below | 11% (To be com | pleted by SP | D, and pric | r to advertisement | t): Yes 🔀 No 🗌 |
| I am requesting | g a <u>revision</u> | <u>ı</u> of the M | WBE Goal: | Yes 🗌 | No 🗌 | Original Goal | : New Goal: |
| If requesting a | revision, h | iow many | solicitations v | vere receiv | ved: | | |
| Solicitation Nu | umber: | S06-S22 | 2612 | |] | Estimated Doll | ar Amount: \$230,400.00 |
| | lvertisemer | nt Date: | 10/26/2007 | | ! | Solicitation Du | e Date: 11/15/2007 |
| Anticipated Ac | | | | | | | |
| | | 0 | | | • | Was Goal met: | Yes 🗌 No 🗌 |
| Anticipated Ac Goal On Last (| Contract: | $\frac{0}{\text{did the ve}}$ | - ndor achieve: | | | Was Goal met: | Yes 🗌 No 🗌 |
| Anticipated Ac Goal On Last C If goal was not Name and Inte | Contract: t met, what nt of this So | olicitation | 1: | | | Was Goal met: nes for various | |

equipment in the Houston area. Only a Caterpillar authorized mechanic can work on this equipment. See Attached.

Concurrence:

SPE iator

Robert Gallegos, Deputy Assistant Director *Affirmative Action

Sinell Division Manager

Kevin M. Coleman, C.P.M.

Assistant Purchasing Agent

* Signature is required, if the request is for zero percent MWBE participation, or to revise the MWBE goal.

FOR COUNCIL ACTION (m. -

| | IO: Mayor via City Secretary REQUEST | <u>rur</u> | | VOIL ACTIO | | | |
|------|--|------------|--|--|-----------------------------|-------------------------------|--|
| | SUBJECT: Amendment to the Fire Classified Personnel Ordinance | | | Category #3 | Page 1 of 1 | Agenda Item $\frac{#}{33}$ | |
| | FROM (Department or other point of origin): Human Resources Department Houston Fire Department | | Origination Date Feb r uary 5, 2008 | | Agenda Date FEB 2 7 2008 | | |
| 54. | DIRECTOR'S SIGNATURE: CCALANCE Candy Clarke Aldridge, Acting HR Director | Cou | ncil [| District affec | ected: All | | |
| | For additional information contact: Karen DuPont 713.859.4934 | Cou | ncil a | identification action: Ame I Ordinance 2 | nds Fire C | | |
| - | <u>RECOMMENDATION</u> : (Summary) At the request of the Houston Fire Department, the Human Resources Department puts forth this amendment to the Classified Personnel Ordinance to delete one Communications Senior Captain position and to add two Inspector positions. | | | | | | |
| | AmountBudget:Source of Funding:General Fund 1000\$63,328 Net (includes fringe benefits) | | | | | | |
| | SPECIFIC EXPLANATION: Amendments to the Fire Classified Personnel Ordinance are as follows: | | | | | | |
| | A. Delete one Senior Communications Officer position Under a 1991 court order and injunction (cause number 91-00592), the Houston Fire Department maintained a vacancy in the Communications Senior Captain rank pending the return to active duty of Senator Mario Gallegos. As part of a recent settlement agreement approved by City Council, Senator Gallegos relinquished any claim he had to this position. Therefore, this position is no longer needed. | | | | | | |
| TL > | B. Add two Inspector positions City Council recently approved an Ordinance affecting fire protection and alerting systems in mid- rise occupancies. There are approximately 100 buildings in this classification that will require monitoring to ensure compliance with the Ordinance. Approximately 1/4 of the buildings in this classification will require on-going educational initiatives aimed at teaching occupants how to exit the building safely in the event of a fire alarm. | | | | | | |
| ľ | REQUIRED AUT | ГHOR | IZATI | ON | | | |
| | Finance Director: Other Authorization | on: Ai | -74° | D Other | Authorizatio | o n: | |

| TO: Mayor via City Secretary | REQUEST FOR COUNCIL AC | TION | | | | | |
|--|---|-----------------------------|---------------------------------|------------------|--|--|--|
| SUBJECT: Ordinance establishing conditions for classified P/O's to increase recruitin efforts with new recruits | | Category # | Page 1 of <u>1</u> | Agenda Item | | | |
| FROM: (Department or other point of Houston Police Department | origin): | Origination D February 1 | | Agenda Date | | | |
| DIRECTOR'S SIGNATURE: | Department | Council Distri | icts affected: All | FEB 2 7 2008 | | | |
| For additional information contact: | For additional information contact:Date and identification of prior authorizingJoe Fenninger, Deputy Director, Budget & FinanceCouncil Action: | | | | | | |
| <u>RECOMMENDATION</u>: (Summary) Approve an ordinance amending exi and mentoring qualified applicants t | | | assified P/O' | s for recruiting | | | |
| Amount of Funding: FY 2008 FY 2009 | 3 - \$0 - \$200,000 | | F & A Budg | et: | | | |
| | General Fund [] Grant Fun | d [|] Enterprise | Fund | | | |
| | SPECIFIC EXPLANATION | | | | | | |
| recruitment and the identification and acceptance of the police applicant by the Houston Police Department. It is envisioned that the Mentor will have regular meetings with an applicant first as a cadet going through the Police Academy and then continuing on after the cadet has completed the Academy and is completing the period in which he is considered a probationary police officer. The Mentor will be available to offer encouragement and guidance and to serve as a resource in helping address questions or concerns that may arise. Under the proposed amendments, eligibility to participate in the program will be expanded to include Lieutenants and Captains and participating personnel may mentor more than one cadet/probationary officer per fiscal year. Additionally, under the proposed amendments the assignment pay would increase. The Mentor awards would be divided into two equal installments of \$1,000 each. The first \$1,000 would be paid upon graduation from the Police Academy. The second \$1,000 would be paid after the Probationary Police Officer has successfully completed the one year probationary period and is assigned as a Police Officer, Civil Service Grade III. This second installment will also be contingent upon certification that the mentor has fulfilled any internal rules and/or guidelines for the mentor promulgated in advance by the Chief of Police. Such rules and/or guidelines will be | | | | | | | |
| Passage of this ordinance will enco | provided to the police applicant and the possible mentor at the beginning of the Police Mentor process. Passage of this ordinance will encourage eligible classified officers to actively recruit applicants, and help assimilate these new employees into the life of a successful long-term City of Houston police officer. | | | | | | |
| | REQUIRED AUTHORIZATION | | | | | | |
| F&A Director: | Other Authorization: | Other / | Authorizatio | n: | | | |
| | | | e Mitchell, Di nent of Finar | | | | |



| IO: Mayor via City Secretary REQUEST FOR COUNCIL | ACTION Emergency | / Relocat | ion PR | -doc | 1 | |
|---|--|--|--|---|------------------------------|--|
| SUBJECT: An Ordinance authorizing pre-positioned Professional Servic | es Cate | | Page | | da Item | |
| Agreements for Emergency Relocation Services between the City of House | ston # | | 1 of 2 | 75 | 123 | |
| and GMC Consultants, Inc. and Coytrecan Properties, Inc. FROM (Department or other point of origin): | Origination | Data | <u>A</u> | | N.S. | |
| Richard S. Celli, Director | Origination | Date | Agenda | Date | | |
| Housing and Community Development | 2/13/2008 | | ć | <u>EB 8 0</u> | <u>13908</u> | |
| DIRECTOR'S SIGNATURE: | Council Dist | rict affect | cted: All | FER 2 | 7 2008 | |
| 6 RM ACU. | | | | r una aur jojf. | 1 2008 | |
| For additional information contact: Eliezer Arce, Jr. Phone: 713-868-8456 | Date and ide Council acti | | on of pri | or autho | orizing | |
| | | | | | | |
| RECOMMENDATION: (Summary) Adopt an Ordinance authorizing pre-positioned Professional Services Agr | oomonto for F | | Delese | tion Orm | | |
| between the City of Houston and GMC Consultants, Inc. and Coytrecan P | | | y Reloca | luon Ser | vices | |
| Amount of Funding: No initial allocation. If activated, total spending au | thority for both | ר ר | F&A Bu | udget: | | |
| contracts shall not exceed \$200,000, subject to availability of funds. | - | | | - | | |
| | | | | | | |
| SOURCE OF FUNDING [] General Fund [] Gran | t Fund | <u> </u> | Enternri | se Fund | | |
| | | [], | _interpris | se runu | | |
| Housing Special Revenue Funds (Fund 2000) | | | | | | |
| SPECIFIC EXPLANATION: | | | | | | |
| The Housing and Community Development Department (HCDD) requests City Council approval of pre-positioned Services Agreements for Emergency Relocation Services between the City of Houston and GMC Consultants, Inc. and Coytrecan Properties, Inc. for up to \$200,000, if funds are available under the approved Housing Special Revenue Fund (Fund 2000) specific for this purpose. | | | | | | |
| The purpose of these contracts will be to facilitate emergency relocation services for low-income Houstonians with children, disabled persons and senior citizens to remove them from hazardous, unsafe and/or unhealthy living conditions and place them in suitable, decent and affordable housing alternatives. | | | | | | |
| Upon activation, the contractor(s) will set up an intake and processing cen- hours of being notified of an emergency) to assess the eligibility of tenants Services will be limited to leaseholders of subject properties who are at lea- residence status, can provide income documentation meeting HUD's income a new lease to comparable housing within a 10 mile radius of property beil demographic information, income, leaseholder status, moving expenses a documented. | for services b ast 18 years of me guidelines, ng vacated. | based on f age, whe and who t a minim | HUD's ir o have p o can pro num, ider | ncome g ermaner vide evic ntity, | uidelines. nt dence of | |
| The contractor(s) will notify the Houston Housing Authority or Harris Coun recipients on-site to ensure that they coordinate with their designated house | | | | | | |
| Accompanied by local law enforcement, the contractor(s) (or his or her rep the property to distribute flyers and brochures notifying tenants of available application process and deadline, alternative housing options, tenants lega information about public and private service providers. | e relocation an | id social s | support s | services, | | |
| The contractor(s) will hire movers and coordinate with qualifying tenants, r complexes within 10 square miles, if possible to coordinate relocation serv limit may be allowed in cases where evacuees fear for their health or safet | ices. (Reasor | torage fa nable exc | cilities a eptions t | nd aparti to the 10 | ment mile | |
| REQUIRED AUTHORIZATI | ON | | | ٢ | JDT | |

| | REQUIRED AUTHORIZATION | | NDI |
|-------------------|------------------------|----------------------|-----|
| F&A Director: | Other Authorization: | Other Authorization: | |
| Thebelle Moth All | | | |

| Date: | Subject: | Originator's | Page: |
|-----------|--|--------------|--------|
| 2/13/2008 | Emergency Relocation Services Contract | Inimals: | 2 of 2 |

In cases of extremely urgent need, the contractor(s) may provide basic necessities such as food and potable water. However, every effort should be made to contact area food pantries to provide food and/or prepared meals.

Within one week of completing relocation services, the contractor(s) will complete and submit a written report detailing the following: general description of the conditions on site, name and address of site, number of units, occupancy rate, number of families on site, management and ownership information; number of persons taken in for initial assessment; number of persons receiving direct relocation assistance (how much, for what services) and disposition of each intervention; number of persons referred to public/private social service providers; demographic breakdown including race/ethnicity, age, income, and residency status of assisted tenants; after actions reports noting successes and deficiencies in service delivery (see below) and recommendations for future improvement; expense reports and reasonable supporting documentation including invoices and receipts.

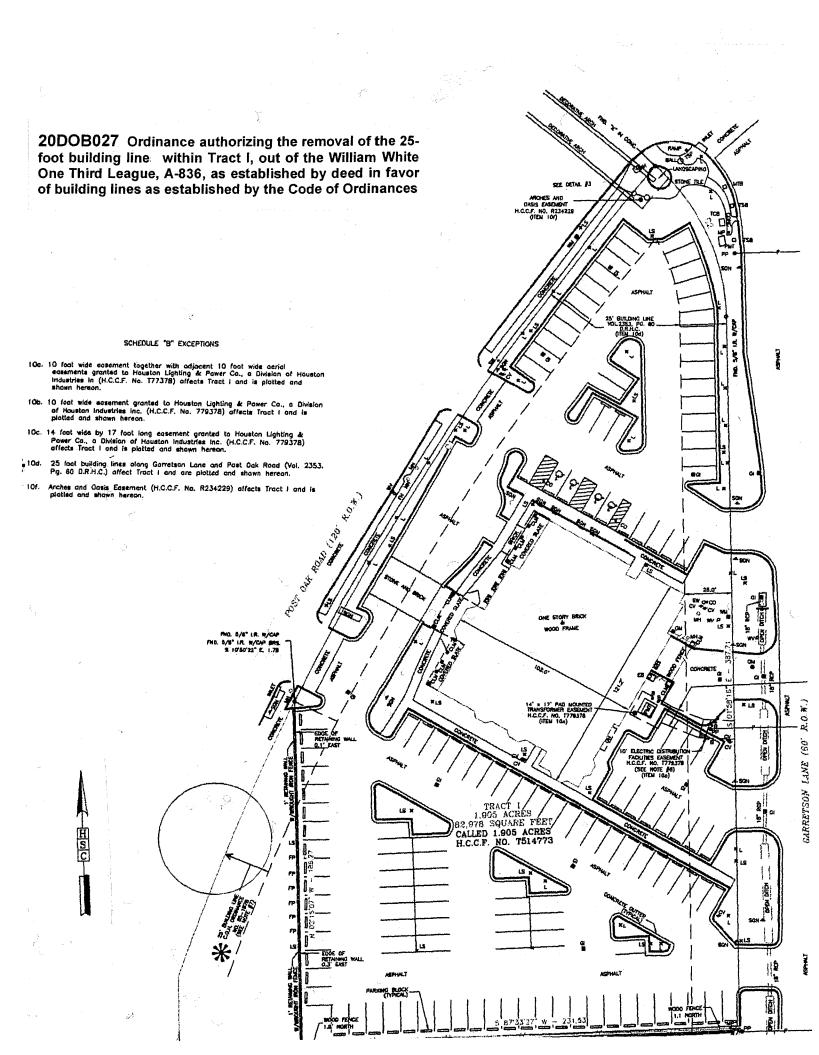
No funds will be allocated unless contracts are activated. Supplemental allocation of up to \$200,000 are authorized only if funds are available from the Housing Special Revenue Fund. Aggregate allocations under this contract and any other contract, purchase order, and/or miscellaneous payments shall not exceed the Housing Special Revenue Fund allocation for this specific purpose.

RC:JC:ea

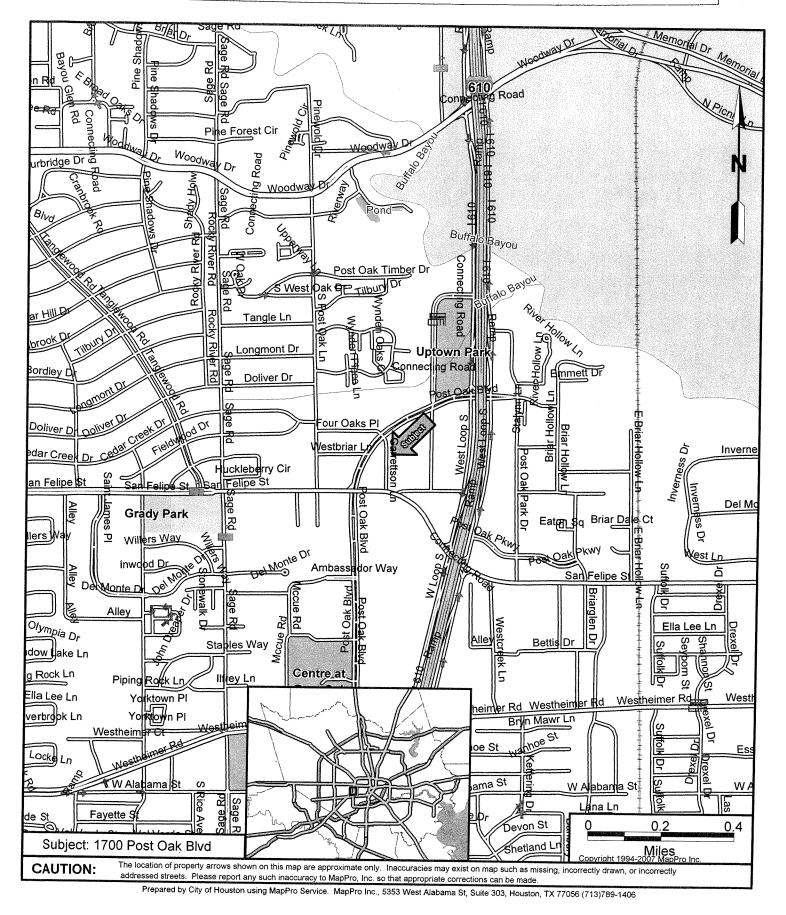
cc: City Attorney City Secretary Finance and Administration Mayor's Office **TO: Mayor via City Secretary**

| REQUEST | FOR | COUNCIL | ACTION |
|---------|-----|---------|--------|
| | | | |

| | - of hanger the only been | mig migolorron cot | neinaci | ION | | | |
|-----|---|--|--|--|--|--|--|
| 1 | line within Tract I, out of t | Ithorizing the removal of the 25-foot but the William White One Third League, A favor of building lines as established | A-836, <i>#</i> 7 | egory | Page 1 of <u>1</u> | Agenda Item # | |
| | FROM (Department or | other point of origin): | Orig | gination Dat | e | Agenda Date | |
| | Department of Public Wo | orks and Engineering | | 2-14- | 08 | FEB 2 A 200 | |
| 1 | DIRECTOR'S SIGNAT | | Cou | ncil District | affected:G | FEB 2 7 2008 | |
| 345 | mulsom | Eznos | | | N |) | |
| | Michael S. Marcotte, P.E. | | | Map 491R | | | |
| | For additional informat Nancy P. Collins | Phone: (713) 837-0881 | | e and identif ncil Action: | ication of pr | ior authorizing | |
| | 25-foot building line with | : (Summary) It is recommended City C in Tract I, out of the William White Or ed by the Code of Ordinances. | Council appro third Leag | we an ordinan gue, A-836, a | ce authorizing s established b | the removal of the by deed in favor of | |
| | Amount and Source of Funding: Not A | | | | F & A Budg | get: | |
| | SPECIFIC EXPLANAT | | | | | | |
| | General Partner], Sam A. I Tract I, have requested the by the Code of Ordinance Therefore, it is recommend | es Ltd [RMGP, LLC, a Texas Limited L Messina, a natural person, and Sam A. 25-foot building line be removed as pr sto facilitate a pending sale of Tract I ded City Council approve an ordinance White One Third League, A-836, as es s. | Messina Trus ovided in the authorizing t | sts (Sam A. N Deed in favo he removal of | Aessina, Trust r of building l f the 25-foot b | ee), the owners of ines as established uilding line within | |
| | | | | | | | |
| | | | | | | | |
| | MSM:NPC:dob | | | | | | |
| | c: Deborah McAbee John Sakolosky, P.E. Marty Stein | | | | | | |
| | s:\dob\20dob027.doc | s:\dob\20dob027.doc CUIC #20DOB02 | | | | | |
| | | REOHRED AUTH | RIZATION | V | | IC #20DOB027 | |
| ŀ | F&A Director: | REQUIRED AUTHO | | | | IC #20DOB027 | |
| | F&A Director: | Other Authorization: | . 01 | N ther Author | | IC #20DOB027 | |
| | F&A Director: | Other Authorization: Mailene p. Sofree | . 01 | | | IC #20DOB027 | |
| | F&A Director: | Other Authorization: | | ther Author | ization: | | |



20DOB027 Ordinance authorizing the removal of the 25-foot building line within Tract I, out of the William White One Third League, A-836, as established by deed in favor of building lines as established by the Code of Ordinances



| REQUEST FOR COUN | CIL ACTION | | | | |
|--|--|---|--|--|--|
| TO: Mayor via City Secretary | | RCA# 7822 | | | |
| Subject: Ordinance Approving a Compromise and Settlemen Agreement and Contract Amendment with the Texas Procu Center, LLC (TPC) | greement and Contract Amendment with the Texas Procurement 6 | | | | |
| FROM (Department or other point of origin): | Origination Date | Agenda Date | | | |
| Richard Lewis | | FEB 2 7 2008 | | | |
| Chief Information Officer | February 14, 2008 | - <u>FEB 2 0 200</u> 8 | | | |
| Information Technology | | | | | |
| DIRECTOR'S SIGNATURE | Council District(s) affected | | | | |
| For additional information contact: | Date and Identification of | prior authorizing | | | |
| Richard Lewis Phone: (832) 393-0082 | Council Action: | | | | |
| Frank Rodriguez Phone: (832) 393-9610 | 00-0279 4/12/2000 | , 01-1180 12/19/2001 | | | |
| RECOMMENDATION: (Summary) | £ | | | | |
| It is recommended that Council adopt an ordinance approvir facilitate payment to vendors with outstanding purchase ord Master Agreement with Texas Procurement Center, LLC (TR | ers and approving a third | amendment to the | | | |
| | | F & A Budget | | | |
| Additional spending authority not to exceed \$455,000 - 1 yea | ar | | | | |
| TPC will assign 100% of fees under this contract to the City | for the purpose of paving | vendors who have not | | | |
| been paid for goods and services provided | | | | | |
| SPECIFIC EXPLANATION: | | | | | |
| BACKGROUND | | | | | |
| In April of 2000 City Council approved contracts with the Texas Dept. of Information Resources (DIR) and the Texas Procurement Center (TPC) following a practice of aggregating information technology (IT) purchasing to drive down cost and streamline the procurement process dating back to 1994. The original TPC contract was amended in 2001 and 2005 to increase the spending authority. In 2003 Council approved a contract with TPC for reverse auction services, which was also amended in 2004. On Oct.6, 2003 the City Controller provided the Mayor and City Council the first of three contract compliance audit reports covering the period April, 2000 through June of 2002 involving \$21.6 million in expenditures. Subsequent follow-up contract reviews were provided on Feb. 16 and Oct. 11, 2005 involving another \$12.1 | | | | | |
| million bringing the total spending to \$33.7. | | | | | |
| The findings included in these audit reports cited thirty eight (38) instances of non-compliance with the contract terms. Of this total, the auditors attributed city departments to be accountable for thirty two (32) situations of non-compliance and TPC for five (5), although they also cited that TPC's records were not complete. The findings total about 3.9 percent of the spending. In addition to the audits, HPD's Office of the Inspector General conducted an investigation. | | | | | |
| BUSINESS PROCESS | | | | | |
| The business process spelled out in the original contract rec purchasing, issuing purchase orders to successful vendors a TPC for the vendors cost plus TPC's fee not to exceed 5° duplication of efforts in terms of processing purchase or created business risk. | nd paying vendors subset % of the vendors cost. | equent to the City paying This process resulted in | | | |

| REQUIRED AUTHORIZATION | | | | | |
|------------------------|----------------------|----------------------|--|--|--|
| F&A Director: | Other Authorization: | Other Authorization: | | | |

| Date: | Subject: Ordinance Approving a Compromise and Settlement | Originator's | Page 2 of 2 |
|-----------|---|--------------|-------------|
| 2/14/2008 | Agreement and Contract Amendment with the Texas Procurement | Initials | - |
| | Center, LLC (TPC) | FR | |

During the period July 2002 and June 2006, spending with TPC by the City averaged \$6.7 million annually. Subsequent to the audit reports and the OIG investigation, TPC related spending dropped to \$780,430 during FY07. This created a lack of liquidity for TPC and TPC failed to pay vendors timely. The City provided a notice of default to TPC dated August 17, 2007 and has been working with TPC to resolve the delayed payments to vendors, settle the outstanding dispute, and change the terms of the contract. As of this writing there are seventeen purchase orders open with payables that TPC owes to vendors involving approximately \$550,000.

COMPROMISE & SETTLEMENT

It is recommended that Council approve a third amendment with TPC and a compromise and settlement agreement in order to facilitate payment to the vendors with outstanding purchase orders and receivables due. This will require TPC to assign its fees to the City under this contract, and a portion of its fees on other contracts for the purpose of paying vendors. Approximately \$200,000 in TPC fees has been retained by the City anticipating favorable Council action on this potential settlement. The third amendment extends the contract twelve months, limits TPC to payments for its fee only and authorizes payment to vendors directly by the City.