AGENDA - COUNCIL MEETING - TUESDAY - MARCH 29, 2011 - 1:30 P. M. COUNCIL CHAMBER - SECOND FLOOR - CITY HALL 901 BAGBY - HOUSTON, TEXAS

PRAYER AND PLEDGE OF ALLEGIANCE - Council Member Johnson

1:30 P. M. - ROLL CALL

ADOPT MINUTES OF PREVIOUS MEETING

<u>2:00 P. M. - PUBLIC SPEAKERS</u> - Pursuant to City Council Rule 8, City Council will hear from members of the public; the names and subject matters of persons who had requested to speak at the time of posting of this Agenda are attached; the names and subject matters of persons who subsequently request to speak may be obtained in the City Secretary's Office

5:00 P. M. - RECESS

RECONVENE

WEDNESDAY - MARCH 30, 2011 - 9:00 A. M.

DESCRIPTIONS OR CAPTIONS OF AGENDA ITEMS WILL BE READ BY THE CITY SECRETARY PRIOR TO COMMENCEMENT

MAYOR'S REPORT

CONSENT AGENDA NUMBERS 1 through 32A

MISCELLANEOUS - NUMBER 1

1. REQUEST from Mayor for confirmation of the appointment of MS. DEBORAH A. GEBHARDT to Position Six of the ANIMAL ADVISORY COMMITTEE BOARD OF DIRECTORS, for an unexpired term ending December 31, 2011

ACCEPT WORK - NUMBERS 2 through 7

- RECOMMENDATION from Director General Services Department for approval of final contract amount of \$17,915.00 and acceptance of work on contract with AIA GENERAL CONTRACTORS, INC for Underground Storage Tank Removal at Fire Station 30 - 24.63% under the original contract amount - <u>DISTRICT H - GONZALEZ</u>
- 3. RECOMMENDATION from Director General Services Department for approval of final contract amount of \$442,978.00 and acceptance of work on contract with **TIMES CONSTRUCTION, INC** for Ervan Chew Park 4.97% over the original contract amount **DISTRICT D ADAMS**
- 4. RECOMMENDATION from Director General Services Department for approval of final contract amount of \$176,057.00 and acceptance of work on contract with TIMES CONSTRUCTION, INC for Law Park Lighting - 3.87% over the original contract amount - <u>DISTRICT E - SULLIVAN</u>
- RECOMMENDATION from Director Department of Public Works & Engineering for approval of final contract amount of \$8,332,209.13 and acceptance of work on contract with PACE SERVICES, L.P., for Academy Street (N. Braeswood to Merrick) Storm Sewer Project Segment 1 2.72% under the original contract amount - DISTRICT C - CLUTTERBUCK
- RECOMMENDATION from Director Department of Public Works & Engineering for approval of final contract amount of \$1,738,491.39 and acceptance of work on contract with STATEWIDE TRAFFIC SIGNAL COMPANY for On-Call Traffic Signal Construction - 0.81% under the original contract amount - <u>DISTRICTS A - STARDIG; B - JOHNSON; C - CLUTTERBUCK; D - ADAMS;</u> E - SULLIVAN; G - PENNINGTON and I - RODRIGUEZ
- RECOMMENDATION from Director Department of Public Works & Engineering for approval of final contract amount of \$2,115,387.83 and acceptance of work on contract with TRAFFIC SYSTEMS CONSTRUCTION, INC for South Zone Traffic Signal Construction 0.03% under the original contract amount <u>DISTRICTS A STARDIG; C CLUTTERBUCK; D ADAMS; E SULLIVAN; F HOANG; G PENNINGTON and I RODRIGUEZ</u>

PROPERTY - NUMBERS 8 and 9

- 8. RECOMMENDATION from Director Department of Public Works & Engineering, reviewed and approved by the Joint Referral Committee, on request from Robert Kness, Windrose Land Services, Inc, on behalf of Halliburton Energy Services, Inc (Tommy Jamail, Vice President Real Estate), for abandonment and sale of Swan Road, from Morales Road to North Sam Houston Parkway, located within the Heartland Acres Subdivision and the Heartland Annex Subdivision, out of the Washington County R.R. Company Survey and the J.W. McGinnis Survey, Parcel SY11-041 **DISTRICT B JOHNSON**
- 9. RECOMMENDATION from Director Department of Public Works & Engineering to purchase Parcel AY10-214, located at 2520 Airline Drive, owned by Farmers Marketing Association of Houston, Texas, Inc, a Texas corporation, Lester Hildebrandt, President, for the AIRLINE DRIVE PAVING PROJECT from North Main to IH-610 \$101,961.00 DISTRICT H GONZALEZ

PURCHASING AND TABULATION OF BIDS - NUMBERS 10 and 11

10. APPROVE spending authority for National Registry Testing, Certification and Recertification of Emergency Medical Technicians and Paramedics through the NATIONAL REGISTRY OF EMERGENCY MEDICAL TECHNICIANS for the Texas Department of State Health Services and for State Provider License for emergency medical units for the Houston Fire Department \$185,000.00 - General Fund

PURCHASING AND TABULATION OF BIDS - continued

11. **PHILPOTT MOTORS, LTD**. for Aerial Manlift Truck through the Interlocal Agreement for Cooperative Purchasing with BuyBoard for the Houston Police Department - \$91,721.35 Supplemental Environmental Project and Grant Funds

RESOLUTIONS AND ORDINANCES - NUMBERS 12 through 32A

- 12. RESOLUTION authorizing a Revised Loan Application to the Texas Water Development Board
- 13. RESOLUTION supporting and approving the proposed development for affordable rental housing of Zion Bayou, located at 5200-5300 Airport Boulevard in the City of Houston, Texas, and authorizing the allocation of 2011 Housing Tax Credits to such development **DISTRICT D ADAMS**
- 14. RESOLUTION supporting and approving the proposed development for affordable rental housing of Trinity East Village, located on fourteen contiguous parcels bordered by St. Charles Street, Tuam Street, Live Oak Street and McGowen Street in the City of Houston, Texas, and authorizing the allocation of 2011 Housing Tax Credits to such development **DISTRICT I RODRIGUEZ**
- 15. ORDINANCE finding and determining that public convenience and necessity no longer require the continued use as a public right-of-way of Glenheath Street, from Glen Loch Drive west to its terminus, and two utility easements with attendant aerial easements, all located in Glenbrook Valley Section 7, or the replat of Block 38, Glenbrook Valley Section 7; vacating and abandoning said right-of-way and easements to Houston Independent School District, owner, in consideration of owner's conveyance to the City of a water meter easement, payment of \$31,647.00 to the City and other consideration **DISTRICT I RODRIGUEZ**
- 16. ORDINANCE amending City of Houston Ordinance No. 2010-372, passed on May 12, 2010, which approved and authorized the submission to the United States Department of Housing and Urban Development of the 2010 Consolidated Action Plan (Also referred to as the 2010-2014 Consolidated Plan and 2010 Action Plan), which included several Federal Grant Applications \$350,000.00 CDBG Fund <u>DISTRICTS B JOHNSON; F HOANG; H GONZALEZ and I RODRIGUEZ</u>
- 17. ORDINANCE appropriating \$3,300,000.00 out of Dangerous Building Consolidated Fund for the abatement of dangerous buildings
- 18. ORDINANCE amending License Agreement with **CROWN COMMUNICATION LLC, Licensor**, and the City of Houston, Texas, Licensee, to allow for an increase of the monthly license fee from \$3,672.00 to \$4,472.00, with an annual escalator of 2%, and payment of \$51,000.00 for costs associated with structural improvements to accommodate additional equipment, all in connection with a New Public Safety Radio System, located at 9220 Tigner Road, Rosharon, Texas
- 19. ORDINANCE amending Government Entity Tower License Agreement between **PINNACLE TOWERS LLC, Licensor**, and the City of Houston, Texas, Licensee, to provide for a change in location of microwave dishes on the communications tower and for payment by the City of \$50,000.00 for costs associated with structural improvements to accommodate the equipment, all in connection with a New Public Safety Radio System, located at 4605 West Baker Road, Baytown, Texas

RESOLUTIONS AND ORDINANCES - continued

- 20. ORDINANCE amending Government Entity Tower License Agreement between **PINNACLE TOWERS ASSET HOLDINGS LLC**, **Licensor**, and the City of Houston, Texas, Licensee, to provide for larger microwave dishes to be installed on the communications tower, a \$400 increase in the monthly license fee, and payment of \$51,000.00 for costs associated with structural improvements to accommodate the additional equipment, all in connection with a New Public Safety Radio System located at 15409 Old Humble Road, Humble, Texas **DISTRICT B JOHNSON**
- 21. ORDINANCE awarding two Job Order Contracts between the City of Houston and **CONGO**, **LLC** and **HOUSTON HABITAT FOR HUMANITY**, **INC** for the 5 Star Energy Efficient Homes Program; providing a maximum contract amount 2 Years \$975,000.00 per contract
- 22. ORDINANCE approving and authorizing Interlocal Agreement among the City of Houston, **REINVESTMENT ZONE NUMBER TWO** and **MIDTOWN REDEVELOPMENT AUTHORITY** for Milling Overlay Maintenance on Austin Street and Crawford Street **DISTRICT I RODRIGUEZ**
- 23. ORDINANCE approving and authorizing Interlocal Agreement among the City of Houston, **REINVESTMENT ZONE NUMBER TWO** and **MIDTOWN REDEVELOPMENT AUTHORITY** for Elgin Street Local Drainage Project **DISTRICT I RODRIGUEZ**
- 24. ORDINANCE consenting to the addition of 107.395 acres of land to **DOWDELL PUBLIC UTILITY DISTRICT**, for inclusion in its district
- 25. ORDINANCE consenting to the addition of 13.95 acres of land to **HARRIS COUNTY MUNICIPAL UTILITY DISTRICT NO. 64**, for inclusion in its district
- 26. ORDINANCE consenting to the addition of 2.2463 acres of land to **PORTER MUNICIPAL UTILITY DISTRICT**, for inclusion in its district
- 27. ORDINANCE approving and authorizing contract between the City and **SIVELL CORPORATION** for Hosting an Interactive Inspection Process Software Application for the Public Works & Engineering Department; providing a maximum contract amount 2 Years with 3 one-year renewals not to exceed \$680,480.00 Building Inspection Fund
- 28. ORDINANCE appropriating \$2,542,040.00 out of Water & Sewer System Consolidated Construction Fund, awarding contract to **REYTEC CONSTRUCTION RESOURCES**, **INC** for FY 11 Fire Hydrant Replacement; setting a deadline for the bidder's execution of the contract and delivery of all bonds, insurance, and other required contract documents to the City; holding the bidder in default if it fails to meet the deadlines; providing funding for engineering and testing, and contingencies relating to construction of facilities financed by the Water & Sewer System Consolidated Construction Fund
- 29. ORDINANCE appropriating \$4,595,000.00 out of Drainage Improvements Commercial Paper Series F Fund, awarding contract to **REYTEC CONSTRUCTION RESOURCES, INC** for Astoria Boulevard Paving and Drainage Improvements; setting a deadline for the bidder's execution of the contract and delivery of all bonds, insurance, and other required contract documents to the City; holding the bidder in default if it fails to meet the deadlines; providing funding for engineering, testing, CIP Cost Recovery, and contingencies relating to construction of facilities financed by the Drainage Improvements Commercial Paper Series F Fund **DISTRICT E SULLIVAN**

RESOLUTIONS AND ORDINANCES - continued

- 30. ORDINANCE appropriating \$1,614,600.00 out of Water & Sewer System Consolidated Construction Fund, awarding contract to **BLASTCO TEXAS INC** for Rehabilitation of Ground Storage Tanks and Cathodic Protection Systems; setting a deadline for the bidder's execution of the contract and delivery of all bonds, insurance, and other required contract documents to the City; holding the bidder in default if it fails to meet the deadlines; providing funding for engineering, testing, CIP Cost Recovery, construction management, and contingencies relating to construction of facilities financed by the Water & Sewer System Consolidated Construction Fund **DISTRICTS F HOANG and G PENNINGTON**
- 31. ORDINANCE NO. 2011-213, passed first reading March 23, 2011
 ORDINANCE granting to **POT-O-GOLD RENTALS, INC**, **A Foreign For-Profit Corporation**, the right, privilege and franchise to collect, haul and transport solid waste and industrial waste from commercial properties located within the City of Houston, Texas, pursuant to Chapter 39, Code of Ordinances, Houston, Texas; providing for related terms and conditions; and making certain findings related thereto **SECOND READING**

MATTERS RELATING TO ESTABLISHMENT OF A MUNICIPAL DRAINAGE UTILITY SYSTEM

- 32. ORDINANCE adopting Article XIV to Chapter 47 of the Code of Ordinances, Houston, Texas, to create a Municipal Drainage Utility System; containing findings and other provisions relating to the foregoing subject; providing an effective date; providing for severability
- a. RECOMMENDATION from Director Department of Public Works & Engineering to approve a schedule of rates to establish and levy drainage charges for the implementation of a Municipal Drainage Utility System

END OF CONSENT AGENDA

CONSIDERATION OF MATTERS REMOVED FROM THE CONSENT AGENDA

MATTERS HELD - NUMBERS 33 through 39

33. MOTION by Council Member Gonzalez/Seconded by Council Member Noriega to adopt recommendation from Director General Services Department for approval of final contract amount of \$1,364,500.00 and acceptance of work on contract with **STUDIO RED ARCHITECTS, LP** for Miller Outdoor Theatre Sound System Replacement - 5.98% over the original Guaranteed Maximum Price after execution of a change order - **DISTRICT D - ADAMS**

TAGGED BY COUNCIL MEMBER JONES

This was Item 6 on Agenda of March 23, 2011

34. ORDINANCE amending City of Houston Ordinance No. 2004-1003 relating to employment conditions, compensation and benefits of classified police officers of the City of Houston; ratifying the 2011 Meet and Confer Agreement between the City of Houston and the **HOUSTON POLICE OFFICERS' UNION**, and containing other provisions relating to the foregoing subject; suspending the operation of certain ordinances; providing for severability

TAGGED BY COUNCIL MEMBERS CLUTTERBUCK and JOHNSON

This was Item 26 on Agenda of March 23, 2011

MATTERS HELD – continued

- 35. ORDINANCE approving and authorizing contract between the City and **XEROX CORPORATION** for Multi-Function Office Machines for Various Departments for the City of Houston; providing a maximum contract amount 3 Years with 2 one-year options \$12,000,000.00 Central Service Revolving Fund **TAGGED BY COUNCIL MEMBERS JONES and HOANG**This was Item 34 on Agenda of March 23, 2011
- 36. ORDINANCE appropriating \$2,312,400.00 out of Street & Bridge Consolidated Construction Fund, awarding contract to **RESICOM**, **INC** for Safe Sidewalk Project; setting a deadline for the bidder's execution of the contract and delivery of all bonds, insurance, and other required contract documents to the City; holding the bidder in default if it fails to meet the deadlines; providing funding for engineering, testing, CIP Cost Recovery, and contingencies relating to construction of facilities financed by the Street & Bridge Consolidated Construction Fund **DISTRICTS B JOHNSON; C CLUTTERBUCK and H GONZALEZ**

TAGGED BY COUNCIL MEMBER JONES

This was Item 43 on Agenda of March 23, 2011

- 37. ORDINANCE appropriating \$1,984,500.00 out of Woodlands Regional Participation Fund; awarding construction contract to the **GONZALEZ GROUP, L.P.** for Lake Houston Park Phase One; setting a deadline for the proposer's execution of the contract and delivery of all bonds, insurance and other required contract documents to the City; holding the proposer in default if it fails to meet the deadlines; providing funding for engineering and materials testing, Civic Art Program and contingencies relating to construction of facilities financed by Woodlands Regional Participation Fund **TAGGED BY COUNCIL MEMBER JONES**This was Item 47 on Agenda of March 23, 2011
- 38. WRITTEN Motion by Council Member Gonzalez to amend Item 38A below to reduce the appropriation from \$2,766,738.74 to \$1,637,205.11 TAGGED BY COUNCIL MEMBER ADAMS
- a. ORDINANCE appropriating \$2,766,738.74 out of Equipment Acquisition Consolidated Fund for Purchase of Automobiles, Vans, Utility Vehicles, and Light-Duty Trucks for Various Departments TAGGED BY COUNCIL MEMBER ADAMS

This was Item 52 on Agenda of March 23, 2011

b. WRITTEN Motion by Council Member Gonzalez to amend Item 38C below to reduce the authority for purchase orders to certain vendors as follows:

Philpott Motors Ltd, d/b/a Philpott Ford \$2,413,764.00
Ron Carter Automotive \$560,293.00
Caldwell Automotive Partners, LLC d/b/a Caldwell Country Chevrolet \$258,902.00
Johnson Whitesboro Ford, d/b/a Holiday Ford \$385,922.10
Fred Haas Toyota Country \$164,137.00

TAGGED BY COUNCIL MEMBER ADAMS

c. RECOMMENDATION from Purchasing Agent to award to PHILPOTT MOTORS, LTD., d/b/a PHILPOTT FORD - \$3,006,220.00, RON CARTER AUTOMOTIVE - \$671,943.00, CALDWELL AUTOMOTIVE PARTNERS, LLC d/b/a CALDWELL COUNTRY CHEVROLET - \$627,321.00, TOMMIE VAUGHN MOTORS, INC - \$466,896.00, JOHNSON WHITESBORO FORD d/b/a HOLIDAY FORD - \$492,866.83, FRED HAAS TOYOTA COUNTRY - \$409,136.00 and CALDWELL AUTOMOTIVE PARTNERS, LLC d/b/a CALDWELL COUNTRY FORD - \$61,635.00 for Automobiles, Vans, Utility Vehicles, and Light-Duty Trucks for a total of \$5,736,017.83 for Various Departments - \$2,969,279.09 - Enterprise, Stormwater and Other Funds - TAGGED BY COUNCIL MEMBER ADAMS

This was Item 52A on Agenda of March 23, 2011

MATTERS HELD – continued

39. ORDINANCE approving and authorizing contract between the City of Houston and Connecticut General Life Insurance Company for an administrative services agreement related to the administration of various health plans in compliance with Council Motion 2011-0228

This was a portion of Item 53 on Agenda of March 23, 2011

MATTERS TO BE PRESENTED BY COUNCIL MEMBERS - Council Member Adams first

ALL ORDINANCES ARE TO BE CONSIDERED ON AN EMERGENCY BASIS AND TO BE PASSED ON ONE READING UNLESS OTHERWISE NOTED, ARTICLE VII, SECTION 7, CITY CHARTER

NOTE - WHENEVER ANY AGENDA ITEM, WHETHER OR NOT ON THE CONSENT AGENDA, IS NOT READY FOR COUNCIL ACTION AT THE TIME IT IS REACHED ON THE AGENDA, THAT ITEM SHALL BE PLACED AT THE END OF THE AGENDA FOR ACTION BY COUNCIL WHEN ALL OTHER AGENDA ITEMS HAVE BEEN CONSIDERED


CITY COUNCIL RESERVES THE RIGHT TO TAKE UP AGENDA ITEMS OUT OF THE ORDER IN WHICH THEY ARE POSTED IN THIS AGENDA. ALSO, AN ITEM THAT HAS BEEN TAGGED UNDER CITY COUNCIL RULE 4 (HOUSTON CITY CODE §2-2) OR DELAYED TO ANOTHER DAY MAY BE NEVERTHELESS CONSIDERED LATER AT THE SAME CITY COUNCIL MEETING

CITY COUNCIL CHAMBER - CITY HALL 2nd FLOOR - TUESDAY MARCH 29, 2011 2:00PM

NON-AGENDA

1MIN 1MIN 1MIN MR. LESLIE K IAN – 3610 Latma Dr. – 7 7025 – 713-745-0023 – Texting while driving MR. JAYVON HILL – 3617 Norris – 77025 – 713-295-5268 – Texting while driving MS. HELENA MARLOWE – 3617 Norris – 77025 – 713-295-5268 – Texting while driving MS. MIA HILL - 3617 Norris - 77025 - 713-295-5268 - Texting while driving MS. Y'DARI HUNT - 3617 Norris - 77025 - 713-295-5268 - Texting while driving MS. MAYSOON MOHAMMAD - 3617 Norris – 77025 – 713-295-5268 – Texting while driving 2MIN 2MIN 2MIN DR. LAURA MURILLO – 1801 Main, Ste. 890 – 77002 – 77002 – Proposition 1 3MIN 3MIN 3MIN MS. IFIOK AGUSTA EKONG – 5803 Treamont, No. D – Dallas – TX – 75214 – 469-774-2694 – Probate will minerals rights MR. TONY MORRIS – 2400 South Loop West, Ste. 515 – 77054 – 713-664-5362 – Propane Ordinance MR. ROBERT EDNESS – 6221 Main – 77030 – 713-367-3826 – Police rational arrest MS. MARY TAYLOR – 1403 Fashion Hill Dr. – 77008 – 281-445-0682 – Police theft, Stubner Airline Park, Joe Turner MR. WILLIAM BEAL – 5814 Overdale – 77033 – no phone – Elvis Presley King of Rock n Roll MR. SAMMIE JONES – No address – No phones – the_last_outpost@yahoo.com – I want a change MR. CLYDE BENJAMIN – 10210 Forum West, No. 532 – 77036 – 281-690-7218 - Employment **PREVIOUS** 1MIN 1MIN 1MIN MS. KRYSTAL MUHAMMAD - 7125 Reed Rd. - 77087 - 713-261-3558 - Justice for Charles Ray Jr., and all victims of police brutality MR. REGINALD PREDOM – 125 Dyna – 77060 – 832-881-7265 – HPD MS. JOGRETTA WILLIAMS – Post Office Box 42505 – 77242 – 713-542-4842 – No help for person with disabilities PRESIDENT JOSEPH CHARLES - Post Office Box 524373, Ste. 227 - 77052-4373 - 713-928-2871 -AD Parker – C/Council Members – C/ Attorney Colossal Murders Count – Death Penalty – CT – Case

MS. TAMMY BETANCOURT - 12018 Wood Hollow Ln. - 77043 - 713-203-0726 - Rain Tax



Office of the Mayor City of Houston Texas

MAR 3 0 2011

COPY TO EACH MEMBER OF COUNCIL:

CITY SECRETARY: 3-10-11

COUNCIL MEMBER:

March 9, 2011

The Honorable City Council City of Houston

Dear Council Members:

Pursuant to Section 6-132 of the City of Houston Code of Ordinances, I am nominating the following individual for appointment to the Animal Advisory Committee Board of Directors, subject to Council confirmation:

Ms. Deborah A. Gebhardt, appointment to Position Six, for an unexpired term ending December 31, 2011.

Résumé of the nominee is attached for your review.

Sincerely,

Annise D. Parker

Mayor

CC:

AP:JC:jsk

Attachment

Mr. David Atencio, General Manager, Bureau of Animal Regulation and Care (BARC)

Mr. Alfred Moran, Director, Administration and Regulatory Affairs (ARA)

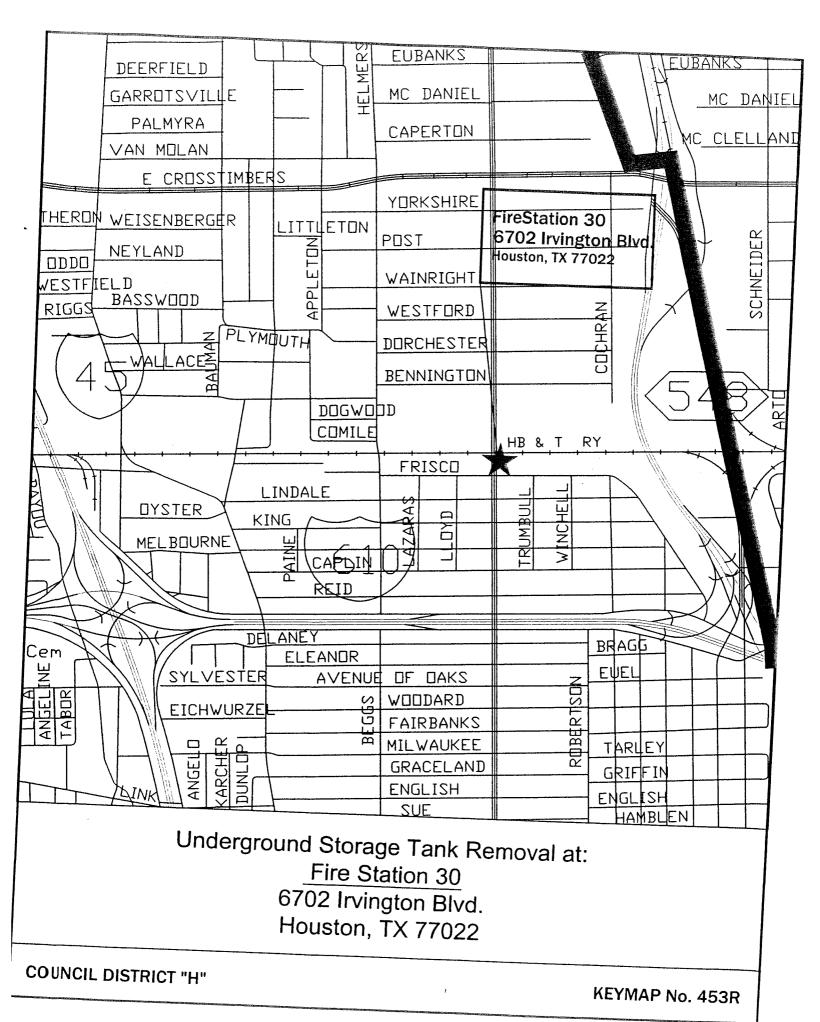
POST OFFICE BOX 1562 • HOUSTON, TEXAS 77251

TO: Mayor via City Secretary REQUEST FOR COUNCIL ACTION SUBJECT: Accept Work Page Agenda AIA General Contractors, Inc. 1 of 1 **Item** Underground Storage Tank Removal at Fire Station 30 WBS No. C-000170-0018-4 FROM (Department or other point of origin): **Origination Date Agenda Date** General Services Department MAR 3 0 2011 **DIRECTOR'S SIGNATURE:** Council District affected: Scott Minnix Н For additional information contact: Date and identification of prior authorizing Jacquelyn L. Nisby Phone: 832-393-8023 Council action: Ordinance No: 10-0696 Dated: 09-01-2010 RECOMMENDATION: Pass a motion approving the final contract amount of \$ 17,915.00 accept the work and authorize final payment. Amount and Source of Funding: No Additional Funding Required **Finance Budget: Previous Funding:** \$40,147.00 Fire Consolidated Construction Fund (4500) SPECIFIC EXPLANATION: The General Services Department recommends that City Council approve the final contract amount of \$17,915.00 or -24.63% under the original contract amount, accept the work and authorize final payment to AIA General Contractors, Inc. for underground storage tank removal at Fire Station 30 for the Houston Fire Department. PROJECT LOCATION: 6702 Irvington Boulevard, Houston, Texas (Key Map 453-R) PROJECT DESCRIPTION: The project removed two 1,000 gallon fiberglass reinforced, single wall diesel underground storage tanks (USTs) along with associated lines, observation wells, manholes and other ancillary equipment. The work also disposed of aqueous liquid, replaced concrete pavement, waste classification, loading, hauling and disposed of debris generated as a result of all activities. CONTRACT COMPLETION AND COST: The contractor completed the project within 90 days: the original contract duration of 30 days plus 60 days approved by Change Orders. The final cost of the project including Change Orders is \$17,915.00, a decrease of \$5,855.00 under the original contract amount. PREVIOUS CHANGE ORDERS: Change Orders 1 and 2 granted non-compensable time extensions to meet the 30-day advance notice requirement by Texas Commission on Environmental Quality (TCEQ) before starting any UST work, and also provided credits to the contract for work and materials not required to complete the project. SM:HB:JLN:GM:FK:fk c: Marta Crinejo, Jacquelyn L. Nisby, Robert Gallegos, Calvin Curtis, Jack Williams, Gabriel Mussio, Martha Leyva, File REQUIRED AUTHORIZATION CUIC ID # 25GM251 **General Services Department:** Other Authorization: **Houston Fire Department:** Humberto Bautista, P.E.

Assistant Director

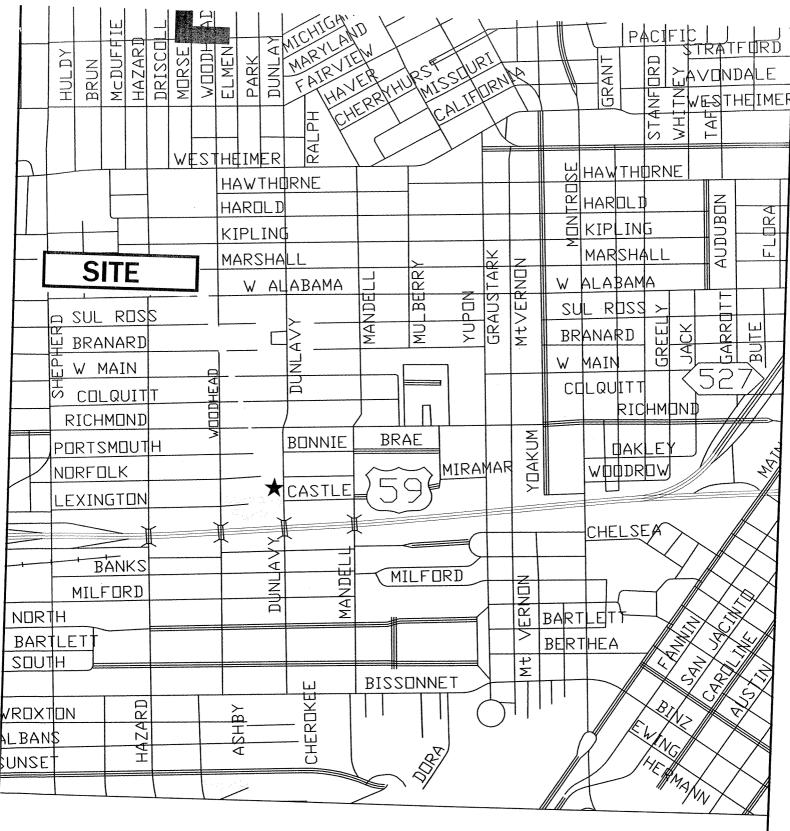
Terry X. Garrison

Fire Chief



Mayor via City Secretary REQUEST FOR COUNCIL ACTION SUBJECT: Accept Work Times Construction, Inc. Page Agenda Ervan Chew Park 1 of 1 ltem WBS No. F-000668-0001-4 FROM (Department or other point of origin): General Services Department Origination Date Agenda Date 3-24-11 MAR 3 0 2011 DIRECTOR'S SIGNATURE Council District(s) affected: Scott Minnix For additional information contact: Date and identification of prior authorizing Jacquelyn L. Nisby Phone: 832-393-8023 Council action: Ordinance No. 2010-364, May 12, 2010 RECOMMENDATION: Pass a motion approving the final contract amount of \$442,978.00, accept the work, and authorize final payment. Amount and Source of Funding: No Additional Funding Required **Finance Budget: Previous Funding:** \$465,200.00 Parks Consolidated Construction Fund (4502) \$ 6,000.00 Parks Special Fund (4012) \$471,200.00 Total Funding SPECIFIC EXPLANATION: The General Services Department recommends that City Council approve the final contract amount of \$442,978.00 or 4.97% over the original contract amount, accept the work and authorize final payment to Times Construction, Inc. for construction services in connection with Ervan Chew Park for the Parks PROJECT LOCATION: 4502 Dunlavy Street, (492Z) PROJECT DESCRIPTION: The project demolished the existing pool, pool deck and restroom building; provided site grading and detention, new concrete walks, basketball half-court, seat walls, new sprayground with associated utilities, new site furnishings; relocated chain-link gates to the dog run; site lighting, sodding, hydroseeding and tree CONTRACT COMPLETION AND COST: The contractor completed the project within 184 days: the original contract time of 120 plus 64 days approved by Change Orders. The final cost of the project, including Change Orders is \$442,978.00, an increase of \$20,978.00 over the original contract amount. James Patterson Associates, Inc. dba White Oak Studio was the design consultant and construction manager for PREVIOUS CHANGE ORDERS: Change Orders 1-2 modified the electrical panel to comply with Code; installed a drain line clean out at the new drinking fountain; removed two light fixtures that illuminated neighboring residences; installed a mow strip around exposed piping; installed backflow preventer cages; installed a new door on pump house and repaired masonry on the existing pump house; added landscape and playground mulch to prevent soil erosion and increase fall surface; pruned five live oak trees along sidewalk to prevent injury from falling branches; re-routed alignment of storm line due to underground utility interference; and added non-compensable time to the SM:RAV:JLN!LJ!DE c: Marta Crinejo, Jacquelyn L. Nisby, Calvin R. Curtis, Mark Ross, Robert Gallegos, Tia Justice, Morris Scott, Christopher Gonzales, Lisa Johnson, Martha Leyva, Gabriel Mussio, Russell Lee, File 1008 REQUIRED AUTHORIZATION General Services Department: CUIC ID # 25PARK145 Parks and Recreation Department: Joe Turner Direct Richard A. Vella Chief of Design & Construction Division Director

Lf



Ervan Chew Park 4502 Dunlavy St. Houston , TX 77006

COUNCIL DISTRICT "D"

WBS No. F-000668-0001-4

KEY MAP NO. 492Z

...... YILL OILY DECIRETARY REQUEST FOR COUNCIL ACTION SUBJECT: Accept Work Times Construction, Inc. Page Agenda Item 1 of 1 Law Park Lighting WBS No. F-000742-0001-4 FROM (Department or other point of origin): **Origination Date** Agenda Date 3/23/11 General Services Department MAR 3 0 2011 **DIRECTOR'S SIGNATURE:** Council District affected: ජිcott Minnix Ε For additional information contact: Date and identification of prior authorizing Jacquelyn L. Nisby Phone: 832-393-8023 Council action: Ordinance No. 2010-426; June 2, 2010 RECOMMENDATION: Pass a motion approving the final contract amount of \$176,057.00 accept the work, and Amount and Source of Funding: No Additional Funding Required **Finance Budget: Previous Funding:** \$196,544.00 General Improvement Consolidated Construction Fund (4509)

SPECIFIC EXPLANATION: The General Services Department recommends that City Council approve the final contract amount of \$176,057.00 or 3.87% over the original contract amount, accept the work and authorize final payment to Times Construction, Inc. for construction services in connection with the Law Park Lighting for the

PROJECT LOCATION: 6100 Vasser (534Y)

PROJECT DESCRIPTION: Installed new lighting along the walking trail and parking lots.

CONTRACT COMPLETION AND COST: The contractor completed the project within 152 days: the original contract time of 120 days plus 32 days approved by Change Orders. The final cost of the project, including Change Orders is \$176,057.00, an increase of \$6,557.00 over the original contract amount.

M2L Associates, Inc. was the design consultant and construction manager for the project.

PREVIOUS CHANGE ORDERS: Change Orders 1-2 added non-compensable time due to new light poles being on backorder; added three additional light pole piers and bases to increase lighting and new concrete pad for existing bench; repaired existing electrical feeder wire to the ballfield and upgraded wiring to the existing trail lights to meet the current National Electrical Code standards.

SM: RAV:JLN DMS:bo

c: Marta Crinejo, Jacquelyn L. Nisby, Mark Ross, Calvin Curtis, Morris Scott, Chris Gonzales, Russell Lee, Martha Leyva,

REQUIRED AUTHORIZATION

CUIC ID# 25PARK146 Parks and Recreation Department:

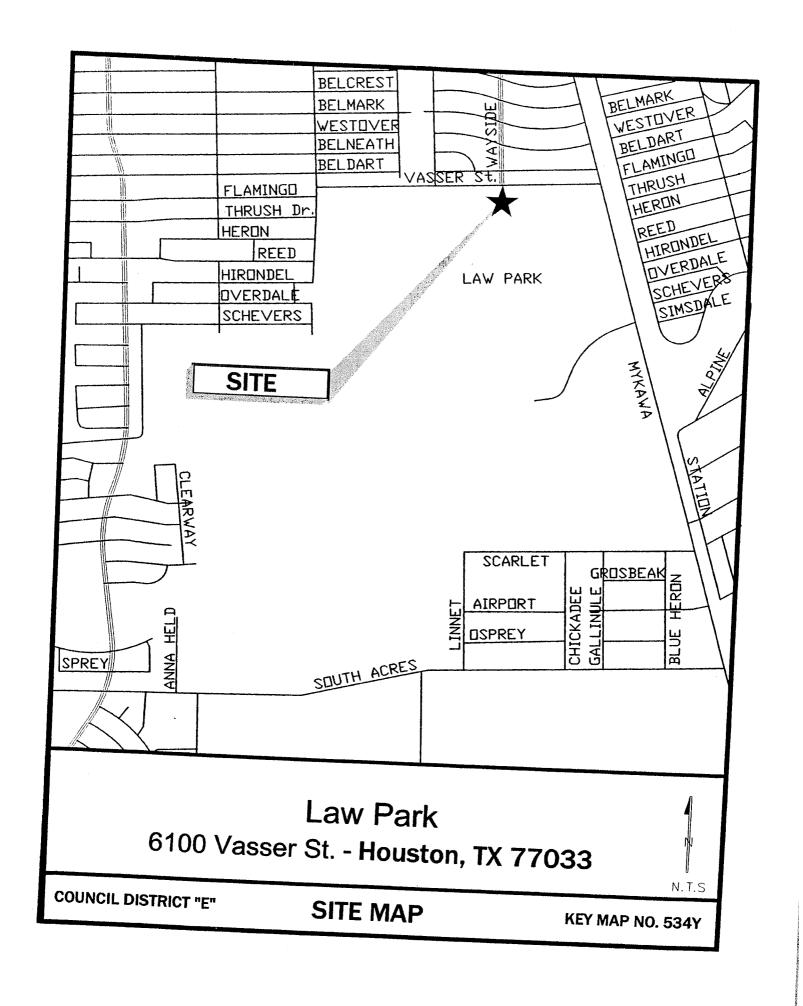
General Services Department:

Richard/A. Vella

Joe T/urner

Chief of Design & Construction Division

Director



TO: Mayor via City Secretary REQUEST FOR COUNCIL ACTION SUBJECT: Accept Work for Academy Street (N. Braeswood to Category Page Agenda Item Merrick) Storm Sewer Project Segment 1; WBS No. M-000255-0002-4, #1,7 1 of 2 S-000500-0068-4; R-000500-0068-4. FROM (Department or other point of origin): **Origination Date Agenda Date** Department of Public Works and Engineering MAR 3 0 2011 DIRECTOR'S SIGNATURE: Council District affected: Daniel W. Krueger, P.E., Director For additional information contact: Date and identification of prior authorizing Council action: J. Timothy Lincoln, P.E. Ord. # 2008-592 Senior Assistant Director dated:06/25/2008 Phone: (832) 395-2355

RECOMMENDATION: (Summary) Pass a motion to approve the final Contract Amount of \$8,332,209.13 or 2.72% under the original Contract Amount, accept the Work and authorize final payment.

Amount and Source of Funding: No additional funding required. Total (original) appropriation of \$3,371,000.00 from the Drainage Improvements Commercial Paper Series F Fund No. 4030, \$1,599,000.00 from the Water and Sewer Consolidated Construction Fund No. 8500, and \$4,500,000.00 from the Street and Bridge Consolidated Construction Fund No. 4506.

PROJECT NOTICE/JUSTIFICATION: This project was part of the Storm Drainage Capital Improvement Plan (CIP) and was required to provide drainage improvements to alleviate flooding due to insufficient pipe capacity in this subdivision.

<u>DESCRIPTION/SCOPE</u>: This project consisted of the construction of approximately 302 linear foot of 7-ft x 5-ft and 3-ft x 1 ft reinforced concrete storm box, 13,348 linear foot of 66-inch thru 24-inch storm sewer pipe including inlet leads, 300 linear foot of 6-inch thru 10-inch sanitary sewer pipe, 18,900 linear foot of 8-inch and 12-inch water line, 46,700 square yard of 6-inch thru 10-inch thick reinforced concrete roadway pavement with curb and gutter, 80,000 square foot of 4-1/2 - inch thick concrete sidewalk, and all appurtenances for a complete project. R. G. Miller Engineers, Inc. designed the project with 585 calendar days allowed for construction. The project was awarded to Pace Services, L.P. with an original Contract

LOCATION: The project area is generally bounded by Stella Link on the east, Kilmarnock Ditch (D113-00-00) on the west, Merrick on the north, and Brays Bayou on the south. The project is located in Key Map Grids 532J and 532E.

CONTRACT COMPLETION AND COST: The Contractor, Pace Services, L.P., has completed the work under subject Contract. The project was completed with an additional 5 days approved by Change Order No. 1. \$1,483.00 of Quality Control Retest Cost is reflected in the final payment to the Contractor. The final cost of the project, including overrun and underrun of estimated bid quantities and previously approved Change Orders No. 1, 2 and 3 \$8,332,209.13, a decrease of \$232,992.72 or 2.72% under the original Contract Amount.

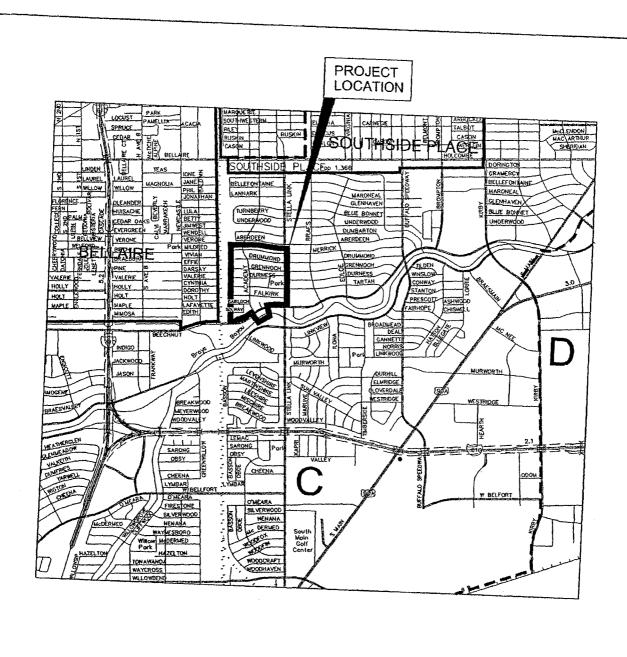
The decreased cost is a result of difference between planned and measured quantities. This decrease is primarily the result of an underrun in Bid Item No. 4 - Provide and Install low profile concrete barriers, Bid Item No. 5 - Relocate low profile concrete barriers, Bid Item No. 6 - Remove low profile concrete barriers, Bid Item No. 11 - Sidewalk checker plates, including hardware, complete in place, Bid Item No. 15 - Ground water control for open-cut construction, Bid Item No. 31 -Abandon and fill 24-inch diameter sewer, Bid Item No. 33 - Abandon and fill 18-inch diameter storm sewer, Bid item No. 35 - Temporary Detour Pavement per TCP, Type D hot-mix asphaltic concrete pavement, 1 ½ inch, including 6-inch flexible

REQUIRED AUTHORIZATION					
Finance Department:	Other Authorization:	Other Authorization:	20НА96	J.	
		Daniel R. Menendez, P.E., Depu Engineering and Construction D	ty Director ivision		

Date	SUBJECT: Accept Work for Academy Street (N. Braeswood to Merrick) Storm Sewer Project Segment 1; WBS No. M-000255-0002-4, S-000500-0068-4; R-000500-0068-4; R-0	Originator's Initials	Page
	000500-0068-4.	-/4	2 of 2
100	t, Bid Item No. 95 – Service stubs or reconnections without stack on 8-inch diameter sar ut, plug, and abandon existing 6-inch diameter water main, Bid Item 107 – Cut, plug, at water main, and Extra Unit Price Items, which were not necessary to complete the project	بالمسمعات المسمعات	l Item No ing 8-incl
	BE PARTICIPATION: The M/W/SBE goal established for this project was 19.50%.		

DWK:DRM:JTL(JAK:JEC:ha
Z:\E&C Construction\South Sector\PROJECT FOLDER\M-000255-0002-4 (ACADEMY)\Closeout\RCA\RCA - Closeout.doc

c: File No.: M-000255-0002-4/21.0



3000 1500

SCALE IN FEET

ACADEMY STREET STORM SEWER SEGMENT 1 WBS NO. M-000255-0002-4 KEY MAP NO 532 E & J COUNCIL DISTRICT C

LEGEND

SYMBOL

3000

DESCRIPTION

COUNCIL DISTRICT BOUNDARY CITY LIMITS

Fr.g.miller engineers since 1966
12121 Mickehester Lane - Suite 260
Houston, Texas 77079
DATE MAY, 19, 2008

EXHIBIT No. 2

VICINITY MAP

ACADENY STUDYGOLEXHIBITSORCA-EXHIBIT2.DWG MAY, 19, 2008 2:54pm

Mayor via City Secretary TO:

REQUEST FOR COUNCIL ACTION

rom: (Department or other point of origin): epartment of Public Works and Engineering irector's Signature: aniel W. Krueger, P.E. or additional information contact:	Origination Date Council District affe	-	Agenda Date
irector's Signature: aniel W. Krueger, P.E.	Council District affe		3 Date
aniel W. Krueger, P.E.	Council District affe		MAR 3 0 2011
		ected:	
or additional information contact:	A, B, C, D, E, G, and I		
effrey Weatherford, P.E., PTOE eputy Director 32) 395-2461	Date and identificat action: Ordinance #: 2006-438 Dated: 5/03/06		authorizing Council
ecommendation: (Summary) uss a motion to approve the final Contract Amount of \$1 work, and authorize final payment.	0,00,00	r the original (Contract amount, accept
riginal appropriation of \$1,963,022.88 from Street & Brid ROJECT NOTICE/JUSTIFICATION: This project was re-constructing traffic signals to allow enhanced interconstructing or 251,752,699.00 and 730 days allowed for constructing or 251,752,699.00 and 730 days allowe	as necessary to improving mannectivity and control. Statewide Traffic Signal Control re-constructing traffic signal in swithin Council Districts A ctor, Statewide Traffic Signal than additional 730 days at 207.61 or 0.81% under the control of th	nobility and punpany with an als. B, C, D, E, G I Company happroved by time	original Contract Amount G, and I. (See Exhibit A) as completed the work the extensions. The final
WBE PARTICIPATION: The M/WBE goal for this proppliance Division, the actual participation was 20.74%. mative Action. K:JSW:Ihm hments usan Bandy, Jeffrey Weatherford, P.E., PTOE, Robert oile	oject was 17%. According to The contractor was awarde	O Affirmative A	Action Contract ading rating from
QUIRED AUTHORIZATION			
nce Department: Other Authorization		UIC ID# 20J	
	Othe	r Authorizat	ion:
			3/17/1,
	Deput	y Weatherford y Director & Transporta	

	EXHIBIT '	"A"	
-	Location	Keymap	Council Distric
1	Crocket @ W. O		
2	Crocket @ W. Orem,	571 F	D
$\frac{-2}{3}$	Fire Station #4 (Little York)	411 S	A
4	Blueridge @ Fuqua	571 W	D
$\frac{7}{5}$	Ashford Pkwy @ Dairy Ashford	488 M	G
$\frac{3}{6}$	Bellfort @ Jutland	533 Z	D
$\frac{0}{7}$	Inwood @ Kirby	492 Q	С
8	Richmond @ S. Rice	491 Y	c
9	Bay Area @ Kreugerway/University	618 H	E
$\frac{9}{10}$	Bagby @ Texas	493 L	
$\frac{10}{11}$	Bellaire @ Tarneff	530 H	lc
12	Richmond @ Shadowbriar	488 Z	G
	Tamkon @ Coasiugan	495 Z	
13	TC Jester @ Watonga	451 H	A
14	Blalock @ Longpoint	450 Y	A
15	Hillcroft @ N Braeswood	531 S	C
16	Hillcroft @ Beechnut	531 N	C
17	OST @ Wheeler	534 G	
18	Gessner @ Kingsride	490 A	G
19	Gessner @ Barryknoll		G
20	LittleYork @ Foy		В
21	Little York @ Bentley		В
22_	Little York @ Aldine-Westfield		В
23	Little York @ Little York Plaza		
4	Crawford @ Pierce	493 U	В

TO: Mayor via City Secretary

REQUEST FOR COUNCIL ACTION

SUBJECT: Accept Work for South Zone Traffic Signal Construction VBS No. N-000650-0027-4		Construction	Page 1 of 1	Agenda Item #	
From: (Department or oth	er point of origin):	Origination Date		Agenda Date	
Department of Public Works a	nd Engineering			MAR 3 0 2011	
Director's Signature:	WK	Council District af			
Daniel W. Krueger, P.	0 9() /	A, C, D, E, F, G, and			
For additional information Jeffrey Weatherford, P.E., PTC Deputy Director (832) 395-2461		Date and identifica action: Ordinance #: 2007-68		authorizing Council	
		Dated: 06/13/07			
Recommendation: (Summ Pass a motion to approve the fithe work, and authorize final pa	nal Contract Amount of \$2, yment.		ler the original	Contract amount, accept	
Amount and Source of Fun (Original appropriation of \$2,348	iding: No additional fundi 3,677.59 from Street & Brid	ng required. ge Consolidated Construc	ction Fund No.	4506)	
PROJECT NOTICE/JUSTIFI or re-constructing traffic signals	CATION: This project was	necessary to improving i	mobility and put	olio anti-t	
DESCRIPTION/SCOPE: The	n project	and doning,			
DESCRIPTION/SCOPE: The of \$2,115,925.75 and 730 days a	project was awarded to Trallowed for constructing or	raffic Systems Construction re-constructing traffic sign	n, Inc., with an als.	original Contract Amount	
DESCRIPTION/SCOPE: The of \$2,115,925.75 and 730 days a COCATION: This project was a CONTRACT COMPLETION of the subject Contract. The ost of the project, is \$2,115,387 was previously approved to me	e project was awarded to Trallowed for constructing or located at various locations AND COST: The Contract project was completed with 1.83, a decrease of \$537.92 are City of Houston Standard 1.84 and 1.85 are 1.64 at 1.85 are 1.65 are 1.65 are 1.85 are 1.65 are 1.85 are 1	raffic Systems Construction re-constructing traffic sign within Council Districts A or, Traffic Systems Construction an additional 365 days at or 0.03% under the original and National Electrical	n, Inc., with an als. , C, D, E, F, G, ruction, Inc. had pproved by time al Contract Am Code requirem	original Contract Amount and I. (See Exhibit A) s completed the work e extensions. The final nount. Change Order No. nents.	
DESCRIPTION/SCOPE: The of \$2,115,925.75 and 730 days a DOCATION: This project was a DOCATION: This project was a DOCATION: The cost of the project, is \$2,115,387 was previously approved to me of the project was a pro	e project was awarded to Trallowed for constructing or located at various locations AND COST: The Contract project was completed with 1.83, a decrease of \$537.92 are City of Houston Standard 1.84 and 1.85 are 1.64 at 1.85 are 1.65 are 1.65 are 1.85 are 1.65 are 1.85 are 1	raffic Systems Construction re-constructing traffic sign within Council Districts A or, Traffic Systems Construction an additional 365 days at or 0.03% under the original and National Electrical	n, Inc., with an als. , C, D, E, F, G, ruction, Inc. had pproved by time al Contract Am Code requirem	original Contract Amount and I. (See Exhibit A) completed the work e extensions. The final nount. Change Order No. nents.	
DESCRIPTION/SCOPE: The of \$2,115,925.75 and 730 days a LOCATION: This project was a LOCATION: This project was a located the subject Contract. The cost of the project, is \$2,115,387 was previously approved to me located participation. The compliance Division, the actual participative Action. WK:JSW:Ihm tachments Susan Bandy, Robert Gallegos	e project was awarded to The allowed for constructing or cocated at various locations. AND COST: The Contract project was completed with .83, a decrease of \$537.92 art City of Houston Standard Project Was 52.41%. The M/WBE goal for this project in the project was 52.41%.	raffic Systems Construction re-constructing traffic sign is within Council Districts A or, Traffic Systems Construction an additional 365 days at or 0.03% under the originals and National Electrical ect was 20%. According The contractor was award	n, Inc., with an als. , C, D, E, F, G, ruction, Inc. had pproved by time all Contract Arr Code requirem to Affirmative A an "Outstand	original Contract Amount and I. (See Exhibit A) s completed the work e extensions. The final rount. Change Order No. nents.	
DESCRIPTION/SCOPE: The of \$2,115,925.75 and 730 days a DOCATION: This project was a DOCATION: This project was a provided the subject Contract. The cost of the project, is \$2,115,387 was previously approved to me M/WBE PARTICIPATION: The compliance Division, the actual profirmative Action. WK:JSW:Ihm tachments Susan Bandy, Robert Gallegos EQUIRED AUTHORIZATION	e project was awarded to The allowed for constructing or cocated at various locations. AND COST: The Contract project was completed with .83, a decrease of \$537.92 art City of Houston Standard Project Was 52.41%. The M/WBE goal for this project in the project was 52.41%.	raffic Systems Construction re-constructing traffic sign is within Council Districts A or, Traffic Systems Construction an additional 365 days at or 0.03% under the originals and National Electrical ect was 20%. According The contractor was award	n, Inc., with an als. , C, D, E, F, G, ruction, Inc. had pproved by time all Contract Am Code requirem to Affirmative A an "Outstand Glothen, Morris	original Contract Amount and I. (See Exhibit A) scompleted the work e extensions. The final nount. Change Order No. nents. ction Contract ding" rating from	
DESCRIPTION/SCOPE: The of \$2,115,925.75 and 730 days a DOCATION: This project was a DOCATION: This project was a provided the subject Contract. The cost of the project, is \$2,115,387 was previously approved to me M/WBE PARTICIPATION: The compliance Division, the actual profirmative Action. WK:JSW:Ihm tachments Susan Bandy, Robert Gallegos EQUIRED AUTHORIZATION	e project was awarded to The allowed for constructing or cocated at various locations. AND COST: The Contract project was completed with .83, a decrease of \$537.92 art City of Houston Standard Project Was 52.41%. The M/WBE goal for this project in the project was 52.41%.	raffic Systems Construction re-constructing traffic sign within Council Districts A or, Traffic Systems Construction an additional 365 days at or 0.03% under the originals and National Electrical ect was 20%. According The contractor was award	n, Inc., with an als. , C, D, E, F, G, ruction, Inc. had pproved by time all Contract Am Code requirem to Affirmative A an "Outstand Glothen, Morris	original Contract Amount and I. (See Exhibit A) so completed the work extensions. The final rount. Change Order No. ments. Ction Contract ding" rating from Scott, Craig Foster	
DESCRIPTION/SCOPE: The of \$2,115,925.75 and 730 days a DOCATION: This project was a DOCATION: This project was a DOCATION: This project, is \$2,115,387 was previously approved to me of the project, is \$2,115,387 was previously approved to me of the project, is \$2,115,387 was previously approved to me of the project, is \$2,115,387 was previously approved to me of the project, is \$2,115,387 was previously approved to me of the project, is \$2,115,387 was previously approved to me of the project, is \$2,115,387 was previously approved to me of the project was a previously approved to me of the project was a previously approved to me of the project was a previously approved to me of the project was a	e project was awarded to The allowed for constructing or cocated at various locations and COST: The Contract project was completed with 83, a decrease of \$537.92 and City of Houston Standards of MWBE goal for this project in MWBE goal for this project city of Houston Standards of MWBE goal for this project city and contract of the MWBE goal for the project city of Houston Standards of MWBE goal for the project city of Houston Was 52.41%.	raffic Systems Construction re-constructing traffic sign within Council Districts A or, Traffic Systems Construction an additional 365 days at or 0.03% under the originals and National Electrical ect was 20%. According The contractor was award	n, Inc., with an als. , C, D, E, F, G, ruction, Inc. has pproved by time all Contract Arr Code requirem to Affirmative A ed an "Outstand Glothen, Morris	original Contract Amount and I. (See Exhibit A) so completed the work extensions. The final rount. Change Order No. ments. Ction Contract ding" rating from Scott, Craig Foster	
DESCRIPTION/SCOPE: The of \$2,115,925.75 and 730 days a DOCATION: This project was a DOCATION: This project was a provided the subject Contract. The cost of the project, is \$2,115,387 was previously approved to me M/WBE PARTICIPATION: The compliance Division, the actual profirmative Action. WK:JSW:Ihm tachments Susan Bandy, Robert Gallegos EQUIRED AUTHORIZATION	e project was awarded to The allowed for constructing or cocated at various locations and COST: The Contract project was completed with 83, a decrease of \$537.92 and City of Houston Standards of MWBE goal for this project in MWBE goal for this project city of Houston Standards of MWBE goal for this project city and contract of the MWBE goal for the project city of Houston Standards of MWBE goal for the project city of Houston Was 52.41%.	raffic Systems Construction re-constructing traffic sign within Council Districts A for, Traffic Systems Construction an additional 365 days at or 0.03% under the original ds and National Electrical ect was 20%. According The contractor was award TOE, LaVerne Hollins-Mc	n, Inc., with an als. , C, D, E, F, G, ruction, Inc. has pproved by time all Contract Arr Code requirem to Affirmative A ed an "Outstand Glothen, Morris	original Contract Amount and I. (See Exhibit A) s completed the work e extensions. The final rount. Change Order No. rients. ction Contract ding" rating from Scott, Craig Foster 20JSW50 on:	

EXHIBIT A

		- EXHIBIT A	
	Location	Key Map	
		Key Wap	Council District
Corporate	Harwin	529D	F
MLK	East Orem	574N	D
Richmond	SH 6	488W	G
Hawthorne	Montrose	493S	
Dairy Ashford	Richmond	488Z	G
Bellaire	Bintliff	530H	
Auden	Bissonnet	532A	C
Kingwood Dr	Green Oak	336B	T E
Antoine	Tidwell	451C	A
OST	Wayside	534C	
Kingwood DR	Woodland Hills	336C, D	E
S. Braeswood	Hillcroft	531\$	C
Greenbriar	Addison	532G	C
Chimney Rock	Fuqua	571 W, X	D
Cullen	Firestion 55	573M	D
Firestation 76	Cook Rd	529J	F
W. Fuqua	Hillcroft	570Z	D
Clinton	Fidelty	495Z	<u> </u>
Bissonette	Fondren	530R	F
Saturn	Second	619S	E
Dallas	Shepherd	492R	G
Allen Parkway	Shepherd	492M	G
Almeda Genoa	Monroe	575Q	E
Antoine	Tidwell	451 C	A
′ale	Tidwell	452D	$\frac{1}{A}$
1emorial	Shepherd	492M	G
Vilcrest/Murphy	Roark Rd	569C	D
idwell	Montgomery	452C	A
ingwood	W. Lake Houston	337B	E
l Dorado	El Camino	618K	E

TO: Mayor via City Secretary	REQUEST FOR COUN	CIL ACTION	
the Heartland Acres Subdi	bandonment and sale of Swan Road Sam Houston Parkway, located with ivision and the Heartland Anne ington County R.R. Company Surve	d, Page n 1 of 2	Agenda Item
FROM (Department or other	r point of origin):	Origination Date	Agenda Date
Department of Public Works an			MAR 3 0 201
DIRECTOR'S SIGNATURE	:/	Council District affected: 1	В
H Jallik		1 10	
Daniel W. Krueger, P.E., Direg	tor	Key Map: 374S	
Nancy P. Collins Senior Assistant Director-Real	Phone: (713) 837-0881	Date and identification of Council Action:	prior authorizing
Subdivision and the Heartland McGinnis Survey. Parcel SY1	mmary) It is recommended City Cou Morales Road to North Sam Hous Annex Subdivision, out of the Wash 1-041	ston Parkway located within t	ha Haartland Aanas
Amount and Source of Funding: Not Appli	cable		
Morales Road to North Sam I Annex Subdivision, out of the Energy Services, Inc., the abutt notifying the public of the pend This is Part One of a two-step acknowledging the concept of requirements including those esubsequent recommendation to The Joint Referral Committee re 1. The City abandon and sell a Heartland Acres Subdivision Survey and the J.W. McGinn 2. The applicant be required to a street being abandoned and and and and and and and and and an	obtain a letter of no objection from easold; furnish the Department of Public W notes of the affected property; eliminate the public street appearants and installing fences and/or gates	sted the abandonment and sale of the Heartland Acres Subdivision Survey and the J.W. McGinnis Survey and the J.W. McGinnis Surver the public right-of-way to vere posted for at least thirty day till first receive a City Council applicant satisfactorily complete of Public Works and Engineer an Ordinance effecting the abancherefore, it is recommended: North Sam Houston Parkway, son, out of the Washington Council ach of the privately owned utility orks and Engineering with a during of Swan Pond at the termin	of Swan Road, from and the Heartland Survey. Halliburton o private use. Signs is. authorized Motion ing all transactioning will forward andonment and sale. located within the inty R.R. Company of companies for the rable, reproducible
z:\tp\sy11-041.rca1.doc	DECAMPED 1	C	UIC #20TP9192
	REQUIRED AUTHORIZ	ZATION	
Finance Department: F&A 011.A Rev. 3/94	N D	Authorization: Mark L. Loethen, P.E., CFM, PT Deputy Director lanning and Development Service	

Subject: Request for the abandonment and sale of Swar from Morales Road to North Sam Houston Parkway, within the Heartland Acres Subdivision and the He Annex Subdivision, out of the Washington County Company Survey and the J.W. McGinnis Survey. SY11-041	located Initials	Page
--	------------------	------

- 5. The applicant contact the Texas Department of Transportation for driveway permits to access North Sam Houston Parkway.
- 6. The Legal Department be authorized to prepare the necessary transaction documents; and
- 7. Inasmuch as the value of the City's property interest is not expected to exceed \$1,000,000.00, that the value be established by Carl Raia, an independent appraiser appointed by the Director of Public Works and Engineering.

DWK:NPC:tp

c: Jun Chang, P.E., D.WRE
Marta Crinejo
David Feldman
Marlene Gafrick
Terry A. Garrison
Daniel Menendez, P.E.
Jeffery Weatherford, P.E., PTOE

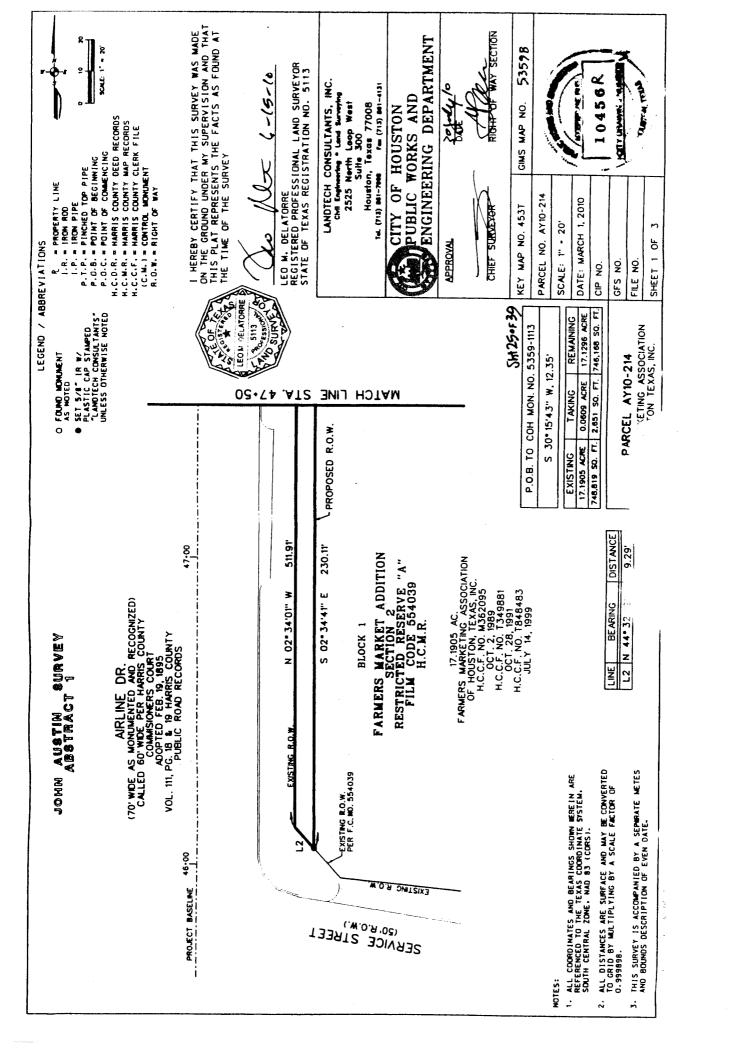
Plotting

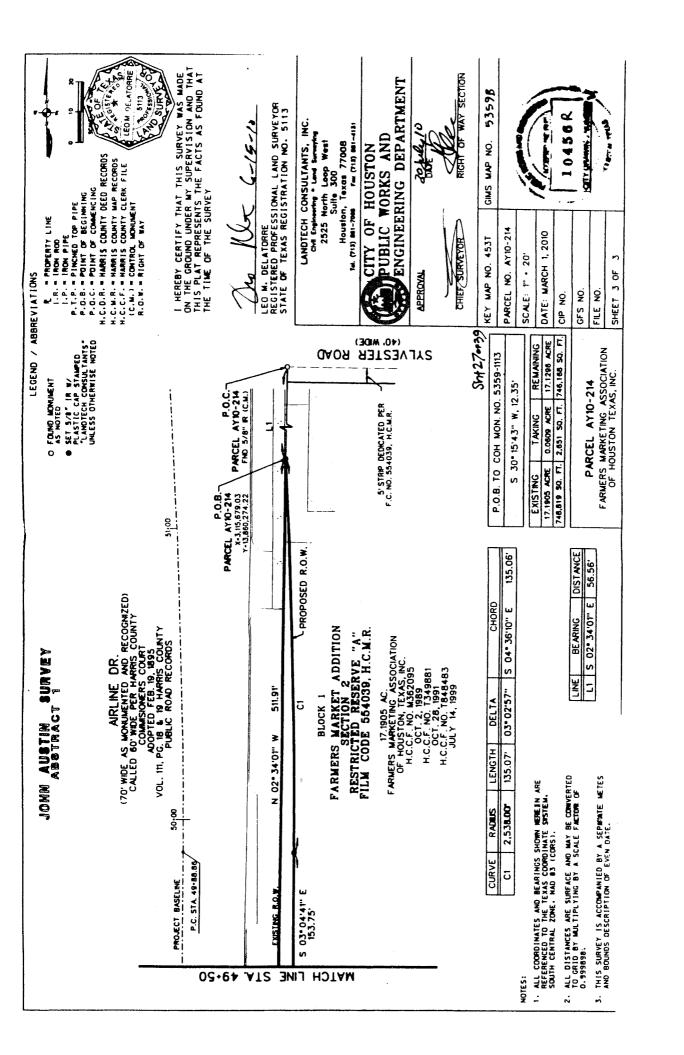
To: Mayor via City Secretary	REQUEST FOR CO	DUNCIL ACTION	
2520 Airline Drive for the AIRL	O MANH Of Donael AVIO 014 1	at Page	Agondo Itom
(from North Main to IH-610).	LINE DRIVE PAVING PROJECT	1 of <u>1</u>	Agenda Item
WBS N-000697-0001-2-01			l Tr
OWNER: Farmers Marketing	Association of Houston, Texas, Inc.		
Texas corporation, Lester Hilde	brandt Procident	, a	
FROM: (Department or other	r point of origin):	Original	9
Department of Public Works a		Origination Date	Agenda Date
DIRECTOR'S SIGNATURE:	Ind Engineering		MAR 3 0 2011
)	Council District affectes	i,a
Daniel W. Krueger, P.E., Direct	al Wh	Н 4	
For additional information cor	itact:	Key Map 4537	
Nancy P. Collins	(M) Phono: (712) 927 0991	Date and identification	of prior authorizing
Senior Assistant Director-Real E	ctate \ \	Council Action:	J
Planning and Development Servi	ices Division	Ondin 2010 0 007	
RECOMMENDATION: (Sum	mary	Ordinance 2010-0695, pas	ssed August 18, 2010
Authority be given through Coun	acil Motion to PURCHASE Parcel AY	10-214	
\$101,961	.00	10-214.	
Amount and No addition	onal funding required (covered under D	No. 1 . A	
Source of Funding: N-00663A	onal funding required (covered under B A-00RE-2-01 Street and Bridge Consoli	dated Caret	ce 2010-0695
SPECIFIC EXPLANATION:	and Bridge Collson	idated Construction Fund 4506	5). M.P. 3/7/2011
The AIRLINE DRIVE PAVING	PROJECT (from North Main to IH-61 concrete roadway from North Main to	(1) provides for some	
linear foot, four-lane reinforced	concrete roadway from North Main to arry underground utilities.	IH-610 with construction o	f an approximately 6,300
lighting, storm sewer, and necessary	ary underground utilities.	111-010 with concrete paving	, curbs, sidewalks, street
I OKCHASE:			
located at 2520 Airling D	square feet of improved commercial The City's offer was based on an app	land to be used as street righ	t of work This
reviewed and recommended for	The City's offer was based on an appropriate by a senior staff appraiser of the	raisal by Ronald P. Little M	IAI The voluction
LAND:	pproval by a senior staff appraiser of th	is department. The breakdown	n is as follows:
Parcel AY10-214 (Easement)			a is as follows.
2,651 square feet @ \$22.00 nsf			
IMPROVEMENTS		\$ 58,322.0	00
COST TO CURE		\$ 20,242.0	00
TOTAL COMPENSATION		<u>\$ 21,752.0</u>	<u>)0</u>
Title Policy/Services		\$100,316.0)0
TOTAL AMOUNT	De given through Council Motion to Di	<u>\$ 1,645.0</u>	00
It is recommended that authority be	pe given through Council Motion to PU	TRCHASE Parcel AV10 214	0
parcel contains 2 651	ng Association of Houston, Texas, a Te of land out of Restricted Reserve "A	exas corneration I actor Uilde	located at 2520 Airline
recorded in Film Code (F.G.)	of land out of Restricted Reserve "A 554039, Harris County Man Records (", Block One, Farmers Mark	orandt, President. This
out of the same property described	554039, Harris County Map Records (in a deed dated October 2, 1989 from)	H.C.M.R.); said 0.0609 of an	acre of land also being
Farmers Cooperating Association	in a deed dated October 2, 1989 from to Farmers Marketing Association of	Farmers Marketing Association	on of Houston Texas to
Clerk's File (H.C.C.F.) No. M3620	to Farmers Marketing Association of 59, in a deed dated October 28, 1991 fr	Houston Texas, Inc., recorded	d under Harris County
Of Houston, Inc., recorded under I	ICCE No T240001	om Pio-Max, mc. to Farmers	Marketing Association
rarmers Marketing Association of	Houston Toyon In 1 1	raicu July 14, 1999 from Leo	poldo Juarez, et ux to
Survey, Abstract No. 1. Harris Co.	inty Toyog of the Occ. 1 D 11: 5	H.C.C.F. No. T848483; situat	ted in the John Austin
according to the City of Houston fie	eld notes.	ords for Real Property in said	Harris County, Texas
DWK:NPC:ht			
ГуlerAY10-214RCA			
	DEOUVE	CUIC #20HHT2	01
Finance Department:	REQUIRED AUTHORIZAT	ION	
Portment.	Other Authorization: Other	er Authorization;	
		are fock	
	Mar	L. Loethen, P.E., CFM, PTC	DE
	Dep	uty Director	
&A011.A Rev.3/94	Plan	ning and Development Service	es Division

PARCEL VALUATION

Following is a breakdown of the consideration for <u>Parcel AY10-214</u>:

<u>LAND:</u> Parcel AY10-214 (Easement) 2,615 square feet @ \$22.00 PSF
IMPROVEMENTS: \$ 20,242.00 Underground grease trap Retail sign and sign pole Asphalt and concrete paving
DAMAGES TO THE REMAINDER/COST TO CURE (Remainder cost to relocate grease trap and sign)
TOTAL COMPENSATION\$100,316.00
Title Policy/Services \$ 1,645.00
TOTAL\$101,961.00





H.C.D.R. = HARRIS COUNTY DEED RECORDS
H.C.M.R. = HARRIS COUNTY WAP RECORDS
H.C.C.F. = HARRIS COUNTY CLERK FILE
LEGAL DELATORRE
R.O.W. = RIGHT OF WAY
I HEREBY CERTIFY THAT THIS SURVEY WAS MADE
THIS PLAT REPRESENTS THE FACTS AS FOUND AT
THE TIME OF THE SURVEY ENGINEERING DEPARTMENT LEO M. DELATORRE REGISTERED PROFESSIONAL LAND SURVEYOR STATE OF TEXAS REGISTRATION NO. 5113 53598 01-57-10456R LANDTECH CONSULTANTS, INC. THE PERSON fen (713) 861-4131 PUBLIC WORKS AND 2525 North Loop West Suite 300 Houston, Texas 77008 76. (713) 861-7968 Fox (713) 861-GIMS MAP NO. CITY OF HOUSTON 1.P. = IRON PIPE P.T.P. = PINCHED TOP PIPE P.O.B. = POINT OF BEGINNING P.O.C. = POINT OF COMMENCING 2 * PROPERTY LINE PARCEL NO. AY10-214 DATE: MARCH 1, 2010 KEY MAP NO. 453T CHIEF SURVEYOR SCALE: 1" . 20" LEGEND / ABBREVIATIONS S APPROVAL g GFS NO. SHEET 2 FILE NO. CIP NO. SET 5/8" IR W/
PLASTIC CAP STAMPED
"LANDTECH CONSULTANTS"
UNLESS OTHERWISE NOTED SH 260139 748,819 SQ. FT. 2,851 SQ. FT. 746,168 SQ. FT. 17.1296 ACRE REMAINING P.O.B. TO COH MON. NO. 5359-1113 FARMERS MARKETING ASSOCIATION OF HOUSTON TEXAS, INC. O FOUND MONUMENT AS NOTED 09.64 MATCH LINE STA. S 30*15'43" W, 12.35' PARCEL AY10-214 0.0609 ACRE TAKING PROPOSED R.O.W. EXISTING R.O.W 17.1905 ACRE EXISTING 49.00 AIRLINE DR.
(70' WIDE AS MONUMENTED AND RECOGNIZED)
CALLED 60' WIDE PER HARRIS COUNTY
COMMISSIONERS COURT
ADOPTED FEB 19, 1895
VOL. 111, PG. 18 & 19 HARRIS COUNTY
PUBLIC ROAD RECORDS 153.75 17.1905 AC.
FARMERS MARKETING ASSOCIATION
OF HOUSTON, TEXAS, INC.
H.C.C.F. NO. M362095
H.C.C.F. NO. T34981
OCT. 28, 1991
H.C.C.F. NO. T34983
U.C.F. NO. T848483 FARMERS WARKET ADDITION SECTION 2 RESTRICTED RESERVE "A" FILM CODE 554039 H.C.M.R. 03°04'41" E Austin Survey Abstract 1 BLOCK 1 511.91 S N 02-34'01" W P.C. STA. 48+35.11 ALL DISTANCES ARE SUBFACE AND MAY BE CONVENTED TO GRID BY MULTIPLYING BY A SCALE FACIOR OF 0.999898. THIS SURVEY IS ACCOMPANIED BY A SEPAFATE METES AND BOUNDS DESCRIPTION OF EVEN DATE. 1. ALL COORDINATES AND BEARINGS SHOWN HEREIN ARE REFERENCED TO THE TEXAS COORDINATE SYSTEM. SOUTH CENTRAL ZONE. NAD 83 (CORS). MHOP 48.00 PROJECT BASELINE S 02*34'41" E 230.11" MATCH LINE STA. 47-50 NOTES: 5

TO: Mayor via City Secretary	REQUEST FOR COU	NCIL ACTION			
Subject: Testing, certification ar	ad recombined to a Firm				X# 8993
Technicians and Paramedics for State Provider License for eme	or the Fire Department as พ	ency Medical vell as renew	Category #	Page 1 of 1	Agenda Iten
FROM (Department or other point					10
Terry Garrison	of origin):	Origination I	ate	Agenda Date	
Fire Chief Fire		March 0	4, 2011	MAR 3	0 2011
DIRECTOR'S SIGNATURE	A	Council Distr	ict(s) affected		
For additional information contact: Beda Kent		Date and Idea	tification of i	orior authorizi	ng
Neil Depascal	Phone: (832) 394-6748	Council Actio	n:		_
New Depascal <u>RECOMMENDATION: (</u> Summary	Phone: (832) 394-6755	Motio	n on March	7, 2007, 200 ⁻	7-0254
Approve spending authority for fees for initial certification of me Department of State Health Ser Provider License for emergency	vices (DSHS) for state certi				
\$185,000.00 General Fund (100				Finance Budg	get
(\$50,000.00 FY11; \$135K out	year)				
SPECIFIC EXPLANATION:					
services through the National Re requests the approval of spendir certification and recertification of Er Licenses for EMS units as mandate NREMT fees are for initial testing approximately \$2,000 in FY11 and	mergency Medical Technician ed by State Policy #157.45.	(EMT) and Para	state Health medics as w	Services (DS ell as to pay S	SHS) for the tate Provider
, and the same of	Ψ11,000 H11 112.				
DSHS fees are for state certificatio HFD members. This certification anticipates spending approximately			which is rer skill perforn	newed every for nance achieve	our years for ement. HFD
DSHS fees are also to maintain the with a cost of \$180.00 for each 2 ye	e State Provider License for elear license plus an application	mergency service fee, costing \$21	es of HFD's 000 in FY12.	full fleet of 11	6 EMS units
Total anticipated spending for FY11 FY12 estimates are based on projec	is \$50,000				
		. , , , , , , , , , , , , , , , , , , ,		Juli 0110.	
	DEOIHDED ATTENDED	TO A POST OF			
Finance Department:	REQUIRED AUTHOR Other Authorization:		Other Authoriz	ration	
	The state of the s	11/10 I	omer Aumoriz	cation:	

TO: Mayor via City Secretary	REQUEST FOR COU	NCIL ACTION			
Subject: Purchase of an Aerial M Government Purchasing Coope Department	Janlift Truck through II. T		Category #	Page 1 of 1	A# 8988 Agenda Iter
S34-E23906-B FROM (Department or other point Calvin D. Wells	of origin):	Origination I	Date	Agenda Date	1/
City Purchasing Agent Administration & Regulatory Aff	airs Department	March 2			0 2011
For additional information contacts	ill.	Council Distr			
Ray DuRousseau RECOMMENDATION: (Summarr)	Phone: (713) 308-1708 Phone: (832) 393-8726	Council Actio	n:	orior authorizi	
Approve the purchase of an aeri (BuyBoard) in the amount of \$91	al manlift truck through the ,721.35 for the Houston Pc	Texas Local G lice Departme	Government ent.	Purchasing (Cooperative
Award Amount: \$91,721.35				Finance Budg	et
\$29,449.35 - Supplemental Envir \$62,272.00 - H-GAC Solid Waste	onmental Project Fund (Fu	nd 2404)		- 4	
\$91,721.35 - Total Funding SPECIFIC EXPLANATION:	Implementation Grant Fun	d (Fund 5030))		
The City Purchasing Agent reco through the Interlocal Agreement the Houston Police Department, contractor, Philpott Motors, Ltd. Division Environmental Investiga surveillance cameras.	and that authorization be o	iven to issue	a purchase	nount of \$91 order to the	,721.35 for BuyBoard
The cab & chassis will come with years/100,000 miles on the diesel on the aerial lift and the body, and seven years or 100,000 miles. The Division Environmental Investigation the required tasks, nor are any simulation.	three years on the hydraul	ic systems. The to HPD's flee	he life expe et. Currentl	warranties of ctancy of this	f one year vehicle is
PR No. 10123718					
inance Department:	REQUIRED AV THORIZ Other Authorization:				
•	one Autorization:	3/11 Ot	her Authorizat	ion:	
	11	,			

TO: Mayor via City Secretary	REQUEST FOR COL	JNCIL AC	TION							
SUBJECT: City Council Resolution revised loan application with the Text to access the Tier III, Clean Water States	exas Water Development Board, State Revolving Fund program.		Category #	Page 1 of <u>1</u>	Agenda Item #					
FROM (Department or other point	nt of origin):	Origina	ation Date	Agenda Dat						
Department of Public Works and	Engineering	January Dute		MAR 3 0 2011						
DIRECTOR'S SIGNATURE:					0 4 2011					
Daniel W. Krueger P. F. Director		Council District affected: All								
RECOMMENDATION: (Summary)	ne: (832)395-2468	Date and identification of prior authorizing Council action: 01/19/11 Resolution 2011-0002								
Pass a Resolution authorizing the	eass a Resolution authorizing the City to make a revised loan application with the Texas Water Development loard, to access the Tier III, Clean Water State Revolving Fund program.									
No funds are required at this time.				F&A	Budget:					
SOURCE OF FUNDING: [] Other (Specify)	General Fund []	Grant Fu	ınd	[] Enterprise	e Fund					
SPECIFIC EXPLANATION: The Department of Public Works & Engineering wishes to apply for a low interest rate loan from the Texas Water Development Board (TWDB) under the Clean Water State Revolving Fund (CWSRF), Tier III program, to improve the wastewater system. The interest rates available on this program are 130 basis points below the current bond market rates. The TWDB administers loan programs to eligible municipalities and agencies through the purchase of bonds issued by the loan recipients. In 1998, the TWDB began using a priority rating process to determine the amount of funding participants providing information on projects to be considered for TWDB funding. After the projects are prioritized and the amount of FY2011-FY2015 Adopted Capital Improvement Plan (CIP).										
The City of Houston has benefited from continue its participation in the progra authorize the City to make a loan apple based on the City's FY2011 Intended funding available for five more projects to receive a \$49.9 million loan committy year period. Within that period, City C The \$49.9 million SRF bond issuance is	lication with the TWDB to Use Plan. Since then, the Twist resolution will author ment for the total of six procouncil approval will be requestanticipated in June 2012.	receive and City receive the Configuration of the C	\$4.775 million ceived invitation ity to make a reel loan commitm authorize the i	loan commitments from the TW evised application the Two the Tw	uary 19, 2011 to ent in one project //DB for additional with the TWDB WDB is for a one ds to the TWDB.					
It is requested that City Council appro Texas Water Development Board for the	ve the resolution authoriz e Clean Water State Revol	ing the Ci vina Fund	ty to make a r	evised loan app	olication with the					
cc: Marta Crinejo Legal Howard Hilliard Ruth Gonzales Mark Loethen		J - 2014								
REQUIRED AUTHORIZATION CUIC#205B35										
Finance Department:	CUIC#20SB35			^						
I was Department:	Other Authorization:		Ot	her Authorizati	ộn:					

HCDII-45a

	TO: Mayor via City Secretary R	EQUEST FOR COUNCIL ACTION	NC	11 _	Zion Bayo			
	SUBJECT: Approval of a City of Hou approving the proposed construction of FROM (Department or other point of the proposed construction).	uston Resolution supporting and		Category #	Page 1 of 1	Agenda Iten	3	
	James D. Noteware, Director	Noteware Director Origin): Origination			Agenda Date			
Λ	Housing and Community Develor	Ment Department	3	/24/11				
4	DIRECTOR'S SIGNATURE:	vicit Department	C			3 0 2011		
77		110 110	il District aff District D	ct affected:				
	For additional information contact:	Eta Paranksy	Date and identification of prior authorizing					
	Phøne:	713-868-8449	Council action:					
	RECOMMENDATION: (Summary)							
	The Department recommends appr Zion Bayou.	roval of a Resolution supporting	and an				elementario de la constanta de	
	Zion Bayou.	and a recording	anu app	proving the p	proposed o	construction o	f	
-	Amount of Funding:							
	N/A				Finance	Budget:	***************************************	
	SOURCE OF FUNDING [] General Fund [] Grant	Fund	, 1E	nterprise F			
	[] Other (Specify)			1 15	iiterprise i	-una		
-	SPECIFIC EXPLANATION:							
	Zion Bayou, Ltd, the developer of 5200-5300 Airport Boulevard, is context. Texas Department of Housing and	of Zion Bayou, a proposed 8- urrently applying for Low-Inco	4-unit r me Hou	nultifamily (developme	ent located a	at	
1	Texas Department of Housing and linear mile or less from a developm	Community Affairs (TDHCA)	Becau	se the deve	elopment i	is located on	e	
6	linear mile or less from a developm and that has received Housing	nent that serves the same type	of hou	sehold, Lan	sbouroug	h Apartments		
	and that has received Housing construction since December 20.	ax Credits (including Tax	Exem	pt Bond D	evelopme	ents) for nev	, N	
5	construction since December 20, statement of support from the Gove	erning Rody of the municipality	he deve	eloper obtai	in approva	al and writter	n	
		g body of the manicipality	by Apr	il 1, 2011.				
1	A letter of support from CM Wanda	Adams is attached						
1								
The Department recommends the City of Houston approve a Resolution supporting and approving construction of Zion Bayou. The Housing and Community Development Committee reviewed this item on March 24, 2011								
1	March 24, 2011	ousing and Community Devel	opment	Committee	reviewed	id approving I this item on		
			£* ;				1	
					*			

Finance Dept. REQUIRED AUTHORIZATION							1	
	r	Other Authorization:		Other Aut	horization:			



Interoffice

Correspondence



To:

Members of Houston City Council

via the City Council Agenda

Office

Attn: Marta Crinejo

From:

Director James Noteware

Date:

March 24, 2011

Subject: Policy Exception

The Housing and Community Development Department (HCDD) is requesting City Council not tag the Request for Council Actions (the "RCA") that will appear on the March 30, 2011 agenda, regarding City of Houston non-monetary resolutions in support of the proposed construction of Zion Bayou (affordable multifamily development) and Trinity East Village (affordable multifamily development for seniors), which are due to the Texas Department of Housing and Community Affairs (TDHCA) by April 1, 2011.

HCDD did not receive requests from the developers for both of these supportive Resolutions until after the February HCD Committee meeting. Since it is our department's policy to present items to HCD Committee for approval prior to being placed on City Council Agenda, we anticipated the items would be on the March 23, 2011 City Council Agenda. This would have allowed one week for tagging. However, the HCD Committee meeting was moved to March 24, 2011 due to council break for the week ending March 18, 2011.

If you have any questions or concerns, please contact me at 713-868-8305 or jim.noteware@houstontx.gov, or contact Marc Eichenbaum, Public Information Officer, at 713-865-4557 Or marc.eichenbaum@houstontx.gov,

Thank you.



Wanda Adams

Houston City Council Member, District D

Committees

Chair, Neighborhood Protection and Quality of Life Budget and Fiscal Affairs Flooding and Drainage M/WBE and Small Contractor Development Transportation, Infrastructure & Aviation

Vice-Chair Technology Initiatives and Human Services
Development and Regulatory Affairs
Housing & Community Development
Public Safety and Homeland Security

March 17, 2011

Mr. Jim Noteware Director of Housing and Community Development Department 601 Sawyer Houston, TX 77002

RE: Letter of Support for Zion Bayou Apartments 5300 Airport, Houston, Texas 77048

Dear Mr. Noteware:

This is being written in support of the low-income housing tax credit application for Zion Bayou Apartments, a new 84-unit affordable housing project for low income residents to be constructed at 5200 -5300 Airport, Houston, TX 77048

The neighborhood and surrounding area of the proposed development site is in continuing need of new affordable rental housing, especially for low-income citizens. Moreover, the construction of Zion Bayou Apartments would contribute significantly to the continued revitalization of the immediate neighborhood.

Considering the need, the developer's extensive experience in affordable housing development and the demand for new quality affordable housing within the community, I would appreciate your department giving the developer's application for tax credits careful and positive consideration.

Wanda Adams

Houston City Council Member

District D

CITY HALL ANNEX 900 BAGBY, 1ST FLOOR PHONE 832.393.3001

P.O. BOX 1562 HOUSTON TX 77251-1562 FAX 832.393.3201

DISTRICTD@HOUSTONTX.GOV WWW.CITYOFHOUSTON.GOV

HCD11-46 a

TO⊱Mayor via City Secretary RE	QUEST FOR COUNCIL ACTION	NC	11 _ Teli	nity East W	,
		- 14	Category	nity East Vi Page	Ilage Agenda Item
SUBJECT: Approval of a City of Hou approving the proposed construction of EROM (Department or other proposed)	ston Resolution supporting and		#	1 of 1	# Agenda Item
FROM (Department or other point of	or Trinity East Village.				l" <i>14</i>
James D. Noteware, Director			ation Date	Agenda [Date
Housing and Community Developer	Pent Department	3	/24/11		*
DIRECTOR'S SIGNATURE:	Department			1	3 0 2011
	11/1/18	Counc	il District aff	ected:	
For additional information contact:	Eta Paranksy	Data	District I		
	13-868-8449	Counci	id identification:	tion of prio	r authorizing
RECOMMENDATION: (Summary)		- Curre	action.		
The Department recommends approx					
The Department recommends appropriately East Village.	oval of a Resolution supporting	and app	proving the p	proposed c	onstruction of
				,	0110114011011101
Amount of Funding:					
N/A				Finance I	Budget:
COURSE					
SOURCE OF FUNDING []	General Fund [] Grant I	Fund	r ie	⊥ nterprise F	
[] Other (Specify)	• •		, , , ,	iitei biise F	una
SPECIFIC EXPLANATION:					
EXI EXITATION:					
Trinity East Village, Ltd. the develop	oper of Tripity Fact Val				
Trinity East Village, Ltd, the develor for seniors located on fourteen cor and McGowen St., is currently an	oper of Tillity East Village, a	propos	ed 70-unit r	nultifamily	development
and McGowen St., is currently ar	onlying for Law In	Saint C	naries St.,	Tuam St.,	Live Oak St.
Department of Housing and Comm	Junity Affairs (TDUOA)	ing rax	Creaits (L	JHTC) fro	m the Texas
mile or less from a development to	that somes the same t	ise me	developme	nt is locat	ed one linear
received Housing Tax Credite (in	cluding Toy Toy	nousei	ioia, village	e of ∠ion,	and that has
December 20, 2007, TDHCA require	res that the develop	evelopn	nents) for r	new const	ruction since
December 20, 2007, TDHCA requirements from the Governing Body of the mu	nicinality by April 1, 2014	approva	al and writte	n stateme	ent of support
	r,,,,,,,				
A letter of support from CM James I	Rodriguez is attached				
The Department recommends the construction of Trinity East Village.	City of Houston approve	o Door	.141		
construction of Trinity East Village. item on March 24, 2011	The Housing and Community	a Resc	olution supp	porting an	d approving
item on March 24, 2011	and Community	y Deve	iopment Co	mmittee r	eviewed this
	REQUIRED AUTHORIZATION				
inance Dept.	Other Authorization:		T 011		
	in a second section.		Other Auti	orization:	



Interoffice

Correspondence



To:

Members of Houston City Council From:

via the City Council Agenda

Office

Director James Noteware

Attn:

Marta Crinejo

Date:

March 24, 2011

Subject: Policy Exception

The Housing and Community Development Department (HCDD) is requesting City Council not tag the Request for Council Actions (the "RCA") that will appear on the March 30, 2011 agenda, regarding City of Houston non-monetary resolutions in support of the proposed construction of Zion Bayou (affordable multifamily development) and Trinity East Village (affordable multifamily development for seniors), which are due to the Texas Department of Housing and Community Affairs (TDHCA) by April 1, 2011.

HCDD did not receive requests from the developers for both of these supportive Resolutions until after the February HCD Committee meeting. Since it is our department's policy to present items to HCD Committee for approval prior to being placed on City Council Agenda, we anticipated the items would be on the March 23, 2011 City Council Agenda. This would have allowed one week for tagging. However, the HCD Committee meeting was moved to March 24, 2011 due to council break for the week ending March 18, 2011.

If you have any questions or concerns, please contact me at 713-868-8305 or jim.noteware@houstontx.gov, or contact Marc Eichenbaum, Public Information Officer, at 713-865-4557 or marc.eichenbaum@houstontx.gov,

Thank you.



City Council Member, District I

March 4, 2011

COMMITTEES

Mr. James Noteware City of Houston Vice-Chair

M/WBE and Small Contractor Development and Contract Compliance Department of Housing and Community Development 601 Sawyer Street 4th Floor

Houston, Texas 77007

Sustainable Growth

Development: Trinity East Village

Member

TDHCA#: 11177

Budget and Fiscal Affairs

Development Location: 14 Contiguous Parcels bordered by St. Charles,

Public Safety and Homeland Security

Tuam, Live Oak and McGowen St, Houston, Texas 77004

Regulation and Neighborhood Protection Dear Mr. Noteware:

and Development Transportation. Infrastructure and Aviation

Texas Municipal League

It is with great pleasure that I write in support of the Trinity East Village Senior Apartments application for Low Income Housing Tax Credits (LIHTC). As the District I Council Member, I am very much aware of the need for services in the Third Ward area.

BOARDS

I am pleased that The Trinity East Village Community Development Corporation has been working with the community to assess the needs of its senior population. I applaud their efforts in providing quality affordable housing for this area. This investment in Third Ward will

Houston-Galveston Area Council Transportation Policy Council, Alternate

positively impact the community.

CONTACT

Address P.O. Box 1562 Houston, TX 77251-1562

Thank you for your time and attention. I urge you to give this application serious consideration. Please do not hesitate to contact me if you have further questions or concerns.

900 Bagby 1st Floor Houston, TX 77002

Telephone Ph: 832.393.3011 Fax: 832.393.3313

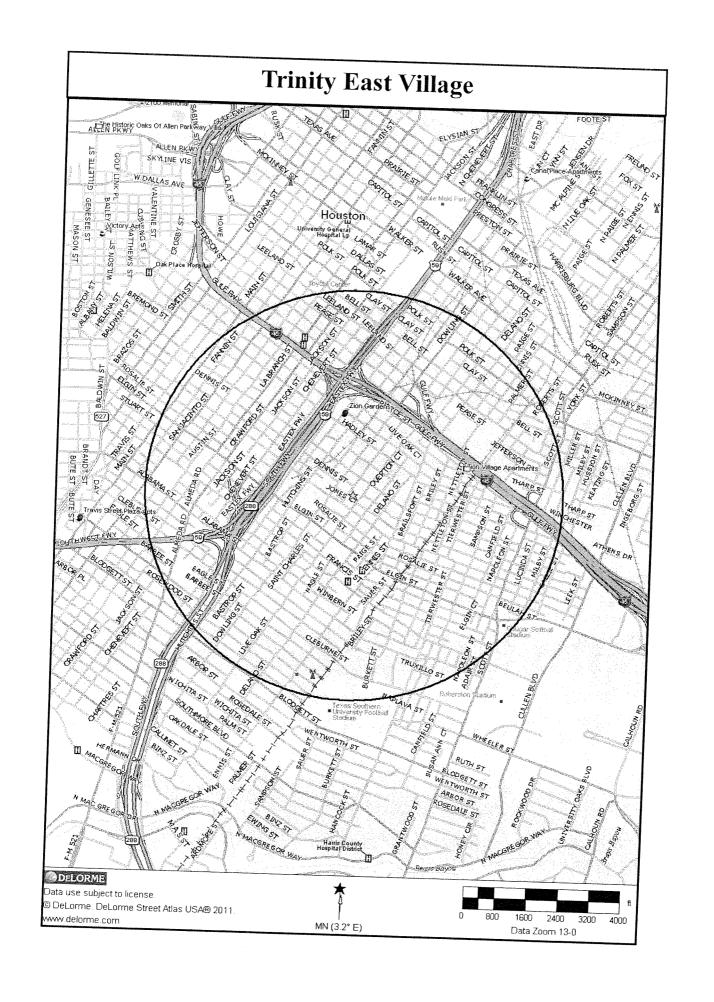
Districti@cityofhouston.net

Sincerely,

James G. Rodriguez

District I





TO: Mayor via City Secretary	REQUEST FOR COUNC	IL ACTION	
SUBJECT: Ordinance authorizing Street, from Glen Loch Drive wes utility easements and the attendar conveyance to the City of a 250-squ	g the abandonment and sale of Glenhest to its terminus, and two 10-foot-wat aerial easements, in exchange for lare-foot water meter easement, all location, and/or Glenbrook Valley, Section	Page the dide the dited Page 1 of 2	Agenda Item #
FROM (Department or other po	,	Origination Date	Agenda Date MAR 3 0 2011
DIRECTOR'S SIGNATURE:	/	Council District aff	Pootod: I
Daniel W. Krueger, P.E., Director		Key Map 535X	DO
Nancy P. Collins Senior Assistant Director-Real Esta	one: (713) 837-0881	l l	tion of prior authorizing M. 2010-0288 (5/12/10)
sale of Glenheath Street, from Glen easements, in exchange for a cons	ary) It is recommended City Council Loch Drive west to its terminus, and to sideration of \$31,647.00 plus the coprook Valley, Section 7, and/or Glen	two 10-foot-wide utility eason needs to the City of a	ements and the attendant aerial 250-square-foot water meter
Amount and Source of Funding:	Not Applicable		
easements, in exchange for the con Valley, Section 7, and/or Glenbroo meter easement shall be 250 square	cil authorized the abandonment and s Drive west to its terminus, and two veyance to the City of a 200-square-f k Valley, Section 7, Replat, and a rig re feet. HISD, the abutting property location of Glenheath Street and the	10-foot-wide utility easement, out water meter easement, that of entry for HISD. It we owner, plans to construct	ents and the attendant aerial all located within Glenbrook as later determined the water improvements to the Lewis
HISD has complied with the motion	n requirements, has accepted the City	's offer, and has rendered p	payment in full.
The City will abandon and sell to H	IISD:		
Parcel SY10-055A 7,276 square feet of street right-of- Valued at \$3.25 per square foot	way	\$23,647.00	
Parcel SY10-055B 1,450 square feet of utility easemen Valued at \$1.625 per square foot	it .	\$2,356.00 R	
Parcel SY10-055C 3,723 square feet of utility easemen Valued at \$1.625 per square foot	t	\$6,050.00 R	
TOTAL ABANDONMENT AND	SALE	<u>\$32,053.00</u>	,
s:\dob\sy10-055.rc2.doc	REQUIRED AUTHORIZ	ZA TION	CUIC #20DOB052
Finance Department:	Ţ	Other/Authorization:	
Thance Department.		Mark L. Loeinen, P.E., CF	M, PTOE
		Deputy Director Planning and Development	Services Division

F&A 011.A Rev. 3/94 7530-0100403-00

Date:

Subject: Ordinance authorizing the abandonment and sale of Glenheath Street, from Glen Loch Drive west to its terminus, and two 10-foot-wide utility easements and the attendant aerial easements, in exchange for the conveyance to the City of a 250-square-foot water meter easement, all located within Glenbrook Valley, Section 7, and/or Glenbrook Valley, Section 7, Replat. **Parcels SY10-055A through C and KY10-145**

Originator's Initials

Page 2 of 2

DD

In exchange, HISD will pay:

Cash

\$31,647.00

Plus convey to the City

Parcel KY10-145

250 square feet of water meter easement Valued at \$1.625 per square foot

\$406.00 R

TOTAL CASH AND CONVEYANCE

\$32,053.00

Therefore, it is recommended City Council approve an ordinance authorizing the abandonment and sale of Glenheath Street, from Glen Loch Drive west to its terminus, and two 10-foot-wide utility easements and the attendant aerial easements, in exchange for a consideration of \$31,647.00 plus the conveyance to the City of a 250-square-foot water meter easement, all located within Glenbrook Valley, Section 7, and/or Glenbrook Valley, Section 7, Replat.

DWK:NPC:dob

c: Jun Chang, P.E., D.WRE
Marta Crinejo
Marlene Gafrick
Daniel Menendez, P.E.
Jeffrey Weatherford, P.E., PTOE

MOTION by Council Member Clutterbuck that the recommendation of the Director of the Department of Public Works and Engineering, reviewed and approved by the Joint Referral Committee, on request from Chuck Davis, C. L. Davis & Company, 1500 Winding Way, Friendswood, Texas, 77546, on behalf of the Houston Independent School District (HISD), for the abandonment and sale of Glenheath Street, from Glen Loch Drive west to its terminus, and two 10-foot-wide utility easements and the attendant aerial easements, in exchange for the conveyance to the City of a 200-square-foot water meter easement, and a right of entry for Houston Independent School District, all located within Glenbrook Valley, Section 7, and/or Glenbrook Valley, Section 7, Replat, Parcels SY10-055A, through C and KY10-145, be adopted as follows:

- 1. The City abandon and sell Glenheath Street, from Glen Loch Drive west to its terminus, and two 10-foot-wide utility easements and the attendant aerial easements, in exchange for the conveyance to the City of a 200-square-foot water meter easement, all located within Glenbrook Valley, Section 7, and/or Glenbrook Valley, Section 7, Replat;
- 2. The City grant a right of entry to Houston Independent School District for Glenheath Street and the utility easements being abandoned and sold;
- 3. The applicant be required to furnish the Department of Public Works and Engineering with a durable, reproducible (Mylar) survey plat and field notes of the affected property;

- 4. The applicant be required to: (a) relocate the existing storm sewer inlets within Glenheath Street to within Glen Loch Drive, (b) cut, plug, and abandon the existing 4-inch water service lead line, water meter, and water meter vault within Glenheath Street, (c) construct a new water meter and water meter vault within a 10-foot by 20-foot water meter easement to be conveyed to the City out of HISD's property adjacent to Glen Loch Drive, and (d) complete all of the foregoing items at no cost to the City and under the proper permits;
- 5. The applicant be required to prepare drawings that show all public utilities (storm sewer inlets, water lines, and water meters) that are to be abandoned, relocated, and/or constructed as part of this project and submit drawings to the Office of the City Engineer for plan review and approval. A copy of the council motion shall be attached to the plan set when it is submitted for plan review;
- 6. The applicant be required to obtain a letter of no objection from each of the privately owned utility companies for the street and utility easements being abandoned and sold;
- 7. The Legal Department be authorized to prepare the necessary transaction documents; and
- 8. Inasmuch as the value of the property interests is not expected to exceed \$50,000.00, that the value be established by staff appraisal, according to City policy.

Seconded by Council Member Lovell and carried.

Mayor Parker, Council Members Stardig, Johnson, Clutterbuck, Adams, Sullivan, Hoang, Pennington, Gonzalez, Rodriguez, Bradford and Jones voting aye Council Member Noriega voting no Council Members Costello and Lovell absent

PASSED AND ADOPTED this 12th day of May 2010.

Pursuant to Article VI, Section 6 of the City Charter, the effective date of the foregoing motion is May 18, 2010.

Tradussell
City Secretary

TO: Mayor via City Secretary

REQUEST FOR COUNCIL ACTION

HCD11-09

SUBJECT: The Housing and Cor City Council's approval of an Ordin	nmunity Development	Department recomm	nends	Category	Page	Agenda Item
the locations of the public school fa	acilities that the SPARI	10 Action Han to lue K Parks program wil	entify	# 1,2	1 of 2	#
renovate.		r amo program	'			1 10
FROM (Department or other po	int of origin):			ation Date	Agenda I	Date
James D. Noteware, Director Housing and Community Develop	NT-		Februa	ry 18, 2011	_	
DIRECTOR'S SIGNATURE:	oment					R 3 0 2011
DIRECTOR 3 SIGNATURE.	11/			il District affo	ected:	
For additional information con	H+ 100			I, & H		
Robert Bradford/Derek Sell	act:		Date a	nd identificat	ion of pric	or authorizing
Phone: 713-868-8340/713-868-8	428 <i>U</i>			il action: nce No. 2010-	0272 Ordi	NI-
			2010-04	408 Ordinand	a No. 201	1 1 1
RECOMMENDATION: (Summa	ry) The Housing an	d Community Deve	alanment	Donartmont	*********	d= 0:4 0 :::
I approval of all Oldflatice to affici	iu ine zuliu Action Pia	in to identify the lee	ations of	the muchlin and		
Parks program will renovate. For renovations to following public school amount of \$75,000 (3) Eastwood	Action Plan 2010 Int	TOUGH THE SPARK I	Darke D	the City will.		- IUOD 1 r 11
amount of Φ75,000, (3) Lastwood,	Academy in the amour	nt of \$75.000, (4) M	cRevnolc	nt or \$75,000, Is Middle Scho	(2) Moreno	Elementary in the
Land (o) receison Elementary in the	amount of \$75,000.		O. 1031.0.2	13 MIGGIO COL	JUI III IIIG ai	mount or \$50,000
), co∞. co			,	Finance	Budget:
SOURCE OF FUNDING []		X] Grant Fund	[] Ei	nterprise Fund	<u> </u>	
[] Other (Specify)	Community Development 5000	opment Block Gra	int (CDB	iG)		
SPECIFIC EXPLANATION:					***	
The Housing and Community Deve	lopment Department re	ecommends City Co	uncil's ap	oproval of an C	Ordinance to	o amend the 2010
accordance with HUD regulations a	and per the City of Hou	iston's (City) Citizen	renovate Particina	ed through the	SPARK P	arks Program. In
location of beneficialles of all acti	vity or project previou	sly described in its	Consolid	lated or Action	inges in un n Plan" red	e purpose, scope,
difference to the Action Flam.						ulic a substantiai
The details of the amendment are in						
The SPARK Parks program is a col	aboration between the	City and the Houst	on Indepe	endent School	District and	Spring Branch
I macpendent dender District to blow	ue improvements to hi	liblic school tacilities	: Incated i	in low and mad	doroto imaa.	
renovations at these public school for walking trails.	acilities will include the	installation of playg	round eq	uipment, benc	hes, picnic	tables, and
The SPARK Parks scheduled for im	provements are					
	W 1 2 2 2 2 2 2 2 2 2 2 2 2 2 2 2 2 2 2	-1 ₁				
	Project	Council District	CDBG	Budget		
	ollibrook Elementary					
Į [[02 Hollister	F F		\$75,000		
l A	oreno Elementary 0 E. Canino					
	stwood Academy	В	 	\$75,000		
	15 Dumble	***		\$75,000		
	Reynolds Middle			7,3,000		
	nool 5910 Market Street	<u> </u>		\$50,000		
	telson Elementary 600 itman					
	itindii	<u> </u> H	<u> </u>	\$75,000		
	REQUIRE	D AUTHORIZATI	ON			
Finance Department Director:	Other Auth			Other A	uthorizati	ion:

		C	
Date	Subject: The Housing and Community Development Department recommends City Council's approval of an Ordinance to amend the 2010 Action Plan to identify the locations of the public school facilities that the SPARK Parks program will renovate.	Originator's Initials	Page 2 of 2

Through a Notice published in the Houston Chronicle on Thursday, January 13, 2011, the public was notified of the proposed changes to the projected 2010 Action Plan. The Public had thirty (30) days to comment on these proposed changes. There were no responses regarding the public notice.

This item was reviewed by the Housing Committee on February 17, 2011. Therefore, approval of an ordinance is recommended.

JN: DS

cc: City Secretary Legal Department Mayor's Office

PUBLIC NOTICE

The City of Houston (City), through its Housing and Community Development Department (HCDD) is proposing to use Community Development Block Grant (CDBG) funds for the SPARK Parks Program. The SPARK Parks scheduled for improvements are:

Project	Original Council District	Cost
Hollibrook Elementary	F	\$75,000
3602 Hollister	•	
Moreno Elementary	. В	\$75,000
620 E. Canino		
Eastwood Academy	1	\$75,000
1313 DUMBIE	•	1
McReynolds Middle Scho	ol l lo	\$50,000
5910 Market Street	• • • • • • • • • • • • • • • • • • • •	,
Ketelson Elementary	, н	\$75,000
600 Quitman 1996 1996	×.	

The SPARK Parks program is a collaboration between the City and the Houston Independent School District to provide improvements to public school facilities located in low and moderate-income areas. The renovations at these public school facilities will include the installation of playground equipment, benches, picnic tables, and walking trails.

The City, through HCDD, is proposing to award HOME investment Partnerships Program (HOME) funds in the amount of \$828,450 to Golden Bamboo III, Ltd. (Golden Bamboo III) located at the west side of Synott Rd. approximately 900LF north of the infersection of Synott Rd. & Bellaire Blvd., Houston, TX 77083 in District F to finance the construction of affordable multifamily residences for low and moderate-income citizens.

The public has thirty-days (30) to comment on the proposed activities. The thirty-day period extends from Thursday, January 13, 2011 through Monday, February 14, 2011. For additional information regarding the CDBG project, contact David Godwin. For additional information regarding the HOME project, please contact Eta Paransky. The contact number is (713) 868-8300. You may also access HCDD's Web site at www.houstonhousing.org for more information.

TO: Mayor via City Secretar	ry REQUEST FOR	COUNCIL ACTION		
SUBJECT: Approval of an ordin Building Consolidated Fund to	nance appropriating \$3,300,00 be used for the abatement of	00 from the Dangerous dangerous buildings.	Page 1 of 1	Agenda Item #
FROM: (Department or other po	- ,	Origination Date:	Agenda (M)	Date: AR 3 0 2011
DIRECTOR'S SIGNATURE: Catherine Flowers	7	Council District affected:		
For additional information conta Joseph A. Fenninger P CFO and Deputy Director, HPD	Phone: 713-308-1770	Date and identification of p Council action: May 19, 2 June 16, 2010, Ordinance	2010, Ordi	inance 2010-0387;
RECOMMENDATION: (Summary Building Consolidated Fund to	y) Adopt an ordinance approvi be used for the abatement of	ing the appropriation of \$3,3 dangerous buildings.	300,000 fr	om the Dangerous
Amount and Source of Funding	: \$3,300,000 – Dangeroı	us Building Consolidated Fo	und (1801	1)
Specific Explanation: On June 16, 2010, City Council the proceeds to be used to fun Council approved the first apprapropriation. The Office of Neighborhood appropriation of \$3,300,000 fro continued demolition and abate Standards Commission, a Neighborhood appropriation of \$3,300,000 fro continued demolition and abate Standards Commission, a Neighborhood appropriation services, the proceed limited to, asbestos/lead testing	Services recommends that om the Dangerous Building Comment of buildings that have be before this appropriation will be graphically appraisal services and the formation as reported in the Jar	city Council approve an consolidated Fund. This appear determined to be dangeficial, or a registered struct fund the necessary support filing of liens for violations.	three year This requ ordinance propriatio gerous by tural engir twork that	rs. In July of 2010, uest is for the next be authorizing the on will allow for the the Buildings and neer. In addition to includes, but is not
published by the Finance Depar	tment.		-	
REQUIRED AUTHORIZATION	T			
Finance:	Other Authorization:	Other Authorization:		

TO: Mayor via City Secretary	REQUEST FOR CO	OUNCIL ACTION	N		
Road, Rosharon, Texa	Sovernment Entity Towe Communication LLC a s for the Radio Commu stion Technology Depart	t 9220 Tigner nications		Page 1 of 1	Agenda Item
FROM (Department or other poir General Services Department		Origination D	ate	Agenda MAR	Date 2011
DIRECTOR'S SIGNATURE: Scott Minnix July Marris	chtme	Council Distri	ct affected:	ETJ	
For additional information conta Jacquelyn L. Nisby Phone: 83	ict: 2-393-8023	Date and iden Council action		prior autl	norizing
		Ordinance No.			
RECOMMENDATION: Approve Agreement with Crown Communica Rosharon, Texas, for the Radio Co	and authorize a First ation LLC, for communic ommunications Division	ations tower and	d around space	e at 9220	Tigner Road
Amount and Source Of Funding: FY2011 – \$73,360.00 Police Consolidated Construction F			Finance	Budget:	
Ordinance 2009-0713 and 2010-06	ana (4304) — (previous) 648)	y appropriated t	oy		
allowing Fire, Police and Public Woother public safety entities. To fact Technology Department has enterespace for the installation, operation has now been determined that add public safety purposes.	cilitate this project, the ed into various license ag and maintenance of an	Radio Commun reements to leas tennas and othe	ications Divis se communic r telecommur	sion of the ation towe nications e	Information ar and ground ar and ground
The proposed First Amendment wi increasing the number of dishes on the current monthly license fee of \$ annual escalator of 2% during the license fees associated with structulicense Agreement commenced or options. All other terms and condit	the tower from three to 3,672.00 will increase b license term. The City ural improvements to ac December 1, 2009 for a	four. As conside y \$800.00 per m will also pay \$5 commodate the a ten-year term v	eration for the onth, or \$ 4,4 1,000.00 for additional ec vith two five-y	e additiona 72.00 moi remediatio juipment. rear autom	al equipment, nthly, with an on costs and The original
The General Services Department License Agreement with Crown C Communications Division of the Info	ommunication LLC for	additional micro	dment to Gov owave dish o	ernment apacity for	Entity Tower or the Radio
SM:BC:JLN:RB:npb					
xc: Marta Crinejo, Anna Russell, Jacqu	elyn L. Nisby and Tom So	rley			
	REQUIRED AUTHOR	IZATION	C	CUIC ID# 2	25 RB 105
General Services Department: Torest M. Aniff.			Information Department		ogy
Forest R. Christy, Jr., Director Real Estate Division		A	Richard F. L Director	ewis U	


F&A 011.A Rev. 3/940



TO: Mayor via City Secretary REQUEST FOR COUNCIL ACTION SUBJECT: First Amendment to Government Entity Tower License Page Agenda Agreement with Pinnacle Towers LLC at 4605 W. Baker 1 of 1 Item Road, Baytown, Texas for the Radio Communications Division of the Information Technology Department FROM (Department or other point of origin): Agenda Date **Origination Date** General Services Department **DIRECTOR'S SIGNATURE:** Council District affected: ETJ Scott Minnix For additional information contact: Date and identification of prior authorizing Jacquelyn L. Nisby Phone: 832-393-8023 Council action: ON WA Ordinance 2009-884; 09/23/2009 RECOMMENDATION: Approve and authorize a First Amendment to Government Entity Tower License Agreement with Pinnacle Towers LLC, for communication tower and ground space at 4605 W. Baker Road, Baytown, Texas for the Radio Communications Division of the Information Technology Department. Amount and Source Of Funding: No Additional Funding Required **Finance Budget:** FY2011 - \$50,000.00 Police Consolidated Construction Fund (4504) – (previously appropriated by Ordinance 2009-0713 and 2010-0648) SPECIFIC EXPLANATION: The City of Houston recently purchased a new radio system to replace the current outmoded Public Safety Radio system. The new radio system will have more channels, allowing radio service used by local government to serve the needs of a growing community. The new technology will be interoperable, allowing Fire, Police and Public Works to communicate more effectively with each other within the City and with other public safety entities. To facilitate this project, the Radio Communications Division of the Information Technology Department has entered into various license agreements to lease communication tower and ground space for the installation, operation and maintenance of antennas and other telecommunications equipment. It has now been determined that additional microwave dish capacity is required to provide adequate coverage for public safety purposes. The proposed First Amendment will allow for placement of the proposed microwave dishes at a higher location on the tower than previously planned. The current monthly license fee will remain \$4,488.00 per month, with an annual escalator of 2% during the license term. The City will also pay \$50,000.00 for remediation costs associated with structural improvements to accommodate the equipment The original License Agreement commenced on September 1, 2009 for a ten-year lease term with two five-year automatic renewal options. All other terms and conditions of the original License Agreement remain the same. The General Services Department recommends approval of a First Amendment to Government Entity Tower License Agreement with Pinnacle Towers LLC for proposed microwave dishes at a higher location on the tower than previously planned for the Radio Communications Division of the Information Technology Department. SM:BC:JLN:RB:npb xc: Marta Crinejo, Anna Russell, Jacquelyn L. Nisby and Tom Sorley **REQUIRED AUTHORIZATION** CUIC ID# 25 RB 115 Information Technology **General Services Department:**

Real Estate Division

Forest R. Christy, Jr., Director



TO: Mayor via City Secretary	REQUEST FOR CO	OUNCIL ACTION	ı		
15409 Old Humble F	Government Entity Tacle Towers Asset Horodon, Humble, Texas sion of the Information	oldings LLC at for the Radio		Page 1 of 1	Agenda Item
FROM (Department or other point General Services Department	t of origin):	Origination D	ate	Agenda MAI	a Date R 3_0_2011
DIRECTOR'S SIGNATURE: Scott Minnix Just Minnix	ly Felle	Council Distri	ct affected:	В	
For additional information contact Jacquelyn L. Nisby Phone: 832	e t :	Date and iden Council action		prior aut	horizing
0,0		Ordinance No.	2009-883; 0	9/23/2009	9
RECOMMENDATION: Approve Agreement with Pinnacle Towers As Humble Road, Humble, Texas for the		communications	tower and gro	ound spac	ce at 15409 Old
Amount and Source Of Funding:	No Additional Funding	Required	Finance	Budget:	
FY2011 – \$68,300.00 Police Consolidated Construction F Ordinance 2009-0713 and 2010-06		ly appropriated b	ру		
used by local government to serve the allowing Fire, Police and Public Woother public safety entities. To fact Technology Department has enterespace for the installation, operation has now been determined that additionally public safety purposes.	rks to communicate mo ilitate this project, the d into various license ag and maintenance of an	re effectively wit Radio Commun greements to leas tennas and othe	h each other ications Divise communic rtelecommur	within the sion of the ation tower of the ation tower of the ations of t	e City and with le Information er and ground equipment. It
The proposed First Amendment will microwave dishes currently slated for loading on the tower, the current mo \$3,460.00 monthly, with an annual eremediation costs and license fees equipment. The original License Ag two five-year automatic renewal optithe same.	or placement on the tower onthly license fee of \$3, escalator of 2% during the associated with structure reement commenced o	er. As considerat ,060.00 will incre ne license term. tural improveme in September 1, 3	ion for the add ease by \$400. The City will a nts to accom 2009 for a ter	ditional we .00 per m also pay \$ nmodate t n-year lice	eight and wind conth, or 551,000.00 for the additional ense term with
The General Services Department License Agreement with Pinnacle To Communications Division of the Info	owers Asset Holdings LL	.C for additional n			
SM:BC:JLN:RB:npb					
xc: Marta Crinejo, Anna Russell, Jacqu	elyn L. Nisby and Tom Sc	orley			
	REQUIRED AUTHOR	RIZATION	. (CUIC ID#	25 RB 113
General Services Department: Forest R. Christy, Jr., Director Real Estate Division			Information Departmen // LUNG 6. Richard F. L Director	t: Inly	logy



ΓΟ: Mayor via City Secretary REQUEST FOR C	OUNCIL ACTION		
SUBJECT: Award Two Job Order Contracts for 5-STAR Homes Program	Energy Efficient	Page 1 of 2	Agenda Item
			21
FROM (Department or other point of origin): General Services Department	Origination Date 3 - 23-//	Agenda	Pater 8 0 2011
Scott Minnix Sewer Manual 2/22/11	Council District(s) at	ffected: /	All
For additional information contact: Jacquelyn L. Nisby Phone: 832-393-8023	Date and identification:	on of prior	authorizing
RECOMMENDATION: Award two Job Order Contracts for a maximum contract amount.	or the 5 STAR Energy Efficie	ent Homes	Program and set
A			

Amount and Source Of Funding:

Maximum Contract Amount for each contract: \$975,000.00 - 2 years

Finance Budget:

SPECIFIC EXPLANATION: The City's 5-STAR enhanced energy efficiency program has targeted the residential sector to promote and upgrade approximately 55 super energy efficient homes for purchase by low income families within Houston Hope neighborhoods and possibly expanding to other areas within the City limits. All energy efficient upgrades are funded out of the ARRA Energy Efficiency and Conservation Block Grant (EECBG) awarded to the City of Houston by the Department of Energy. On December 15, 2010, City Council passed Ordinance No. 2010-1043 which awarded five (5) Job Order Contracts under this program.

In order to get more participation in the program and as a result, increase the likelihood for meeting the spending requirements of the EECBG grant, the General Services Department advertised a second Request for Qualifications on October 22, 2010 and October 29, 2010 to solicit the participation of more builders. Four submittals of Statements of Qualifications were received on November 18, 2010 in response to the solicitation. Two builders withdrew from the process. A selection committee composed of representatives from the Geotechnology Research Institute (GTRI) deemed the remaining two firms qualified to participate. Therefore, the General Services Department recommends that City Council award contracts to the following builders: Congo, LLC and Houston Habitat for Humanity, and delegate authority to the director to approve supplemental allocations up to the maximum contract amount of \$975,000 for each contract. The funds will be allocated to each Job Order Contract as work orders are issued.

PROJECT LOCATION: Citywide

PROJECT DESCRIPTION: This program provides builders a financial incentive up to \$50,000 to provide additional energy efficiency measures in new residential construction with a baseline home energy rating (HERS) of 60 or lower. The builder must meet ENERGY STAR guidelines in new construction. The City will verify the HERS Rating and will issue a work order to the qualified builder for installation of additional energy efficiency measures. Work orders will be issued on a first come first served basis among the seven builders.

	REQUIRED AUTHORIZATION	CUIC ID#
General Services Department:		- Λ ^ν ι
Colu Pa Cut Tor		
Humberto Bautista, P.E. Assistant Director		

Date:	Subject: Award Two Job Order Contracts for 5-STAR Energy Efficient Homes Program	Originator's Initials	Page 2 of 2
-------	--	--------------------------	----------------

In accordance with the work order, the builder must provide the following:

- Enhanced energy efficiency upgrades that include, but are not limited to insulation and poly seal, energy efficient windows, energy efficient HVAC equipment, energy efficient lighting, Energy Star appliances, and renewable energy systems;
- > Sell/close on home;
- Provide a Homeowner's warranty on energy efficient upgrades against theft, replacement or repair for three years; and require buyer to maintain insurance against theft of energy efficient upgrades for three years; and
- Require buyer to sign a Consumption Release Form authorizing CenterPoint to release household energy consumption data to the City.

The amount of the incentive will be based on the certified HERS Ratings to which the builder further increases the energy efficiency of the home as outlined below:

Certified HERS Rating		Builder
(Post construction)		Incentive
60		Qualify for participation
45-36	*	\$25,000
35-31	**	\$35,000
30-26	***	\$40,000
25-21	***	\$45,000
20-0	****	\$50,000

PAY OR PLAY PROGRAM: Each proposed contract requires compliance with the City's "Pay or Play" Ordinance regarding health benefits for employees of City contractors. In this case, each contractor will provide health benefits to eligible employees in compliance with City policy.

ARRA REQUIREMENTS: The contractors will adhere to and comply with the special reporting requirements associated with this ARRA Grant as required by the Department of Energy and/or the City of Houston.

The City of Houston will adhere to and comply with the special reporting requirements associated with this ARRA Grant as required by the granting agency and/or the U.S. Office of Management and Budget.

SM:JLN:HB:cc

c: Scott Minix, , Marta Crinejo, Jacquelyn L. Nisby, Marcos Sanchez, File

TEQUEST FOR CO	UNCIL ACTION		
SUBJECT: Interlocal Agreement between the City of Houston, Reinvestment Zo Midtown Redevelopment Authority for milling and overlay maintena Crawford Street.	one Number Two, and the nuce on Austin Street and	Page 1 of <u>1</u>	Agenda Item
FROM (Department or other point of origin):	Origination Date	Agenda Da	te
Department of Public Works and Engineering		MAR S	0 2014
Daniel W. Krueger, P.E., Director	Council District affect		
For additional information contact: Carol Ellinger Haddock, P.E. Phone: (832) 395-2686	Date and identification Council action:	of prior auth	norizing

RECOMMENDATION: (Summary)

It is recommended that City Council pass an Ordinance authorizing an Interlocal Agreement between the City of Houston, Reinvestment Zone Number Two, and the Midtown Redevelopment Authority for milling overlay maintenance on Austin Street and Crawford Street and accept an amount of \$721,682.00 from Reinvestment Zone Number Two.

Amount and Source of Funding: NA

PROJECT NOTICE/JUSTIFICATION:

It is of mutual benefit to the City of Houston, Reinvestment Zone Number Two ('Midtown Zone'), and Midtown Redevelopment Authority (the 'Authority') to improve the road surface quality on Austin Street from Pierce to Holman, and Crawford Street from Pierce to Holman with the addition of an asphalt overlay. In order to expedite the maintenance of these streets and reduce project costs, the Midtown Zone and Authority have agreed to contribute \$721,682.00 to the City's Right-of-Way and Fleet Maintenance Division for material and labor cost associated to mill and overlay Austin Street and Crawford Street.

Street with the use of City resources. Under the terms of this agreement, the City of Houston has agreed to mill and overlay sections of Austin and Crawford street and install new wheelchair ramps as necessary. The Midtown Zone and Authority have agreed to contribute \$721,682.00 for the scheduled maintenance work. Funds shall be deposited into Public Works & Engineering General Fund 1000.

LOCATION: The project is located Austin Street from Pierce to Holman, and Crawford Street from Pierce to Holman. Key Map Grid No. 493 T & U.

REQUIRED AUTHORIZATION	CUIC ID# 20CAE114	
Finance Department:	Other Authorization:	Other Authorization:
	Mark Forth	Ein Daya 031711
	Mark L. Loethen, P.E., CFM, PTOE	Eric Dargan,
	Deputy Director	Deputy Director
20 4 044 (2 7 7 7 7 7 7 7 7 7 7 7 7 7 7 7 7 7 7	Planning and Development Services Division	Right-of-Way and Fleet Maintenance Division

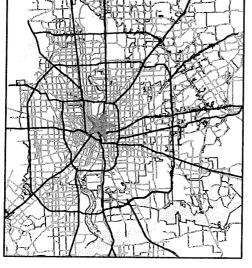
F&A 011.C REV. 1/927530-0100402-00



Austin & Crawford Street Overlay Project Legend Railroad City of Houston

Project Location

Locational Map



This map represents the best information available to the City.

The City does not warrant its accuracy or completeness.

Field verifications should be performed as necessary.

10: Wayor via City Secretary REQUEST FOR COU	INCIL ACTION		
SUBJECT: Interlocal Agreement between the City of Houston, Reinvestment Zon Midtown Redevelopment Authority for the construction of the Elgin M-000126-0066-4	ne Number Two, and the Local Drainage Project.	Page 1 of <u>1</u>	Agenda Item
FROM (Department or other point of origin): Department of Public Works and Engineering	Origination Date	Agenda D	ate R 3 0 2011
Daniel W. Krueger, P.E., Director	Council District affect	ed:	·
For additional information contact: Carol Ellinger Haddock, P.E. Phone: (832) 395-2686 Ravishankar R. Kaleytodi, P.E. Phone: (832) 395-2326	Date and identification Council action:	n of prior au	thorizing
RECOMMENDATION: (Summary) It is recommended that City Council pass an Ordinance authorizing Reinvestment Zone Number Two, and the Midtown Redevelopment A Project and accept an amount of \$445,531.00 from Reinvestment Zone	Authority for the construction	between the on of the Elgi	City of Houston
Amount and Source of Funding: NA			

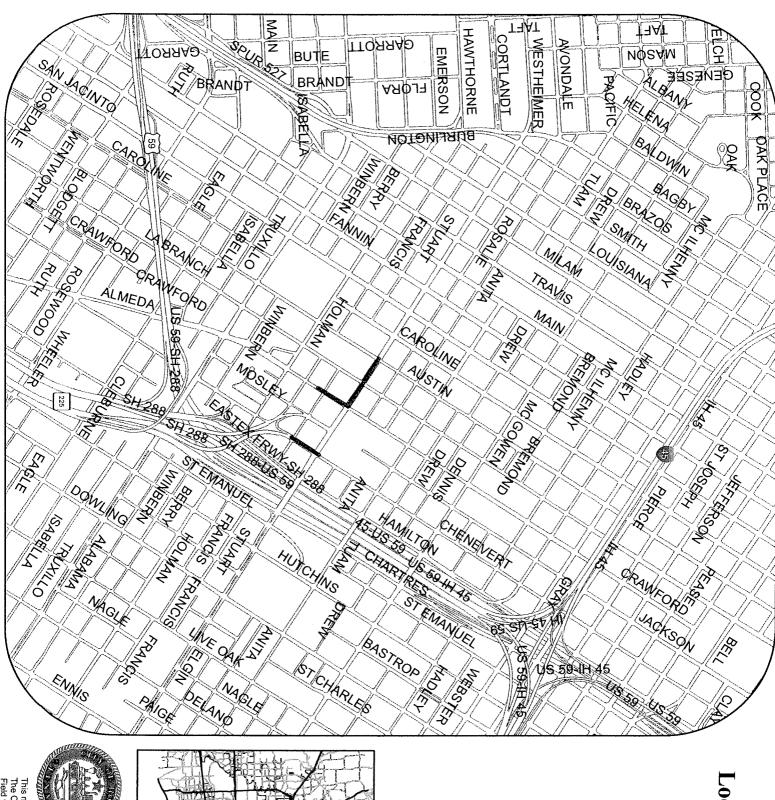
PROJECT NOTICE/JUSTIFICATION:

It is of mutual benefit to the City of Houston, Reinvestment Zone Number Two ('Midtown Zone'), and Midtown Redevelopment Authority (the 'Authority') to design and construct a local drainage project on Elgin Street from Austin to Hamilton. The project was nominated for stormwater drainage improvements due to incidents of structural flooding and repetitive losses on Elgin Street properties. The drainage project will address the structural flooding with an improved underground storm sewer system.

SCOPE OF THIS AGREEMENT: This agreement coordinates cost-sharing between the City of Houston and the Midtown Zone on local drainage concerns along Elgin at Crawford. Under the terms of this agreement, City of Houston has agreed to design and manage construction of the Elgin Local Drainage Project; Reinvestment Zone Number Two and the Midtown Redevelopment Authority have agreed to fund the construction of the project in the amount of \$445,531.00. Upon execution of this agreement, the City of Houston will enter into negotiations with selected engineer for the design and construction of the project. Funds contributed under this agreement will be deposited in the Contribution for Capital Projects Fund No. 4510.

LOCATION: The local drainage project is located on Elgin Street from Austin to Crawford. Key Map Grid No. 493 T & U.

REQUIRED AUTHORIZATION	CUIC ID# 20CAE113	
Finance Department:	Other Authorization:	Other Authorization:
	Mall Both Mark L. Loethen, P.E., CFM, PTOE	Daniel R. Menendez, P.E.,
	Deputy Director	Deputy Director
	Planning and Development Services Division	Engineering and Construction Division



Local Drainage Project Elgin Street

Legend

Railroad
City of Houston

•



Project Location

Locational Map



TO: Mayor via City Secretary REQUEST FOR COUNCIL A			
SUBJECT: Petition for the City's consent to the addition of three (3) of land totaling 107.395 acres to Dowdell Public Utility District (Key Ma 290-P)	tracts ap No.	Page 1 of 1	Agenda Item #
FROM (Department or other point of origin): Department of Public Works and Engineering	Origin	ation Date	Agenda Date MAR 3 0 2011
Daniel W. Krueger, P.E.	Counc	il District affec "ETJ	
For additional information contact: Mark L. Loethen, P.E., CFM, PTOE Deputy Director (713) 837-0724		nd identification:	on of prior authorizing
RECOMMENDATION: (Summary) The petition for the addition of 107.395 acres of land to Dowdell Public	: Utility D	istrict be appro	ved.
Amount and Source of Funding:			
NONE REQUIRED			

SPECIFIC EXPLANATION:

Dowdell Public Utility District has petitioned the City of Houston for consent to add 107.395 acres of land, located in the city's extraterritorial jurisdiction, to the district.

The Utility District Review Committee has evaluated the application with respect to wastewater collection and treatment, potable water distribution, storm water conveyance, and other public services.

The district is located in the vicinity of FM 2920, Boudreaux Road, Dowdell Road, and Kuykendahl. The district desires to add 107.395 acres, thus yielding a total of 830.4260 acres. The district is served by the Dowdell Public Utility District Wastewater Treatment Plant. The nearest major drainage facility for Dowdell Public Utility District is Willow Creek which flows to Cypress Creek then to Spring Creek then into the San Jacinto River and finally into Lake Houston.

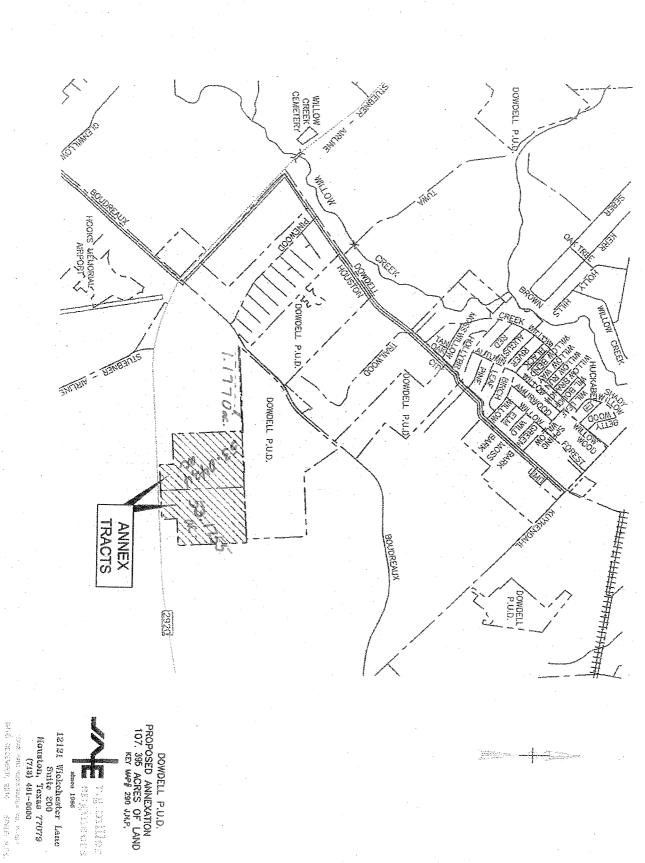
Potable water is provided by the district. By executing the Petition for Consent, the district has acknowledged that all plans for the construction of water conveyance, wastewater collection, and storm water collection systems within the district must be approved by the City of Houston prior to their construction.

The Utility District Review Committee recommends that the subject petition be approved.

Attachments

cc: Marta Crinejo Marlene Gafrick Jun Chang Bill Zrioka Deborah McAbee Carl Smitha

	REQUIRED AUTHORIZATION	20UPA95
Finance Department	Other Authorization: Mark L. Loethen, P.E., CFM, PTOE Deputy Director Planning & Development Services Div	Other Authorization:





Rev. 6/2006

CITY OF HOUSTON



Department of Public Works and Engineering Water District Consent Application Form



Application Accepted as Complete (to be completed by P	2/18/11 stew			
Application is hereby made for consent of the City of H acres to <u>Dowdell PUD</u> under the provisions of <u>Chapter</u>	Touston to the ☐creation/ ☐addition of 107.395 rs 49 & 54 Texas Water Code.			
Attorney: G. Taylor Goodall, Jr., Smith Murdaugh Address: 1100 Louisiana, Suite 400, Houston, Texas Engineer: Angela Halimore, P.E., R.G. Miller Engin	Zip: 77002 Phone: 713/652-6500			
Address: 12121 Wickchester Lane, Suite 200, Houston, Texas Owners: Klein Independent School District	Zip: <u>77079</u> Phone: <u>713/461-9600</u>			
Address: 5718 Westheimer, Suite 1200, Houston, TX	Zip: 77057 Phone: 713/960-6035 e. List all owners of property within the District)			
INSIDE CITY OUTSIDE CITY Survey Wm. Hironymus, James M. McGee	ATION NAME OF COUNTY (S) <u>Harris</u> Abstract <u>352, 588</u>			
Geographic Location: List only major streets, bayous or	creeks:			
North of: <u>F.M. 2920</u>	East of: Boudreaux Road			
South of: <u>Dowdell Road</u>	West of: Kuykendahl			
WATER DISTRICT DATA Total Acreage of District: 723.031 Existing Plus Proposed Land 830.426 Development Breakdown (Percentage) for tract being considered for annexation:				
Single Family Residential 0%	Multi-Family Residential			
Commercial <u>0%</u> Industrial	Institutional 100%			
Sewage generated by the District will be served by a: D	istrict Plant 🔀 Regional Plant 🗌			
Sewage Treatment Plant Name: <u>Dowdell PUD WWTP</u>				
NPDES/TPDES Permit No: 11404-001	TCEQ Permit No: <u>WQ0011404-001</u>			



CITY OF HOUSTON



Department of Public Works and Engineering Water District Consent Application Form

Existing Capacity (MGD): <u>0.95</u>	Ultimate Capacity (MGD): 0.95			
Size of treatment plant site: 10.6 ac square feet/acres.				
If the treatment plant is to serve the District only, indicate the permitted capacity of the plant: 0.95 MGD.				
If the treatment plant is to serve other Districts or proper capacity of the plant. List all Districts served, or to be se	rties (i.e. regional), please indicate erved, within the plant and their allo	total permitted otted capacities		
(If more than two Districts – attach additional page):				
Total permitted capacity:	MGD of (Regional Plant).			
Name of District:	MGD Capacity Allocation			
or property owner(s)	- -			
Name of District:	MGD Capacity Allocation			
Water Treatment Plant Name: <u>Dowdell Water Plant Nos</u>	s. 1,2 & Rem Well			
Water Treatment Plant Address: 8402 Creek Willow, 84				
Well Permit No: <u>119333; 119334; 119335</u>				
Existing Capacity:				
	Well(s): <u>2,250</u>	GPM		
	Booster Pump(s): <u>4,500</u>	GPM		
	Tank(s): <u>0.632</u>	MG		
Ultimate Capacity:	Well(s): 2,250	GPM		
	Booster Pump(s): 4,500	GPM		
	Tank(s): <u>0.844</u>	MG		
Size of Treatment Plant Site: 1-0.6 ac.; 252 ac.; Re		square feet/acres.		
Comments or Additional Information:		-		
_				
Rev. 6/2006	!			

	TO: Mayor via City Secretary REQUEST FOR COUNCIL A			
	SUBJECT: Petition for the City's consent to the addition of 13.95 acr land to Harris County Municipal Utility District No. 64 (Key Map No. 44445-S, T, W & X)	es of 4-V &	Page 1 of 1	Agenda Item # 25
	FROM (Department or other point of origin):	Origin	ation Date	Agenda Date
_	Department of Public Works and Engineering			MAR 3 0 2011
7	Daniel W. Krueger, P.E.	Council District affected: "ETJ"		
,	For additional information contact: Mark L. Loethen, P.E., CFM, PTOE Deputy Director (713) 837-0724 Date and identification of prior authorizing Council action:		on of prior authorizing	
	RECOMMENDATION: (Summary)	1		
	The petition for the addition of 13.95 acres of land to Harris County Mu	ınicipal L	Jtility District No	. 64 be approved.
	Amount and Source of Funding:			
	NONE REQUIRED			

SPECIFIC EXPLANATION:

Harris County Municipal Utility District No. 64 has petitioned the City of Houston for consent to add 13.95 acres of land, located in the city's extraterritorial jurisdiction, to the district.

The Utility District Review Committee has evaluated the application with respect to wastewater collection and treatment, potable water distribution, storm water conveyance, and other public services.

The district is located in the vicinity of Franz Road, Katy-Fort Bend Road, Morton Road and Porter Road. The district desires to add 13.95 acres, thus yielding a total of 456.8820 acres. The district is served by a regional plant, the Williamsburg Regional Sewage Authority Wastewater Treatment Plant. The other districts served by this plant are Harris County Municipal Utility District Nos. 61, 62, 63, 64, 65, West Harris County Municipal Utility District Nos. 2 and 5, and Westside Ventures. The nearest major drainage facility for Harris County Municipal Utility District No. 64 is Buffalo Bayou which flows into the Houston Ship Channel.

Potable water is provided by the district. By executing the Petition for Consent, the district has acknowledged that all plans for the construction of water conveyance, wastewater collection, and storm water collection systems within the district must be approved by the City of Houston prior to their construction.

The Utility District Review Committee recommends that the subject petition be approved.

Attachments

cc: Marta Crinejo Marlene Gafrick Jun Chang Bill Zrioka Deborah McAbee Carl Smitha

	REQUIRED AUTHORIZATION	20UPA94	
Finance Department	Mark L. Loethen, P.E., CFM, PTOE Deputy Director Planning & Development Services Div	Other Authorization:	



CITY OF HOUSTON



Department of Public Works and Engineering Water District Consent Application Form



Application Accepted as Complete (to be completed by PW&E) Application is hereby made for consent of the City of Houston to the __creation/2addition of 13.95 acres to Harris County MUD No. 64 under the provisions of Chapters 49 & 54 Texas Water Code. Attorney for the District Attorney: Wm. Scott Smith, Smith, Murdaugh, Little & Bonham Address: 1100 Louisiana, Suite 400, Houston, Texas Zip: 77002 Phone: 713/652-6500 Engineer: Jared Bowlin, P.E., Edminster, Hinshaw, Russ & Ass Address: 10555 Westoffice Drive, Houston, Texas Zip: 77042 Phone: 713/784-4500 Owners: Bearstone Franz Partners, LLC Address: c/o Grubb & Ellis 1330 Post Oak Boulevard. Suite1400, Houston, Texas Zip: 77056 Phone: 713/599-5141 (If more than one owner, attach additional page. List all owners of property within the District) LOCATION INSIDE CITY OUTSIDE CITY 🖂 NAME OF COUNTY (S) Harris Survey <u>H&TC RR Company Survey</u> Abstract 451 Geographic Location: List only major streets, bayous or creeks: North of: Franz Road East of: Katy - Ft. Bend Road South of: Morton Road West of: Porter Road WATER DISTRICT DATA Total Acreage of District: 442.932 Existing Plus Proposed Land 456.882 Development Breakdown (Percentage) for tract being considered for annexation: Single Family Residential % Multi-Family Residential Commercial 100% Industrial Institutional % Sewage generated by the District will be served by a: District Plant Regional Plant Sewage Treatment Plant Name: Williamsburg Regional Sewage Authority NPDES/TPDES Permit No: 11598-001 TCEQ Permit No:

Rev. 6/2006



Rev. 6/2006

CITY OF HOUSTON

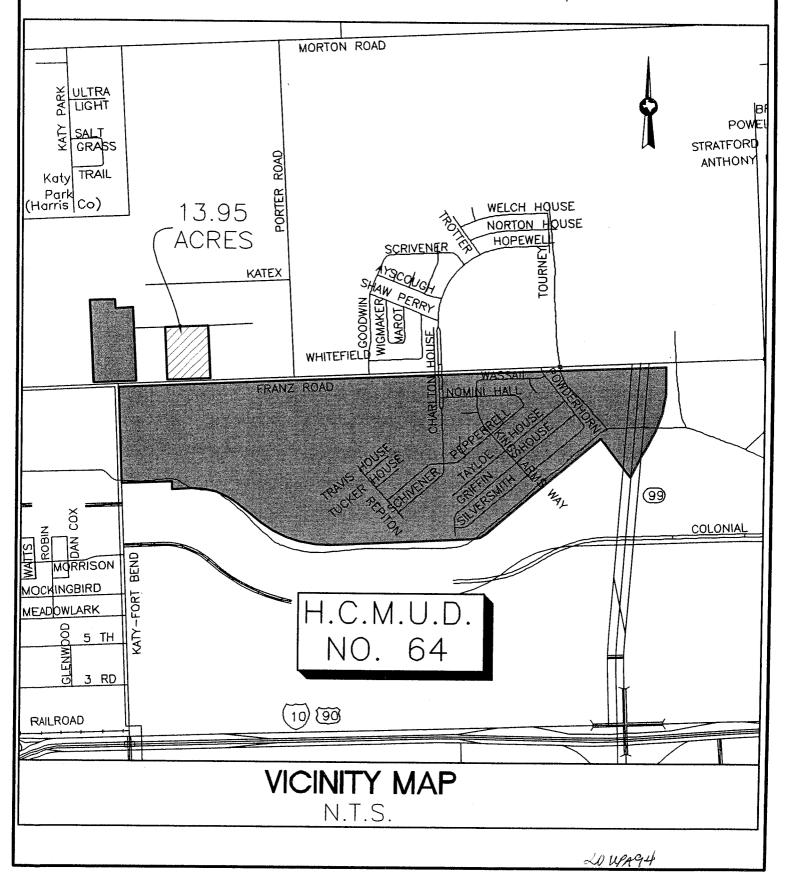


Department of Public Works and Engineering Water District Consent Application Form

Existing Capacity (MGD): 3.0	Ultimate Capacity (MGD): 3.0	
Size of treatment plant site: 8.1 acres square feet/	'acres.	
If the treatment plant is to serve the District only,	indicate the permitted capacity of the plan	t: <u>N/A</u> MGD.
If the treatment plant is to serve other Districts or capacity of the plant. List all Districts served, or to	properties (i.e. regional), please indicate to	otal permitted
(If more than two Districts - attach additional pag	re):	
Total permitted capacity: 3.0 (existing)	MGD of (Regional Plant).	
Name of District: See attachment	MGD Capacity Allocation	
or property owner(s)		
Name of District: See attachment	MGD Capacity Allocation	
Water Treatment Plant Name: <u>HCMUD 64 Water</u>	Plant No. 1	
Water Treatment Plant Address: 14826 Pewtar Co	ourt, Katy, Texas	
Well Permit No: 148323	$(\mathbf{x}_{i+1}, \dots, \mathbf{x}_{i+1}, \dots, \mathbf{x}_{i+1}, \dots, \mathbf{x}_{i+1})$	
Existing Capacity:		
	Well(s): <u>1,500</u>	GPN
	Booster Pump(s): 4,500	GPN
	Tank(s): <u>0.420</u>	Mo
Ultimate Capacity:	Well(s): <u>1,500</u>	GPN
	Booster Pump(s): 6,000	GPN
	Tank(s): 0.450	MO
Size of Treatment Plant Site: <u>0.95 acres</u>	s	quare feet/acres.
Comments or Additional Information:		
- -		

HARRIS COUNTY MUNICIPAL UTILITY DISTRICT NO. 64

Proposed Annexation of 13.95 Acres of Land (Key Map Page No. 444V & 445S, T, W & X)



TO: Mayor via City Secretary REQUEST FOR COUNC SUBJECT: Petition for the City's consent to the addition of 2.240 land to Porter Municipal Utility District (Key Map No. 295-D)		Page 1 of 1	Agenda Item #
FROM (Department or other point of origin):	Origina	ation Date	Agenda Date
Department of Public Works and Engineering			MAR 3 0 2011
Daniel W. Krueger, P.E.	Counc	il District affe "ET	
For additional information contact: Mark L. Loethen F. CFM, PTOE Deputy Director (713) 837-0724 Date and identification of prior authorogeness of the council action:		on of prior authorizing	
RECOMMENDATION: (Summary) The petition for the addition of 2.2463 acres of land to Porter Muni	icipal Utility D	istrict be appro	oved.
Amount and Source of Funding:			
NONE REQUIRED		***************************************	
SPECIFIC EXPLANATION: Porter Municipal Utility District has petitioned the City of Horizontal in the city of Horizontal invited	uston for con	sent to add 2.2	463 acres of land, located

in the city's extraterritorial jurisdiction, to the district.

The Utility District Review Committee has evaluated the application with respect to wastewater collection and treatment, potable water distribution, storm water conveyance, and other public services.

The district is located in the vicinity of Old Sorters Road, Sorters Road, and FM 1314 State Highway. The district desires to add 2.2463 acres, thus yielding a total of 3,885.1453 acres. The district is served by the Porter Municipal Utility District Sewage Treatment Plant. The other district served by this plant is Woodridge Municipal Utility District. The nearest major drainage facility for Porter Municipal Utility District is the San Jacinto River which flows into Lake Houston.

Potable water is provided by Porter Special Utility District. By executing the Petition for Consent, the district has acknowledged that all plans for the construction of water conveyance, wastewater collection, and storm water collection systems within the district must be approved by the City of Houston prior to their construction.

The Utility District Review Committee recommends that the subject petition be approved.

Attachments

cc: Marta Crinejo Marlene Gafrick Jun Chang Bill Zrioka Deborah McAbee Carl Smitha

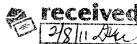
	REQUIRED AUTHORIZATION 20UPA93			
Finance Department	Mark L. Loethen, P.E., CFM, PTOE Deputy Director Planning & Development Services Div.	Other Authorization:		



CITY OF HOUSTON



Department of Public Works and Engineering Water District Consent Application Form



		Peceived		
Application Accepted as Complete (to be completed by PW&E)				
Application is hereby made for consent of the City of Houston to thecreation/ \(\sqrt{addition} \) addition of <u>2.2463</u> acres to <u>Porter M.U.D.</u> under the provisions of <u>Chapters 49 & 54</u> Texas Water Code.				
	Attorney for	r the District		
Attorney: J. Ron Young, Young & Brooks		0		
Address: 1415 Louisiana, Fifth Floor, Houston, Texas	Zip: <u>77002</u>	Phone: 713-951-0800		
Engineer: Gerald L. Gehman, P.E A & S Engineers, Inc.				
Address: 10377 Stella Link Rd., Houston, Texas	Zip: <u>77023</u>	Phone: 713-942-2700		
Owners: Alvaro J. Flores and Olga L. Flores				
Address: 22897 Ganges Ct Porter, Texas	Zip: <u>77365</u>	Phone: 281-577-1176		
(If more than one owner, attach additional page	e. List all owners of property within	the District)		
and a supplied that the supplied of the suppli	ATION			
INSIDE CITY ☐ OUTSIDE CITY ☑ Survey Ella B. Walker	NAME OF COUNTY (S) Montgomery Abstract # 702			
Geographic Location: List only major streets, bayous or creeks:				
North of: Old Sorters Road	East of: Sorters Road			
South of: FM 1314 State Highway	West of: Old Sorters Road			
WATER DISTRICT DATA				
Total Acreage of District: 3882.8990 Existing Plus Proposed Land 3885.1453				
Development Breakdown (Percentage) for tract being considered for annexation:				
Single Family Residential 0	Multi-Family Residential			
Commercial 100% Industrial	Institutional			
Sewage generated by the District will be served by a: District Plant ☑ Regional Plant ☐				
Sewage Treatment Plant Name: Porter MUD Sewage Treatment Plant				
NPDES/TPDES Permit No: TX0084042	TCEQ Permit No: <u>12242-001</u>			

Rev. 6/2006

Rev. 6/2006

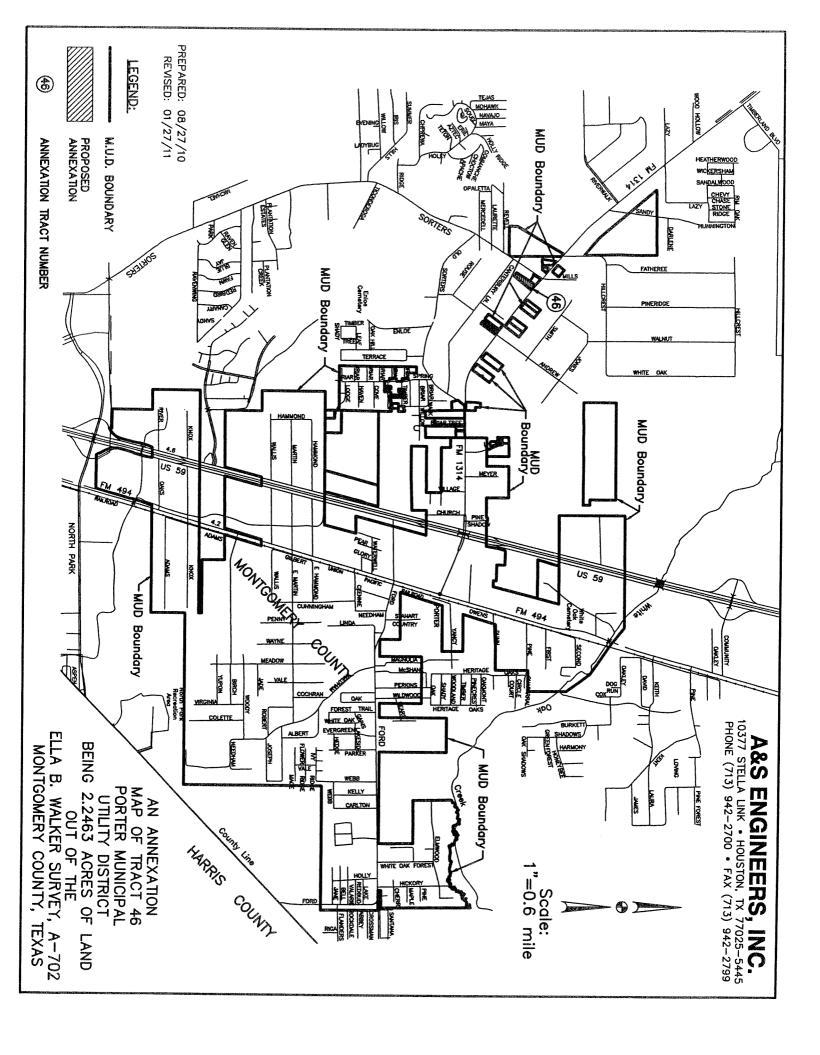
Existing Capacity (MGD): <u>1.60</u>	Ultimate Capacity (MGD): 1.60	
Size of treatment plant site: 13.18 square feet/acres.		
If the treatment plant is to serve the District only, inc	dicate the permitted capacity of the pla	ant: MGD.
If the treatment plant is to serve other Districts or procapacity of the plant. List all Districts served, or to be	operties (i.e. regional), please indicate be served, within the plant and their all	total permitted otted capacities
(If more than two Districts - attach additional page):	:	
Total permitted capacity: 1.60	MGD of (Regional Plant).	
Name of District: Woodridge MUD	MGD Capacity Allocation <u>0.7245</u>	
or property owner(s)		
Name of District: Porter MUD MGD Capacity Allocation <u>0.8755</u>		<u>5</u>
Water Treatment Plant Name: Porter Special Utility	District	
Water Treatment Plant Address: 22162 Water Well	Road, Porter, Texas 77065	
Well Permit No: <u>5 wells:</u>		
Existing Capacity:		
	Well(s): 6,045 (5 wells)	GPM
	Booster Pump(s): 4,300	GPM
	Tank(s): 1.310	MC
Ultimate Capacity:	Well(s): 11,250	GPM
	Booster Pump(s): 12,000	GPM
	Tank(s): 3.35	MC
Size of Treatment Plant Site: 5 sites; 12.5 acres		square feet/acres.
Comments or Additional Information:		

CITY OF HOUSTON



Department of Public Works and Engineering Water District Consent Application Form

CHEC	<u>CKLIST</u>
	The attorney for the district signed the application. The rounding of the acreage is consistent throughout the metes and bounds, petition, application, survey, and vicinity map, if listed. All documents are scanned electronically including survey and vicinity maps and copies submitted by e-mail or cd-rom (the original with original signature must be delivered in hard copy).
Attach	ments
	Petition to the state.
	Exhibit A metes and bounds. Exhibit B Consent Conditions, either ETJ (2006 version) or in-city. If this is an in-city mud, exhibit must state bonds must be approved by the city.
	The sealed survey plat is included.
	An 8 ½ inches by 11 inches vicinity map is attached and shows nearby roads and depicts the original boundary of the district (East West South and North direction delineated correctly on maps). If this is an annexation, also highlight the area to be annexed. Letters from adjacent districts and municipalities stating availability of utility service are attached.
······	(This is for creation petitions and is applicable only if there is not an existing regional plant.)
	Certificates of Authority from lien holders.
	An application fee of \$425 per each non-contiguous tract included.
City of I	submit a complete original with all attachments to: Houston, Planning & Development Services Division, Attention: Veronica Osegueda, 611 Walker St., or; Houston, TX 77002.
An elect and is e	ronic copy of the entire consent application, including all attachments, will expedite processing acouraged. Please submit the electronic copy to mudreview@cityofhouston.net .
PROC	SE NOTE, APPLICATION WILL NOT BE ACCEPTED AS COMPLETE FOR ESSING UNLESS ALL ITEMS ARE INCLUDED. INCOMPLETE CATIONS ARE SUBJECT TO RETURN.
The appl	icant may be contacted at anytime during the review process for additional information, even after the on is accepted as complete.
Please d	irect any questions regarding consent applications to mudreview@cityofhouston.net.
Rev. 6/20	006 3



TO: Mayor via City Secretary REQUES	ST FOR COUNCIL ACTION	
SUBJECT: Approve an Ordinance for a So Implementation Services for an Application Service Works & Engineering Department		age Agenda Item #
		21
From: (Department or other point of origin):	Origination Date	Agenda Date
		MAR 3 0 2011
Public Works and Engineering Department		
Director's Signature:	Council District affected	I: (Council District Letter Only)
D HVWG	All	
Paniel W. Krueger, P.E.	All	
For additional information/contact:		of prior authorizing Council
Oglvie Gericke (832) 395-2004	action:	
David Guernsey (832) 395-3640		
,		
Recommendation: (Summary)	androot for an Internative In	connection Decease Contains on a
Approve an ordinance awarding a sole source dedicated server for real time online access		
\$680,480.00 for the Public Works & Engineering [
Maximum Contract Amount:\$680,480.00	T F	Finance Budget
Maximum Contract Amount. \$000,400.00		manoo Baagat
\$54,771.00 PWE Building Inspection Fund (2301)	2/28/11	
SPECIFIC EXPLANATION:	V	
The Director of Public Works & Engineering reco	, , , , , , , , , , , , , , , , , , , ,	Q
year contact with three one-year renewals for a		
Services Provider in the total not to exceed	· · · · · · · · · · · · · · · · · · ·	Ç C
Department. The Sivell Corporation will host a w Code Enforcement inspectors to enter data via	• •	, ,
code Enjoicement insherrors to effet data Ma	a wireless devices browding to	sai ume responses unough the

Integrated Land Management System (ILMS) to provide faster customer service. The City may cancel this contract upon 30 days notice.

The scope of work requires the contractor to host an Interactive Inspection Process System (IIPS) on a dedicated server at its data center location at 7155 Old Katy Rd., Suite 110 for real time online access as an ASP. This eliminates the need for the City to purchase software licenses and technical support. The IIPS will be for an unlimited number of users, add/delete or reassign inspections, real time updates on all devices, photographs, georeferences, GIS map layers, notifications, data extraction from the City's ILMS, access to Permit and Inspection Codes, allow supervisors to make assignments and re-assignments and allow communications between inspectors in the field or office using various devices such as Blackberries, PCs, tablet PCs and laptops. The ASP will provide off-site data recovery, all server maintenance and software upgrades, application training for inspectors and will train two current City employees on its software applications.

The Sivell Corporation is the sole proprietary owner, developer, manufacturer, supplier and distributor of the application software this software

REQUIRED AUTHORIZATION	CUIC ID 20JBR13	01	MO
Finance Department	Other Authorization: Chief Technology Officer Oglvie Gericke	Deputy Director Mark Loethen	

SUBJECT: Approve on Ordinary (
SUBJECT: Approve an Ordinance for a Sole Source Contract for	Originator's Initials	Dogo
Implementation Services for an Application Services Provider for the Public	Originator 3 miliais	Page
Winds of vices for an Application Services Provider for the Public		2 of 2
Works & Engineering Department	1	- OI 2
2 - Paramon	JR	1
·	1	1
	1	1


This recommendation is made pursuant to Chapter 252, Section 252.022 (a) (7) (A) of the Texas Local Government Code for exempt procurements.

Pay or Play Program

The proposed contract requires compliance with the City's 'Pay or Play' ordinance regarding health benefits for employees of City contractors. In this case, the contractor provides health benefits to eligible employees in compliance with City policy.

Attachment: MDBE Zero-Percentage Goal Document approved by the Affirmative Action Division.

FY12	FY13	FY14	FY15	FY16
\$136,096.00	\$136,096.00	\$136,096.00	\$136,096.00	\$81,325.00



CITY OF HOUSTON

Public Works and Engineering

Interoffice

Correspondence

To:

Tony Henshaw

Robert Gallegos

From:

Department

Assistant Director

Materials Management Brnach

Date:

January 31, 2011

С¢

Jerry Roberts

Subject:

MDBE GOAL WAIVER

SOLE SOURCE FOR IMPLEMENTATION SERVICES FOR APPLICATIONS SERVICES

PROVIDER

The Department of Public Works and Engineering, Public Utilities is requesting a 0% MDBE Goal Waiver for Sivell Corporation. The scope of work requires the Sivell Corporation to host an interactive website for Code Enforcement to enter data via wireless devices to provide real time online access through Sivell's server located at their facility. The Application Service Provider (Sivell) will supply proprietary software on their server to interface directly with Code's Integrated Land Management System located at 611 Walker for the Inspectors. The estimated value of the contract is \$680,480.00 over 5 years.

Based upon the proprietary software and server provided by the Sivell Corporation, there exists no opportunities for MDBE participation.

Concur:

y Henshaw

Robert Gallegos

TO: Mayor via City Secretary REQUEST FOR COUNCIL ACTION SUBJECT: Contract Award for FY11 Fire Hydrant Replacement Page Agenda Item # WBS No. S-000035-0138-4, File No. 10980 1 of 2 FROM: (Department or other point of origin): **Origination Date: Agenda Date:** Department of Public Works and Engineering MAR 3 0 2011 DIRECTOR'S SIGNATURE: **Council District affected:** All Daniel W. Krueger, P.E. For additional information contact: Date and identification of prior authorizing Council action: A. James Millage Phone: 713-641-9566 Senior Assistant Director RECOMMENDATION: (Summary) Accept low bid, award construction Contract and appropriate funds. Amount and Source of Funding: \$2,542,040.00 Water and Sewer System Consolidated Construction Fund No. 8500. W.P. 2/11/2011 PROJECT NOTICE/JUSTIFICATION: This project is required to replace damaged or irreparable fire hydrants throughout the City. **<u>DESCRIPTION/SCOPE</u>**: This project will provide for the replacement of fire hydrants and valves, the height correction of fire hydrants, and the relocation of fire hydrants and ancillary work. The Contract duration for this project is 365 calendar days.

LOCATION: The project area is generally bound by the City limits. The project is located in various Key Map Grids.

Bid Amount

<u>BIDS</u>: Bids were received on December 09, 2010. The six (6) bids are as follows:

1. Reytec Construction Resources, Inc.	\$2,411,466.40
2. Metro City Construction, L.P.	\$2,431,546.00
3. Reliance Construction Services, L.P.	\$2,451,625.55
4. Caan Construction Services, Inc.	\$2,913,455.20
5. D. L. Elliott Enterprises, Inc.	\$3,134,330.25
6. Resicom, Inc.	\$3,796,955.40

Bidder

REQUIRED AUTHORIZAT	CUIC#20AJM230	
Finance Department:	Other Authorization:	Other Authorization:
	ozlothi	Jun Chang, P.E., D.WRE, Deputy Director Public Utilities Division

TITO CAT CONCOUNT CARRY CONTRACTOR CONTRACTO	age of <u>2</u>
--	--------------------

<u>AWARD</u>: It is recommended that this construction Contract be awarded to Reytec Construction Resources, Inc. with a low bid of \$2,411,466.40.

PROJECT COST: The total cost of this project is \$2,542,040.00 to be appropriated as follows:

•		Bid Amount	\$2,411,466.40
•	8	Contingencies	\$120,573.60
•		Engineering and Testing Services	\$10,000.00

Engineering and Testing Services will be provided by Gorrondona & Associates, Inc. under a previously approved contract.

<u>PAY OR PLAY PROGRAM:</u> The proposed contract requires compliance with the City's 'Pay or Play' ordinance regarding health benefits for employees of City contractors. In this case, the contractor has elected to pay into the Contractor Responsibility Fund in compliance with City policy.

<u>M/WBE PARTICIPATION</u>: The low bidder has submitted the following proposed M/WBE participation to satisfy the 11% MBE goal, and 9% SBE goal for this project.

	Name of Firms	Work Description	Amount	% of Contract
1.	Access Data Supply, Inc.	Fire Hydrant Supplier and Miscellaneous Parts	\$132,630.63	5.5%
2.	Ecung Construction	Site Restoration	\$132,630.63	5.5%
3.	Vaca Underground Utilities, Inc.	Waterline Repairs	\$217,031.97	9.0%
		TOTAL	\$482,293.23	20.0%

DWK:AJM:OS:SM:TC:tc

cc:

A. James Millage Sam Lathrum Robert Gallegos Orin Smith, P.E.

File No. WA 10980

REV. 3/06

TO: Mayor via City S	secretary REQUEST FO	OR COUNCIL ACTION		
	ward for Astoria Boulevard F ts WBS No. M-000276-0001-4		Page 1 of <u>2</u>	Agenda Item #
FROM: (Department or oth	er point of origin):	Origination Date:	Agenda	Date:
Department of Public Wor	ks and Engineering		- W	MAR 3 0 2011
DIRECTOR'S SIGNATURE	1	Council District affected:		
Danie W. Krueger, P.E.	Piréctor	E 785		
Ravi Kaleyatodi, P.E., CP Senior Assistant Director	contact: 2/14/11 M Phone: (832) 395-2326	Date and identification of p Council action:	orior autho	prizing
RECOMMENDATION: (Sur	mmary)			
Reject low bid and return funds.	low bidder's bond, award constr	uction contract to second I	ow bidde	r and appropriate
Amount and Source of Fur \$ 4,595,000.00 Drainage	nding: mprovements Commercial Paper	Series F, Fund No. 4030	U.P. 2	/14/2011
PROJECT NOTICE/JUSTIF required to provide drai subdivision.	ICATION: This project is part of t nage improvements to alleviate	he Storm Drainage Capital	Improve	ment Plan and is
<u>DESCRIPTION/SCOPE</u> : Th inch reinforced concrete with curb and gutters, side	is project consists of the installation oipe storm sewers including all a walks and driveways.	on of approximately 10,555 ppurtenances and concre	linear feet te roadwa	of 24-inch to 54- ay reconstruction
The Contract duration for Engineering Corporation.	r this project is 310 calendar o	days. This project was d	esigned I	by Dannenbaum
LOCATION: Project is ger the west and Turkey Cree	nerally bound by Sandy Hook on k on the east. The project is locat	the north, Adirondack on the ed in Key Map Grids 616D a	ne south, and 617A.	Binghampton on
	on November 18, 2010. The Eig			
Bidder 1. Conrad Construction	on Co., Ltd. (disqualified)	<u>Bid Amour</u> \$ 3,942,594.		
Reytec Construction	n Resources, Inc.	\$ 3,986,183.		
3. Triple B Services, I		\$ 4,220,407.		
 Metro City Constru SER Construction I 		\$ 4,408,806. \$ 4,485,768.		
6. Texas Sterling Con		\$ 4,650,659.		
7. Resicom, Inc.		\$ 4,707,756.	59	
8. Total Contracting L	ımıted	\$ 4,861,825.	61	
REQUIRED AUTHORIZATION	N CUIC ID# 20D	S11		M
Finance Department	Other Authorization:	Other Authorization:		
		And the second second		
		Daniel R. Menendez, P	E., Depu	ty Director
		Engineering and Const		

Date	Subject: Contract Award for Astoria Boulevard Paving and Drainage Improvements WBS No. M-000276-0001-4	Originator's Initials	Page 2 of <u>2</u>
		-X2G	

<u>AWARD:</u> The apparent low bidder, Conrad Construction Co., Ltd., bid was disqualified because Bidder increased a bid item that had a footnote specifically disallowing an adjustment. As per Paragraph 14.0 A of Document 00200 (instructions to Bidder) of the bid document for the referenced project, the City may disqualify a bid if the bidder improperly completes information required by the bid documents. It is therefore recommended that this construction Contract be awarded to Reytec Construction Resources, Inc. with a low bid of \$ 3,986,183.20 and that Addenda Numbers 1, 2, and 3 be made a part of this Contract.

PROJECT COST: The total cost of this project is \$4,595,000.00 to be appropriated as follows:

•	Bid Amount	\$3,986,183.20
•	Contingencies	\$199,310.00
•	Engineering and Testing Services	\$130,000.00
•	CIP Cost Recovery	\$279,506.80

Engineering and Testing Services will be provided by DAE & Associates, LTD. under a previously approved Contract.

PAY OR PLAY PROGRAM:

The proposed contract requires compliance with the City's 'Pay or Play' ordinance regarding health benefits for employees of City contractors. In this case, the contractor has elected to pay into the Contractor Responsibility Fund in compliance with City policy.

M/SBE PARTICIPATION: The low bidder has submitted the following proposed program to satisfy the 9% MBE goal and 7% SBE goal for this project.

MBE - Name of Firms 1. Reliable Signal & Lighting Solutions, LLC 2. Traffic Control Products 3. Curb Planet, Inc. 4. Jomar Silva Trucking, Inc. 5. Ecung Construction 6. PRV Services, Inc. 7. Access Data Supply, Inc.	Work Description Electrical Conduit Striping & Signs Install Conc. Curb Hauling Services Tree & Sodd Storm Sewer Inst. Supply Pipe TOTAL	Amount \$ 35,000.00 \$ 15,000.00 \$ 9,000.00 \$ 18,000.00 \$ 10,000.00 \$ 93,000.00 \$ 180,000.00 \$ 360,000.00	% of Contract 0.88% 0.38% 0.22% 0.45% 0.25% 2.33% 4.52% 9.03%
SBE - Name of Firms 1. Rebar Supply Company, Ltd. 2. Vaca Underground Utilities, Inc.	Work Description Supply Rebar Waterline Const. TOTAL	Amount \$129,000.00 \$150,000.00 \$279,000.00	% of Contract 3.24% 3.76% 7.00%

All known rights-of-way, easements and/or right-of-entry required for the project have been acquired.

DWK:DRM:RK:DS:klw

z:\design\a-sw-div\wpdata\swmp\astoria m-0276\phase ii\post bid\rca astoria rev 02_07_2011a.docx

c: File No. M-000276-0001-4

Mayor via City Secretary TO: REQUEST FOR COUNCIL ACTION Page Agenda Item # SUBJECT: Contract Award for Rehabilitation of Ground Storage Tanks and 1 of 2 Cathodic Protection Systems WBS No. S-000600-0036-4. FROM: (Department or other point of origin): **Origination Date:** Agenda Date: MAR 3 0 2011 **Department of Public Works and Engineering** DIRECTOR'S SIGNATURE: Council District affected: F. G Daniel W. Krueger, P.E., *Director For additional information contact: Date and identification of prior authorizing Ravi Kaleyatodi, R.E., GPM Phone: (832) 395-2326 Council action: Senior Assistant Director **RECOMMENDATION:** (Summary) Accept low bid, award construction contract and appropriate funds. Amount and Source of Funding: \$1,614,600.00 Water and Sewer System Consolidated Construction Fund No. 8500. PROJECT NOTICE/JUSTIFICATION: This project is part of the City's Water Storage Tank Rehabilitation and Replacement Program and is required to ensure compliance with the Texas Commission on Environmental Quality regulations. **DESCRIPTION/SCOPE:** This project consists of rehabilitation of two (2) ground storage tanks and replacement of existing cathodic protection systems with new horizontal impressed cathodic protection systems for two (2) ground storage tanks. The contract duration for this project is 285 calendar days. This project was designed by Brown & Gay Engineers, Inc. **LOCATION**: The project area is located at the following water plants: Water Plant & Tank No. Address Key Map Grids Council District 1. District 123 GST-1 10003 S. Kirkwood 529W 2. Katy-Addicks GST-2 G 11500 Old Katy Road 489B BIDS: Bids were received on October 28, 2010. The two (2) bids are as follows:

Bidder **Bid Amount**

1. Blastco Texas Inc. \$1,314,431.00 2. N. G. Painting, L. P. \$1,403,950.00

REQUIRED AUTHORIZATION CUIC ID# 20RS91 Finance Other Authorization: Other Authorization: Department Daniel R. Menendez, P.E., Deputy Director Jun Chang, P.E., D.WRE Deputy Director **Engineering and Construction Division** Public Utilities Division

Date	Subject:	Contract Award for Rehabilitation of Ground Storage Tanks and Cathodic Protection Systems	Originator's Initials	Page 2 of <u>2</u>
		WBS No. S-000600-0036-4.	p	

<u>AWARD</u>: The apparent low bidder Blastco Texas Inc. submitted the low bid in the amount of \$1,646,462.00 which included the Chasewood GST–1 tank. City issued Rider No.1 to delete the Chasewood GST–1 tank and the bid amount was corrected to \$1,314,431.00.

It is recommended that this construction contract be awarded to Blastco Texas Inc. with a low bid of \$1,314,431.00 and that Rider No. 1 be made a part of this contract.

PROJECT COST: The total cost of this project is \$1,614,600.00 to be appropriated as follows:

•	Bid Amount	\$1,314,431.00
•	Contingencies	\$65,721.55
•	Engineering and Testing Services	\$30,000.00
•	CIP Cost Recovery	\$39,447.45
•	Construction Management	\$165,000.00

Engineering and Testing Services will be provided by QC Laboratories, Inc. under a previously approved contract.

Construction Management Services will be provided by Binkley & Barfield under a previously approved contract.

<u>PAY OR PLAY PROGRAM</u>: The proposed contract requires compliance with the City's 'Pay or Play' ordinance regarding health benefits for employees of City contractors. In this case, the contractor has elected to pay into the Contractor Responsibility Fund in compliance with City Policy.

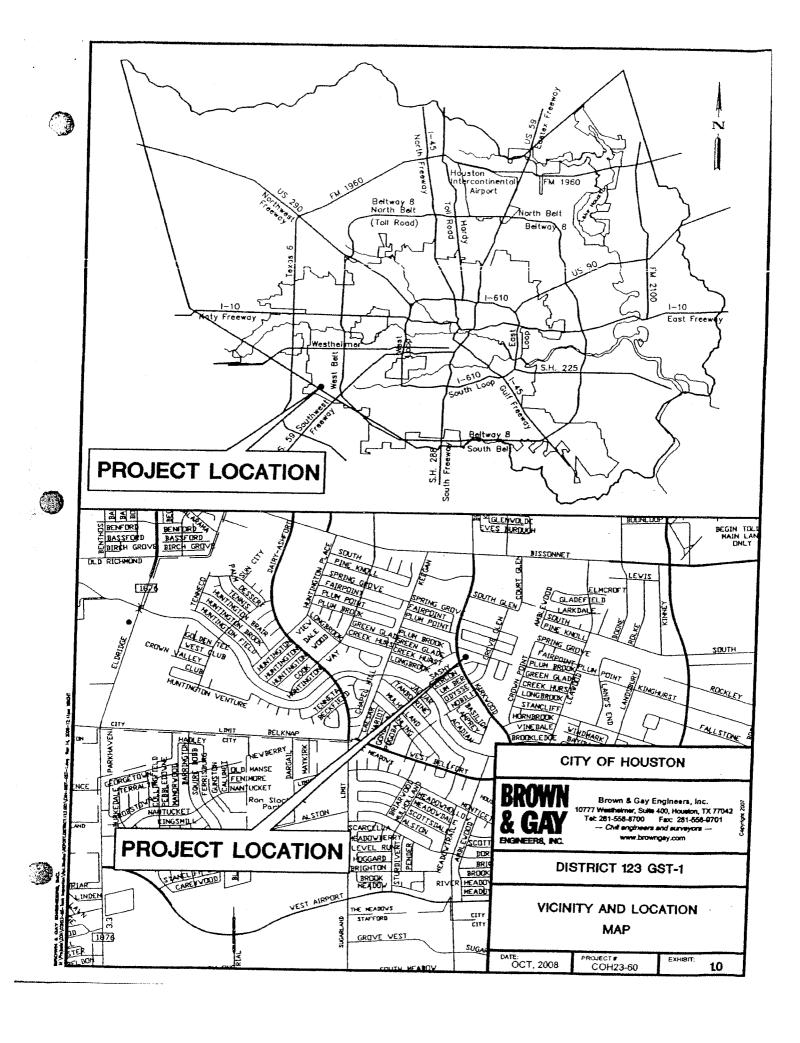
MBE/SBE PARTICIPATION: The goal established for this project is 8% MBE and 3% SBE. The Affirmative Action and Contract Compliance Division has reviewed and approved the following plan as a good faith effort of the contractor in complying with MBE/SBE goal. The low bidder has submitted the following proposed MBE/SBE participation of 9.2 % to satisfy the goal for this project

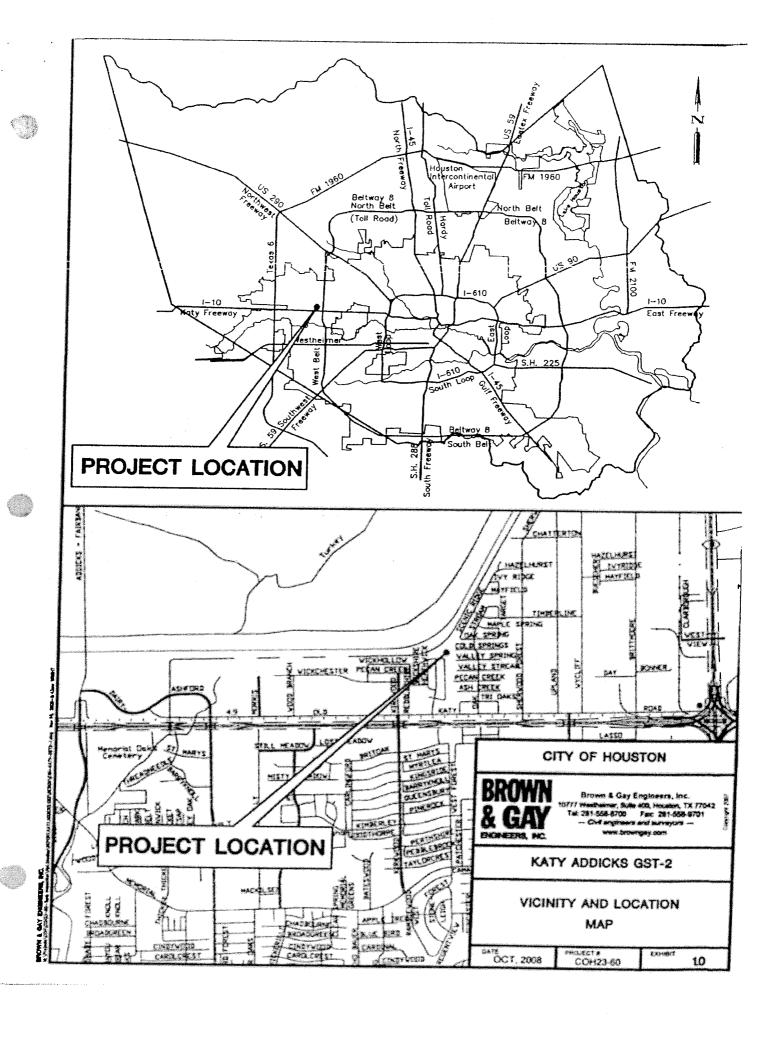
		TOTAL	\$121,000.00	9.2%
Blackstone Welding & Fabrications, Inc.	Welding & Fabrication		<u>\$121,000.00</u>	<u>9.2</u> %
MBE/SBE - Name of Firm	Work Description		<u>Amount</u>	% of Contract

All known rights-of-way, easements and/or right-of-entry required for the project have been acquired.

DWK:DRM:RK:HH:SD:RS:j

File No. S-000600-0036-4(3.7)





REQUEST FOR COUNCIL A	CTION		
TO: Mayor via City Secretary	CHON		RCA#
SUBJECT:	Category #	Page 1 of 1	Agenda Item#
Ordinance granting a Commercial Solid Waste Operator			1 110
Franchise 2 nd Reading	2	\odot	1 48
FROM: (Department or other point of origin):	V Origination Date	fα	Agenda Date
Alfred J. Moran, Director	3/15/11	ie	
Administration & Regulatory Affairs			MAR 2 3 2011
DIRECTOR'S SIGNATURE:	Council District	ts affected:	
			MAR 3 0 2011
For additional information contact:	Date and identi	ALL figation of prior	. outhouiging
Juan Olguin Phone: (713) 837- 9623	Council Action:	Ord. # 2002-5	26 – June 19, 2002;
Nikki Cooper Phone: (713) 837- 9889	Ord. # 2002-11		
, ,			
RECOMMENDATION: (Summary)			
Approve an ordinance granting a Commercial Solid Waste Operate	or Franchica		
Amount of Funding:	or Franchise	FIN Budget:	
REVENUE		rin budget:	
SOURCE OF FUNDING: [] General Fund [] Grant Fund	[] Enterpris	e Fund []	Other (Specify)
SPECIFIC EXPLANATION:			
It is recommended that City Council approve an ordinance gr	anting a Com	mercial Solid	Waste Operator
Franchise to the following solid waste operator pursuant to Article	VI, Chapter 39.	The propos	ed Franchisee is:
4 8 4 9 9 11 8			
Pot-O-Gold Rentals, Inc.			
The proposed ordinance grants the Franchises the right to us	a tha Cityla a	ulaliaa. fa	and the second s
The proposed ordinance grants the Franchisee the right to use collecting, hauling or transporting solid or industrial waste from co	e the City's pi	ublic ways to	or the purpose of
Houston. In consideration for this grant, the Franchisee agrees	to pay to the	City an anni	al Franchise Fee
equal to 4% of their annual gross revenue, payable quarterly.	To verify Fr	anchisee cor	npliance with the
franchise, the City has the right to inspect, and the company b	nas the duty to	o maintain, r	eauired customer
records during regular business hours. The franchise contains the	e City's standa	rd release an	d indemnification.
default and termination, liquidated damages and force majeure	provisions.	The proposed	l franchise terms
expire on December 31, 2013.			
The Pay or Play Program does not apply to the Commercial Solid \	Maste Operato	r Franchico	
The cay of the agram account apply to the commercial condition	vaste Operato	i i iancinse.	
REQUIRED AUTHORIZA	TION		
Finance Director:			
F&A011.A Rev. 5/11/98			

TO: ⊮ayor via City Secretary	REQUEST FOR COUNCIL	ACTION			
SUBJECT: An ordinance adopting a n of Ordinances creating a Municipal Drain	ew Article XIV to Chapter 47 of thage Utility System.	e Code	Category #	Page 1 of	Agenda Item#
FROM (Department or other point of Department of Public Works and Engineer	of origin): ering	Originat	ion Date:	Agenda MAR 3	Date 0 2011
Daniel W. Krueger, P.E. Director	WK	Council All	District Affe	cted:	
Daniel Krueger 832	-393-1064 -395-2500	Date and Council		on of prio	r authorizing
RECOMMENDATION: (Summary) Approval of an Ordinance adopting Articles System	e XIV to Chapter 47 of the Code	of Ordinar	nces to create	a Municipa	I Drainage Utility
Amount of Funding: Not	Applicable			Finance	Budget: NA
Source of Funding: NA [] Gen	eral Fund [] Grant Fund	[]Oth	er (Specify)	[] Enter	prise Fund
On November 2, 2010 the Houston vote creating a City of Houston Pay-As-You-Gursuant to Subchapter C, Chapter 552 dedicated to the maintenance and improve This ordinance creates the Municipal Drainage infrastructure system. The entirety of the system. In accordance with Texas Local Government associated with consideration of the creating a Municipal Drainage Utility System. Approval is recommended.	of the Texas Local Government of the Texas Local Government of the city's drainage infrastrage Utility System. Utility System is to design, core system will encompass all current Code 552.045, the City contract ordinance adopting a new Article of the Code 552.045.	o implement Code, crestructure to estruct and frent and followers.	nt the Charter eate a Municipo meet the city do operate the future componution to the componution of the com	Amendment oal Drainage 's current a City of Holents of the	nt, the City must, the Utility System and future needs. Duston Drainage city's drainage
REC	QUIRED AUTHORIZATION C	JIC: 20SE	333		
Other Authorization:	Other Authorization:		Other Autho	orization:	

City of Houston, Texas, Ordinance No. 2011-

AN ORDINANCE ADOPTING ARTICLE XIV TO CHAPTER 47 OF THE CODE OF ORDINANCES, HOUSTON, TEXAS, TO CREATE A MUNICIPAL DRAINAGE UTILITY SYSTEM; CONTAINING FINDINGS AND OTHER PROVISIONS RELATING TO THE FOREGOING SUBJECT; PROVIDING AN EFFECTIVE DATE; PROVIDING FOR SEVERABILITY; AND DECLARING AN EMERGENCY.

* * * * *

WHEREAS, the City Council of the City of Houston, Texas ("the City") received a citizen petition for the amendment of the City Charter pertaining to creation of a dedicated funding source to enhance, improve and renew the City's drainage systems and streets; and,

WHEREAS, in accordance with state law and the City Charter, the City Council placed a proposition (Proposition No. 1) on the November 2, 2010 ballot for the electorate of the City of Houston to consider adoption of the proposed charter amendment relating to street and drainage improvements; and

WHEREAS, the proposed charter amendment was approved by the voters of the City of Houston, thereby amending the Charter of the City of Houston to add Section 22 to Article IX of the City Charter to create the Dedicated Drainage and Street Renewal Fund and to provide for the collection of drainage charges beginning July 1, 2011; and

WHEREAS, this Ordinance has been prepared for consideration by City Council in conformance with Subchapter C of Chapter 552 of the Texas Local Government Code and the City's Home-Rule powers under Article XI, Section 5 of the Texas Constitution to create a City of Houston Municipal Drainage Utility System to accomplish the objectives and directives of Section 22, Article IX of the City Charter with regard to streets and drainage; and

WHEREAS, precedent to consideration of this Ordinance, the City Council complied with the requirements of Section 552.045 of the Texas Local <u>Government</u> Code to publish notices, conduct a- public hearings, and make appropriate findings; and

WHEREAS, the City Council previously amended Chapters 36 and 47 of the Code of Ordinances to establish the W.A.T.E.R. Fund to provide financial assistance for qualified elderly residents, persons with disabilities, and certain other residents in the payment of city water and sanitary sewer bills; and

WHEREAS, the City Council finds and determines that similar financial assistance will be necessary for qualified individuals in the payment of drainage charges, and that funding should be provided from the proceeds of the drainage charges to provide such assistance, to be implemented in accordance with the procedures established for the W.A.T.E.R. Fund; and

WHEREAS, the City Council determines that adoption of this Ordinance will benefit the health, safety, and welfare of the citizens of the City of Houston and is in the best interest of the City; **NOW, THEREFORE,**

BE IT ORDAINED BY THE CITY COUNCIL OF THE CITY OF HOUSTON, TEXAS:

Section 1. That the findings contained in the preamble of this Ordinance are determined to be true and correct and are hereby adopted as a part of this Ordinance.

Section 2. That Chapter 47 of the Code of Ordinances, Houston, Texas, is hereby amended by adding a new Article XIV that reads as follows:

"ARTICLE XIV. MUNICIPAL DRAINAGE UTILITY SYSTEM

DIVISION 1. CREATION OF THE SYSTEM

Sec. 47-801. Findings.

Incident to the creation of a municipal drainage utility system, the city council of the City of Houston finds and determines that:

- (1) The city shall establish a schedule of drainage charges against all real property in the city subject to such charges under this article;
- (2) The city shall provide drainage for all real property in the city on payment of drainage charges unless the property is exempt from such payment as provided herein;
- (3) The city shall offer drainage service on nondiscriminatory, reasonable and equitable terms.

Sec. 47-802. Definitions.

The following words, terms and phrases, when used in this article, shall have the meanings ascribed to them in this section, except where the context clearly indicates a different meaning:

Benefitted property means a lot or tract to which drainage service is made available under this article and which discharges

into a street, creek, river, slough, bayou, culvert, conduit, inlet, or other channel that forms part of the city drainage utility system.

Billing year means each twelve-month period that begins on July 1st of one year and ends on June 30th of the ensuing year.

Cost of service, as applied to the drainage service for any benefitted property, means but shall not be limited to, the prorated cost of the following:

- (1) The acquisition of interests in real property relating to drainage structures, equipment and facilities;
- (2) The acquisition, construction, repair, and maintenance of drainage structures, equipment, and facilities;
- (3) The acquisition of drainage-related architectural, engineering, legal, and related services, plans and specifications, studies, surveys, estimates of cost and of revenue, and all other expenses necessary or incident to planning, providing, or determining the feasibility and practicality of drainage structures, equipment and facilities;
- (4) Providing and operating all drainage-related machinery, equipment, furniture, and facilities;
- (5) Start-up costs of drainage facilities; and
- (6) Administrative costs including bank fees.

<u>County means any of the counties of Fort Bend, Harris, and Montgomery, Texas.</u>

County-exempt property means real property owned by a county and administered or used by that county for a public purpose that is primarily supported by general county tax revenue, including, but not limited to, courthouses, emergency management facilities, jails, libraries, offices for county officers, parks, transportation

facilities, flood control facilities, and other similar properties. County-exempt property shall not include real property owned and administered or used by county-wide entities that are largely self-sufficient, are primarily supported by fees and charges or a separate tax, and are not primarily funded by general county tax revenue, including, but not limited to, the Port of Houston Authority, the Harris County Hospital District, the Harris County Astrodome and Reliant Stadium complex, tell road authorities, and other similar properties. For the purposes of this article, real property owned and administered or used by the Harris County Flood Control District, the Harris County Hospital District, and toll road authorities for a public purpose shall be considered county-exempt property.

Curb and gutter drainage means drainage primarily removed from a benefitted property by use of street curbs and gutters to channel the water to a system of underground pipes or culverts.

Department means the City of Houston department of public works and engineering.

Director means the director of the department of public works and engineering or the director's designee.

Drainage means streets, curbs, bridges, catch basins, channels, conduits, creeks, culverts, detention ponds, ditches, draws, flumes, pipes, pumps, sloughs, treatment works, and appurtenances to those items, whether natural or artificial, or using force or gravity, that are used to draw off surface water from land, carry the water away, collect, store, or treat the water, or divert the water into natural or artificial watercourses; drainage shall also mean the water so transported.

Drainage charge means the charge imposed by the city herein, including penalties, to recover the city's cost in furnishing drainage for any benefitted property and the cost of funding future drainage system improvements.

Drainage system means the drainage owned or controlled in whole or in part by the city and dedicated to the service of benefitted property, including provisions for additions to the system. Drainage

system components, including but not limited to streets, sidewalks, other dedicated improvements, and supporting right-of-way shall not be considered residential or nonresidential property as defined herein.

Impervious surface means any area that has been compacted or covered such that it does not readily absorb water or does not allow water to percolate through to undisturbed underlying soil strata. Surface materials considered impervious shall include, but not be limited to, bricks, pavers, concrete, asphalt, compacted oil-dirt, compacted or decomposed shale, oyster shell, gravel, or granite, and other similar materials. Surface features utilizing such materials and considered impervious shall include, but not be limited to, decks, foundations (whether pier and beam or slab), building roofs, parking and driveway areas, sidewalks, compacted or rolled areas, paved recreation areas, swimming pools, and other features or surfaces that are built or laid on the surface of the land and have the effect of increasing, concentrating, or otherwise altering water runoff so that flows are not readily absorbed.

Initial billing year means the City of Houston's initial billing year for drainage charges, which begins on July 1, 2011 and ends on June 30, 2012.

Notification letter means the letter the city mails mailed by the eity-to every user, informing the user of the exact drainage charge the user shall be billed per year, beginning July 1, 2011, and for each any year thereafter. The notification letter will also inform the user of the frequency of billing for drainage charges and the amount per bill due the city, based on the number of billing cycles per year. Changes to the drainage charge caused by changes in the square footage of impervious surface or otherwise may prompt a new notification letter.

Nonresidential property means any property which that is not classified as residential under this article.

Open ditch drainage means drainage primarily removed from a benefitted property by use of an open ditch or ditches.

Parcel means one or more lots or tracts of land, or portions of lots or tracts.

Public or private institution of higher education means a public institution of higher education as defined by Subdivision (8) of Section 61.003 of the Texas Education Code or a private college or university that issues degrees in the state of Texas and is accredited by a recognized accrediting agency as defined by Section 61.003 of the Texas Education Code.

Public utility means drainage service that is regularly provided by the city through municipal property dedicated to providing such service to the users of benefitted property within the service area, and that is based on an established schedule of charges, the use of police power to implement the service, and nondiscriminatory, reasonable, and equitable terms as provided under this article.

<u>Religious organization means a religious organization exempt from taxation pursuant to the current provisions of Section 11.20 of the Texas Tax Code.</u>

Residential property means any property upon which two or less <u>fewer</u> single family residential units have or had been constructed or placed, including manufactured homes.

School district means any independent school district, as constituted by the laws of this state, located wholly or partly within the service area.

Service area for the drainage system, or drainage service area, means the corporate limits of the City of Houston, as those corporate limits are altered from time to time in accordance with state law and the charter and ordinances of the city. Land annexed for limited purposes shall become part of the service area upon annexation for full purposes.

State agency means an administrative agency of the State of Texas; for the purposes of this article, state agency shall not include counties, special districts, or independent school districts.

User means the person or entity who owns or occupies a benefitted property.

Wholly sufficient and privately owned drainage system means land owned and operated by a person or entity other than the city's drainage utility system, the drainage of which does not discharge into a street, ditch, culvert, creek, river, slough, or other channel that is a part of the city's drainage system.

Sec. 47-803. Creation of municipal drainage utility.

In the interest of public health and safety and a more efficient and economic operation of drainage facilities of the city, a municipal drainage utility system is created, which shall be a public utility. The <u>public</u> utility is created in accordance with the authority of the city as a home rule city pursuant to Article XI, Section 5 of the Texas Constitution; in accordance with Subchapter C of Chapter 552 of the Texas Local Government Code (the Municipal Drainage Utility Systems Act); and in accordance with Section 22 of Article IX of the City Charter. The provisions of Chapter 552, Subchapter C of the Texas Local Government Code, as amended, which are adopted and incorporated into this article by reference; the city charter; this <u>article</u> ordinance; and any other provisions of this code relating to drainage shall govern the operation of the utility. The city shall have full authority to operate such municipal drainage utility system. Drainage service will be offered on nondiscriminatory, reasonable and equitable terms within the service area.

Sec. 47-804. Dedication of assets to drainage utility system.

Existing City of Houston drainage facilities, including all real, personal, or mixed property, materials and supplies are incorporated into the drainage utility as permitted by section 552.046 of the Texas Local Government Code, as amended.

Sec. 47-805. Administration of municipal drainage services.

The director shall be responsible for the administration of this <u>article</u> ordinance including, but not limited to, enacting any procedures or policies

necessary for the administration of the drainage system and the drainage charges, developing maintenance and improvement programs, and establishing drainage criteria and standards for operation of the drainage system, in accordance with and subject to the provisions of this <u>article</u> ordinance. Calculation of impervious surface may be adjusted by the director based on utilization of specific storm water management techniques on the benefitted property.

Secs. 47-806-47-820. Reserved.

DIVISION 2. FUNDING

Sec. 47-821. Management of utility funds.

All drainage charges collected by the city <u>beginning</u> after the effective date of this ordinance <u>July 1, 2011</u> and such other monies as may be available to the city for the purpose of drainage shall be used exclusively for creation, operation, planning, engineering, inspection, construction, repair, maintenance, improvement, reconstruction, administration and other reasonable and customary expenses associated with the cost of service to provide drainage services within the service area. The income derived from the operation of municipal drainage services shall be maintained in accordance with Section 552.049 of the Texas Local Government Code and Section 22 of Article IX of the City Charter.

Sec. 47-822. Drainage charge established; exemptions.

- (a) To recover the city's cost of service to provide drainage to benefitted properties, <u>annual drainage charges calculated as provided herein</u> there is <u>are</u> hereby imposed annual drainage charges calculated as provided herein on all parcels of real property within the drainage service area for which drainage service is made available under this article, save and except for those properties exempted from the payment of drainage charges as provided herein.
- (b) The rate applicable to each square foot of impervious surface of a benefitted property shall be determined on the basis of whether the land use of the benefitted property is classified as residential or non-residential.

->|

In addition, the rate applicable to a residential property shall be determined on the basis of whether the drainage system for the property is curb and gutter <u>drainage</u> or open ditch <u>drainage</u>.

- (c) All drainage charges shall be calculated by applying multiplying the appropriate rate per square foot of impervious surface as specified in the Schedule of Rates attached hereto, multiplied by the area in square feet of impervious surface on each benefitted property.
- (d) The area of impervious surface on each benefitted property shall be determined on the basis of digital map data associated with tax plats and assessment rolls or other similar reliable data as shall be determined by the director.
- (e) In the event a residential property is served by curb and gutter drainage on one or more sides and by open ditch drainage on one or more sides, the appropriate rate shall be determined by the street address for the property and the drainage system that corresponds to that side of the property.
- (f) The following are exempt by State law from imposition of a drainage charge:
 - (1) Properties appraised for use as and designated as agricultural use property by the respective county appraisal district where the property is located;
 - (2) Properties served exclusively by a properly constructed and maintained wholly sufficient and privately owned drainage system;
 - (3) State agencies;
 - (4) Any public or private institution of higher education-:
 - (5) Any impervious surface owned by a school district as of

Chapter 47	Draft #33	admin a	mdmts	Redline	WFcorr 3 exer	n FF on	Fund 03	-28-11	(2)
------------	-----------	---------	-------	---------	---------------	---------	---------	--------	-----

(6) Any impervious surface owned by a religious organization that is located on property exempt from taxation pursuant to Section 11.20, Tax Code as of

(7) County-exempt property.

(g) Other exemptions, if any, from the imposition of a drainage charge shall be as indicated in the Schedule of Rates attached hereto.

Sec. 47-823. Review and adjustment of drainage rates.

Editor/City Secretary shall insert the effective date of this Ordinance.

² Editor/City Secretary shall insert the effective date of this Ordinance.

The drainage rates established herein shall not be increased raised by city council for a minimum of ten years from _________ 3 the date of adoption; provided, however, that such limitations shall not be applicable when a rate increase is necessitated by the enactment of any state law that which directly and negatively impacts the collection of drainage charges under the existing rate structure. Save and except for any rate increase prompted by the enactment of state law, approval of any rate increase shall require a super majority vote of 2/3 of the members of city council to approve. The director shall on a regular basis review available data to verify the amount of impervious surface for benefitted property, and will make adjustments where appropriate to the calculations of the square footage of impervious surface for purposes of determining the drainage charge for benefitted property.

Sec. 47-824. Verification, correction and appeal.

- (a) Establishing a system for verification and correction. The director shall establish and implement a system of verification and correction of drainage charges for each property subject to the drainage charges established by this article. Under such a-system, the amount of surface on a particular property determined to be impervious by the city will be reviewed by the city based on documentation provided to the city by the user. The user requesting such a verification and correction must use either the city's officially-designated internet link (available on the city's website specifically for such purpose) or a form provided by the city with the notification letter, and mailed by the user to the eity address shown in the notification letter, within the officially-allotted time frame. As a condition of requesting verification and correction, the user shall grant the city reasonable access to the property for the city to independently verify on-site information.
- (b) Request for verification and correction of the city's initial drainage charge. A user's request for verification and correction of the city's initial drainage charge imposed on a benefitted property shall be forwarded by the user either electronically or in writing to the city within 60 days from the date of the initial notification letter mailed to the user by the city, initially informing that initially informed the user of:
 - The square footage of impervious surface on the benefitted property;

_

Editor/City Secretary shall insert the effective date of this Ordinance.

- (2) The rate applicable to each square foot of impervious area; and
- (3) The calculated drainage charge resulting from the multiplication of the user's square footage of impervious surface by the applicable rate.

The documentation to be provided by the user in support of a request to the city for verification and correction shall include, as a minimum, a drawing or other depiction, with accompanying measurements, supporting illustrating the user's claim that the city's calculation of impervious area is in error. To be eligible for verification and correction, any request must at a minimum provide information sufficient to support a correction in the annual drainage charge to the user's favor of at least two percent or \$3.00, whichever is greater. Such documentation shall be forwarded to the city either electronically or via the U.S. Postal Service.

Any documentation submitted to the city for purposes of verification and correction shall also include an affidavit in a form approved by the city attorney whereby the user shall sign and verify under penalty of law that any document the user is submitting to the city is true and correct. A special affidavit form shall be mailed by the city to every user along with the letter of notification.

Based on documentation submitted by the user (provided it was received by the city within the allotted time frame), and information available to the city in its files and databases, the city may increase or decrease the figure for the amount of impervious surface on the property for purposes of assessing the drainage charge, and shall adjust the drainage charge accordingly.

The <u>city shall notify the</u> user shall be notified by the city of the outcome of the city's verification and correction process, using the same address and the same medium by which the request was tendered (whether in writing via <u>the U.S. Postal Service</u> Postage or electronically), including advising the user of the adjustment, if any, made to the drainage charge.

If any charge paid by the user during the initial billing year and prior to such adjustment exceeds the amount of the charge as adjusted by the city, the cumulative total of such corrections due the user for payments

made prior to such adjustment shall be credited to the user's account and shall be applied against the user's future charges due the city.

If any charge paid by the user in the city's initial billing year and prior to such adjustment falls short of the amount of the charge as adjusted by the city, the cumulative total of such corrections due the city for payments made prior to such adjustment shall be debited to the user's account and shall be applied against the user's future charges due the city.

The facts and information <u>a user provides provided by a user in a</u> request to the city for verification and correction shall not form the basis for any subsequent request for verification and correction.

- (c) Request by user for verification and correction of changed impervious surface. If the user's amount of impervious surface has changesed subsequent to the user's initial billing year, and the user notifies the city of such change electronically or in writing and requests the city to verify and correct the drainage charges, the request will be handled as an initial request for verification and correction as provided in Section 47-824(b) of this Code. Any adjustment in the drainage charge as a result of such request will become effective the first day of the month following the date of the user's request.
- (d) Request by user for verification and correction of change to drainage charge by the city. The city may periodically review any properties within the service area, shall revise the city's database to reflect any changes that affect the area of impact the impervious surface, and shall forward a notification letter to the user advising the user of such change and the resulting change in the drainage charge. Any request for verification and correction of drainage charges imposed on a benefitted property for resulting from changes to property which affect the impervious surface as identified by the city that and are added by the city to the city's drainage utility database throughout for any year following the city's initial billing year, will be handled as an initial request for verification and correction, as provided in Section 47-824(b) of this Code. The allotted time frame for subm

itting such a request shall be 60 days from the date of the letter of notification mailed to the user.

(e) Appeals. In the event a user <u>disagrees</u> is <u>dissatisfied</u> with the results of the verification and correction process, the user or the user's designated representative may request an appeal. Participation by a user in the verification and correction process as described herein and filing <u>of</u> a timely request for appeal shall be a prerequisites to any appeal.

The director shall designate drainage hearing examiners who will be independent of the operation of the city's drainage system to consider appeals as to whether or not a drainage charge was correctly determined based on the amount of impervious surface on the property.

Any request for such an appeal shall be submitted by the user either online through a specifically-designated link on the city's website, or in writing, no later than fifteen days following the date of the city's notification letter advising the user of the outcome of the verification and correction process.

The user, or the user's designated representative, may select a date and time for the appeal from those available dates shown on the city's online calendar, or if the user does not have access to said calendar, the user shall contact the city to schedule an appeal. The appeal shall be based exclusively on the information and data considered in the verification and correction process. Based on the outcome of the appeal, the drainage charge shall be adjusted accordingly or remain unchanged, and if appropriate, a credit or debit shall be applied to the user's account. The user shall be notified, using the same address and the same medium by which the appeal was tendered (whether in writing via the U.S. Postal Service Postage or electronically) of the outcome of the appeal.

The decision of the hearing examiner, following such appeal, shall be final.

Secs. 47-825-47-840. Reserved.

DIVISION 3. BILLING

Sec. 47-841. Billing and payment.

- (a) For users billed by the city for other utility charges incurred for a benefitted property, such as water and/or sewer service, the city may bill for drainage charges, identified separately, in the same bill. Otherwise the city shall establish new drainage billing accounts.
- (b) An initial notification letter advising the user of the imposition of a drainage charge shall be mailed to all each users. Such notice, as well as the bill itself, shall state the drainage charge that will be billed to the user and that failure of a user to pay such charges may result in the discontinuance of city drainage, water and sewer services.
- (c) Bills for drainage charges shall reflect the annual charge imposed on a property divided by the user's number of utility billing cycles per year, e.g., if the city is billing a user for drainage on a monthly basis, the user's monthly drainage charge will equal the total annual drainage charge imposed on the property divided by 12 billing cycles per year.
- (d) Bills shall be considered as received by the user, whether actually received or not, when deposited by the city in the United States mail, postage prepaid, addressed to the user's last known billing address or when electronically transmitted to the user's last known electronic address.
 - (e) Payment of bills shall be due when the bill is rendered.

Sec 47-842. Delinquent charges and penalties.

- (a) Any drainage charge due hereunder which that is not paid when due may subject the user to late charges and reconnection fees authorized under the provisions of this Code relating to water and sewer charges.
- (b) Any drainage charge due hereunder—which that is not paid when due may subject the user to discontinuance of all utility services provided by the city, including drainage, water and sewer services.
- (c) Any drainage charge due hereunder which that is not paid when due may be recovered in an action at law by the city, or by any other remedies or penalties provided at law or in Subchapters A and C of Chapter 552 of the Texas Local Government Code.

(d) The employees of the city's drainage utility shall have access, at all reasonable times, to any benefitted properties served by the drainage utility for inspection or repair of the drainage system or for the enforcement of the provisions of this article ordinance.

Sec. 47-843. Determination of payment responsibility.

Under circumstances where there may be more than one user, either multiple tenants and/or multiple owners, the director shall determine the party responsible for payment of city-billed drainage charges as follows:

- (1) On parcels where multiple utility accounts may exist and more than one tenant may be held responsible for payment of drainage charges within a single parcel or group of parcels belonging to the same owner, the director may choose the common owner of the subject property or properties to be the officially-designated user.
- (2) Where, within a twelve-month period, a rental property has changed tenants two or more times, the director may henceforth-choose the owner of the property to be the designated user. Such designation shall have no effect on responsibility for payment of water, sewer or solid waste charges.
- (3) Where multiple residential owners are grouped into a single association responsible for the payment of collective water or sewer charges, the director may designate the association as the official user for all impervious surfaces within the association's purview, regardless of parcel boundaries.

Sec. 47-844. Applicability of the W.A.T.E.R. fund.

Beginning the effective date of this article August 1, 2012, and on such date for each billing year thereafter, to the extent drainage charges collected under this article for the previous billing year exceed \$125 million, the amount of any excess up to, but no more than \$500,000, shall annually be transferred monies donated to the W.A.T.E.R. Fund from the proceeds

of drainage charges, (as <u>such Fund</u> has been established by Section 36-61 of this code), <u>shall to</u> be available for use in the payment of drainage bills; <u>as well as water and sanitary sewer bills; provided, however, the cumulative amount in the W.A.T.E.R. Fund for payment of drainage charges on such date for each billing year shall not exceed \$500,000. Monies accumulated in the W.A.T.E.R. Fund <u>as provided herein shall be administered in accordance with the applicable provisions of Chapters 36 and 47 of this code, but such funds prior to the effective date of this ordinance shall be used exclusively for drainage water and sanitary sewer bills.</u></u>

Secs. 47-845-47-860. Reserved.

DIVISION 4. USE OF FUNDS

Sec. 47-861. Oversight committee.

There shall be created an oversight committee of nine members, five members to be appointed by the mayor, including the committee chair, and four members to be appointed by city council, whose members shall advise the city on drainage project priorities and process. The committee will consist of individuals with significant backgrounds in community development, infrastructure assessments, and other appropriate qualifications. Contractors, engineers or firms participating in any city drainage system project will be ineligible to serve on the committee.

Sec. 47-862. No assumed liability.

Floods from drainage and storm water runoff may occasionally occur which that exceed the capacity of the drainage system maintained and financed with the drainage charges. In addition, surface water stagnation and pollution arising from nonpoint source runoff may occasionally occur which that exceed the capacity of the drainage system maintained and financed with drainage charges. This article ordinance does not imply that properties subject to charges shall always be free from flooding or flood damage, surface water stagnation or nonpoint source pollution or that all flood control and water treatment projects to control the quantity and quality of runoff can be constructed effectively. Nothing whatsoever in this article ordinance should be construed as creating or be deemed to create additional duties on the part of the city or to hold the city liable for any damages incurred in a flood or from adverse water quality due to drainage runoff. Nothing in this article ordinance shall be deemed to waive the city's

Chapter 47 Draft #33 admin amdmts Redline WFcorr 3 exem FF on Fund 03-28-11 (2)

immunities under state law or to reduce the need or necessity for flood insurance by property owners within or without the city."

Section 3. That, if any provision, section, subsection, sentence, clause, or phrase of this Ordinance, or the application of same to any person or set of circumstances, is for any reason held to be unconstitutional, void or invalid, the validity of the remaining portions of this Ordinance or their application to other persons or sets of circumstances shall not be affected thereby, it being the intent of the City Council in adopting this Ordinance that no portion hereof or provision or regulation contained herein shall become inoperative or fail by reason of any unconstitutionality, voidness or invalidity of any other portion hereof, and all provisions of this Ordinance are declared to be severable for that purpose.

Section 4. That there exists a public emergency requiring that this Ordinance be passed finally on the date of its introduction as requested in writing by the Mayor; therefore, this Ordinance shall be passed finally on such date and shall take effect immediately upon its passage and approval by the Mayor; however, in the event that the Mayor fails to sign this Ordinance within five days after its passage and adoption, it shall take effect in accordance with Article VI, Section 6, Houston City Charter.

PASSED AND ADOPTED this	day of, 2011	1
APPROVED this day of	, 2011.	

Chapter 47 Draft #33 admin amdmts Redline WFcorr 3 exem FF on Fund 03-28-11 (2)

Mayor of the City of Houston

	le VI, Section 6, Houston City Charte	er, the effective date of the
	City Secretary	
Prepared by Legal Dept		
LWS:asw 03/21/2011	Senior Assistant City Attorney	
Requested by Daniel W. Kru L.D. File No.	eger, P.E., Director, Department of Public V	Vorks & Engineering

creating a City of Houston Pay-As-You-G pursuant to Subchapter C, Chapter 552 dedicated to the maintenance and improv By motion City Council must adopt rate implementation of a Municipal Drainage U In accordance with Texas Local Government conduct an additional one on March 23, charges for the Municipal Drainage Utility Attachment: Proposed Drainage Charge S Approval is recommended.	o Drainage and Street Fund. Tof the Texas Local Governmen ement of the city's drainage infraces to establish and levy a schtility System. ent Code 552.045, the City has c 2011, for public input regarding System.	t Code, cr istructure to edule of co onducted a rates to e	nt the Charter eate a Munici o meet the city frainage chard n public hearin stablish and I	Amendment pal Drainage 's current an ges for prop g on March 9 evy a sched	, the City must, e Utility System d future needs. erty subject to
creating a City of Houston Pay-As-You-G pursuant to Subchapter C, Chapter 552 dedicated to the maintenance and improv By motion City Council must adopt rate implementation of a Municipal Drainage U In accordance with Texas Local Government conduct an additional one on March 23, charges for the Municipal Drainage Utility Attachment: Proposed Drainage Charge St.	o Drainage and Street Fund. Tof the Texas Local Governmen ement of the city's drainage infraces to establish and levy a schtility System. ent Code 552.045, the City has c 2011, for public input regarding System.	t Code, cr structure to edule of co	nt the Charter eate a Munici o meet the city Irainage charg n public hearin	Amendment pal Drainage 's current an ges for prop	, the City must, e Utility System d future needs. erty subject to
creating a City of Houston Pay-As-You-G pursuant to Subchapter C, Chapter 552 dedicated to the maintenance and improv By motion City Council must adopt rate implementation of a Municipal Drainage U In accordance with Texas Local Government conduct an additional one on March 23, charges for the Municipal Drainage Utility Attachment: Proposed Drainage Charge St.	o Drainage and Street Fund. Tof the Texas Local Governmen ement of the city's drainage infraces to establish and levy a schtility System. ent Code 552.045, the City has c 2011, for public input regarding System.	t Code, cr structure to edule of co	nt the Charter eate a Munici o meet the city Irainage charg n public hearin	Amendment pal Drainage 's current an ges for prop	, the City must, e Utility System d future needs. erty subject to
creating a City of Houston Pay-As-You-G pursuant to Subchapter C, Chapter 552 dedicated to the maintenance and improv By motion City Council must adopt rate implementation of a Municipal Drainage U In accordance with Texas Local Government conduct an additional one on March 23, charges for the Municipal Drainage Utility Attachment: Proposed Drainage Charge St.	o Drainage and Street Fund. Tof the Texas Local Governmen ement of the city's drainage infraces to establish and levy a schtility System. ent Code 552.045, the City has c 2011, for public input regarding System.	t Code, cr structure to edule of co	nt the Charter eate a Munici o meet the city Irainage charg n public hearin	Amendment pal Drainage 's current an ges for prop	, the City must, e Utility System d future needs. erty subject to
creating a City of Houston Pay-As-You-G pursuant to Subchapter C, Chapter 552 dedicated to the maintenance and improv By motion City Council must adopt rate implementation of a Municipal Drainage U In accordance with Texas Local Government conduct an additional one on March 23, charges for the Municipal Drainage Utility	o Drainage and Street Fund. Tof the Texas Local Governmen ement of the city's drainage infraces to establish and levy a schtility System. ent Code 552.045, the City has c 2011, for public input regarding System.	t Code, cr structure to edule of co	nt the Charter eate a Munici o meet the city Irainage charg n public hearin	Amendment pal Drainage 's current an ges for prop	, the City must, e Utility System d future needs. erty subject to
creating a City of Houston Pay-As-You-G pursuant to Subchapter C, Chapter 552 dedicated to the maintenance and improv By motion City Council must adopt rate implementation of a Municipal Drainage U In accordance with Texas Local Government conduct an additional one on March 23, charges for the Municipal Drainage Utility	o Drainage and Street Fund. Tof the Texas Local Governmen ement of the city's drainage infraces to establish and levy a schtility System. ent Code 552.045, the City has c 2011, for public input regarding System.	t Code, cr structure to edule of co	nt the Charter eate a Munici o meet the city Irainage charg n public hearin	Amendment pal Drainage 's current an ges for prop	, the City must, e Utility System d future needs. erty subject to
creating a City of Houston Pay-As-You-G pursuant to Subchapter C, Chapter 552 dedicated to the maintenance and improv By motion City Council must adopt rate implementation of a Municipal Drainage U In accordance with Texas Local Government of a match 23,	o Drainage and Street Fund. Tof the Texas Local Governmen ement of the city's drainage infraces to establish and levy a schtility System. ent Code 552.045, the City has carried the code 2011, for public input regarding	t Code, cr structure to edule of co	nt the Charter eate a Munici o meet the city Irainage charg n public hearin	Amendment pal Drainage 's current an ges for prop	, the City must, the Utility System d future needs. erty subject to
creating a City of Houston Pay-As-You-G pursuant to Subchapter C, Chapter 552 dedicated to the maintenance and improv By motion City Council must adopt rate	o Drainage and Street Fund. T of the Texas Local Governmen ement of the city's drainage infra es to establish and levy a sch	t Code, cr structure to	nt the Charter eate a Munici o meet the city	Amendment pal Drainage 's current ar	, the City must, Utility System d future needs.
creating a City of Houston Pay-As-You-G pursuant to Subchapter C, Chapter 552 dedicated to the maintenance and improv By motion City Council must adopt rate	o Drainage and Street Fund. T of the Texas Local Governmen ement of the city's drainage infra es to establish and levy a sch	t Code, cr structure to	nt the Charter eate a Munici o meet the city	Amendment pal Drainage 's current ar	, the City must, Utility System d future needs.
On November 2, 2010 the Houston voter	es approved Proposition 1. This		tive approved	a City Char	
SPECIFIC EXPLANATION:					
[] Enterprise Fund	eral Fund [] Grant Fun	d []O	ther (Specif	у)	
Amount of Funding: Not A	Applicable			Finance E	Budget: NA
Approve rates to establish and levy a sche	edule of drainage charges. 				
RECOMMENDATION: (Summary)					
	895-2500	o o u i i o i			
For additional information contact: Andy Icken 832-3	393-1064	Date and	d identificati	on of prior	authorizing
Daniel W. Krueger, P.E. Director					
DIRECTOR'S SIGNATURE:	lwk_	Council All	District Affe	cted:	
Department of Public Works and Enginee		Originat	on Date.	MAR 8	0 2011
	f origin):	Originat	ion Date:	Agenda [)ate
FROM (Department or other point o	1 47 of the odde of ordinarioes				Item#
	nplementation of a Municipal Dra		Category #	Page 1 of	Agenda

ATTACHMENT

City of Houston <u>Schedule of Proposed Rates</u> Annual Rate per Square Foot of Impervious Surface

Proposed Rate	
(per sq ft of impervious surface per year)	
Residential curb & gutter, non residential	3.20¢
Residential open ditch	2.60¢



MOTION NO. 2011

MOTION by Council Member Gonzalez that the recommendation of the Director of the General Services Department of Public Works and Engineering, for approval of final contract amount and acceptance of work on contract with Studio Red Architects, LP., for Miller Outdoor Theatre Sound System Replacement, WBS No. D-000125-0005-4, be adopted, and the final contract amount of \$1,364,500.00 is hereby approved by the City Council and the work be accepted and final payment is hereby authorized.

Seconded by Council Member Noriega

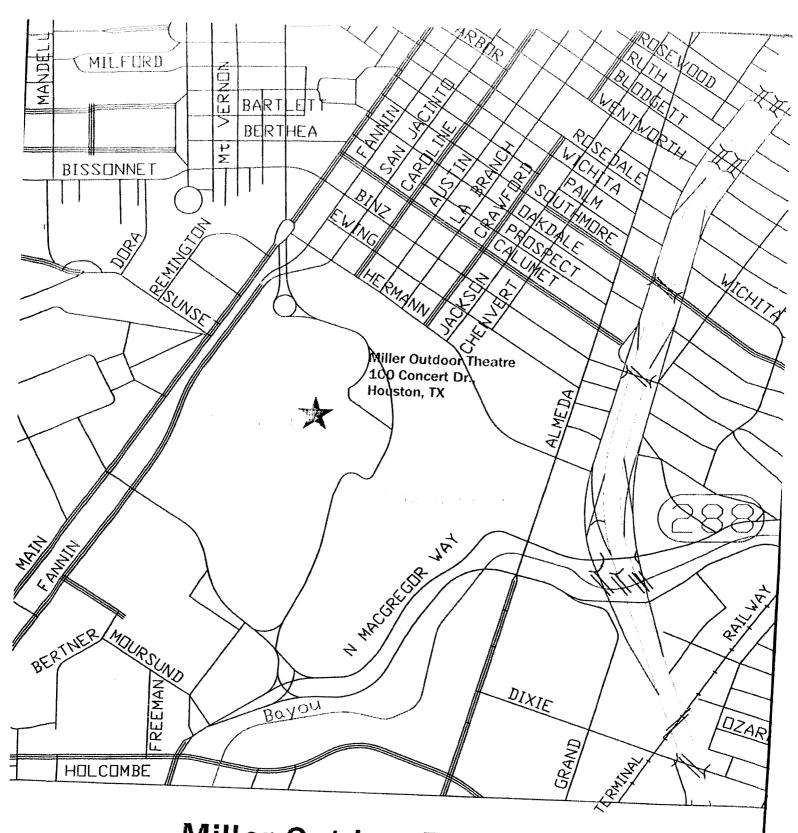
Council Member Sullivan absent

On 3/23/11 the above motion was tagged by Council Member Jones.

10: Wayor via City Secretary REQUEST FOR (COUNCIL ACTION				
SUBJECT: Accept Work Studio Red Architects, LP		Page	Agenda tem		
Miller Outdoor Theatre Sound System Repl WBS No. D-000125-0005-4	acement	1 of 1	336		
FROM (Department or other point of origin): General Services Department	Origination	Date	Agenda Date		
DIRECTOR'S SIGNATURE: Scott Minnix	Council Dist	trict affected:	mAR 3 0 2011		
For additional information contact:	Date and ide	entification of p	rior authorizing		
Jacquelyn L. Nisby Phone: 832-39	3-8023 Council acti	on: 0. 2009-1075; Da	•		
RECOMMENDATION: Pass a motion approving the finauthorize final payment.	al contract amount of \$1,	364,500.00, acc	ept the work, and		
Amount and Source of Funding: No Additional Fundi	ng Required	Finance Bud	get:		
Previous Funding: \$1,500,000.00—General Improvement Consolidated Co	onstruction Fund (4509)				
SPECIFIC EXPLANATION: On November 4, 2009, City Council awarded a Design/Build contract to Studio Red Architects, LP to provide design and construction services for replacement of the sound system at the Miller Outdoor Theatre for the Convention and Entertainment Facilities Department. The General Services Department (GSD) and Studio Red Architects agreed to a Guaranteed Maximum Price (GMP) for construction services in the amount of \$1,287,500.00. GSD recommends that City Council approve the final contract amount of \$1,364,500.00 or 5.98% over the original GMP, accept the work and authorize final payment to Studio Red Architects, LP.					
PROJECT LOCATION: 6000 Hermann Park Drive (form	nerly 100 Concert Drive)	(533A)			
PROJECT DESCRIPTION: The project designed and Theatre, which included replacement of the sound conscimicrophone systems, monitor system, computer systems new speakers and safety lights from the existing structure.	les, speaker systems for , electrical components, a	the covered and	hill seating areas		
CONTRACT COMPLETION AND COST: The contractor 61 days. The final cost of the project including Change Coriginal GMP.	completed the project wit Orders is \$1,364,500.00,	thin the original c an increase of \$7	ontract duration of 7,000.00 over the		
PREVIOUS CHANGE ORDER: Change Order 1 replaced new 24 channel wireless microphone system that include	I an existing deteriorated ss 24 handheld transmitte	wireless microph ers and 24 micro	one system with a phones.		
M/WBE PARTICIPATION: The contract contained a 10% M/WBE goal during the design phase and a 2% MBE goal and 3% SBE goal during the construction phase. According to the Affirmative Action and Contract Compliance Division, the contractor achieved 13.33% M/WBE participation, 3.73% MBE participation and 3.34% SBE participation and was assigned a satisfactory rating.					
SM:JLN:RAV:JJR:ps c: Marta Crinejo, Jacquelyn L. Nisby, Mario Ariza, Morris Scot Martha Leyva, Gabriel Mussio, File	t, Deyanira Rodriguez, Don	ald Black, Kim Ngu	ıyen,		
REQUIRED AUT	HORIZATION	CUIC ID	# 25CONS172		
General Services Department:	Convention and Enter				
	Dawn U	llhi			
- man of	· -	B	, .		

Richard A. Vella Chief of Design & Construction Division

Dawn R. Ullrich Director



Miller Outdoor Theatre 100 Concert Dr. Houston, TX

TO: Mayor via City Secretary

REQUEST FOR COUNCIL ACTION

SUBJECT: Ordinance amending Ordinance No. 2004-1003 relating to employment conditions, compensation and benefits of classified police officers and ratifying the Meet and Confer Agreement with the Houston Police Officers' Union.						
FROM (Department or other)	point of origin):	Origination Date	Agenda Date MAR 3 0 2011			
Houston Police I	Department	March 15, 2011	March 23, 2011			
DIRECTOR'S SKENATURE:		Council Distric	t affected:			
Charles McClelland, Chief of Police			All			
VFor additional information cor	Natalie DeLuca	Date and identific authorizing Coun Ord. #2004-1003				
RECOMMENDATION: (Summary) Approve an ordinance amending Ordin conditions, compensation and bene Agreement with the Houston Police	fits of classified police officers a					
Amount and Source of Funding	ng:					
SPECIFIC EXPLANATION:						
The City of Houston and Houston Po and confer process to extend police March 9, 2011, through March 12, 2	e officers' labor agreement until					
The new agreement replaces 2001 Meet and Confer Agreement and its amendments, due to expire June 30, 2011. The new agreement covers fiscal years 2011 through 2015. and calls for 0% base pay increases across the board in the first two years of the agreement, followed by across-the-board increases of 3% in FY 2013, 3% in FY 2014, and 4% in FY 2015. The agreement will expire on June 30, 2015. The new agreement also creates patrol incentive pay for certain officers engaged in certain patrol functions.						
The new agreement provides for a physical agility test and requires that officers sworn after the date of ratification must pass the test in order to accrue personal fitness & training hours. Officers sworn after July 2013, shall accrue a limited number personal fitness & training hours upon passage of the physical agility test.						
The new plan also provides for selection of a new roster of independent hearing examiners after ratification of the agreement and creates limitations on the terms of service for examiners.						
	REQUIRED AUTHORIZATION	V				
Other Authorization:						

TO: Mayor via City Sametan	REQUEST FOR COU	NCIL ACTION		
TO: Mayor via City Secretary				RCA# 8887
Subject: Approve an Ordinan	ce Awarding a Contract to the	Best	Category #	Page 1 of 2 Agenda Iten
Respondent for Multi-Function	on Office Machines for Various	3	4	
Departments				1 2 4 1 1
S30-T23683				139 194
FROM (Department or other po	int of origin):	Origination I) Date	Agenda Date
Calvin D. Wells		1		MAR 3 0 2011
City Purchasing Agent		January :	25. 2011	MALE TOTAL
Administration & Regulatory	Affairs Department	,	, 	\$443.00 / 500
DIRECTOR'S SIGNATURE	. /	Council Distr	ict(s) affected	
folkrein &	1/000	All	ici(s) affected	•
For additional information conta	ct:		ntification of	prior authorizing
Douglas Moore	Phone: (832) 393-8724	Council Action		prior authorizing
Ray DuRousseau	Phone: (832) 393-8726			
RECOMMENDATION: (Summ	ary)			
Approve an ordinance award	ing a contract to Xerox Corpor	ation in an am	ount not to	exceed \$12,000,000,00
for multi-function office mach	ines for various departments.	anon in an an	ount not to t	εχεεεα ψ12,000,000.00
	and the various doparaments.			
		***************************************		Finance Budget
Maximum Contract Amount:	\$12,000,000.00			
\$12,000,000.00 - Central Sei	vice Revolving Fund (1002)			
Checiero eval Anamor				
SPECIFIC EXPLANATION:				-
The City Purchasing Agent	recommends that City Cour	icil approve a	n ordinance	awarding a three-year

The City Purchasing Agent recommends that City Council approve an ordinance awarding a three-year contract, with two one-year options to Xerox Corporation in an amount not to exceed \$12,000,000.00 for multi-function office machines for various departments. The City Purchasing Agent or designee may terminate this contract at any time upon 30-days written notice to the contractor.

The scope of services requires the contractor to provide all personnel, management, supervision, labor, and equipment necessary to manage and support 756 multi-function office machines for various departments. The contractor shall also be required to provide toner, maintenance and repair services for black-and-white and color machines. The estimated annual cost for rental and cost per impression will be 25% less than the City currently spends. The new contract will include:

- No minimum copier impression volume commitment
- Black-and-white copy per impression cost is reduced from .007 to .0065
- Color-copy per impression cost is reduced from .098 cents to .0609 cents
- The entire fleet will be replaced with new equipment
- Complete flexibility of equipment upgrade/downgrade/return with no financial penalty
- A 7.5% reduction in equipment charges for contract years four and five

The Request for Proposal (RFP) was advertised in accordance with the requirements of the State of Texas bid laws. One hundred ten prospective proposers downloaded the solicitation document from SPD's ebidding website and as a result, proposals were received from Canon Business Solutions, Inc., Konica Minolta Business Solutions USA Inc., Marimon Business Systems, Inc., Oce North America, OfficeMax Inc., Ricoh Americas Corporation, and Xerox Corporation. The evaluation committee was comprised of five expert staff from the Public Works & Engineering, Administration & Regulatory Affairs, Houston Airport System, and Information Technology Departments. The proposals were evaluated based upon the following criteria:

	REQUIRED AUTHORIZA	TION	
Finance Department:	Other Authorization:	Other Authorization:	
		Sant Authorization.	

	Date:	Subject: Approve an Ordinance Awarding a Contract to the Best	Originator's	Page 2 of 2
	1/25/2011	Respondent for Multi-Function Office Machines for Various	Initials	
		Departments	RM	
0000000		S30-T23683		

- Conformance to the RFP
- Expertise, Experience, and Qualifications
- · Conformance to the RFP
- Price
- Financial Strength
- M/WBE Participation

Xerox Corporation received the highest overall score by the Evaluation Committee.

M/WBE Subcontracting:

This RFP was issued as a goal-oriented contract with an 11% M/WBE participation level. Xerox Corporation has designated the below-named companies as its certified M/WBE subcontractors:

NAME	TYPE OF WORK	DOLLAR AMOUNT	Percentage
Enterprise Advisory Services, Inc., dba EASI Document Integration	Systems Analyst	\$ 600,000.00	5%
Office Evolutions, Inc.	Management Network and Software	\$ 720,000.00	6%
TOTAL:		\$1,320,000.00	11%

The Affirmative Action Division will monitor this contract.

Pay or Play Program:

The proposed contract requires compliance with the City's "Pay or Play" ordinance regarding health benefits for employees of City contractors. In this case, the contractor provides health benefits to eligible employees in compliance with City policy.

Buyer: Richard Morris

ESTIMATED SPENDING AUTHORITY

	DEPARTMENT	FY 2011	OUT YEARS	TOTAL		
	Various	\$1,200,000.00	\$10,800,000.00	\$12,000,000.00		

Company	Total Points
Xerox Corporation	467
Ricoh Americas Corporation	426
Canon Business Solutions	409
Konica Minolta Business Solutions USA Inc.	407
Office Max, Inc.	374
Oce North America	364
Marimon Business Systems, Inc.	236

TO: Mayor via City S	ecretary REQUEST	FOR COUNCIL ACTION		
SUBJECT: Contract Awa	rd for Safe Sidewalk Project, W.	B.S. No. N-00610A-00K2-4.	Page 1 of <u>2</u>	Agenda Item #
FROM: (Department or o	ther point of origin):	Origination Date:	Agenda	Date:
Department of Public W	orks and Engineering		MA	2
DIRECTOR'S SIGNATUR	1	Council District affected: B, C, H		MAR 3 0 2011
	n contact: Walk 24/11 PM Phone: (832) 395-2326	Date and identification of p Council action:	rior autho	prizing
RECOMMENDATION: (S	ımmary)			
Accept low bid, award co	enstruction Contract and approp	riate funds.		
Amount and Source of Fe Consolidated Construction	unding: Total of \$2,312,400.00 ton Fund No. 4506.		et and Br	
DESCRIPTION/SCOPE: TO Contract duration for this LOCATION: This project BIDS: Bids were received Bidder 1. Resicom, Inc. 2. CAAN Construction 3. Spring Equipment 4. Total Contracting 5. DCE Construction	t Co., Inc. Limited I, Inc.	uction of sidewalk improvements is project was designed by Nedu , C and H. The project is located	i Engineei I in variou 0 0 0 2	ring Services, Inc.
REQUIRED AUTHORIZATI	ON .		C	UIC#20SIK34 A
Finance Department	Other Authorization:	Other Authorization:		
		May	and the second s	
		Daniel R. Menendez, P. Engineering and Constr	•	-

					Complete the Control of the Control	TOTAL CONTRACTOR OF THE PARTY O	AND CONTRACTOR OF THE PROPERTY	The state of the s
Date	Subject:	Contract Award	for	Safe	Sidewalk	Project,	9	Page
		W.B.S. No. N-006	IUA-U	UK2-4.			Initials ∿⊾	2 of <u>2</u>

<u>AWARD:</u> It is recommended that this construction Contract be awarded to Resicom, Inc. with a low bid of \$1,966,391.60.

PROJECT COST: The total cost of this project is \$2,312,400.00 to be appropriated as follows:

•	Bid Amount	\$ 1,966,391.60
•	Contingencies	\$ 98,319.58
•	Engineering and Testing Services	\$ 110,000.00
•	CIP Cost Recovery	\$ 137,688.82

Engineering and Testing Services will be provided by Kenall, Inc. under a previously approved contract.

<u>PAY OR PLAY PROGRAM</u>: The proposed contract requires compliance with the City's 'Pay or Play' ordinance regarding health benefits for employees of City contractors. In this case, the contractor has elected to pay into the Contractor Responsibility Fund in compliance with City policy.

M/WBE PARTICIPATION: The low bidder has submitted the following proposed program to satisfy the 4% M/WBE goal and 9% SBE goal for this project.

MBE - Name of Firms	Work Description	<u>Amount</u>	% of Contract
1. Po & Go Concrete Work	Concrete Construction Work	\$78,655.00	4.0%
SBE - Name of Firms	Work Description	Amount	% of Contract
Aztec Remodeling and Landscaping Company	Landscaping Services	\$176,975.00	9.0%

All known right-of-way, easements and/or right-of-entry required for the project have been acquired.

DWK:DRM:RK:MS:SK:as

Z'\design\ANP-DIM\Sidewalks\N-00610A-00K2-4\1.0 Design Contract1.2 RCA\Construction RCA.doc ec: File No. N-00610A-00K2-3 (1.2 RCA)

SAFE SCHOOL SIDEWALK PROGRAM WBS NO. N-00610A-00K2-4

-			C	0	O	C	C		0	0	Œ.		0		ומ		Œ	σ	District
- AING	Darkor Idde	West Blace	l Indepwood	Bice South	McKnight Street	Landsdowne	Bellfort, W.	rollileadow	Composition of the control of the co	Airport West	Wileyvale	Meadowfern	IVIeadow	Lucenie	Cay	. lav	Blue River	Antoine	Location
Larry to reach	at Gessner (8899)	o. waii to worningside	S Mainty to Jason Street	Brook Valley to Loop Ot	5510	Cheena to Braecheather	Beltway 8 to Stanwood -south side	Haviland to Fondren	r reaviess way to brookvalley		Baton Rouge to Shreveport	Northborough to IH 45	IH 10 to Gillespie	Mohawk to Little York (10800 Block)	Dariell to Homestead (Houston Gardens Elementary)		12215	De Soto to Holly View	Limits
414X,Y	570-В	532L	531Q	571-A	531-S	309D, 370-A	580D 570 A	570H	570G	454-Q	45.4.0	379-1	494.1	415-S	455N, 454R	415E,J		411 V	KeyMan

SUBJECT: Award Construction Contract The Gonzalez Group, L.P. Page: Agenda Lake Houston Park - Phase One 1 of 2 WBS No. F-000695-0005-4 FROM (Department or other point of origin): General Services Department **Origination Date** Agenda Date 3-16-11 MAR 2 3 2011 **DIRECTOR'S SIGNATURE:** Council District(s) affected: MAR 3 0 2011 Scott Minnix Scott Minn ETJ For additional information contact: Date and identification of prior authorizing Jacquelyn L. Nisby Phone: 832-393-8023 Council action: RECOMMENDATION: Award construction contract and appropriate funds for the project. Amount and Source of Funding: Finance Budget: \$1,984,500.00 Woodlands Regional Participation Fund (2425) SPECIFIC EXPLANATION: The General Services Department (GSD) recommends that City Council award a construction contract to The Gonzalez Group, L.P. on the proposal amount of \$1,798,898.00 to provide construction services for Lake Houston Park - Phase One, for the Parks and Recreation Department. The Lake Houston Park Master Plan identified several phases of development for the park. Future phases will be developed as funds become available and include bridge construction, a new visitors' center, canoe launch improvements, recreational vehicle pad sites, additional cabins, camping sites, site utilities, restroom and shower facilities, a large picnic pavilion and additional hiking trails. PROJECT LOCATION: 25800 FM 1485 (257Q) PROJECT DESCRIPTION: This project consists of a new entry development, four new cabin sites and associated utilities. The new entry is accessible from FM 1485 and includes a new park guardhouse and concrete entry drive with culvert crossings. Access gates, an exit gate and fencing are included to provide vehicular control. Additionally, a crushed concrete parking area is being provided for visitors with an accessible sidewalk connecting to the guardhouse. Site utilities include new water, electrical and sanitary sewer systems which will serve the guardhouse, cabins and limited future development. The four new cabins will be installed on the eastside of the new lake. Cabins will have metal roof and will be built out of sawn logs. Crushed concrete driveways and sidewalks will be provided for each cabin connecting the new road system. The contract duration for this project is 270 days. SWA Group is the design consultant and GSD is the construction manager for this project. PROPOSALS: The Gonzalez Group, L.P. was selected through a two-step process. The project was advertised in accordance with the requirements of Chapter 271 - Subchapter H of the Texas Local Government Code and contained selection criteria that ranked the respondents on park site and building construction experience, references, contractor representatives, subcontractors and suppliers, safety, and claim history. Eight firms responded. A selection committee comprised of GSD project management ranked the respondents. Šix of the eight firms received sufficient points and were requested to submit proposals. All six firms submitted proposals. The Gonzalez Group, L.P. submitted the lowest proposal. REQUIRED AUTHORIZATION CUIC ID # 25PARK144 General Services Department: Parks and Recreation, Department: Se Turne Richard A. Vella Joe Turner Chief of Design & Construction Division Director

REQUEST FOR COUNCIL ACTION

TO: Mayor via City Secretary

3/2 Ymasenda

WBS No. F-000695-0005-4 CP	Date	SUBJECT: Award Construction Contract The Gonzalez Group, L.P. Lake Houston Park – Phase One WBS No. F-000695-0005-4	Originator's Initials	Page 2 of 2
----------------------------	------	---	--------------------------	----------------

PROPOSAL CONT.: The following six proposals were received on December 2, 2010:

	<u>Proposer</u>	<u>Price</u>
1	The Gonzalez Group, L.P.	\$1,798,898.00
2	Resicom Inc.	\$1,943,500.00
3	Times Construction, Inc.	\$2,015,500.00
4	Millis Development & Construction, Inc.	\$2,043,970.85
5	Carrera Construction, Inc.	\$2,052,000.00
6	Jerdon Enterprise, L.P.	\$2,494,599.00

AWARD: It is recommended that City Council award the construction contract to The Gonzalez Group, L.P. and appropriate funds for the project, including an additional appropriation of \$64,176.38 for engineering and materials testing services under the existing contract with Kenall, Inc.

FUNDING SUMMARY:

\$ 1,798,898.00	Construction Contract Services
\$ 89,944.90	5% Contingency
\$ 1,888,842.90	Total Contract Services
\$ 31,480.72	Civic Art (1.75%)
\$64,176.38	Engineering and Materials Testing
\$ 1,984,500.00	Total Funding

PAY OR PLAY PROGRAM: The proposed contract requires compliance with the City's 'Pay or Play' Ordinance regarding health benefits for employees of City contractors. In this case, the contractor has elected to play and pay into the Contractor Responsibility Fund in compliance with City policy.

CONSTRUCTION GOALS: A 7% MBE goal and 5% SBE goal have been established for this contract. The contractor has submitted the following certified firms to achieve the goals:

FIRM (MBE) Chavez Service Companies, Inc. Environmental Allies, G.P., Inc. Montemayor Management, Inc.	SCOPE Concrete SWPPP Rough Carpentry	TOTAL	### AMOUNT \$ 47,000.00 \$ 7,500.00 \$ 75,000.00 \$ 129,500.00	% of CONTRACT 2.61% 0.42% 4.17% 7.20%
		TOTAL	\$129,500.00	7.20%

FIRM (SBE)	SCOPE	<u>AMOUNT</u>	% of CONTRACT
Burts Construction, Inc.	Earthwork	\$ 112,350.00	6.25%

SM:JLN:RAV:LJ:CP:cfp

c: Marta Crinejo, Jacquelyn L. Nisby, Mark Ross, Calvin Curtis, Morris Scott, Chris Gonzales, Martha Leyva, File 712



MOTION NO. 2011

WRITTEN Motion by Council Member Gonzalez that the proposed Ordinance appropriating \$2,766,738.74 out of the Equipment Acquisition Consolidated Fund for the purchase of Automobiles, Vans, Utility Vehicles and Light-Duty Trucks be amended, as follows:

I motion to amend item 52 on the agenda to reduce the appropriation from \$2,766,738.74 to \$1,637,205.11.

Council Member Clutterbuck absent

On 3/23/11 the above motion was tagged by Council Member Adams.



MOTION NO. 2011

WRITTEN Motion by Council Member Gonzalez to amend the recommendation to issue purchase orders for the purchase of Automobiles, Vans, Utility Vehicles and Light-Duty Trucks, as follows:

I motion to amend item 52a on the agenda to reduce the authority for purchase orders to certain vendors as follows:

Philpott Motors Ltd., d/b/a Philpott Ford	\$2,413,764.00
Ron Carter Automotive	\$560,293.00
Caldwell Automotive Partners,	·
LLC. d/b/a Caldwell Country Chevrolet	\$258,902.00
Johnson Whitesboro Ford, d/b/a Holiday Ford	\$385,922.10
Fred Haas Toyota Country	\$164,137.00

Council Member Clutterbuck absent

R

TIO M. C. C.	REQUEST FOR COUN	CIL ACTION			
TO: Mayor via City Secretary					# 8899
Subject: Formal Bids Received for A	utomobiles, Vans, Utility	Vehicles,	Category #	Page 1 of 2	Agenda Item
and Light-Duty Trucks for Various I S34-N23753	Departments		1 & 4		~~^
334-1123733	138478	CIK	7-57	1/4/1	411
	1000 00		COM		
FROM (Department or other point of or	rigin):	Origination I	Date	Agenda Date	0 9 0 00
Calvin D. Wells				Sacr	10 N ZOW
City Purchasing Agent		March 0	2, 2011	####	2011
Administration & Regulatory Affairs	Department				
DIRECTOR'S SIGNATURE			ict(s) affected		
For additional information contact:	el .	All			
	(820) 200 8706	Date and Ider	ntification of p	rior authorizi	ng
	hone: (832) 393-8726 hone:	Council Actio	n:		
RECOMMENDATION: (Summary)	none:				
Approve an ordinance authorizing the	as appropriation of the 70	0.700.74 - 1			
Approve an ordinance authorizing the Consolidated Fund (Fund 1800) and	d appropriation of \$2,76	6,738.74 out	of the Equip	ment Acquis	ition
Consolidated Fund (Fund 1800) and \$5,736,017,83 for automobiles, yan	approve various awards	s as snown p	elow in the t	otal amount	of
\$5,736,017.83 for automobiles, van	s, utility verlicies, and ligi	it-duty trucks	for various	departments.	•
Award Amount - \$5,736,017.83	1 SAR R	Andu	V)	COR	
NOIL	. 966 U	110100		Finance Budg	of
Award Amount - \$5,736,017.83	THOM G + 91	9-40	R	Timanee Dudg	Ž.
	VICAL I.			116	
Total Funding: \$5,736,017.83	12-016	A dy	3-9-	11/	
See Attachment No. 1 for Source of	Funding 79	'''	•		
			/		
SPECIFIC EXPLANATION:					
The City Purchasing Agent recomm	ends that City Council ap	prove an ord	linance auth	orizing the a	opropriation
O φ2,700,730.74 Out Of the Equip	ment Acquisition Conso	lidated Fund	(Fund 180)	O) and annro	ova various
awarus as shown below in the total	amount of \$5,736,017.8	3 for automol	oiles vans i	itility vehicles	and light.
duty trucks for various departments	and that authorization be	e aiven to issu	le nurchase	orders The	ea vahialaa
will be used citywide by department	personnel to conduct Cit	v business ai	nd provide s	arvices to the	citizone of
Houston. The vehicles being purch	ased with funding from t	he Equipmen	t Acquisition	Consolidate	d Fund are
included in the adopted Equipment	Acquisition Plan.		·		
This project was a least of					
This project was advertised in acc	ordance with the require	ements of the	State of T	exas bid lav	vs. Fifteen
hipspective piddets downloaded the	solicitation from SPD's	e-bidding wel	bsite and ele	even bids we	re received
as itemized in Attachment No. 2, Aw	ard Summary.				
Philpott Motors 1 td - 4/5/2 District	All Panels According to the				
Philpott Motors, Ltd., d/b/a Philpo 29, 32, and 34 in the amount of \$3,0	u rora: Award on its lov	v bid for Item	Nos. 2, 8, 1	0, 11, 13, 1 5	-22, 25, 27,
25, 52, and 54 in the amount of \$3,0	00,220.00.				
Bon Carter Automotive: Award on	ite low hid for Itam No-	7 and 0 lest		^	
Ron Carter Automotive: Award on	ito iow did for item inos.	7 and 9 in the	amount of	\$671,943.00	•
Caldwell Automotive Partners 11	C d/h/a Caldwall Care	ntm. Ob	1-4- A ·		
Caldwell Automotive Partners, LI Nos. 3, 4, and 30 in the amount of \$	<u>-0, u/b/a Caluwell Cou</u> 627 321 00	itty Chevro	iet: Award	on its low b	old for Item
Trock of the arround of the	027,321.00.				
Tommie Vaughn Motors, Inc.: A	ward on its low hid for H	om Nos E (2 44 04		
\$466,896.00.	ward on its low bid for it	em 1408. 5, t	o, 14, 31, ai	na 38 in the	amount of
, p : 50,5000.					
Johnson Whitesboro Ford, d/b/a F	Ioliday Ford: Award on	its low hid for	ttom Noa 1	0 00 00 00	07:-
the amount of \$492,866.83.	Tonday I Old. Awald Ull	ito iow biu ioi	nem Nos. 1	<i>∠</i> , <i>∠</i> 8, 33, 36	, and 37 in
, , , , , , , , , , , , , , , , , , , ,					
	REQUIRED AUTHORI	ZATION			
Finance Department:	Other Authorization:	·····	Other Authoriz	vation:	
			- area a radio 112	anon.	

1				
	Date:	Subject: Formal Bids Received for Automobiles, Vans, Utility	Originator's	Page 2 of 2
	3/2/2011	Vehicles, and Light-Duty Trucks for Various Departments	Initials	1 age 2 01 2
		S34-N23753	LB	

Fred Haas Toyota Country: Award on its low bid for Item No. 1 in the amount of \$409,136.00.

<u>Caldwell Automotive Partners, LLC, d/b/a Caldwell Country Ford:</u> Award on its low bid for Item Nos. 23 and 26 in the amount of \$61,635.00.

Item Nos. 24 and 35 will not be awarded.

These automobiles, vans, utility vehicles, and light-duty trucks will come with a full three-year/36,000-mile bumper-to-bumper warranty, and the truck bodies will come with a full one-year warranty. The life expectancy of these vehicles is seven years or 100,000 miles. For vehicle usage and replacement details, see Attachment No. 3, Equipment Usage Summary. The vehicles that will be replaced have reached their life expectancy and will be sent to auction for disposition. The vehicles that will be purchased meet the EPA's current emission standards for low emission vehicles.

M/WBE Subcontracting:

Because these vehicles are manufactured with factory-installed options and are shipped directly to their authorized dealers, the only M/WBE potential for these vehicles is the purchase and installation of vehicle non-factory options. This bid was advertised with a 5% M/WBE goal for the purchase and installation of non-factory equipment options for all items with the exception of Bid Item Nos. 1-5, 7, 11-13, and 17, which did not require any non-factory equipment options. To the extent possible, the suppliers listed below have agreed to subcontract the purchase and installation of non-factory equipment options.

Recommended Supplier	Bid Items with M/WBE Goal	M/WBE Supplier	M/WBE Potential Award Amount	M/WBE Participation Amount	Percentage
Philpott Ford	10, 27, 29, 32, 34	General Truck Body	\$2,720,747.00	\$124,551.00	4.6%
Caldwell Chevrolet	30	General Truck Body	\$627,321.00	\$47,180.00	7.5%
Tommie Vaughn Motors	6, 14, 31, 38	General Truck Body	\$401,631.00	\$35,183.00	8.76%
Caldwell Ford	23, 26	General Truck Body	\$61,635.00	\$1,300.00	2%

Buyer: Larry Benka

Attachments: 1. Funding Source Summary

2. Award Summary

3. Equipment Usage Summary

S34-N23753 Funding Source Summary RCA 8899

FUND	FY	FUND DESCRIPTION	FUND AMOUNT
1800	11	Equipment Acquisition Consolidated Fund	\$2,766,738.74
2302	11	Stormwater Fund	\$228,703.00
2304	11	Mobility Response Fund	\$84,750.00
2401	11	Cable Television Fund	\$38,609.00
5030	11	State Energy Conservation Office Fund	\$47,954.10
8012	11	HAS-AIF Capital Outlay Fund	\$498,735.00
8305	11	PWE-Combined Utility System General Purpose Fund	\$2,070,527.99
		Total Funding	\$5,736,017.83