AGENDA - COUNCIL MEETING - WEDNESDAY - MAY 30, 2012 - 9:00 A. M. COUNCIL CHAMBER - SECOND FLOOR - CITY HALL 901 BAGBY - HOUSTON, TEXAS

DESCRIPTIONS OR CAPTIONS OF AGENDA ITEMS WILL BE READ BY THE CITY SECRETARY PRIOR TO COMMENCEMENT

PRAYER AND PLEDGE OF ALLEGIANCE - Council Member Brown

9:00 A. M. - ROLL CALL

ADOPT MINUTES OF PREVIOUS MEETING

<u>9:30 A. M. - PUBLIC SPEAKERS</u> - Pursuant to City Council Rule 8, City Council will hear from members of the public; the names and subject matters of persons who had requested to speak at the time of posting of this Agenda are attached; the names and subject matters of persons who subsequently request to speak may be obtained in the City Secretary's Office

MAYOR'S REPORT

CONSENT AGENDA NUMBERS 1 through 69

MISCELLANEOUS - NUMBERS 1 through 6

- 1. REQUEST from Mayor for confirmation of the appointment of MR. NEAL RACKLEFF as Director of the Housing and Community Development Department
- 2. REQUEST from Mayor for confirmation of the appointment of MS. KATHERINE "KATYE" TIPTON as Director of the Department of Neighborhoods
- 3. REQUEST from Mayor for confirmation of the reappointment of **HONORABLE BARBARA E. HARTLE** as Presiding Judge
- 4. REQUEST from Mayor for confirmation of the reappointment of MR. FRANKLIN D. R. JONES, JR. (HISD Representative) to Position Six of the OLD SPANISH TRAIL/ALMEDA CORRIDORS REDEVELOPMENT AUTHORITY BOARD OF DIRECTORS, for a term to expire May 6, 2014
- 5. REQUEST from Mayor for confirmation of the appointment of MS. CANDICE ALEXANDER to Position Seven of the REINVESTMENT ZONE NUMBER TWENTY, SOUTHWEST HOUSTON REDEVELOPMENT AUTHORITY, for a term to expire December 20, 2013

MISCELLANEOUS - continued

6. RECOMMENDATION from Director Mayor's Office of Business Opportunity for approval of a Leave of Absence without pay for **TIMIKA PRUDHOMME**, Employee #132265, for November 9, 2011 through January 2, 2012

ACCEPT WORK - NUMBERS 7 through 13

- 7. RECOMMENDATION from Director Houston Airport System for approval of final contract amount of \$4,704,955.52 and acceptance of work on contract with BOYER, INC for Storm Water Improvements IAH Fuel Committee Fuel Facility at George Bush Intercontinental Airport/Houston; Project No. 406 1.03% over the original contract amount and less than the original 5% contingency <u>DISTRICT B DAVIS</u>
- 8. RECOMMENDATION from Director Houston Airport System for approval of final contract amount of \$3,637,946.00 and acceptance of work on contract with THE GONZALEZ GROUP, LP for Terminal A North, Gate A3 Expansion at George Bush Intercontinental Airport/Houston; Project No. 641 - 4.57% over the original contract amount and less than the original 5% contingency DISTRICT B - DAVIS
- RECOMMENDATION from Director General Services Department for approval of final contract amount of \$1,226,525.23 and acceptance of work on contract with TIMES CONSTRUCTION, INC for Memorial Park Greenhouse - 6.93% over the original contract amount and under the 7% contingency - <u>DISTRICT C - COHEN</u>
- 10. RECOMMENDATION from Director Department of Public Works & Engineering for approval of final contract amount of \$1,383,833.73 and acceptance of work on contract with TEXAS REEXCAVATION, L.C. for Wastewater Collection System Rehabilitation and Renewal 0.053% under the original contract amount
- 11. RECOMMENDATION from Director Department of Public Works & Engineering for approval of final contract amount of \$867,444.99 and acceptance of work on contract with **MAR-CON SERVICES**, **L.L.C.** for Gulf Bank Paving from Vogel Creek to West Montgomery Road 0.38% over the original contract amount and under 5% contingency amount **DISTRICT A BROWN**
- 12. RECOMMENDATION from Director Department of Public Works & Engineering for approval of final contract amount of \$1,753,221.44 and acceptance of work on contract with **TIKON GROUP**, **INC** for Street and Traffic Enhancement for Near Northside Sidewalk Project 4.05% over the original contract amount and under the 5% contingency amount **DISTRICT H GONZALEZ**
- 13. RECOMMENDATION from Director Department of Public Works & Engineering for approval of final contract amount of \$228,059.10 and acceptance of work on contract with **TEXAS REEXCAVATION**, **L.C.** for Neighborhood Back Lot Wastewater Substitute Service Program-First Montrose Commons 0.77% under the original contract amount **DISTRICT C COHEN**

PROPERTY - NUMBER 14

14. RECOMMENDATION from Director Department of Public Works & Engineering, reviewed and approved by the Joint Referral Committee, on request from Chuck Davis, C. L. Davis & Company, on behalf of 7200 Main Corporation, (Joanne C. Stein, Vice President/Treasurer), for abandonment and sale of a portion of a 10-foot-wide utility easement, in exchange for conveyance to the City of a 10-foot-wide access easement, both within Block 8, Braeswood Addition, Section 1-A Replat, out of the P. W. Rose Survey, A-645, Parcels SY12-055 and AY12-090 - **DISTRICT K - GREEN**

PURCHASING AND TABULATION OF BIDS - NUMBERS 15 through 19

- 15. **HANSEN INFORMATION TECHNOLOGIES** for Purchase of Infor Enterprise Asset Management Software Subscription Services, Mobile Licenses and Mobile Maintenance Support Services from the General Services Administration Schedule 70 contract through the Cooperative Purchasing Program for the Houston Airport System \$328,450.96 Enterprise Fund
- 16. FLEET SAFETY EQUIPMENT, INC (Bid No. 2) for Automotive, Whelen Light Bars Replacement Parts and Repair Services for the Fleet Management Department 3 Years with two one-year options \$4,533,745.50 Fleet Management Fund
- 17. ORDINANCE appropriating \$599,000.00 out of Water & Sewer System Consolidated Construction Fund to remove existing Bar Screen Systems and Furnish and Install new Bar Screen Systems & associated equipment for the Public Works & Engineering Department
- a. **INDUSTRIAL TX CORP.** to Remove Existing Bar Screen Systems and Furnish and Install new Bar Screen Systems and Associated Equipment for Department of Public Works & Engineering
- 18. ORDINANCE appropriating \$912,410.00 out of Water & Sewer System Consolidated Construction Fund for Purchase of Nine Trailer Mounted Generators for Public Works & Engineering Department
- a. **VOLVO CONSTRUCTION EQUIPMENT RENTS, INC** for Trailer-Mounted Generators through the Interlocal Agreement for Cooperative Purchasing with Houston-Galveston Area Council for Department of Public Works & Engineering \$518,112.00 Enterprise Fund \$1,430,522.00
- 19. UNISOURCE WORLDWIDE, INC \$1,947,774.63, OLMSTED-KIRK PAPER CO. \$460,763.86 and OFFICEMAX, INCORPORATED \$345,656.82 for Copy Paper and Miscellaneous Paper Products for Various Departments 5 Years General, Enterprise and Other Funds

RESOLUTIONS AND ORDINANCES - NUMBERS 20 through 69

- 20. RESOLUTION designating the **R. KINGSLEY and ALMA MCHENRY HOUSE** located at 3660 Chevy Chase Drive and **DUKE/SHAPIRO HOUSE** located at 3441 N. Parkwood Drive within the City of Houston as historic landmarks **DISTRICTS D ADAMS and G-PENNINGTON**
- 21. ORDINANCE finding and determining that public convenience and necessity no longer require the continued use of Brazos Street, from McKinney Street to Lamar Avenue; vacating and abandoning the street to the City of Houston, abutting owner, and dedicating a utility corridor, all in the John Austin Survey, A-1, Harris County, Texas, Parcels IT12-001 and VY12-016 DISTRICT I RODRIGUEZ
- 22. ORDINANCE finding and determining that public convenience and necessity no longer require the continued use of a variable width sanitary easement at the intersection of Waugh Drive and West Pierce Street, Obedience Smith Survey, A-696, Harris County, Texas; vacating and abandoning the easement to West Gray Residential LP, abutting owner, in consideration of owner's dedication to the City of a 45-foot-wide storm sewer easement, payment of \$300.00 and other consideration, Parcels SY11-101 and LY12-003 **DISTRICT C COHEN**
- 23. ORDINANCE finding and determining that public convenience and necessity no longer require the continued use of a portion of Briarway Court, Ivy Oaks Subdivision, William White Survey, A-836, Harris County, Texas; abandoning the easement to EBH Development, LP, abutting owner, in consideration of its payment to the City of \$426,630.00 and other consideration, Parcel SY9-010 **DISTRICT G PENNINGTON**

- 24. ORDINANCE authorizing the sale to **HARRIS COUNTY, TEXAS**, of two easements out of Sand Canyon Park in consideration of payment to the City of \$6,735.00 and other consideration, Parcels SY12-006A and B
- 25. ORDINANCE approving and authorizing Memorandum of Agreement by and between the City of Houston and **SOUTHWEST AIRLINES CO.** for the William P. Hobby International Expansion Project **DISTRICT I RODRIGUEZ**
- 26. ORDINANCE supplementing the City of Houston, Texas Combined Utility System Master Ordinance; providing for the issuance of Combined Utility System First Lien Revenue Refunding Bonds, Series 2012 in one or more series or subseries as may be further designated and described herein to refund the City's Combined Utility System First Lien Revenue Refunding Bonds, Series 2004B-1; authorizing the Mayor and City Controller to approve the amounts, interest rates, prices, and terms thereof and certain other matters relating thereto; providing for the payment thereof; making other provisions regarding such bonds including the use of a Preliminary Official Statement and authorizing the preparation and distribution of an Official Statement and matters incident thereto; awarding the sale of the bonds; authorizing the defeasance, final payment, and discharge of Certain Outstanding Combined Utility System First Lien Revenue Bonds; authorizing the execution and delivery of an Escrow Agreement; authorizing the purchase of and subscription for Certain Escrowed Securities; authorizing Escrow Verification and Engagement of an Escrow Agent, authorizing a Co-Bond Counsel Agreement and a Special Disclosure Counsel Agreement; authorizing the execution and delivery of a Paying Agent/Registrar Agreement, a Remarketing Agreement and other related documents; making other provisions regarding such bonds; and declaring an emergency
- 27. ORDINANCE approving and authorizing an Economic Development Agreement between the City of Houston, Texas, and **EASTGROUP PROPERTIES**, **LP** for the development, construction and operation of a Commercial and Industrial Development **DISTRICT B DAVIS**
- 28. ORDINANCE approving and authorizing Airport Use and Lease Agreement by and between the City of Houston and **JETBLUE AIRWAYS CORPORATION** for certain premises at William P. Hobby Airport **DISTRICT I RODRIGUEZ**
- 29. ORDINANCE amending Ordinance No. 2010-1046 to establish a maximum contract amount for contract between the City and HARRIS COUNTY HOSPITAL DISTRICT for HIV Health Education, Risk Reduction and Testing Services for the Houston Department of Health and Human Services - \$106,000.00 - Grant Fund
- 30. ORDINANCE approving and authorizing Loan Agreement between the City of Houston and VILLAGE AT HICKORY GLEN APARTMENT HOMES, INC, to provide \$881,000 of Federal "HOME" Funds to assist with the construction of a 15 unit housing complex for low to moderate income persons with disabilities, to be located in Kingwood DISTRICT E SULLIVAN
- 31. ORDINANCE approving and authorizing Master Contractor Agreement between the City of Houston and ALTURA HOMES DFW, LP, as Contractor, and providing \$2,594,592.00 of Community Development Block Grant (Disaster Recovery) Funds for the Reconstruction of up to twenty-eight single family homes; approving and authorizing the form of Reconstruction Agreements for each of the single family home Reconstruction Projects; approving the guidelines applicable to such agreements; authorizing the Director of the Housing and Community Development Department to select, pursuant to the guidelines, eligible properties to be reconstructed DISTRICTS A BROWN; B DAVIS; D ADAMS; H GONZALEZ; I-RODRIGUEZ and K GREEN

- 32. ORDINANCE approving and authorizing contract between the City of Houston and **BREAD OF LIFE, INC**, in the amount of \$59,138.68 in Below Market Interest Rate Funds for the provision of Homeless Services in connection with the Texas Homeless Housing and Services Program **DISTRICT I RODRIGUEZ**
- 33. ORDINANCE approving and authorizing contract between the City of Houston and **BREAD OF LIFE, INC**, in the amount of \$311,950.00 in Housing Trust Funds for the provision of Homeless Services in connection with the Texas Homeless Housing and Services Program **DISTRICT I-RODRIGUEZ**
- 34. ORDINANCE approving and authorizing contract between the City of Houston and SEARCH HOMELESS SERVICES, Formerly known as SERVICE of the EMERGENCY AID RESOURCE CENTER for the HOMELESS, INC, in the amount of \$59,138.65 in Below Market Interest Rate Funds for the provision of Homeless Services in connection with the Texas Homeless Housing and Services Program DISTRICT I RODRIGUEZ
- 35. ORDINANCE approving and authorizing contract between the City of Houston and SEARCH HOMELESS SERVICES, Formerly known as SERVICE of the EMERGENCY AID RESOURCE CENTER for the HOMELESS, INC, in the amount of \$310,966.00 in Housing Trust Funds for the provision of Homeless Services in connection with the Texas Homeless Housing and Services Program DISTRICT I RODRIGUEZ
- 36. ORDINANCE approving and authorizing an amendment to Loan Agreement between the City of Houston and **STERLING GROVE**, **L.P.** to extend the deadline for completion of work in connection with the Repair and Rehabilitation of Sterling Grove Apartments, located at 6240 Antoine, Houston, Texas to house low to moderate income households **DISTRICT A BROWN**
- 37. ORDINANCE approving and authorizing contract between the City of Houston and **HOUSTON CENTER FOR LITERACY** to support the Mayor's Coalition for Literacy for the Houston Public Library Department; providing a maximum contract amount 5 Years \$2,000,000.00 General Fund
- 38. ORDINANCE approving and authorizing contract between the City of Houston and MILAM STREET AUTO STORAGE, INC d/b/a FAST TOW for Vehicle Towing and Storage (Boot and Residential Permit Parking Program) for the Administration & Regulatory Affairs Department 3 Years with 2 one-year options
- 39. ORDINANCE appropriating \$99,098.39 out of Equipment Acquisition Consolidated Fund and \$48,623.04 out of Fleet/Equipment Special Revenue Fund for the Purchase of Capital Equipment for the Fleet Management Department
- 40. ORDINANCE appropriating \$300,000.00 out of Fire Consolidated Construction Fund and awarding contract to **TIMES CONSTRUCTION**, **INC** for Concrete Repair Services for Various Departments; establishing a maximum contract amount 3 Years with two one-year options \$137,080.00 General Fund \$5,300,345.00 Maximum contract amount
- 41. ORDINANCE approving and adopting an updated ongoing Service and Assessment Plan for and on behalf of the LAMAR TERRACE PUBLIC IMPROVEMENT DISTRICT NO. 2 covering the period 2012 through 2021 pursuant to Chapter 372 of the Texas Local Government Code DISTRICT G PENNINGTON

- 42. ORDINANCE appropriating \$215,046.23 out of Fund 7508, Lamar Terrace Public Improvement District No. 2 Fund, for payment to **SAINT GEORGE PLACE REDEVELOPMENT AUTHORITY** pursuant to Ordinance No. 2003-0432 **DISTRICT G PENNINGTON**
- 43. ORDINANCE appropriating \$56,646,396.09 out of Tax Increment Funds for Reinvestment Zone Number One, City of Houston, Texas (Lamar Terrace Zone), Reinvestment Zone Number Two, City of Houston, Texas (Midtown Zone), Reinvestment Zone Number Three, City of Houston, Texas (Main Street/Market Square Zone), Reinvestment Zone Number Four, City of Houston, Texas (Village Enclaves Zone), Reinvestment Zone Number Five, City of Houston, Texas (Memorial Heights Zone), Reinvestment Zone Number Seven, City of Houston, Texas (Old Spanish Trail/Almeda Corridors Zone), Reinvestment Zone Number Eight, City of Houston, Texas (Gulfgate Zone), Reinvestment Zone Number Nine, City of Houston, Texas (South Post Oak Zone), Reinvestment Zone Number Ten, City of Houston, Texas (Lake Houston Zone), Reinvestment Zone Number Eleven, City of Houston, Texas (Greater Greenspoint Zone), Reinvestment Zone Number Twelve, City of Houston, Texas (City Park Zone), Reinvestment Zone Number Thirteen, City of Houston, Texas (Old Sixth Ward Zone), Reinvestment Zone Number Fourteen, City of Houston, Texas (Fourth Ward Zone), Reinvestment Zone Number Fifteen, City of Houston, Texas (East Downtown Zone), Reinvestment Zone Number Sixteen, City of Houston, Texas (Uptown Zone), Reinvestment Zone Number Eighteen, City of Houston, Texas (Fifth Ward Zone), and Reinvestment Zone Number Nineteen, City of Houston, Texas (Upper Kirby Zone), for affordable housing, administrative expenses, payment of project costs, payments to Houston Independent School District, Aldine Independent School District, Houston Housing Finance Corporation, and certain redevelopment authorities as provided herein
- 44. ORDINANCE appropriating \$67,192,791.64 out of Tax Increment Funds for Reinvestment Zone Number One, City of Houston, Texas (Lamar Terrace Zone), Reinvestment Zone Number Two, City of Houston, Texas (Midtown Zone), Reinvestment Zone Number Three, City of Houston, Texas (Main Street/Market Square Zone), Reinvestment Zone Number Four, City of Houston, Texas (Village Enclaves Zone), Reinvestment Zone Number Five, City of Houston, Texas (Memorial Heights Zone), Reinvestment Zone Number Seven, City of Houston, Texas (Old Spanish Trail/Almeda Corridors Zone), Reinvestment Zone Number Eight, City Of Houston, Texas (Gulfgate Zone), Reinvestment Zone Number Nine, City of Houston, Texas (South Post Oak Zone), Reinvestment Zone Number Ten, City of Houston, Texas (Lake Houston Zone), Reinvestment Zone Number Eleven, City of Houston, Texas (Greater Greenspoint Zone), Reinvestment Zone Number Twelve, City of Houston, Texas (City Park Zone), Reinvestment Zone Number Thirteen, City of Houston, Texas (Old Sixth Ward Zone), Reinvestment Zone Number Fourteen, City of Houston, Texas (Fourth Ward Zone), Reinvestment Zone Number Fifteen, City of Houston, Texas (East Downtown Zone), Reinvestment Zone Number Sixteen, City of Houston, Texas (Uptown Zone), Reinvestment Zone Number Seventeen, City of Houston, Texas (Memorial City Zone), Reinvestment Zone Number Eighteen, City of Houston, Texas (Fifth Ward Zone), Reinvestment Zone Number Nineteen, City of Houston, Texas (Upper Kirby Zone), Reinvestment Zone Number Twenty, City of Houston, Texas (Southwest Houston Zone), Reinvestment Zone Number Twenty-One, City of Houston, Texas (Hardy/Near Northside Zone), and Reinvestment Zone Number Twenty-Two, City of Houston Texas (Leland Woods Zone), for payment of affordable housing costs, payment of administrative expenses, payment of project costs, payment to Houston Housing Finance Corporation, and payments to certain redevelopment authorities as provided herein
- 45. ORDINANCE issuing a permit to **COWBOY PIPELINE SERVICES COMPANY**, **L.P.** to operate, maintain, improve, repair and replace one existing pipeline in certain portions of specified public street rights-of-way and prescribing the conditions and provisions under which the permit is issued **DISTRICTS E SULLIVAN and I RODRIGUEZ**

- 46. ORDINANCE issuing a permit to **TRANSCONTINENTAL GAS PIPE LINE COMPANY, LLC** to operate, maintain, improve, repair and replace existing pipelines in certain portions of specified public street rights-of-way and prescribing the conditions and provisions under which the permit is issued **DISTRICTS A BROWN; B DAVIS; E SULLIVAN and F HOANG**
- 47. ORDINANCE appropriating \$2,766,868.00 out of Parks Special Fund; awarding construction contract to **J.E. DUNN CONSTRUCTION COMPANY** for Bethel Park; setting a deadline for the proposer's execution of the contract and delivery of all bonds, insurance and other required contract documents to the City; holding the proposer in default if it fails to meet the deadlines; providing funding for engineering and materials testing services, and contingencies relating to construction of facilities financed by Parks Special Fund **DISTRICT C COHEN**
- 48. ORDINANCE appropriating \$90,000.00 out of Solid Waste Consolidated Construction Fund; \$40,000.00 out of Public Health Consolidated Construction Fund for Professional Environmental Consulting Services Task Order Program
- 49. ORDINANCE approving and authorizing License Agreement between the City of Houston and **SMG** as Manager of Reliant Park, for the use of Reliant Park facilities by the Department of Health & Human Services to conduct the Sixth Annual Hip Hop for HIV Awareness Campaign \$78,547.43 Grant Fund **DISTRICT D ADAMS**
- 50. ORDINANCE appropriating \$519,361.00 out of Water & Sewer System Consolidated Construction Fund as an additional appropriation for contract between the City of Houston and **BL TECHNOLOGY**, **INC** (Approved by Ordinance No. 2007-0972) for Safety and Security Services at Kingwood, Beltway and West District Wastewater Treatment Plants for the Public Works & Engineering Department **DISTRICTS E SULLIVAN**; **F HOANG and G-PENNINGTON**
- 51. ORDINANCE approving and authorizing first amendment to Lease Agreement between **TELTSCHIK ACADEMY, INC, A Texas Corporation, dba TRAFTON ACADEMY**, as Tenant, and the City of Houston, Texas, as landlord, for 1.0066 acres of land (Parcel LE 94- 4), more or less, located at 10500 Cliffwood, Houston, Harris County, Texas Revenue **DISTRICT K GREEN**
- 52. ORDINANCE appropriating \$226,275.00 out of Parks Consolidated Construction Fund; awarding construction contract to **PROGRESSIVE COMMERCIAL AQUATICS**, **INC** for Swimming Pool Improvements Chairlifts; setting a deadline for the bidder's execution of the contract and delivery of all bonds, insurance and other required contract documents to the City; holding the bidder in default if it fails to meet the deadlines; providing funding for contingencies relating to construction of facilities financed by Parks Consolidated Construction Fund
- 53. ORDINANCE approving and authorizing agreement between the City of Houston and **SEQUOIA IMPROVEMENT DISTRICT** for Sanitary Sewer Services
- 54. ORDINANCE appropriating \$3,000,000.00 out of Street & Traffic Control and Storm Drainage DDSRF; approving and authorizing purchase of easements and other interests in real property and payment of the costs of such purchases and/or condemnations of such real property and associated costs for Appraisal Fees, Title Policies/Services, expenses associated with removing improvements from the right-of-way, relocation expenses, Recording Fees, other services in connection with negotiations to settle purchases, Court Costs and Expert Witness Fees, for and in connection with construction of facilities financed by the Street & Traffic Control and Storm Drainage DDSRF and finding a public necessity for DDSRF projects

- 55. ORDINANCE appropriating \$917,875.38 out of Street & Traffic Control and Storm Drainage DDSRF as an additional appropriation to Professional Engineering Services Contract between the City of Houston and **IDCUS**, **INC** for Pinemont Drive: Ella Street to North Shepherd Drive (Approved by Ordinance No. 2011-0264); providing funding for CIP Cost Recovery relating to construction of facilities financed by the Street & Traffic Control and Storm Drainage DDSRF **DISTRICT C COHEN**
- 56. ORDINANCE appropriating \$684,600.87 out of Street & Traffic Control and Storm Drainage DDSRF as an additional appropriation for Professional Engineering Services Contract between the City of Houston and **OTHON**, **INC** for Hughes Road from Beltway 8 to City Limits (Approved By Ordinance No. 2008-0816, as amended) and approving and authorizing a first amendment to the contract; providing funding for CIP Cost Recovery relating to construction of facilities financed by the Street & Traffic Control and Storm Drainage DDSRF **DISTRICT D ADAMS**
- 57. ORDINANCE appropriating \$1,907,063.00 out of Street & Traffic Control and Storm Drainage DDSRF as an additional appropriation to Professional Engineering Services Contract between the City of Houston and WALTER P. MOORE AND ASSOCIATES, INC for Almeda Road Reconstruction from MacGregor to Old Spanish Trail and Almeda Bridge Replacement over Brays Bayou (Approved by Ordinance No. 2011-0295); providing funding for CIP Cost Recovery relating to construction of facilities financed by the Street & Traffic Control And Storm Drainage DDSRF DISTRICT D ADAMS
- 58. ORDINANCE appropriating \$4,591,933.85 out of Street & Traffic Control and Storm Drainage DDSRF and \$951,651.73 out of Water & Sewer System Consolidated Construction Fund, awarding contract to **JFT CONSTRUCTION, INC** for Neighborhood Street Reconstruction Project 451; setting a deadline for the bidder's execution of the contract and delivery of all bonds, insurance, and other required contract documents to the City; holding the bidder in default if it fails to meet the deadlines; providing funding for engineering and testing services, CIP Cost Recovery, and contingencies relating to construction of facilities financed by the Street & Traffic Control and Storm Drainage DDSRF and the Water & Sewer System Consolidated Construction Fund **DISTRICT K GREEN**
- 59. ORDINANCE appropriating \$5,652,802.58 out of Metro Projects Construction DDSRF, \$2,482,076.52 out of Water & Sewer System Consolidated Construction Fund, \$1,738,120.90 out of Street & Traffic Control and Storm Drainage DDSRF awarding contract to **ANGEL BROTHERS ENTERPRISES**, **LTD**. for Ella (Wheatley) Paving and Drainage, W. Little York to W. Gulf Bank; setting a deadline for the bidder's execution of the contract and delivery of all bonds, insurance, and other required contract documents to the City; holding the bidder in default if it fails to meet the deadlines; providing funding for engineering, testing, CIP Cost Recovery, and contingencies relating to construction of facilities financed by Metro Projects Construction DDSRF, Water & Sewer System Consolidated Construction Fund and Street & Traffic Control and Storm Drainage DDSRF **DISTRICT B DAVIS**
- 60. ORDINANCE appropriating \$2,802,277.00 out of Metro Projects Construction DDSRF, awarding contract to TRAFFIC SYSTEMS CONSTRUCTION, INC for Citywide Traffic Signal Rebuild Package #1; setting a deadline for the bidder's execution of the contract and delivery of all bonds, insurance, and other required contract documents to the City; holding the bidder in default if it fails to meet the deadlines; providing funding for engineering, testing, CIP Cost Recovery, and contingencies relating to construction of facilities financed by the Metro Projects Construction DDSRF DISTRICTS A BROWN; C COHEN; D ADAMS; E SULLIVAN; I RODRIGUEZ; J LASTER and K GREEN

- 61. ORDINANCE appropriating \$1,445,226.00 out of Metro Projects Construction DDSRF, awarding contract to **TRAFFIC SYSTEMS CONSTRUCTION**, **INC** for 2012 Intersection Redesign; setting a deadline for the bidder's execution of the contract and delivery of all bonds, insurance, and other required contract documents to the City; holding the bidder in default if it fails to meet the deadlines; providing funding for engineering, testing, CIP Cost Recovery, and contingencies relating to construction of facilities financed by the Metro Projects Construction DDSRF **DISTRICTS A BROWN and F HOANG**
- 62. ORDINANCE appropriating \$313,000.00 out of Metro Projects Construction DDSRF, awarding contract to **MAR-CON SERVICES**, **LLC** for Replacement of Timber Bridge at Shawnee Street across HCFCD #106-03-00; setting a deadline for the bidder's execution of the contract and delivery of all bonds, insurance, and other required contract documents to the City; holding the bidder in default if it fails to meet the deadlines; providing funding for engineering and testing, CIP Cost Recovery, and contingencies relating to construction of facilities financed by the Metro Projects Construction DDSRF **DISTRICT E SULLIVAN**
- 63. ORDINANCE appropriating \$229,000.00 out of Water & Sewer System Consolidated Construction Fund, awarding contract to **CONGO LLC** for Wastewater System/substitute Service Support Peden, Bomar; setting a deadline for the bidder's execution of the contract and delivery of all bonds, insurance, and other required contract documents to the City; holding the bidder in default if it fails to meet the deadlines; providing funding for engineering, testing, CIP Cost Recovery, and contingencies relating to construction of facilities financed by the Water & Sewer System Consolidated Construction Fund **DISTRICT C COHEN**
- 64. ORDINANCE appropriating \$254,400.00 out of Water & Sewer System Consolidated Construction Fund, awarding contract to **CONGO LLC** for Wastewater System/substitute Service Support Peden, Bomar, Package 2; setting a deadline for the bidder's execution of the contract and delivery of all bonds, insurance, and other required contract documents to the City; holding the bidder in default if it fails to meet the deadlines; providing funding for engineering, testing, CIP Cost Recovery, and contingencies relating to construction of facilities financed by the Water & Sewer System Consolidated Construction Fund **DISTRICT C COHEN**
- 65. ORDINANCE appropriating \$3,250,000.00 out of Water & Sewer System Consolidated Construction Fund; awarding contract to **D.L. ELLIOTT ENTERPRISES**, **INC** for Water Line Replacement in Forest West II Area; setting a deadline for the bidder's execution of the contract and delivery of all bonds, insurance, and other required contract documents to the City; holding the bidder in default if it fails to meet the deadlines; providing funding for engineering, testing, CIP Cost Recovery, construction management and contingencies relating to construction of facilities financed by the Water & Sewer System Consolidated Construction Fund **DISTRICTS A BROWN and C COHEN**
- 66. ORDINANCE appropriating \$3,445,200.00 out of Water & Sewer System Consolidated Construction Fund, awarding contract to INDUSTRIAL TX CORP., for Northeast Water Purification Plant Improvements Sedimentation Basin Sludge Collector Replacements; setting a deadline for the bidder's execution of the contract and delivery of all bonds, insurance, and other required contract documents to the City; holding the bidder in default if it fails to meet the deadlines; providing funding for engineering testing, CIP Cost Recovery, and contingencies relating to construction of facilities financed by the Water & Sewer System Consolidated Construction Fund DISTRICT E SULLIVAN

RESOLUTIONS AND ORDINANCES - continued

- 67. ORDINANCE No. 2012-0460, passed first reading May 16, 2012
 ORDINANCE granting to **JOSE PULIDO dba PULIDO TRUCKING L.P., A Texas Limited Partnership**, the right, privilege and franchise to collect, haul and transport solid waste and industrial waste from commercial properties located within the City of Houston, Texas, pursuant to Chapter 39, Code of Ordinances, Houston, Texas; providing for related terms and conditions **SECOND READING**
- 68. ORDINANCE No. 2012-0461, passed first reading May 16, 2012
 ORDINANCE granting to **PAMELA BUSSEY dba 1ST CHOICE GREASE SERVICE, A Texas Sole Proprietorship**, the right, privilege and franchise to collect, haul and transport solid waste and industrial waste from commercial properties located within the City of Houston, Texas, pursuant to Chapter 39, Code of Ordinances, Houston, Texas; providing for related terms and conditions **SECOND READING**
- 69. ORDINANCE No. 2012-0428, passed second reading May 16, 2012
 ORDINANCE granting to MAGNA FLOW INTERNATIONAL, INC dba MAGNA FLOW
 ENVIRONMENTAL, A Texas Corporation, the right, privilege and franchise to collect, haul and transport solid waste and industrial waste from commercial properties located within the City of Houston, Texas, pursuant to Chapter 39, Code of Ordinances, Houston, Texas; providing for related terms and conditions THIRD READING

END OF CONSENT AGENDA

CONSIDERATION OF MATTERS REMOVED FROM THE CONSENT AGENDA

NON CONSENT AGENDA - NUMBER 70

MISCELLANEOUS

70. **MOTION TO SET A DATE** not less than seven days from May 30, 2012, to receive nominations for appointments or reappointments to Positions 19 and 22 on the **HOUSTON CENTER FOR LITERACY (Formerly HOUSTON READ COMMISSION)**, for three-year staggered terms

MATTERS HELD - NUMBERS 71 and 72

- 71. ORDINANCE AMENDING ARTICLE XII OF CHAPTER 40 OF THE CODE OF ORDINANCES, HOUSTON, TEXAS, relating to monitoring wells and environmental test boring facilities, containing findings and other provisions relating to the foregoing subject; providing an effective date; providing for severability TAGGED BY COUNCIL MEMBER BROWN

 This was Item 15 on Agenda of May 16, 2012
- 72. ORDINANCE appropriating \$284,405.00 out of Metro Projects Construction DDSRF, \$284,405.00 out of Contribution for Capital Projects Fund; approving and authorizing Professional Engineering Services Contract between the City of Houston and **FCM ENGINEERS, P.C.** for S. Post Oak Paving and Drainage from Beltway 8 to FM 2234; providing funding for CIP Cost Recovery relating to construction of facilities financed by the Metro Projects Construction DDSRF and Contribution for Capital Projects Fund **DISTRICT K GREEN**

TAGGED BY COUNCIL MEMBER GREEN

This was Item 32 on Agenda of May 16, 2012

MATTERS TO BE PRESENTED BY COUNCIL MEMBERS - Council Member Rodriguez first

ALL ORDINANCES ARE TO BE CONSIDERED ON AN EMERGENCY BASIS AND TO BE PASSED ON ONE READING UNLESS OTHERWISE NOTED, ARTICLE VII, SECTION 7, CITY CHARTER

NOTE - WHENEVER ANY AGENDA ITEM, WHETHER OR NOT ON THE CONSENT AGENDA, IS NOT READY FOR COUNCIL ACTION AT THE TIME IT IS REACHED ON THE AGENDA, THAT ITEM SHALL BE PLACED AT THE END OF THE AGENDA FOR ACTION BY COUNCIL WHEN ALL OTHER AGENDA ITEMS HAVE BEEN CONSIDERED

CITY COUNCIL RESERVES THE RIGHT TO TAKE UP AGENDA ITEMS OUT OF THE ORDER IN WHICH THEY ARE POSTED IN THIS AGENDA. ALSO, AN ITEM THAT HAS BEEN TAGGED UNDER CITY COUNCIL RULE 4 (HOUSTON CITY CODE §2-2) OR DELAYED TO ANOTHER DAY MAY BE NEVERTHELESS CONSIDERED LATER AT THE SAME CITY COUNCIL MEETING



CITY OF HOUSTON

Annise D. Parker

Mayor

MAY 3 0 2012

P.O. Box 1562 Houston, Texas 77251-1562

Telephone - Dial 311 www.houstontx.gov

May 16, 2012

COPY TO EACH MEMBER OF COUNCIL:

CITY SECRETARY:_

date

The Honorable City Council City of Houston, Texas COUNCIL MEMBER:

Dear Council Members:

Pursuant to Section 2-292 of the City of Houston Code of Ordinances, I am pleased to appoint Mr. Neal Rackleff as Director of the Housing and Community Development Department, subject to Council confirmation. His resume is attached.

Since January 24th Mr. Rackleff has served as Interim Director. He has utilized his former experience with the Houston Housing Authority and his extensive legal background to support the great work being done by the Housing Department. He has earned the respect of the HCD staff and that of his colleagues.

While I did conduct a nationwide search for the best candidate for this position, I am very pleased to find that the best person for the job was one who was already employed by the City and the department.

Mr. Rackleff will be available to meet with each of you prior to his confirmation, which I expect to place on the May 30, 2012 agenda.

I hope you will join me in supporting Mr. Rackleff's confirmation.

rige D. Parker

Sincerely,

Annise D. Parker

Mayor

Attachment MAP:MSC



CITY OF HOUSTON

Annise D. Parker

Mayor

P.O. Box 1562 Houston, Texas 77251-1562

MAY 3 0 2012

Telephone - Dial 311 www.houstontx.gov

May 16, 2012

COPY TO EACH MEMBER OF COUNCIL:

CITY SECRETARY: 5-16-12

The Honorable City Council City of Houston, Texas

COUNCIL MEMBER:

Dear Council Members:

Pursuant to Section 2-622 of the City of Houston Code of Ordinances, I am pleased to appoint Ms. Katherine "Katye" Tipton as Director of the Department of Neighborhoods, subject to Council confirmation. Her resume is attached.

Since January 9h Ms. Tipton has served as Interim Director of the Department and has used her dedication and determination to support and further the great work of DoN. Her past experience, both in public service and in the private sector, will be an asset to the City of Houston. She has shown herself to be a capable and energetic leader.

In my nationwide search for a new director of this department, I had hoped to find the right person here in Houston. I am very pleased to find that is the case.

Ms. Tipton will be available to meet with each of you prior to her confirmation, which I expect to place on the May 30, 2012 agenda.

I hope you'll join me in supporting her confirmation.

D. Parker


Sincerely,

Annise D. Parker

Mayor

Attachment

MAP:MSC



Office of the Mayor City of Houston Texas



COPY TO	EACH	MEMBER	OF	COUNCIL
----------------	------	--------	----	---------

CITY SECRETARY: 5 4-12

COUNCIL MEMBER: __

date

May 2, 2012

The Honorable City Council Houston, Texas

Re: Reappointment of Municipal Court Presiding Judge

Dear Council Members:

I reappoint the Honorable Barbara E. Hartle as Presiding Judge, subject to Council confirmation. Judge Hartle shall serve two-year term beginning immediately upon Council confirmation.

Résumé is attached for your review.

Sincerely,

Annise D. Parker

Mayor

AP:JC:jsk

Attachment

CC:

Mr. Darrin Hall, Deputy Chief of Staff, Mayor's Office The Honorable Barbara E. Hartle, Presiding Judge of Municipal Courts Ms. Marta Crinejo, Agenda Director, Mayor's Office



Office of the Mayor City of Houston Texas

MAY 3 0 2012

COPY TO EACH MEMBER OF COUNCIL:

CITY SECRETARY:

date

COUNCIL MEMBER: _

May 2, 2012

The Honorable City Council City of Houston

Dear Council Members:

Pursuant to City of Houston, Texas, Resolutions No. 1998-28, the provisions of Subchapter D of Chapter 431 of the Texas Transportation Code, and Chapter 394 of the Texas Local Government Code, I am reappointing the following individual to the Old Spanish Trail/Almeda Corridors Redevelopment Authority Board of Directors, subject to Council confirmation:

Mr. Franklin D. R. Jones, Jr., (Houston Independent School District Representative) reappointment to Position Six, for a term to expire May 6, 2014.

Résumé is attached for your review.

Sincerely,

Annise D. Parker Mayor

AP:JC:jsk

Attachment

cc: Mr. Ralph De Leon, Division Manager, Finance and Economic Development Department





Office of the Mayor City of Houston Texas



COPY TO	EACH	MEMBER	OF COUNCIL	•
---------	------	---------------	------------	---

CITY SECRETARY: 5

COUNCIL MEMBER:

date

May 2, 2012

The Honorable City Council City of Houston, Texas

Dear Council Members:

Pursuant to Chapter 311 of the Texas Tax Code, and City of Houston, Texas Ordinance No. 1999-1330, I am nominating the following individual to the Reinvestment Zone Number Twenty, Southwest Houston Redevelopment Authority, subject to Council confirmation:

Ms. Candice Alexander, appointment to Position Seven, for a term to expire December 20, 2013.

Pursuant to the Bylaws of the Southwest Houston Redevelopment Authority, appointment of a director of the Board of Directors of this Reinvestment Zone Number Twenty will also constitute appointment of the director to the corresponding position on the Board of Directors of the Southwest Houston Redevelopment Authority for the same term.

Résumé is attached for your review.

Sincerely,

Annise D. Parker Mayor

AP:JC:jsk

Attachment

cc: Mr. Ralph De Leon, Division Manager, Finance and Economic Development Department

r	TO: Mayor via City Secret	ary REQUEST	FOR	cou	NCIL ACTI	ON	
	SUBJECT: Approval for Employee Requested Leave of Absence			Page 1 of 1	Agenda Ite		
	FROM (Department or othe			Origi Date	nation	Agenda	
	Mayor's Office of Business C	pportunity		05/15	5/2012	MAY	3 0 2012
R	DIRECTOR'S SIGNATURE:			ncil [District affe	ected: All	
), [For additional information of Nicole Brooks – 713-837-969	contact: 6	Date Cour	and ncil a	identificati ction:	on of prior	authorizing
	RECOMMENDATION: (Summary) Mayor's Office of Business Opportunities is requesting Council to approve a 56 calendar day leave of absence without pay for Timika Prudhomme, employee # 132265, November 9, 2011 through January 2, 2012.						
- 1	Amount Source of Funding: NONE						
F a lu 2	SPECIFIC EXPLANATION: Ms. Prudhomme was on medic Pursuant to Chapter 14, Section absences in excess of 180 day eaves of absence request for 2011 – November 8, 2011. Council is asked to approve a lovember 9, 2011 through Jan	vs. The Civil Service Ms. Prudhomme for	Comn May 1	nissio 12, 20	ances, coun n has appro 111 – Augus	ocil must app oved two 90 st 9, 2011 an	rove leave of calendar day d August 10,
	, , see a	REQUIRED AUTH					
7	um n Resources Director:			1110			
F&A	DILAREY 3.94	Other Authorization:	<u> </u>		Other A	uthorization:	
7530-0	1004030-00						

				retary	
Carl	14- A	 -4 337	1.	D	T C

TO: Mayor via City Secretary	REQUEST FOR COUNCIL AC				
Subject: Accept Work - Boyer, Inc. f Committee Fuel Facility at George Bu Project No. 406 (WBS # A-000503-00	ush Intercontinental Airport/Houston (TAH).	Category # 7	Page 1 of 1	Agenda Item #
FROM (Department or other point of	of origin):	Originat	ion Date	Agenda	Date
Houston Airport System		April 20, 2012			y 3 0 2012
DIRECTOR'S SIGNATURE: XY Marchian	Kae	Council	District affec B	ted:	
For additional information contact: Lance Lyttle 74.10 Phone: 281/233-1889 Robert Vinson 1 281/233-1941 Robert Vinson 1 281/233-1941 Date and identification of prior Council action: 08/11/2010 (O) 2010-651					authorizing
AMOUNT & SOURCE OF FUNDING: N/A	0 H	8/11/20	propriations: 10solidated 200		5,013,143.00 nstruction
Pass a motion to approve the final camount and less than the original 5 per SPECIFIC EXPLANATION: The contractor, Boyer, Inc., has complestorm water improvements at the Fuel of the construction, the Houston Airport STA final amount of \$106,740,61, will be started in the amount of \$106,740,61, will be started.	eted all the work required under their of Committee Facility at George Bush In System (HAS) inspected this project.	contract tercontin	in the amount nental Airport	of \$ 4,583 Houston (,946.00 for IAH). During
in the amount of \$106,740.61, will be \$ than the original 5 percent contingency design and required additional work sudiverter boxes, and change of the location	The changes were for unforeseen co ch as pipeline and pavement work, ins	nditions	that were und	etermined	at the time of
Boyer, Inc. achieved 18.61% M/WBE pfirm's failure to deliver goods/services another certified firms. Boyer followed all made good faith efforts to recover the left "Satisfactory" rating.	as promised and, to a lesser extent, du reporting procedures once the deviation	e to reduions to the	iced scope of the participation	work that a	iffected two
	REQUIRED AUTHORIZATION				ANT
Finance Department:	Other Authorization:	0	ther Authoriz	ation:	1

HAS Office of business Opportunity MWDBE Participation Report Justification for Satisfactory Rating

Project Closeout Date:	March 8, 2012				
Project # / Contract #:	406/4600010443				
Description:	Storm Water Imi	provements-IAH Fuel Committee Fuel Facility			
•	at Bush IAH	province in the received			
Prime Contractor:	Boyer, Inc.				
Final Contract Amount:	\$4,704,955.67				
MWDBE Goal:	26% (11% MBE	and 15% SBE)			
Goal Achieved:	18.61%				
Rating:	Satisfactory				
	Summary of	MWDBE Evaluation			
RCA MWDB	BE's	MWDBE Used			
Choctaw Pipe, El Dorado	Paving	Choctaw Pipe, El Dorado Paving			
Gallegos Trucking, Holes		Gallegos Trucking, Holes Incorporated			
Lopez Brothers Enterpris		Lopez Brothers Enterprises, Inc.			
Statewide Services		Demac Concrete, Precision Land Surveying			
Explanation from Prime:	j				
Good Faith Efforts letter da	ted October 20, 201	1 enclosed. Once the retainage amount of			
\$45,896.82 was added, part	icipation amount be	ecame 18.61%. GFE letter did not include			
retainage amount.					
Explanation from Subcon	tractor:				
Statewide Services did not r	respond to repeated	requests nor certified mail.			
Final Comments:					
Good Faith Efforts documer	ited by Prime and ap	pproved by Mayor's OBO.			
	7				
Ja 6 K	. / .				
Allina (19)	win	_ Carlea W. Wright			
anige E. Ruley	()	Carlecia D. Wright			
O SupvrHAS OBO		Director-Mayor's OBO			

Note: This form is used only when the Contractor failed to reach the MWDBE goal but is still given a Satisfactory Rating.

CITY OF HOUSTON

Office of the Mayor

Maybe Gral Was 26%

Nhievel - 18.61% - Satisfying Mayor

Mayor

Mayor

Carlecia D. Wright Director Mayor's Office of Business Opportunities Division P.O. Box 1562 Houston, Texas 77251-1562

T. 832-393-015 F. 832-393-0647 www.houstonb.gov

October 20, 2011

RE: Storm Water Improvements IAH Fuel Committee, Fuel Facility Project Number 406

Good Faith Efforts (GFE) submitted by Boyer, Incorporated (Prime Contractor) through the Houston Airport System Department.

Basic Information:

(A) Contract estimated value is \$4,651,716 dollars

(B) SMWDBE participation goal was set at 26%

(C) SMWDBE participation goal achieved as of today is 19.6%

The GFE cover letter reflects the following: Boyer is on target to achieve 19.6%, thereby missing their SMWDBE goal by 6.4%.

Observations:

- Boyer's inability to meet or exceed their SMWDBE goal is because one of their certified MBE firms
 (Statewide Services) failed to deliver goods/services as promised and as stated in their letter of intent
- If Statewide Services had done its job, Boyer's SMWDBE participation would have been 26.7% instead
 of the forecasted 19.6%
- Even though Boyer was falling short of its SMWDBE participation goal, Boyer continued to recruit
 additional SMWDBE firms by going through the proper procedures, such as submitting deviation
 requests through the Contract Compliance Section
- Boyer encountered other issues such as: Choctaw Pipe & Equipment failure to supply Boyer with the
 agreed amount of equipment; Gallegos & Sons Trucking's contract was cut due to changes in the scope
 of work which changed Gallegos & Sons' participation by almost 50%; Lopez Brothers Enterprises'
 contract was also cut by more than 50% because the material that Lopez Brothers was supposed to
 haul was deemed recyclable therefore Lopez's work was not as extensive as originally planned

Carlecia, as part of our GFE evaluations we review a Prime Contractor's historical data. Boyer has had 25 COH contracts – 6 received Outstanding ratings; 8 were rated Satisfactory; they had NO Unsatisfactory ratings and 11 contracts had no MWBE goals because these contracts were valued at les than one million dollars.

Based on documentation received from Boyer I recommend approval of their GFE.

Robert D. Gállegos

Date 10-30-2011 / Cm



Inc. 8904 Fairbanks N. Houston • Houston, Texas 77064

Telephone: (713) 466-5395 • Fax: (713) 466-8198 www.boyerinc.com

April 1, 2011

Mr. Robert Gallegos City of Houston Mayor's Office of Business Opportunities 611 Walker, 20th Floor Houston, TX 77002

Re:

Stormwater Improvements IAH Fuel Committee Fuel Facility

Project No. 406

Subject:

Statewide Services, Inc.

Dear Mr. Gallegos:

This letter is to request that you approve the deletion of "Statewide Services, Inc." as MBE.

On February 18, 2011, I sent a letter via Certified Mail 7008-1140-0004-0521-1532 to Statewide concerning issues that are urgent and must be resolved ASAP. We also mailed a separate copy of this letter which was sent First Class Mail (not certified mail). The certified letter was returned to Boyer, Inc. and stamped "Unclaimed" by the Post Office. I am enclosing a copy of that letter along with a copy of the envelope for the returned letter for your reference. The following items were outlined in this correspondence:

- 1. The first issue is concerning Statewide Services, Inc.'s MBE Certification. According to our records this certification has expired. We asked Statewide Services, Inc. to please advise if they intend to renew this as it affects Boyer, Inc.'s goals on the IAH Fuel Facility Stormwater Improvements Project IAH406.
- 2. Secondly we sent Statewide Services, Inc. a request to update your CC-Forms on this project due to the change in their staff. We advised them that it is important that we resubmit CC-Forms to the City of Houston with updated information.
- 3. Thirdly we emailed concerning Pay or Play. All contracts for over \$200,000.00 require that we submit the necessary forms (POP-1 and POP-2). It was decided by Boyer that the labor portion of their contact would be less than \$200,000.00, but this was not discussed with Statewide Services, Inc. because we have been unable to contact them.
- 4. It has also been brought to my attention that the Certified Payroll has not been received from Statewide Services, Inc. since the new year. I am attaching my email to them (dated February 17, 2011) concerning this matter. I requested that Statewide forward these to Bridgett Roach in our payroll department ASAP.

On March 16, 2011, I mailed a letter to Statewide Services, Inc. in an attempt once again to resolve these issues. This was sent via Certified Mail No. 7008 1140 0004 0521 1549 and also by Sonlife Courier Service. As of this date we have not received the signed receipt for the

Certified Letter, however the courier delivered letter was delivered on the second attempt on Monday 03/21/2011 (see attached email from Sonlife Dispatch).

In the attached referenced letter to Statewide Services, Inc., I advised them that if we did not receive a response to these issues within five working days from this request which was dated March 16, 2011, it would become necessary for Boyer, Inc. to take steps to delete Statewide Services, Inc. as SMWBE subcontractor on the above mentioned project. This allowed them five business days to respond to this request for action and the chance to dispute this request to you the Director of Affirmative Action. I advised them that "If I have not received an adequate response by that date, I will request that Statewide Services, Inc. be removed as SMWBE on this contract and their Subcontract Agreement will become null and void." Please review this information along with the attachments. I am requesting at this time that Statewide Services, Inc. be deleted from this contract as MBE Subcontractor. Boyer, Inc. will make an effort to subcontract this work to another MBE or WBE.

If you have any questions or comments, please do not hesitate to call me at 713-466-5395.

Sincerely,

Gary Hayes

Project Manager

Attachments: Attachment 1 - Letter to Statewide Services, Inc. 02/18/2011

Attachment 2 - Letter to Statewide Services, Inc. 03/16/2011

Attachment 3 - Emails from Sonlife Dispatch 03/18/2011 & 03/21/2011

Cc: Job File 415

Cc: Gracie Orr, COH Affirmative Action and Contract Compliance

Bill Fischer/Boyer, Inc. Controller

Bidgett Roach/Boyer, Inc. Payroll Department

TO: Mayor via City Secretary	REQUEST FOR	COUNCIL ACTION			
Gate A3 Expansion at George Bush Into	Gubject: Accept Work – The Gonzalez Group, LP for Terminal A North, Gate A3 Expansion at George Bush Intercontinental Airport/Houston (IAH); Project No. 641 (Contract No. 4600010473)				
FROM (Department or other point of	origin):	Origination Date		Agend	a Date
Houston Airport System	origini).	April 25, 2012		1 -	3 0 2012
DIRECTOR'S SIGNATURE:	ae	Council District aff	ected:	1 11171	0 0 2012
May b		В			
For additional information contact:		Date and identifica	tion of prior au	thorizing	Council
	81-233-1889 81-233-1934	action: 06/30/2010 (0) 2010	0-0532		
AMOUNT & SOURCE OF FUNDING:		Prior appropriation	ıs:		
N/A 06/30/2010			\$	3,887,592.00	
		HAS Arpt Improver	nent (8011)		
The contractor, The Gonzalez Group, L \$3,478,830.00 for expansion of Termina During construction inspection services (HAS). The final amount of the contract, includ is 4.57 percent more than the original conformation of the contract of the contract.	al A North, Gate A3 a were provided by At ing Change Order No ontract amount and le etermined at the time	at George Bush Interce kins (formerly PBS&J ss.1-7 in the amount of ss than the original 5 p of design and necessi	ontinental Airportinental Airportinental Airportinental State of \$159,115.50, is percent contingentated additional visual stated additional visual states.	t/Houston uston Airp s \$3,637,9 ncy. The work, suc	o (IAH). port System 246.00, which changes were has utilities
relocation, additional fuel line demolitic additional work related to elevator and e		ifing, revised framing	for control room	, lighting	revisions, and
The Gonzalez Group, LP achieved a 25. Opportunity awarded The Gonzalez Gro			The HAS Office	ce of Bus	iness
	DPA110000	ITHODISATION		Marada santa s	
Finance Bons describe	·	THORIZATION	Other Authoria	vation:	- MPC
Finance Department:	Other Authorizatio	11;	Other Authoriz	auon:	

TO: Mayor via City Secretary

REQUEST FOR COUNCIL ACTION

I FOR COUNCIL ACTION		
	Page	Agenda Item
	1 of 2	Ĝ
Origination Date		Agenda Date
5/22/12	į	MAY 3 0 2012
Council District affected	d: C	
Ordinance No. 2010 0955	Dotad Name	
tment recommends appro n Times Construction, Inc. f 7% contingency.		
ng Required	Finance Budg	jet:
6) 4502)		
	Origination Date 5/22/12 Council District affected Date and identification of Council action: Ordinance No. 2010-0858 tment recommends approant Times Construction, Inc. for the contingency.	Page 1 of 2 Origination Date 5/22/2 Council District affected: C Date and identification of prior author Council action: Ordinance No. 2010-0855, Dated Novement recommends approval of final continues Construction, Inc. for Memorial Page (2006) Times Construction, Inc. for Memorial Page (2006) Required Finance Budge (2006)

SPECIFIC EXPLANATION: The General Services Department recommends that City Council approve the final contract amount of \$1,226,525.23 or 6.93% over the original contract amount, accept the work and authorize final payment to Times Construction, Inc. for construction services in connection with the Memorial Park Greenhouse for the Parks and Recreation Department. This project qualified for Hurricane lke funding because the existing greenhouse was severely damaged by the hurricane.

PROJECT LOCATION: 6501 Memorial Drive (492K)

PROJECT DESCRIPTION: The project demolished the existing 3,000 square foot greenhouse and replaced it with an 8,500 square foot pre-fabricated greenhouse; installed a new pre-fabricated restroom building for maintenance personnel; provided utility work and an outdoor education area with a cistern for rainwater collection, seat walls and planting areas.

Clark Condon Associates, Inc. was the project design consultant and the General Services Department was the construction manager for the project.

CONTRACT COMPLETION AND COST: The contractor completed the project within 347 days: the original contract time of 180 days, plus 167 days approved by Change Orders. The final cost of the project including Change Orders is \$1,226,525.23, an increase of \$79,525.23 over the original contract amount.

REC	UIRE	D AU	THO	RIZA	ΓΙΟΝ

CUIC #25PARK169

М

General Services Department:

Parks and Recreation Department:

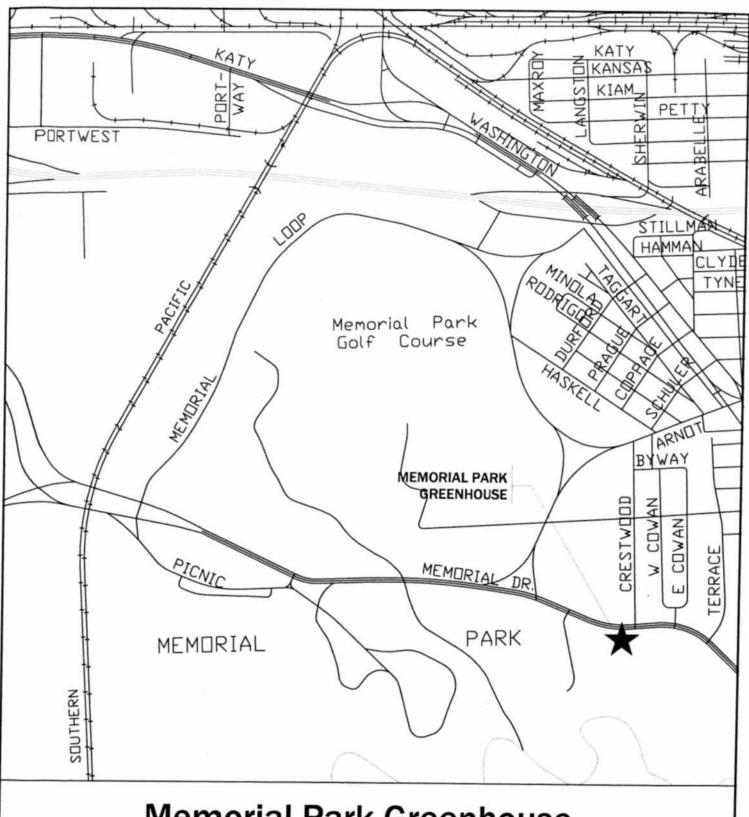
Richard A. Vella

Chie of Design & Construction Division

Joe Turner

Director

Date	Subject: Accept Work Times Construction, Inc. Memorial Park Greenhouse WBS No. F-000714-0001-4 WBS No. D-000IKE-0001-4	Originator's Initials LJ	Page 2 of 2
line, which expanded relocated greenhous expansion leaking ganew exit ligthe plantin	S CHANGE ORDERS: Change Orders 1-6 repaired heaters and instates; abandoned an existing sanitary system and installed a new system; in necessitated re-permitting; removed asphalt, removed concrete slathe planting beds; relocated underground communications lines; revise electrical service line to the new restroom facility; added select fill; see fans; installed French drains; relocated gas and water lines; clear and control joints, added site drainage improvements; provided testings lines; extended waterline for site irrigation; provided electrical lines to ght and roll-up door at the existing head house; added concrete pavements garea; provided granite gravel and mulch at the educational area; upgranded non-compensable days to the contract.	investigated tie-ins to sar ab; added sidewalks, bed the size of the water st provided additional conned out storm sewer dra g of the existing gas line preplacement light fixture	nitary sevollards a corage tactrols to tains; add s; replaces; install
500000	ARTICIPATION: The contract contained a 7% MBE goal and a 5% SE Opportunity, the contractor achieved 15.45% MBE participation and n outstanding rating.	BE goal. According to th 7.08% SBE participation	e Office n and wa
M:RAV:JLN	LJ:CP:bo		
Marta Cri sa Johnson,	nejo, Jacquelyn L. Nisby, Calvin Curtis, Mark Ross, Luci Correa, Carlecia D. V Martha Leyva, Christopher Gonzales, File 1108	Wright, Morris Scott, Gabrie	el Mussio



Memorial Park Greenhouse 6501 Memorial Dr. Houston, TX 77007

COUNCIL DISTRICT "C"

KEYMAP No. 492K

TO: Mayor via City Secretary REQUEST	FOR COUN	CIL ACTION				
SUBJECT: Accept Work for Wastewater Collection System Rehabilitation and Renewal, WBS No. R-000266-0146-4, Feb. 4235-47	m (Category	Page 1 of <u>1</u>	Agenda Item		
FROM (Department or other point of origin): Department of Public Works and Engineering	1	rigination Date 5/24/12 Agenda Date MAY 3 0 20				
Council District affected: A, B, C, D, E, F, G, H, I (A,B,C,D,E,F,G,H,I,J,K) Or additional information contact: Date and identification of prior such as in the contact						
A. James Millage / Senior Assistant Director Phone: (713) 641-9566	(713) 641-9566 Date and identification of prior authorizing Council action: 10/27/10, Ordinance No. 2010-836					
RECOMMENDATION: (Summary) Pass a motion to approve the final contract amount of \$1,383, the work, and authorize final payment. Amount and Source of Fundings No addition 15 at the contract of the state of the contract of t						
Amount and Source of Funding: No additional funding is re Water and Sewer System Consolidated Construction Fund No	equired. (Orig . 8500)	ginal appropriation of \$.P. 5/11/2019	1,473,797.0	0 from the		
PROJECT NOTICE/JUSTIFICATION: This project was was required to renew/replace various deteriorated neighborholity.	part of the Nood collection	eighborhood Sewer Re systems on an emerge	chabilitation ency basis th	Program and hroughout the		
DESCRIPTION/SCOPE: This project consisted of sanitary awarded to Texas ReExcavation, L.C. with an original contract 12/21/10 and the project had 540 calendar days for completion.	sewer rehabili ct amount of	tation by point repair r \$1,384,568.40. The No	method. The	e project was		

LOCATION: The project is located in Council Districts A, B, C, D, E, F, G, H, I.

CONTRACT COMPLETION AND COST: The Contractor, Texas ReExcavation, L.C., has completed the work under the contract within the contract time. The final cost of the project, including overrun and underrun of estimated bid quantities, will be \$1,383,833.73 a decrease of \$734.67 or 0.053% under the original contract amount.

M/WSBE PARTICIPATION: The M/WSBE goal for this project was 21%. According to Office of Business Opportunity, the actual participation was 39.64%. The contractor was awarded an "Outstanding" rating.

DWK:JC:AJM:OS:SM:TC:tc

Attachments

cc: Marta Crinejo A. James Millage

Carl Smitha, P.E.

File No. 4235-47

REQUIRED AUTHORIZATIO		CUIC ID# 20AJM269
Finance Department:	Other Authorization: 05/09/12	Other Authorization: Jun Chang, P.E., D. WRE, Deputy Director Public Utilities Division

Page 1 of 12

Wastewater Collection System Rehabilitation and Renewal Work Order Report File No. 4235-47

IMS W.O.	Street	Stroot No.		rile No. 4235-47	235-47						
Date	Š.		Work Type	Issue Date	Repair Date	Concrete Or	Landscape	مرامواي			
						Asphalt Date	Date	Date	ney Map		2012 Council
12/23/2010	$\perp \perp$	2926 DURBAN	Point Renair-Sewer Connection	9						Districts	Districts
12/12/2010		6500 TIDWELL RD	-, ,	12/28/2010 12/30/10	12/30/10	N/A	01/10/11	04/40/44			(Mew)
1/4/2011	4	9740 LONGBRANCH	Point Repair - Sewer Main Line	1/4/2011 01/06/1	01/06/11	7/11	A/A	01/28/11	449M		A
1/6/2011	4	7360 SCHULLER		1/6/2011 01/10/11	01/10/11	N/A	01/24/11	01/24/4			O
1/8/2011		10032 SUSSEX	Point Donoir Comer Lateral	1/10/2011 01/22/11	11/22/11	4/11	02/24/14	00/25/44			
1/11/2011	4	1127 SHIRKMERE	Point Bongir Comment	1/11/2011 01/13/11	11/13/11		N/A	04/23/11		A	
1/13/2011		6726 INWOOD WEST DR	Point Densir Sewer Main Line	1/18/2011	01/31/11		V/V	03/04/44			_
1/8/2011		10814 WARWANA	Point Dengir C	1/18/2011 01/27/11	11/27/11		01/31/44	03/01/11			
1/12/2011	Н	9610 RAILTON	Point Repair - Sewer Main Line	1/19/2011 01/26/11	11/26/11		04/24/44	01/31/11			
1/18/2011	Ц	2007 RAINLILY	Inchall Manuel Connection	1/19/2011 01/22/11	11/22/11		04/24/44	01/31/11		A	
1/22/2011	-	2715 TRIWAY	Doint Boosin C	1/21/2011 02/22/11	2/22/11	5/11	11/12/10			A	
1/24/2011		10419 BARWOOD	Point Repair - Sewer Main Line	1/24/2011 01/29/11	1/29/11					A	
2/16/2011	_	11415 PECAN CREEK DR	Point Repair-Sewer Connection	2/11/2011 02/21/11	2/21/11					A	
2/20/2011		834 JUDIWAY	Point Repair-Sewer Connection	2/18/2011 02/21/11	2/21/11					A	
2/20/2011	_	10310 LONDONDERRY DR	Point Repair - Sewer Main Line	2/25/2011 03/03/11	3/03/11		11/8			A	
3/1/2011	1702 SPUR	SPUR	Point Repair-Sewer Connection	2/25/2011 03/03/11	3/03/11	C/N				A	
3/1/2011	7937 F	7937 RIDGEVIEW	Point Repair - Sewer Lateral	3/3/2011 03/09/11	3/09/11					A	
3/2/2011	L	STORY	Point Repair-Sewer Connection	3/3/2011 03/09/11	3/09/11						
3/3/2011		INDYANN	Point Repair-Sewer Connection	3/8/2011 0:	03/09/11				451S /		
3/3/2011		1826 CRYSTAI CT	Point Repair-Sewer lateral	3/8/2011 03/15/11	3/15/11				451Y		
3/3/2011	4402 F	4402 FRONTIER OR	Point Repair - Sewer Lateral	3/8/2011 03/15/1	3/15/11						
3/4/2011	51101	5110 VERDOME	Point Repair - Sewer Lateral	3/8/2011 CANCE	ANCELLED	03/22/11	:2/11		452S A		
3/17/2011	8555 F	8555 FRIENDSHIP	Point Repair-Sewer Connection	3/16/2011 CANCEL	ANCELLED						I
3/19/2011	1439 C	1439 CURTIN	Point Repair - Sewer Main Line	3/23/2011 03/29/1	11_			-	451G A	0	
3/30/2011	5819 JIM	N	Point Repair-Sewer Connection	3/24/2011 03/28/11	3/28/11		1/11		450R		
3/31/2011	1339 W	3RD CT	Point Repair - Sewer Main Line	4/4/2011 04/06/11	1/06/11	Z A			452K	0	
4/12/2011	1834 M			4/4/2011 04	04/05/11				451K		
4/12/2011	4411C	FR	Point Repair - Sewer Main Line	4/14/2011 04/19/1	1/19/11	7/44					
4/15/2011	1639 F,		Point Repair-Sewer Connection	4/18/2011 C/	CANCELLED		04/2//11			O	
5/6/2011	1711 L		Point Dear - Sewer Main Line	4/19/2011 04/25/1	1/25/11		0.14.4	_			
5/11/2011	1703 E		Point Doggir Cower Lateral	5/10/2011 05/12/11	1/12/11		T		451Z A		
5/11/2011	1506 D		Point Doggie Sewer Lateral	5/13/2011 05/18/11	1/18/11	7/11	T				
5/18/2011	6443 LI	4	Point Dogg: Sewer Main Line	5/13/2011 05/16/1	716/11		0,44				
5/19/2011	2017 JC		Point Dent - Sewer Lateral	5/20/2011 05/25/1	/25/11		Ī				
_	3810 B,	STOR	Point Repair - Sewer Lateral	5/20/2011 05/23/11	/23/11					∢	
	11526 W	(HOLLOW	Point Repair - Sewer Lateral	5/26/2011 06/03/11	/03/11				451T A		
Н	4300 ELLA		Point Repair - Sewer Main Line	5/31/2011 06/06/1	/06/11	8/11					
6/6/2011	1611 M	DE PARK	r ulil Repair - Sewer Lateral	6/8/2011 06/14/1	/14/11		11/0				
6/7/2011	3600 ALBA		Point Repair - Sewer Lateral	6/9/2011 06/10/11	/10/11		N/A			O	
6/8/2011	1642 EBONY	<u> </u>	Politi Repair - Sewer Main Line	6/9/2011 06/14/11	/14/11	7/44			446Z	٨	
			Ironn Repair-Sewer Connection	6/13/2011 06/13/11	/13/11		T		452Q A	ပ	
							00/29/11	06/29/11 4	452N A	ပ	
				Page 1 of 12	_						

•
•
(
ď
- 5
ç

SASIG HARDNAY Point Repair - Sewer Lateral 67742011 (0671471 NUA 2017 WAKEFIELD DR Point Repair - Sewer Lateral 67742011 (0671471 NUA 923 (GARDENOD Point Repair - Sewer Lateral 67742011 (0671471 NUA 923 (GARDENOD Point Repair - Sewer Lateral 67742011 (067171 NUA 1302 (ASTOS) Point Repair - Sewer Lateral 6722011 (067171 NUA 3815 (EMON TREE Point Repair - Sewer Lateral 6722011 (CANCELLED NUA 3820 (HIGGENIEW) Adjust Mannle to Grade 6722011 (CANCELLED NUA 3820 (HIGGENIEW) Adjust Mannle to Grade 6722011 (CANCELLED NUA 3820 (HIGGENIEW) Point Repair - Sewer Lateral 6722011 (CANCELLED NUA 3820 (LONGENIEW) Point Repair - Sewer Lateral 6722011 (CANCELLED NUA 3820 (LONGENIEW) Point Repair - Sewer Lateral 1672011 (CANCELLED NUA 430 (FARBANK) Point Repair - Sewer Lateral 1672011 (CANCELLED NUA 430 (FARBANK) Point Repair - Sewer Lateral 1672011 (CANCELLED NUA 430 (FARBANK) Poi	Date	No.	eddi ilda	Issue Date Repair Date	te Concrete Or Asphalt Date	Landscape Date	e Closing Date	Key Map	2011 Council	2012 Council
1 220 GARDENIA Point Repair - Sewer Lateral 61442011 6074411 NIA Point Repair - Sewer Lateral 61442011 6074411 NIA Point Repair - Sewer Lateral 61442011 6074511 NIA Point Repair - Sewer Lateral 6142011 6074511 NIA Point Repair - Sewer Lateral 6142011 6074511 NIA Point Repair - Sewer Lateral 6172011 6074511 NIA Point Repair - Sewer Lateral 6172011 6072011	6/2/2011	$oxed{oxed}$	Point Repair - Sewer Lateral	6/14/2011 06/15/11					Districts (Old)	Districts (New)
1320 GARDERNA POINT Repair - Sewer Lateral 6142011 6622711 NuA 1320 GARDERNA POINT Repair - Sewer Lateral 6142011 6152711 NuA 1320 GARDERNA POINT Repair - Sewer Lateral 6152011 6152711 NuA 1320 GARDERNE POINT Repair - Sewer Lateral 6152011 6152711 NuA 1320 GARDERNE POINT Repair - Sewer Lateral 6202011 6122711 NuA 1320 GARDERNE POINT Repair - Sewer Lateral 6202011 6122711 NuA 1320 GARDERNE POINT Repair - Sewer Lateral 6202011 6122711 NuA 1320 GARDERNE POINT Repair - Sewer Lateral 6202011 6122711 NuA 1320 GARDERNE POINT Repair - Sewer Lateral 6202011 612011 6	6/9/2011	\perp	Point Repair - Sewer Main Line	6/14/2011 06/14/11	N/A	06/20/11	06/20/11	451G		
1352 478.0 ST. Point Repair Sewer Lateral 61142011 175.2 478.0 ST. 1300 MARKA Point Repair Sewer Lateral 61152011 6615111 NIA 1301 MARKA Point Repair Sewer Lateral 6122011 6615111 NIA 1302 MARKA Point Repair Sewer Lateral 6122011 6615111 NIA 1302 MARKA Point Repair Sewer Lateral 6122011 6052811 NIA 1302 MARKA Point Repair Sewer Lateral 6122011 6052811 NIA 1303 MARKA Point Repair Sewer Lateral 6122011 6072811 NIA 1303 MARKA Point Repair Sewer Lateral 61202011 6072811 NIA 1303 MARKA Point Repair Sewer Lateral 61202011 6072811 NIA 1303 MARKA Point Repair Sewer Lateral 61202011 6072811 NIA 1303 MARKA Point Repair Sewer Lateral 61202011 6072811 NIA 1304 MARKA Point Repair Sewer Lateral 61202011 6072811 NIA 1304 MARKA Point Repair Sewer Lateral 1102011 6072811 NIA 1305 MARKA Point Repair Sewer Lateral 1102011 6072811 NIA 1406 MARKA Point Repair Sewer Lateral 1102011 6072811 NIA 1506 MARKA Point Repair Sewer Lateral 1102011 6072811 NIA 1506 MARKA Point Repair Sewer Lateral 1102011 6072811 NIA 1506 MARKA Point Repair Sewer Connection 1102011 6072811 NIA 1506 MARKA Point Repair Sewer Connection 1102011 6072811 NIA 1506 MARKA Point Repair Sewer Connection 1102011 6072811 NIA 1506 MARKA Point Repair Sewer Connection 1102011 6072811 NIA 1506 MARKA Point Repair Sewer Lateral 2772011 607211 MARKA 1506 MARKA Point Repair Sewer Main Line 2772011 607211 MARKA 1506 MARKA Point Repair Sewer Main Line 2772011 607211 MARKA 1506 MARKA Point Repair Sewer Main Line 2772011 607211 607211 607211 607211 1506 MARKA Point Repair Sewer Main Line 2772011 607211 6072011 6072011 6072011 6072011 6072011 6072011 6072011 6	6/10/2011	L	Point Repair - Sewer Lateral	6/14/2011 06/21/11	N/A	06/17/11	06/20/11	451M	A	
1300 W45RD	6/14/2011	L	Point Repair - Sewer Lateral	6/14/2011 TRANSFERRED	N/A	07/05/11	07/05/11	488B		
11 3315 EMONTREE Point Repair - Sewer Lateral 6715/2011 6072/2011 NIA 2020 BALALOK Point Repair - Sewer Lateral 6722/2011 67	6/15/2011	L	Point Repair - Sewer Lateral		106/45/44	A/A	7/6/2011	452L		0
1200 RIDGEVIEW Adjust Mannels to Grade 67202011 6620711 NIA NIA 11 8001 RIDGEVIEW Adjust Mannels to Grade 67202011 6702011 NIA NIA MA MA MA MA MA MA MA	6/15/2011	L		6/15/2011 06/15/11	11/0/19/11	A/A	06/16/11	452K		
11 3220 BIALOCK ProfUSI Manhole to Grade 6/22/2011 (GANCELLED NA 11 3220 BIALOCK FOUR Repair - Sewer Lateral 6/22/2011 (GAS2N1T) INIA 11 3220 LOLUMISTOREST DR Adjust Manhole to Grade 6/22/2011 (GAS2N1T) INIA 11 8201 LAMONTE LIL Point Repair - Sewer Lateral 6/30/2011 (GY0611) INIA 11 8202 LONG-SHOSE DR Point Repair - Sewer Lateral 6/30/2011 (GY0611) INIA 11 8201 LONG-SHOSE DR Point Repair - Sewer Lateral 1/30/2011 (GY0611) INIA 11 8202 LONG-SHOSE Point Repair - Sewer Lateral 1/30/2011 (GY0611) INIA 11 8202 LOLUS CONDEROR Point Repair - Sewer Lateral 1/30/2011 (GY0611) INIA 1 4201 FALZEBROOK Point Repair - Sewer Lateral 1/10/2011 (GY1811) INIA 1 4201 FALZEBROOK Point Repair - Sewer Main Line 1/10/2011 (GY1811) INIA 1 550 LVANNE Point Repair - Sewer Main Line 1/10/2011 (GY1811) INIA 1 550 LVALDER Point Repair - Sewer Main Line 1/10/2011 (GY1811) INIA	6/21/2011	L	Point Repair - Sewer Main Line	6/20/2011 06/27/11	VIV	N/A	06/16/11	452K		
11 5202 AUTUMN FOREST DR	6/21/2011	L	Adjust Manhole to Grade	6/22/2011 CANCELLED	VIN	N/A	06/27/11	4117		A
1 3054 LAMÖNTE LN	6/6/2011	5926 AUTUMN FOREST	Point Repair - Sewer Lateral	6/22/2011 06/28/11	N/A	N/A	7/5/2011	451S		A
11 2302 LOUELLEN Fount Repair - Sewer Main Line 6/30/2011 07/06/11 NIA 12 302 LONGEREN Point Repair - Sewer Lateral 6/30/2011 07/06/11 NIA 10 302 BLAND Point Repair - Sewer Lateral 6/30/2011 07/06/11 NIA 14 300 FAIRBANKS Point Repair - Sewer Lateral 1/32/12/2010 07/06/11 NIA 14 300 FAIRBANKS Point Repair - Sewer Lateral 1/32/12/2010 07/06/11 NIA 15 501 INATO RUSSELL Point Repair - Sewer Lateral 1/30/2011 07/02/11 NIA 15 501 INATO RUSSELL Point Repair - Sewer Lateral 1/30/2011 07/20/11 NIA 15 501 INATO RUSSELL Point Repair - Sewer Lateral 1/30/2011 07/20/11 NIA 15 501 INATO RUSSELL Point Repair - Sewer Lateral 1/30/2011 07/20/11 NIA 15 501 INATO RUSSELL Point Repair - Sewer Connection 1/11/20/11 NIA 15 501 INATO RUSSELL Point Repair - Sewer Main Line 1/30/20/11 07/20/11 NIA 15 502 INATO RUSSELL Point Repair - Sewer Main Line 1/30/20/11 07/20/11 NIA 15 501 INATO RUSSELL Point Repair - Sewer Main Line 1/30/20/11	6/23/2011	954 LA MONTE I N	Adjust Manhole to Grade	6/22/2011 06/27/11	VA.	06/29/11	06/29/11	450P		A
8002 LONGRIDGE DR	6/24/2011	2302 LOU ELLEN	Point Repair - Sewer Main Line	6/30/2011 07/06/11	V/N	N/A	06/27/11	451B	A	O
8300 LONG-POINT RD Point Repair - Sewer Lateral 6/30/2011 07/10/11 NUA NUA 1/30/2012 07/2012 07/2011 07/2012 07/	6/24/2011	8002 LONGRIDGE DR	Point Repair - Sewer Lateral	6/30/2011 07/05/11	07/40/44	A/A	07/06/11	452L	A	O
1302 BLAND	6/26/2011		Point Depail - Sewer Lateral	6/30/2011 07/01/11	N/A	V/14	07/19/11	452N		O
1302 BLAND Fount Repair - Sewer Lateral 122/12010 127/22010 NA 14 300 FRBANKS Point Repair - Sewer Lateral 1/5/22011 CANCELLED NIA 16 106 LAVENOER Point Repair - Sewer Lateral 1/10/2011 1/10/2011 NIA 1 214 GLAZEBROOK DR Point Repair - Sewer Lateral 1/10/2011 1/10/2011 NIA 1 214 GLAZEBROOK DR Point Repair - Sewer Lateral 1/10/2011 NIA NIA 1 175 GLAZEBROOK Point Repair - Sewer Main Line 1/10/2011 NIA NIA 1 175 GLAZEBROOK Point Repair - Sewer Main Line 1/10/2011 01/2011 01/2011 1 175 GLAZEBROOK Point Repair - Sewer Main Line 1/10/2011 01/2011 01/2011 1 175 GLAZEBROOK Point Repair - Sewer Main Line 1/10/2011 01/2011 01/2011 1 8800 PRAIRIE VIEW DR Point Repair - Sewer Main Line 1/10/2011 01/2011 01/2011 1 8400 ILAND Point Repair - Sewer Main Line 1/10/2011 01/10/2011 01/2011 1 8410 ILAND Point Repair - Sewer Main Line 2/18/2011	12/18/2010		Politi Repail-Sewer Connection	6/30/2011 07/05/11		Y/N	07/01/11	451S	A	
1 4300 FARBANKS FOUR Repair - Sewer Lateral 115/2011 CANCELLED NAA 1 6106 LAZEBROCK DR Point Repair - Sewer Lateral 17/10/2011 01/18/11 NIA 2 14 0LAZEBROCK DR Point Repair - Sewer Lateral 17/10/2011 01/18/11 NIA 1 4701 RUSSELL Point Repair - Sewer Connection 17/10/2011 01/18/11 NIA 1 5501 WAYNE Point Repair - Sewer Connection 17/10/2011 01/20/11 NIA 1 5502 MINDEN Point Repair - Sewer Connection 17/10/20/11 01/20/11 NIA 1 5506 MINDEN Point Repair - Sewer Connection 17/10/20/11 01/20/11 NIA 1 500 PRARIE VIEW DR Point Repair - Sewer Main Line 17/10/20/11 01/20/11 NIA 1 500 PRARIE VIEW DR Point Repair - Sewer Main Line 17/20/20/11 01/20/11 NIA 1 450 LYONS Point Repair - Sewer Main Line 17/20/20/11 01/20/11 NIA 1 502 FITCH Point Repair - Sewer Main Line 27/20/11 02/11/11 NIA 1 502 FITCH Point Repair - Sewer Main Line 27/20/11 02/11/11 NIA 1 502 FITCH Point Repair - Sewer Main Line 27/20/11 02/11/11 NIA	12/31/2010		Point Repair - Sewer Lateral	12/21/2010 12/22/2010		N/A	- 1	451S	A	
6106 LAVENDER Front Repair - Sewer Lateral 1/10/2011 CANCELLED NIA 2701 ROLAZEBROOK DR Point Repair - Sewer Lateral 1/10/2011 0/10/2011 NIA 1701 ROLAZEBROOK DR Point Repair - Sewer Connection 1/10/2011 0/10/2011 NIA 1702 CALAZEBROOK Point Repair - Sewer Main Line 1/10/2011 0/10/2011 0/10/2011 0/10/2011 15202 MINDEN Point Repair - Sewer Main Line 1/10/2011 0/10/2011 0/10/2011 0/10/2011 15206 LA JOLLA Point Repair - Sewer Main Line 1/10/2011 0/10/2011 0/10/2011 0/10/2011 15206 LA JOLLA Point Repair - Sewer Main Line 1/10/2011 0/10/2011 0/10/2011 0/10/2011 15206 LA JOLLA Point Repair - Sewer Main Line 1/10/2011 0/10/2011 0/10/2011 0/10/2011 15206 LA JOLLA Point Repair - Sewer Main Line 1/10/2011 0/10/2011 0/10/2011 0/10/2011 15206 LA JOLLA Point Repair - Sewer Main Line 1/10/2011 0/10/2	1/4/2011	4300 FAIRBANKS		1/5/2011 CANCELLED		N/A	인	494E		
1 214 GLAZEBROOK DR Front Repair - Sewer Lateral 1/10/2011 [01/2811 NIA 1 470 ILLARDA KUSSELL Point Repair - Sewer Lateral 1/10/2011 [01/2811 NIA 1 470 ILLARD Point Repair - Sewer Lateral 1/10/2011 [01/2811 NIA 1 75 GLAZEBROOK Point Repair - Sewer Main Line 1/11/2011 [01/2811 NIA 1 5501 MANDEN Point Repair - Sewer Connection 1/11/2011 [01/2811 NIA 1 5502 MINUEN Point Repair - Sewer Connection 1/19/2011 [01/2811 NIA 1 5502 MINUEN Point Repair - Sewer Connection 1/19/2011 [01/2811 NIA 1 8800 PRAIRIE VIEW DR Point Repair - Sewer Main Line 1/19/2011 [01/2811 NIA 1 8800 PRAIRIE VIEW DR Point Repair - Sewer Main Line 1/19/2011 [02/17/11 NIA 1 8800 PRAIRIE VIEW DR Point Repair - Sewer Lateral 2/1/2011 [02/17/11 NIA 1 8801 LARIA KOPE Point Repair - Sewer Lateral 2/18/2011 [02/17/11 NIA 1 802 LAND HERS Point Repair - Sewer Main Line 2/18/2011 [02/17/11 NIA 1 804 N GREEN RIVER DR Point Repair - Sewer Main Line 2/18/2011 [02/17/11	1/7/2011	6106 LAVENDER		1/5/2011 CANCELLED		N/A		412X		
1 4701 RUSSELL Point Repair - Sewer Lateral 11002011 01/28/11 N/A 1 5501 WAYNE Point Repair - Sewer Connection 111/2011 01/20/11 0/128/11 N/A 1 5502 MINDEN Point Repair - Sewer Main Line 1/18/2011 01/23/11 N/A 1 5502 MINDEN Point Repair - Sewer Connection 1/18/2011 01/23/11 N/A 1 6202 MINDEN Point Repair - Sewer Connection 1/18/2011 01/23/11 N/A 1 8800 PRAIRIE VIEW DR Point Repair - Sewer Main Line 1/18/2011 01/31/11 N/A 1 840 PRAIRIE VIEW DR Point Repair - Sewer Main Line 1/31/20/11 0/31/11 N/A 1 420 HOMESTEAD Point Repair - Sewer Main Line 1/31/20/11 0/31/11 0/30/1/11 1 420 HOMESTEAD Point Repair - Sewer Lateral 2/12/20/11 0/31/11 0/30/1/11 1 450 HOFFMAN Point Repair - Sewer Lateral 2/12/20/11 0/2/1/11 0/30/1/11 1 501 LYONS Point Repair - Sewer Main Line 2/18/20/11 0/2/2/11 0/30/1/11 1 502 FITCH Point Repair - Sewer Main Line 2/18/20/11 0/2/2/11 0/30/1/11 1 501 LARA ROBOR REPAIR - Sewer Main Line 2/18/20/11 0/2/2	1/7/2011	214 GLAZEBROOK NP	Point Repair - Sewer Lateral	1/10/2011 01/18/11		N/A	-			
1 5501 WAYNE Pipe Busting 1 175 GLAZEBROOK Pipe Busting 1/11/2011 01/20/11 NIVA 1 5602 MINDEN Point Repair - Sewer Main Line 1/11/20/11 01/20/11 01/28/11 1 5602 MINDEN Point Repair - Sewer Connection 1/19/20/11 01/20/11 NIVA 1 5502 MINDEN Point Repair - Sewer Main Line 1/19/20/11 01/20/11 NIVA 1 8800 PRARITE VIEW DR Point Repair - Sewer Main Line 1/19/20/11 01/20/11 NIVA 1 8400 PRARITE VIEW DR Point Repair - Sewer Main Line 1/19/20/11 01/28/11 NIVA 1 8400 PRARITE VIEW DR Point Repair - Sewer Main Line 1/21/20/11 01/28/11 NIVA 1 8500 RACET RIVER Point Repair - Sewer Main Line 1/21/20/11 02/21/11 NIVA 1 4300 L YONS Point Repair - Sewer Main Line 2/1/20/11 02/21/11 NIVA 1 502 FITCH Point Repair - Sewer Main Line 2/1/20/11 02/22/11 NIVA 1 502 FITCH Point Repair - Sewer Main Line 2/1/20/11 02/22/11 NIVA 1 502 FITCH Point Repair - Sewer Main Line 2/1/20/11 02/22/11 NIVA 1 400 SCHWEIKHARDT	1/8/2011	4701 RUSSEI I	Point Repair - Sewer Lateral	1/10/2011 01/28/11		01/31/11		4540	В	
175 GLAZEBROOK Point Repair Sewer Main Line 1/11/2011 01/20/11 01/28/11 15002 MINDEN Point Repair Sewer Connection 1/18/2011 01/23/11 0/128/11 15006 LA JOLLA Point Repair Sewer Connection 1/19/2011 01/23/11 N/A 15006 LA JOLLA Point Repair Sewer Connection 1/19/2011 01/22/11 N/A 18800 PRAIRE VIEW DR Point Repair Sewer Connection 1/26/2011 01/23/11 N/A 1426 HOMESTEAD Point Repair Sewer Main Line 1/26/2011 CANCELLED N/A 1430 LYONS Point Repair Sewer Main Line 1/31/2011 02/11/11 03/07/11 1430 LYONS Point Repair Sewer Main Line 1/31/2011 02/11/11 03/07/11 1400 SCHWEIKHARDT Point Repair Sewer Main Line 2/18/2011 02/22/11 N/A 1400 SCHWEIKHARDT Point Repair Sewer Main Line 2/18/2011 02/22/11 N/A 1400 SCHWEIKHARDT Point Repair Sewer Main Line 2/18/2011 02/22/11 N/A 1400 SCHWEIKHARDT Point Repair Sewer Main Line 2/18/2011 03/07/11 N/A 1452 CHISUM Point Repair Sewer Main Line 2/12/2011 03/07/11 N/A </td <td>1/11/2011</td> <td>5501 WAYNE</td> <td>Point Repair-Sewer Connection</td> <td>1/10/2011 01/22/11</td> <td></td> <td>N/A</td> <td></td> <td></td> <td></td> <td></td>	1/11/2011	5501 WAYNE	Point Repair-Sewer Connection	1/10/2011 01/22/11		N/A				
1 5602 MINDEN Point Repair - Sewer Main Line 1/18/2011 01/23/11 NIA 1 15206 LA JOLLA Point Repair-Sewer Connection 1/19/2011 01/23/11 NIA 1 8000 PRANIEC VIEW DR Point Repair-Sewer Connection 1/19/2011 01/23/11 NIA 1 8000 PRANIEC VIEW DR Point Repair-Sewer Main Line 1/26/2011 01/31/11 NIA 1 8600 PRANIEC VIEW DR Point Repair-Sewer Main Line 1/26/2011 01/28/11 NIA 1 8601 NGREEN RIVER Point Repair-Sewer Main Line 1/31/2011 02/17/11 NIA 1 8020 LANDESTEAD Point Repair-Sewer Main Line 1/31/2011 02/17/11 03/07/11 1 8020 LANDER Point Repair-Sewer Lateral 2/7/2011 02/17/11 03/07/11 1 502 LATCH Point Repair-Sewer Main Line 2/18/2011 02/12/11 NIA 1 400 SCHWEIKHARDT Point Repair-Sewer Main Line 2/18/2011 02/12/11 NIA 1 400 SCHWEIKHARDT Point Repair-Sewer Main Line 2/18/2011 03/07/11 NIA 1 400 SCHWEIKHARDT Point Repair-Sewer Main Line 2/18/2011 03/07/11 NIA 1 452 CHISUM Point Repair-Sewer Main Line 2/18/2011 03/07/11 <td>1/16/2011</td> <td>175 GLAZEBROOK</td> <td>Pipe Bursting</td> <td>1/11/2011 01/20/11</td> <td></td> <td>01/31/11</td> <td></td> <td>454T</td> <td>B</td> <td></td>	1/16/2011	175 GLAZEBROOK	Pipe Bursting	1/11/2011 01/20/11		01/31/11		454T	B	
15206 LA JOLLA Point Repair-Sewer Connection 1/19/2011 07/20/11 IVA 18800 PRAÍRIE VIEW DR Point Repair-Sewer Connection 1/19/2011 07/20/11 02/28/11 1 8800 PRAÍRIE VIEW DR Point Repair-Sewer Connection 1/26/2011 07/20/11 0/10/20/11 1 8640 NGREEN RIVER Point Repair-Sewer Connection 1/27/20/11 0/10/20/11 0/10/20/11 1 8640 NGREEN RIVER Point Repair-Sewer Connection 1/27/20/11 0/10/20/11 0/10/20/11 1 4300 LYONS Point Repair-Sewer Lateral 1/31/20/11 0/10/20/17/11 0/10/20/17/11 1 4301 LYONS Point Repair-Sewer Lateral 2/17/20/11 0/10/11/11 0/10/20/11/11 1 5021 FITCH Point Repair-Sewer Main Line 2/18/20/11 0/10/11/11 0/10/11 5021 FITCH Point Repair-Sewer Main Line 2/18/20/11 0/10/20/1/11 0/10/20/1/11 1400 SCHWEIKHARDT Point Repair-Sewer Lateral 2/22/20/11 0/10/11 0/10/20/1/11 818 CHATWOOD	1/15/2011	5602 MINDEN	Point Repair - Sewer Main Line	1/18/2011 01/31/11		N/A			B	
1 8800 PRAIRIE VIEW DR Froint Repair-Sewer Connection 1/19/2011 03/28/11 1 8800 PRARIE VIEW DR Foint Repair-Sewer Main Line 1/19/2011 01/23/11 NIA 1 8200 PRARIE VIEW DR Point Repair-Sewer Connection 1/15/2011 01/28/11 NIA 1 4300 LVONS Point Repair-Sewer Main Line 1/31/2011 02/17/11 03/07/11 1 5025 FITCH Point Repair-Sewer Connection 1/31/2011 02/17/11 03/07/11 1 5025 FITCH Point Repair-Sewer Main Line 1/31/2011 02/17/11 03/07/11 1 5025 FITCH Point Repair-Sewer Main Line 2/18/2011 02/17/11 03/07/11 1 400 SCHWEIKHARDT Point Repair-Sewer Main Line 2/18/2011 02/12/11 03/1/11 1 400 SCHWEIKHARDT Roint Repair-Sewer Main Line 2/18/2011 03/1/11 03/1/11 1 400 SCHWEIKHARDT Roint Repair-Sewer Lateral 2/18/2011 03/1/11 03/1/11 1 400 SCHWEIKEL Point Repair-Sewer Main Line 2/18/2011<	1/15/2011	15206 LA JOLLA	rount Repair-Sewer Connection	1/19/2011 01/28/11		04/04/11				
1 8800 PRAIRIE VIEW DR Front Repair - Sewer Main Line 1/19/2011 01/31/11 N/A 1 7426 HOMESTEAD Point Repair - Sewer Main Line 1/26/2011 CANCELLED N/A 4 840 LYONS Point Repair - Sewer Main Line 1/31/2011 CANCELLED N/A 4 517 HOFFMAN Point Repair - Sewer Main Line 1/31/2011 CANCELLED N/A 5025 FITCH Point Repair - Sewer Lateral 2/18/2011 02/17/11 03/07/11 5025 FITCH Point Repair - Sewer Main Line 2/18/2011 02/17/11 03/07/11 5025 FITCH Point Repair - Sewer Main Line 2/18/2011 02/22/11 N/A 5021 FITCH Point Repair - Sewer Main Line 2/18/2011 02/22/11 N/A 5021 FITCH Point Repair - Sewer Main Line 2/18/2011 02/22/11 N/A 8640 N GREEN RIVER DR Remove and Replace 2/22/2011 03/07/11 N/A 8818 CHATWOOD Point Repair - Sewer Main Line 2/25/2011 03/07/11 N/A 8620 HASHER Point Repair - Sewer Main Line 2/25/2011 03/07/11 N/A 8621 HEATHERSIDE Point Repair - Sewer Main Line 2/25/2011 03/07/11 N/A 9600	1/19/2011	8800 PRAIRIE VIEW DR	Point Repair-Sewer Connection	1/19/2011 01/22/11		01/31/11				
17426 HOMESTEAD Point Repair Sewer Connection 1/26/2011 CANCELLED INA 18640 NGREEN RIVER Point Repair Sewer Main Line 1/37/2011 01/2811 NI/A 4300 LYONS Point Repair Sewer Main Line 1/31/2011 02/17/11 03/07/11 1712 HOFFMAN Point Repair Sewer Lateral 2/7/2011 02/17/11 03/07/11 1712 HOFFMAN Point Repair Sewer Main Line 2/18/2011 02/12/11 NI/A 5021 FITCH Point Repair Sewer Main Line 2/18/2011 02/12/11 NI/A 5317 LAURA KOPPE Point Repair Sewer Main Line 2/18/2011 02/22/11 NI/A 5317 LAURA KOPPE Point Repair Sewer Main Line 2/18/2011 03/07/11 NI/A 8640 N GREEN RIVER DR Remove and Replace 2/22/2011 03/07/11 NI/A 8818 CHATWODD Point Repair Sewer Connection 2/25/2011 03/07/11 NI/A 8600 TALA Point Repair Sewer Connection 2/25/2011 03/07/11 NI/A 8600 TALA Point Repair Sewer Main Line 2/25/2011 03/07/11 03/07/11 848 DILLARD Point Repair Sewer Main Line 3/4/2011 03/07/11 03/07/11 848 DILLARD <td>1/25/2011</td> <td>8800 PRAIRIE VIEW DR</td> <td>Sewer</td> <td>1/19/2011 01/31/11</td> <td></td> <td>02/28/11</td> <td></td> <td></td> <td></td> <td></td>	1/25/2011	8800 PRAIRIE VIEW DR	Sewer	1/19/2011 01/31/11		02/28/11				
8640 N GREEN RIVER Fount Repair - Sewer Main Line 1/27/2011 01/28/11 N/A 4300 LYONS Point Repair - Sewer Main Line 1/31/2011 02/17/11 03/07/11 14517 HOFFMAN Point Repair - Sewer Main Line 1/31/2011 02/17/11 03/07/11 5025 FITCH Point Repair - Sewer Main Line 27/18/2011 02/17/11 03/07/11 5021 FITCH Point Repair - Sewer Main Line 27/18/2011 02/12/11 N/A 5031 LAURA KOPPE Point Repair - Sewer Main Line 2/18/2011 02/12/11 N/A 1400 SCHWEIKHARDT Point Repair - Sewer Main Line 2/18/2011 02/12/11 N/A 8318 WOODLYN Point Repair - Sewer Main Line 2/18/2011 02/12/11 N/A 8818 CHATWOOD Point Repair - Sewer Main Line 2/24/2011 03/07/11 N/A 8922 HEATHERSIDE Point Repair - Sewer Main Line 2/25/2011 03/07/11 N/A 9600 TALA Point Repair - Sewer Main Line 2/25/2011 03/07/11 N/A 9600 TALA Point Repair - Sewer Main Line 2/28/2011 03/07/11 03/07/11 9600 TALA Point Repair - Sewer Main Line 2/28/2011 03/07/11 03/07/1	1/25/2011	7426 HOMESTEAD	Pripe Bursting	1/26/2011 CANCELLED		N/A	=		B	
1300 LYONS Profit Repair - Sewer Main Line 1/31/2011 CANCELLED IVA 4300 LYONS Profit Repair - Sewer Main Line 1/31/2011 02/17/11 03/07/11 1732 CAROTHERS Point Repair - Sewer Lateral 2/7/2011 02/11/11 03/07/11 5025 FITCH Point Repair - Sewer Main Line 2/18/2011 02/22/11 N/A 5021 FITCH Point Repair - Sewer Main Line 2/18/2011 02/22/11 N/A 5021 FITCH Point Repair - Sewer Main Line 2/18/2011 02/22/11 N/A 5021 FITCH Point Repair - Sewer Main Line 2/18/2011 02/22/11 N/A 8640 N GREEN RIVER DR Remove and Replace 2/22/2011 03/07/11 N/A 8318 WOODLYN Remove and Replace 2/24/2011 03/07/11 N/A 8818 CHATWOOD Point Repair - Sewer Connection 2/25/2011 03/07/11 N/A 8922 HEATHERSIDE Point Repair - Sewer Main Line 2/28/2011 03/07/11 N/A 9600 TALA Point Repair - Sewer Lateral 3/4/2011 03/07/11 03/07/11 4100 MARKET Point Repair - Sewer Lateral 3/4/2011 03/07/11 04/05/11 848 DILLARD P	1/27/2011	8640 N GREEN RIVER	Point Repair-Sewer Connection	1/27/2011 01/28/11		14/A				
4517 HOFFMAN Foint Repair - Sewer Main Line 1/31/2011 02/17/11 03/07/11 7132 CAROTHERS Point Repair - Sewer Lateral 2/7/2011 02/11/11 03/07/11 5025 FITCH Point Repair - Sewer Main Line 2/18/2011 02/22/11 N/A 5021 FITCH Point Repair - Sewer Main Line 2/18/2011 02/22/11 N/A 5021 FITCH Point Repair - Sewer Main Line 2/18/2011 02/22/11 N/A 1400 SHWEIKHARDT Point Repair - Sewer Main Line 2/18/2011 03/02/11 N/A 8640 N GREEN RIVER DR Remove and Replace 2/22/2011 03/07/11 N/A 8818 CHATWOOD Point Repair - Sewer Main Line 2/25/2011 03/07/11 N/A 4524 CHISUM Point Repair - Sewer Main Line 2/25/2011 03/07/11 N/A 8922 HEATHERSIDE Point Repair - Sewer Lateral 2/25/2011 03/07/11 N/A 9600 TALA Point Repair - Sewer Lateral 3/4/2011 03/07/11 03/2011 4100 MARKET Point Repair - Sewer Lateral 3/4/2011 03/07/11 03/20/11 848 DILLARD Point Repair - Sewer Lateral 3/4/2011 03/07/11 04/05/11	1/30/2011	4300 LYONS		1/31/2011 CANCELLED			T		B B	
7132 CAROTHERS Foint Repair - Sewer Lateral 2772011 [02/11/11 03/07/11 5025 FITCH Foint Repair - Sewer Main Line 2/18/2011 [02/22/11 N/A 5021 FITCH Point Repair - Sewer Main Line 2/18/2011 [02/22/11 N/A 5317 LAURA KOPPE Point Repair - Sewer Main Line 2/18/2011 [02/22/11 N/A 1 4500 SCHWEIKHARDT Point Repair - Sewer Main Line 2/18/2011 [02/22/11 N/A 8640 N GREEN RIVER DR Remove and Replace 2/24/2011 [02/22/11 N/A 8818 CHATWOOD Point Repair - Sewer Lateral 2/25/2011 [03/07/11 N/A 4524 CHISUM Point Repair - Sewer Main Line 2/25/2011 [03/07/11 N/A 8922 HEATHERSIDE Point Repair - Sewer Lateral 2/25/2011 [03/07/11 N/A 9600 TALA Point Repair - Sewer Lateral 3/4/2011 [03/07/11 03/3/11 4100 MARKET Point Repair - Sewer Lateral 3/4/2011 [03/07/11 03/2/07/11 848 DILLARD Point Repair - Sewer Lateral 3/4/2011 [03/17/11 04/05/11	2/5/2011	4517 HOFFMAN		1/31/2011 02/17/11	7/11					
5025 FITCH Foint Repair - Sewer Main Line 277/2011 [02/11/11 IN/A 5021 FITCH Point Repair - Sewer Main Line 27/8/2011 [02/22/11 IN/A 5317 LAURA KOPPE Point Repair - Sewer Main Line 27/8/2011 [02/22/11 IN/A 8400 SCHWEIKHARDT Point Repair - Sewer Main Line 27/8/2011 [02/22/11 IN/A 8440 N GREEN RIVER DR Remove and Replace 2/24/2011 [02/22/11 IN/A 8818 CHATWOOD Point Repair - Sewer Lateral 2/25/2011 [03/07/11 IN/A 4524 CHISUM Point Repair - Sewer Main Line 2/25/2011 [03/07/11 IN/A 8922 HEATHERSIDE Point Repair - Sewer Lateral 2/25/2011 [03/07/11 IN/A 9600 TALA Point Repair - Sewer Lateral 3/4/2011 [03/07/11 IN/A 4100 MARKET Point Repair - Sewer Lateral 3/4/2011 [03/07/11 03/31/11 848 DILLARD Point Repair - Sewer Lateral 3/4/2011 [03/07/11 04/05/11	2/5/2011	7132 CAROTHERS	Point Dengir - Sewer Lateral	2/7/2011 02/11/11			T		В	
5021 FITCH Foint Repair - Sewer Main Line 2/18/2011 [02/22/11 N/A 15377 LAURA KOPPE Point Repair - Sewer Main Line 2/18/2011 [02/22/11 N/A 1400 SCHWEIKHARDT Point Repair - Sewer Main Line 2/2/8/2011 [02/22/11 N/A 840 N GREEN RIVER DR Remove and Replace 2/2/2011 [03/07/11 N/A 8818 CHATWOOD Point Repair - Sewer Connection 2/25/2011 [03/07/11 N/A 8922 HEATHERSIDE Point Repair - Sewer Main Line 2/25/2011 [03/07/11 N/A 8922 HEATHERSIDE Point Repair - Sewer Main Line 2/25/2011 [03/07/11 N/A 9600 TALA Point Repair - Sewer Lateral 3/4/2011 [03/07/11 N/A 4100 MARKET Point Repair - Sewer Main Line 3/4/2011 [03/07/11 03/31/11 848 DILLARD Point Repair - Sewer Lateral 3/4/2011 [03/07/11 04/05/11 848 DILLARD Point Repair - Sewer Lateral 3/4/2011 [03/17/11 N/A	2/15/2011	5025 ГІТСН		2/7/2011 02/11/11		02/15/14				
5317 LAURA KOPPE Point Repair - Sewer Main Line 2/18/2011 02/22/11 N/A 1400 SCHWEIKHARDT Point Repair - Sewer Main Line 2/18/2011 02/22/11 N/A 8640 N GREEN RIVER DR Remove and Replace 2/24/2011 03/01/11 N/A 8318 WOODLYN Point Repair - Sewer Lateral 2/25/2011 03/07/11 N/A 4524 CHISUM Point Repair - Sewer Main Line 2/25/2011 03/07/11 N/A 8922 HEATHERSIDE Point Repair - Sewer Main Line 2/25/2011 03/07/11 N/A 9600 TALA Point Repair - Sewer Lateral 3/4/2011 03/07/11 N/A 4400 MARKET Point Repair - Sewer Main Line 3/4/2011 03/07/11 03/26/11 848 DILLARD Point Repair - Sewer Lateral 3/1/2011 03/17/11 N/A 848 DILLARD Point Repair - Sewer Lateral 3/8/2011 03/17/11 N/A	2/15/2011	5021 FITCH	Point Desair C	2/18/2011 02/22/11		N/A			В	
1400 SCHWEIKHARDT Point Repair - Sewer Main Line 2/18/2011 02/22/11 N/A 8640 N GREEN RIVER DR Remove and Replace 2/24/2011 03/01/11 03/21/11 8318 WOODLYN Point Repair - Sewer Lateral 2/24/2011 03/07/11 N/A 4524 CHISUM Point Repair - Sewer Connection 2/25/2011 03/07/11 N/A 8922 HEATHERSIDE Point Repair - Sewer Main Line 2/25/2011 03/07/11 N/A 9600 TALA Point Repair - Sewer Lateral 3/4/2011 03/07/11 N/A 4100 MARKET Point Repair - Sewer Connection 3/4/2011 03/07/11 03/26/11 848 DILLARD Point Repair - Sewer Lateral 3/8/2011 03/17/11 N/A 848 DILLARD Point Repair - Sewer Lateral 3/8/2011 03/17/11 N/A	2/16/2011	5317 LAURA KOPPE	Point Bensir Committee	2/18/2011 02/22/11		N/A	Ī			
8640 IN GREEN RIVER DR Controcation of Repair - Sewer Main Line 2/22/2011 (03/01/11 or 03/21/11 or 03/21/21/11 or 03/21/21/21 or 03/21/21/21 or 03/21/21/21 or 03/21/21/21/21 or 03/21/21/21/21/21/21/21/21/21/21/21/21/21/	2/21/2011	1400 SCHWEIKHARDT	Point Donnie Sewer Main Line	2/18/2011 02/22/11		VIV.				
8318 WOODLYN Point Repair - Sewer Lateral 2/24/2011 02/25/11 N/A 8818 CHATWOOD Point Repair - Sewer Connection 2/25/2011 03/07/11 N/A 4524 CHISUM Point Repair - Sewer Main Line 2/25/2011 03/12/11 N/A 8922 HEATHERSIDE Point Repair - Sewer Main Line 2/28/2011 03/07/11 N/A 5000 TALA Point Repair - Sewer Lateral 3/4/2011 03/07/11 03/31/11 4100 MARKET Point Repair - Sewer Main Line 3/4/2011 03/07/11 03/26/11 848 DILLARD Point Repair - Sewer Lateral 3/8/2011 03/17/11 04/05/11 NA NA	2/24/2011	8640 N GREEN RIVER DR	Remove and Doctor	2/22/2011 03/01/11	1/11		T		В	
8818 CHATWOOD Point Repair - Sewer Connection 2/25/2011 03/07/11 N/A 4524 CHISUM Point Repair - Sewer Connection 2/25/2011 03/12/11 N/A 8922 HEATHERSIDE Point Repair - Sewer Main Line 2/28/2011 03/03/11 N/A 9600 TALA Point Repair - Sewer Lateral 3/4/2011 03/16/11 03/31/11 4100 MARKET Point Repair - Sewer Main Line 3/4/2011 03/17/11 03/31/11 848 DILLARD Point Repair - Sewer Lateral 3/8/2011 03/17/11 04/05/11 N/A N/A N/A 04/05/11	2/19/2011	8318 WOODLYN	Point Bonair Commit	2/24/2011 02/25/11			T			
4524 CHISUM Point Repair Sewer Main Line 2/25/2011 03/12/11 N/A 8922 HEATHERSIDE Point Repair - Sewer Main Line 2/25/2011 03/01/11 N/A 9600 TALA Point Repair - Sewer Lateral 3/4/2011 03/01/11 N/A 4100 MARKET Point Repair - Sewer Connection 3/4/2011 03/07/11 03/26/11 848 DILLARD Point Repair - Sewer Lateral 3/8/2011 03/17/11 04/05/11	2/21/2011	8818 CHATWOOD	Point Repair - Sewer Lateral	2/25/2011 03/07/11		2/44	02/26/11		B B	
8922 HEATHERSIDE Point Repair - Sewer Main Line 2/25/2011 03/01/11 N/A 9600 TALA Point Repair - Sewer Main Line 2/28/2011 03/03/11 N/A 5107 KASHMERE Point Repair - Sewer Lateral 3/4/2011 03/16/11 03/31/11 4100 MARKET Point Repair - Sewer Main Line 3/7/2011 03/17/11 04/05/11 848 DILLARD Point Repair - Sewer Lateral 3/8/2011 03/17/11 N/A	2/22/2011	4524 CHISUM	Point Bongin Commection	2/25/2011 03/12/11		T			B	
9600 TALA Point Repair - Sewer Main Line 2/28/2011 (03/03/11 NJA	2/23/2011	8922 HEATHERSIDE	Point Repair Company	2/25/2011 03/01/11		T	T			
5107 KASHMERE 1 clin. Repair - Sewer Lateral 3/4/2011 03/16/11 03/31/11 4100 MARKET Point Repair - Sewer Main Line 3/4/2011 03/17/11 03/26/11 848 DILLARD Point Repair - Sewer Lateral 3/8/2011 03/17/11 04/05/11 N/A N/A	2/28/2011	9600 TALA	Point Donnis Comel Main Line	2/28/2011 03/03/11		T				
4100 MARKET 3/4/2011 03/07/11 03/26/11 848 DILLARD Point Repair - Sewer Lateral 3/7/2011 03/17/11 04/05/11 N/A N/A	3/2/2011	5107 KASHMERE	Point Penal - Sewer Lateral		Ī		03/04/11			
848 DILLARD	3/2/2011	4100 MARKET	Point Repair Sement Main	3/4/2011 03/07/11		6/11		454A B		
ateral 3/8/2011 03/17/11 N/A	3/4/2011	848 DILLARD	Point Repair Course I	3/7/2011 03/17/11	Ī	T	T			
			Laminachan - Sewel Lateral	3/8/2011 03/17/11		2/11	T	494F		
C+3°C 4860				Dage 2 of 42			7	412Y B	B 2	

Page 2 of 12

Page 3 of 12

11 2100 GLICE, ESPIE POINT REGENT - Sewer Main Line 2/14/2011 GLANGELLED NAT NAT 00/21/11 4644 B 10 10 10 10 10 10 10	Date	No.		Issue Date Repair Date	Concrete Or Asphalt Date	Landscape Date	Closing Date	Key Map	2011 Council	2012 Council
1. 1. 1. 1. 1. 1. 1. 1.	3/12/2011	3100 GILLESPIE	Point Repair - Sewer Main Line	0(44/0044					Districts	Districts
1. CONDENSION No. 10.00	3/15/2011	700 BAYOU ST	Point Repair - Sewer Main Line	3/14/2011 03/15/11	03/21/11	03/21/11	03/21/11	494.1		(MON)
1, 122 125 124 1	3/17/2011	700 BAYOU ST	Point Repair - Sewer Main Line	3/34/2011 CANCELLED	N/A	N/A	03/31/11	494	٥٥	ام
15700 MOLTON Doing Registration Doing Registration NA 1072011 4644 B D 10700 D D 10700 D D 10700 D D 10700 D D D 10700 D D D D D D D D D	3/18/2011	2919 DES CHAUMES	Point Repair-Sewer Connection	3/21/2011 CANCELLED	N/A	N/A	03/31/11	494.1	0 0	ממ
1970 MACONALO POINT Regain: Sever Main Line 372/2011 372	3/21/2011	SUUJOHN ALBER	Point Repair - Sewer Main Line	3/21/2011 03/23/11	NA	03/29/11	03/29/11	494A	2 8	٥٥
1329 ENGINEERILA Ponti Repair - Sewer Lateral 3229211 CANGELLED NA NA NA NA NA NA NA N	3/25/2011	9700 WIL OAK	Point Repair - Sewer Main Line	3/23/2011 03/25/11	04/05/11	ΝΑ	04/05/11	413T	9	
1332 1342 1342 1342 1342 1342 1343 1	3/25/2011	7919 CINDEDELLA	Point Repair - Sewer Main Line	3/29/2011 CANCELLED	A/A	03/30/11	03/30/11		0 00	= a
1830 WALTANISELL POINT Regiant Sewer Lateral 3702/2111 MAX MAY M	3/28/2011	1312 RAYOLI	Point Repair - Sewer Lateral	3/29/2011 04/04/11	N/A	N/A	4/12/2011		8	
11222	3/28/2011	7400 A IRA KOBBE DE	Point Repair - Sewer Lateral	3/29/2011 03/31/11	N/A	04/07/11	04/07/11			
11020 LANGLONG Conf. Repair Sewer Lateral 4132211 LANGLONG 4132211 LANGLONG 4132211 LANGLONG LANGLONG	3/30/2011	8309 WILLIAMSDELL	Point Repair-Sewer Connection	3/30/2011 04/06/11	N/A	A/A	03/31/11			
1972/JWILOAK Form Regues Sewer Connection 4/13/2011 64/15/11 MA 64/15/11 418/11	4/11/2011	11202 LEMOND			04/13/11	N/A	04/13/11			8
1700 NUMERIL POINT Repair 4114/2011 OHN HELL NUM OHN OHN SERVICE OHN	4/13/2011	9723 WILOAK	Point Repair-Sewer Connection		N/A	N/A	04/22/11			3
2700 LANEDWOOD POINT Repair. Sewer Main Line 421/2011 041	4/13/2011	1090 JUNELL	Remove and Replace	4/13/2011 NRN 4/18/2011	04/07/44	N/A	04/15/11			m
1400 LANEWOOD	4/19/2011	2700 N TERMINAL	Point Repair - Sewer Lateral	4/14/2011 04/19/11	N/A	N/A	4/27/2011			8
460CHSUM	4/20/2011	9100 LANEWOOD	Point Book Sewer Main Line	4/21/2011 04/27/11	05/11/11	04/20/11	04/26/11			
1761 CAROTHERS	4/19/2011	4602 CHISUM	Point Desgr. Sewer Main Line	4/25/2011 NRN 4/27/2011	05/05/11	V/N	05/11/11			3
7812/CAROTHERS	4/25/2011	7614 GLASS	Point Dengir C Sewer Main Line	4/27/2011 04/29/11	N/A	V/N	05/05/11			_
1825 BERTWOOD Point Repair Sewer Lateral 4789/2011 (0.60/2011 NA 05/06/11 (0.60/2011 4554K B 9525 RETWOOD Point Repair Sewer Lateral 4789/2011 (0.60/2011 NA 0.50/06/11 (0.60/2011 4554D B 950 ARDER Rehab Manhole Februar Sewer Lateral 56/2011 (0.60/2011 NA 0.60/06/11 (0.60/2011 454D B 7535 BYWOOD Point Repair Sewer Lateral 56/2011 (0.60/2011 NA 0.60/07/11 (4.12P B 1 0304 BREWOOD Point Repair Sewer Main Line 57/92/01 (0.60/2011 0.60/2011 0.61/91/11 (4.12P B 1 0304 WONDONAN Point Repair Sewer Main Line 57/92/01 (0.60/2011 0.60/2011 0.67/91/11 (0.61/31) 4.65 B B 1 0304 WONDONAN Point Repair Sewer Main Line 57/92/01 (0.60/2011 0.60/2011 0.67/91/11 (0.61/31) 4.65 B B 1 0304 WONDONAN Point Repair Sewer Lateral 57/92/01 (0.60/2011 0.60/2011 0.67/91/11 (4.40/201 8.61/91 0.67/91/11 (4.40/201 8.61/91 0.67/91/11 (4.40/201 B B 1 0305 WA	4/28/2011	7617 CAROTHERS		4/29/2011 TRANSFERRED NE	N/A	V/N	5/29/11			8
8325 BERTWOOD Point Repair - Sewer Lateral 452201 10500311 NNA 64201 10500511 455B B 9301 APENDER Point Repair - Sewer Lateral 569201 0500511 NNA 645D 10500511 455B B 9300 APENDER Point Repair - Sewer Lateral 569201 0500511 NNA 645D 10500511 455B B 17315 EMOOD Point Repair - Sewer Lateral 569201 0500711 NNA 660711 10500511 455E B 17315 EMOOD Point Repair - Sewer Lateral 569201 0500711 NNA 660711 10500511 455E B 17315 EMOOD Point Repair - Sewer Lateral 569201 0500711 NNA 660711 10500711 455E B 17315 EMOOD Point Repair - Sewer Lateral 579201 0500711 0607711 0607711 0607711 455E B 17315 EMOOD Point Repair - Sewer Lateral 579201 0500711 0607711 0607711 0607711 455E B 17315 EMOOD Point Repair - Sewer Lateral 579201 0500711 0607711 0607711 0607711 455E B 17315 EMOOD Point Repair - Sewer Lateral 579201 0607711 0607711 0607711 454E B 17315 MINERALE Point Repair - Sewer Lateral 662201 0607711 NNA 0607711 455E B 17315 MINERAL Point Repair - Sewer Lateral 662201 0607711 NNA 0607711 455E B 17315 MINERAL Point Repair - Sewer Lateral 662201 0607711 NNA 0607711 455E B 17315 MINERAL Point Repair - Sewer Lateral 662201 0607711 NNA 0607711 455E B 17315 MINERAL Point Repair - Sewer Lateral 662201 0607711 NNA 0607711 455E B 17315 MINERAL Point Repair - Sewer Lateral 673201 0607711 NNA 0607211 455E B 17315 MINERAL Point Repair - Sewer Lateral 673201 0607711 NNA 0607211 455E B 17315 MINERAL Point Repair - Sewer Lateral 673201 0607211 NNA 0607211 455E B 17315 MINERAL Point Repair - Sewer Lateral 673201 0607211 NNA 0607211 455E B 17315 MINERAL Point Repair - Sewer Lateral 673201 0607211 NNA 0607211 455E B 17315 MINERAL Point Repair - Sewer Lateral 6	4/28/2011	8242 CADDO	Point Repair - Source Lotter	4/29/2011 05/03/11	N/A	V/V	05/02/44			~
1853 RANDER Point Repair - Sewer Lateral 5/6/2011 05/09/11 NIA 05/05/11 45/45 B B B B B B B B B	4/28/2011	9325 BERTWOOD	Point Repair - Sewer Main 1 in	4/29/2011 05/03/11	N/A	05/06/11	05/05/11			<u> </u>
1315 E. HOUSTON Point Repair Sewer Lateral 5/9/2011 0.5/10/11 NIA NIA 0.5/10/11 5/28 B 1315 E. HOUSTON Point Repair Sewer Lateral 5/9/2011 0.5/10/11 NIA 0.5/10/11 5/28 B 1315 E. HOUSTON Point Repair Sewer Lateral 5/9/2011 0.5/10/11 NIA 0.5/10/11 4/55 B 1325 BYWOOD Point Repair Sewer Lateral 5/9/2011 0.5/10/11 0.6/10/11 4/55 B 1325 BYWOOD Point Repair Sewer Lateral 5/9/2011 0.5/20/11 0.6/10/11 0.6/10/11 4/55 B 1325 BYWOOD Point Repair Sewer Lateral 5/19/2011 0.5/20/11 0.6/10/11 0.6/10/11 4/55 B 1325 BYWOOD Point Repair Sewer Lateral 6/19/2011 0.6/20/11 0.6/10/11 4/55 B 1325 BYWOOD Point Repair Sewer Lateral 6/19/2011 0.6/10/11 NIA NIA 0.6/10/11 4/55 B 1325 BYWOOD Point Repair Sewer Lateral 6/19/2011 0.6/10/11 NIA NIA 0.6/10/11 4/55 B 1325 BYWOOD Point Repair Sewer Lateral 6/19/2011 0.6/10/11 NIA 0.6/10/11 4/55 B 1325 BYWOOD Point Repair Sewer Lateral 6/19/2011 0.6/10/11 0.6/10/11 4/55 B 1325 BYWOOD Point Repair Sewer Lateral 6/19/2011 0.6/10/11 NIA 0.6/20/11 0.6/10/11 4/55 B 1325 BYWOOD Point Repair Sewer Lateral 6/19/2011 0.6/10/11 NIA 0.6/20/11 0.6/20/	5/3/2011	9535 IRBY	Point Repair - Sewer Lateral	5/2/2011 NRN 5/4/2011	N/A	0	05/05/14			_
735 EMULY 1735 EMULY 1	2/8/2011	900 LAVENDER	Rehab Manhole	5/6/2011 05/09/11	N/A	NA	05/10/11			
12406 BREWNOD Point Repair - Sewer Main Line 5/19/2011 05/13/11 05/1	5/3/2011	7315 E HOUSTON		5/9/2011 CANCELLED	N/A	NA	07/15/11			
1005 BREWSTER Point Repair Sewer Connection 5/19/2011 05/13/11 06/13/11 05	5/17/2011	7535 BYWOOD		5/9/2011 05/10/11	N/A	05/13/11	05/13/11			
1003 Max Delivation Del	1107//1/6	2406 BREWSTER		5/16/2011 05/17/11	N/A	05/19/11	05/13/11			
1353 VINTENDER Point Repair - Sewer Main Line \$574201 06531011 NIA 0576671 0576671 494A B 1353 VINTENDER Point Repair - Sewer Main Line 5725701 0603711 NIA NIA NIA 0676711 454K B 1353 VINTENDER Point Repair - Sewer Lateral 6725701 0603711 NIA NIA 067771 454K B 1563 VINTENDER Point Repair - Sewer Lateral 667201 060371 NIA NIA 060371 454K B 1563 VINTENDER Point Repair - Sewer Lateral 667201 060371 NIA NIA 067371 454K B 1563 VINTENDER Point Repair - Sewer Lateral 667201 060371 NIA NIA 067371 454K B 1563 VINTENDER Point Repair - Sewer Lateral 667201 060371 067271 067271 454K B 1563 VINTENDER Point Repair - Sewer Lateral 667201 067371 NIA NIA 067271 454K B 1563 VINTENDER Point Repair - Sewer Lateral 67201 067371 NIA NIA 067271 454K B 1563 VINTENDER Point Repair - Sewer Lateral 6713201 067371 NIA NIA 067271 454K B 1563 VINTENDER Point Repair - Sewer Lateral 6713201 067371 NIA NIA 067271 454K B 1563 VINTENDER Point Repair - Sewer Lateral 6713201 067371 NIA 067271 454K B 1564 COBALT Point Repair - Sewer Lateral 6714201 067471 NIA 067271 454K B 1564 COBALT Point Repair - Sewer Lateral 6714201 067271 NIA 067271 454K B 1565 COBALT Point Repair - Sewer Main Line 6717201 067271 NIA 067271 454K B 1565 COBALT Point Repair - Sewer Main Line 6717201 067271 NIA 067271 454K B 1565 COBALT Point Repair - Sewer Main Line 6717201 067271 MIA 067271 454K B 1565 COLIFDALE Point Repair - Sewer Main Line 6717201 067271 MIA 067271 454K B 1567 COLIFDALE Point Repair - Sewer Main Line 6717201 067271 MIA 067271 454K B 1567 COLIFDALE Point Repair - Sewer Main Line 6717201 067271 MIA 067271 474K B 1567 COLIFDALE Point Repair	5/1//2011	1003 W DONOVAN	Point Repair - Sewer Main Line	5/19/2011 05/24/11		06/07/11	06/07/14			
13539 WINDHAVEN Repair Manhole Seal ateral 5/25/2011 NIA NIA NIA 06/16/11 443C B 13539 WINDHAVEN Repair Manhole Seal ateral 5/25/2011 NIA NIA NIA 06/16/11 443C B 143539 WINDHAVEN Repair Manhole Seal ateral 6/2/2011 06/03/11 NIA NIA 06/07/11 454C B 14559 TAUTENHAHN RD Point Repair - Sewer Lateral 6/2/2011 06/03/11 NIA NIA 06/03/11 445C B 140ENISTON CT Point Repair - Sewer Lateral 6/6/2011 06/03/11 NIA 06/15/11 454C B 150 PRAIRIE VIEW DR Point Repair - Sewer Lateral 6/6/2011 06/03/11 NIA 06/15/11 454C B 150 PRAIRIE VIEW DR Point Repair - Sewer Lateral 6/6/2011 06/03/11 NIA 06/15/11 454C B 150 PRAIRIE VIEW DR Point Repair - Sewer Lateral 6/14/2011 06/13/11 NIA 06/13/11 454C B 150 Seal Cole Cole Cole Cole Cole Cole Cole Col	5/10/2011	/910 LAVENDER		5/19/2011 05/20/11		05/26/11	05/26/14			
1539 WINDHANER Repair Manhole Seal 6/2/2011 INNN 5/56/2011 INN	6/1/2011	7010 KITTRIDGE		5/24/2011 05/31/11		N/A	06/16/11			
1353 WINDHAVEN	+	/910 LAVENDER	Repair Manhole Seal	5/25/2011 NRN 5/26/2011		N/A	5/27/2011	1		
10.000 1	-	13339 WINDHAVEN		6/2/2011 06/07/11		NA	06/07/11			
4502 LEWISTON CT Point Repair - Sewer Lateral 6/02/01/1 (6/02/11) (6/02/11) (6/02/11) N/A 06/15/11 (6/15/11) 450 (4/15/11) 6/15/11 (4/14) B 7918 LOCKSLEY Point Repair - Sewer Lateral 6/6/2011 (6/02/11) 6/6/2011 (6/02/11) 06/21/11 (6/15/11) 456 R B 7914 LAVENDEER Point Repair - Sewer Lateral 6/6/2011 (6/02/11) 06/10/11 N/A 06/21/11 (4/14) B 8500 PRAIRIE VIEW DR Point Repair - Sewer Lateral 6/13/2011 (6/13/11) N/A 06/22/11 (4/24) B 1 8501 OAK COVE Point Repair - Sewer Lateral 6/13/2011 (6/13/11) N/A 06/22/11 (4/24) B 1 5615 COBALT Point Repair - Sewer Lateral 6/14/2011 (6/14/11) N/A 06/22/11 (4/24) B 1 3522 CLIFFDALE Point Repair - Sewer Lateral 6/14/2011 (6/12/01/10rn N/A 06/22/11 (4/27) B 1 402 LOS BALT Point Repair - Sewer Main Line 6/14/2011 (6/12/01/10rn N/A 06/22/11 (6/12/01/10rn N/A 06/22/11 (4/27) B 1 500 WIPPRECHT Point Repair - Sew	+	SSS I AU I ENHAHN RD	1	6/6/2011 06/03/11			06/03/11			
7918 LOKSLEY Point Repair - Sewer Lateral 6/6/2011 06/2011 N/A 06/21/11 456R B 7918 LOKSLEY Point Repair - Sewer Lateral 6/8/2011 06/07/11 N/A N/A 06/08/11 456R B 7914 LAVENDEER Point Repair - Sewer Lateral 6/8/2011 06/09/11 N/A 06/20/11 455B B 8500 PRARIE VIEW DR Point Repair - Sewer Lateral 6/13/2011 06/13/11 N/A 06/20/11 454L B 5605 N WAYSIDE Point Repair - Sewer Lateral 6/13/2011 06/13/11 N/A 06/29/11 06/29/11 412P B 5615 COBALT Point Repair - Sewer Lateral 6/14/2011 06/14/11 N/A 06/29/11 06/29/11 411Y B 6/14/2D 3522 CLIFFDALE Point Repair - Sewer Lateral 6/14/2011 06/16/11 N/A 06/28/11 06/28/11 414R B 6/16/20/11 422 LOS ANGELOS RD Point Repair - Sewer Main Line 6/14/20/11 06/20/11 N/A 06/28/11 06/28/11 4/14R B 6/16/20/11 3522 CLIFFDALE <td< td=""><td>6/1/2011</td><td>4602 FIRMAT</td><td></td><td>6/6/2011 06/07/11</td><td></td><td></td><td>06/15/11</td><td></td><td></td><td></td></td<>	6/1/2011	4602 FIRMAT		6/6/2011 06/07/11			06/15/11			
7914 LAVENDEER Point Repair - Sewer Lateral 6/8/20/11 (6/10/11) N/A N/A 06/20/11 (456) B 8500 PRARIE VIEW DR Point Repair - Sewer Main Line 6/9/20/11 (6/10/11) 6/13/11 N/A N/A 06/20/11 (6/20/11) 454L B 8500 PRARIE VIEW DR Point Repair - Sewer Lateral 6/13/20/11 (6/13/11) 6/13/20/11 (6/13/11) N/A 06/20/11 (6/23/11) 412P B 5605 N WAYSIDE Point Repair - Sewer Lateral 6/13/20/11 (6/13/11) 6/14/11 N/A 06/29/11 (4/17) B 3522 CLIFFDALE Point Repair - Sewer Lateral 6/14/20/11 (6/14/11) 06/15/11 N/A 06/28/11 06/28/11 414R B 402 LOS ANGELOS RD Point Repair - Sewer Main Line 6/14/20/11 (6/16/20/11/mrn N/A 06/28/11 06/28/11 414R B 6209 WIPPRECHT Point Repair - Sewer Lateral 6/17/20/11 (6/20/11) 06/30/11 N/A 06/28/11 06/28/11 414R B 8220 CLIFFDALE Point Repair - Sewer Lateral 6/17/20/11 (6/20/11) 06/30/11 0/A 06/28/11 0/	6/3/2011	7918 OCKS! EV		6/6/2011 06/07/11		1/11	06/21/11			T
8500 PRARIE VIEW DR Point Repair - Sewer Main Line 6/9/20/11 (6/09/11) N/A 06/20/11 (6/13/11) 454L B 5419 OAK COVE Point Repair - Sewer Lateral 6/13/2011 (6/13/11) 06/13/11 06/29/11 412P B 5605 N WAYSIDE Point Repair - Sewer Lateral 6/13/2011 (6/13/11) 06/13/11 N/A 06/29/11 412P B 5615 COBALT Point Repair - Sewer Lateral 6/14/2011 (6/14/11) 06/15/11 N/A 06/25/11 417Y B 7402 LOS ANGELOS RD Point Repair - Sewer Main Line 6/14/2011 (6/16/2011/mrn N/A 06/28/11 06/28/11 414R B 6209 WIPPRECHT Point Repair - Sewer Main Line 6/14/2011 (6/20/11) 6/14/20/11 06/20/11 N/A 06/28/11 06/28/11 414R B 3522 CLIFFDALE Point Repair - Sewer Main Line 6/17/20/11 (6/20/11) 6/17/20/11 (6/20/11) 06/28/11 06/28/11 414Z B 8220 CLIFFDALE Point Repair - Sewer Lateral 6/17/20/11 (6/20/11) 06/28/11 06/28/11 4/17Z B I <td>6/9/2011</td> <td>7914 LAVENDEEP</td> <td>Point Repair - Sewer Lateral</td> <td>6/8/2011 06/10/11</td> <td></td> <td></td> <td>06/08/11</td> <td></td> <td></td> <td></td>	6/9/2011	7914 LAVENDEEP	Point Repair - Sewer Lateral	6/8/2011 06/10/11			06/08/11			
5419 OAK COVE Point Repair - Sewer Lateral 6/13/2011 66/13/11 N/A 06/29/11 454L B 5605 N WAYSIDE Point Repair - Sewer Lateral 6/13/2011 66/14/11 06/13/11 N/A 06/29/11 412P B 5615 COBALT Point Repair - Sewer Lateral 6/14/2011 66/14/11 06/25/11 N/A 06/25/11 417Y B 3522 CLIFFDALE Point Repair - Sewer Main Line 6/14/2011 6/16/2011/mrn N/A 06/28/11 06/28/11 414R B 422 LOS ANGELOS RD Point Repair - Sewer Main Line 6/14/2011 6/16/2011/mrn N/A 06/28/11 06/28/11 414R B 6209 WIPPRECHT Point Repair - Sewer Main Line 6/17/2011 06/24/11 06/30/11 N/A 06/28/11 454K B 7822 CLIFFDALE Point Repair - Sewer Lateral 6/17/2011 06/24/11 N/A 06/28/11 06/28/11 411Z B	6/7/2011	8500 PRAIRIE VIEW DR	Point Repair - Sewer Main Line	6/9/2011 06/09/11						I
5605 N WAYSIDE Point Repair-Sewer Connection 6/13/2011 06/14/11 N/A N/A 06/29/11 412P B 5615 COBALT Point Repair - Sewer Lateral 6/14/2011 06/14/11 06/25/11 N/A 06/25/11 417Y B 3522 CLIFFDALE Point Repair - Sewer Lateral 6/14/2011 06/16/11 N/A 06/28/11 06/28/11 44R B 402 LOS ANGELOS RD Point Repair - Sewer Main Line 6/16/2011 06/20/11 N/A 06/28/11 06/28/11 414R B 6209 WIPPRECHT Point Repair - Sewer Main Line 6/17/2011 06/24/11 06/30/11 N/A 06/28/11 454K B 3522 CLIFFDALE Point Repair - Sewer Lateral 6/17/2011 06/24/11 N/A 06/30/11 06/28/11 454K B	6/8/2011	5419 OAK COVE	Point Repair - Sewer Lateral	6/13/2011 06/13/11						T
5615 COBALT Point Repair - Sewer Lateral 6/14/2011 06/14/11 N/A 06/15/11 411Y B 3522 CLIFFDALE Point Repair - Sewer Lateral 6/14/2011 06/16/11 06/15/11 N/A 06/28/11 455T B 7402 LOS ANGELOS RD Point Repair - Sewer Main Line 6/14/2011 06/20/11 0/A 06/28/11 06/28/11 41Z B 6209 WIPPRECHT Point Repair - Sewer Main Line 6/17/2011 06/24/11 0/A 06/25/11 06/25/11 454K B 3522 CLIFFDALE Point Repair - Sewer Lateral 6/17/2011 06/24/11 0/A 0/A 0/A 0/A 0/A B	6/7/2011	5605 N WAYSIDE	Point Repair-Sewer Connection	6/13/2011 06/14/11		9/11				
3522 CLIFFDALE Coll Repair - Sewer Lateral 6/14/2011 06/16/11 06/12/11 06/28/11 455T B 7402 LOS ANGELOS RD Point Repair - Sewer Lateral 6/14/2011 6/16/2011 06/20/11 0/14/20/11<	3/10/2011	5615 COBAL T	Point Repair - Sewer Lateral	6/14/2011 06/14/11					A	
7402 LOS ANGELOS RD Cont. Repair - Sewer Lateral 6/14/2011 6/16/2011/nm 6/16/2011/	3/10/2011	3522 CLIFFDALE		6/14/2011 06/16/11		0,44			В	
6209 WIPPRECHT Court Repair - Sewer Main Line 6/16/2011 06/20/11 N/A 06/25/11 06/25/11 454K B	4	7402 LOS ANGELOS RD		6/14/2011 6/16/2011/nrn			T		В	
3522 CLIFFDALE Point Repair - Sewer Lateral 6/17/2011 06/24/11 06/30/11 06/30/11 454Q B	\perp	6209 WIPPRECHT		6/16/2011 06/20/11		T			В	
Page 3 of 12 Page 3 of 12 Page 3 of 12 Page 3 of 12	┙	3522 CLIFFDALE	-1-	6/17/2011 06/24/11		T			픠	
8 7114 1107001			-,	6/17/2011 06/21/11		T		Ī	B	
				Page 3 of 12		1	1		B	

c
۳
ç
=
7.

10.0016 Milkar Bank Sewer Commercion 6222071 1062711 Milkar Bank Sewer Commercion 6222071 1062711 Milkar Bank Sewer Commercion 1770201 10702111 1070211	Date	S	Olicel Name	Work Type	Issue Date	Repair Date	Concrete Or Asphalt Date	Landscape Date	Closing Date	Key Map	2011 Council	2012 Council
2017 MACHINE Not	6/17/2011		DAK SHADOWS DR	Point Repair-Sewer Connection		, NICO! 0					Districts (Old)	Districts
2000 GLETALOG SPEEDWAY BLVD Point Regain: Sewer Main Line 14/2011 (1010911 NA NA NA 01109111 62215 Control 14/2011 (1010911 NA NA NA 0110911 62225 Control 14/2011 (1010911 NA 0110911 MA 0110911 62225 Control 14/2011 (1010911 NA 0110911 NA 0110911 62225 Control 14/2011 (1010911 NA 011091 NA 011	12/15/2010		MOLLINS	Point Repair-Sewer Connection	12/30/2010	4/05/41		06/29/11	06/27/11	451H		
1370 FORTEMAN STREETMAN BLOD Point Regain: Sewer Main Line 14071101/01111 NA NA 0105711 5224 C	1/1/2011	\perp	SIECALO EPETERIORISTE	Point Repair - Sewer Main Line	1/4/2011 0	1/08/11		N/A	01/06/11	5318		
1410 FREEENGENUE POINT Regain. Sewer Lateral 1717/2011 1747 17	1/11/2011	3702	APTANI ANG	Point Repair - Sewer Main Line	1/4/2011 0	1/06/11		N/A	01/07/11	492X		
1310 Milk GOOD 1310	1/6/2011	4418	AN LAINE	Pipe Bursting	1/11/2011 0	1/14/14	N/A	N/A	01/06/11	532K		
1730 BIJLEFALOS SPEEDWAY BLVD Pourt Repair-Sewer Main Line 27/231 CAMPUELLED NAT NAT NO17/111 4531Y CO 4530 CO 4	1/1/2011	13101	All FORD	Point Repair - Sewer Lateral	1/11/2011 0	1/20/11	A/A	N/A	01/12/11	532J		
1987 STATE COUNTY BLOW Point Repair Sewer Cornection 27/12/11 RAME 03/11/11 NAM 03/11/11 STATE CONTINUARIA STRINGER Point Repair Sewer Cornection 27/12/11 RAME 03/11/11 STATE CONTINUARIA STRINGER Point Repair Sewer Cornection 27/12/11 RAME RA	1/27/2011	7300 F	MEDIO SPETER	Point Repair-Sewer Connection	1/31/2011	ANCELLED		01/31/11	01/31/11	5312		
1787 WA 2011111 STR.	1/26/2011	5807	TAP		2/1/2011 0	2/14/11		NA	02/11/11	493W		
1792 SOLUTIMIEGACONS	1/26/2011	44071	VARM SPRING OF		2/7/2011 0	2/12/11		N/A	03/11/11	532K		
1850 GEEFERGEN Point Repair Sewer Connection 2802111 GETGE	2/1/2011	7967	SOUTHWEADOWS		2/7/2011 T	RANSFERRED SWO		A/A	03/21/11	491X		
1905 BELUDRY Point Regain: Sewer Connection 2/8/2011 (02/2011 NIA 02/2011 (02/2011 0	2/2/2011	8510 G	REENBUSH		2/8/2011 0;	2/16/11		N/A	2/11/11	571D		
1308 MILE CRAD Page Busing 2711/201 1022211 NIA 1022211 102221	2/5/2011	6023 B	EAUDRY	Point Repair-Sewer Connection	2/8/2011 0;	2/11/11		02/23/11	02/23/11			
1312 BLUE GONCET PUR REPAIR-Saver Main Line 21152211 CANCHIGODAL NIA VALCANT 1570 CACCHIGONET PUR REPAIR-Saver Connection 21152211 CANCHIGODAL NIA 0222411 433W C	2/11/2011	1306 N	ILFORD	Pine Burging		2/22/11		02/21/11	11/17/20			
1937 BLELCORT	2/15/2011	3123B	LUE BONNET	Point Boosin C		2/24/11		N/A	02/25/11			
1730 BEFLEDRYAY	2/11/2011	6427 C	OACHWOOD			ANCELLED		(A)	02/24/11			
11839 BELLECRY VILLAGE RO Pre-Direction 27/16/2011 022/2111 NA NA 022/211 032/2	_	7302 B	UFFALO SPEEDWAY		2/15/2011 Ti	RANSFERRED		V/N	11//1/20			
3514 ABERDEEN WAY Point Repair-Sewer Connection 2/18/2011 02/22/11 03/24/11 05/24/11		11939B	ELLFORT VILLIAGE RD		2/16/2011 03	1/21/11		03/28/14	2/20/11			
4410 CNAMANDA Fourt Repair - Sewer Lateral 2/18/2011 02/22/11 NIA 02/25/11	_	3514 A	BERDEEN WAY		2/18/2011 02	123/11		N/A	03/28/11			
1415 CHEENA FOUR REPAIR SEWER LABORATION CASTALL CASTALL	2/17/2011	4710 T	ONAWANDA	Point Repair Source Land	2/18/2011 02	1/22/11		12/25/11	02/24/11			
1880/S RICE Point Repair - Sewer Main Line 37/2011 (302/111 NA 63/26/11 63/28/11 53/14 C 1890/S RICE Hold Robin - Sewer Lateral 37/2011 (302/11) MA 03/29/11 63/28/11	3/3/2011	4415C			2/18/2011 02	122/11		12/24/11	02/24/14			
8807 STICE ALE Point Repair - Sewer Lateral 3/14/2011 104/13/11 NIA NI	3/4/2011	8907 S		Point Renair Sewer Main 1 (2)	3/7/2011 03	/21/11		3/26/11	03/28/11			
14801 GARMER DR. Rehab Marrhole 31/4/2011 GATSTERRED NA NA 04/10/11 531/0 C 14801 GARMER DR. Rehab Marrhole 31/4/2011 GATST11 NA 04/10/11 531/0 C 15410 GARDEN Point Repair-Sewer Lateral 31/6/2011 G3/23/11 NA 04/00/11 4922 C 1550 GEZANGEN Point Repair-Sewer Lateral 31/6/2011 G3/24/11 NA 04/04/11 4922 C 1500 GARDEN Point Repair-Sewer Connection 31/2/2011 G3/24/11 NA 04/04/11 4922 C 1501 GARDEN Point Repair-Sewer Connection 32/2/2011 G3/26/11 NA 04/04/11 4922 C 1502 GARDEN Point Repair-Sewer Lateral 51/6/2011 G5/06/11 S3/10 C 1503 GARDEN Point Repair-Sewer Lateral 51/6/2011 G5/06/11 NA 06/10/11 S3/14 C 1503 GARDEN Point Repair-Sewer Lateral 51/6/2011 G5/06/11 NA NA 06/10/11 S3/14 C 1503 GARDEN Point Repair-Sewer Lateral 51/6/2011 G5/06/11 NA 06/10/11 S3/14 C 1503 GARDEN Point Repair-Sewer Lateral 51/6/2011 G5/06/11 NA 06/10/11 S3/14 C 1503 GARDEN Point Repair-Sewer Lateral 51/6/2011 G5/06/11 NA 06/03/11 S3/14 C 1503 GARDEN Point Repair-Sewer Lateral 51/6/2011 G5/04/11 NA 06/03/11 S3/14 C 1504 GARDEN Point Repair-Sewer Lateral 51/6/2011 G5/04/11 NA 06/03/11 S3/14 C 1504 GARDEN Point Repair-Sewer Lateral 51/6/2011 G5/04/11 NA 06/03/11 S3/14 C 1504 GARDEN Point Repair-Sewer Lonnection 67/2011 G6/04/11 NA 06/03/11 S3/14 C 1604 GARDEN Point Repair-Sewer Lonnection 67/2011 G6/03/11 NA NA 06/03/11 S3/14 C 17 REF FROG DR Point Repair-Sewer Main Line 67/2011 G6/03/11 NA NA 06/03/11 S3/14 C 17 REF FROG DR Point Repair-Sewer Connection 67/2011 G6/03/11 NA NA 06/03/11 S3/14 C 17 REF FROG DR Point Repair-Sewer Main Line 67/2011 G6/03/11 NA NA 06/03/11 S3/14 C 17 REF FROG DR Point Repair-Sewer Connection 67/2011 G6/03/11 NA NA 06/03/11 S3/14 C 17 REF FROG DR Point Repair-Sewer Main Li	3/6/2011	8907 S		Point Repair - Sewer Lateral		/22/11		3/29/11	03/29/11	I		
1231 1240 Sarakes Point Repair-Sewer Connection 316/2011 3032111 NIA NIA 04/13/11 571.0 C C C C C C C C C	3/11/2011	4801G		Rehab Manhole		MANSFERRED		A/A	03/10/11			
12410 Standard	-	1331 B		Point Repair-Sewer Connection		/13/11		Y/A				
1907 WHITMANN NA NA NA NA NA ST2111 ST0F C 1907 WHITMANN Point Repair-Sewer Connection 372172011 0312811 NA 0312811 570F C 1907 WHITMANN Point Repair-Sewer Connection 372172011 0312811 NA 040411 040411 4925 C 1907 WHITMANN Point Repair-Sewer Connection 372172011 0312811 NA 0510611 0510611 531F C 1907 WHITMANN Point Repair-Sewer Connection 5672701 0510611 NA 0510611 0510611 531Z C 1908 ROBIN HOOD Point Repair-Sewer Main Line 51726711 0510811 NA 0510311 531A C 1908 ROBIN HOOD Point Repair-Sewer Lateral 51726711 0510311 NA 0510311 531A C 1908 ROBIN HOOD Point Repair-Sewer Lateral 51726701 0510111 NA 0510311 531A C 1908 ROBIN HOOD Point Repair-Sewer Lateral 51726701 0510111 NA 0510311 531A C 1908 ROBIN HOOD Point Repair-Sewer Lateral 51726701 0610311 NA 0610311 531A C 1908 ROBIN HOOD Point Repair-Sewer Lateral 51726701 0610311 NA 0610311 531A C 1908 ROBIN HOOD Point Repair-Sewer Lateral 51726701 0610311 NA 0610311 531A C 1908 ROBIN HOOD Point Repair-Sewer Lateral 5172011 0610311 NA 0610311 531A C 1908 ROBIN HOOD Point Repair-Sewer Lateral 5172011 0610311 NA 0610311 531A C C 1908 ROBIN HOOD Point Repair-Sewer Lateral 5172011 0610311 NA 0610311 531A C C 1908 ROBIN HOOD Point Repair-Sewer Lateral 5172011 0610311 NA 0610311 531A C C 1908 ROBIN HOOD Point Repair-Sewer Connection 6172011 0610311 NA 0610311 533A C C 1908 ROBIN HOOD Point Repair-Sewer Main Line 6172011 0610311 NA 0610311 533A C C 1908 ROBIN HOOD Point Repair-Sewer Main Line 6172011 0610311 NA 0610311 533A C C C 1909 ROBIN HOOD Point Repair-Sewer Connection 6172011 0610311 0710811 0710811 0710811 071081 071081 071081 071081 071081 071081 071081 071081 071081 071081	-	12410 S		Point Repair - Sewer Lateral	3/16/2011 03	122/11		A/A				T
8570 NATIONALE CONTRIBUTION Point Repair-Sewer Connection 32,2201 03/24/11 INA 03/28/11 63/18/11 63/16/11 63/18/11 63/16/11 63/18/11 63	3/21/2011	2000		Rehab Sanitary Sewerline	3/21/2011 03	119/11		A/A	Γ			
1722 WILLCOWBEND Point Repair - Sewer Main Line 4722011 0472011	4/24/2011	8510 W		Point Repair-Sewer Connection	3/23/2011 03	724/11			Γ			
1 7301 CHIMNEY CK RD Point Repair - Sewer Connection 5/6/2011 65/10/11 MA NA 05/06/11 65/06/11 532P C 5755 CARTAGENA Point Repair - Sewer Connection 5/6/2011 65/10/11 NIA NIA NIA 65/13/11 65/13/11 531Z C 5746 BRAES VALLEY Point Repair - Sewer Connection 5/10/2011 65/18/11 NIA NIA 05/23/11 65/13/11 C	5/5/2011	4722 IAI		Point Repair - Sewer Main Line	4/25/2011 04	26/11						
5755 CARTAGENA Point Repair - Sewer Lateral 5/6/2011 65/09/11 IVAR NIA NIA 65/13/11 531Z C 5146 BRAES VALLEY Point Repair - Sewer Main Line 5/10/2011 65/16/11 6/10/2011	5/5/2011	7301	70.7	Point Repair-Sewer Connection	5/6/2011 05	10/11		5/06/11				
5146 BRAES VALLEY FORT Repair - Sewer Connection 5/10/2011 65/16/11 N/A N/A 05/23/11 571A C 5030 CREEKBEND Point Repair - Sewer Lateral 5/17/2011 65/18/11 N/A N/A 05/19/11 571A C 5729 ALVARADO Point Repair - Sewer Lateral 5/26/2011 66/11 N/A 06/03/11 65/19/11 571A C 2208 ROBIN HOOD Point Repair - Sewer Lateral 5/26/2011 06/01/11 N/A 06/03/11 571E C 12102 ARROWHEAD Point Repair - Sewer Lateral 5/26/2011 06/01/11 N/A 06/03/11 571E C 3635 BLUE BONNET Point Repair - Sewer Connection 6/7/2011 06/09/11 N/A N/A 06/09/11 532K C 1 CHELSEA BLUE Point Repair - Sewer Main Line 6/7/2011 06/09/11 N/A N/A N/A N/A 06/09/11 433V 1 TREE FROG DR Point Repair - Sewer Main Line 6/7/2011 06/09/11	5/9/2011	5755 C/	ON NO	Point Repair - Sewer Lateral	5/6/2011 05,	09/11		5/13/11				
5030 CREEKBEND Fount Repair - Sewer Main Line 5/17/2011 6/31/11 6/18/11 6/13/11 6/13/11 6/13/11 5/14 C 5729 ALVARADO Point Repair - Sewer Lateral 5/26/2011 6/31/11 06/03/11 06/03/11 6/13/11 5/14 C 2208 ROBIN HOOD Point Repair - Sewer Lateral 5/26/2011 6/01/11 06/03/11 06/03/11 06/03/11 5/14 C 12102 ARROWHEAD GLEN DR Point Repair - Sewer Lateral 5/26/2011 6/01/11 N/A 06/03/11 06/03/11 5/16 C <td>5/16/2011</td> <td>5146 BF</td> <td></td> <td>Point Repair-Sewer Connection</td> <td></td> <td>16/11</td> <td></td> <td>WA FIDOUR</td> <td></td> <td></td> <td>7</td> <td></td>	5/16/2011	5146 BF		Point Repair-Sewer Connection		16/11		WA FIDOUR			7	
5729 ALVARADO Fount Repair - Sewer Lateral 5/26/2011 05/31/11 N/A 06/03/11 05/31/11 531Q C 2208 ROBIN HOOD Point Repair - Sewer Lateral 5/26/2011 06/01/11 06/03/11 06/03/11 06/03/11 531Q C 12102 ARROWHEAD GLEN DR Point Repair - Sewer Lateral 5/26/2011 06/01/11 06/01/11 N/A 06/03/11 532 C C 353 BLUE BONNET Point Repair - Sewer Lateral 67/20/11 06/08/11 N/A 06/03/11 530H C	5/23/2011	5030 CF		Point Beair - Sewer Main Line	5/17/2011 05	18/11		0/23/11				
2208 ROBIN HOOD Foliat Repair - Sewer Main Line 5/26/2011 6/01/11 6/10/11 N/A 06/03/11 531Y C 1202 ARROWHEAD GLEN DR Point Repair - Sewer Lateral 5/26/2011 66/01/11 06/14/11 N/A 06/03/11 571E C 511 GRAPE Point Repair - Sewer Lateral 5/26/2011 06/01/11 N/A 06/03/11 6/03/11 530H C 3635 BLUE BONNET Point Repair - Sewer Lateral 6/7/2011 06/08/11 N/A 06/03/11 530H C 3641 WESTHEIMER Point Repair - Sewer Main Line 6/7/2011 06/08/11 N/A 06/09/11 532K C 3641 WESTHEIMER Point Repair - Sewer Main Line 6/7/2011 06/08/11 06/08/11 N/A 06/09/11 493W C 1 TREE FROG DR Point Repair - Sewer Main Line 6/7/2011 06/08/11 07/08/11 07/08/11 07/08/11 07/08/11 06/28/11 C C 3638 GRENNOCH Point Repair - Sewer Main Line 6/7/2011 06/08/11 07/08/11	5/23/2011	5729 AL			5/26/2011 05/	31/11		2/44	T			
12102 ARROWHEAD GLEN DR Count Repair - Sever Lateral 5/26/2011 06/01/11 06/11/11 0/0.571 57/12 C 5111 GRAPE Point Repair - Sever Lateral 5/26/2011 06/01/11 06/01/11 N/A 06/03/11 06/03/11 532C C 3635 BLUE BONNET Point Repair - Sever Connection 6/7/2011 06/08/11 N/A N/A 06/03/11 530H C 1 CHELSEA BL Point Repair - Sever Main Line 6/7/2011 06/08/11 N/A N/A 06/09/11 493W C 3641 WESTHEIMER Point Repair - Sever Main Line 6/7/2011 06/09/11 06/16/11 0/10/08/11 06/16/11 492S C 3638 GRENNOCH Point Repair - Sever Main Line 6/7/2011 06/28/11 0/7/08/11 0/7/08/11 0/7/08/11 0/7/08/11 C 4625 TONAWANDA Point Repair - Sever Main Line 6/21/2011 06/27/11 N/A N/A 06/12/11 C 6/21/2011 GRADAWANDA Point Repair - Sever Main Line 6/21/2011 06/27/11 N/A <td< td=""><td>-+</td><td>2208 RC</td><td>Ī</td><td></td><td>5/26/2011 06/</td><td>01/11</td><td></td><td></td><td>T</td><td></td><td></td><td></td></td<>	-+	2208 RC	Ī		5/26/2011 06/	01/11			T			
5111 GRAPE Fount Repair - Sewer Lateral 5/26/2011 06/01/11 N/A N/A N/A N/A N/A N/A N/A CARDIA CC C 3635 BLUE BONNET Point Repair - Sewer Lateral 6/7/2011 06/08/11 N/A N/A N/A 06/09/11 530H C 1 CHELSEA BL Point Repair - Sewer Main Line 6/7/2011 06/08/11 N/A N/A 06/09/11 532K C 1 TREE FROG DR Point Repair - Sewer Main Line 6/7/2011 06/09/11 06/16/11 06/16/11 N/A 06/16/11 492S C 3638 GRENNOCH Point Repair - Sewer Main Line 6/7/2011 06/21/11 6/13/2011 06/21/11 07/08/11 07/08/11 07/08/11 C 4625 TONAWANDA Point Repair - Sewer Main Line 6/21/2011 06/27/11 6/21/2011 06/27/11 N/A N/A 06/28/11 C		12102 AF			5/26/2011 06/	01/11	4/11		T			
3635 BLUE BONNET Point Repair-Sewer Connection 6/7/2011 06/08/11 N/A N/A N/A 06/09/11 53.0H C 1 CHELSEA BL Point Repair-Sewer Connection 6/7/2011 06/08/11 N/A N/A 06/09/11 53.2K C 3641 WESTHEIMER Point Repair-Sewer Main Line 6/7/2011 06/08/11 N/A N/A 06/09/11 493W C 1 TREE FROG DR Point Repair-Sewer Main Line 6/7/2011 06/21/11 06/16/11 N/A 06/16/11 492S C 3638 GRENNOCH Point Repair-Sewer Main Line 6/21/2011 06/21/11 07/08/11 07/08/11 07/08/11 07/08/11 C 4625 TONAWANDA Point Repair-Sewer Connection 6/21/2011 06/27/11 N/A N/A 06/12/11 C		5111 GF			5/26/2011 06/			T	T			
CHELSEA BL	6/1/2011	3635 BL		Point Repair Sawer Connection	6/7/2011 06/							
3641 WESTHEIMER Point Repair - Swer Main Line 6/1/2011 (6/09/11 06/08/11 N/A N/A 06/09/11 492N C 1 TREE FROG DR Point Repair - Swer Main Line 6/1/3/2011 (6/09/11 06/16/11 N/A 06/16/11 492S C 3638 GRENNOCH Point Repair - Sewer Main Line 6/21/2011 (6/28/11 07/08/11 07/08/11 07/08/11 07/08/11 530U C 4625 TONAWANDA Point Repair-Sewer Connection 6/21/2011 (6/22/11) N/A N/A 06/28/11 C	1	기		Soint Repair - Sewer Main Line						Ī		
TREE FROG DR Point Repair-Sewer Connection 6/21/2011 06/21/11 N/A 06/16/11 492S C	4	3641WE			6/7/2011 06/							
3638 GRENNOCH Point Repair-Sewer Main Line 6/21/2011 (6/28/11) 07/08/11 07/08/11 07/08/11 07/08/11 05/23/U C 4625 TONAWANDA Point Repair-Sewer Connection 6/21/2011 (6/27/11 N/A N/A N/A 06/28/11 532K C 531Z C C C C C C C	4	1 TR	DR	Point Repair-Sewer Connection	6/1/2011 06/				Γ			
4625 TONAWANDA Point Repair-Sewer Connection 6/21/2011 06/27/11 N/A N/A 06/28/11 5/32K C	4	3638 GR		Joint Repair - Sewer Main Ling	6/01/2011 06/			Ī	T			T
N/A N/A 06/27/11 531Z C	_	4625 10			6/24/2011 06/				T	Ī		T
					מקוו ומאיו או							

				ŀ				
		Nepair Date	Concrete Or Asphalt Date	Landscape Date	Closing	Key Map	2011 Council	2012
$\bot \bot$	Point Renair-Sewer Court						Districts	Districts
\perp	Point Repair-Sewer Connection	6/21/2011 06/28/11	N/A	06/29/11	06/20/11		(Old)	(New)
\perp		6/21/2011 06/24/11	N/A	06/28/11	00/29/11		S	¥
	Point Repair - Sewer Main Line	6/27/2011 06/30/11	N/A	07/07/11	07/07/11		S	ပ
7	Point Repair-Sewer Main Line	12/21/2010 12/28/10	N/A	N/A	12/20/11		O	J
1	Point Repair Sewel Colinection	12/31/2010 01/04/11	NA	Δ/N	12/29/10			O
4	Point Bensir Source	1/5/2011 01/10/11	N/A	VIV	01/05/11			×
	Point Beggir Sewer Main Line	1/11/2011 CANCELLED	N/A	V/V	01/11/11			
	Point Done - Sewer Main Line	1/11/2011 01/14/11	N/A	V/N	1/21/2011			0
-	Ding B Sewer Lateral	1/19/2011 01/27/11	A/N	N/A	01/14/11			
		1/21/2011 02/15/11	02/24/44	11/31/11	01/31/11			
	Point Bear-Sewer Connection	1/27/2011 02/03/11	N/A	N/A	02/24/11			0
_	Point Decirio	1/27/2011 02/02/11	N/A	11/12/20	02/21/11			0
3319 DRAGONWICK	Point Dogge Sewer Main Line	2/1/2011 02/10/11	N/A	02/22/11	02/22/11			
듸	Point Donoit Sewer Connection	2/1/2011 02/08/11	N/A	00000	02/11/11	571U D		
	Point Door - Sewer Main Line	2/1/2011 02/10/11	N/A	11/77/70	02/22/11			
682	Point Dear - Sewer Main Line	2/10/2011 02/15/11	ΔN	11/22/20	02/22/11	610C D		
2/8/2011 1309 DUNLAVY	Point Repair - Sewer Lateral	2/11/2011 02/12/11	VIV	NA	02/16/11	492Y D		
Ц	Point Repair - Sewer Main Line	2/14/2011 03/04/11	03/26/44	02/15/11	02/15/11			
		2/14/2011 02/28/11	11/02/20/11	N/A	03/28/11			
		2/14/2011 03/02/11		03/10/11	03/10/11			
		2/17/2011 CANCELLED		03/22/11	03/22/11			
Ц		02/23/11	V/V	N/A	2/22/2011		0	
4		2/18/2011 02/22/11		N/A		570V D		
4	Point Description	2/21/2011 02/28/11		11/62/20				I
_	Pine Bursting	2/21/2011 02/28/11		03/22/11			٥	
_	Remove and Donlage			V.N				
4	Point Renair - Seuce Main III	3/2/2011 03/04/11	6/11				0	
4	Point Repair-Sewer Main Line	3/7/2011 03/21/11			03/28/11			
4	Point Repair-Sewer Connection	3/7/2011 03/18/11		3/11	T		O	
3/36/2011 3025 BLOOMFIELD	Rehab Sanitary Sewarting	3/16/2011 03/18/11			03/23/11		ᄎ	
4	Point Renair-Sewer Connection	3/23/2011 04/07/11			T	3/2J	X	
4/2/2011 4200 STERLING	Point Repair - Sewer Main Ling				T	5/3B D		
1	Point Repair - Sewer Main Line		04/07/11		T		Y	
4	Point Repair-Sewer Connection	4/11/2011 04/20/11	N/A		T			
+	Point Renair - Sewer I storal	4/11/2011 04/12/11	N/A	N/A	T			
7	Remove and Replace	4/11/2011 04/12/11			T	534J		
4	Point Depair Common	4/13/2011 04/22/11	18/11					
4	Pine Bursting	4/25/2011 CANCELLED	Ī			571G D	포	
4	Point Denair Commen	4/27/2011 05/05/11		3/44			ပ	
_	Remove and Donloo	4/28/2011 05/02/11		T			ပ	
4	Point Repair Comment		7/11	T	T		¥	
\perp	Pine Bursting	5/2/2011 05/04/11		14/41	T		Q	
5/11/2011 1600 WELCH	Point Repair Sewer Connection	5/3/2011 05/12/11		T	05/05/11		ပ	
	Commented Connection	5/13/2011 05/16/11		T		533L D	٥	
						2		

Page 6 of 12

	No.	Work Type	Issue Date	Repair Date	Concrete Or Asphalt Date	Landscape Date	closing Date	Key Map	2011 Council	2012 Council
5/12/2011 5	5422 NORTHRIDGE	Point Repair - Sewer Main Line	5/16/2011 0	05/18/11					Districts (Old)	Districts (New)
L	1417 RICHMOND	Point Repair-Sewer Connection	5/16/2011 0	05/18/11	Y/Y	05/25/11	05/25/11	534W	0	
5/17/2011 3	3914 HIGHPOINT		5/17/2011 06/06/11	6/06/11	06/07/44	11/8/14	05/19/11	571W	O	*
	4911 RIDGESTONE		5/19/2011 0	05/23/11	N/A	Y/N	06/07/11	4922	D	o
L	6127 CONLEY	roint Repair-Sewer Connection	5/20/2011 05/25/11	5/25/11	N/A	4/X	05/23/11	572S	D	×
	1928 WEST LAMAR	Point Repair - Sewer Lateral	5/23/2011 05/25/11	5/25/11	N/A	A/A	05/26/11	611D	۵	*
5/21/2011	600 RICHMOND	Point Repair - Sewer Lateral	5/23/2011 05/25/11	5/25/11	V/N	A/A	05/26/11	533M	D	٥
6/4/2011 5	5335 BLYTHEWOOD	Point Repair - Sewer Main Line	5/24/2011 06/06/11	3/06/11	0/44	A/A	05/26/11	493J	۵	J
6/8/2011 5	5514 MACKINAW	Point Repair-Sewer Connection	6/8/2011 06/10/11	3/10/11	Ī	A/A	06/20/11	493W	٥	O
6/9/2011 5	5144 E OREM	Point Repair - Sewer Lateral	6/13/2011 00	06/15/11		N/A	06/20/11	534E	٥	
6/14/2011 15	15818 RIDGEBAR	Point Repair - Sewer Lateral	6/14/2011 06/16/11	3/16/11		05/20/11	06/20/11	571Y	٥	×
_	12827 SANDHURST	Point De la Sewer Lateral	6/16/2011 06	06/20/11		06/36/44	07/05/11	573R	۵	٥
_	12811 PANAY		6/17/2011 06	06/24/11		11/67/00	05/25/11	571Z	O	¥
L	5626 LAKEFIELD	Point Repair-Sewer Connection	6/21/2011 06/24/11	1/24/11		11/87/07	06/29/11	574N	Ω	0
6/24/2011	811 DAMON	Point Repair-Sewer Connection	6/21/2011 06/24/11	//24/11		11/67/00	06/29/11	573R		0
Ι.	12018 BINGHAMPTON	Left Repair - Sewer Lateral	6/27/2011 06/29/11	//29/11		11/67/01	06/29/11	574E		٥
-	12321 PALMBEACH	Install Manhole	1/11/2011 02	02/28/11		N/A	06/29/11	493N	٥	S
1/28/2011 10(10027 HINDS	ripe Bursting	1/11/2011 02/10/11	/10/11		N/A	03/01/11	574S		
<u> </u>	1106 SMITH		1/31/2011 02	02/07/11		11//170	02/17/11	576R	E	Ш
L	6808 EASTHAVEN RI VI	Remove & Replace-Sewer Lateral	2/3/2011 02/08/11	/08/11	4/44	02/22/11	02/22/11			
2/15/2011 156	15619 GREAT SALT		2/15/2011 3/	3/10/2011	Ī	N/A	03/21/11		E	
	8022 ALMEDA GENOA RD	Point Repair-Sewer Connection		03/02/11		A/A	3/28/2011			
Ц	923 RUELL		2/21/2011 03	03/01/11		N/A	03/02/11			Ш
2/21/2011 9	915 RUELL		2/25/2011 CANCELLED	NCELLED		03/16/11	03/16/11		E	
L	919 RUELL	Point Repair - Sewer Main Line	2/25/2011 CANCELLED	NCELLED		N/A	02/28/11			
3/21/2011 106	10600 SABO	Fipe Bursting	3/1/2011 03	03/21/11	VIN	N/A			E	
	731 FAWN		3/29/2011 04/13/11	13/11		A/N			E	
4/10/2011 128	12822 GOTHAM	Point Repair - Sewer Main Line	3/29/2011 04	04/04/11		N/A			E	
-	12683 CELIA		4/11/2011 04	04/13/11		04/08/11			E	
	12671 CELIA DR		4/25/2011 04/27/11	27/11		04/21/11			E	
	10900 MYKAWA		4/28/2011 04/	04/28/11		05/03/11			E	
4	5635 ORIOLE	Point Benzir Committee	4/29/2011 05/03/11	03/11		NIA			E	
4	8641 WAYFARER	Point Repair Sewer Main Line	4/29/2011 5/3/11	/11		05/17/14			٥	
	811 MARLEEN	Point Doors	5/16/2011 05/19/11	19/11	1/11	1 2 2 2			Ш	
_	751 FAWN ST	Point Doggir Sewer Lateral	5/19/2011 05/23/11	23/11	_					
_	5555 BERRY CREEK DR	Boint De Camer Lateral	5/19/2011 05/20/11	20/11		777		576A E		
	9617 SUMERLIN	Point Descir Sewer Main Line	5/25/2011 05/	05/27/11		06/06/11	T		Ш	
	536 MARLEEN	Point Point Commission	6/8/2011 06/09/11	19/11		T	T		E	
_	10923 SAGEWILLOW		6/8/2011 RECALLED	CALLED			T	576S E		
-4	9600 FREEDALE		6/17/2011 06/28/1	28/11					E	
	12515 ALMEDA GENOA DR		6/28/2011 06/29/1	29/11		7/44			Q	
_	7302 UNIVERSAL	Point Desir Sewer Main Line	6/28/2011 06/29/11	29/11	5/11			576R E	Q	
1/8/2011 880	38 WILCREST DR	Point Door 1	1/4/2011 01/06/11	16/11		ç	T	576R E	Ш	
		I dill Repail - Sewer Main Line	1/11/2011 01/19/1	9/11		1/31/11	01/24/11	529J F	Ŧ	
			Dage 6 of 12			7		529Q F		
			71 10 0 aße							

Date No.	Sureet Name	Work Type	Issue Date Repair Date		La	Closing	Key Map	2011	2012
				Asphalt Date				Council	Council
1/5/2011 1290(12900 HIGH STAR	Point Repair - Sewer Main Line	1/12/2011 01/18/11					(Old)	UISTFICTS (New)
+	10507 SIMAN CI EN	Point Repair-Sewer Connection	1/27/2011 02/07/11	02/15/11	ΝΆ	02/15/11	528C	L	
_	6705 WESTAICK	Point Repair - Sewer Main Line	1/28/2011 02/25/11	NA	02/15/11	02/15/11			
1/31/2011 11402	11402 GREENG ANE	Point Repair - Sewer Main Line	2/1/2011 02/23/11	V/N	02/25/11	02/25/11			4
ــــ	8503 ANGDON	Point Repair-Sewer Connection	2/1/2011 02/21/11	V.N	03/08/11	03/08/11			4
╄	11415 ENSBROOK	Point Repair-Sewer Connection	2/7/2011 02/12/11	V/N	N/A	02/21/11		<u></u>	I
L	6522 SHARPVIEW	Point Repair-Sewer Connection	2/7/2011 02/12/11	V/N	02/22/11	02/22/11		i L	
L	8611 BROOKCREST	Foint Repair - Sewer Lateral	2/15/2011 02/21/11	A/M	02/22/11	02/22/11	569B	11	
	8600 DAIRY ASHEORD BLVD	Point Repair-Sewer Connection	2/15/2011 CANCELLED	A/N	N/A	02/21/11	530M	,	
L	8503 CLAREWOOD	Pipe Bursting		04/01/11	V/V	2/22/2011	528R	11	
7	11019 MONTVERDE		3/11/2011 03/29/11	N/A	4 × ×	04/04/11	528R		
-	6314 FERRIS	Point Repair-Sewer Connection	3/16/2011 03/19/11	N/A	03/20/44	03/29/11	530F	,	
Ц	6607 BURNING TREE	Point Point Sewer Main Line	3/17/2011 CANCELLED	N/A	NIA	03/29/11			
	6314 FERRIS	Pine Burging	3/23/2011 03/31/11	NA	04/11/14	3/23/2011			
Ц	7118 LONGVINE	Point Penair Same 1	3/28/2011 03/26/11	NA	N/A	03/20/44	530F	7	
4	8808 WILCREST	Pine Rusting	4/15/2011 04/20/11	N/A	04/26/11	03/20/11		7	
\perp	7503 BOONE RD	Point Beasin Comment	4/22/2011 05/16/11	N/A	06/02/11	04/20/11			
	5806 IMOGENE	Point Beggir Committee	5/20/2011 05/24/11	NA	N/A	05/02/11			
-	13218 AGARITA	Pohah Maghall - Sewer main line	6/13/2011 06/15/11	N/A	06/17/11	11/07/07		<u>L</u>	
i	13218 AGARITA DR	Point Densir Committee	6/16/2011 CANCELLED	NA	N/A	6/24/2044			
	12647 ASHFORD HILLS DR		6/21/2011 06/24/11	N/A	06/24/11	06/24/24			
_	2206 PASO RELLO	Point Repair Sewer Connection	12/28/2010 DBO	N/A	N/A	00/24/11			
_	3806 ARTDALE	Point Repair Source Company	1/4/2011 01/07/11	N/A	N/A	01/02/44			
-+	13815 BARRYKNOLL	Point Repair Source Later	1/5/2011 01/10/11	01/21/11	N/A	01/24/11		<u>0</u>	
_	11135 TUPPER LAKE DR	Point Repair Source Main	1/11/2011 01/27/11	ΝΑ	01/31/11	04/34/44	490X		
	14146 HILLVALE	Point Repair Comment Line	1/18/2011 01/27/11	N/A	01/31/11	01/31/11		<u></u>	
	14100 HILLVALE	Pipe Burging	1/25/2011 02/15/11		N/A	02/45/44			
+	11700 SOUTHLAKE				N/A	02/13/11		<u></u>	
-	9022 CHEER	Point Repair-Sewer Connection	1/27/2011 01/29/11	8/11	8/11	03/04/44	488K		
-	10735 SUGAR HILL DR				T	02/28/14	4685		
4	5854 SAN FELIPE	Point Repair - Sewer Main Line	1/31/2011 02/08/11		T	02/20/11			
4	9021 CLARKCREST	Point Repair-Sewer Connection	11.			2/18/11		200	
1/27/2011 3240	3240 INWOOD		2/7/2011 CANCELLED			2/15/11			
4	135 UAVERSIA	Point Repair-Sewer Connection	2/8/2011 03/10/11	5/11		03/25/11			T
1	714 KINICETONICE	Point Repair - Sewer Main Line	2/8/2011 CANCELLER		1/11	02/21/11			
\perp	3114 NINGS LONE VALE DR	Point Repair - Sewer Main Line	2/8/2011 02/18/14			2/15/11	490J		T
1	LOCKE LIN	- Sewer	2/15/2011 02/22/14	1/11		03/11/11	528B		
Ľ	137 HAVERSHAM 5854 SAN EELIDT	Pipe Bursting	2/15/2011 04/15/11		5/11	02/25/11		<u>. c</u>	
+	DOIND WITH	Remove and Replace	2/18/2011 03/04/11			04/20/11	490J		T
+	12004 BRIAK WES	Point Repair-Sewer Connection	2/24/2011 03/04/11	6/11		03/28/11		0	I
-	10030 MEADOW LAKE DR	Point Repair-Sewer Connection	2/21/2011 03/04/11		03/26/11	Γ	Ī	פופ	
-	172 TO SANDFIELD	Point Repair-Sewer Connection	2/28/2011 02/23/11			02/26/11		<u>ו</u>	
	INAVIALA	Point Repair-Sewer Connection	2/28/2011 03/10/11			03/16/11	488J	٥١٥	
			11/21/2011/2011	N/A	N/A	03/21/11		00	T
			Page 7 of 12						

Date No.	***************************************		issue Date	Repair Date	Concrete Or Asphalt Date	Landscape Date	Closing Date	Key Map	2011 Council	2012 Council
+	11946 SUMMERDALE	Point Repair-Sewer Connection	7,700						Districts	Districts
	3 PLANTATION	Point Repair Counce Main	3/3/2011 03/14/1	3/14/11	N/A	A/N	03/14/14	14007		(MAN)
	707 HARVEST MOON	Adjust Manhole to Grade	3/3/2011 03/15/11	3/15/11	N/A	N/A	03/15/11	409N	5 0	او
	1430 FOUNTAINVIEW	Point Repair - Sewar Main 1:	3/8/2011 03/24/11	3/24/11	04/18/11	N/A	04/18/11	490N	יפ	9
	12739 MEMORIAL	Point Bongir Come Come		03/22/11	03/29/11	N/A	03/30/44	400M		0
-	1 TEALWOOD	Point Doggie Sewer Connection	3/8/2011 T	TRANSFERRED	NA	A/A	03/30/11	491N		ß
-	6127 CEDAR CREEK	Point Beasin Sawer Main Line	3/22/2011 C	3/22/2011 CANCELLED	NA	V AV	4/6/2014	489H	0	0
_	2 LAKE SIDE PLACE	Point Depart - Sewer Main Line	3/22/2011 C	CANCELLED	N/A	N/A	4/0/2011	489M 490J		_O
3/16/2011 60	606 WEST FOREST	Point Repair - Sewer Main Line		ANCELLED	N/A	V/V	3/23/2011	491N		ŋ
3/20/2011 753(7530 BRIAR ROSE	Point Repair-Sewer Connection	3/23/2011 0:	03/28/11	N/A	VIV.	3/31/2011	489P		ပ
7	11406 DEL MONTE	Point Repair - Sewer Main Line		03/31/11	N/A	Y Y Y Y Y Y Y Y Y Y	03/28/11	489E	၅	9
5	5688 GREEN TREE	Point Poor : Sewer Connection		04/11/11	N/A	04/21/11	04/01/11	490R		_O
	267 MAPLE VALLEY DR	Point Point Barries Sewer Connection	4/19/2011 04	04/25/11	N/A	N/A	04/27/11	489P		(J)
4/24/2011 1313(13130 KIMBERLEY	Point Repair - Sewer Main Line	4/26/2011 05/13/11	3/13/11	N/A	Y/N	04/25/11	491K		S
4/29/2011 13130	13130 KIMBERI FY	Foint Repair - Sewer Main Line	4/27/2011 NRN 4/28/201	RN 4/28/2011	N/A	OE /05/44	05/13/11			C
-	1100 SAGE DR	Nepair Mannole Seal	4/29/2011 04/29/11	1/29/11		11/00/00	05/05/11			S
_	1530 S KIRKWOOD	Point Repair-Sewer Connection	5/3/2011 05	05/05/11	7/11	05/17/14	04/29/11		ß	9
5/5/2011 10803	10803 WICKERSHAM	Point Repail-Sewer Connection		05/10/11		05/12/44	11/81/00			(2)
5/11/2011 13175	13175 RUMMEL CREFK DR	Point Repair - Sewer Main Line	5/6/2011 05	05/13/11		05/12/11	05/13/11			(2)
	6201 CHEVY CHASE	Point Repair - Sewer Lateral	5/13/2011 05/17/11	117/11	N/A	05/10/11	05/19/11			(2)
	14018 SWISSHILL	Point Desgr. Sewer Connection	5/17/2011 TF	5/17/2011 TRANSFERRED SWQ	NA	N/A	05/19/11			G
4	1503 HOLLY RIVER	Point Repair Source Co.	5/20/2011 05	05/24/11	Ī	A/A	05/27/11			
_	3518 KINGSTON VALE DR	Point Repair Sewer Connection	5/20/2011 05/24/11	/24/11		05/26/11	05/26/11	488F	9 0	
٩	6007 FLOYD	Point Repair Sewer Lateral	5/26/2011 05	05/27/11	06/16/11	NA	06/16/11			اق
	638 CHERRY BARK	Point Repair Company	6/6/2011 06	06/07/11		06/15/11	06/15/11			
\perp	ELECTRA	Point Repair Council At 1	6/6/2011 06	06/08/11		N/A	06/08/14			
	733 RIEDEL	Point Repair Source Main	6/7/2011 06/08/11	/08/11	N/A	N/A	06/00/11			
_+	13200 MEMORIAL DR	Adjust Manhole to Grado	6/20/2011 06/27/11	/27/11		NA	06/27/11	4090		
4	7523 OLYMPIA	Point Repair-Sewer Connection	6/27/2011 07	07/01/11		N/A	07/01/11			ی ای
\perp	1809 POTOMAC DR	Point Repair - Sewer Main Line	6/20/2044 04	06/29/11		07/13/11	07/13/11			
12/30/2010 2/10	2/10 HARDY	Point Repair - Sewer Lateral	1/5/2011 CA	CANCELLED		N/A	07/11/11		000	
L	902 WASHING LON AVE	Point Repair - Sewer Main Line	1/5/2011 CI	CLOSENDA		03/02/11	03/02/11			
T.	3317 REIN	Point Repair-Sewer lateral	1/10/2011 01/12/11	12/11	04/24/44		02/02/11			
L	3200 CENTER		1/10/2011 01/12/11	12/11					I	
L	1522 ARI INGTON		1/11/2011 01/	01/14/11	4/14	1				
L	1515 SPRING	Point Repair-Sewer Connection		14/11	Ī	01/31/11				
L	1317 OI FANDER		1/18/2011 01/21/11	21/11	E/44			453W H	1	
	1000 PETTIT		1/19/2011 01/	01/21/11		A N	Т			
	310 W 13TH		1/24/2011 01/31/11	31/11			Ţ			
1/21/2011 3515	3515 DELHI		1/24/2011 01/28/11	28/11	Ī				I	
1/23/2011 3704	3704 ENGELKE		1/24/2011 01/31/11	31/11	18/11			452Z H	<u>၂</u>	
1/28/2011 704	704 HIGHI AND		1/27/2011 01/:	01/31/11	T	02/28/17				
1/29/2011 811	811 DOROTHY			02/02/11		E/41	T			
		Louin Repair - Sewer Main Line	1/31/2011 TR/	TRANSFERRED		Ī	11/61/20	493B	エ	

	٠,
۳	-
c	כ
Č	ú
٠,	٥
c	V

Action Point Regain: Sewer Lateral 137(201) (2002)11 NNA (2015)11 (2015)11 (430)	107/2014 242			issue Date	Repair Date	Concrete Or Asphalt Date	Landscape Date	Closing Date	Key Map	2011 Council Districts	2012 Council Districts
1200 P.C. CAMPANA POINT REPAIR 1912/01	1	* CHAPMAN	Point Repair - Sewer Lateral	1/31/2011 0:	2/02/11	A/N	00145144			(0ld)	(New)
1500 PAGE PREMAN Point Regals - Sever Main Line 207011 1001	2	1 CHAPMAN	Point Repair - Sewer Lateral	1/31/2011 0;	2/02/11	N/A	02/15/11	02/15/11	493D	I	ı
1401/05/WULEY	L	3 FREEMAN	Point Repail - Sewer Main Line	2/7/2011 C	ANCELLED	NA	N/A	11/61/20	453L	I	ᆈ
110E/COSMOSE CONTRIBUTION CONT	L	FRAWLEY	Point Repair - Sewer Lateral	2/8/2011 02	2/11/11	NA	V/N	1/0/17	493D	I	ᆈ
1300 CMMC	L	COSMOS	Point Repair-Sewer Connection	2/8/2011 0;	2/11/11	03/07/11	V/N	11/11/20	493G	I	I
12448 WHITE OAK OR CUIT REPAIR - Sever Cornection 2144201 (2012)111 (AVX 1242)111 (AVX 1243)111 (AVX 1243)11 (AVX 1243)11	L	CAMPRELL	Point Repair - Sewer Lateral	2/8/2011 02	2/10/11	N/A	V. 1	03/07/11	453V	I	I
2419 [MAN 1922 1900 19	L	WHITE OAK DE	Point Repair - Sewer Main Line	2/14/2011 02	2/15/11		N/A	02/11/11	493C	I	I
2419 MANN	╀	HOLIETON OR	Point Repair-Sewer Connection	2/14/2011 03	116/11		N/A	02/25/11	493D	I	_
1571 1971	Ļ	TEBBY	Point Repair - Sewer Lateral	2/14/2011 03	1/46/14		02/24/11	02/24/11	493B	I	T
6501 GOLD Point Repair Sever Connection 2152201 221711 NIA 1022111 02224	1	IERRI	Point Repair - Sewer Main Line	2/15/2011 02	145/44		N/A	02/24/11	493C		_
350 100	4	MANN	Point Repair - Sewer Lateral		7 13/11	4/11	N/A	02/25/11	493D		-
6581/THREURED Point Repair - Sewer Main Line 2152011 (2017) 1037011 NNA NNA 0370411 4534 H 1007 (RNCGALLION Point Repair - Sewer Main Line 21752011 (2017) 1037011 NNA 0370411 4994 H 1007 (RNCGALLION Point Repair - Sewer Cornection 21752011 (2017) 1037011 NNA 0370411 4934 H 1007 (RNG Point Repair - Sewer Cornection 21752011 (2017) 1037011 NNA 0370411 4938 H 1007 (RNG Point Repair - Sewer Lateral 22752011 (2022) NNA 0370411 4938 H 1007 (RNG Point Repair - Sewer Lateral 22752011 (2022) NNA 0370411 4938 H 1007 (RNG Point Repair - Sewer Lateral 22752011 (2022) NNA 0370411 4938 H 1008 (RNG Point Repair - Sewer Lateral 22752011 (2022) NNA 0370411 4938 H 1008 (RNG Point Repair - Sewer Lateral 22752011 (2022) NNA 0370411 4938 H 1008 (RNG Point Repair - Sewer Lateral 22752011 (2022) NNA 0370411 4938 H 1008 (RNG Point Repair - Sewer Lateral 22752011 (2022) NNA NNA 0370411 4938 H 1008 (RNG Point Repair - Sewer Lateral 342011 (2018) NNA NNA 0370411 4530 H 1008 (RNG Point Repair - Sewer Lateral 342011 (2018) NNA NNA 0370411 4530 H 1008 (RNG Point Repair - Sewer Lateral 342011 (2018) NNA NNA 0370411 4530 H 1008 (RNG Point Repair - Sewer Lateral 342011 (2018) NNA NNA 037041 4530 H 1008 (RNG Point Repair - Sewer Lateral 342011 (2018) NNA 037041 4330 H 1008 (RNG Point Repair - Sewer Lateral 342011 (2018) NNA 037041 4330 H 1008 (RNG Point Repair - Sewer Lateral 342011 (2018) NNA 037041 4330 H 1008 (RNG Point Repair - Sewer Lateral 342011 (2018) NNA 037041 4330 H 1008 (RNG Point Repair - Sewer Lateral 322011 (2014) NNA 037041 4330 H 1008 (RNG Point Repair - Sewer Main Line 322011 (2014) NNA 030711 4330 H 1008 (RNG Point Repair - Sewer Lateral 322011 (2014) NNA 030711 43	1	GOLD	Point Repair-Sewer Copposition	2/13/2011 02	717/11	N/A	02/21/11	02/21/11	454		- -
1107/RICGALLION Install Mancie 21/16/2011 1307/111 NNA 1000/11 4544 H 1107/RICGALLION Point Repair-Sever Connection 21/16/2011 1307/11 NNA 1000/11 1433A H 1000/RICGALLION Point Repair-Sever Connection 21/16/2011 1307/11 NNA 1300/11 1433A H 1433	1	LATHROP	Point Repair - Sewer Main Line	70 1107/61/7	917//11		NA	03/16/11	4537/		_ -
1007 MCGALLON		THRELKELD		2/15/2011 02	2/17/11		N/A	02/18/11	11707		_ .
935 ELOLIO Cuin Repair. Sewer Main Line 2/18/2011 (0.202711 M.N.A. (0.50811 413.2A H 1700 (MING) Cuin Repair. Sewer Main Line 2/18/2011 (0.202711 M.N.A. (0.500711 45.3B H 43.3B H 43.3B H 43.3B H 43.4B M.N.A. (0.500711 45.3B H 43.3B M.N.A. (0.500711 45.3B H 43.3B M.N.A. (0.500711 45.3B H 43.3B M.N.A. (0.500711 45.3B M.N.A. (0.500711 45.3B H 43.3B M.N.A. (0.500711 45.3B M.N.A. (0.50071 45.3B M.N.A. (0.500711 45.3B M.N.A. (0.500711 45.3B M.N.A. (0.500711 45.3B M.N.A. (0.50071 45.3B	Ξ	MCGALLION	Doint Don Community	2/16/2011 03	1/01/11	4/11	N/A	02/04/44	L+0+.		_
1000 kNG 1000 kNG	├-	EUCID	rulli Repair-Sewer Connection	2/18/2011 03	//02/11		03/00/14	03/04/11	493A		ل
3418 HOUSTON AVE Fourt Repairs - Sewer Lateral 2718/2011 5712/2011 WA 500/111 4638 H 1345 HOUSTON AVE Remove and Replace 221/82011 (2021/971) 100 (2011/11 (4938) H 4638 H 1346 LINGS Point Repair - Sewer Lateral 227/2011 (2023/11 (2023/11 (2024/11	L	KING	Point Repair - Sewer Main Line	2/18/2011 03	701/11		1/00/00	03/08/11	413Y		_
745 RZLNISTON AVE Remove and Replace 27/12/01/02/23/11 NNA 03/02/11 453R H 316 RNISS Point Repair Sewer Connection 27/12/01/02/23/11 NNA 03/02/11 493B H 100 RNISS Point Repair Sewer Connection 27/12/01/02/23/11 NNA 02/24/11 493B H 1316 RNISS Point Repair Sewer Connection 27/12/01/02/23/11 NNA 02/24/11 493B H 1315 RNISS Point Repair Sewer Connection 27/12/01/02/23/11 NNA 02/24/11 493C H 1315 RNISS Point Repair Sewer Connection 27/12/01/02/23/11 NNA 03/24/11 493C H 1316 RNISS Point Repair Sewer Connection 27/2/20/11 03/02/11 NNA 03/22/11 493C H 1316 RNISS Point Repair Sewer Connection 27/2/20/11 03/02/11 NNA 03/22/11 493C H 1316 RNISS Point Repair Sewer Connection 37/2/20/11 03/02/11 NNA 03/22/11 493C H 1316 RNISS Point Repair Sewer Connection 37/2/20/11 03/02/11 NNA 03/22/11 493C H 1316 RNISS Point Repair Sewer Connection 37/2/20/11 03/02/11 NNA 03/22/11 493C H 1316 RNISS Point Repair Sewer Lateral 37/2/20/11 03/02/11 NNA 03/22/11 493C H 1316 RNISS Point Repair Sewer Main Line 38/2/20/11 03/02/11 NNA 03/22/11 493C H 1316 RNISS Point Repair Sewer Main Line 38/2/20/11 03/02/4/11 NNA 03/2/20/11 493C H 1316 RNISS Point Repair Sewer Main Line 32/2/20/11 03/02/4/11 NNA 03/02/11 493C H 1316 RNISS Point Repair Sewer Main Line 32/2/20/11 03/02/4/11 NNA 03/02/1/11 493C H 1316 RNISS Point Repair Sewer Main Line 32/2/20/11 03/02/4/11 NNA 04/07/11 493C H 1316 RNISS Point Repair Sewer Main Line 32/2/20/11 03/02/4/11 NNA 04/07/11 494H H 1316 RNISS Point Repair Sewer Lateral 37/2/20/11 03/02/4/11 04/02/11 494H H 1316 RNISS Point Repair Sewer Lateral 37/2/20/11 03/02/4/11 04/02/11 04/02/11 49/02/4/11 04/02/11 04/02/11 04/02/11 04/02/11 04/02/11 04/02/11 04/02/11 04/02/11 04/0	Ļ	HOLISTON ANT	Point Repair - Sewer Main Line	2/18/2011 2/2	22/2011	4 14 4	NA	03/02/11	493B		_
1316 Discreptive	1	A PI I I OCT OF THE	Remove and Replace	2/18/2011 02	140/44		N/A	03/01/11	453R		_
1316 CHANNS Point Repair - Sewer Lateral 227/2011 102/23/11 NNA NNA 027/24/11 493Y H 1316 CHANNS Point Repair - Sewer Lateral 225/2011 03/23/11 NNA NNA 027/24/11 493Y H 1316 CHANNE Point Repair - Sewer Connection 225/2011 03/24/11 NNA 03/22/11 494C H 1316 CHANNE Point Repair - Sewer Connection 225/2011 03/24/11 NNA 03/22/11 494C H 1317 CHANNE Point Repair - Sewer Lateral 34/2011 03/24/11 NNA 03/22/11 494C H 1301 SYLVESTER Point Repair - Sewer Lateral 34/2011 03/24/11 NNA 03/22/11 494T H 1301 SYLVESTER Point Repair - Sewer Lateral 37/2011 03/24/11 03/24/11 03/24/11 494T H 1301 SYLVESTER Point Repair - Sewer Lateral 37/2011 03/24/11	\perp	ARLINGION	Point Repair-Sewer Connection	2/24/2044 02	113/11		02/24/11	02/24/11	493B		. .
1315 OMAR Repair Manhole Seal 22242011 02225111 NIA NIA NIA 0202411 433Y H 1315 OMAR Point Repair Sewer Lateral 22252011 0302111 NIA 0302111 433R H 1315 OMAR Point Repair Sewer Connection 22252011 0302111 NIA NIA 030211 433R H 1316 OMAR Point Repair Sewer Connection 22252011 0302111 NIA NIA 030211 433R H 1316 OMAR Point Repair Sewer Connection 22252011 0302111 NIA NIA 030211 433R H 1317 OMAR Point Repair Sewer Connection 34/2011 0303111 NIA 030211 433R H 1301 ESTER Point Repair Sewer Lateral 34/2011 0303811 0302411 0302411 433R H 1401 NM SEAR Point Repair Sewer Lateral 33/2011 0316811 NIA 0312011 0302411 0302411 433R H 1401 NM SEAR Point Repair Sewer Lateral 33/2011 0316811 NIA 040611 439R H 1401 NM SEAR Point Repair Sewer Lateral 33/2011 0316811 NIA 040611 4302 H 1401 NM SEAR Point Repair Sewer Lateral 33/2011 0310411 NIA 040611 4302 H 1401 NM SEAR Point Repair Sewer Lateral 33/2011 0310411 NIA NIA 03/2011 4302 H 1401 NM SEAR Point Repair Sewer Lateral 33/2011 0310411 NIA NIA 03/2011 4302 H 1401 NM SEAR Point Repair Sewer Lateral 33/2011 03/2011 NIA NIA 03/2011 43/201 1401 NM SEAR Point Repair Sewer Lateral 33/2011 03/2011 NIA NIA 03/2011 43/201 141 NAN NOLAN Point Repair Sewer Lateral 33/2011 03/2011 NIA 04/0011 43/201 41/201 141 NAN NOLAN Point Repair Sewer Lateral 33/2011 03/2011 04/0011 NIA 04/0011 43/201 41/201 141 NAN NOLAN Point Repair Sewer Lateral 33/2011 03/2011 04/0011 04/0011 43/201 41/201 04/0011 04/0011 43/201 41/201 04/0011 04/0011 43/201 41/201 04/0011 04/0011 43/201 41/201 04/0011 04/0011 43/201 41/201 04/0011 04/0011 04/0011 43/201 41/201 04/0011 04/0011 04/0011 04/0011 41/201 41/201 04/0011 04/0011 04/0011 04/0011 04/0011 04/0011	Ţ	ENNIS	Point Repair - Sewer aferal	2/04/2044 02	11/62/			03/08/11			١,
1316 Olaxe Point Repair - Sewer Lateral 2.245/2011 0.302111 NA NA 0.225/2011 0.30211 0	4	KING	Repair Manhole Seal	2/2/1/2011 02	/23/11			02/24/11	Ī		, .
1315 OMAR	4	GRUMBACH	Point Renair - Sewer storol	2/24/2011 02	/25/11			02/25/11			_l.
532 CORTLAND Point Repair-Sewer Connection 2258/2011 (3030211 NNA NNA 0302/11 493A H 510 NEYLAND Point Repair-Sewer Connection 2288/2011 (3030311 NNA 0302411 453A H 510 NEYLAND Point Repair-Sewer Main Line 3/4/2011 (30308/11 0302411 0302411 453A H 510 NEVLASTER Point Repair-Sewer Lateral 3/4/2011 (30308/11 0302411 0302411 453A H 510 STULESTELE Point Repair-Sewer Lateral 3/4/2011 (30308/11 0302411 0302411 453A H 521 NENDEL Point Repair-Sewer Lateral 3/4/2011 (30308/11 0302411 0302411 453B H 522 WENDEL Point Repair-Sewer Lateral 3/4/2011 (30308/11 0406/11 NNA 0314/11 453B H 523 WENDEL Point Repair-Sewer Lateral 3/4/2011 (30308/11 NNA 03024/11 433B H 524 LAWRENCE Point Repair-Sewer Main Line 3/4/2011 (20308/11 NNA NNA 0314/11 433B H 525 JANEANCE Point Repair-Sewer Main Line 3/4/2011 (30304/11 NNA 0318/11 433B H 520 STULESTELE Point Repair-Sewer Main Line 3/4/2011 (30304/11 NNA NNA 0318/11 433B H 520 STULESTER Adjust Mannole to Grade 3/4/2011 (30304/11 NNA NNA 0318/11 433B H 520 STULESTER Adjust Mannole to Grade 3/4/2011 (30304/11 NNA NNA 03104/11 433E H 520 STULESTER Point Repair-Sewer Main Line 3/20/2011 (30304/11 NNA NNA 03/30/11 433E H 520 STULESTER Point Repair-Sewer Main Line 3/20/2011 (30304/11 NNA 04/00/11 434B H 5217 CHAPMAN Point Repair-Sewer Lateral 3/20/2011 (30304/11 NNA 04/00/11 434B H 5217 CHAPMAN Point Repair-Sewer Lateral 3/20/2011 (30304/11 NNA 04/00/11 434B H 5217 CHAPMAN Point Repair-Sewer Lateral 3/20/2011 (30304/11 NNA 04/00/11 434B H 5217 CHAPMAN Point Repair-Sewer Lateral 3/20/2011 (30304/11 NNA 04/00/11 434B H 5217 CHAPMAN Point Repair-Sewer Lateral 3/20/2011 (30304/11 NNA 04/00/11 434B H 5217 CHAPMAN Point Repair-Sewer Lateral 3/20/2011 (30404/11 NNA 0		OMAR	Point Bonair Course Catelal	2/25/2011 03	/01/11			03/24/14			اـ
510 INEYLAND		CORTLAND	Point Densir Sewel Connection	2/25/2011 03	/02/11						اہ
134 NMLBY		NEYLAND	Boint Borner Connection	2/28/2011 03,	/03/11						ل
303 SYLVESTER	L	N MI BY	Form Repair - Sewer Main Line	3/3/2011 03,	/08/11						,
301 ESTELEA Point Repair-Sewer Connection 34/2011 03/24/11 03/24/11 03/24/11 453.0 H 504 E 11TH ST	L	SVIVESTED	Point Repair - Sewer Lateral	3/4/2011 03	/16/11	i					_
SOLOR NICE Point Repair - Sewer Lateral 37/2011 03/24/11 03/24/11 03/24/11 453U H 1948 E1TH NIA 04/05/11 494T H 1953 WENDEL Point Repair - Sewer Lateral 3/8/2011 03/14/11 NIA 03/14/11 453W H 1947 LAWNENCE Point Repair - Sewer Lateral 3/8/2011 03/17/11 NIA NIA 04/05/11 493D H 1951 LAWNENCE Point Repair - Sewer Main Line 3/8/2011 03/17/11 NIA NIA 03/18/11 493D H 1952 LAWNENCE Replace Casting 3/8/2011 03/17/11 NIA NIA 03/18/11 493D H 1952 LAWNENCE Replace Casting 3/8/2011 03/17/11 NIA NIA 03/18/11 493D H 1952 LAWNENCE Replace Casting 3/8/2011 03/17/11 NIA 04/07/11 493D H 1953 LAWNENCE Replace Casting 3/8/2011 03/17/11 NIA 04/07/11 493D H 1954 LAWNENCE Replace Casting 3/8/2011 03/24/11 NIA 04/07/11 493D H 1955 LAWNENCE Replace Casting 3/8/2011 03/24/11 NIA 04/07/11 493D H 1955 LAWNENCE Replace Casting 3/2/2011 03/24/11 NIA 04/07/11 494D H 1955 LAWNENCE Replace Casting 3/2/2011 03/21/11 NIA 04/07/11 494D H 1955 LAWNENCE Replace Casting 3/2/2011 03/21/11 NIA 04/07/11 494D H 1955 LAWNENCE Replace Casting 3/2/2011 03/21/11 NIA 04/07/11 494D H 1955 LAWNENCE Repair - Sewer Lateral 3/2/2011 03/21/11 NIA 04/07/11 494D H 1955 LAWNENCE Repair - Sewer Lateral 3/2/2011 03/21/11 NIA 04/07/11 494D H 1955 LAWNENCE Repair - Sewer Lateral 3/2/2011 03/21/11 NIA 04/07/11 494D H 1955 LAWNENCE Repair - Sewer Lateral 3/2/2011 03/21/11 NIA 04/07/11 494D H 1955 LAWNENCE Repair - Sewer Lateral 3/2/2011 03/21/11 04/07/11 04/07/11 494D H 1955 LAWNENCE Repair - Sewer Lateral 3/2/2011 04/07/11 04/07/11 04/07/11 04/07/11 04/07/11 04/07/11 04/07/11 04/07/11 04/07/11 04/07/11 04/07/11 04/07/11 04/07/11 04/07/11 04/07	L	ESTELL F	Point Repair-Sewer Connection	3/4/2011 03	/08/11	, , ,					L
104/05/11 NIA 04/05/11 H 1 1 1 1 1 1 1 1	\perp	C315LLE	Point Repair - Sewer Lateral	3/7/2011 03	146/44		4/11				_
SAZ WENDEL	\perp		Point Repair - Sewer Lateral	3/8/2014 02	10/1						_
94/LAWRENCE Point Repair - Sewer Main Line 3/01/2011 CLOSENRN N/A N/A 04/08/11 493B H 915 LAWRENCE Replace Casting 3/8/2011 CLOSENRN N/A N/A N/A 1/1/2011 492D H 4 19 LAWRENCE Replace Casting 3/8/2011 CLOSENRN N/A N/A N/A 1/1/2011 492D H 4 19 EATH ST Adjust Manhole to Grade 3/8/2011 03/10/11 3/10/10/11 N/A N/A N/A 1/20/11 1/93E H 500 STUDEWOOD Point Repair - Sewer Main Line 3/21/2011 03/24/11 04/07/11 N/A N/A 04/07/11 4/3E H 500 STUDEWOOD Point Repair - Sewer Lateral 3/21/2011 03/24/11 04/07/11 N/A 04/07/11 4/3E H I 500 STUDEWOOD Point Repair - Sewer Lateral 3/23/2011 03/24/11 04/07/11 04/07/11 4/3 H I 414 VAN MOLAN Point Repair - Sewer Lateral 3/23/2011 03/31/11 04/05/11 N/A 04/05/11 H I <t< td=""><td>\downarrow</td><td>WENDEL</td><td>Point Repair - Sewer Lateral</td><td>2/0/2011 03/</td><td>11/11</td><td></td><td></td><td></td><td></td><td></td><td></td></t<>	\downarrow	WENDEL	Point Repair - Sewer Lateral	2/0/2011 03/	11/11						
915 LAWRENCE	1	LAWRENCE	Point Renair Sewer Main Line	NI 1 107/0/6	11/2/2011	8/11		Γ		Ī	
419 ARLINGTON Point Repair Sewer Main Line 3/8/2011 (33/17/11 a) N/A N/A N/A 1700 (37/8/11 a) H 307 E 4TH ST Adjust Manhole to Grade 3/8/2011 (2A/CELLED N/A N/A 3/25/2011 493E H 1700 SYLVESTER Adjust Manhole to Grade 3/8/2011 (33/4/11 3/10/24/11 N/A N/A 03/10/11 493E H 1500 STUDEWOOD Point Repair - Sewer Lateral 3/11/2011 (CANCELLED N/A 04/07/11 453T H 6300 BRADY Point Repair - Sewer Main Line 3/21/2011 (33/24/11 N/A 04/07/11 493A H 4114 TOPPING Point Repair - Sewer Lateral 3/23/2011 (33/24/11 N/A 04/08/11 494U H 4114 TOPPING Point Repair - Sewer Lateral 3/23/2011 (33/31/11 N/A 04/08/11 494B H 414 VAN MOLAN Point Repair - Sewer Lateral 3/29/2011 (33/31/11 N/A 04/06/11 454B H 501 SUE Point Repair - Sewer Lateral 3/29/2011 (04/06/11 04/06/11 04/06/11 4/4/2011 (44/20/11		LAWRENCE	Replace Casting	3/8/2011 CL	OSENRN			L			
307 E 4TH ST Init Repair - Sewer Main Line 3/8/2011 CANCELLED N/A N/A 3/3/2011 493E H 1700 SYLVESTER Adjust Manhole to Grade 3/8/2011 03/10/11 03/10/11 403E H 500 STUDEWOOD Point Repair - Sewer Lateral 3/9/2011 03/24/11 04/07/11 4/3 H 6300 BRADY Point Repair - Sewer Main Line 3/1/2011 CANCELLED N/A 04/07/11 493A H 4114 TOPING Point Repair - Sewer Main Line 3/2/1/2011 03/24/11 N/A 03/30/11 492D H 747 GAZIN Point Repair - Sewer Lateral 3/2/3/2011 03/32/11 N/A 04/08/11 494U H 747 GAZIN Point Repair - Sewer Lateral 3/29/2011 03/31/11 N/A 04/08/11 494U H 2117 CHAPMAN Point Repair - Sewer Lateral 3/29/2011 04/04/11 04/06/11 N/A 04/07/11 453L H 501 SUE Point Repair - Sewer Lateral 3/329/2011 04/06/11 04/06/11 N/A 04/07/11 453U H 501 SUE Point Repair - Sewer Lat		ARLINGTON	Doint Done Casting		17/11			-			
1700 SYLVESTER Adjust Manhole to Grade 3/8/2011 03/10/11 N/A N/A 3/8/2011 493E H 500 STUDEWOOD Point Repair - Sewer Lateral 3/9/2011 03/10/11 N/A 04/07/11 4/93E H 412 W ROCKY CREEK RD Point Repair - Sewer Main Line 3/1/2011 03/24/11 04/07/11 4/93A H 414 W ROCKY CREEK RD Point Repair - Sewer Main Line 3/23/2011 03/24/11 0/08/11 03/30/11 4/93A H 414 TOPPING Point Repair - Sewer Main Line 3/23/2011 03/23/11 04/08/11 04/08/11 4/08/11	L	E 4TH ST	Count Repail - Sewer Main Line	3/8/2011 CA	1 7						
500 STUDENT MAIUSt Manhole to Grade 3/9/2011 03/24/11 N/A 03/10/11 493E H 500 STUDENCOD Point Repair - Sewer Lateral 3/1/2011 CANCELLED N/A 04/07/11 453T H 414 WAN CKY CREEK RD Point Repair - Sewer Main Line 3/21/2011 03/24/11 N/A 03/30/11 412Z H 4114 TOPPING Point Repair - Sewer Main Line 3/23/2011 03/29/11 03/30/11 04/08/11 04/08/11 412Z H 747 GAZIN Point Repair - Sewer Lateral 3/29/2011 03/31/11 N/A 04/08/11 04/08/11 454B H 414 VAN MOLAN Point Repair - Sewer Lateral 3/29/2011 03/31/11 N/A N/A 04/07/11 454B H 501 SUE Point Repair - Sewer Lateral 3/29/2011 04/04/11 04/06/11 N/A 04/07/11 453U H 501 SUE Point Repair - Sewer Lateral 3/29/2011 04/06/11 N/A 04/11/11 04/07/11 433U H 505 LONG VIEW Point Repair - Sewer Lateral 3/29/2011 04/06/11 N/A	L	SVIVESTED	Aujust Manhole to Grade	3/8/2011 03/	10/11						
400 Foint Repair - Sewer Lateral 3/11/2011 CANCELLED UAND IT	L	STIDEMOR	Adjust Manhole to Grade	3/9/2011 03/	24/11	7144					
122 W ROCKY CREEK RD	\perp	M POOLS OF THE STATE OF THE STA	Point Repair - Sewer Lateral	3/11/2011 CA							
6300 BKADLY Point Repair - Sewer Main Line 3/23/2011 03/29/11 N/A 03/30/11 412Z H 414 TOPPING Point Repair - Sewer Lateral 3/23/2011 03/29/11 04/05/11 04/08/11 494U H 747 GAZIN Point Repair - Sewer Connection 3/23/2011 03/31/11 04/05/11 N/A 04/07/11 494U H 2117 CHAPMAN Point Repair - Sewer Lateral 3/29/2011 03/31/11 N/A N/A 04/07/11 494H H 501 SUE Point Repair - Sewer Lateral 3/29/2011 04/04/11 04/06/11 N/A 04/07/11 493D H 7505 LONG VIEW Point Repair - Sewer lateral 3/30/2011 04/05/11 N/A 04/11/11 04/11/11 453U H	ľ	W RUCKY CREEK RD	Point Repair - Sewer Main Line	3/21/2011 03/							
414 TOPPING Point Repair - Sewer Lateral 3/23/2011 03/29/11 N/A 04/08/11 04/08/11 494U H 747 GAZIN Point Repair - Sewer Connection 3/29/2011 03/31/11 N/A N/A 04/05/11 454B H 2117 CHAPMAN Point Repair - Sewer Lateral 3/29/2011 03/31/11 N/A N/A 04/07/11 494H H 501 SUE Point Repair - Sewer Lateral 3/29/2011 04/04/11 04/06/11 N/A 04/07/11 493D H 7505 LONG VIEW Point Repair - Sewer lateral 4/4/2011 04/05/11 N/A 04/11/11 04/11/11 04/11/11 453U H	4	BRADY	Point Repair - Sewer Main Line	272272044 001	74/11						
747 GAZIN Point Repair-Sewer Lateral 3/23/2011 (3/30/11) 04/05/11 N/A 04/07/11 454B H 414 VAN MOLAN Point Repair-Sewer Lateral 3/29/2011 (03/31/11 N/A N/A 03/31/11 494H H 2117 CHAPMAN Point Repair - Sewer Lateral 3/29/2011 (04/04/11 04/06/11 04/01/11 463L H 501 SUE Point Repair - Sewer Lateral 3/30/2011 (04/05/11 N/A 04/07/11 493D H 7505 LONG VIEW Point Repair-Sewer lateral 4/4/2011 (04/05/11 N/A 04/11/11 04/11/11 04/11/11 433U H	_	TOPPING	Point Repair - Sewer Lateral	3/23/2011 03/	29/11			Γ	Ī		
414 VAN MOLAN MOLAN Point Repair - Sewer Lateral 3/29/2011 (3/31/11 N/A <		GAZIN	Point Depair Comer Caleral	3/23/2011 03/:	30/11						
2117 CHAPMAN Point Repair - Sewer lateral 3/29/2011 03/31/11 N/A N/A 04/01/11 4/31 H 501 SUE Point Repair - Sewer lateral 3/30/2011 04/05/11 04/06/11 N/A 04/07/11 493D H 7505 LONG VIEW Point Repair - Sewer lateral 4/4/2011 04/05/11 04/11/11 04/12/11 453U H		VAN MOLAN	Point Done		31/11			T			
501 SUE Point Repair - Sewer lateral 3/29/2011 [04/04/11 04/04/11 04/06/11 1/4/2011 [483D] H 7505 LONG VIEW Point Repair - Sewer lateral 4/4/2011 [04/05/11 04/12/11 04/12/11 453U H	_	CHAPMAN	Froint Repair - Sewer Lateral		31/11						
7505 LONG VIEW Point Repair - Sewer lateral 3/30/2011 04/05/11 4/30 H 1/30	L	SIF	Point Repair - Sewer Lateral	3/29/2011 04/0	04/11						
Point Repair-Sewer lateral 4/4/2011 (04/12/11 04/12/11 453U H	L	ONG VIEW	Point Repair - Sewer Lateral	3/30/2011 04/0			T				
	1	LONG VIEW	Point Repair-Sewer lateral	11/10044				_			

1828 NETT COURT Register' Sewer Lateral 47712011 Oct.2011 NA Oct.2011 4200 FARMALE COURT Register' Sewer Correction 47712011 Oct.2011 NA Oct.2011 Act.2011 Act.2011 Oct.2011 NA Oct.2011 Act.2011 Act.2011 Act.20	Date	No.	Work Type	Issue Date Repair Date	Concrete Or	La La	Closing	Key Map	2011	2012
465 E-271 STATE Confit Repairs Severe Connection 471/2011 MACE MA	4/9/2011	5334 NETT	. (9	Date		Council Districts	Council Districts
1406 MANUEL Point Repair Server Maintine 47/2011 GM/1911 NA 104/2011 MASS 1474 MASS MASS MASS MASS MASS MASS MASS MASS 1474 MASS	4/10/2011	623 E 27TH ST	Point Repair Sewer Lateral	4/11/2011 NRN 4/12/2011	04/29/11	N/A	04/20/11	0007		(New)
174 NANEEL 1967 Reader Sever Marin Libe 4722071 GAVELLED NAA NACT 1642071 GASST 174 NANEEL 16500 LUAN 16200 LUAN 16	4/4/2011	4405 AMALIE	Point Benair Source Mail 1	4/11/2011 04/13/11	04/26/11	N/A	04/26/11	4926		
1 STOIC PLILON POINT REGIST. Sevent Mann. Liber 4,12201 (147.11) NA MA MA MA MA MA MA MA	4/10/2011	124 VANDELL	Point Renair - Sewer Main Line	4/12/2011 04/13/11	04/29/11	N/A	04/29/11	4333 454B		
1500 CENTER Point Regate Sever Lateral to 4122011 AUGUST	4/12/2011	6300 FULTON	Point Repair - Sewer Main Jing	4/12/2011 04/13/11	N/A	04/21/11	04/21/11	453E		_ -
1500 CRIVING Point Regain: Sower Lateral 4202011 (ARX-420101 BOAZOLI CASA H H ARX CASA CAS	4/8/2011	6200 LUNA	Point Repair - Sewer Main Line	4/13/2011 CANCELLED	N/A	N/A	4/22/2011	4530		
100 Children Chi	4/1//2011	1500 CENTER	Point Repair - Sewer Main Line	4/18/2011 04/20/11	N/A	04/26/11	04/26/11	453A		_
4900 FINAL PROPERTY 1902	4/18/2011	528 CROSSTIMBERS	Point Renair - Sewer storol	4/19/2011 NRN 4/25/2011	05/04/11	N/A	05/04/11			_ -
400 FISO Point Repair Sewer Comedion 4222011 G42211 NA 056511 MA 056511 G530 H 17516 G55011	4	0 FULTON & KING	Pipe Bursting	4/20/2011 04/25/11	04/26/11	04/26/11	04/26/11			_
1925 ENCHOLID POINT Repair Severe Main Line 4722071 1942071 1940071 195007	_	4900 FISK		4/22/2011 05/20/11	06/17/11	N/A	06/17/11			_ -
251 SHANITE OAC DR POINT Repair-Severa Connection 47220201 1422011	4	925 EUCLID	Point Repair - Sewer Main Line	4/25/2011 04/27/11	05/05/11	N/A	05/05/11			_ -
1500 CENTER Regian Manche Stall	4	2515 WHITE OAK DR	Point Repair-Sewer Connection	4/26/2011 04/28/11	N/A	05/05/11	05/05/11			
11128 MGCALLON Point Repair Sewer Connection 422/2011 (1428711 NNA 142871 1459. H 1410 1459. H 1410 1410 1410 1410 1410 H 1410	4	1500 CENTER	Repair Manhole Seal	4/26/2011 04/28/11	N/A	N/A	04/28/11			
1971/28/MCALLION Point Repair Sever Lement 1971/28/MCALLION Point Repair Sever Lement 1971/28/MCALLION Point Repair Sever Main Line 50/2011 15/2017 19/2017	-	111 CAYLOR	Point Repair-Sewer Connection	4/26/2011 04/26/11	NA	N/A	04/26/11			
1150 CARLA Point Repair - Sewer Main Line \$122011 CANGELLED NIA NIA \$122012 453C H 1150 CARLA Point Repair - Sewer Main Line \$122011 CANGELLED NIA NIA G500711 444U H 1150 CARLA Replace Total Manhole \$122011 CANGELLED NIA NIA G500711 443U H 1150 CARLA Repair Sewer Connection \$122011 CANGELLED NIA NIA G510011 444C H 1200 BACGO Point Repair-Sewer Connection \$1702011 G510111 G51011 G51011		0128 MCGALLION	Point Repair - Sewer Lateral	4/2//2011 04/28/11	05/06/11	N/A	05/06/11	Ī		
1700 1700		301 SAMPSON	Point Repair - Sewer Main Line	4/29/2011 TRANSFERRED NE	N/A	N/A	5/2/2012			
1710 W 23RD Replace Total Mannole 5/3/2011 GANCELLED NNA NNA G5/07/11 45/2U H 1710 GLEMAN Install Mannole 5/3/2011 GANCELLED NNA NNA G5/07/11 45/2U H 1710 GLEMAN Remove and Replace Cornection 5/3/2011 GANCELLED NNA NNA G5/07/11 49/3C H 1710 GLEMAN Remove and Replace Cornection 5/3/2011 GANCELLED NNA NNA G5/07/11 49/3C H 1710 GLEMAN Remove and Replace 5/3/2011 GANCELLED NNA NNA G5/07/11 49/3C H 1710 GLEMAN Point Repair-Sewer Cornection 5/10/2011 G5/17/11 NNA G5/07/11 49/3C H 1710 GLEMAN Point Repair-Sewer Cornection 5/10/2011 G5/17/11 NNA G5/07/11 49/3C H 1710 GLEMAN Point Repair-Sewer Cornection 5/10/2011 G5/17/11 NNA G5/07/11 49/3C H 1710 GLEMAN Point Repair-Sewer Lateral 5/10/2011 G5/17/11 NNA G5/07/11 49/3C H 1710 GLEMAN Point Repair-Sewer Lateral 5/10/2011 G5/17/11 NNA G5/07/11 49/3C H 1710 GLEMAN Point Repair-Sewer Lateral 5/10/2011 G5/17/11 NNA G5/07/11 49/3C H 1710 GLEMAN Point Repair-Sewer Lateral 5/10/2011 G5/17/11 NNA G5/07/11 49/3C H 1710 GLEMAN Point Repair-Sewer Lateral 5/10/2011 G5/17/11 NNA G5/07/11 49/3C H 1710 GLEMAN Point Repair-Sewer Lateral 5/10/2011 G5/17/11 NNA G5/07/11 49/3C H 1710 GLEMAN Point Repair-Sewer Lateral 5/10/2011 G5/07/11 NNA G5/07/11 49/3C H 1710 WAN NNA G5/07/11 G	1	1505 CARLA		71/80/11/02/2/2	N/A	N/A	05/09/11			
2370 GLEMARM Install Manhole 5/3/2011 GAGONTI MA NA GEOTTI 4520 H 2400 HOUSTON AVE Rehab Manhole 5/3/2011 GAGONTI GAGONTI 494C H 2401 GAGONTI	4	1100 W 23RD	Replace Total Manhole	5/3/2011 05/04/11	N/A	05/04/11	Γ			
1400 Colon School	\perp	5710 GLENARM	Install Manhole	5/3/2011 CANCELLED	N/A		Γ			
1400 POLOSTON AVE Rehab Manhole 5/5/2011 GANCELLED NA NA 05/18/11 494C H 1201 SACOWITZ Fount Repair - Sewer Lateral 5/10/2011 05/13/11 NA 05/18/11 494C H 1201 SACOWITZ Fount Repair - Sewer Lateral 5/10/2011 05/13/11 NA 05/18/11 494C H 1201 SACOWITZ Fount Repair - Sewer Lateral 5/10/2011 05/13/11 NA 05/18/11 494C H 1201 SACOWITZ Fount Repair - Sewer Lateral 5/10/2011 05/13/11 NA 05/18/11 494C H 1201 SACOWITZ Fount Repair - Sewer Lateral 5/10/2011 05/13/11 05/18/11 05/13/11 494C H 1922 ABON Fount Repair - Sewer Lateral 5/10/2011 05/13/11 05/13/11 05/13/11 494C H 1922 ABON Fount Repair - Sewer Lateral 5/10/2011 05/13/11 05	\perp	2301 SAKOWITZ	Install Manhole	5/4/2011 05/09/11	N/A			T		
12010 SAKOWITZ Point Repair-Sever Connection 5/10/2011 GANCELLED NA NA 06/13/11 43/2G H 1306 ENGLISH Point Repair-Sever Connection 5/10/2011 GANCONITZ NA 06/13/11 44/2G H 1306 ENGLISH Point Repair-Sever Lateral 5/10/2011 GANCONITZ 06/13/11 06/13/11 44/2G H 1510 BRAGG Point Repair-Sever Connection 5/10/2011 GANCONITZ 06/13/11 06/13/11 45/3U H 1510 BRAGG Point Repair-Sever Connection 5/10/2011 GANCONITZ 06/13/11 06/13/11 06/13/11 45/3U H 1510 DRAWAN Point Repair-Sever Lateral 5/10/2011 GANCONITZ 06/13/11 06/13/11 45/3U H 1510 DRAWAN Point Repair-Sever Lateral 5/10/2011 GANCONITZ NA 06/13/11 43/3U H 1510 DRAWAN Point Repair-Sever Lateral 5/10/2011 GANCONITZ NA 06/13/11 43/3U H 1510 DRAWAN Point Repair-Sever Lateral 5/10/2011 GANCONITZ NA 06/13/11 43/3U H 1510 DRAWAN Point Repair-Sever Lateral 5/10/2011 GANCONITZ NA 06/13/11 43/3U H 1510 DRAWAN Point Repair-Sever Lateral 5/10/2011 GANCONITZ NA 06/13/11 43/3U H 1510 DRAWAN Point Repair-Sever Lateral 5/10/2011 GANCONITZ NA 06/13/11 43/3U H 1510 DRAWAN Point Repair-Sever Lateral 5/10/2011 GANCONITZ NA NA 06/13/11 43/3U H 1500 SCHULER Point Repair-Sever Main Line 5/20/2011 GANCONITZ 06/13/11	4	1400 HOUSTON AVE	Rehab Manhole	5/4/2011 CANCELLED			Γ			
1200 BRAGG 1200	4	2301 SAKOWITZ		5/3/2011 CANCELLED			Ī	Ī		
1200 BRAGG	4	5710 GLENARM	Remove and Replace	5/10/2011 05/11/11	3/11					
1700 BRAGG Point Repair Sewer Connection 5/10/2011 65/12/11 N/A 05/13/11 453.0 H 2002 GANO	\perp	306 ENGLISH	Point Repair - Sewer sters	5/10/2011 05/10/11				Ī		
1922 JABON Point Repair - Sewer Lateral 5/10/2011 05/13/11 MA 05/13/11 453V H 1922 JABON Point Repair - Sewer Main Line 5/10/2011 05/13/11 MA 05/13/11 453V H 1922 JABON Point Repair - Sewer Lateral 5/10/2011 05/13/11 MA 05/13/11 453V H 1922 JABON Point Repair - Sewer Lateral 5/10/2011 05/13/11 MA MA 05/13/11 453P H 1922 JABON Point Repair - Sewer Lateral 5/16/2011 05/13/11 MA MA 05/13/11 454P H 1922 JABON Point Repair - Sewer Lateral 5/16/2011 05/13/11 MA MA 05/13/11 454B H 1924 FRISCO Point Repair - Sewer Lateral 5/16/2011 05/13/11 MA 05/13/11 454B H 1924 JABON Point Repair - Sewer Lateral 5/16/2011 05/13/11 MA 05/13/11 454B H 1924 JABON Point Repair - Sewer Lateral 5/23/2011 05/23/11 MA 05/13/11 454B H 1925 JABON Point Repair - Sewer Lateral 5/23/2011 05/23/11 06/14/11 MA 05/13/11 452B H 1926 JABON Point Repair - Sewer Main Line 5/23/2011 06/13/11 06/14/11 MA 06/13/11 452B H 1926 JABON Point Repair - Sewer Main Line 5/23/2011 06/03/11 06/13/	_	1200 BRAGG	Point Renair-Sewer Connection	5/10/2011 05/12/11		9/11	Ī			
12002 GANO Point Repair Sewer Connection 5/12/2011 (5/13/11 MA 05/13/11 (5/13/11 4/1	_	5711 BRADY	Point Repair - Sewer store	5/10/2011 05/12/11			Γ			
1922 TABOR Point Repair - Sewer Main Line 5/13/2011 5/13/2011 19/23/11 19/24 INA 19/25/11	4	2002 GANO	Point Repair-Sewer Connection	5/10/2011 05/11/11		3/11				
1516 NO DRENNAN Point Repair - Sewer Lateral 5/16/2011 56/17/11 NIA NIA 05/18/11 4537 H 1904 FRISCO Point Repair - Sewer Lateral 5/16/2011 65/17/11 NIA NIA 05/18/11 4537 H 1400 HOUSTON Replace Total Manhole 5/16/2011 5/18/	\bot	1922 TABOR	Point Renair - Sewer Main Line	5/12/2011 05/13/11				Ī		
904 FRISCO Point Repair - Sewer Lateral 5/16/2011 05/17/11 N/A N/A N/A 1937 H H 1 362/32 KINKAID Point Repair - Sewer Lateral 5/16/2011 05/17/11 N/A N/A 05/18/11 493R H 1 400 HOUSTON Replace Total Manhole 5/18/2011 05/17/11 N/A 05/27/11 493G H 1 400 MOUSTON Replace Total Manhole 5/18/2011 05/27/11 05/27/11 N/A 05/27/11 493G H 1 314 SADLER Point Repair - Sewer Lateral 5/23/2011 05/27/11 06/27/11 N/A 05/27/11 493G H 1 319 CANAL Point Repair - Sewer Lateral 5/25/2011 05/27/11 06/27/11 06/27/11 452T H 6/27/21 454D H 6/27/21 452T H 6/27/21 454D H 6/27/21 452T H 6/27/21 460 A/27/21 452T H 6/2	\bot	516 N DRENNAN		5/13/2011 05/23/11						
3623 KINKAID Point Repair - Sewer Lateral	\downarrow	904 FRISCO	Point Renair - Sewer Lateral	5/16/2011 05/17/11						
1400 HOUSTON Replace Total Manhole 5/10/2011 1901 1711	4	623 KINKAID	Point Repair - Sewer ateral	5/16/2011 05/18/11				T		
3314 SADLER	4	400 HOUSTON	Replace Total Manhole	5/10/2011 05/11/11						
314 SAULER	4	214 NET 1	Point Repair - Sewer Main Line	5/23/2011 05/25/11						
128 CANAL	1	1314 SAULEK		5/25/2011 05/29/11						
100 100	1	FAD MI 22 -		5/25/2011 05/27/11						
203 RUNCHA Point Repair - Sewer Lateral 5/26/2011 65/31/11 06/14/11 N/A 06/14/11 462T H 1305 STUDER Point Repair - Sewer Main Line 5/26/2011 05/31/11 06/16/11 06/16/11 06/16/11 06/16/11 463S H 815 GRACELAND Point Repair - Sewer Main Line 5/27/2011 06/02/11 06/09/11 N/A 06/09/11 492G H 514 CORNISH Point Repair - Sewer Main Line 5/31/2011 06/02/11 N/A N/A 06/09/11 492G H 400 DORCHESTER Point Repair - Sewer Main Line 5/31/2011 06/02/11 N/A N/A 06/09/11 492G H 228 LITTLE YORK Point Repair - Sewer Lateral 5/31/2011 06/02/11 N/A N/A 06/03/11 453Q H 1100 23RD ST Rehab Manhole 6/7/2011 06/08/11 N/A N/A N/A N/A N/A N/A N/A	1	340 W 23rd		5/26/2011 05/27/11						
100 23RD ST 27RD ST 27RD ST 27RD ST 28RD ST	ľ	205 ET IDER	Point Repair - Sewer Lateral	5/26/2011 05/31/11						
3200 SCHOLER Point Repair - Sewer Main Line 5/27/2011 06/01/11 N/A N/A 06/01/11 492G H 815 GRACELAND Point Repair - Sewer Lateral 5/27/2011 06/02/11 06/09/11 N/A 06/09/11 492G H 400 DORCHESTER Point Repair - Sewer Main Line 5/31/2011 06/02/11 N/A N/A 06/09/11 492G H 228 LITTLE YORK Point Repair - Sewer Lateral 5/31/2011 06/02/11 N/A N/A 06/03/11 453Q H 1100 [23RD ST Rehab Manhole 6/7/2011 06/08/11 N/A N/A N/A 06/06/11 413T H	1	303 S I UDER		5/27/2011 DESIGNATED	6/11	6/11				T
100 23RD ST 100 23RD ST 100 10	1	200 SCHULER		5/27/2011 06/01/11						T
1100 23RD ST Rehab Manhole 6/71/2011 06/08/11 N/A 06/09/11 453V H 1.00	ľ	INC		5/31/2011 06/02/11						
100 23RD ST Rehab Manhole 6/7/2011 06/08/11 N/A 06/08/11 492G H 100 228 UTTLE YORK Point Repair - Sewer Lateral 6/7/2011 06/08/11 N/A N/A 06/08/11 413T H 100 23RD ST Rehab Manhole 6/7/2011 06/08/11 N/A N/A N/A 06/08/11 452U H 100	1	1		5/31/2011 06/02/11	11/6/					
100 23RD ST Rehab Manhole 6/7/2011 06/08/11 N/A N/A 06/08/11 453Q H	\perp	ITTI E VOBV		5/31/2011 06/02/11					ပ	
Kehab Manhole 6/7/2011 6/7/	L	OND.		5/31/2011 06/06/11		13/11			I	
1WA U6/U6/11 452U			Kehab Manhole	6/7/2011 06/08/11					エ	
			1				\Box		퓌	

c
*
~
ñ
-
ç

	Date	No.	Work Type	Issue Date	Repair Date	Concrete Or Asphalt Date	Landscape Date	Closing Date	Key Map	2011 Council	2012 Council
13 10 10 10 10 10 10 10	6/3/2011	806 ZOLA		6/8/2011 0	000144			*		Districts (Old)	Districts (New)
120 CONTINUO ST POUR Regat : Sever Lateral 6172011 GR5211 NA NA 1061711 GR5211 GR5211 GR5201	6/8/2011	1404 COBT: :::==		6/8/2044	0/09/11	N/A	06/15/11	06/15/11	453A		
134 Application Point Regate Severe Lateral 61702011 (1967711 NA NA 1961711 4525W H 1250 EVERETE Point Regate Severe Lateral 61702011 (1967711 NA 1967711 4535W H 1250 EVERTE Point Regate Severe Lateral 61702011 (1967711 1967711 1967711 4535W H 1250 EVERTE Point Regate Severe Lateral 61702011 (1967711 1967711 1967711 4535W H 1250 EVERTE Point Regate Severe Lateral 61702011 (1967711 1967711 1967711 4531W H 1250 EVERTE Point Regate Severe Lateral 61702011 (1967711 1967711 1967711 4531W H 1250 Averta Point Regate Severe Lateral 61702011 (1967711 1967711 1967711 1967711 4531W H 1250 Averta Point Regate Severe Lateral 61702011 (1967711 196771 1967711	6/8/2011	1811 CORILANDI ST		6/13/2011 0	5/13/11	N/A	06/17/11	06/20/11	492B		
1770 1770	6/6/2011	401 API INCTON		6/13/2011 0	3/13/11	N/A	N/A	06/13/11	453W		
1200 EVERTION POINT Regain: Sewer Laineral 61/10/2011 60	6/12/2011	714 APACHE		6/14/2011 0	3/14/11	N/A	NA	06/13/11	492G	I	ي اد
6906 VLLMA Point Repair - Sewer Lalenal 616/2011 66/2011 100/22011 104/2011 4441 H 5716 WLLMA Point Repair - Sewer Lalenal 616/2011 66/2011 100/22011 104/2011 4441 H 4001 FRAVET Point Repair - Sewer Lalenal 616/2011 66/2011 100/22011 4441 H 4001 FRAVET Point Repair - Sewer Lalenal 616/2011 66/2011 100/2011 4441 H 4001 FRAVET Point Repair - Sewer Lalenal 616/2011 66/2011 100/2011 4441 H 4001 FRAVET Point Repair - Sewer Lalenal 617/2011 66/2011 100/2011 4441 H 4001 FRAVET Point Repair - Sewer Lalenal 617/2011 66/2011 100/2011 4441 H 4001 FRAVET Point Repair - Sewer Lalenal 617/2011 66/2011 100/2011 4441 H 4001 FRAVET Point Repair - Sewer Lalenal 617/2011 66/2011 100/2011 4441 H 4001 FRAVET Point Repair - Sewer Lalenal 617/2011 66/2011 100/2011 4441 H 4001 FRAVET Point Repair - Sewer Lalenal 617/2011 66/2011 100/2011 64/2011 64/201 64/2011 64/20	6/12/2011	2505 EVEDETT	Point Repair - Sewer Lateral	6/16/2011 0	3/17/14	A/A	06/17/11	06/20/11	493E	I	ا د
STATE STAT	6/13/2011	6909 LYCNET		6/16/2011 04	3/20/11	N/A	N/A	06/17/11	453L		
17.00 MACHINA POINT Regati - Sewer Main Line 6752011 (802711 NA 1072011 4394 H	6/13/2011	SOE WILL LANS		6/16/2011 0	1/02/14	06/25/11	N/A	06/25/11	493C		
1370 EFFAVILLE Point Repair Sever Main Line 6772201 662011 MAA M	6/13/2011	600 WILLIAM	Point Repair - Sewer Lateral	6/16/2011 0	11/1/11	07/29/11	N/A	07/29/11	494H		
120 120	6/10/2011	3707 GETT		6/16/2011 00	11/17/0	06/30/11	N/A	06/30/11	493M		
1200 AVERTION Point Repair Sewer Lateral 6177201 602711 NIA 602711 4532 H 1214 W DREW Point Repair Sewer Lateral 12212010 122201 122201 122301 122301 44542 H 1214 W DREW Point Repair Sewer Cornection 12212010 122201 122301 122301 44542 H 1215 W DREW Point Repair Sewer Cornection 142011 1017011 NIA NIA 1017011 4530 H 1215 W DREW Point Repair Sewer Main Line 152201 1017011 NIA NIA 1017011 4530 H 1200 WANSIDE Point Repair Sewer Main Line 152201 1017011 NIA NIA 1017011 4530 H 1200 WANSIDE Point Repair Sewer Main Line 1170201 10400ELEE NIA NIA 1017011 4530 H 1200 WANSIDE Point Repair Sewer Main Line 1170201 10400ELEE NIA NIA 1017011 4530 H 1200 WANSIDE Point Repair Sewer Main Line 1170201 10400ELEE NIA NIA 1017011 4540 H 1200 WANSIDE Point Repair Sewer Main Line 1170201 10400ELEE NIA NIA 1017011 4540 H 1200 WANSIDE Point Repair Sewer Main Line 1170201 10400ELEE NIA NIA 1017011 4540 H 1200 WANSIDE Point Repair Sewer Main Line 1170201 10400ELEE NIA NIA 1017011 4540 H 1200 WANSIDE Point Repair Sewer Main Line 1702011 10400ELEE NIA NIA 1017011 4540 H 1200 WANSIDE Point Repair Sewer Main Line 1702011 10400ELEE NIA NIA 1017011 4540 H 1200 WANSIDE Point Repair Sewer Main Line 1702011 10400ELE NIA NIA 1017011 1050011 1050011 1050011 NIA 1017011 1050011 1050011 NIA 1017011 1050011 1050011 1050011 NIA 1050011 1050011 1050011 NIA 1050011 1050011 NIA 1050011 1050011 1050011 NIA 1050011 1050011 NIA 1050011 1050011 1050011	6/15/2011	3/U/ CE111	Point Repair - Sewer Main Line	6/17/2011 06	71//11	N/A	06/28/11	06/28/11	49411		
122/2010 122/2010	12/17/2010	4601 FRAWLEY	Point Repair - Sewer ateral	6/47/2011 00	3/20/11		N/A	06/21/11	4537		_ -
1222/10/10 1222/10 1	12/17/2010	2330 AVE F	Point Repair - Sewer Lateral	12/21/2011 UC	5/20/11		N/A	06/27/11	45311		_
18.14 N. VIREW Point Repair-Sewer Connection 12.22/10/10/21/10 NAA NAA INA 12.22/10 45.52/10 17.22/31/31/31 17.22/31/31 17.22/31	12/20/2010	1220 AVE F	Point Repair-Sewer Connection	12/27/2010 14	123/10		12/29/10	12/30/10	4947		
1746 SMACKE POIN Repair Sewer Connection 174201 170201 170000 170000 170000 170000 17000 17000	12/20/2010	1124 W UREW	Point Repair-Sewer Connection	1/4/2010 12	2/23/10		N/A	12/28/10	4955		
1700 1700	12/22/2010	1811 SAN JACINTO	Point Repair-Sewer Connection	1/4/2011 01	/05/11	A	N/A	01/06/11	403N		
9 GRISTIANCE Point Repair - Sewer Main Line 1/5/2011 (01/12/11 NA 01/31/11 5/32/21 1 0 7100 AVE FORDIOLE Remove and Teplace - Sewer Main Line 1/5/2011 (01/31/11 NA 01/31/11 5/32/21 1 1 7100 AVE FORDI REPAIR - Sewer Main Line 1/10/2011 (01/31/11 NA 01/31/11 4/39/21 1 1 000 WAYSIDE Point Repair - Sewer Main Line 1/10/2011 (01/31/11 NA 01/31/11 4/39/21 1 1 000 WAYSIDE Point Repair - Sewer Main Line 1/10/2011 (01/31/11 NA 01/31/11 4/39/21 1 1 000 CULF FREEWAY Point Repair - Sewer Lateral 1/10/2011 (01/21/11 NA 01/31/11 4/39/21 1 1 00 COLF FREEWAY Point Repair - Sewer Main Line 1/10/2011 (01/21/11 NA 01/31/11 4/39/21 1 1 00 COLF FREEWAY Point Repair - Sewer Main Line 1/10/2011 (01/21/11 NA 01/31/11 4/39/21 1 1 00 COLF FREEWAY Point Repair - Sewer Main Line 1/10/2011 (01/20/11 01/31/11 01/31/11 4/39/21	12/20/00/00	/245 SIMS	Point Repair - Sewer Main Ling	1/4/2011 01	/07/11		N/A	01/13/11	1000		
7400 QLF FW Remove and Replace 1/5/2011 CMNCELLED NIA NIA 01/07/11 574C 1 1 1 1 1 1 1 1 1	01020077	6865 BRACE	Point Renair - Sewer Main Line	1/3/2011 01	/12/11		01/31/11	01/31/11	1930		
1700 AVESTEE Point Repair - Sewer Main Line 1/10/2011 CANCELLED NIA NIA NIA 1/11/2011 SISP 1/10/2011 CANCELLED NIA 1/11/2011 SISP 1/10/2011 SISP 1/10/2	1/4/2011	7800 GULF FW	Remove and Replace	1/5/2011 01	/07/11		NA	04/02/44	3342		
1700 NAVESIDE	2/23/2010	7100 AVE F		1/5/2011 C	ANCELLED		MA	04/44/44	3740		
1039 WOOLWAYSIDE	1/6/2011	1700 S WAYSIDE		1/10/2011 CA	NCELLED	Ī	N/A		2356		
1038 WA WA 1015	1/6/2011	2000 WAYSIDE		1/10/2011 01	125/11		A/N	T	4947		
1 2405 RRUKILO Point Repair-Sewer Connection 1/1/2011 0/15/11 NIA NIA NIA 1/15/11	1///2011	1039 WOOLWORTH		1/10/2011 C/	NCELLED		N/A	T	494K		
1780 GULF FREEWAY Pipe Burston Curre Cultinetion 111/2011 01/2011	1/8/2011	2405 TRUXILLO	Point Repair Source Control	1/11/2011 01	/15/11		N/A	_	494R		
4700 TELEPHONE TO Point Repair - Sewer Lateral 1119/2011 01/26/11 0	+	7800 GULF FREEWAY	Pine Bursting	1/11/2011 01	/21/11		01/31/11		5337	_	
4700 TELEPHONE RD Point Repair Sewer Lateral 178/2011 01/24/11 NIA 01/31/11	-	11602 WOODBUCK TRAIL DR		1/11/2011 01	/26/11		N/A		493Y		
1202 KIMBLE Point Repair - Sewer Lateral 1/27/2011 CANCELLED NIA	-	4700 TELEPHONE RD			/24/11		01/31/11	T	2332		
12923 ASHLEY	4	8025 KIMBLE	Point Renair - Sewer Main Line	1/25/2011 01,	/29/11		N/A	T	4908		
17102 JAPONICA Point Repair - Sewer Lateral 1/22/2011 02/21/11 NIA NIA 03/11/11 535K 1 1 1 1 1 1 1 1 1	_	2923 ASHLEY	Point Repair - Sewer store	1/27/2011 CA	NCELLED		N/A		034K		
Value Valu	4	/102 JAPONICA	Point Repair - Sewer Main Ling	1/2//2011 02,	03/11		KA	T	030A		
7420 ASHBURN Point Repair - Sewer Lateral 1/28/2011 (22/02/11 03/08/11 N/A 03/08/11 534V I 7170 ASHBURN Point Repair - Sewer Lateral 1/31/2011 (22/02/11 02/02/11 N/A 02/02/11 534V I 7171 ASHBURN Point Repair - Sewer Lateral 1/31/2011 (22/02/11 02/02/11 02/02/11 534V I 80.13 KIMBLE Pipe Bursting 2/8/2011 (02/02/11 02/02/11 02/02/11 534D I 6718 RICHWOOD Point Repair - Sewer Lateral 2/8/2011 (02/12/11/11 02/02/11 02/02/11 535K I 7540 AVE K Point Repair - Sewer Lateral 2/14/2011 (02/12/11/11 02/02/11 03/16/11 535K I 320 INAGLE Remove & Replace-Sewer Lateral 2/25/2011 (03/10/11 03/12/11 03/22/11 </td <td>4</td> <td>6911 NETHERFIELD</td> <td>Point Repair-Sewer Copposition</td> <td>1/28/2011 02,</td> <td>21/11</td> <td></td> <td></td> <td>T</td> <td>7000</td> <td></td> <td></td>	4	6911 NETHERFIELD	Point Repair-Sewer Copposition	1/28/2011 02,	21/11			T	7000		
7718 EMAGNOLIA	4	/420 ASHBURN	Point Repair - Sewer steral	1/28/2011 02,	18/11	18/11		Τ	5347/		
7/18 E MAGNOLIA Point Repair - Sewer Lateral 1/31/2011 02/2011 02/25/11 <td>4</td> <td>/1/0/ASHBURN</td> <td>Point Repair-Sewer Connection</td> <td>1/31/2011 02/</td> <td>02/11</td> <td></td> <td></td> <td>T</td> <td>V+00</td> <td></td> <td></td>	4	/1/0/ASHBURN	Point Repair-Sewer Connection	1/31/2011 02/	02/11			T	V+00		
8013 KIMBLE Pipe Bursing 1/31/2011 (02/07/11 02/07/11 02/25/11 02/25/11 03/32/11 03/	4	7718 E MAGNOLIA	Point Renair - Sewer steral	1/31/2011 02/	02/11			T	333W		
6718 RICHWOOD Point Repair- Sewer Main Line 2/82011 (3/11/11 to 2/28/11 to	4	8013 KIMBLE	Pine Bursting	1/31/2011 02/	07/11		T	T	247		
7540 AVE K Point Repair Swer Main Line 2/14/2011 02/18/11 N/A 03/22/11	4	6718 RICHWOOD	Point Repair - Sewer Mais 1 in	2/8/2011 03/	11/11		T	T	3358	1	
3206 CHAFFIN Foint Repair-Sewer Lateral 2/15/2011 (02/17/11) 02/12/8/11 03/22/11 534.0 I 3020 NAGLE Remove & Replace-Sewer Lateral 2/25/2011 (03/10/11) 03/28/11 N/A 02/28/11 495S I 3925 DELEON Install Manhole Remove & Replace-Sewer Lateral 2/25/2011 (03/05/11 03/26/11 N/A 03/28/11 493Y I 1018 ST EMANUEL Point Repair - Sewer Lateral 3/4/2011 (03/12/11 04/18/11 N/A 04/18/11 493Y I 8206 WIER Point Repair - Sewer Connection 3/21/2011 (03/24/11 N/A 03/31/11 534Z I 2921 IOLA Point Repair - Sewer Main Line 3/22/2011 TRANSFERRED N/A 03/31/11 534Z I	4	7540 AVE K	Point Depair Comer Wall Line		28/11		T	T	335K		
3020 NAGLE Remove & Replace-Sewer Lateral 2/25/2011 (03/10/11 03/28/11 N/A 03/28/11 534M I 3925 DELEON Install Manhole Remove & Replace-Sewer Lateral 2/28/2011 (03/05/11 03/26/11 N/A 03/28/11 4935 I 1018 ST EMANUEL Point Repair - Sewer Lateral 3/4/2011 (04/11/11 04/18/11 N/A 04/18/11 493Y I 7245 SIMS Point Repair - Sewer Connection 3/21/2011 (03/24/11 N/A 04/08/11 493R I 8206 WIER Point Repair - Sewer Main Line 3/22/2011 [TRANSFERRED N/A 03/31/11 534Z I 2921 IOLA Point Repair - Sewer Main Line 3/22/2011 [TRANSFERRED N/A 0/A 0/A/08/11 I	4	3206 CHAFFIN	Point Repair Source Land	2/15/2011 02/	17//11		11/3		340	-	
3925 DELEON Install Manhole Install Manhole 2/28/2011 03/05/11 03/26/11 N/A 03/28/11 534M I 1018 ST EMANUEL Point Repair-Sewer Connection 3/4/2011 04/11/11 04/18/11 N/A 04/18/11 535P I 7245 SIMS Point Repair-Sewer Connection 3/2/2011 03/24/11 04/08/11 N/A 04/08/11 493R I 8206 WIER Point Repair-Sewer Connection 3/2/2011 03/24/11 N/A 03/31/11 534Z I 2921 IOLA Point Repair-Sewer Main Line 3/22/2011 TRANSFERRED N/A 03/31/11 534Z I	_	3020 NAGLE	Remove & Doctor	2/25/2011 03/	10/11	Ī			958		
1018 ST EMANUEL	_	3925 DELEON	Install Manhole	2/28/2011 03/1	05/11			T	34M	1	
7245 SIMS Point Repair Sewer Connection 3/8/2011 03/12/11 04/08/11 N/A 04/08/11 8206 WIER Point Repair Sewer Connection 3/21/2011 03/24/11 N/A 03/31/11 03/31/11 2921 IOLA Point Repair Sewer Main Line 3/22/2011 TRANSFERRED N/A N/A 03/31/11	4	1018 ST EMANUEL	Point Repair Source Letter	3/4/2011 04/	11/11			T	193Y		
8206 WIER	\perp	7245 SIMS	Point Repair-Sewer Connection	3/8/2011 03/	12/11				35P		
2921 IOLA	\perp	8206 WIER	Point Repair-Sewer Consortion	3/21/2011 03/.	24/11		T	T	93K		
3/22/2011 RANSFERRED N/A 03/25/11	╛	2921 IOLA	Point Repair - Sewer Main Ling	3/22/2011 03/	30/11			T	247		
			OHIO MICHIEL COLOR	3/22/2011 IK	NSFERRED			Γ	330	1	

Page 11 of 12

IMS W.O.	Street Name									
Date		Work Type	Issue Date	Repair Date	Concrete Or	andecano	<u> </u>	:		
					Asphalt Date		Date	кеу мар	2011 Council	2012 Council
3/21/2011	\Box	Point Renair Course of the second							Districts	Districts
3/21/2011	124 FOREST HILL BI VD	Doint Donnin Cower Lateral	3/23/2011 03/29/1	39/11	04/08/11	N/A	77700770		n D	(New)
3/24/2011		Don't Repair-Sewer Connection	3/23/2011 03/30/11	30/11	04/18/11		04/08/11	494V		
3/24/2011	4114 BELL	Replace Total Manhole	3/24/2011 03/26/1	6/11	03/28/11	V/14	04/18/11	4942	_	
3/30/2011	56101 FONARD	Point Repair - Sewer Main Line	3/29/2011 04/04/11	14/11	NIA	N/A	03/28/11	493R	=	
4/2/2011	L	Point Repair - Sewer Main Line	4/4/2011 TRANSFERRED	NSFERRED	V/V	N/A	04/05/11	494S		
4/3/2011	L	Point Repair - Sewer Lateral	4/4/2011 04/06/1	6/11	N/A	N/A	4/5/2011	534C		
4/1/2011	L	Point Repair - Sewer Lateral	4/4/2011 04/12/11	2/11	04/21/11	04/21/11	04/21/11	535A		
4/29/2011	Ľ	Point Repair-Sewer Connection	4/4/2011 04/06/1	6/11	04/29/17	N/A	04/29/11	534V		
4/27/2011	\perp	Point Repair - Sewer Lateral	5/2/2011 05/04/11	4/11	N/A	04/25/11	04/25/11	496C		
5/2/2011	6900 BALESTINE	Point Repair-Sewer Connection	5/3/2011 05/04/11	4/14	11/61/60		05/19/11	535F		
5/4/2011	1632 COLLINE	Point Repair - Sewer Main Line	5/9/2011 05/11/11	4/44	N/A		05/04/11	494X		
5/7/2011	1322 COLUER	Point Repair - Sewer Main Line	5/0/2011 05/10/11	0/44	1/11			494M	- I	
5/7/2011	1300 DIEZ	Point Repair-Sewer Connection	5/0/2011 05/1	0.11		05/12/11	05/12/11	4947		
5/10/2011	4325 CLAY	Point Repair - Sewer Main Line	5/10/2011 05/10/1	111		N/A	05/11/11	494X	= =	
5/19/2011	30 IO HILLMAN	Point Repair-Sewer Connection	5/20/2044 05/01/14			N/A	05/27/11	4948	- -	
1102/12011	4209 LEELAND	Point Repair - Sewer Main Line	5/20/2011 03/2	- 11	7/11			4947	-	
5/2//2011	4209 LEELAND ST	Pipe Bursting	E/27/2011 CANCEL	LED	N/A	N/A	05/27/11	8767	 -	
3/23/2011	4/3/ PEASE	Point Repair - Sewer Main Line	1/91/9011/02/17/02		06/22/11	N/A	Γ	3707		
5/24/2011	6704 CAPITOL	Point Repair - Sewer Lateral	5/31/2011 06/03/11		N/A	N/A		4943 4948	-	
1102///9	1608 RUTHVEN	Point Repair - Sewer ateral	5/31/2011 06/02/1		06/17/11	N/A		4947		
6/10/2011	6907 AVE Q	Point Repair - Sewer aferal	6/42/2011 106/10/17		06/17/11	06/17/11		493P	- -	T
6/13/2011	3600 I Mr OAK	Point Repair - Sewer Main Line	6/14/2011 06/20/14		06/17/11			4940) <u>-</u>	
6/10/2011	8020 AVE U	Point Repair - Sewer Main Line	6/14/2011 06/15/11		I			535C		
6/13/2011	3011 COXI F	Point Repair - Sewer Lateral	6/16/2011 06/17/1		U5/25/11		1	493Y		
6/15/2011	4710 DEASE	Point Repair - Sewer Main Line	6/16/2011 06/20/1			5/11		494V	-	
6/20/2011	2402 TELIXII - O	Point Repair - Sewer Main Line	6/17/2011 06/21/1		N/A			494S	-	
6/21/2011	9907 A A A TENY	Point Repair - Sewer Main Line	6/21/2011 06/24/14					494X	-	I
6/17/2011	1411 HITCHING	Point Repair - Sewer Main Line	6/22/2011 06/28/11					493Y	<u> </u>	I
6/24/2011	7550 DBOLIET	Replace Total Manhole	6/24/2011 TRANSFERDED	FRREN	N/A	17//1		535U		
6/28/2011	35101 FEI AND	Point Repair - Sewer Lateral	6/28/2011 06/30/11		2/44			493R	<u></u>	Γ
	מומדרררטואס	Point Repair - Sewer Lateral	6/29/2011 07/09/11			V/A		535W	-	
					11/52/11		07/25/11	4945	-	T

TO: Mayor via City Secretary REQUEST FOR COUNCIL ACTION SUBJECT: Accept Work for Gulf Bank Paving from Vogel Creek to Category Page Agenda Item West Montgomery Road; WBS No. N-000690-0001-4 and R-000500-#1,7 1 of 1 0096-4. FROM (Department or other point of origin): **Origination Date Agenda Date** MAY 3 0 2012 5/24/12 Department of Public Works and Engineering DIRECTOR'S SIGNATURE: Council District affected: Daniel W. Krueger, P (A) For additional information contact Date and identification of prior authorizing Council action: J. Timothy Lincoln, P.E. Ord. # 2011-0372 dated: 05/18/2011 Senior Assistant Director Phone: (832) 395-2355 **RECOMMENDATION:** (Summary) Pass a motion to approve the final Contract Amount of \$867,444.99 or 0.38% over the original Contract Amount and under 5% contingency amount, accept the Work, and authorize final payment. Amount and Source of Funding: No additional funding required. Total (original) appropriation of \$1,012,000.00 with \$949,487.00 from the Metro Projects Construction Fund No. 4040 and \$62,513.00 from the Water and Sewer System Consolidated Construction Fund No. 8500. PROJECT NOTICE/JUSTIFICATION: This project was part of the Street and Bridge Capital Improvement Plan (CIP) and was necessary to improve traffic/circulation, reduce congestion and eliminate potential hazards.

DESCRIPTION/SCOPE: This project consisted of the construction of a two-lane bridge across Vogel Creek and 1,900 feet of 24 feet wide concrete pavement to complete the boulevard section of a roadway with curb, sidewalk, street lighting, and necessary underground utilities. The project was designed by HDR/Claunch and Miller Engineering Consultants with 210 calendar days allowed for construction. The project was awarded to Mar-Con Services, L.L.C. with an original Contract Amount of \$864,122.97.

LOCATION: The project area is generally bounded by West Mount Houston on the north, Victory Drive on the south, West Montgomery Road on the east, and Antoine Drive on the west. The project is located on Key Map Grids 411Q and R.

CONTRACT COMPLETION AND COST: The Contractor, Mar-Con Services, L.L.C., has completed the work under the subject Contract. The project was completed within the Contract Time. The final cost of the project, including overruns and underruns of estimated bid quantities and previously approved Change Orders No. 1 and 2, is \$867,444.99, an increase of \$3,322.02 or 0.38% over the original Contract Amount.

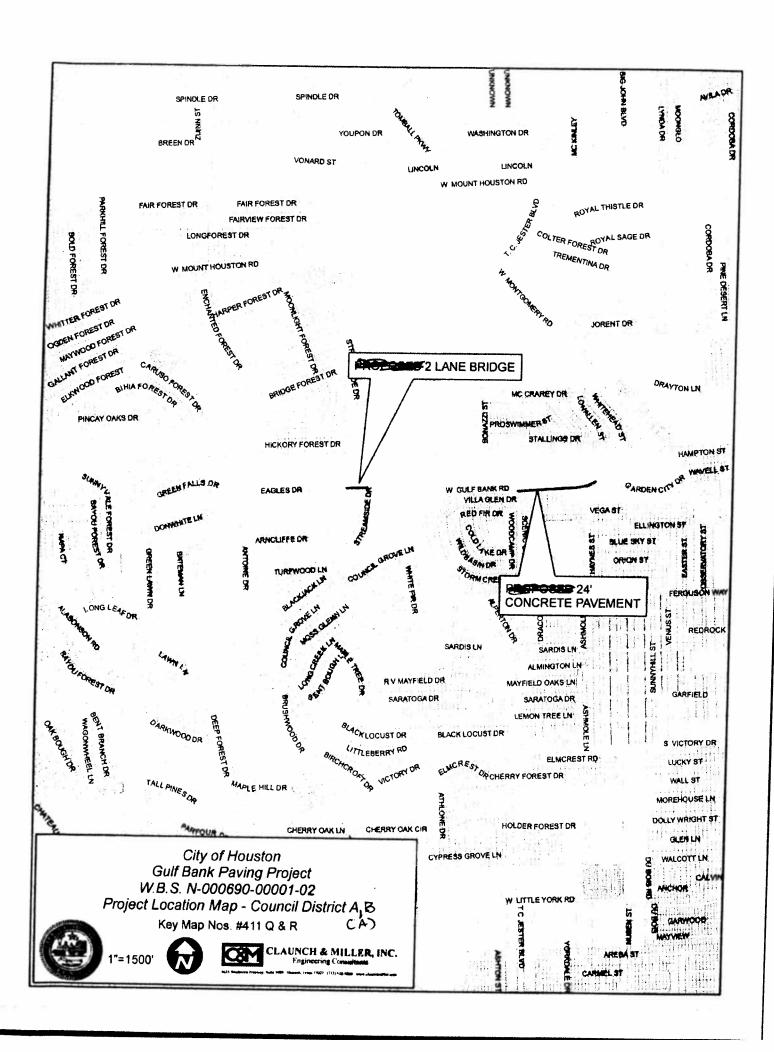
The increased cost is a result of the difference between planned and measured quantities. This increase is primarily the result of an overrun in Bid Item No. 22 – Reinforced Concrete Pavement 8-inch thick, which was necessary to complete the project.

M/DBE/SBE PARTICIPATION: This Contract was not a goal-oriented Contract per Art. V, Chapter 15.

DWK:DRM:JTL:RJM

Z:\E&C Construction\North Sector	PROJECT FOLDER\N-000690-0001-4 Gulf Ban	k Paving Vogel (Creek to W. Montgomery\Close out\RC	CA\RCA - Closeout.doc
	REQUIRED AU	JTHORIZA	TION	20HA172
Finance Department:	Other Authorization:		Other Authorization:	
		۶.		

Daniel R. Menendez, P.E., Deputy Director Engineering and Construction Division



TO: Mayor via City Secretary REQUEST FOR COUNCIL ACTION SUBJECT: Accept Work for Street and Traffic Enhancement for Near Category Page Agenda Item Northside Sidewalk Project; WBS No. N-000774-0002-4. #1,7 1 of 1 FROM (Department or other point of origin): **Origination Date** Agenda Date 5/23/12 MAY 3 0 2012 Department of Public Works and Engineering DIRECTOR'S SIGNA Council District affected: Daniel W. Krueger, NE, Director For additional information contact: Date and identification of prior authorizing Council action: J. Timothy Lincoln, P.E. Ord. # 2010-0712 dated: 09/01/2010 Senior Assistant Director Phone: (832) 395-2355 RECOMMENDATION: (Summary) Pass a motion to approve the final Contract Amount of \$1,753,221.44 or 4.05% over the original Contract Amount, accept the Work and authorize final payment, and under the 5% contingency amount. Amount and Source of Funding: No additional funding required. Total (original) appropriation of \$1,937,200.00 from Street and Bridge Consolidated Construction Fund No.4506.

PROJECT NOTICE/JUSTIFICATION: This project was part of the continuing effort by the City to construct sidewalks throughout the City of Houston to meet the needs of resident.

DESCRIPTION/SCOPE: This project provided for the construction of sidewalk facilities being a minimum of 5-feet wide along Type A streets adjacent to the light rail system in the vicinity of the Near Northside area. Streets that intersect the transit corridor are considered Type A. The project was designed by Infrastructure Associates with 365 calendar days allowed for construction. The project was awarded to Tikon Group, Inc. with an original Contract Amount of 1,684,954.10.

LOCATION: The project area is generally bounded on the north by Quitman, Interstate Highway 10 on the south and Interstate Highway 45 to the west and Fulton on the east. This project is located in Key Map Grids 493C, D, G and H.

CONTRACT COMPLETION AND COST: The Contractor, Tikon Group, Inc., has completed the work under the subject Contract. The project was completed within the Contract Time. The final cost of the project, including overrun and underrun of estimated bid quantities and previously approved Change Orders No. 1 through 3 is \$1,753,221.44, an increase of \$68,267.34 or 4.05% over the original Contract Amount.

The increased cost is a result of the difference between planned and measured quantities. This increase is primarily the result of an overrun in Bid Item No. 41 – Wheelchair Ramps including truncated dome and stamping, which was necessary to complete the project.

MBE/SBE PARTICIPATION: The MBE/SBE goal established for this project was 13%. According to Office of Business Opportunity, the participation was 25.48%. Contractor's MBE/SBE performance evaluation was rated Outstanding.

DWK:DRM:JTL:RJM:JM:ha

Z:\E&C Construction\North Sector\PROJECT FOLDER\N-000774-0002-4 Street and Traffice Enhancements Near Northside\Close out\RCA\RCA - Closeout.doc

		The contained from Holaiside Close out NCA NCA - C	oseout.doc
	REQUIRED AUT	THORIZATION 2	0HA164 A
Finance Department:	Other Authorization:	Other Authorization:	
		majo	-
		Daniel R. Menendez, P.E., Deputy	
		Engineering and Construction Divi	sion



TO: Mayor via City Secretary REQUEST FOR COUNCIL ACTION

SUBJECT: Accept Work for N Substitute Service Program-Firs 002011-0075-4, File No. 4868-	Neighborhood Back Lot Wastewate t Montrose Commons, WBS No. R 03	r 	Category	Page 1 of <u>1</u>	Agenda It	em
FROM (Department or other) Department of Public Works and	· · · · · · · · · · · · · · · · · · ·	Orig	ination Date 5/24/12	Agenda MAY	Date 3 0 2012	
DIRECTOR'S SIGNATURE: Daniel W. Krueger, P.E.		Coun O (C)	ncil District affected:			
For additional information con A. James Millage Senior Assistant Director P	/	Coun	and identification of price cil action: /11, Ordinance No. 2011-		ing	
RECOMMENDATION: (Sum Pass a motion to approve the fina work, and authorize final paymer	Il contract amount of \$228,059.10 c	or 0.7	7% under the original con	itract amour	nt, accept the	e
Amount and Source of Funding Water and Sewer System Consoli	: No additional funding is required dated Construction Fund No. 8500	d. (C).	Original appropriation of \$ M.P. 5/11/2012	276,500.00 ノ	from the	
DESCRIPTION/SCOPE: This process, W. Main, Colquitt, Milam, Inc. designed the project with 150	AND COST: The Contractor, Textime. The final cost of the projection	of sa Mont ction Proc	wer service lines from bac initary sewer service lines rose Commons subdivision. The project was awarded eed date was 02/08/11.	ompleted th	perties on S Engineerin ReExcavatio	Sul ng, on, er
M/WSBE PARTICIPATION: M/WBE participation goal was est	This contract was not a goal-orient ablished for this project.	ted c	ontract, per Article V, Ch	apter 15.	Therefore, n	0
DWK:JC:AJM:OS:SM:TC:tc Attachments cc: Marta Crinejo A. James Millage Carl Smitha, P.E. Fi	le No. 4868-03				•	
REQUIRED AUTHORIZATION	V		CI	JIC ID# 20	A.IM268	+
Finance Department:	Other Authorization: Al Millage 05109112	Oi	ther Authorization: Jun Chang, P.E., D.WR	L, Deputy [μ	NT

5/2/2012

Neighborhood Back Lot Wastewater Substitute Service Program Work Order Report File No. 4868-03

2012	Council Districts	(New)	C	Ų	C	J	J	U	ں ر	U	U	J	J	ا	ر	ر		ر	ار		ر		ی ار	J	3	J	ر	ں	C	J	C	J	C	J	J	J	J
2011	Council Districts	(DIO)	٥	O	O	Q	0	٥	0	D	٥	٥	0	٥	0		0	٥						0	٥	٥	٥	٥	٥	٥	Q	٥	0			٥	
Key Map		-	493 S & W D	493 S & W	493 S & W	493 S & W D	493 S & W D	493 S & W D	493 S & W D	493 S & W		493 S & W	493 S & W D	493 S & W	493 S & W	493 S & W	493 S & W D	493 S & W D	493 S & W D	493 S & W D	493 S & W D	493 S & W	493 S & W D														
Closing	Date		31-May	31-May	31-May	27-May	29-May	25-May	27-May	6/27/2011	6/27/2011	3/23/2011	3/23/2011	3/15/2011	6/27/2011	4/1/2011	3/15/2011	3/1/2011	3/15/2011	3/23/2011	3/23/2011	3/29/2011	6/27/2011	4/25/2011	4/25/2011	4/20/2011	3/23/2011	4/20/2011	4/20/2011	4/18/2011	4/14/2011	4/20/2011	5/13/2011	5/31/2011	5/19/2011	5/12/2011	5/12/2011
Landscape	Date	,	n/a	n/a	n/a	27-May	29-May	25-May	n/a	n/a	n/a	n/a	n/a	n/a	n/a	1-Apr	n/a	1-Mar	n/a	n/a	n/a	29-Mar	27-Jun	n/a	n/a	n/a	n/a	n/a	n/a	18-Apr	n/a	n/a	13-May	n/a	19-May	n/a	n/a
Concrete	Date		n/a	31-May	n/a	n/a	n/a	n/a	n/a	n/a	n/a	n/a	n/a	15-Mar	n/a	n/a	15-Mar	e/u	15-Mar	e/u	23-Mar	e/u	n/a	n/a	n/a	n/a	23-Mar	n/a	n/a	n/a	n/a	20-Apr	n/a	n/a	n/a	n/a	n/a
Asphalt	date		4	2	n/a	n/a	n/a	n/a	27-May	n/a	n/a	23-Mar	23-Mar	n/a	n/a	п/а	15-Mar	n/a	15-Mar	n/a	23-Mar	n/a	n/a	25-Apr	25-Apr	n/a	23-Mar	20-Apr	20-Apr	n/a	14-Apr	n/a	n/a	31-May	n/a	12-May	12-May
Repair	o a a	5/47/2044			1/20/2011	-			rg	cance	cance	3/10/11	3/17/11	3/9/11	cancel	3/30/11	2/18/11	3/1/11	2/22/11	3/2/11	3/16/11	3/29/11	6/27/11	3/29/11	4/10/11	cancel	3/1/11	4/6/11	3/30/11	4/14/11	4/8/11	3/26/11	5/12/11	5/12/11	5/19/11	5/4/11	5/2/11
Issue	<u> </u>	5/11/2011	5/11/2011	11/2011	1102/11/6	5/11/2011	5/11/2011	5/11/2011	5/11/2011	2/11/2011	6/1/2011	2/11/2011	2/11/2011	2/11/2011	2/11/2011	2/11/2011	2/11/2011	2/11/2011	2/11/2011	2/11/2011	2/11/2011	3/17/2011	3/17/2011	3/17/2011	3/17/2011	3/17/2011	1102/1/6	1/2011	1102//1/8	3/17/2011	1107//1/8	3/24/2011	1102/27/4	4/22/2011	4/22/2011	4/22/2011	4/22/2011
Work lype		PRIVATE SERVICE LATERAL INSTALL	lμ	ıļμ	1 1	۱ļ۲	니	ر ا ت		u L	υļĻ	u ļ ļ	PRIVATE SERVICE LA LERAL INSTALL	⊔ ը	ااي		ווע	u į	PRIVATE SERVICE LATERAL INSTALL	والا	шļ	υŅ	PRIVATE SERVICE LATERAL INSTALL	PRIVATE SERVICE LATERAL INSTALL	PRIVATE SERVICE LATERAL INSTALL	PRIVATE SERVICE L'ATERAL INSTALL	PRIVATE SERVICE LATERAL INSTALL	ıļμ	ıļμ	ıļμ	ıμ	기 년	յլս	يالا			TRIVALE SERVICE LA LERAL INSTALL 4/22/2011
Date Date		SUL ROSS	SUL ROSS	SUL ROSS	SIII ROSS	SIN BOSS	SIL POSC	SOL NOSS	SUL ROSS	CHI POSC	W MAIN	W. WOUN	W MAIN	W MAIN	NICHAL AN	W. MAIN	NI MAIN	W. MAIN	N. MAIN	N. MAIN	W. MAIN	V MAIN	W. MAIN	W. MASIN	W MAIN	W MAIN	W WAIN	WMAIN	W MAIN	W WAIN	W MAIN	THIO IOS	COLOUTT	THE COLOR	THIO IOS	COLOURT	COLGOILL
2000		503	505	509	510	512	515	515	010	808	506	507	508	509	400	513	517	1 4	2,5	512	217	600	504	808	610	611	614	615	619	620	705	504	508	512	516	520	
Date		5/11/11	5/11/11	5/11/11	5/11/11	5/11/11	5/11/11	5/11/11	6/1/11	6/1/11	2/11/11	2/11/11	2/11/11	2/11/11	2/11/11	2/11/11	2/11/11	2/11/11	2/11/11	2/44/44	3/17/11	3/47/44	3/17/11	3/17/11	3/17/11	2/24/11	3/17/11	3/17/11	3/17/11	3/17/11	3/24/11	4/22/11	4/22/11	4/22/11	4/22/11	4/22/11	
Order No.		11512305	11512309	11512326	11512330	11512337	11512338	11512341	11529067	11529071	11456635	11456621	11456637	11456625	11456638	11456626	11456639	11456628	11456640	11456629	11476276	11476278	11476279	11476281	11476283	11464173	11476284	11476286	11476288	11476291	11480567	11498562	11498561	11498555	11498554	11498553	
		+	2	က	4	2	9	^		6	5	F	12	13	4	15	16	17	18	19	8	2	22	23	24	25	26	27	28	29	30	31	32	33	34	35	

	2012 Council	Districts	(New)	ار	C	C	ن		ی ار	ر ر	ار	ار	U	ن
		Districts	(Old)				_		ء د		2 0	2 (2	0
	Кеу Мар		5/12/2011 403 5 8 141 5	5/11/2011 402 C B 141 D	490 0 & W	483 3 & W D	5/29/2011 493 S & W D	493 S. & W		4/25/2011 493 S.R.W.	4/25/2011 403 C 8 W D	4/26/2014 402 C 8 14/2	480 0 & W	4/27/2011 493 S & W D
	Closing Date		5/12/2011	5/11/2011	5/26/2011	02020	5/29/2011	6/27/2011	3/23/2011	4/25/2011	4/25/2011	4/26/2011	1107/07/1	4/27/2011
	Landscape Date		n/a	11-May	26-May	600	29-May	27-Jun	n/a	n/a	25-Apr	r/u		Z/-Apr
	Asphalt Concrete		n/a	n/a	e/u	cjc	11/0	n/a	n/a	n/a	n/a	n/a	2/5	11/3
			12-May	n/a	n/a	6/0	3	n/a	23-Mar	25-Apr	n/a	26-Apr	2,2	5/10
	Kepair Date		5/3/11	5/11/11	5/26/11	5/29/11	1	1	1	4/19/11	4/25/11	4/19/11	4/26/11	
21.00	Date		4/22/2011	4/22/2011	4/22/2011	4/22/2011	7,007,00	1102/12/0	2/11/2011	4/14/2011	4/14/2011	4/14/2011	4/14/2011	
Work Type		DDN/ATC COM ACCUMANT	PRIVATE SERVICE LA LERAL INSTALL 4/22/2011	PRIVATE SERVICE LATERAL INSTALL	PRIVATE SERVICE LATERAL INSTALL	PRIVATE SERVICE LATERAL INSTALL 4/22/2011	PRIVATE SERVICE LATERAL INICTALL	PRIVATE SEDVICE LATERAL MOTAL	PRIVATE SERVICE LATERAL INSTALL 2/11/2011	DONATE SERVICE LA LENAL INSTALL 4/14/2011	PRIVATE SERVICE LA LEKAL INSTALL	PRIVALE SERVICE LATERAL INSTALL 4/14/2011	PRIVATE SERVICE LATERAL INSTALL 4/14/2011	
IMS W.O. Street No. Street Name		COLOS	Tillolog		COLUMN	COLCOIL	MEAM	GARROTT	GREF! FY	GREEIEV	Cocciev	Cherina	GREELEY	
Street No.		909	614	704	705	3	4100	4020	4104	4108	4110	4114	-	
IMS W.O.	Date	4/22/11	4/22/11	4/22/11	4/22/11	0/4/44	6/1/0	2/11/11	4/13/11	4/13/11	4/13/11	4/13/11		
IMS Work	Order No.	11498550	11498548	11498545	11498547	11520001	105.0031	11456631	11492100	11492103	11492105	11492107		
W.O. No.		36	37	38	39	4		4	42	43	44	45		

L. mossy

CITY OF HOUSTON DEPARTMENT OF PUBLIC WORKS AND ENGINEERING Estimate Cover Sheet Unit Bid Contract

Fund(s) 8500 Dept. 2000 Org/Acct /520126 Notice to Proceed 02/08/2011 End Date 07/08/2011 Vendor# 114916 Contract For Neighborhood Back Lot Wastewater Substitute Service Program - First Original Total Ord# 2011-0039 File No. 4868-03 \$229,830.00 Mark Up CIP No. R-002011-0075-4 \$0.00 Markup Reverted Job No. 4868-03 \$0.00 Supplements/ Contractor Texas ReExcavation, LC Ordinance \$0.00 Total 3025 Maxrov \$229,830.00 Houston, Texas 77008-Contract No. 4600010767 Tel. No. (713) 783-3363 Estimate No./Invoice # FINAL Date of Estimate 01/13/2012 M/W/DBE Goal % "FINAL RETAINAGE PAYMENT" Total to Date \$228,059.10 Retained Percentage \$0.00 Balance \$228,059.10 Former Payments \$225,778.51 Retainage Due \$2,280.59 Est # ____Correction /Retainage \$0.00 Balance Due \$2,280.59 Printed Name /Date くくころ Submited CONTRACTOR Checked 01/19/2012 Contract Technical Red

Approved

99.23 % completed.

% to date.

\$1,770.90

Senior Assistant Director

02-21-12 P04:04 (IN)

Contract No. 4600010767

Amount Remaining To Be Spent =

M/W/DBE Percent =

PWE

1/13/2012

TO: Mayor via City Secreta	ry REQUEST FOR COU	NCIL ACTION	
10-100t-wide utility easeme	abandonment and sale of a portion on, in exchange for conveyance to	fa Page	Agenda Item
Braeswood Addition, Section Survey, A-645. Parcels SY1	cess easement, both within Block on 1-A Replat, out of the P.W. Roll 12-055 and AY12-090	se se	14
FROM (Department or oth		Origination Date	Agenda Date
Department of Public Works	and Engineering	5/23/12	MAY 3 0 2012
DIRECTOR'S SIGNATUR		Council District affe	
Daniel W. Krueger, R.E., Dire	Dulf		Cotton: K
For additional information		Key Map: 532M	
	contact. _/	Council Action:	on of prior authorizing
(NPC)		Council Action.	
Nancy P. Collins Senior Assistant Director-Rea	Phone: (713) 8 37-0 8 81 I Estate		
RECOMMENDATION: (Su	immary) It is recommended City Cou	incil approve a Motion aut	thorizing the abandonmen
i aria sale of a portion of a re	Block 8, Braeswood Addition, Section	ange tor conveyance to the	ha C: C - 10 C
Amount and Source of Funding: Not App	lianhla		
SPECIFIC EXPLANATION			
easement, within Block 8, B applicant plans to utilize the su	Company, 1500 Winding Way, Frie Vice President/Treasurer), requested raeswood Addition, Section 1-A Reubject area for future development.	the abandonment and sale plat, out of the P.W. Ro	e of a 10-foot-wide utility ose Survey, A-645. The
requirements including those subsequent recommendation to	ep process in which the applicant woof the subject request. Upon the a enumerated below, the Department of City Council requesting passage of a proved this request subject to the commended:	ipplicant satisfactorily co of Public Works and Eng un Ordinance affecting the	ompleting all transaction gineering will forward a
 The City abandon and sell a wide access easement, both A-645; 	10-foot-wide utility easement, in exc within Block 8, Braeswood Addition,	hange for the conveyance Section 1-A Replat, out of	to the City of a 10-foot- of the P.W. Rose Survey,
The applicant be required to (Mylar) survey plat and field	o furnish the Department of Public W I notes of the affected property;	orks and Engineering with	a durable, reproducible
terminus of the 8-inch sanit	o (a) cut, plug, and abandon the 8-inc yest corner of Lot M to its terminus ary sewer line, (c) pay the depreciate complete all of the foregoing items at	, (b) install a new backe	nd manhole at the new
z:\bam\sy11-055.rc1.doc	DECLUBED AVENODA	CUI	C #20BAM9270
Finance Department:	REQUIRED AUTHORIZ Other Authorization:	ATION ther Authorization:	
•		Hall Frit	
i	D	lark L. Loethen, P.E., CFN eputy Director anning and Development	
A 011.A Rev. 3/94		anning and Development	Services Division

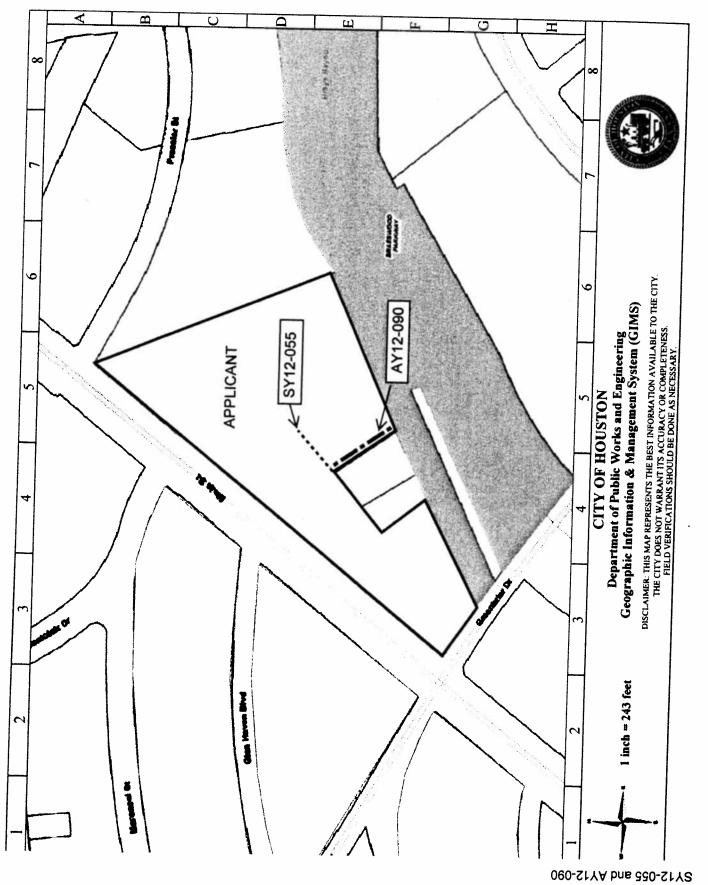
Date:		originator 3	Page
	the City of a 10-foot-wide access easement, both within Block 8, Braeswood Addition, Section 1-A Replat, out of the P.W. Rose Survey, A-645. Parcels SY12-055 and AY12-090	Anitiais,	_2_ of2_

- 6. The applicant be required to obtain a letter of no objection from each of the privately owned utility companies for the utility easement being abandoned and sold;
- 4. The applicant be required to prepare drawings that show all public utilities (sanitary sewer) that are to be abandoned, relocated, and/or constructed as part of this project and submit a drawing to the Office of the City for plan review;
- 3. The Legal Department be authorized to prepare the necessary transaction documents; and
- 4. Inasmuch as the value of the City's property interest is not expected to exceed \$1,000,000.00, that the value be established by Patrick C. O'Connor, an independent appraiser appointed by the Director of Public Works and Engineering.

DWK:NPC:bam

c: Jun Chang, P.E., D.WRE Marta Crinejo David Feldman Marlene Gafrick Terry A. Garrison Daniel Menendez, P.E.

Abandonment and sale of a portion of a 10-foot-wide utility easement, in exchange for conveyance to the City of a 10-foot-wide access easement, both within Block 8, Braeswood Addition, Section 1-A Replat, out of the P.W. Rose Survey, A-645. Parcels



TO: Mayor via City Secretary	REQUEST FOR COU	NCIL ACTION			
Subject: Approve Purchase of	f the Infor Caterain A				# 9377
Maintenance Support Service	f the Infor Enterprise Asset Ma ces, Mobile Licenses and Mobi es from GSA Schedule 70 Cor chasing Program for HAS/S17	le	Category #	Page 1 of 2	Agenda Iter
FROM (Department or other por Calvin D. Wells	int of origin):	Origination I	Date	Agenda Date	
City Purchasing Agent Administration & Regulatory	Affairs Department	May 09	, 2012	MAY 3	0 2012
DIRECTOR'S SIGNATURE For additional information conta	ils	Council Distr B, E, I			
Dallas Evans Douglas Moore RECOMMENDATION: (Summa	Phone: (281) 230-8001 Phone: (832) 393-8724	Date and Ider Council Actio	ntification of n:	prior authorizin	g
Approve the purchase of the licenses and mobile maintena	ry) Infor Enterprise Asset Manage Ince support services from the Perative Purchasing Program in	I - AMARAL CAM	:::::	stration (GSA) xceed \$328,4) Schedule 50.96 for
Award Amount: \$328,450.96				Finance Budge	t
\$318,208.33 - HAS- AIF Capit \$ 10,242.63 - HAS - Revenue	al Outlay Fund (8012) Fund (8001)				
\$328,450.96 - Total SPECIFIC EXPLANATION:					,

The Director of the Houston Airport System and the City Purchasing Agent recommends that City Council approve the purchase of the Infor Enterprise Asset Management (EAM) software subscription services, mobile licenses and mobile maintenance support services from the General Services Administration (GSA) Schedule 70 contract through the Cooperative Purchasing Program in the total amount not to exceed \$328,450.96 for the Houston Airport System (HAS) and that authorization be given to issue purchase orders, as necessary, to the GSA contractor, Hansen Information Technologies. The requested award amount is expected to sustain HAS for approximately twenty-eight months (through the end of the GSA contract term, August 31, 2014).

The purchase of the Infor EAM software subscription services is required to begin implementing the new enterprise Computerized Maintenance Management System (CMMS) at both George Bush Intercontinental and Hobby airports; which will be an expansion of the CMMS migration that is currently being utilized at Ellington Airport. The Infor EAM software subscription services will allow HAS to receive the functionality of the Infor EAM system without needing to procure additional servers, database licenses, or application server Additionally, the Infor EAM software subscription services will eliminate the technical and administrative burden of traditional implementations. The mobile licenses (Packaged Mobile Application Rlatform) will be utilized by users involved in task-oriented business processes for work management, inventory management, and inspections. The mobile maintenance support services offer an annual customer support that includes telephone support, online support, access to the support portal, remote access capabilities and access to updates, patches and service packs.

The three HAS airports are comprised of physical assets (i.e. runways, terminals, buildings, fleet, and technology) worth billions of dollars. The Infor EAM system at HAS will optimize performance management, leverage technology in operating and maintenance cost, and capital expenditures. Additionally, the Infor EAM system will allow HAS to monitor asset conditions, performances, evaluate data to locate anomalies and

V	REQUIRED AUTHORIZATION	. a
Finance Department:	Other Authorization:	Other Authorization:

Date: * 5/9/2012	Subject: Approve Purchase of the Infor Enterprise Asset Management Software Subscription Services, Mobile Licenses and Mobile Maintenance Support Services from GSA Schedule 70 Contract through the Cooperative Purchasing Program for HAS/S17-H24310	Originator's Initials MS	Page 2 of 2
£			

forecast performance concerns. Finally, the Infor EAM system represents a worldwide best management practice and is essential to a vital and sustainable operating regimen for HAS.

Infor Global Solutions/Hansen Information Technologies ("Infor") is the sole proprietary owner, developer, supplier and distributor of the Infor EAM Enterprise software, and all software-related products and/or solutions.

Hire Houston First:

This procurement is exempt from the City's Hire Houston First Ordinance. Bids/proposals were not solicited because the department is utilizing an Interlocal or Cooperative Purchasing Agreement for this purchase.

Buyer: Murdock Smith III

Attachment: M/WBE zero-percentage document approved by the Mayor's Office of Business Opportunity.

CITY OF HOUSTON INTEROFFICE CORRESPONDENCE

TO:

Carlecia Wright

Director

Mayor's Office of Business Opportunity

FROM:

Mario C. Diaz

Director of Aviation

Houston Airport System

RECENTED

APR 102012

DATE:

April 6, 2012

OBO

SUBJECT: Request for Approval of 0% Goal

for CMMS Technology

subscription services, licenses

and maintenance

The Houston Airport System (HAS) seeks to enter into a three (3) year agreement with Hansen Information Technologies, Inc. (an Infor company) for Enterprise Asset Management (CMMS). The Contractor will provide three (3) years of subscription services at \$393,156.00, consisting of 50 concurrent users and 10 requestor seats, perpetual mobile licenses at \$22,713.00, and three (3) years of mobile maintenance support at \$12,993.26 for a three (3) year total of \$428,862.26.

There is little or no potential for subcontracting opportunities on this project as this is a sole source procurement through GSA. Therefore, the Houston Airport System is requesting from the Mayor's Office of Business Opportunity approval of a Zero (0%) goal for the above-referenced solicitation (pursuant to City of Houston Code of Ordinances, Chapter 15, Article V Section 15.83 (c)(1)d).

FOC

Mario C. Diaz

Read and Approved

MCD:jer

cc:

Eric Potts Lisa Kent

Bryan Helaire

Director

Mayor's Office of Business Opportunity





380 St. Peter Street St. Paul, MN 55102 Patricia A. Elias Associate General Counsel

Direct Tel: 651-767-4866 PATRICIA.ELIAS@INFOR.COM

April 10, 2012

Houston Airport System Attn: Lisa Kent, CIO 16930 JFK Boulevard Houston, TX 77032

RE: Hansen Software

Dear Ms. Kent:

This will confirm that Infor Global Solutions and its affiliates, including Hansen Information Technologies ("Infor"), are the sole source in the United States of the EAM Enterprise hosted software solution, including the product currently used by Houston Airport System. Infor is the developer of the Infor EAM Enterprise software and owns proprietary rights thereto.

For those entities eligible to use a GSA Schedule for certain procurements, the software is also available on GSA Schedule (GS-35F-0717J) held by Hansen Information Technologies.

If you have any questions or require additional information, please do not hesitate to contact me by phone (651-767-4866) or email (<u>patricia.elias@infor.com</u>).

Sincerely,

Infor Global Solutions and its Hansen Information Technologies affiliate

Patricia Elias

Associate General Counsel

TO: Mayor via City Secretary	UNCIL ACTION			
Subject: Formal Bids Received for Automotive, Whelen L Replacement Parts and Repair Services for the Fleet Ma Department S06-S24174	ight Bars inagement	Category #	Page 1 of 2	A# 9339 Agenda Item
FROM (Department or other point of origin): Calvin D. Wells	Origination	Date	Agenda Date	
City Purchasing Agent Administration & Regulatory Affairs Department	May 14	1, 2012	MAY 3	0 2012
DIRECTOR'S SIGNATURE	Council Distr	rict(s) affected	L	
Eof additional information contact: Kim Burley Phone: (832) 393-6920 Desiree Heath Phone: (832) 393-8742 RECOMMENDATION: (Summary)	Date and Ide Council Action	ntification of pon:	orior authorizir	ng
an amount not to exceed \$4,533,745.50 for Whelen light Fleet Management Department. Estimated Spending Authority: \$4,533,745.50	oars replacemen	it parts and	Finance Budge	
			- Armen	
\$4,533,745.50 Fleet Management Fund (1005)				
SPECIFIC EXPLANATION: The Director of the Fleet Management Department and Council approve an award to Fleet Safety Equipment, specifications in an amount not to exceed \$4,533,745.50 services for the Fleet Management Department. It is fur purchases, as needed, for a 36-month period with two (2) four price lists for Whelen parts; which includes, but are linear tubes, strobe reflector assemblies, transport system boxes, strobe lights and microphone cables to be used by utilize Whelen light bars. This award also includes a \$10 cannot be performed by City maintenance personnel.	Inc. (Bid No. for Whelen ligh ther requested to one-year option not limited to, as, and rear plathe Department 05,890.00 labor	2) on its lot bars replace that authorized that authorized to extend. Speakers, but stic seats; and to repair and component	ow overall becoment parts cation be given This award ulbs, single and line items dimaintain version for repair se	id meeting and repair en to make consists of unit sirens, for control chicles that rvices that
This is a price list and line item award. Relative to a price for a price list is the best bid received for quantities of high on the current needs of the Department. The bid total for	i-use items sele	rted as sam	nle-pricina ita	me boood

amount to be purchased; rather, this award recommendation is for the total estimated expenditures projected over the term of the award based on the low bid submitted for the representative samples.

This project was advertised in accordance with the requirements of the State of Texas bid laws. prospective bidders downloaded the solicitation document from SPD's e-bidding website, and three bids were received as outlined below:

COMPANY

- 1. Fleet Safety Equipment, Inc. (Bid No. 1)
- 2. Fleet Safety Equipment, Inc. (Bid No. 2)
- 3. Martin Apparatus, Inc.

SAMPLE PRICING & LINE ITEM TOTAL

\$1,689,142.51 (Did Not Meet Specifications)

\$2,125,686.85

\$2,216,787.92

	REQUIRED AUTHORIZATION	
Finance Department:	Other Authorization:	Other Authorization:

Date: 5/14/2012 Subject: Formal Bids Received for Automotive, Whelen Light Bars Replacement Parts and Repair Services for the Fleet Management Department S06-S24174	Originator's Initials TR	Page 2 of 2
--	--------------------------------	-------------

Hire Houston First:

The proposed award requires compliance with the City's "Hire Houston First" ordinance that promotes economic opportunity for Houston businesses and supports job creation. In this case, the proposed supplier meets the requirements of Hire Houston First.

Buyer: Tywana L. Rhone

Attachment: MWBE zero-percentage goal document approved by the Mayor's Office of Business Opportunity

ESTIMATED SPENDING AUTHORITY:

DEPARTMENT	FY 2012	OUTYEARS	TOTAL
Fleet Management	\$151,232.34	\$4,382,513.16	\$4,533,745.50

City of Houston



Administration & Regulatory Affairs

Memorandum

Calvin D. Wells, Deputy Director To:

City Purchasing Agent

From:

Tywana L. Rhone

Date:

August 26, 2011

Subject:

MWBE Participation Form

I am requesting a waiver of the MWBE Goal:	Yes 🛛	No 🗌	Type of Solicitation	on: Bid 🛛 Proposal
I am requesting a MWBE goal below 11% (To be con	npleted by SP	D, and prior	to advertisement): Yes	No □ Ø
I am requesting a <u>revision</u> of the MWBE Goal:	Yes 🗌	No 🛛	Original Goal:	New Goal:
If requesting a revision, how many solicitations	were receiv	ed:		
Solicitation Number: \$23964			Estimated Dollar An	nount: \$2,591,104.00
Anticipated Advertisement Date: 9/22/2011			Solicitation Due Date	e: 10/6/2011
Goal On Last Contract: 0 RIG			Was Goal met: Ye	s No
If Goal was not met, what did the vendor achieve.	:			
Name and Intent of this Solicitation: This is a renewal of whelen light bar parts and repair repairs to maintain those City vehicles that utilizes the Rationale for requesting a Waiver or Revision (: Whelen ligh	ht bars.		•
This is a renewal of replacement parts and repair servi Houston Airport System. The departments are request from the manufacturer to the City and repairs will be n personnel; therefore there is no potential for M/WBE p	ces that will ling a zero M nade by the S	be used by I/WBE goa Supplier for	the Fleet Management D I because the parts will be r services that cannot be p	epartment and the drop shipped directly performed by the City
SPD Initiator	-		Division	Manager
Kolien Today				
Robert Gallegos, Day Assistant Director				
*Office of Business Opportunity				

* Signature is required, if the request is for zero percent MWBE participation, or to revise the MWBE goal.





Annise D. Parker

Office of the Mayor

Mayor

Carleeia D. Wright Director Mayor's Office of Business Opportunity PO Box 1562 611 Walker 7th floor Houston, Texas 77251-1562

Г 713-837-9015 E. 713-837-9050 www.cityothouston.gov

August 30, 2011

Carlecia:

RE: Zero Percent Waiver for Whelen and Havis Lights for the Fleet Management Department

General information:

- (A) Estimated amount on this project \$2,591,104
- (B) Original MWBE participation goal was set at 0%
- (C) Fleet Safety Equipment is the winning bidder
- (D) SPD is requesting approval of this zero percent waiver

I recommend approval of this zero percent waiver and GFEs for the following reasons:

- The Whelen and Havis Lights are manufactured, serviced and replaced by Fleet Safety Equipment
- Fleet Safety Equipment has locations in Tennessee, Arkansas, Alabama, Mississippi, Oklahoma and Houston, Texas
- Because they have a Houston location they will be able to replace or service any equipment they supply to **COH Fleet Management Department**
- The parts/equipment that Fleet Safety Equipment will supply to COH are under warranty, therefore Fleet Safety Equipment company will be the only one authorized to either service or replace equipment
- There are no Whelen or Havis Lights providers or suppliers certified by COH

Based on our findings and previous history, we recommend approval of this zero percent waiver.

Robert D. Gallegos

Assistant Director

Director

REQUEST FOR CO	UNCIL ACTION			
10: Mayor via City Secretary			RCA	# 9350
Subject: Formal Bids Received to Remove Existing Bar S and Furnish and Install new Bar Screen Systems and As Equipment for the Public Works and Engineering Departs S50-C24166	sociated	Category #	Page 1 of 2	Agenda Item
FROM (Department or other point of origin): Calvin D. Wells	Origination D	ate	Agenda Date	/ 51/
City Purchasing Agent Administration & Regulatory Affairs Department April 25, 2012			MAY 3	0 2012
DIRECTOR'S SIGNATURE	Council Distri B	ct(s) affected		
Phone: (832) 395-3640 Ray DuRousseau Phone: (832) 393-8726 RECOMMENDATION: (Summary) Part additional information contact: Date and Identification of prior authorizing Council Action:				
Approve an ordinance authorizing the appropriation of \$59 Consolidated Construction Fund (Fund 8500) and approve amount of \$599,000.00 to remove the existing bar screen systems and associated equipment for the Public Works a	e an award to Inc	dustrial TX (Corp. on its lo	

Awarded Amount: \$599,000.00

Finance Budget

\$599,000.00 - Water & Sewer System Consolidated Construction Fund (8500) WBS - R-000265-P003-5

SPECIFIC EXPLANATION:

The Director of the Public Works and Engineering Department and the City Purchasing Agent recommends that City Council approve an ordinance authorizing the appropriation of \$599,000.00 out of the Water and Sewer System Consolidated Construction Fund (Fund 8500). It is further recommended that City Council approve an award to Industrial TX Corp., a designated City business, on its low bid in the amount of \$599,000.00 to remove the existing bar screen systems and furnish and install new bar screen systems and associated equipment for the Public Works and Engineering Department and that authorization be given to issue a purchase order. The bar screens filter out floating solid matter from raw wastewater intakes at Northbelt Wastewater Treatment Plant (NWWTP) to prevent blockage and build-up of grit inside the wastewater distribution channels.

This project was advertised in accordance with the requirements of the State of Texas bid laws. Fourteen prospective bidders viewed the solicitation document on SPD's e-bidding website and three bids were received as outlined below:

 Company
 Total Amount

 1. Industrial TX Corp.
 \$599,000.00

 2. LEM Construction Co., Inc.
 \$600,000.00

 3. R & B Group, Inc.
 \$750,000.00

The scope of work requires the construction contractor to provide all tools, materials, equipment, labor, permits, supervision and transportation necessary to remove and properly dispose of two 20 year-old bar screen systems in strict accordance with federal, state and local regulations at the NWWTP, located at 14506 Smith Street, Humble, Texas. The Contactor shall also be required to furnish and install two new bar screen systems and associated equipment at the NWWTP and connect the new equipment to the City's Supervisory Control and Data Acquisition (SCADA) system. The new equipment will come with a full one-year warranty, including workmanship, and the life expectancy is 20 years. The contractor shall have 270 calendar days to complete this project after receipt of the notice-to-proceed.

	REQUIRED AUTHORIZATION			
Finance Department:	Other Authorization:	Other Authorization:		
		·		

A

Date: 4/25/2012 Subject: Formal Bids Received to Remove Existing Bar Screen Systems and Furnish and Install new Bar Screen Systems and Associated Equipment for the Public Works and Engineering Department S50-C24166	Originator's Initials AL	Page 2 of 2
---	--------------------------------	-------------

Hire Houston First:

The proposed contract requires compliance with the City's Hire Houston First ordinance that promotes economic opportunity for Houston businesses and supports job creation. In this case, the proposed contractor meets the requirements of Hire Houston First.

Pay or Play Program:

The proposed contract requires compliance with the City's 'Pay or Play' ordinance regarding health benefits for employees of City contractors. In this case, the Contractor provides health benefits to eligible employees in compliance with City policy.

Buyer: Arturo Lopez

PE	QUEST FOR COUN	CII ACTION				
TO: Mayor via City Secretary				RCA	\# 9147	
Subject: Purchase of Trailer-Mounted Ger Galveston Area Council for the Public W Department E24070-H	1		er-Mounted Generators through the Houston- or the Public Works & Engineering Category # Page 1 of 2 1 & 4			Agenda Iter
FROM (Department or other point of origin):		Origination D	ate	Agenda Date	1. 1011	
Calvin D. Wells City Purchasing Agent Administration & Regulatory Affairs Depa	rtment	May 07			0 2012	
DIRECTOR'S SIGNATURE		Council Distri	ct(s) affected			
For additional information contact:		All				
David Guernsey Phone: (Ray DuRousseau Phone: (RECOMMENDATION: (Summary)	(832) 395-3640 (832) 393-8726	Council Action	1:	rior authorizir		
Approve an ordinance authorizing the app Consolidated Construction Fund (Fund 85 through the Houston-Galveston Area Cou Engineering Department.	000) and approve th	ne nurchase o	f fiftaan trai	ler mounted.	~~~~	
Award Amount: \$1,430,522.00				Finance Budge	et	
\$ 912,410.00 - Water & Sewer System C				6		
\$ 518,112.00 - PWE-Combined Utility Sy \$1,430,522.00 - Total SPECIFIC EXPLANATION: The Director of the Public Works & Engine City Council approve an ordinance autho System Consolidated Construction Fund generators for the Public Works & Engine Purchasing with H-GAC in the amount of orders to the H-GAC contractor, Volvo generators will be used citywide by the wastewater treatment plants in the event of the new generators will meet the EPA's conew generators will come with a full one See the Equipment Usage Form on Page 2 Hire Houston First:	eering Department rizing the appropri (Fund 8500) and ering Department to \$1,430,522.00 and Construction Equip Department's perf power outages. Surrent emission stage of 2 for additional	and the City ation of \$912 approve the phrough the Independent Rents, resonnel to present and ards for earranty and the information.	Purchasing ,410.00 out ourchase of terlocal Agr zation be g Inc. Thes ovide back quipment w ne life expe	t of the Water fifteen trailed eement for County issues to issue the county is electrical with diesel encounty is series.	er & Sewer er-mounted cooperative e purchase er-mounted power to gines. The ven years.	
This procurement is exempt from the City's because the department is utilizing an Inter	s Hire Houston Firs local or Cooperativ	et Ordinance. e Purchasing	Bids/propo Agreement	sals were no for this purch	ot solicited hase.	
Buyer: Lena Farris						
	QUIRED AUTHORIZ					
Other A	uthorization:	FMO	ther Authoriza	tion:	h	
	-	· · · · ·			X	

Date: 5/7/2012	Subject: Purchase of Trailer-Mounted Generators through the Houston-Galveston Area Council for the Public Works & Engineering Department	Originator's Initials	Page 2 of 2
	E24070-H	LF	

Equipment Usage Summary

Requisition No.	Qty	Description	Equipment Replacement
PR 10132825/	2	Diesel-Powered, Trailer-Mounted Generator	These units are additions to the Department's equipment inventory.
PR 10132544	4		Currently, the Department has seven trailer mounted generators to service 531 wastewater plants. These
CIP Funds	9		additional units will allow for continuity of operations during power outages at the wastewater treatment plants, lift stations and other facilities. If there is no power to the wastewater plants, raw sewage could contaminate streets, businesses and residential areas.

REQUEST FOR COUN	ICIL ACTION		D.C.A	40155
TO: Mayor via City Secretary		T C-4#		# 9155
Subject: Formal Bids Received for Copy Paper and Miscella	ineous	Category #	Page 1 of 3	Agenda Iten
Paper Products for Various Departments S44-S22834				
344-322034				19
	T			
FROM (Department or other point of origin):	Origination I	Date	Agenda Date	•
Calvin D. Wells	May 10	2012	MANY	0.0040
City Purchasing Agent	Iviay IC	, 2012	MAY 3	U ZUIZ
Administration & Regulatory Affairs Department	C	: -4(-) - 66 4- 1		
DIRECTOR'S SIGNATURE	All	ict(s) affected		
For additional information contact:		ntification of r	orior authorizi	•••
David Guernsey Phone: (832) 395-3640	Council Action		orior authorizh	ıg
Desiree Heath Phone: (832) 393-8742	Council Activ	****		
Desiree Heatif Findle: (032) 393-0742				
RECOMMENDATION: (Summary)				
RECOMMENDATION: (Summary) Approve various awards, as shown below, in an amount no miscellaneous paper products for various departments.	t to exceed \$2	2,754,195.31	for copy pap	er and
Approve various awards, as shown below, in an amount no miscellaneous paper products for various departments.	t to exceed \$2	2,754,195.31	for copy pap	
Approve various awards, as shown below, in an amount no	t to exceed \$2	2,754,195.31		
Approve various awards, as shown below, in an amount no miscellaneous paper products for various departments. Estimated Spending Authority: \$2,754,195.31 \$1,736,717.27 General Fund (1000)	t to exceed \$2	2,754,195.31		
Approve various awards, as shown below, in an amount no miscellaneous paper products for various departments. Estimated Spending Authority: \$2,754,195.31 \$1,736,717.27 General Fund (1000) \$441,931.30 PWE-W&S System Operating Fund (8300)	t to exceed \$2	2,754,195.31		
Approve various awards, as shown below, in an amount no miscellaneous paper products for various departments. Estimated Spending Authority: \$2,754,195.31 \$1,736,717.27 General Fund (1000) \$ 441,931.30 PWE-W&S System Operating Fund (8300) \$ 268,215.15 HAS-Revenue Fund (8001)	t to exceed \$2	2,754,195.31		
Approve various awards, as shown below, in an amount no miscellaneous paper products for various departments. Estimated Spending Authority: \$2,754,195.31 \$1,736,717.27 General Fund (1000) \$ 441,931.30 PWE-W&S System Operating Fund (8300) \$ 268,215.15 HAS-Revenue Fund (8001) \$ 105,948.09 Federal Government-Grant Fund (5000)	t to exceed \$2	2,754,195.31		
Approve various awards, as shown below, in an amount no miscellaneous paper products for various departments. Estimated Spending Authority: \$2,754,195.31 \$1,736,717.27 General Fund (1000) \$ 441,931.30 PWE-W&S System Operating Fund (8300) \$ 268,215.15 HAS-Revenue Fund (8001) \$ 105,948.09 Federal Government-Grant Fund (5000) \$ 83,151.00 Fleet Management Fund (1005)	t to exceed \$2	2,754,195.31		
Approve various awards, as shown below, in an amount no miscellaneous paper products for various departments. Estimated Spending Authority: \$2,754,195.31 \$1,736,717.27 General Fund (1000) \$ 441,931.30 PWE-W&S System Operating Fund (8300) \$ 268,215.15 HAS-Revenue Fund (8001) \$ 105,948.09 Federal Government-Grant Fund (5000) \$ 83,151.00 Fleet Management Fund (1005)	t to exceed \$2	2,754,195.31		
Approve various awards, as shown below, in an amount no miscellaneous paper products for various departments. Estimated Spending Authority: \$2,754,195.31 \$1,736,717.27 General Fund (1000) \$ 441,931.30 PWE-W&S System Operating Fund (8300) \$ 268,215.15 HAS-Revenue Fund (8001) \$ 105,948.09 Federal Government-Grant Fund (5000) \$ 83,151.00 Fleet Management Fund (1005) \$ 45,954.50 Houston Emergency Center Fund (2205) \$ 30,000.00 Health Special Revenue Fund (2002)	t to exceed \$2	2,754,195.31		
Approve various awards, as shown below, in an amount no miscellaneous paper products for various departments. Estimated Spending Authority: \$2,754,195.31 \$1,736,717.27 General Fund (1000) \$ 441,931.30 PWE-W&S System Operating Fund (8300) \$ 268,215.15 HAS-Revenue Fund (8001) \$ 105,948.09 Federal Government-Grant Fund (5000) \$ 83,151.00 Fleet Management Fund (1005) \$ 45,954.50 Houston Emergency Center Fund (2205) \$ 30,000.00 Health Special Revenue Fund (2002) \$ 16,578.00 ARRA Reimbursement Fund (5300)		2,754,195.31		
Approve various awards, as shown below, in an amount no miscellaneous paper products for various departments. Estimated Spending Authority: \$2,754,195.31 \$1,736,717.27 General Fund (1000) \$ 441,931.30 PWE-W&S System Operating Fund (8300) \$ 268,215.15 HAS-Revenue Fund (8001) \$ 105,948.09 Federal Government-Grant Fund (5000) \$ 83,151.00 Fleet Management Fund (1005) \$ 45,954.50 Houston Emergency Center Fund (2205) \$ 30,000.00 Health Special Revenue Fund (2002) \$ 16,578.00 ARRA Reimbursement Fund (5300) \$ 25,000.00 Federal Local-State-Pass Through Fund (500)		2,754,195.31		
Approve various awards, as shown below, in an amount no miscellaneous paper products for various departments. Estimated Spending Authority: \$2,754,195.31 \$1,736,717.27 General Fund (1000) \$ 441,931.30 PWE-W&S System Operating Fund (8300) \$ 268,215.15 HAS-Revenue Fund (8001) \$ 105,948.09 Federal Government-Grant Fund (5000) \$ 83,151.00 Fleet Management Fund (1005) \$ 45,954.50 Houston Emergency Center Fund (2205) \$ 30,000.00 Health Special Revenue Fund (2002) \$ 16,578.00 ARRA Reimbursement Fund (5300) \$ 25,000.00 Federal Local-State-Pass Through Fund (500) \$ 700.00 Cable Television Fund (2401)		2,754,195.31		
Approve various awards, as shown below, in an amount no miscellaneous paper products for various departments. Estimated Spending Authority: \$2,754,195.31 \$1,736,717.27 General Fund (1000) \$ 441,931.30 PWE-W&S System Operating Fund (8300) \$ 268,215.15 HAS-Revenue Fund (8001) \$ 105,948.09 Federal Government-Grant Fund (5000) \$ 83,151.00 Fleet Management Fund (1005) \$ 45,954.50 Houston Emergency Center Fund (2205) \$ 30,000.00 Health Special Revenue Fund (2002) \$ 16,578.00 ARRA Reimbursement Fund (5300) \$ 25,000.00 Federal Local-State-Pass Through Fund (500)		2,754,195.31		
Approve various awards, as shown below, in an amount no miscellaneous paper products for various departments. Estimated Spending Authority: \$2,754,195.31 \$1,736,717.27 General Fund (1000) \$ 441,931.30 PWE-W&S System Operating Fund (8300) \$ 268,215.15 HAS-Revenue Fund (8001) \$ 105,948.09 Federal Government-Grant Fund (5000) \$ 83,151.00 Fleet Management Fund (1005) \$ 45,954.50 Houston Emergency Center Fund (2205) \$ 30,000.00 Health Special Revenue Fund (2002) \$ 16,578.00 ARRA Reimbursement Fund (5300) \$ 25,000.00 Federal Local-State-Pass Through Fund (500) \$ 700.00 Cable Television Fund (2401) \$2,754,195.31 TOTAL SPECIFIC EXPLANATION:	30)		Finance Budg	et
Approve various awards, as shown below, in an amount no miscellaneous paper products for various departments. Estimated Spending Authority: \$2,754,195.31 \$1,736,717.27 General Fund (1000) \$ 441,931.30 PWE-W&S System Operating Fund (8300) \$ 268,215.15 HAS-Revenue Fund (8001) \$ 105,948.09 Federal Government-Grant Fund (5000) \$ 83,151.00 Fleet Management Fund (1005) \$ 45,954.50 Houston Emergency Center Fund (2205) \$ 30,000.00 Health Special Revenue Fund (2002) \$ 16,578.00 ARRA Reimbursement Fund (5300) \$ 25,000.00 Federal Local-State-Pass Through Fund (500) \$ 700.00 Cable Television Fund (2401)	30) approve vari	ous awards,	Finance Budg	et below, in an

The City Purchasing Agent recommends that City Council approve various awards, as shown below, in an amount not to exceed \$2,754,195.31 for copy paper and miscellaneous paper products for various departments. It is further requested that authorization be given to make purchases, as needed, for a 60-month period. These awards consist of various sized recycled, virgin bond, and colored paper and other various paper products to be used by various departments citywide to process their daily activities.

This project was advertised in accordance with the requirements of the State of Texas bid laws. Twenty-five prospective bidders downloaded the solicitation document from SPD's e-bidding website, and five bids were received as detailed below.

<u>Unisource Worldwide, Inc.</u>: Award on its sole bid for Group III, Item No. 4, recycled copy paper, and Group IV, Item No. 38, color paper; and on its low bid for Group I, Item Nos. 1 and 4, letter size recycled and virgin copy paper; Group II, Item Nos. 1 thru 3, 5 and 6, virgin white copy paper; Group III, Item Nos. 1 thru 3, and 5, recycled copy paper; Group IV Item No. 27, color paper; and Group VI, Item Nos. 4, 5, and 9 thru 12, miscellaneous paper products, in an amount not to exceed \$1,947,774.63.

	REQUIRED AUTHORIZATION	N	DT
Finance Department:	Other Authorization:	Other Authorization:	

Date: 5/10/2012	Subject: Formal Bids Received for Cop Paper Products for Various Departmen		Originator's Initials	Page 2 of 2
	S44-S22834		JT	
COMPANY		<u>AMOUNT</u>		
1. Office Effects		\$1,849,210.00 (Partia	I Bid/Higher Unit Price))
2. Unisource Worldwide, Inc.		\$1,947,774.63	,	
3. Olmsted-Kirk Paper Co.		\$2,121,939.22		

Olmsted-Kirk Paper Co.: Award on its on its sole bid for Group II, Item No. 8, virgin white copy paper; and on its low bid for Group II, Item Nos. 4, 7, and 10 thru 13, virgin white paper; Group IV, Item Nos. 1 thru 13, 15 thru 26, 28, 29, 31, 32, 35, 36 and 39; Group V, Item Nos. 1 thru 4, card stock and cover stock; and Group VI, Item Nos. 2 and 3, miscellaneous paper products, in an amount not to exceed \$460,763.86.

\$2,223,243.63

\$2,790,330.03

	COMPANY	<u>AMOUNT</u>	
1.	Office Effects	\$381,443.95	(Partial Bid/Higher Unit Price)
2.	Olmsted-Kirk Paper Co.	\$460,763.86	,
3.	Unisource Worldwide, Inc.	\$484,543.24	
4.	OfficeMax, Incorporated	\$491,797.40	
5.	Rita's Tape Media LLC, CompuPro Global	\$513,504.49	

OfficeMax, Incorporated: Award on its sole bid for Group II, Item No. 9, virgin copy paper; and on its low bid for Group I, Item No. 2, letter size recycled and virgin copy paper; Group II, Item No. 14, virgin white paper; and Group IV, Item Nos. 14, 30, 33, 34, and 37, color paper, in an amount not to exceed \$345,656.82.

	COMPANY	AMOUNT
1.	OfficeMax, Incorporated	\$345,656.82
2.	Office Effects	\$351,451.20
3.	Unisource Worldwide, Inc.	\$378,412.20
4.	Rita's Tape Media LLC, CompuPro Global	\$404,828.10
5.	Olmsted-Kirk Paper Co.	\$429,188.30

4. Rita's Tape Media LLC. CompuPro Global

5. OfficeMax, Incorporated

Group I, Item No. 3 will be re-bid under a new solicitation. Group VI, Item Nos. 6 thru 8 are not being awarded as the Departments will purchase these commodities via another supply award. Group VI, Item No. 1 is not being award, as this item is not required by the user departments.

<u>M/WBE Subcontracting</u>: This bid was issued with a 4% goal for M/WBE participation. OfficeMax, Incorporated voluntarily agreed to subcontract 11% of the M/WBE participation goal.

Unisource Worldwide, Inc. has designated the below-named company as its certified M/WBE subcontractor.

Windmill Transportation
Services, Inc.

TYPE OF WORK
Delivery

\$77,910.99

Olmsted-Kirk Paper Co. has designated the below-named company as its certified M/WBE subcontractor.

NAME
Reliant BusinessTYPE OF WORK
DeliveryDOLLAR AMOUNT
\$18,430.55

Products, Inc.

OfficeMax, Incorporated has designated the below-named company as its certified M/WBE subcontractor.

NAMETYPE OF WORK
Today's BusinessDOLLAR AMOUNT
\$38,022.25PERCENTAGESolutions, LLCCustomer Service

Date: 5/10/2012	Subject: Formal Bids Received for Copy Paper and Miscellaneous Paper Products for Various Departments	Originator's Initials	Page 3 of 3
	S44-S22834	JT	

Hire Houston First

This procurement is exempt from the City's Hire Houston First Ordinance. Bids were solicited prior to the passing of the ordinance by City Council in September 2011.

Buyer: Irina Chong

Estimated Spending Authority

DEPARTMENT	FY12	OUT YEARS	AMOUNT
Public Works & Engineering	\$ 14,731.04	\$ 427,200.26	\$ 441,931.30
Police	\$ 14,523.76	\$ 421,188.99	\$ 435,712.75
Fire	\$ 10,566.20	\$ 306,420.05	\$ 316,986.25
Health & Human Services	\$ 16,545.19	\$ 116,794.12	\$ 133,339.31
Houston Airport System	\$ 8,940.00	\$ 259,275.15	\$ 268,215.15
Municipal Courts	\$ 8,698.34	\$ 252,251.66	\$ 260,950.00
Library	\$ 6,513.14	\$ 188,881.11	\$ 195,394.25
Administration & Regulatory Affairs	\$ 3,990.06	\$ 115,711.74	\$ 119,701.80
Fleet Management	\$ 2,771.70	\$ 80,379.30	\$ 83,151.00
Housing & Community Development	\$ 2,665.00	\$ 77,285.00	\$ 79,950.00
General Services	\$ 2,256.78	\$ 65,446.72	\$ 67,703.50
Controller's Office	\$ 1,546.40	\$ 44,845.30	\$ 46,391.70
Houston Emergency Center	\$ 1,531.82	\$ 44,422.68	\$ 45,954.50
Solid Waste Management	\$ 1,426.74	\$ 41,375.66	\$ 42,802.40
Finance	\$ 1,419.08	\$ 41,153.32	\$ 42,572.40
Legal	\$ 7,902.60	\$ 31,610.40	\$ 39,513.00
Mayor's Office of Business Opportunity	\$ 1,235.34	\$ 35,824.66	\$ 37,060.00
Human Resources	\$ 5,184.94	\$ 20,739.76	\$ 25,924.70
Mayor's Office	\$ 391.84	\$ 11,363.56	\$ 11,755.40
Neighborhoods	\$ 468.56	\$ 13,588.44	\$ 14,057.00
Planning & Development	\$ 711.94	\$ 20,646.46	\$ 21,358.40
Information Technology	\$ 2,403.94	\$ 9,615.76	\$ 12,019.70
Council	\$ 182.36	\$ 5,288.24	\$ 5,470.60
City Secretary	\$ 209.34	\$ 6,070.86	\$ 6,280.20
TOTAL	\$116,816.11	\$2,637,379.20	\$2,754,195.31

UBJECT: Approval of a resolution designating two Landmyith Chapter 33, Code of Ordinances ROM (Department or other point of origin): lanning and Development		Category #	Page	Agenda
rith Chapter 33, Code of Ordinances ROM (Department or other point of origin):		"	1 of 1	Item
				# 2
lanning and Development	1 -	gination Date		ida Date
	May	7, 2012	MA	AY 3 0 201
IRECTOR'S SIGNATURE:	i i	ncil District a	ffected:	
Mailen h. Sapier	D, G	i e		
or additional information contact: Courtney	•	and identific	-	ior
Phone: (713) 837-	.7894 auth	orizing Counc	cil action:	
ECOMMENDATION: (Summary)		.,,,,,,,,,,,,,,,,,,,,,,,,,,,,,,,,,,,,,,		
pproval of a resolution designating two Landma	arks			
mount and Source of Funding: N/A			Finance B	Budget:
PECIFIC EXPLANATION:				
property owner may initiate an application	for the designation	of a Landmark	k These o	nnlications
LANDMARK NAME/ADDRESS:	INITIATED	Council District:		НАНС
	By:		4	EARING:
R. Kingsley and Alma McHenry House	Owner	G	4-	EARING: -19-2012
R. Kingsley and Alma McHenry House 3660 Chevy Chase Drive Duke / Shapiro House		G D		
R. Kingsley and Alma McHenry House 3660 Chevy Chase Drive Duke / Shapiro House 3441 N. Parkwood Drive G: kc	Owner			-19-2012
R. Kingsley and Alma McHenry House 3660 Chevy Chase Drive Duke / Shapiro House 3441 N. Parkwood Drive	Owner			-19-2012
R. Kingsley and Alma McHenry House 3660 Chevy Chase Drive Duke / Shapiro House 3441 N. Parkwood Drive G: kc tachments: Applications and Staff Reports Minnette Boesel, Mayor's Assistant for Cult	Owner			-19-2012
R. Kingsley and Alma McHenry House 3660 Chevy Chase Drive Duke / Shapiro House 3441 N. Parkwood Drive G: kc tachments: Applications and Staff Reports Minnette Boesel, Mayor's Assistant for Cult David M. Feldman, City Attorney	Owner Owner			-19-2012
R. Kingsley and Alma McHenry House 3660 Chevy Chase Drive Duke / Shapiro House 3441 N. Parkwood Drive G: kc tachments: Applications and Staff Reports Minnette Boesel, Mayor's Assistant for Cult	Owner Owner			-19-2012
	INITIATED	Council	н	

Other Authorization:

F&A 011.A REV. 3/94 7530-0100403-00

Finance Director:

Other Authorization:

Archaeological & Historical Commission

Planning and Development Department

LANDMARK DESIGNATION REPORT

LANDMARK NAME: R. Kingsley and Alma McHenry House

OWNER: Meggan and James Walsh

APPLICANT: Courtney Tardy, for Preservation River Oaks

Location: 3660 Chevy Chase Drive – River Oaks

AGENDA ITEM: IIa. HPO FILE No.: 12L262

DATE ACCEPTED: March 6, 2012

HAHC HEARING DATE: April 19, 2012

SITE INFORMATION

Lot 17, Block 76, River Oaks Section 9, Houston, Harris Co., Texas. The site contains a two story brick veneered residence.

TYPE OF APPROVAL REQUESTED: Landmark Designation

HISTORY AND SIGNIFICANCE SUMMARY

The house at 3660 Chevy Chase Drive was designed by well-known Houston architect Robert C. Smallwood, who was known for his residential works in Riverside Terrace as well as the Usonian inspired public health clinic in Houston's East End. The home at 3660 Chevy Chase Drive was built in 1940 for Dr. R. Kingsley and wife Alma McHenry. Dr. McHenry was a prominent radiologist, a Fellow of the American College of Radiology and a member of the American Radium Society, which, according to the organization that is still in existence, is the "oldest society devoted to the study and treatment of cancer." During World War 1, McHenry served as a Major in the U.S. Army Medical Corps where he fulfilled the requirements for his medical internship during the height of American involvement in the War and during the Spanish Influenza epidemic of 1918, which is considered one of the worst natural disasters on record. After his honorable discharge in 1919 McHenry moved to Houston where he practiced Radiology for the next 25 years. Beginning in 1928, he became one of the earliest physicians in Houston to specialize in X-ray diagnosis and treatment. Dr. McHenry lived in the home at 3660 Chevy Chase until his death in 1949. His wife Mrs. Alma McHenry continued to live in the home with her second husband Edward Putnam until 1981. Alma McHenry had been a school teacher and elementary school Principal before her marriage to McHenry. She later became active in the Blue Bird Circle, St. Luke's Methodist Church and the Daughters of the American Revolution

The R. Kingsley and Alma McHenry House is significant both for its historic association with Dr. Kingsley and the home's architect Robert Smallwood, and meets Criteria 1, 3, 4, and 6 for Landmark designation.

HISTORY AND SIGNIFICANCE

The Houston Chronicle and the Houston Post both first described the plans for the new home on August 11, 1940. From the Houston Chronicle:

"Construction started last week on a two-story Southern Colonial home at 3660 Chevy Chase Drive for Dr. R.K. McHenry. The house will be 32 by 68 feet and of brick veneer.

The first floor will have a paneled library and screened porch in addition to the living room, dining room, kitchen and breakfast room. The second floor will contain four bedrooms and three baths. A game room will be a feature of the third floor.

Building plans include a three-car garage and servant quarters.

Robert C. Smallwood is the architect; J.O. Jones the contractor."

Archaeological & Historical Commission

Planning and Development Department

Once the McHenrys moved in, the River Oaks Magazine reported in November 1941:

"Dr. and Mrs. R.K. McHenry have built a beautiful Southern Colonial home at 3660 Chevy Chase Drive. The very dark green shutters against white painted brick reflect the deep shadows of the pines and oaks among which it is set. Dr. and Mrs. McHenry have two boys, Kingsley, Jr., age 14, who is a student at Lamar, and John, age 10, who attends Montrose School. Dr. McHenry is an X-ray specialist."

R. Kingsley and Alma Irvin McHenry

Dr. McHenry was a prominent radiologist, a Fellow of the American College of Radiology and a member of the American Radium Society, which, according to the organization that is still in existence, is the "oldest society devoted to the study and treatment of cancer." During World War 1, McHenry served as a Major in the U.S. Army Medical Corps where he fulfilled the requirements for his medical internship during the height of American involvement in the War and during the Spanish Influenza epidemic of 1918, which is considered one of the worst natural disasters on record. After his honorable discharge in 1919 McHenry moved to Houston where he practiced Radiology for the next 25 years. Beginning in 1928, he became one of the earliest physicians in Houston to specialize in X-ray diagnosis and treatment. Dr. McHenry lived in the home at 3660 Chevy Chase until his death in 1949.

Alma Irvin McHenry remained in the house after her husband's death and raised her family. She was born on May 16, 1896 in Temple, Texas. She graduated from the Daniel Barker School in Brownsville with her teaching certification. Before her marriage, she taught school and was the principal of Lanier Elementary in Temple. She married Kingsley McHenry in 1922. After his death, she married Edward Lee Putnam in 1966, and they remained in the house until 1981. She was active in the Blue Bird Circle, St. Luke's Methodist Church and the Daughters of the American Revolution. She died January 18, 1990.

Robert C. Smallwood

Robert Clarke Smallwood was a well-known Houston architect who designed mainly residential projects. He was born in Houston on October 11, 1894, the son and grandson of Houston-based printers. He grew up in Houston's Third Ward at 2009 Jefferson Street. Buildings in Houston that can be attributed to Smallwood include: 3028 S. MacGregor Way and 2626 S. Calumet Drive in Riverside Terrace, and the Trinity Lutheran School Building in the Heights area. One of his more notable civic buildings was the Canal Street Health Center(1952) formerly located at 7728 Canal Street in Houston's East End. The Canal Health Clinic was an impressive mid century design collaboration with noted Houston Mid Century architects Fred MacKie and Karl Kamrath. In addition, Smallwood took the lead in designing the Ross Sterling Mansion on Bay Ridge Drive when he was the residential designer for Alfred C. Finn. Smallwood worked for Finn from 1923-28. In 1940, when this house was designed, Smallwood kept an office in the Studio Building at 3940 Main Street, where other well-known architects like Joseph Northrop, Bailey Swenson, and Harry Payne kept their offices. He was a member of the AIA. Robert Smallwood died on April 28, 1961.

ARCHITECTURAL DESCRIPTION AND RESTORATION HISTORY

The McHenry House is designed in a Southern Colonial style, featuring a central entrance with full height portico and columns. The 5,887 square foot house is sited facing South in the center of a 15,210 square foot lot. The front facade consists of a large main bay with a smaller addition to the west, all faced with painted brick.

The main bay of the house is situated under a side gabled roof. The first floor front façade features a centered entrance with a wood and glass paneled door with sidelights. The doorway is surrounded by decorative wood

Archaeological & Historical Commission

Planning and Development Department

molding with pilasters and an open pediment. One small, leaded, rectangular glass window is located to both sides of the doorway. The entry is flanked by 8-over-8 wood sash windows, with working shutters, to either side. On the second floor front façade, a 6-over-6 wood sash window with working shutters is located above the front entrance. An 8-over-8 wood sash window with working shutters is located above each 8-over-8 window on the first story façade. The second floor windows are located directly under a wooden pediment that runs around the building.

The front portico extends with a shed roof over the central entrance way. Four thin, square columns with simple Doric capitals support the portico. Pilasters are placed on the front façade of the house to mirror the corner columns of the portico. A large lantern hangs down over the entrance. The roof is punctuated by three dormer windows. Small in size, the dormers feature 6-over-6 wood sash windows and are trimmed with wood. Front gabled roofs top the dormer windows.

The west addition is recessed from the main bay. On the first floor façade, there is a tri-part window, with a 6-9-6 configuration. A door is located to the east of the window. A shed roof with very thin, wood, square columns extends out from the addition here, creating a small portico. On the second floor façade, there is an 8-over-8 wood sash window with working shutters situated under a front gabled wall dormer. A tall brick chimney is situated on the east façade of the house. The house has been recently restored and renovated, and is in excellent condition. The current residents have owned the house since 2010.

BIBLIOGRAPHY

City Directories 1919-1941

Fox, Stephen, *Houston Architectural Guide*, American Institute of Architects/Houston Chapter and Herring Press, 1990.

Fox, Stephen, "Finn, Alfred Charles," Handbook of Texas Online

(http://www.tshaonline.org/handbook/online/articles/ffi32), accessed February 23, 2012. Published by the Texas State Historical Association.

Houston Chronicle, August 11, 1940.

Journal of the American Medical Association, Vol. 70, January-June 1918. Edited by George H. Simmons, M.D., LLD, American Medical Association, Chicago, 1918.

River Oaks Magazine, November 1941.

Various ancestry.com sources.

The information and sources provided by the applicant for this application have been reviewed, verified, edited and supplemented with additional research and sources by Thomas McWhorter, Historic Preservation Officer, City of Houston.

Archaeological & Historical Commission

Planning and Development Department

APPROVAL CRITERIA FOR LANDMARK DESIGNATION

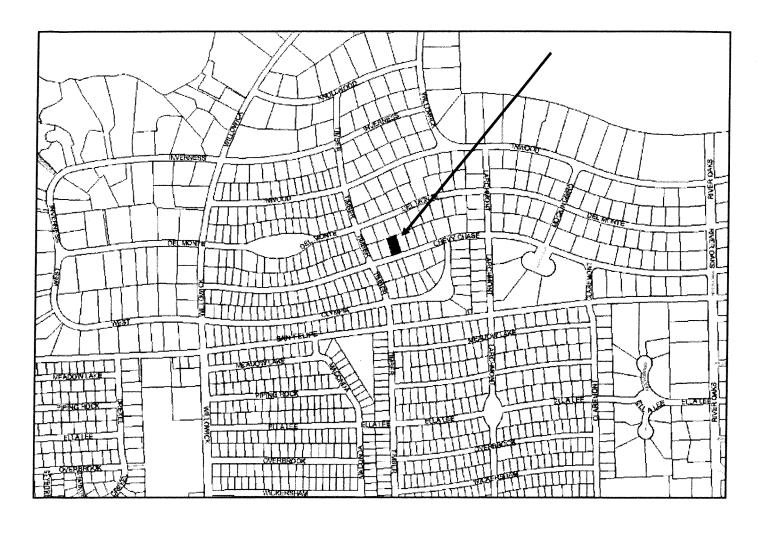
Sec. 33-224. Criteria for designation

` /		HC, in making recommendations with respect to designation, and the city council, in making a shall consider one or more of the following criteria, as appropriate for the type of designation:
S	NA	S - satisfies D - does not satisfy NA - not applicable
\boxtimes	[] (1)	Whether the building, structure, object, site or area possesses character, interest or value as a visible reminder of the development, heritage, and cultural and ethnic diversity of the city, state, or nation;
	⊠ (2) Whether the building, structure, object, site or area is the location of a significant local, state or national event;
\boxtimes	☐ (3)	Whether the building, structure, object, site or area is identified with a person who, or group or event that, contributed significantly to the cultural or historical development of the city, state, or nation;
\boxtimes	<u> </u>) Whether the building or structure or the buildings or structures within the area exemplify a particular architectural style or building type important to the city;
	⊠ (5	Whether the building or structure or the buildings or structures within the area are the best remaining examples of an architectural style or building type in a neighborhood;
\boxtimes	☐ (6)	Whether the building, structure, object or site or the buildings, structures, objects or sites within the area are identified as the work of a person or group whose work has influenced the heritage of the city, state, or nation;
	(7)	Whether specific evidence exists that unique archaeological resources are present;
	(8)	Whether the building, structure, object or site has value as a significant element of community sentiment or public pride.
AND		public pride.
	(9)	If less than 50 years old, or proposed historic district containing a majority of buildings, structures, or objects that are less than 50 years old, whether the building, structure, object, site, or area is of extraordinary importance to the city, state or nation for reasons not based on age (Sec. 33-224(b).


STAFF RECOMMENDATION

Staff recommends that the Houston Archaeological and Historical Commission recommend to City Council the Landmark Designation of the R. Kingsley and Alma McHenry House at 3660 Chevy Chase Drive.

SITE LOCATION MAP



CURRENT PHOTOGRAPH



Archaeological & Historical Commission

Planning and Development Department

LANDMARK DESIGNATION REPORT

LANDMARK NAME: Duke-Shapiro House

OWNER: Jonathan C. Clark

APPLICANT: Courtney Tardy, for Preservation Houston **LOCATION:** 3441 N. Parkwood Drive – Riverside Terrace

AGENDA ITEM: IIb. HPO FILE No.: 12L261

DATE ACCEPTED: January 2, 2012 HAHC HEARING DATE: April 19, 2012

SITE INFORMATION: Lot 20, Block 54 in Riverside Terrace Section 10 in Houston, Harris County,

Texas. The site contains a historic, 2-story brick home and detached garage.

TYPE OF APPROVAL REQUESTED: Landmark Designation

HISTORY AND SIGNIFICANCE SUMMARY

The Duke-Shapiro House was built in 1939-1940 and was designed by Dixon and Ellis as a speculative home. The two-story, asymmetrical French Eclectic style house is located in the Riverside Terrace neighborhood directly across from Parkwood Park. The house was first occupied by R. Spencer Duke, a local optometrist and was later occupied by Benji and Sara Shapiro. Mr. Shapiro was involved in many successful business ventures over his lifetime.

First platted in 1924, the affluent neighborhood of Riverside Terrace in southeast Houston became known as the 'Jewish River Oaks' from the 1930s through the 1950s. Architects who designed houses in the neighborhood included John Chase, John Staub, Birdsall P. Briscoe, Bolton & Barnstone, Joseph Finger, Bailey A. Swenson, and MacKie and Kamrath. Beginning in the 1950s, the neighborhood transitioned to primarily African-American families. The 1985 documentary "This Is Our Home, It Is Not For Sale" by Jon Schwartz gives a 60-year overview of the community and its struggle to integrate. Today, the neighborhood contains numerous examples of outstanding architecture from the late Art Deco and mid-century modern eras, interspersed with small motels and apartments.

The Duke-Shapiro House meets Criteria 1, 4, and 6 for Landmark designation.

HISTORY AND SIGNIFICANCE

Robert Spencer Duke

R. Spencer Duke moved to Austin, Texas from Mississippi at the age of four with his parents. His father was a Methodist minister. He was a graduate of the University of Illinois, and from 1932-1946 was the owner of Capitol Optical Company. At the time of his death in 1949, he was the owner of Duke Optometric Clinic at 1926 West Gray, just east of the River Oaks Community Center. He was a member of Omicron Delta and Riverside Memorial Methodist Church. He was married to Vida Lee Duke and had three daughters: Janice, Dolores and Peggy Ann. He lived in 3441 N. Parkwood from 1940-1944. R. Spencer Duke died in 1949 at the young age of 46.

Marcus Cunningham

Marcus and Bernice Cunningham lived in the home briefly in 1945. Marcus was the President of the Houston Slush Pump Company. They moved on to 2321 Swift Blvd., near Rice University.

Archaeological & Historical Commission

Planning and Development Department

Isadore Benjamin "Benji" Shapiro

In 1946, Isadore Benjamin "Benji" Shapiro and wife Sara moved into 3441 N. Parkwood. Shapiro was born January 2, 1898 in Carmel, New Jersey and died at the age of 64 in 1962. In his lifetime, he pursued several successful careers. A veteran of World War I and a graduate of the University of Colorado, he came to Houston to work as a chemical engineer for the sugar refining industry. At some point, he left that job to start a career in winemaking, as the owner of Select Wine Company. In 1954, he retired from that business to open a bail bonding company, Western Bonding Co. He also owned significant real estate in Houston, including the Western Union Building at Franklin and Main. At the time of his death he was attending law school with the intention to enter the law. He was a Shriner and a Mason, and a member of Beth Yeshuron Congregation. Benji was married to Sara Shapiro and they had two sons, Dr. Edward M. Shapiro and Robert M. Shapiro. Isadore Benjamin "Benji" Shapiro lived in the Parkwood house at the time of his death.

Dixon and Ellis

Dixon and Ellis worked in partnership throughout the 1930s, building speculative homes. Sam Houston Dixon, Jr., the son of a prominent author, was a draftsman and architect who worked with Birdsall Briscoe from 1922-1926 as Briscoe & Dixon. The firm designed the Stude House in Shadyside and the William L. Clayton Summer Houston in River Oaks, both City of Houston Landmarks. In addition, 1311 South Boulevard, 1323 South Boulevard, 1405 South Boulevard, and 1506 South Boulevard, all in the Broadacres Historic District, were designed by Briscoe & Dixon. They also designed Jefferson Davis High School and Hogg Middle School in 1926. Over the years, Dixon collaborated with many well-known Houston architects, including Maurice Sullivan and Alfred Bossom.

Athna Bryan Ellis was born in 1897 in Polk County, Texas, where his father was a sawmill engineer. Later, his father worked for the railroad as an engineer and a fireman in Palestine, Anderson County, Texas. Ellis' education at the Rice Institute was interrupted by World War I. He entered the Navy and trained at the Naval Radio School. He was discharged in 1919 and returned to Rice for his studies; he also ran an amateur radio station at the campus and was President of the Architectural Society. He graduated with a Bachelor of Arts in 1923. He died young, at the age of 42, in 1939.

Despite their truncated partnership due to Ellis' early death, we know that Dixon and Ellis also designed homes in the Southgate neighborhood near Rice University, including 2102 Addison.

Riverside Terrace

The first section of Riverside Terrace was platted in 1924. Development of the area was started by Henry Frederick MacGregor, who came to Houston in 1883 and began investing in real estate. By 1900, MacGregor was instrumental in extending Houston's residential area southward by building several subdivisions in the South Main area.

During the first two decades of the 20th century, "street-car suburbs," flourished in Houston and residential developments spurred extension of streetcar lines. But by the mid-1920s, the growing popularity of the automobile led to new "automobile suburbs" in Houston. Several of these were laid out on either side of Brays Bayou in the vicinity of Hermann Park. One such suburbs is Riverside Terrace.

When Riverside Terrace opened, early sales brochures stressed the premier location of this subdivision as being near the South Main cultural, medical, educational, and social facilities. The first section of the project – an area bounded by Almeda, Blodgett, Live Oak, and Oakdale – was financed by the Guardian

Archaeological & Historical Commission

Planning and Development Department

Trust Company. The developer, using the same sales rhetoric as the River Oaks Corporation, noted that there would be "rigid building restrictions...so that each purchaser is assured beforehand of the exact character of the improvements with which he will be surrounded." The successful venture attracted other developers, and the suburbs of Washington Terrace and Riverside were platted. Today, the entire area is known as Riverside Terrace.

The area was once home to a large number of Jewish families such as the Weingartens, the Fingers, the Sakowitz, and the Battlesteins, who were excluded from River Oaks. From the 1930s until the post-war era, the neighborhood became known as the 'Jewish River Oaks'.

The demographics began to change drastically in the 1950s when the first African-American family moved into the neighborhood. In 1952, a wealthy African-American cattleman named Jack Caesar moved his family into the neighborhood. He stayed despite a bomb being detonated on his front porch. In the middle 1950s, the white and Jewish families began moving out to the suburbs. In the early 1960s, white residents who saw potential for an integrated neighborhood tried to stabilize it by posting signs that read: "This Is Our Home, It Is Not For Sale," which is also the title of a 1985 documentary by Jon Schwartz that gives a 60-year overview of the community and its struggle to integrate. Eventually all but a few whites and Jews succumbed to pressures by their neighbors' departure and left Riverside Terrace entirely.

It wasn't long before Riverside Terrace was once again home to prominent, wealthy families – this time African-American. College professors, doctors, lawyers and politicians moved into the large homes and mansions.

Architects who designed some of the first homes in the neighborhood included John Chase, John Staub, Birdsall Briscoe, Bolton & Barnstone, and Joseph Finger. Several distinctive modern houses were designed by the office of Bailey A. Swenson. The architectural firm of MacKie and Kamrath also produced structures of modern design. One home, published in Architectural Record in 1942, was described as having excited neighborhood controversy for being so modern. Today, the neighborhood contains numerous examples of outstanding architecture from the late Art Deco and mid-century modern eras, interspersed with small motels and apartments.

Home construction and commercial development have recently revived, especially on the southern edge of the area. The homes in Riverside Terrace are as diverse as the characters that shaped its history. Houses range from 2,000 to 6,000 square feet. Lots can be as large as two acres. Prices range from \$30,000 to \$1 million. While many changes have occurred over the years, Riverside Terrace continues to be home to many Houstonians who enjoy being a short distance from downtown, the Museum District, and the Medical Center.

Archaeological & Historical Commission

Planning and Development Department

ARCHITECTURAL DESCRIPTION AND RESTORATION HISTORY

The 3,146 square foot Duke-Shapiro House is sited in the center of a 16,114 square foot lot. The house faces south, and located behind it is a detached garage at the northwest corner of the property, accessed by a driveway located along the west property edge. The front of the house faces Parkwood Park located directly across N. Parkwood Drive.

The house is faced in brick, which has been painted, and is designed in an asymmetrical French Eclectic style. The house has two stories and is three bays wide. A main bay on the west side of the house is dominant and contains the entrance, while a middle bay projects a few feet forward from the front of the house, and the east bay sets back to align with the west bay.

The west bay of the house contains a bay window with a metal roof on the first floor façade. The bay windows' central window features a 6-over-6 configuration, while the side windows feature a 4-over-4 configuration. The bay window is followed by two 6-over-6 windows; these windows are capped by brick lintels with keystones. All of the original windows in the house have been replaced with new double-paned aluminum windows that exactly match the dimensions and the pane configuration of the original windows. A metal roofed portico projects over the entrance and is supported by two thin wood columns. These columns are a later addition of the current owner. The original portico supports were of a metal design. However, this is a minor alteration and does not significantly change the character of the house. The entry door is wood paneled with a wooden surround with sidelights of 4 vertically placed panes of glass each.

The second story façade of the west bay contains five 6-over-6 windows with a projecting band of brick that runs beneath them to visually break up the space between the first and second stories of the house. A thin band of painted wood runs underneath the entire roofline.

The middle bay of the house features a three-part window of 4-over-4, 8-over-8 and 4-over 4 placements topped with a brick lintel and keystone on the first floor facade. On the second story façade are two 6-over-6 windows with the same projecting band of brick as is on the west and east bays.

The east bay features a three-part window of 4-over-4, 6-over-6 and 4-over 4 placements topped with a brick lintel and keystone on the first floor facade. On the second story façade is another three-part window of 4-over-4, 6-over-6 and 4-over 4 placements with the same projecting band of brick as is on the west and middle bays.

The house has a high hipped roof over the main portion of the structure with a projecting hipped roof over the middle bay of the house. There are two dormer windows in the attic story of the west bay at the front of the house; these are also topped with hipped roofs. The west and east facades of the house also feature a single dormer window each, topped with hipped roofs. The windows in the dormers are a 6-over-6 with wood surrounds. A brick chimney is placed between the middle and east bays of the house.

Archaeological & Historical Commission

Planning and Development Department

BIBLIOGRAPHY

"Benjamin Shapiro," Obituary in Houston Chronicle, April 19, 1962.

"Birdsall P. Briscoe," Texas Historical Atlas.

City of Houston City Directories.

Fox, Stephen, *Houston Architectural Guide*, Second Edition, American Institute of Architects/Houston Chapter and Herring Press, Houston, 1990.

Handbook of Texas Online.

Houston Block Books, 1942-46

McAlester, Virginia and Lee, Field Guide to American Houses, Alfred A. Knopf, New York, 1984.

"Robert Duke," Obituary in Houston Chronicle, between April 28, 1949 and April 30, 1949

Sanborn Fire Insurance map for Houston, 1924-51, Volume 9, Sheet 955.

Texas General Contractors Association Bulletin, various volumes, 1927-1936.

The information and sources provided by the applicant for this application have been reviewed, verified, edited and supplemented with additional research and sources by Delaney Harris-Finch, Planning and Development Department, City of Houston.

Archaeological & Historical Commission

Planning and Development Department

APPROVAL CRITERIA FOR LANDMARK DESIGNATION

Sec. 33-224. Criteria for designation

(a) The HAHC, in making recommendations with respect to designation, and the city council, in making a designation, shall consider one or more of the following criteria, as appropriate for the type of designation:

S	NA	S - satisfies D - does not satisfy NA - not applicable
\boxtimes	a	Thether the building, structure, object, site or area possesses character, interest or value as visible reminder of the development, heritage, and cultural and ethnic diversity of the ty, state, or nation;
		Whether the building, structure, object, site or area is the location of a significant local, ate or national event;
	gı	Whether the building, structure, object, site or area is identified with a person who, or oup or event that, contributed significantly to the cultural or historical development of e city, state, or nation;
\boxtimes	(4) V	Whether the building or structure or the buildings or structures within the area exemplify particular architectural style or building type important to the city;
	(5) V	Whether the building or structure or the buildings or structures within the area are the best maining examples of an architectural style or building type in a neighborhood;
\boxtimes	w	Whether the building, structure, object or site or the buildings, structures, objects or sites ithin the area are identified as the work of a person or group whose work has influenced e heritage of the city, state, or nation;
	Ø (7) V	Whether specific evidence exists that unique archaeological resources are present;
		Whether the building, structure, object or site has value as a significant element of ommunity sentiment or public pride.
AND		· ·
	st si	f less than 50 years old, or proposed historic district containing a majority of buildings, ructures, or objects that are less than 50 years old, whether the building, structure, object, te, or area is of extraordinary importance to the city, state or nation for reasons not based a age (Sec. 33-224(b).

STAFF RECOMMENDATION

Staff recommends that the Houston Archaeological and Historical Commission recommend to City Council the Landmark Designation of the Duke-Shapiro House at 3441 N Parkway Drive.

Planning and Development Department

Archaeological & Historical Commission

EXHIBIT A

DUKE-SHAPIRO HOUSE 3441 N PARKWOOD DRIVE

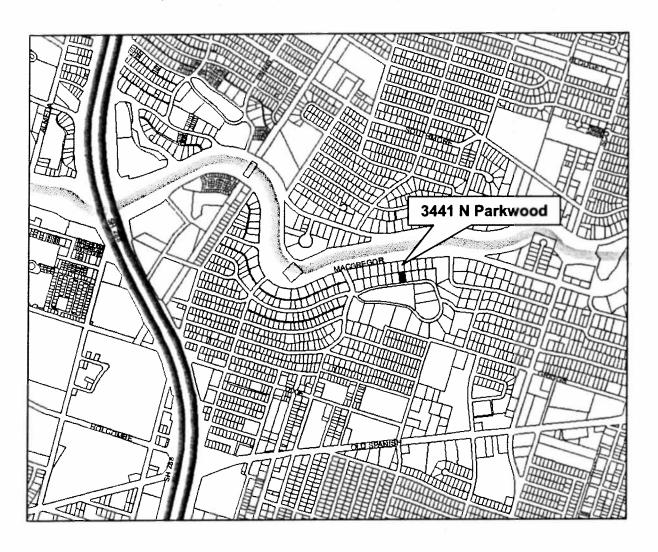


Planning and Development Department

Ехнівіт В SITE LOCATION MAP

DUKE-SHAPIRO HOUSE 3441 N PARKWOOD DRIVE NOT TO SCALE





TO: Mayor via City Secretary REQUEST FOR COUNCIL ACTION SUBJECT: Request for the abandonment of Brazos Street, from Page Agenda Item # McKinney Street to Lamar Avenue, and the designation of a 40-1_of_1 foot-wide utility corridor; all located in South Side Buffalo Bayou, John Austin Survey, A-1. Parcels IT12-001 and VY12-016 FROM (Department or other point of origin): **Origination Date** Agenda Date MAY 3 0 2012 Department of Public Works and Engineering **DIRECTOR'S SIGNATURE:** Council District affected: I Daniel W. Krueger, P.E., Direct Key Map: 493L For additional information contact: Date and identification of prior authorizing Council Action: Nancy P. Collins O Phone: (832) 395-3130 Senior Assistant Director-Real Estate RECOMMENDATION: (Summary) It is recommended City Council approve a ordinance authorizing the abandonment of Brazos Street, from McKinney Street to Lamar Avenue, and the designation of a 40-foot-wide utility corridor; all located in South Side Buffalo Bayou, John Austin Survey, A-1. Parcels IT12-001 and VY12-016 Amount and Source of Funding: Not Applicable **SPECIFIC EXPLANATION:** Dr. Rhea Brown Lawson, Director of the Library Department, requested the abandonment of Brazos Street, from McKinney Street to Lamar Avenue, within South Side Buffalo Bayou, out of the John Austin Survey, A-1. The Library Department currently uses the subject street right-of-way as part of the public plaza and walk-way between the Jesse H.

Dr. Rhea Brown Lawson, Director of the Library Department, requested the abandonment of Brazos Street, from McKinney Street to Lamar Avenue, within South Side Buffalo Bayou, out of the John Austin Survey, A-1. The Library Department currently uses the subject street right-of-way as part of the public plaza and walk-way between the Jesse H. Jones Building and the Julia Ideson Building. The subject street right-of-way is not open to vehicular traffic and was closed to traffic use during the early part of the twentieth century. The Library Department seeks to formally remove the public right-of-way. There are two City utility lines within the street right-of-way that will remain in place within an area designated as a utility corridor. The privately owned utility companies determined that there are no facilities within the subject street right-of-way and offered no objection to the abandonment.

After City Council approves the ordinance abandoning the street, the Real Estate Branch will adjust the City's property inventory records to reflect that the subject portion of Brazos Street has been abandoned as street right-of-way and incorporated into the Library Department's fee-owned land, subject to the designated utility corridor.

The Joint Referral Committee reviewed and approved this request, subject to the designation of a 40-foot-wide utility corridor. Therefore, it is recommended City Council approve an ordinance authorizing the abandonment of Brazos Street, from McKinney Street to Lamar Avenue, and the designation of a 40-foot-wide utility corridor; all located in South Side Buffalo Bayou, John Austin Survey, A-1.

DWK:NPC:tp

c: Jun Chang, P.E., D.WRE Marta Crinejo

David Feldman Marlene Gafrick

Terry A. Garrison

Daniel Menendez, P.E.

Jeffrey Weatherford, P.E., PTOE

z:\tp\it12-001.rc1.doc

CUIC #20TP9238

REQUIRED AUTHORIZATION

Finance Department: Other Authorization:

Dr. Rhea Brown Lawson

Director

Library Department

Other Authorization:

Mark L. Loethen, P.E., CFM, PTOE

Deputy Director

Planning and Development Services Division

8

I

	TO: Mayor via City Secretar		OR COUNCIL	ACTION		
	SUBJECT: Ordinance authovariable width sanitary sewereathe City of a 45-foot-wide stor Rosemoht Subdivision, out o Parcels SY11-101 and LY12-	asement, in exchange for the m sewer easement, both w f the Obedience Smith S	conveyance to	Page of	Agenda Item	# 27
	FROM (Department or other	point of origin):		Origination	Date	Agenda Date
	Department of Public Works ar		,			MAY 3 0 2012
2	DIRECTOR'S SIGNATURE Daniel W. Krueger, P.E., Direc	Tol Wh		Council Dist Key Map 493	rict affected: (
	Nancy P. Collins	Phone: (832) 395-3130		Council Action	on:	orior authorizing
	RECOMMENDATION: (Sun sale of a variable width sanitary conveyance to the City of a 45 Obedience Smith Survey, A-696	nmary) It is recommended sewer easement, in exchar 5-foot-wide storm sewer easement.	ige for a consid	prove an ordin	£200 00::	g the abandonment and
	Amount and Source of Funding: Not Applie		1112-003			
	SPECIFIC EXPLANATION: By Council Motion 2011-0671, changed from Waughsup, LLC, President). West Gray Resident West Gray Residential LP, has co in full.	(Joseph Martin, Managing ial LP plans to utilize the su	Member), to Wallington was designed to the Member), to Wallington	Vest Gray Residule of levelopment of	dential LP, (Kar f a multi-family	thy K. Binford, Vice residential property.
	Parcel SY11-101 5,392-square-foot (0.1238 acre) Valued at \$27.50 PSF	easement:	\$148,280.0	00		
	TOTAL ABANDONMENT				<u>\$148,28</u>	<u>0.00</u>
	In exchange West Gray Resident	ial LP, will pay:				
	Cash Plus convey to the City:		\$300.0	0 (minimum fe	ee)	
9	Parcel LY12-003 9,000-square-foot (0.2066 acre) e Valued at \$27.50 PSF	asement:	\$247,500.0	0		
7	FOTAL CASH AND CONVEY	'ANCES			<u>\$247,800</u>	<u> </u>
Z	:\bam\sy11-101.rca2.doc	REQUIRED A	UTHORIZAT	ION	CUIC #20BA	M25
F	inance Department O	ther Authorization:	Mark Depu	L. Loethen,	DE., CFM, PTC	

F&A 011.A Rev. 3/94 7530-0100403-00

2.8

Date:	Subject: Ordinance authorizing the abandonment and sale of a variable width sanitary sewer easement, in exchange for the conveyance to the City of a 45-foot-wide storm sewer easement, both within Block 4, Rosemont Subdivision, out of the Obedience Smith Survey, A-696. Parcels SY11-101 and LY12-003	Originator's Initials	Page of
-------	--	--------------------------	---------

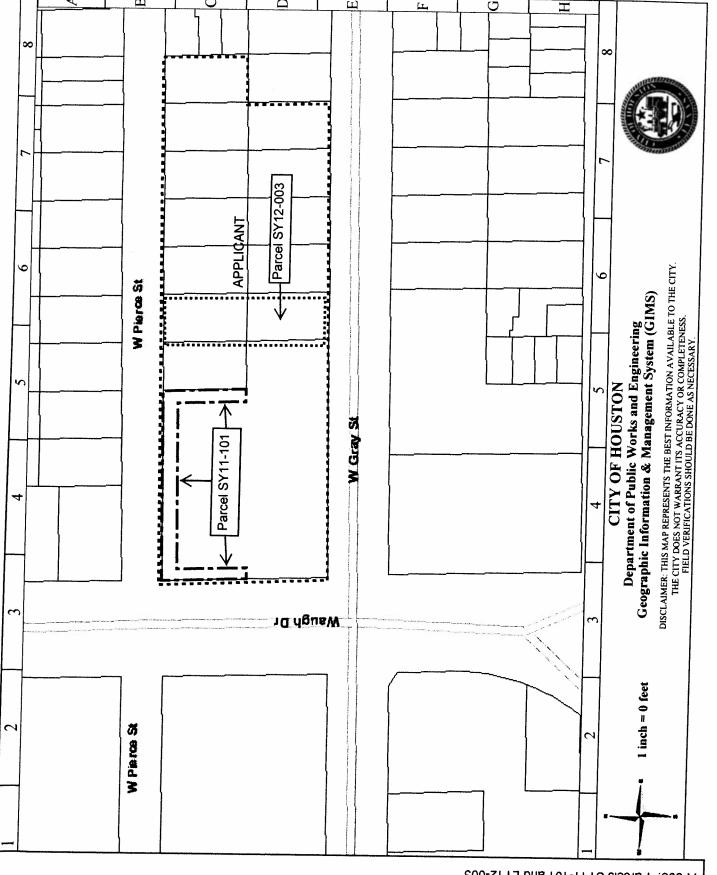
Inasmuch as the value of the \$300.00 minimum parcel fee required for the conveyance of a public land interest plus the storm sewer easement being conveyed to the City is greater than the value of the easement being abandoned and sold, it is recommended City Council approve an ordinance authorizing the abandonment and sale of a variable width sanitary sewer easement, in exchange for consideration of \$300.00 minimum fee plus the conveyance to the City of a 45-foot-wide storm sewer easement, both within Block 4, Rosemont Subdivision, out of the Obedience Smith Survey, A-696.

DWK:NPC:bam

c: Jun Chang, P.E., D.WRE Marta Crinejo Marlene Gafrick Daniel Menendez, P.E.

PARCEL MAP

SUBJECT: Abandonment and sale of a variable width sanitary sewer easement, in exchange for the conveyance to the City of a 45-foot-wide storm sewer easement, both within Block 4, Rosemont Subdivision, out of the Obedience Smith Survey, A-696. Parcels SY11-101 and LY12-003



TO: Mayor via City Secretary REQUEST FOR COUNCIL ACTION SUBJECT: Ordinance authorizing the abandonment and sale of a Page Agenda Item # portion of Briarway Court, located within the Ivy Oaks Subdivision, <u>1</u> of <u>1</u> out of the William White Survey, A-836. Parcel SY9-010 FROM (Department or other point of origin): **Origination Date** Agenda Date MAY 3 0 2012 Department of Public Works and Engineering DIRECTOR'S SIGNATURE: Council District affected: G Daniel W. Krueger, P.E., Directol Key Map 491R For additional information contact: Date and identification of prior authorizing Council Action: Nancy P. Collins Phone: (832) 395-3130 Senior Assistant Director-Real Estate C.M. 2008-0866 (11/19/2008) RECOMMENDATION: (Summary) It is recommended City Council approve an ordinance authorizing the abandonment and sale of a portion of Briarway Court, located within the Ivy Oaks Subdivision, out of the William White Survey, A-836. Parcel SY9-010 Amount and Source of Funding: Not Applicable **SPECIFIC EXPLANATION:** By Motion 2008-0866, City Council authorized the abandonment and sale of Briarway Court from East Briar Hollow Lane to its terminus and a 10-foot-wide prescriptive storm sewer easement, both located within the Ivy Oaks Subdivision, out of the William White Survey, A-836. Subsequent to the motion it was determined that a portion of Briarway Court is needed for access into the proposed development and must remain as public right-of-way. The abandonment of the prescriptive storm sewer easement, approved in the Motion, is not needed as it is located within the portion of Briarway Court to remain. EBH Development, LP (Ohad Yannay, Manager), the abutting property owner, has a contract to sell the entire tract to Mill Creek Residential Trust LLC (Jeb Cox, Vice President), which plans to develop a 300-unit apartment complex. EBH Development, LP has completed the transaction requirements, has accepted the City's offer, and has rendered payment in full. The City will sell to EBH Development, LP: Parcel SY9-010 14,221 square feet of street right-of-way \$426,630.00 Valued at \$30.00 per square foot TOTAL ABANDONMENT \$426,630.00 Therefore, it is recommended City Council approve an ordinance authorizing the abandonment and sale of a portion of Briarway Court, located within the Ivy Oaks Subdivision, out of the William White Survey, A-836. DWK:NPC:agd c: Jun Chang, P.E., D.WRE Daniel Menendez, P.E. Marta Crinejo Jeffrey Weatherford, P.E., PTOE Marlene Gafrick agd\sy9-010.rc2.doc CUIC# 20AGD008 REQUIRED AUTHORIZATION Finance Department: Other Authorization: Other Authorization: Mark L. Loethen, P.E., CFM, PTOE Deputy Director

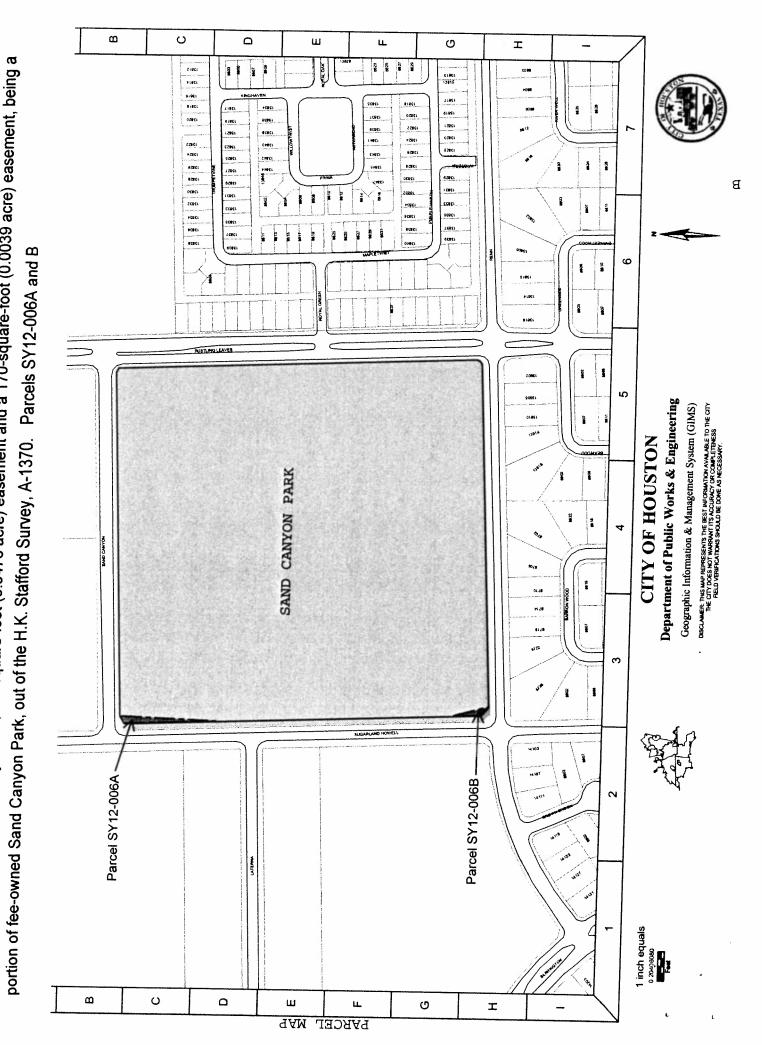
Planning and Development Services Division

Subdivision, out of the William White Survey, A-836. (EBH Development, LP) E Briar Hollow Ln San Felipe St EBH Development, LP SY9-010 Midlane Brias Oaks Ln

Abandonment and sale of a portion of Briarway Court, located within the Ivy Oaks

	TO: Mayor via City Secre	etary REQUEST FOR COL	JNCIL	ACTION	4	
7	SUBJECT: Ordinance aut	horizing the sale to Harris County of a	2.075-	Page	Agenda Item	#
	square-toot (0.0476 acre) e	asement and a 170-square-foot (0.003)	acre)	1 of 1	Agenua Hein	T
•	easement, being a portion of	of fee-owned Sand Canyon Park, out	of the			21
	H.K. Stafford Survey, A-1.	370. Parcels SY12-006A and B				dr.
^	FROM (Department or o	ther point of origin):		Origination	Date	Agenda Date
\mathcal{H}	Donortmont of Dublic West	la de la companya de				
74	Department of Public Worl					MAY 3 0 201
	DIRECTOR'S SIGNATE	JRE:		Council Dist	trict affected: E	тј/
		Who			Pall	W
ŀ	Daniel Krueger, P.E., Direc			Key Map 528	BP ()	
	For additional informatio	n contact:		Date and ide	ntification of n	rior authorizing
	hub	8)	1	Council Acti	on:	
-	Nancy P. Collins	Phone: (832) 395-3130				
L	Senior Assistant Director-R	eal Estate	-			
	RECOMMENDATION: ((Summary) It is recommended City	Counc	il approve an o	ordinance author	izing the gale to II-
	County of a 2,0/3-square-in	OUL (U.U4/D acre) easement and a 1/6	l_callar	e-toot (0 0020	0000) 0000000	heing a portion of for
L	owned Sand Canyon Park, o	out of the H.K. Stafford Survey, A-13	70. Pa	arcels SY12-0	06A and B	ochig a portion of it
	Amount and					
L	Source of Funding: Not Ap	pplicable				
	SPECIFIC EXPLANATION	ON:			L	
	Tina Williams, Director, Har	rris County Right-of-Way Division P	ublic I	nfrastructure F	enartment 1055	5 Northwest Engage
		at Sand Canyon Park Drive and Ho Because the subject tract of land has n				
	is not required that the ranks	and Necreation Department has no of	niectioi	n to the cole of	tho 2 075 america	- C 1 1 m A
;	foot portions of land to Harri	is County. The Joint Referral Comm	ittee re	viewed and an	proved this requare	-100t and 1/U-square
- 1						
	Section 2/2.001(b)(5) of the	Local Government Code, pertaining t	to the s	ale of real prop	erty interests to a	a governmental entity
		appraisal report with its purchase offereviewed the appraisal report and offered authorizing:				
(Council approve an ordinanc	e authorizing:	i anu n	nus ii accepiac	ole. I nerefore, it	is recommended City
,						
'	ine City sell to Harris Count	y Right-of-Way Division, Public Infr	astructi	ure Departmen	t:	
1	Parcel SY12-006A	•				
$ \hat{z} $	0.075-square-foot (0.0476 ac	re) street right-of-way easement:		¢.	(225 00	
1	alued at \$3.00 per square for	oot		D (6,225.00	
+	Parcel SY12-006B					
1	alued at \$3.75 per square fo) street right-of-way easement:		:	\$510.00	
	araca at \$5.75 per square to	ot .				
T	OTAL SALE			\$4	5,735.00	
	3.			<u>51</u>	#133.UV	
C:						
	Daniel Menendez, P.E. Jeffrey Weatherford, P.E.	PTOF				
~-		. PTOE				
Z:	\bam\sy12-006 rca2.doc				CUIC #20B	AM27
		REQUIRED AUTHO)RIZA	TION		
F 'i	inance Department	Other Authorization:	Othe	r Authorizati	on:	
			1 / h	1 , 8	\hat{O} .	
			14	1.1.	K. /_	
		JoTi.	/'	and (04	
		In Turner Diseases	Mark	L. Loethen. P	.E. , CFM, PTOI	E
		Joe Turner, Director	Depu	ty Director		
Qr A	011 A Pay 2/04	Parks and Recreation Department	Plann	ing and Devel	opment Services	Division

SUBJECT: Sale to Harris County of a 2,075-square-foot (0.0476 acre) easement and a 170-square-foot (0.0039 acre) easement, being a PARCEL MAP



	SUBJECT: Memorandum of Agreement between Southwest Air of Houston through the Houston Airport System for the developm federal facilities at William P. Hobby Airport to permit the conductoperations.	rlines Co. and the City	Category	Page 1 of 2	Agenda Item
	FROM (Department or other point of origin): Legal Department	Origination Date May 25, 2012		Agenda Date	
S	DIRECTOR'S SIGNATURE:	Council District affec	cted:	MAY 30	2012
L	For additional information contact: Phone: David M. Feldman (832) 393-6412	Date and identification action:	n of prior	authorizing	Council
	AMOUNT & SOURCE OF FUNDING:	Prior appropriations:			
	N/A	N/A			
F A	RECOMMENDATION: Enact an ordinance approving and authorizing irlines Co. and the City of Houston through the Houston Airport Sacilities at William P. Hobby Airport to permit the conduct of intermited in the conduct of the conduct o	ng a Memorandum of Ag system for the developme national operations.	reement be ent of gates	etween Sout and federal	hwest
	PECIFIC EXPLANATION:				
dev	The City of Houston (City) and Southwest Airlines Co. (Sout relopment of aircraft gates and support facilities at William P. Hobernational operations. The terms of the Agreement for the development of the development of the development for the de	hwest) have reached agre by Airport (Hobby) to pe nent of these improvemen	eement con ermit the con nts are outl	ncerning the onduct of lined as follows	ows:

- The City and Southwest agree the improvements will consist of i) five new international gates capable of handling narrow-body transport category aircraft (e.g., Boeing 737 series and Airbus 320 series); ii) a Federal Inspection Service facility (FIS), together with all necessary space and equipment required by the Department of Homeland Security, Customs and Border Protection; iii) associated ramp and extended hydrant fueling system improvements, apron work and drainage; iv) related security checkpoint enhancements; v) all associated enabling projects.
- The City will plan and deliver to Southwest a Project definition manual with spatial, performance, functional and technical requirements for the Project, and will approve the design for the improvements. Southwest will design and construct the improvements, following the Project definition manual at its own cost, as a "turnkey" project. From the Date of Beneficial Occupancy (DBO) forward, the City will operate and maintain the facilities built.
- Upon completion satisfactory to the City, Southwest will convey title to the improvements to the City, free and clear of any liens or encumbrances or any debt obligations of any type, with the exception of the hydrant fueling system extension which will remain the property of Southwest until or unless the entire system is purchased by the City. (The existing hydrant fueling system serving the central concourse was installed by and is owned by Southwest.)

	REQUIRED AUTHORIZATION	
Finance Department:	Other Authorization:	Other Authorization:
	Hoge	Mandia

Date May 25, 2012	Subject: Memorandum of Agreement between Southwest Airlines Co. and the City of Houston through the Houston Airport System for the development of gates and federal facilities at William P. Hobby Airport to permit the conduct of international operations.	Originator's Initials	Page 2 of 2

- Southwest's design and construction of the improvements will be subject to, and performed in compliance with, all applicable local, state and federal laws, regulations and requirements, including but not limited to those of the U.S Department of Homeland Security, U.S. Customs and Border Protection, Transportation Security Administration, Federal Aviation Administration, the Houston Airport System (HAS), as well as City ordinances and codes. Southwest will comply with City ordinances, policies and Executive Orders, including but not limited to MWBE good faith goal requirements, Hire Houston First, Pay or Play, Drug Free Workplace Policy, Civic Art Program and Prevailing Wages.
- Southwest will provide all capital and be responsible for all costs of the improvements. The City shall have no responsibility for funding the project and will not issue any debt in connection with the project.
- Southwest will have the right to use four of the five new international gates with preferential scheduling rights ahead of all other airlines so long as Southwest conducts at least an average of four operations per day on each gate. With regard to these four gates, the City may allow other international air carriers to use these gates at such time as a given gate is not required for Southwest's operations. At least one of the five new international gates and the FIS facilities shall be at all times made available to any airline wishing to use them.
- The City will assess rent to all users of the new international facilities. Southwest's rent for use of the new international facilities will not include a capital cost component for either the international gates or the FIS. Southwest will also be credited the capital costs portion of the rent of all other users of the new international gates against Southwest's rates, fees and charges at Hobby. Southwest will pay its pro rata share of operation and maintenance costs.
- There will be created three types of users of the improvements: Non-Signatory Airlines, Signatory Airlines (with a lease of 5 or more years), and Long-Term Signatory Airlines (with a lease until at least 2040). After the DBO, or upon execution of a new or amended Use and Lease Agreement, all Long-Term Signatory Airlines shall receive an Inside Revenue Credit, based on the incremental number of passengers these airlines produce over the base traffic at Hobby in the year prior to commencement of international operations times the total Inside Revenue, divided by the total number of enplaning passengers, subject to a cap of \$3.9 million annually. If no additional passengers are produced no credits will be earned, and thus the risk will be placed on the airlines to generate additional passenger traffic. Non-Signatory Airlines make no financial or long-term commitment and therefore will pay a 25% premium to use the improvements per Chapter 9 of the Code of Ordinances.
- Finally, the present Use and Lease Agreement expires in June of 2015. Prior to issuing a Notice to Proceed for the improvements, good faith efforts will be made to reach agreement on an extension to the existing Use and Lease Agreement or on a new Use and Lease Agreement to run until at least 2040. If there is no agreement on a new or amended Use and Lease Agreement, and Southwest decides not to commence construction, the City agrees to purchase whatever design documents Southwest has already prepared, for the actual cost of the preparation of the design documents, with full rights to use such documents.

MEMORANDUM OF AGREEMENT

HOBBY INTERNATIONAL EXPANSION PROJECT

This Memorandum of Agreement ("MOA") is entered into between the City of Houston, Texas ("City") and Southwest Airlines Co. ("Southwest") (the "Parties") regarding the proposed William P. Hobby Airport ("Hobby") International Expansion Project as more specifically detailed in Article II ("Project").

The Parties agree that there is a significant need for the development of additional facilities at Hobby to handle aircraft, passengers, and cargo departing to, and arriving from, international destinations on scheduled and chartered flights. Consequently, the Parties agree to the following.

1.0 Effective Date, Term and Use & Lease Agreement

- 1.1 This MOA will be effective on the date of countersignature by the City Controller after adoption by City Council and signature by Southwest, and shall expire twenty-five years from the Date of Beneficial Occupancy ("DBO") of the Project unless it has been superseded by an amendment to the existing Use and Lease ("U&L") Agreement between the City and Southwest or by a new U&L Agreement between the City and Southwest, in which case this MOA shall be of no further force or effect.
- 1.2 The Parties agree to negotiate in good faith to execute a new or amended U&L Agreement prior to the commencement of construction of the Project. Where City consent is required, the City shall not unreasonably withhold consent. Southwest shall have no obligation to commence construction of the Project in the absence of a fully executed new or amended U&L Agreement, but may choose to do so on the basis of this MOA and a mutually agreed Project definition manual with spatial, performance, functional and technical requirements for the Project ("Project Definition Manual").
- 1.3 If there is no mutual agreement on i) a Project Definition Manual and ii) a new or amended U&L Agreement, and Southwest decides not to commence construction, the City agrees to purchase whatever design documents Southwest has already prepared, for the actual cost of the preparation of the design documents, with full rights to use such documents on an "AS-IS" basis. The cost of that purchase will be reflected as a credit to Southwest in the normal Hobby rates, fees and charges under the existing U&L Agreement. The City may include such design costs in the rate base for the ensuing fiscal year.

2.0 Project

2.1 The Project consists of i) five new international gates capable of handling narrow-body transport category aircraft (e.g., Boeing 737 series and Airbus 320 series); ii) a Federal Inspection Service facility, together with all necessary space and equipment required by the Department of Homeland Security, Customs and Border Protection

("FIS"); iii) associated ramp and extended hydrant fueling system improvements, apron work and drainage; iv) related security checkpoint enhancements; v) all associated enabling projects including, but not limited to, the Southwest ticket counter and office relocation, and the Houston Airport System ("HAS") office relocation; vi) all related and applicable costs, fees and taxes, including without limitation planning, legal, construction management, construction, materials, Project management fees and permit fees; vii) reimbursement to the City of the third party consultant costs for developing the Project Definition Manual; and viii) reimbursement to the City of the third party consultant costs for the City liaison associated with construction of the Project.

3.0 Project Planning and Management

- 3.1 The City will plan the Project. The City will develop and deliver to Southwest the Project Definition Manual.
- 3.2 Southwest will design and construct the Project following mutual agreement on the Project Definition Manual, subject to the conditions in Section 1.3 above.
- 3.3 The final design and construction documents must be approved by the Director of HAS prior to the commencement of construction.
- 3.4 Upon completion of the Project Definition Manual, the Parties will establish a Project budget, which is currently estimated not to exceed \$100 million, and Project schedule, which currently is estimated to have construction commencing in the third quarter of 2013, and DBO in the fourth quarter of 2015. The City will grant Southwest such construction easements and licenses as necessary for construction of the Project.
- 3.5 The City will appoint a liaison for this Project who will review all schedules, the sequencing of all work, and coordinate on matters related to the Project between Southwest and the City. Southwest agrees to reimburse the City for the cost of the City liaison and third party consultants for developing the Project Definition Manual, as provided in Section 2.1. The City liaison will cooperate with Southwest in its efforts to expedite the issuance of any required City permits for the Project.

4.0 Project Delivery

- 4.1 Southwest will design and construct the Project, at its own cost, as a "turnkey" project. At DBO, the City will operate and maintain the Project.
- 4.2 Southwest will use a "brick-by-brick" or analogous method to deliver the Project to the City with the objective of saving sales taxes on construction and other materials as permitted by applicable law.
- 4.3 Upon completion reasonably satisfactory to the City, Southwest will convey title to the Project to the City as necessary to be free and clear of any liens or encumbrances of any type, with the exception of the hydrant system extension which will remain

- the property of Southwest until or unless the entire system is purchased by the City. The costs for the hydrant system will be excluded from capital costs used to calculate rates under this MOA.
- 4.4 Southwest's design and construction of the Project will be subject to, and performed in compliance with, all applicable local, state and federal laws, regulations and requirements, including but not limited to those of the U.S Department of Homeland Security, U.S. Customs and Border Protection, Transportation Security Administration, Federal Aviation Administration, the HAS, as well as City Ordinances and Codes.
- 4.5 Southwest will comply with City ordinances, policies and Executive Orders, including but not limited to MWBE good faith goal requirements, Hire Houston First, Pay or Play, Drug Free Workplace Policy, Civic Art Program, and Prevailing Wages.

5.0 Project Financing

- 5.1 Southwest shall provide all capital, and be responsible for all costs of the Project. The City shall have no responsibility for funding the Project. The City shall not be required to incur any debt in connection with the Project and shall not be required to repay Southwest or any third party for any financing or funding in relation to the Project.
- 5.2 At any time after final completion of the Project, the City may buy-out Southwest's investment in the Project for the then-unamortized cost of the Project calculated at the City's imputed amortization rate over a twenty-five (25) year period as defined in the U&L Agreement. Should the City buy-out Southwest's investment, thereafter Southwest will be responsible for the payment of its proportionate share of HAS capital charges and will have the same obligation as any other carrier using and operating in the Project with regard to any and all rental charges.

6.0 Use of the International Terminal

- 6.1 The Project will include five new international gates. Southwest will have the right to use four of the five new international gates on a preferential basis so long as Southwest conducts an average of at least four operations per day on each gate. An "operation" is defined as a combination of one arrival and one departure at an international gate. With regard to these four gates, the City may allow other international air carriers to use these gates at such time as a given gate is not required for Southwest's operations in accordance with a thirty day advance written schedule delivered by Southwest to the Director of HAS. An operation using an aircraft with fewer than one hundred (100) seats will be counted as one-half an operation.
- 6.2 The FIS facility and one of the five new international gates in the Project shall be common use facilities.

7.0 Rates and Charges for the New International Facilities

- 7.1 The City will assess rent to all users of the new international facilities. Gate rent for Signatory users will be calculated by adding 1) the operation and maintenance costs; plus 2) capital costs (based on the amortization of Southwest's "Investment in the Project") at a rate equal to the City's imputed rate and a term of 25 years. For this purpose, Southwest's "Investment in the Project" will be the cost of the Project less any credit Southwest receives under the applicable U&L Agreement for improvements to existing terminal space and less the costs associated with the hydrant system extension. Gate Rent Rates will be determined by 1) plus 2) above, divided by 750,000, representing the base estimate of deplaning international passengers in year one. Such amount will be adjusted at the end of the fiscal year following DBO to reflect the actual deplaned international passengers. In each subsequent fiscal year, the actual deplaned passengers for the immediately preceding fiscal year will be used to calculate Gate Rent Rates.
- 7.2 Rent for use of the FIS by Signatory users will be calculated adding the operation and maintenance costs for the FIS and the Southwest Investment in the FIS, divided by the international deplaned passengers, consistent with 7.1 above.
- 7.3 Rent by Non-Signatory users of these facilities will be Signatory rent plus twenty-five percent (25%).
- 7.4 Southwest's rates for use of the new international facilities will not include capital cost portions of either international gate rent or FIS rent. Southwest will also be credited the capital costs portion of the rent of all other users of the new international gates against Southwest's rates, fees and charges at Hobby. At the end of the twenty-five year amortization schedule or upon a buy-out of Southwest's investment by HAS, such capital credit will cease and rent will be payable in accordance with Section 5.2 above. The capital portion of all FIS and the common use gate rent shall be credited to Southwest, and such credits shall reduce Southwest's amortization, and will thereby reduce the amount required for a City buy-out.
- 7.5 Southwest will pay its pro rata share of operation and maintenance costs upon DBO of the Project. At least three months prior to the end of the City's fiscal year, the Director of HAS will submit to the airlines operating at Hobby, for review and consultation, the airport operating budget for the coming year. The budget will incorporate the level of service standards agreed to by the Parties with respect to staffing, cleaning and maintenance of the Project.
- 7.6 The Project will result in certain improvements to existing terminal space, such as the security checkpoints and associated common use space, and as a result, will be allocated to existing terminal cost centers. The line of demarcation between the existing terminal cost centers and the Project will be defined as the Project is

planned and designed. Southwest will be credited for such improvements to existing terminal space upon DBO, with such capital costs to be included in rates, fees and charges under the then applicable U&L Agreement.

8.0 Incremental Inside Revenue Credit - Long-Term Signatory Carriers

- 8.1 After DBO, or upon execution of a new or amended U&L Agreement, all Long-Term Signatory Carriers shall receive an "Incremental Inside Revenue Credit", to be calculated as follows: the number of enplaning passengers at Hobby exceeding the baseline enplaned passengers, multiplied by the total Inside Revenue, divided by the number of total enplaning passengers at Hobby. The baseline shall be determined as the number of total annual enplaned passengers at Hobby in the twelve months immediately prior to DBO for the Project. The calculation for Incremental Inside Revenue Credit shall be adjusted annually. The total amount of Incremental Inside Revenue Credit in any given year shall be capped at \$3.9 million but will cease in 2040.
- 8.2 "Inside Revenue" is defined to be rental revenue that HAS actually receives from all inside concessions (defined as food, beverage, news, gifts, other retail, duty free, telephone, advertising and other miscellaneous concessions) throughout the Hobby terminal building, and shall not include outside concessions such as parking, rental cars and ground transportation.

9.0 Use and Lease Agreement Extension

- 9.1 The current Southwest U&L Agreement at Hobby expires on June 30, 2015. Prior to issuing a Notice to Proceed with the Project, the Parties will negotiate in good faith an extension to the existing U&L Agreement or a new U&L Agreement. It is acknowledged that the terms of a new or amended U&L Agreement may be different from the terms and obligations under this MOA, in which case, the terms and obligations of the U&L Agreement will prevail.
- 9.2 A "Signatory Carrier" means an airline that leases at least one hold room, four ticket counter positions and five hundred (500) square feet of operations space or the financial equivalent, at Hobby, and executes a U&L Agreement with HAS for a minimum of five years.
- 9.3 All Signatory Carriers must be either a Long-Term or a Short-Term Signatory. A "Long-Term Signatory Carrier" means a Signatory Carrier that is party to a U&L Agreement that does not expire until at least 2040. A "Short-Term Signatory Carrier" means a Signatory Carrier that is not a Long-Term Signatory Carrier.
- 9.4 Non-Signatory Carriers will pay a premium of twenty-five percent (25%) on all rates and charges as set forth in Chapter 9 of the City's Code of Ordinances. For the purpose of calculating annual rates, fees and charges, all premiums paid by Non-Signatory Carriers will be credited to reduce the Airline requirement in each appropriate cost center.

10.0 Additional Items

- 10.1 It is the intent of the Parties that this MOA will be followed by a Project Definition Manual to be mutually agreed to by the Director (after approval as to form by the City Attorney) and Southwest; and a new or amended U&L Agreement prior to the commencement of construction of the Project.
- 10.2 This MOA is binding upon the Parties, subject to negotiating in good faith definitive agreements based upon these terms.
- 10.3 The Parties acknowledge that this MOA is subject to all city, state and federal laws and regulations, including FAA regulations, grant assurances, and policies.
- 10.4 The Parties have executed this MOA in multiple copies, each of which is an original

[signature page follow]

Signatures: ATTEST/SEAL: SOUTHWEST AIRLINES CO. "Southwest" By: _____ Ву: _____ Name: Name: Title: Title: _____ TAX ID No.: ATTEST/SEAL: CITY OF HOUSTON, TEXAS "City" Anna Russell Annise D. Parker City Secretary Mayor APPROVED: COUNTERSIGNED: Andy Icken Chief Development Officer Ronald C. Green City Controller Mario C. Diaz, Director Houston Airport System APPROVED AS TO FORM: DATE COUNTERSIGNED: David M. Feldman City Attorney L. D. File No.

I	Finance Director:	Other Authorization:		Other Author		
		REQUIRED AUTHORIZA	TION			
	The Finance Working Group recommends the CUS Series 2012 Bonds be issued through a negotiated financing with Loop Capital Markets serving as underwriter and remarketing agent for the \$125 million, 3-yr term tranche along with Wells Fargo Securities serving as underwriter and remarketing agent for the \$100 million, 5-yr term tranche. Andrews Kurth and Burney & Foreman are recommended as co-bond counsel. Greenberg Traurig, LLP is recommended as disclosure counsel.					
	Recommendation: This item was discussed at the Budge		•			
	The proposed Series 2012 Bonds willion split into two tranches; \$125 alternative to a letter of credit will proving the series of the series and the series are series as a series of the series and the series are series as a series are series as a series as a series are series are series as a series are series are series as a series are series are series as a series are series as a series are series are series as a series are series are series as a series are series ar	million with a 3-yr term and \$10	00 million	with a 5-vr te	erm This re	commended
	On February 15th Moody's announce and published a special comment downgrade for Bank of America, which downgrade the Finance Working Greprovided by Bank of America. The cu	on the challenges facing each ch is the liquidity provider for the soup (FWG) thinks it is prudent for rrent contract allows the City to te	bank. Ind Series 200 or the City rminate wi	cluded in this 4B-1 Bonds. I to replace the ithout perialty.	review was Due to the po e letter of cr	s a potentia stential risk o edit currently
	SPECIFIC EXPLANATION: The 2004B-1 bonds are one of six (6 letters of credit. VRDBs are long ten provided a cost-effective method of marketable, the VRDBs require a liquid. On February 15th Moody's apparent	m bonds that are remarketed wee financing a portion of the CUS C lidity facility provided by a highly r	ekly at sho apital Imp ated bank	ort term interes rovement Proc	t rates. The gram (CIP). I	VRDBs have n order to be
	Source of Funding: [] General	Fund [] Grant Fund [] Oti	her (Spec	ify) [X] En	terprise Fu	nd
	Amount of Funding: N	ot Applicable			Finance B	udget:
	RECOMMENDATION: (Summary Master Ordinance; providing for the 2012A and Series 2012B to refund 2004B-1 up to an aggregate amo amounts, interest rates, prices, and to	ussuance of Combined Utility Systems the City's Combined Utility Systems ont of \$225,000,000; authorizing	stem First tem First a the Mav	Lien Revenue Lien Revenue or and City	e Refunding I Refunding E Controller to	Bonds, Serie
	Jennifer Olenick Shawnell Holman RECOMMENDATION: (Summan)	Phone: 713-837-9899 Phone: 832-393-3513	Council April 21,	action: 2004 – Ordina	ance No. 2004	4-299
W	For additional information conta	ect:	Date an	d identificati	on of prior a	authorizing
0	DIRECTOR'S SIGNATURE:	(Symm)	Council All	District Affe	1	
	FROM (Department or other point Department of Finance and Office of	nt of origin): f the City Controller	Origina 5/23/201	tion Date: 2	Agenda D MAY	ate 3 0 2012
	SUBJECT: An Ordinance Supplementing the City of Houston, Texas Combined Utility System Master Ordinance; providing for the issuance of Combined Utility System First Lien Revenue Refunding Bonds, Series 2012A and Series 2012B (Series 2012 Bonds) to refund the City's Combined Utility System First Lien Revenue Refunding Bonds, Series 2004B-1 up to an aggregate amount of \$225,000,000; authorizing the Mayor and City Controller to approve the amounts, interest rates, prices, and terms thereof and making other provisions regarding such bonds.					Agenda Item#
	TO: Mayor via City Secretary	REQUEST FOR COUNCIL	. ACTION	! 		#16-CA

	REQUEST FOR COUNCIL	ACTION		***
T.O: Mayor via City Secretary	•	ACTION	RC	A#
SUBJECT: Ordinance approving an	economic development agreement	Category #	Page 1 of <u>1</u>	Agenda Item#
between the City of Houston ("City	") and EastGroup Properties, L.P.			つう
pursuant to Chapter 380, Texas Local		0		4
FROM: (Department or other point of Andy Icken, Chief Development Office)		Origination Da	ite	Agenda Date
rinay rowin, emer bevelopment offi	oor wayor somec	May 1, 2012		MAY 2 A ans
)	, ., <u>.</u>		MAY 3 0 2012
SIGNATURE:	/	Council Distric	ts affected:	<u></u>
(1) + 49	50	CM Davis, Di	strict B	
For additional information contact:		Data and ideat		
Tim Douglass	Phone: 713-837-9857	Action: Ordi	inance No. 90-6	r authorizing Council 574 dated 6/30/99
.	1 1101101 713 037 7037	Action: Ordi	mance 140, 99-0	74 dated 0/30/99
RECOMMENDATION: (Summary)				
Ordinance approving an economic dev	elopment agreement between the Ci	ty of Houston ("City") and Fas	tGroup Properties I D
pursuant to Chapter 380, Texas Local	Government Code.	ty of flousion (City Jana Las	toloup Properties, L.F.
Amount of Funding:			Finance Budge	
•			Finance budge	:1.
		i		
SOURCE OF FUNDING: [x]	General Fund [] Grant Fund	[] Enter	rprise Fund	
[]0	ther (Specify)		•	
SPECIFIC EXPLANATION:				
In 1989 the State Legislature enacted	Chapter 390 of the Toyon Land Co		(60 1 11)	
In 1989, the State Legislature enacted municipalities to grant or loan public f	funds for economic development pu	rnoses Subsec	e ("Code") to c	reate a mechanism for
City established a Chapter 380 loan/gr	ant program, pursuant to the provisi	ons of Chapter	380 of the Cod	le and adopted criteria
for Chapter 380 assistance to provide	the City with an additional tool to	encourage deve	elopment in tar	geted areas to fulfill a
critical need to attract tourism and com	merce to an area resulting in positiv	e economic im	pact.	gerra areas to rannin a
FootCoons Decreed L. D. (d. 450				
EastGroup Properties, L.P. (the "Deve	loper") intends to invest approxima	tely \$70 million	n to redevelop t	the property located at
4220 World Houston Parkway (the "Project"). The Greater Houston Part	roperty) into a commercial and inc	dustrial develop	ment with LEI	D characteristics (the
the construction of the Project will construction	reate 657 direct jobs, 768 indirect	iohs and \$163	y of the Project	onomic impact to the
City and that the businesses to be loca	ated at the Project will create 1.500) direct jobs. 2.	,000,000 in eco .455 indirect ic	she and \$653 000 000
in annual economic impact to the	City. The Administration propos	es to offer per	rformance-base	d financial incentives
calculated upon the incremental increase	ses in the City's ad valorem and per	sonal property t	tax revenues ("1	Incentives") generated
within the economic impact area that in	ncludes the Property. The Incentive	s will be measi	ured from the 2	011 base tax year and
continue for a maximum of 19 year	s. The Incentives will reimburse	the Develope	r for construct	ion of certain public
infrastructure improvements including "Public Improvements") that will serve	the Proporty and will regult in increase	ary improveme	nts, and detenti	on improvements (the
"Public Improvements") that will serve within the economic impact area the	at includes the Property. The m	oved mobility a	and increased e	conomic development
\$9,081,620.00.	at merades the Property. The fi	iaxiiiiuiii 16ifiii	Jursement amo	unt will not exceed
cc: Marta Crinejo, Agenda Director				
Anna Russell, City Secretary				
David Feldman, City Attorney				
Deborah McAbee, Senior Assistan	t City Attornev			
	-			
Finance Director:	Other Authorization:	Other A	uthorization:	
		1		

F&A 011.A Rev. 5/11/98



World Houston International Business Center Economic Impact

Impact Summary

Economic Impact of the IBC- New Phase								
	Direct Jobs	Economic Impact						
Construction Impact	657	768	1,425	\$163,600,000 (one-time impact)				
Tenant Impact	1,500	2,455	3,955	\$653,012,289 (annual impact)				

Through utilizing the Regional Input-Output Modeling System II (RIMS-II), the construction of the next phase of the World Houston International Business Center (IBC) is projected to create 657 direct jobs, 768 indirect jobs, and \$163.6 million in economic impact on the Houston region. The tenants of the new phase of the IBC are projected to create 1,500 direct jobs, 2,455 indirect jobs and \$653.0 million in annual economic impact on the Houston region.

Project Background

EastGroup Properties is planning on developing 1.6 million square feet of office and warehouse facilities on 133 acres near the Bush Intercontinental Airport. EastGroup is requesting reimbursement from the City of Houston for the costs of certain water, sewage, drainage, road, traffic signal, and landscaping improvements necessary to serve the next phase of the IBC. The new site is expected to house 30 to 40 businesses from various industries. These businesses are anticipated to create up to 1,500 jobs.

About the RIMS-II Model

The RIMS-II is a standard model developed by the U.S. Bureau of Economic Analysis and used by economists nationwide to calculate the impacts of various projects (e.g. closing of a military base, opening of a manufacturing plant, construction of a sports stadium, etc.). RIMS-II uses multipliers to measure the economic impact of a change in final demand, earnings, or employment on a region's economy.

There are several constraints regarding the use of the model to estimate a project's job creation and economic impact on a region. The results of the model for the greater Houston region are not applicable to other metro areas or the state. Furthermore, the model can only be used to estimate the economic impact gained if the project results in new money flowing into the region. The model cannot be used to measure the impact of a business/professional service provider if the company only serves local businesses. In the case of the IBC, assumptions were made for the percentage of the tenants' business that would result from purchases from outside the region. Therefore, the economic impact estimates included in this report have accounted for this aspect of the IBC tenants. Additionally, the construction value includes only bricks and mortar expenses and not furniture, fixtures and equipment.

Partnership Research Updated 04/11/12



Impact of the New Phase of the IBC

The impact of the next phase of the IBC is twofold. First, the \$70 million spent on the construction of the new IBC facility will result in 657 direct jobs, 768 indirect jobs and a one-time economic impact of \$163.6 million.

Second, EastGroup estimates the tenants of its new property will create up to 1,500 direct jobs. The impact of these tenants was calculated using their corresponding NAICS¹ codes and assumed percentage of business from outside the region. After all 1,500 jobs have been created, there will be an estimated 2,455 indirect jobs and an annual economic impact of \$653.0 million.

In total, the new phase of the IBC is estimated to create 6,014 direct and indirect jobs as well as a one-time economic impact of \$163.6 million from new construction and an annual impact of \$653.0 million after all 1,500 jobs have been created.

	Impact of \$70 million in New Construction							
NAICS Code	Industry Description	Direct Jobs	Indirect Jobs	Total Jobs	One-time Economic Impact (millions)			
230000	Construction	657	768	1,425	\$163.6			

	Impact of 1,500 New Jobs from IBC Tenants							
NAICS Code	Industry Description	Assumed % of business outside region	Direct Jobs	Indirect Jobs	Total Jobs	Annual Economic Impact		
333132	Oil and gas field machinery manufacturing	100%	131	463	594	\$123,292,962		
211000	Oil and gas extraction	100%	131	627	758	\$210,396,920		
213112	Support activities of oil and gas operations	100%	131	279	410	\$65,250,506		
481000	Air transportation	100%	113	298	411	\$59,729,786		
484000	Truck transportation	100%	113	139	252	\$32,481,841		
541610	Mgmt consulting services (incl. logistics mgmt)	100%	248	246	494	\$48,734,334		
336412	Aircraft parts manufacturing	100%	107	158	265	\$48,289,539		
541990	Professional and Tech Services	100%	46	133	179	\$38,060,411		
514100	Information Services	100%	31	32	63	\$6,432,526		
492000	Couriers and Messengers	25%	80	11	91	\$2,502,169		
722000	Food Services	25%	22	2	24	\$425,905		
115000	Agriculture and forestry support activities	25%	17	2	20	\$193,280		
230000	Construction	10%	120	14	134	\$2,988,926		
221119	Power generation and supply	10%	115	38	152	\$11,260,989		
621111	Offices of health practitioners	10%	41	5	46	\$1,011,591		
813990	Government Enterprises	10%	40	6	46	\$1,525,542		
531000	Real Estate	10%	15	3	18	\$435,062		
	Total	E	1,500	2,455	3,955	\$653,012,289		

SOURCE: Calculations by GHP's Research Department based on RIMS-II multipliers supplied by the Bureau of Economic Analysis, U.S. Department of Commerce.

Partnership Research Updated 04/11/12

¹ The North American Industry Classification System (NAICS) is used by Federal statistical agencies to classify business establishments for the purpose of collecting, analyzing, and publishing data related to U.S. businesses.

TO: Mayor via City Secretary

REQUEST FOR COUNCIL ACTION

SUBJECT: Airport Use and Lease Agreement with JetBiue Airways Corporation at William P. Hobby Airport	Category #	Page Agenda Item 1 of 2 #
FROM (Department or other point of origin):	Origination Date	Agenda Date
Houston Airport System	May 4, 2012	MAY 3 0 2012
DIRECTOR'S SIGNATURE:	Council District affec	ted:
For additional information contact: Janet Schafer Phone: (281) 233-1796 Ian Wadsworth (281) 233-1682	Date and identificatio Council action: N/A	n of prior authorizing
AMOUNT & SOURCE OF FUNDING: *Revenue: \$829,932.64 / year (\$69,161.06 monthly)	Prior appropriations: N/A	
DECOMMENDATION: (0		

RECOMMENDATION: (Summary)

Enact an ordinance approving and authorizing the execution of the Airport Use and Lease Agreement with JetBlue Airways Corporation at William P. Hobby Airport (HOU).

SPECIFIC EXPLANATION:

The HOU Airport Use and Lease Agreement ("Agreement") was negotiated with all of the signatory airlines serving HOU as of September 25, 2008. JetBlue started service at HOU on September 7, 2006 and has to date been operating under Chapter 9 of the Code of Ordinances as a non-signatory airline. It has indicated a desire to sign the Agreement which will enable it to avoid the non-signatory premium on leased space. It is in the Airport's best interest to have airlines execute the Agreement because a written lease commitment improves the security of airport enterprise debt and bond ratings.

This Use and Lease Agreement is substantially the same as the Agreement that was executed previously by the other airlines and contains the following pertinent terms and conditions:

1) Leased Premises

Exclusive use of approximately 1,305 square feet of ticket counter, operations and office space.

Preferential use of approximately 2,197 square feet of holdroom and gate area, 30,244 square feet of aircraft apron area, and 220 square feet of covered apron storage area.

2) Rentals and Fees

Approximately \$126,876.48 per year for exclusive operations and administrative space; \$279,963.72 for preferential gate, holdroom, apron and loading bridge charges; \$269,092.44 proportionate share of common use charges, and \$154,000.00 per year in landing fees.

REQUIRED AUTHORIZATION			
Finance Department:	Other Authorization:	Other Authorization:	

Date	Subject: Airport Use and Lease Agreement with		
05/04/2012	JetBlue Airways Corporation at William P. Hobby Airport	Originator's Initials	Page 2 of 2

3) Term

The agreement will commence upon the date of the City Controller's countersignature and extend through the existing agreements' expiration date of June 30, 2015, with the ability to extend on a month-to-month basis at the discretion of the Director.

4) General Use

The airline may use its exclusive space, preferential space and common use space in the terminal building and concourse to support its air transportation business at HOU. The airline may use the HOU airfield for the flight operations of its aircraft.

5) Preferential Gate Use

The airline has "preferential use" of the designated aircraft gate. Other airlines may be assigned use of the aircraft gate during periods when JetBlue has no scheduled use of the gate.

6) Gate Utilization & Relinquishment of Space

For any preceding three month period, if the airline has not maintained an average of four flights per day on its designated gate, the Director, in order to accommodate the needs of other airline users at the airport, may require the airline to relinquish its gate for the remainder of the lease term and also give back a proportionate amount of holdroom, ticket counter, ticket office and other such airline space.

TO: Mayor via City Secretary	REQUEST FOR COUNCIL A	CTION			
SUBJECT: An ordinance to establis an Agreement for Health Education/ City of Houston and Harris County I	Risk Reduction Services betwe		Category #	Page 1 of 1	Agenda Item #
FROM (Department or other point of Stephen L. Williams, M.Ed., M.P.A. Director-Houston Department of Health	d., M.P.A. 05/10/12			Agenda Date MAY 3 0 2012	
DRECTOR'S SIGNATURE: Council District affer ALL			ted:		
For additional information contact: Council action: 20 Kathy Barton - Telephone: 832-393-5045 ; 713-826-5801					authorizing
	blish the maximum contract amone City of Houston and Harris Cou				Education/Risk
Original Allocation	tract Amount: \$212,898.00 on: \$106,898.00 Allocation Amount: \$106,000.0	0		Finance:	
SOURCE OF FUNDING: [] Genera	I Fund [X] Grant Fund [] Enterp	rise Fund	[] Other (S	pecify)
SPECIFIC EXPLANATION:					
The Houston Department of Health and Human Services (HDHHS) requests City Council approval of a maximum contract amount of \$212,898.00 which represents an additional allocation in the amount of \$106,000 for an agreement between the City of Houston and Harris County Hospital District for health education / risk reduction services.					
a maximum contract amount of \$ of \$106,000 for an agreement b	\$212,898.00 which represer retween the City of Houston	nts an a	dditional a	allocation in	the amount
a maximum contract amount of \$ of \$106,000 for an agreement b	\$212,898.00 which represer the city of Houston services. Arris County Hospital Districted effort of this provider facts. The contract began on D	nts an a n and h t provide cilitates ecembe	dditional a farris Cou es health e the proces er 30, 2010	allocation in nty Hospita education a ss of diagno and ends	the amount Il District for nd risk sing and December
a maximum contract amount of \$ of \$106,000 for an agreement be health education / risk reduction such that the contract #4600010716, Harveduction services. The coordinate treating STDs in the Houston are	\$212,898.00 which represer the city of Houston services. Arris County Hospital Districted effort of this provider facts. The contract began on D	nts an a n and h t provide cilitates ecembe	dditional a farris Cou es health e the proces er 30, 2010	allocation in nty Hospita education a ss of diagno and ends	the amount Il District for nd risk sing and December
a maximum contract amount of \$106,000 for an agreement be health education / risk reduction such that the contract #4600010716, Harduction services. The coordinate treating STDs in the Houston are 31, 2012. HDHHS is requesting educations of the coordinate treating STDs in the Houston are 31, 2012. HDHHS is requesting educations of the coordinate treating STDs in the Houston are 31, 2012. HDHHS is requesting educations of the coordinate treating STDs in the Houston are 31, 2012. HDHHS is requesting educations of the coordinate treating states are considered as a series of the coordinate treating states are considered as a series of the coordinate treating states are coordinate treating states and the coordinate treating states are coordinate treating states are coordinate treating states are coordinate treating states.	\$212,898.00 which represer the city of Houston services. Arris County Hospital Districted effort of this provider facts. The contract began on D	nts an a n and h t provide cilitates ecembe ontract	dditional a farris Cou es health e the proces er 30, 2010	allocation in nty Hospita education a ss of diagno and ends	the amount Il District for nd risk sing and December

011.A REV. 12/94 7530-0100403-00

HCD12-78

TO: Mayor via City Secretary	REQUEST FOR COUNCI			ا كا Village a -	t Hickory Gler
SUBJECT: An Ordinance authorizing				Page	Agenda
Houston and Village at Hickory Gle		for the #		<u>1</u> of <u>2</u>	Item 2
construction of Village at Hickory Glen A		<u> </u>			# 00
FROM (Department or other point of o	rigin):	Origination Dat	e	Agenda I	
Neal Rackleff, Interim Director Housing and Community Development		5/7/2012		MAY	3 0 2012
DIRECTOR'S SIGNATURE:		Council District	t affe		
11/00				strict E	
For additional information contact:	ta Paransky	Date and identi	ficati	ion of pric	or authorizing
Phone: 7	13-868-8449	Council action:		•	J
RECOMMENDATION:					***************************************
The Department recommends approval of					
Houston and Village at Hickory Glen Apa	rtment Homes, Inc, to construc	t Village at Hickory	Glen	i, an afford	lable housing
complex for individuals with disabilities. Amount of Funding:			····	Finance	Dudant
Afficult of Funding.	\$881,000			Finance	Buaget:
	400. ,000				
SOURCE OF FUNDING [] (General Fund [X] Gr	ant Fund	[]	Enterpris	se Fund
	HOME Investment Partnership	Funds			
SPECIFIC EXPLANATION:					
develop Village at Hickory Glen Apartm provide permanent housing for up to 28 i (AMI). Many of these individuals have in story apartment homes. The complex w and will be subsidized by HUD. With this The project is located within a ¼ mile rad Learning & Achievement Center facilities support services, and onsite/near-site transport services.	ndividuals with disabilities with ncomes of \$700/month or less. ill have three 3 bedroom units subsidy, residents will only har ius of parks/green spaces, sho s. Residents will have access	incomes less than The complex will, six 2 bedroom un to pay 30% of the oping, restaurants,	50% cons its, a ieir g religi	of Area Mand of Area Mand six 1 brown of the Area of t	Median Income age style one- bedroom units, he for housing. ses and Village
HUD is providing a section 811 grant of Meadows Foundation has awarded a graprovided a forgivable loan in the amount of	ant of \$50,000 toward the pro	ject and the Feder	al Ho	ome Loan	Bank (FHLB)
The City's loan will be a zero percent Percent Percent after the end of the term, in the event will be equally split between the owner a FHLB loans, the project is expected to be	ent of a sale, refinance or othe nd HCDD, up to the principal	capital event, exceptable control cont	ess p	roceeds fr	rom that event
The City will restrict 10 units to household and sensory impaired.	s earning less than 50% of the	AMI. Fourteen uni	ts are	e designat	ed for mobility
The Village Learning Center, Inc. was developmental and physical disabilities ar Texas 77339. The Village Learning Center 78 with multiple physical and development	nd their families. Their main fa er currently serves up to 200 lo	cility is located at 3	8819	Plum Valle	ey, Kingwood,
Source of Funds					
	A	040 000			
HUD - Section 811 Grant	\$1	,816,800			
City of Houston/HOME Funds		881,000			
Federal Home Loan		98,000			
Meadows Foundation		50,000			
Total Sources of Funds	\$2	,845,800			
					1. 4
	REQUIRED AUTHORIZATION				NDT
Finance Department:	Other Authorization:	Othe	er Au	thorizatio	n:

Date 5/7/12	Subject: An Ordinance authorizing an Agreement between the City of Houston and Village at Hickory Glen Apartment Homes, Inc., for the construction of Village at Hickory Glen Apartment Homes.	Originator's Initials	Page <u>2</u> of <u>2</u>
--------------------	---	--------------------------	------------------------------

This project is consistent with the City of Houston Consolidated Plan to create affordable housing units for the disabled. The City's participation in the project will contribute to the goal of increasing the number of affordable rental housing units in the Houston area.

The Department recommends approval of an agreement between the City and Village at Hickory Glen Apartment Homes, Inc., for the construction of Village at Hickory Glen Apartment Homes.

The Housing, Sustainable Growth and Development Committee reviewed this item on March 20, 2012, and no action was taken due to lack of a quorum.

NR:EP:SS

cc: City Secretary
Controller's Office
Finance Department
Legal Department
Mayor's Office

TO: Mayor via City Secretary	REQUEST FOR COUNCIL ACTION		MCD12-	- 00	
SUBJECT: An Ordinance awarding an			Category #	Page	Agenda Item #
Best Respondent, Altura Homes DFW, L		houses		1 of 3	21
through the City's Single Family Disaster	Recovery Reconstruction Program.				1
FROM:		Origin	ation Date	Agenda	Date
Neal Rackleff, Interim Director		3/	23/2012		
Housing and Community Development D	epartment			MΔ	<u> </u>
DIRECTOR'S SIGNATURE! //		Counc	il District affe	cted: ' ''	
The and while			A,B,	D,H, I & K	
For additional information contact: Ma	arc Eichenbaum	Date a	nd identificati	on of pric	or authorizing
∯hone: (7 ⁻	13) 865-4557	Counc	il action: Ord	. No. 2011	1-0442 6/08/2011
,	•		Ord	. No. 2012	2-198 2/29/2012
RECOMMENDATION: The Department	recommends approval of an Ordinance	e award	ing a Contract	, not to ex	ceed \$2,594,592
to the Best Respondent, Altura Homes	DFW, LP, for the reconstruction of up	p to 28	houses throug	the City	's Single Family

Disaster Recovery Reconstruction Program. Finance Budget:

Maximum Contract Amount:

\$2,594,592.00

SOURCE OF FUNDING

1 General Fund

[X] Grant Fund

] Enterprise

Community Development Block Grant – Disaster Recovery (CDBG-DR)

SPECIFIC EXPLANATION:

The Housing and Community Development Department (HCDD) recommends City Council approval of an ordinance appropriating \$2,594,592 in Hurricane Ike Community Development Block Grant - Disaster Recovery funds for the reconstruction of up to 28 homes damaged by Hurricane Ike (see page 3 for list of properties). Through a Master Contractor Agreement detailing general terms and conditions, and individual agreements for each approved property, homes will be reconstructed by Altura Homes DFW, LP, the contractor selected as the "best respondent" to a Request for Proposals issued by HCDD. The funding, includes:

Amount	Activity
\$2,358,720	Demolition Construction Costs (including labor and materials)
\$235,872	Contingency reserve for unforeseen changes within the scope of work.
\$2,594,592	Total

Additionally, the ordinance authorizes HCDD's Director to sign and issue a Tri-Party Reconstruction Agreement with both the contractor and homeowner. The Director of HCDD may terminate this contract at any time upon 30-days written notice to the contractor.

The scope of work for the reconstructed homes will require the contractor to provide all labor, materials, permits, drawings/plans supervision, transportation, equipment and incidentals necessary to demolish, clean/remove debris and reconstruct the single-family dwellings in accordance to the Housing Quality Standards.

This Request for Proposal (RFP) was advertised in accordance with the requirements of the State of Texas bid laws. Ten (10) prospective proposers downloaded the solicitation document from SPD's e-bidding website. Proposals were received from Joshua Dade Contractors, Burghli Homes, SWMJ Construction, Inc., General Contractor Services, Inc., Altura Homes DFW, LP. Traton Homes, American Homes, Sullivan Land Services, Excello and Baylor Asset Management. The proposals were evaluated based upon the following criteria:

- Price/Fee
- Expertise/Experience/Qualifications/Personnel
- Work Quality
- Financial Statements/Bonding Capacity
- Housing Unit Production Capacity/Proposed Operations/Equipment List/Assets
- Permits. Registrations & Certifications

Altura Homes DFW, LP received the highest overall score.

	REQUIRED AUTHORIZAT	ION	······································
Finance Director:	Other Authorization:	Other Authorization:	

ſ	Date	SUBJECT: An Ordinance awarding an Contract, not to exceed \$2,594,592 to the		
	3/23/12	Best Respondent, Altura Homes DFW, LP, for the reconstruction of up to 28 houses through the City's Single Family Disaster Recovery Reconstruction Program.	Originators Initials	Page 2 of 3

The contractor has proposed the following to meet the contracts 10% M/WBE goal. The Mayor's Office of Business Opportunity will monitor this award. The project's M/WBE subcontracting is as follows:

NAME	TYPE OF WORK	DOLLAR AMOUNT	PERCENTAGE
Vault Construction	Concrete	\$274,900	9.94%
Plumbing ACEE	Plumbing	\$158,400	5.72%
Carter Land Surveyor	Surveyor	\$14,850	0.54%
	Total:	\$448,150	16.2%

The proposed contractor is required to comply with the City's "Pay of Play" ordinance regarding health benefits for employees of City contractors. In this case, the contractor provides health benefits to eligible employees in compliance with City policy.

The HCDD recommends approval of this Ordinance.

Cc: City Secretary
Mayor's Office
Legal Department
Finance Department

Date

3/23/12

SUBJECT: An Ordinance awarding an Contract, not to exceed \$2,594,592 to the Best Respondent, Altura Homes DFW, LP, for the reconstruction of up to 28 houses through the City's Single Family Disaster Recovery Reconstruction Program.

Page 3 of 3

Properties to be reconstructed are as follows:

Bid Group 1	Council District
717 W. 13th Street Houston, TX 77006 - ADA	С
1701 Gano Street Houston, TX 77009 - ADA	н
1410 Bardwell Street Houston, TX 77009	н
415 N. Stiles Street Houston, TX 77011 - ADA	н
6826 Avenue Q Street Houston, TX	ı
7315 Avenue J Houston, TX 77011	1
Bid Group 2	
7206 Marylin Street Houston, TX 77016 - ADA	В
7327 Marilyn Lane Houston, TX 77016	В
903 Pollard Street Houston, TX 77020 - ADA	В
7412 Tremper Street Houston, TX 77020 - ADA	Н
1411 Grainger Street Houston, TX 77020	н
3406 Market Street Houston, TX 77020	В
6711 New York Street Houston, TX 77021	D
3919 Florinda Street Houston, TX 77021	D
Bid Group 3	
5607 North Wavside Drive Houston, TX 77028	В
7634 W. Knoll Street Houston, TX 77028	В
7909 Nashville Street Houston, TX 77028 - ADA	В
8025 Sexton Street Houston, TX 77028 - ADA	В
8702 Wiggins Street Houston, TX 77029 - ADA	В
5213 Southlea Street Houston, TX 77033 - ADA	D
12218 Greenshire Street Houston, TX 77048	D
Bid Group 4	
4355 Larkspur Street Houston, TX 77051 – ADA	D
1131 Danube Street Houston, TX 77051	D
1034 Doly Wright Street Houston, TX 77088 – ADA	A
5108 Creekmont Street Houston, TX 77091 – ADA	A
2438 Areba Street Houston, TX 77091 – ADA	В
6710 Tippett Street Houston, 77091	В
3311 Toliver Street Houston, TX 77093	н

TO: Mayor via City Secretary

REQUEST FOR COUNCIL ACTION

. o. mayor the only ocor	oldry The GOLOTTON O	JONGIL	12-HHSP -BO	OI - BMIR R	CA
SUBJECT: An Ordinance authorizing a	a Contract between the City of H	ouston	Category	Page	Agenda Item
and Bread of Life, providing \$59,138.6	8 in State Below Market Interes	st Rate	3,	1 of 1	# 11
Funds for the operation of a Homeless H	lousing and Services Program				02
FROM:		Origin	ation Date	Agenda	Date
Neal Rackleff, Interim Director		05/	01/2012	ΜΔΥ	3 0 2012
Housing and Community Development DIRECTOR'S SIGNATURE:	7				3 0 2012
DINECTOR O SIGNATURE:		Counc	il District affo	ected:	
For additional information contact:	Melody Barr	Data a	nd identificat	ion of pric	
	713-868-8329		il action:	ion or pric	or authorizing
RECOMMENDATION: Approval of an C	Ordinance authorizing a Contract	betwee	n the City of	Houston a	nd Bread of Life
providing \$59,138.68 in State Below M	Market Interest Rate Funds for	the impl	ementation.	oversight a	and delivery of
Homeless Housing and Services Program	m.	•	,	J	
Amount of Funding:				Finance	Budget:
	\$59,138.68				
SOURCE OF FUNDING []	General Fund [X] Grant	Fund	F 1	⊥ Enterprise	Fund
•	• •			Lincipiise	i una
	eless Housing and Services Pro	ogram F	unds		
SPECIFIC EXPLANATION:					
The Housing and Community Developm	ent Department (HCDD) recomm	nends ap	oproval of a c	ontract bet	ween the City o
Houston and Bread of Life (BOL) to prov	ide needed supportive services to	o the ho	meless. The	BOL will er	ngage individuals
who would not normally access homeless	s services due to limited availabili	ity. The	Bread of Life	"After Dar	k" program is the
City's only facility dedicated to providing	needed supportive services to	the hom	neless after tr	aditional w	ork hours. This
funding will enable BOL to provide essen	tial services, including meals, hy	giene ar	nd supportive	services to	60 unduplicated
clients during the duration of this fundin monitor.	g. The BOL program will be st	affed wi	th a full-time	flow mana	iger and a client
THORILOF.					
The following chart represents a breakdor	un of the proposed expanditures				
The following chart represents a breakdor	with of the proposed expenditures.				,
BUDGET CATEGORY	BUDGET AMOUNT	T	TOTAL CON	ITRACT A	MOUNT
Case Management		138.68			\$4,138.68
Maintenance, Operation, and		5,0000			\$55,000
Furnishings	• • •	/			Ψοσ,σσσ
Total Budget	\$59 ,1	38.68			\$59,138.68
		······································			
HCDD recommends approval of a this	Contract between the City of H	louston	Housing and	Communi	tv Development
Department and BOL to provide funding	to serve the homeless beginning	April 1	, 2012 - Aug	ust 31, 201	12. (with a three
month extension after August 31, 2012) o	r until all funds are expended.	•		, , , , ,	
*	·				
This item was presented to the Housing, S	Sustainable Grown and Developm	nent Cor	nmittee meeti	ng on Marc	ch 20, 2012.
NID-DD-MD					
NR:RB:MB					
cc: City Secretary					
Legal Department					
Finance Department					
Mayor's Office					
mayor o omoo					
					NDT
Finance Director:	Other Authorization:		Other A.		
	Other Authorization:		Other At	ıthorizatio	n:

10: Mayor via City Secre	tary REQUEST FOR COU	NCIL A	12-HHSP -	-BOL - HTE	!
SUBJECT: An Ordinance authorizing a	Contract between the City of Ho	ouston	Category	Page	Agenda Item
and Bread of Life, providing \$311,950 i			Category	1 of 1	# 70
operation of a Homeless Housing and Se	•				・なう
FROM:		Origina	tion Date	Agenda D	Date
Neal Rackleff, Interim Director		05/0	01/2012	RAAN	/ 9 0 2012
Housing and Community Development					7 3 0 2012
DIRECTOR'S SIGNATURE:		Counci	l District affe	ected: " "	
For additional information contact: M	lelody Barr	Date an	d identificat		or authorizing
	13-868-8329		l action: N/A		1 dathorizing
RECOMMENDATION: Approval of an O	rdinance authorizing a Contract	betweer	the City of	Houston ar	nd Bread of Life.
providing \$311,950 in State Housing Tru					
and Services Program.					_
Amount of Funding:				Finance	Budget:
•	311,950.00				
SOURCE OF FUNDING [] G	eneral Fund [X] Grant	Fund	[]	Enterprise	Fund
Home	less Housing and Services Pro	ogram F	unds		
SPECIFIC EXPLANATION:					
The Housing and Community Developme					
(BOL) to provide services for the home					
homeless and those living with HIV/AIDS meals and access to hygiene. These fund					
7:00 a.m. Monday through Thursday.					
transitioned from homeless to stability.					
services to the homeless after traditional					
with HTF the agency will be able to assist					
,	•		•		
The following chart represents a breakdow	vn of the proposed expenditures:				
BUDGET CATEGORY	BUDGET AMOUNT		TOTAL CON	ATRACT A	MOUNT
Housing Specialist (full-time)		00.00	10172 001	11117101 71	\$40,000.00
Housing Intake (contract)		00.00		····	\$36,000.00
Homeless Prevention		950.00			\$235,950.00
Total Budget		950.00			\$311,950.00
The HCDD recommends approval of this					
homeless beginning April 1, 2012 - Augus	t 31, 2012, (with a three month e	extensior	n after Augus	t 31, 2012)	or until all funds
are expended.					
This is a second of the Hermite C	Sustainable Crouth and Davidon	mant Ca	mmittaa an N	larah 20. 20	110
This item was presented to the Housing, S	sustamable Growth and Developi	nent Co	minimee on w	iaicii 20, 20	112.
NR:RB:MB:PAB					
Cc: City Secretary					
Legal Department					
Finance Department					
Mayor's Office					
					NDT
Finance Director:	Other Authorization		Other A	uthorizatio	n:

TO: Mayor via City Secretary

REQUEST FOR COUNCIL ACTION

CLODIFOT			12-HHSP -SI	EARCH- BM	IIR RCA
SUBJECT: An Ordinance authorizing a	a Contract between the City of H	ouston	Category	Page	Agenda Item
and organization floriteless services provi	10100 \$50 138 65 in State Delevi	A.A. a.d. a.d.	J	1 of 1	#
Interest Rate Funds for the operation Program.	of a Homeless Housing and So	ervices			-511
FROM:					シナ
Neal Rackleff, Interim Director		Origina	ation Date	Agenda	Date /
Housing and Community Development		05/	01/2012	MA'	Y 3 0 2012
DIRECTOR'S SIGNATURE:					
The state of the s		Counc	il District affe	ected:	
For additional information contact:	Aslady Daw		·····	"["	
	Melody Barr · 13-868-8329	Date a	nd identificat	ion of pric	or authorizing
RECOMMENDATION: Approval of an	Ordinance authorizing a Cont	Counci	il action:		
RECOMMENDATION: Approval of an providing \$59,138.65 in State Below M Homeless Housing and Services Program	larket Interest Pata Funda for	ct between	en the City	of Housto	n and SEARCH,
	n.	ine impi	ementation, d	oversight a	and delivery of a
Amount of Funding:				Einanaa	Dudast
	\$59,138.65			Finance	Buaget:
SOURCE OF FUNDING [10	Conorol Fund				
	General Fund [X] Grant			Enterprise	Fund
	eless Housing and Services Pro	ogram F	unds		
SPECIFIC EXPLANATION:					
Houston and SEARCH Homeless Service education, and adult beginning literacy to drug and alcohol treatment centers, and enable students to increase their employ homeless persons the ability to obtain a substructor who will assist the homeless click. The following chart represents a breakdown	housing programs, as well as pability and income potentials. A safe place to live. Funds will also ents – increasing their education	egram se ersons I steady s pay the s and emp	erves students iving on the s cource of inco	s from eme street. The me is critic	ergency shelters, literacy services
BUDGET CATEGORY	BUDGET AMOUNT	1	TOTAL CON	TRACT A	MOUNT
Literacy Instructor	\$32,6	638.65			\$32,638.65
Maintenance, Operation, and		500.00			\$26,500.00
Furnishings					,,
Total Budget	\$59,1	138.65			\$59,138.65
HCDD recommends approval of a this Department and SEARCH to provide fun three month extension after August 31, 20 This item was presented to the Housing, S NR:RB:MB cc: City Secretary Legal Department Finance Department Mayor's Office	iding to serve the homeless beg 112) or until all funds are expende	inning <i>A</i> ed.	April 1, 2012	- August 3	1, 2012, (with a
Finance Director:	Other Authorization:		Other Au	ıthorizatio	n:

TO: Mayor via City Secretary

	, =====================================	12-L	HCD CEAD	CH_ HTE	
SUBJECT: An Ordinance authorizing	a Contract between the City of H	Oueton	Catagoni	Page	Agenda Item
and Seahch Homeless Services, prov	viding \$310,966 in State Housing	g Trust	,	1 of 1	# 7
Funds for the operation of a Homeless F	lousing and Services Program.	•			135
Neal Rackleff, Interim Director		Origin	ation Date	Agenda I	
Housing and Community Development		05,	/01/2012	MA	Y 3 0 2012
DIRECTOR'S SIGNATURE		Counc	il District affo		
110 all 1m		Count	ii District and	ectea: "I"	
	Melody Barr	Date a	nd identificat	ion of pric	or authorizing
	713-868-8329	Counc	il action: N/A	١	•
RECOMMENDATION: Approval of an Homeless Services, providing \$310,066	Ordinance authorizing a Contra	act betw	een the City	of Housto	n and SEADOU
Tremered dervices, providing \$510,966	III State Housing Trust Funds to	or the im	plementation.	oversight	and delivery of a
The state of the s	m.		,		and donvery of a
Amount of Funding:	4040 000 00			Finance	Budget:
	\$310,966.00				-
SOURCE OF FUNDING []	General Fund [X]Grant	Fund	<u>Γ 1</u> 1	Enterprise	Fund
Home	eless Housing and Services Pro				
SPECIFIC EXPLANATION:	order treating and octates Fit	ogram r	-unus		
Homeless Services (SEARCH) to provide individuals/families with disabling conditions their income and maintain long term in management, medical care, employment (including benefits) for a full time Househousing. The following chart represents a breakdown	ons. The goal of the program is to housing stability by connecting at services and benefits. Funds ing Coordinator who will assist to	o help help help them will a path the home	omeless indivi vith necessary	duals and f	families increase s such as case
BUDGET CATEGORY	BUDGET AMOUNT		TOTAL COL	TDAGT A	
Housing Coordinator		666.00	TOTAL CON	IIHACI AI	
Homeless Prevention		300.00			\$26,666.00 \$284,300.00
Total Budget		966.00			\$310,966.00
The HCDD recommends approval of this the homeless beginning April 1, 2012 - A funds are expended. This item was presented to the Housing 2012. NR:RB:MB:PAB cc: City Secretary Legal Department Finance Department Mayor's Office	Rugust 31, 2012, (with a three mo	onth ext	ension after a	ugust 31, 2	2012) or until all
					.1
Finance Director:	Other Authorization:		Other Au	thorization	NDT
	,		, Juit Au	wwwizaliti	1.

REQUEST FOR COUNCIL ACTION TO: Mayor via City Secretary SUBJECT: An Ordinance to reinstate and amend an Agreement between the City Category Page Agenda Item, of Houston and Sterling Grove, L.P., to extend the construction completion deadline # 1 of 1 of the Sterling Grove Apartments. FROM: Origination Date Agenda Date Neal Rackleff, Interim Director 5/09/12 MAY 3 0 2012 Housing and Community Development Department DIRECTOR'S SIGNATURE: **Council District affected:** For additional information contact: Eta Paransky Date and identification of prior authorizing Phone: (713) 868-8449 Council action: 09-1345 12/16/2009 RECOMMENDATION: The approval of an Ordinance to reinstate and amend an Agreement between the City of Houston and Sterling Grove, L.P., to further extend the Approved Construction Period to end seventy-five (75) days following the Effective Date of this Amendment. Amount of Funding: Finance Budget: None SOURCE OF FUNDING: [] General Fund] Grant Fund 1 Enterprise Fund [] Other No Additional Funds Required SPECIFIC EXPLANATION: The Housing and Community Development Department is requesting Council approval to amend an agreement between the City of Houston and Sterling Grove, L.P., The amendment will reinstate the Contract and further extend the completion deadline of Sterling Grove Apartments, a 336 unit apartment complex being renovated with Federal Disaster Recovery funds. for an additional seventy-five (75) calendar days following the Effective Date of this Amendment. The extension is necessary due to multiple construction delays to: correct unforeseen issues that arose due to the age of the buildings (built in 1974); update the complex to comply with existing building codes; and HCDD's desire for the owner to upgrade the façade on Building 1 (which fronts Antoine and will put a new "face" on the Antoine/DeSoto corridor). HCDD has been aware of the issues and periodic delays throughout the course of the project, has been in constant discussion with the owner regarding the improved facade, and is of the opinion that the extension is in the best interest of the City. Of the 336 units, 100% of the units are rent restricted under both a Low Income Housing Tax Credit Program and the CDBG/Hurricane Ike Damage Recovery Program. The total development cost of the project is approximately \$14,000,000, of which City Council, in December 2009, approved \$11.943,067 for hard construction costs. The renovation/repairs will be completed within budget The project is consistent with the City's Consolidated Plan to improve and provide affordable housing in target neighborhoods. The Housing, Sustainable Growth and Development Committee reviewed this item on March 20, 2012, and no action was taken due to lack of a quorum. NR:EP:LC:SG cc: City Secretary Mayor's Office Legal Department Finance Department REQUIRED AUTHORIZATION NDT Finance Director: Other Authorization: Other Authorization:

ILIA

REQUEST FOR COUNCIL AC	TION	#12-	- 2de B
SUBJECT: Contract with Houston Center for Literacy for Professional Literacy Services	Category	Page 1 of 1	Agenda Iten
FROM (Department or other point of origin): Library Department	Origination Da	ate:	Agenda Date:/ MAY 3 0 2012
Prince Brown Lawson, Ph.D., Director	Council Distri	ct affec	ted: All
For additional information contact: (Greg Simpson, Houston Public Library 832-393-1333	Date and ident authorizing Co		
RECOMMENDATION: Approve an ordinance authorizing a contract with Houston Cen services	ter for Literacy f	or profe	essional literacy
Amount and Source of funding: Current fiscal year \$200,000; or General Fund (1000)	ut years \$1,800,	000 F	IN Budget:
It is recommended that Council approve an ordinance authorizing for the Houston Center for Literacy (formerly the Houston R \$400,000, which is the same amount authorized in previous con Year 2012. Because of an internal delay in processing the new of \$1,092.90 per day for pre-contract services provided from Feb Date of the new Agreement. Houston Center for Literacy is a nonprofit organization whose mis of literacy providers and resources to improve the literacy landscaperves more than 50,000 people at over 175 literacy sites in the grantnerships and collaborations with over 50 area non-profit organization centerships and collaborations with over 50 area non-profit organization centerships and collaborations with over 50 area non-profit organization.	EAD Commission tracts and has been contract, this a pruary 7, 2012 under the contract of the c	on). An peen burgreementil the Condition mobility area the	nnual funding is dgeted for Fiscal nt includes a fee Countersignature ilize a coalition enter annually rough
Coalition for Literacy, an association of more than one hundred ar Houston. These member organizations, known as literacy provide offering educational services geared toward the specific nee ds of Literacy's goal is to support and ensure providers' effectiveness.	nd seventy-five ers, strive to elim	literacy inate illi	sites in iteracy by
The Center's \$1,948,756 million budget comes largely from governevenues from special events. The proposed City funding repubudget and will be used to support its core activities, as well as to Program, which aids in the recruitment and development of new life.	presents 20.5% continue the Li	of the (iteracy (Center's annual Challenge Grant
The City has provided the same level of funding (\$400,000 per year	ar) since 1998.		

REQUIRED AUTHORIZATION
Other Authorization:
Kelly Dowe, Director
Finance Department

Other Authorization:

" REQUEST FOR CO	UNCIL ACTION			
TO: Mayor via City Secretary			RCA	# 9299
Subject: Approve an Ordinance Awarding a Contract to the Respondent for Vehicle Towing and Storage (Boot and Fermit Parking Program) for the Administration and Regular Department/S33-T24036	esidential	Category #	Page 1 of 2	Agenda Item
FROM (Department or other point of origin):	Origination l	Date	Agenda Date	
Alfred Moran	A == il 20	2042		
Director Administration & Regulatory Affairs Department	April 30	0, 2012	MAY	3 0 2012
DIRECTOR'S SIGNATURE	Council Distr	rict(s) affected		
For additional information contact: Don Pagel Douglas Moore Phone: (713) 837-7656 Phone: (832) 393-8724	Date and Ide Council Action	•	orior authorizii	ng
RECOMMENDATION: (Summary)				
Approve an ordinance awarding a contract to Milam Streetowing and storage (Boot and Residential Permit Parking				

ind storage(Boot and Residential Permit Parking Program) for the Administration and Regulatory Affairs Department, Parking Management Division.

	Finance Budget
No Funding Required	

SPECIFIC EXPLANATION:

The Director of the Administration and Regulatory Affairs Department recommends that City Council approve an ordinance awarding a three-year revenue/concession contract, with two one-year options to Milam Street Auto Storage, Inc. d/b/a Fast Tow for vehicle towing and storage (Boot and Residential Permit Parking Program) for the Administration and Regulatory Affairs Department, Parking Management Division (ARAPMD). The ARA Director may terminate this contract at any time upon 30-days written notice to the contractor.

The scope of work requires the contractor to provide all labor, materials, equipment, storage facility(s), transportation and supervision necessary to provide towing and storage services for the Boot and Residential Permit Parking Program by transporting delinquent vehicles located within the contract service area to a storage lot that is operated and maintained by the contractor. The contractor is required to have, and must keep current, a vehicle storage facility license that is issued by the Texas Department of Licensing and Regulation and/or authorization from the Houston Police Department, as applicable.

This Request for Proposal (RFP) was advertised in accordance with the requirements of the State of Texas bid laws. Nineteen prospective proposers downloaded the solicitation document from SPD's e-bidding website and as a result, proposals were received from the following: Milam Street Auto Storage, Inc. d/b/a Fast Tow and Bell Towing Inc. Subsequent to receipt of the proposal, contractors were contacted to determine the reason for the limited response to the RFP; potential respondents advised that this service was not in their core business plans or they did not have the necessary resources to meet the scope of work requirements specified in the RFP; therefore, they elected not to submit proposals. The evaluation committee was comprised of five members from ARAPMD with the expertise and knowledge to accurately evaluate each proposal. The proposals were evaluated based upon the following criteria:

- 1. Responsiveness and demonstrated ability to meet RFP requirements
- 2. Experience and Reputation
- 3. Service and support commitment
- 4. M/WBE Participation

	REQUIRED AUTHORIZATION	Λ
Finance Department:	Other Authorization:	Other Authorization:

Date: + 4/30/2012	Subject: Approve an Ordinance Awarding a Contract to the Best Respondent for Vehicle Towing and Storage (Boot and Residential Permit Parking Program) for the Administration and Regulatory Affairs Department/S33-T24036	Originator's Initials CJ	Page 2 of 2
-------------------	--	--------------------------------	-------------

Milam Street Auto Storage, Inc. d/b/a Fast Tow received the highest overall score

The contractor will provide towing and vehicle storage services within all areas designated as Residential Permit Parking, and will also remove and store towed vehicles that have been immobilized for non-payment of delinquent citations from other portions of the public right of way.

The terms of the contract provide that the contractor shall not release any vehicle that has been immobilized or towed unless and until the vehicle owner has paid the City all fees associated with immobilization or citations. The contractor shall be compensated directly by owners of the towed or immobilized vehicles. This contract does not require funding by the City.

M/WBE Subcontracting:

This RFP was issued as a goal-oriented contract with a 5% M/WBE participation level. Milam Street Auto Storage, Inc. d/b/a Fast Tow has designated the below-named companies as its certified M/WBE subcontractors.

Subcontractor	Type of Work	Percentage
Training of Wrecker Services (TOWS)	Training	1.25%
Saxon Fleet Services	Truck Repairs	1.25%
Navarro Insurance	Insurance	1.25%
Nationwide Testing Systems	Drug Testing	1.25%

The Mayor's Office of Business Opportunity will monitor this contract.

Hire Houston First:

The proposed contract requires compliance with the City's 'Hire Houston First' ordinance that promotes economic opportunity for Houston businesses and supports job creation. In this case the proposed contractor meets the requirements of Hire Houston First.

Pay or Play Program:

The proposed contract requires compliance with the City's 'Pay or Play' ordinance regarding health benefits for employees of City contractors. In this case, the contractor provides health benefits to eligible employees in compliance with City policy.

Buyer: Conley Jackson

		REQUEST FOR COUN	CIL AC	TION		77-	
	TO: Mayor via City Secretary	HEADEDLI OU COOM	CIL AC	HON			
•	Subject: Ordinance for the appropri	ation of \$00 oop as					
	Equipment Acquisition Consolidate	alloff of \$99,098.39 out	of the	Category #	Page1 of 2	Agenda	a Item
	\$48,623.04 out of the Fleet/Equipmer	ot Special Bayerys 5	and	1	-		
	9002) for the purchase of Cap	ital Equipment for III	(Fund				
	Management Department	ital Equipment for the	Fleet				24
	FROM (Department or other point of o	rial a V	,			<i>C</i>	7/
1	Kenneth Hoglund, Director	<u>ingin):</u>	Origin	ation Date	Agenda	Date	
- 1	Fleet Management Department		4-10-2	012	ı		
10	DIRECTOR'S SIGNATURE:				1	Y 3 0 2	.012
SH	O/M A //		Counc	il District(s) a	iffected:		
201	7 11 1/4/		ALL				
- 1	For additional information contact:		Date at	nd identificati	on of oil		
	Kim Burley / P	hone: 832-393-6920	Counci	nd identificati I Action:	on or prior a	uthorizir	ng
L	Jennifer Johnson p	hone: 832-393-6910	Country	Action:			
- 1.	RECOMMENDATION: (Summany)						
- 1	Approve an ordinance authorizing i	the appropriation of the	0 000 0				
- 10	Consolidated Fund (Fund 1800) and \$4	18 623 04 out of the Flori	9,098.39	out of the	Equipment	Acquisit	ion
	Consolidated Fund (Fund 1800) and \$4 or the purchase of capital equipment for	or the Floot Management	Equipme	ent Special Re	venue Fund (Fund 90	02)
		and ricet Management I	Jepartm	ent.			,
1	Appropriation Amount - \$147,721.43			Finance	Budget:		
9	99 098 30 - Equipment Application						
\$	99,098.39 - Equipment Acquisition Fu	ind (Fund 1800)					
1 \$	48,623.04 - Fleet/Equipment Special 147,721.43 - Total Appropriation	Revenue Fund (Fund 900	2)				
1	PECIFIC EXPLANATION						1
1 =	PECIFIC EXPLANATION:						
١	he Fleet Management Department reppropriation of \$99,098.39 out of the	ecommends that City Co	ouncil ar	oprove an or	dinance author		
=	opropriation of \$99,098.39 out of the leet/Equipment Special Revenue Fun	Equipment Acquisition F	und (Fu	nd 1800) and	I CAR ESS DA	onzing tr	1e
	eet/Equipment Special Revenue Fun anagement Department that will be pur	d (Fund 9002) for the p	ourchase	of capital e	ι 440,023.04 Quinmont for	out of tr	16
'''	anagement Department that will be pur	chased in separate procu	rements.	, or outstar e	darbinetit tot	ine Fle	et
''	ne capital equipment purchase includes	the following equipment:					- 1
l w	heel Balancers: 3 Lagor guided haves						- 1
an	<u>heel Balancers:</u> 3 Laser guided harmo nount of \$15,957.15 from the Equipmer	nic wheel balancers and p	arts, 220	0v/1PH; 28MN	will be purch	asad in t	ha
	nount of \$15,957.15 from the Equipmer	nt Acquisition Consolidate	d Fund (Fund 1800).	pulot,	4004 111 1	116
Tir	e Changers: 3 Air nowered tire change						
be	e Changers: 3 Air powered tire chang purchased in the amount of \$17,370.2	ers, x-series rim clamp, p	edal acti	uated, bead lo	osener and b	asic kit v	vill
1		and adaption Acc	uisition (consolidated I	-und (Fund 18	300)	1
Dia	Ignostic Machines: 2 Diagnostic inct				•		
am	ount of \$14,900.00 from the Equipmen	t Acquisition Consult to	de emis	sion testing w	ill be purcha:	sed in th	ne l
l	• •	Taranta Contoonaateo	i una (r	una 1800).			- 1
Lift	1 Lift, 2-post, electric/hydraulic, 10,00 ach column, arm restraints and single	O lbe canacity assessed					- 1
in e	each column, arm restraints and single	point look releases its	al, above	ground, two	full stroke cyli	nders on	e
the	each column, arm restraints and single Equipment Acquisition Consolidated For	point lock release will be	purchas	ed in the amo	ount of \$11,68	6.00 from	n l
		(- 1
<u>Jac</u>	k: 1 Hydraulic jack, mobile column, acity each will be purchased in the am	72 000lbg .com;					- 1
cap	acity each will be purchased in the am	ount of \$22 072 on face	et, set	of four (3) co	lumns with 1	8,000 lb	sl
(Fu	acity each will be purchased in the am nd 1800).	odite of \$32,973.00 from t	ne Equip	oment Acquisi	tion Consolida	ited Fund	d
							- 1
Wel	<u>der:</u> 1 arc welder, gasoline engine d hased in the amount of \$6,212.00 from	riven electric ara 44 aas	\ <u>~</u> #*:				
purc	hased in the amount of \$6,212.00 from	the Foundary Application	watts p	реак, 9500 w	atts continuou	s will be	•
		Edmbing if Acdnisitio	ii Conso	lidated Fund (Fund 1800).		
	R	EQUIRED AUTHORIZATI					
Fina	nce Department:	ner Authorization:	UN	1 0 :-			7
		or numerization:		Other Autho	rization:		7
((\mathcal{U}	9/11/11/4/ E					1

Date	ruichase (Ordinance for the Capital Equipmer	ne Appropriation	of Funds to	Originator's	Page 2 of 2
A: 0 1111	DENGINIEN					
and progra Fund (Fund	oner Recycler: mmable will be 9002).	6 Automotive re e purchased in th	covery/recycling/ e amount of \$27	recharging air c 7,623.04 from th	onditioning recycle Fleet/Equipme	cler units, automatic nt Special Revenue
Diagnostic :	System: 2 Inte	egrated diagnostic nic toughbook, VC	systems (IDS), v	ehicle measurer	nent module (VN	1M), communication

<u>Diagnostic System:</u> 2 Integrated diagnostic systems (IDS), vehicle measurement module (VMM), communication module (VCM 2), Panasonic toughbook, VCM wireless, LAN module, software and cables will be purchased in the amount of \$21,000.00 from the Fleet/Equipment Special Revenue Fund (Fund 9002).

The funding for this equipment is included in the adopted FY12 Equipment Acquisition Plan.

Larry Benka Contract Administrator Fleet Management Department

TO: Mayor via City Secretary	NCIL ACTION			
Subject: Formal Bids Received for Concrete Bonoir Consideration			RCA	\# 9297
Subject: Formal Bids Received for Concrete Repair Service Departments S50-C23560	es for Various	Category # 4	Page 1 of 2	Agenda Item
FROM (Department or other point of origin):				40
Calvin D. Wells	Origination D	ate	Agenda Date	1 /
City Purchasing Agent Administration & Regulatory Affairs Department DIRECTOR'S SIGNATURE	May 03,	2012	MAY 3	3 0 2012
For additional information contact:	Council Distri All			
Jacquelyn L. Nisby Phone: (832) 393-8023 Phone: (832) 393-8726 RECOMMENDATION: (Summary)	Date and Iden Council Action	tification of p	rior authorizin	g
			Finance Budge	
Maximum Contract Amount: \$5,300,345,00		1	- mance Dudge	t
Maximum Contract Amount: \$5,300,345.00			a mance budge	t
55,163,265.00 - Fire Consolidated Construction Fund (4500 137,080.00 - General Fund (1000) 5,300,345.00 - Total) CIP No. C-000	0089		t
55,163,265.00 - Fire Consolidated Construction Fund (4500 137,080.00 - General Fund (1000)	approve an ord	linance app	Oropriating \$3	00,000 00

This project was advertised in accordance with the requirements of the State of Texas bid laws. Forty prospective bidders viewed the solicitation document on SPD's e-bidding website and four bids were received as outlined below:

Company 1. Times Construction, Inc.	Total Amount
 Spring Equipment Company, Inc. ISI Contracting Company, Inc. Total Contracting Limited 	\$ 5,300,345.00 \$ 6,710,326.64 \$ 7,454,725.00 \$10,496,390.00

Due to the disparity between the bids, representatives from the Strategic Purchasing Division and the
General Services Department met with the president of Times Construction, Inc. to discuss their bid
prices and review the scope of work for this project. Times Construction, Inc.'s president stated that
its bid includes all costs associated with performing the work called for in the bid specifications. Based
on the aforementioned, the Strategic Purchasing Division and the participating departments are
confident that the recommended company can perform the specified work for the price bid.

Finance Department:	REQUIRED AUTHORIZATION Other Authorization:	Other Authorization:	a

Date: Subject: Formal Bids Received for Concrete Repair Services for Various Departments S50-C23560 The scope of work requires the second of the scope of work requires the second of the second of the scope of the second of th	Originator's Initials AL	Page 2 of 2
--	--------------------------------	-------------

The scope of work requires the construction contractor to furnish all labor, equipment, materials, supervision and transportation necessary to repair and construct all types of concrete structures at various locations within the City. This contract will be used for scheduled maintenance, emergency repairs and new installations, as necessary. Materials and workmanship for this project are warranted for one year upon completion and acceptance of each work order.

Hire Houston First:

The proposed contract requires compliance with the City's 'Hire Houston First' ordinance that promotes economic opportunity for Houston businesses and supports job creation. In this case, the proposed contractor meets the requirements of Hire Houston First.

MBE and SBE Subcontracting:

This invitation to bid was issued as a goal-oriented contract with a 14% MBE and an 8% SBE participation level. Times Construction, Inc. has designated the below-named companies as its MBE and SBE subcontractors.

Basalina Pavina ana a	048.30 MBE 1 027.60 SBE	
-----------------------	----------------------------	--

The Mayor's Office of Business Opportunity will monitor this contract.

Pay or Play Program:

The proposed contract requires compliance with the City's 'Pay or Play' ordinance regarding health benefits for employees of City contractors. In this case, the contractor has elected to pay into the Contractor Responsibility Fund in compliance with City policy.

Buyer: Art Lopez

Estimated Spending Authority				
Department	FY 2012	Out Years	Total	
General Services	\$300,000.00	\$4,863,265.00		
Solid Waste Management	\$0.00	\$ 137,080.00	\$5,163,265.00	
Grand Total	\$300,000.00		\$ 137,080.00	
	1 4000,000.00	\$5,000,345.00	\$5,300,345.00	

TO: Mayor via City Secretar	REQUEST FOR COUNC	IL ACTION		
SUBJECT: Two ordinances				DOA #
or going Service & Assessmen	approving and adopting an update t Plan for and on behalf of the Lama istrict No. 2 covering the	d Category #	Page 1 of 1	RCA#
Terrace Public Improvement D	interior and on benair of the Lama	ri ·	30.011	Agenda Item#
Redovelars and appropriating fund	istrict No. 2 covering the years 2012 s for payment to St. George Place	-		111
Redevelopment Authority.		•		41 + 111
FROM: (Department or other p	oint of origin):	Originatia 5		11 41
Chief Development Officer		Origination D	ate	Agenda Date
DIRECTOR'S SIGNATURE:		5/23/1	0	MAY 3 0 2012
- STOCIONALDAE.	\mathcal{O}_{i}	Council Distri	oto official i	2012
	// . /	G	cis affected:	
1	CK_			
For additional information cont	act:			
I vaibii de reou	Phone: (832) 393-0985	Date and ident	ification of pri	or authorizing
Jennifer D. Curley	Phone: (832) 393-0981	TOUGH ACTION	. rces 1995_n11	21 0/0/0c
	(== / 000 000 /	UU. 140. 1990-767	9/7/00 O-1 1	
		2003-0508 5/28/03	Ord No. 2001	5-0432, 4/30/03; Ord. No.
		9/29/04; Ord. No. 20	05-0926 & Ord. No	07 & Ord. No. 2004-1008, 0. 2005-0927, 7/27/05; Ord.
		0873 & Ord No. 200	9 0074 40/04/25	3/12/0/; Ord. No. 2008-
		Ord. No. 2009-0755	9/10/00: 0	Old. No. 2009-0754 &
RECOMMENDATION: (Summary		9/40/44		0. U[0] No. 2011 ocze
I Hall City Council adopt the	,			Manager 1 1 1 1 1 1 1 1 1 1 1 1 1 1 1 1 1 1 1
behalf of the Lamar Terrace	dinances approving an updated of Public Improvement District No. 2 to St. George Place Redevelopmer	ngoing Service	& Assessme	nt Plan for and an
appropriating funds for payment	to St. George Place Redevelopmer 23	covering the	years 2012 t	hrough 2021: and on
Amount of Funding: \$215,046.2	23	nt Authority.		modgii 2021, and
L		F	inance Budge	
SOURCE OF FUNDING:	General Fund [] Grant Fund			
[X	Other (Specify) Lamar Terrace PID	[] Enter	prise Fund	
SPECIFIC EXPLANATION:	TOTAL COLUMN	140. 2, Fund /5	08	
"PID") No. 2 to	ed a resolution for the establishment overnent projects and maintenance ser	•		
for a Memorandum of A	ovement projects and maintenance cor	of the Lamar Te	rrace Public In	nprovement District
Place Zone) (the "Zono") 4-	The City and the Board	of Daimana	_ our orun	I hetrops ago adulted
(Ine "Agreement") the garden	"" directions of the PID (Index a Ein	anai-10	Tallo itallinel	Une (Saint George)
I UIE ZONE linder the 1007 tage	The Authority /the	4 A . 14h a	3 - Smort app	ioved in April 2003 I
associated with the Dina o-	" '9' Coment allows the City to have co	looted DID	- no nou to full!	i life obligations of I
code, City Council is required to app	Agreement allows the City to pay co Assessment Plan (the "Plan"). In accordance an annually updated Plan for pur I improvements for the Western Rede	dance with Char	oter 372 of the	Local Government
approved Plan and a 2005, the capital	I improvements for the Western Bode	poses of determ	ining the annua	al assessment rate
, , , ,	or obligation were approved by the City C	Our all to A	was peen col	ripleted. The last I
I Ine Plan is horoby		3		1
maintenance services), as approved	he budget year 2012 (public safety, by the Board of the Authority and the a were billed in the 2011 property tax bill	administration of	f douglamme	
(\$0.07/s.f. of each lot). Assessments	by the Board of the Authority and Author	Zone. There has	been no chan	regulations, and
lilese Ordinances will 4) is	o billed in the 2011 property tay hill	Cond barrie	TO CHAIL	ye iii assessmenti
Authority and the Zoneand 2) appropriate No. 2 Fund, for payment to the	priate the sum of \$215.046.23 from	en previously im	plemented by	the Board of the
District No. 2 Fund, for payment to the	Authority in accordance with the Plan	Fund 7508, Lam	ar Terrace Pu	blic Improvement
CC: Marta Crineio Agondo Di	and the fian.			The state of the s
cc: Marta Crinejo, Agenda Direct Anna Russell, City Secretary	or			
David Feldman, City Attorney				
Deborah McAhee Soniar As	'			
Deborah McAbee, Senior Ass	sistant City Attorney			
Other Authority	REQUIRED AUTHORIZATION	v .		
Other Authorization:	Other Authorization:			
•	······································	Other Autho	rization:	

EXHIBIT A

UPDATED SERVICE AND ASSESSMENT PLAN FOR YEARS 2012-2021 LAMAR TERRACE PUBLIC IMPROVEMENT DISTRICT NO. 2

1. Introduction

This Service and Assessment Plan (this "Plan") is prepared in conformance with Chapter 372, Texas Local Government Code, and pursuant to City of Houston Resolution No. 95-121, which created the Lamar Terrace Public Improvement District No. 2 (the "District"). This Plan covers years 2012 through 2021.

2. Boundaries

The boundaries of the District are coterminous with the boundaries of Reinvestment Zone Number One, City of Houston, Texas, as more fully described on the map attached hereto as Exhibit A.

3. The Project

The project to be carried out by the District consists of Supplemental Services.

4. Supplemental Services

A. Description of Supplemental Services

The Supplemental Services consist of special services that will confer benefit on all property in the District as follows:

- (i) Public Safety contract services
- (ii) Administration of Development Regulations within the Zone
- (iii) Board Management
- (iv) Annual maintenance services
- (v) Cost of administration and operation of the District related to the provision of Supplemental Services

B. Apportionment of Costs; Supplemental Services

It is hereby found that the Supplemental Services will benefit every lot or parcel within the District; therefore, the Supplemental Services assessment is established as an assessment of \$0.07 per square foot of each lot annually. The assessment assumes a 95 percent collection rate of the payment of assessments.

5. Annual Plan Budget

Year one of this Plan begins January 1, 2012. The following constitutes the annual budget for the District Improvements for each of the ten years of the Plan, unless amended in accordance with Chapter 372, Texas Local Government Code.

SUPPLEMENTAL SERVICES

Revenue:

Supplemental Service Assessment Levy Interest Earned on Temp. Investments	\$ 225,000
Permit Revenue	60
PID Funds on Hand	1,000
Total	18,103
	\$ 244,163

Expenses:

Public Safety Services; Enhanced Enforcement of Building, Health and Sanitation laws by the Zone; Landscape Maintenance; Utilities; Insurance; Administration of the Development Regulations of the Zone; and cost of Administration and Operation of the District related to the Provision of Supplemental Services

Total Supplemental Assessments and Permit Expenses Planned Reserve	\$ 238,632
	\$ 5,531

6. Notice, payment and collection of assessments

A. Notice and payment provisions

The Supplemental Services Assessments will be made each year, and each annual assessment for Supplemental Services shall be identified with a particular assessment year, concurrent with the City's tax year. The Supplemental Services Assessments will be paid annually and may not be financed or paid in installments.

The unpaid annual assessment on a lot or parcel must be paid at the time of the sale or transfer of any lot or parcel. The assessment plan contemplates the City may adjust the assessment annually to reflect the actual collection of assessments in the District, which may represent an increase if the collection of assessments is less than 95 percent, or a decrease if the collection of assessments is more than 95 percent.

Notice of each levy of assessment is to be given as provided by Chapter 372, Texas Local Government Code. The assessment levy statement setting forth all assessments levied by the District shall be sent to each property owner in the District.

B. Collection and delinquency

The payment of any annual assessment becomes due and payable to the City of Houston when mailed and is delinquent on the next-following February 1 or, if the assessment bill is mailed to the landowner after January 10 following the year for which the assessment is levied, the delinquency date is postponed to the first day of the next month that will provide a period of at least 21 days after the date of mailing.

Delinquent installments of the assessment shall incur interest, penalties, and attorney's fees in the same manner as delinquent ad valorem taxes of the City of Houston. The owner of the assessed property may pay at any time the entire assessment then due on each property, with interest that is accrued on the assessment, or any lot or parcel.

A lien will be established against the property assessed effective as of the date of the ordinance levying the assessment, privileged above all other liens, including prior mortgage liens, to the extent allowed by Section 372.018(b) of the Local Government Code. The assessment lien shall be perfected immediately as to the entire assessment, but may be executed only with respect to the amounts then due or past due for current or prior installments or final payment. Assessments are personal obligations of the person owning the property assessed in the year an installment payment becomes due, and only to the extent of such installment(s). Failure of an owner to receive an invoice shall not relieve the owner of the responsibility for the assessment.

7. Exempt jurisdictions

The payment of the costs of the project attributable to the lots or parcels within the District owned by the Houston Independent School District ("HISD") on the effective date hereof shall be determined by contract with HISD providing for the conveyance of certain rights of way and other good and valuable consideration, the sufficiency of which is hereby acknowledged. No further payment by HISD with regard to the project is required hereunder. There is no municipal or other exempt property within the District.

8. Management of the District

Management and administration of the District shall be provided by the Board of Directors of Reinvestment Zone No. One, City of Houston, Texas (the "Board"), under the terms of a Memorandum and Agreement between the City and the Board. The Board may subcontract such portions of its obligations to the Saint George Place Redevelopment Authority as may be reasonably required.

TIRZ Tax Year 2011 School District Increment: Houston, Aldine, Humble and Spring independent School Districts

_				_		ſ		ŀ	
*	TIRZ	Fund #	ISD and CCD Payments Received (1)	Affordable Housing Transfer to Fund 2409	Affordable Housing ISD & CCD Admin.		ISOs for Educational	to the Redevelopment	
-	1 Lemar Terrace	7512			DUDL IELENDO OF BANKET		Facilities (3)	Authorities	Park d
\top	East and West		\$ 1,152,390,17	394 120 08		8			
7	2 Midtown	7550	7.595 406 41	1	•	į	344,835.08	\$ 398,425.03	3 St. George Place RA
	Original		2	Alva	00:000'cz	3	\$ 2,237,008.40	••	5,333,400.01 Midtown RA
7	Annexed		B/:001740'n				\$ 1,985,278.81		
~	3 Market Square	74.6.1	(3),/44,63				\$ 251,727,59		
⇈		1	5,2	X.	\$ 25,000.00	8	2.3		
-	Anevad		\$ 741,891.72		\$ 12,500,00		2 200 201		4,657,313.71 Special Pay Instruction #1
Ť	4 Village Frontiere	L			12,500 00		,	• •	
+		25	\$ 9,538,465.03	\$ 3,122,894.77	25 000 00	£		2,462,886.45	
	Original		\$ 823,639.20		3		9Z0/0/2000		·
+	Annexed		\$ 8,714,825.83		12,000.00				
하	5 Memorial Heights	7553	\$ 911.931.68	4//4		6	\$ 5,849,090,65		
ӛ	6 Eastside	7554		Ī	00.000,62	\top	\$ 409,389.75	\$ 477,542.13	Memorial Heights RA
×	7 OST/Almede	7555	2	1		ヿ		•	No Democratic
	Occinion	L	0/2	¥¥	\$ 25,000.00	8	\$ 719,332.08	8	860 664 09 Octavia
\dashv	Annexed		851,808,45				\$ 342,192.95		OS II ANTIBODE KA
8	8 Guffgate	75.56	1/9/0/50				\$ 337,139,13		
-	O. Control	3		ΥN	\$ 25,000.00	8	\$ 256.815.66		
_			299,203.48				£ 160.004.2		OLE, 148.57 Guingate KA
 	Dexeuv	1	\$ 294,761.55						
4	South Post Oak	7557	\$ 336,710.65	4/X	3	6			
#	10 Lake Houston	7558	\$ 9.262.916.24		00:000 57	1		\$ 122,623.23	122,623.23 South Post Oak RA
	Original (Humble ISD)		\$ A \$12 600 pp			+	\$ 9,282,916.24	•	Special Pay instructions #2
	Annexed		4 200 700 20				\$ 6,512,506.88		78 0150000
-+	hrough	962/952	36 1807 1907 1				1,286,780.36		
의	11 Greenspoint	7559	\$ 2 777 276 07			7	\$ 1,461,629.00		
	Aldine ISD		13.0001.001.0	¥N.	\$ 50,000.00			\$ 3723 735 27	O Taiwan O
	Spring ISD		333 056 00		25,000.00		N/A	7	charges hay area ucasons as
-	NHMCCD		00.000		\$ 25,000.00	8	WA	\$ 208.056.00	
의	12 CityPark	7580	408 892 24	T		6			
의	13 Old Sudh Ward	7561	+-	Ϋ́Α	25,000.00	8	\$ 182,583.34	\$ 199 098 87	199 098 87 City Dark DA
띄	14 Fourth Ward	7562	+		25,000.00	8	124,528.88	\$ 62,448.93	62.446.93 Old State Ward DA
퓌	15 East Downtown	283	4 062 864 60	6,185.69	25,000.00	83	749,890.09	\$ 968 759 82	968 759 82 Special Designation
크	16 Uptown	35	20,100,200,1		25,000.00	8	352,021.56	\$ 675,829.48	675 829 46 Fact Country 0.0
Ę,	18 Fifth Ward	7566	10000000		\$ 25,000.00	8	3,744,054.78	\$ 7.434 108 SK Harman DA	Haters DA
흿	19 Upper Kirby	75.67	S 200 207 F		\$ 25,000.00	8	77,226.49	126 070 84	126 070 84 EAN WAY
_	Total		78,497,041,1		\$ 25,000.00	8	398,981,69		LIN WAND KA
			30,946,386.09 \$	4,111,198.42	425,000.00	*	27.788.931.23		tot account upper Kirby KA
i	The table sets forth several newsers	Manney M	Section 2. 1. 1. 1. 1. 1. 1. 1. 1. 1. 1. 1. 1. 1.					44,341,406.44	

The fabbe sets forth several requested appropriations: a) recently deposited fax increments received by the City from participating jurisdictions; b) transfers into Fund 2409 for the one-third affordable housing set-aside; c) transfer amounts into the General Fund for costs espociated with the administration of the zones; and e) perments to the various redevelopment authorities, or payments made directly to TIRZ

Special Pay Instructions #1 Payment to HHFC for Rice Hotel Payment to Main Street/Market Square RA Special Pay Instructions #2 Pay to Humble ISD for Educational Facilities

Special Pay Instructions £3 Educ Facilies - Adine ISD Educ Facilies - Spring ISD RA Net Incoment Total Payment to Greeter Greenspoint RA

1,179,926,42 Held in eacrow with \$11-Greenspoint RA 208,996,00 2334,892,69 3,723,735,27

1) ISO is independent School District and CCD = Community College District
2) Per the Houston, Humble, Addres and Spring ISO Interiocal Agreements, there is a \$25,000 maximum for administrative fees.
3) Per the Houston Excitation and Spring ISO Interiocal Agreements, there is a \$25,000 maximum for administrative fees.
4) Meldown necessare sincered in the Houston ISO and Humble ISO Interiocal Agreements in which the increment is paid to the administration of administration for its formation in and aleased to affortable Housing in returned for payments to Westacke Housing Sets (St.) 5. All Housing Sets (St.) 5.

•

TO: Mayor via City Co	REQUEST FO	R COUNCIL A	CTION		
TO: Mayor via City Secretary					RCA#
SUBJECT: Ordinance appropriate increment revenues rec	riating \$67,192,791.64 i	n Category	#	Page	Agenda Item#
authorizing the transfer of tax	elved by the City and	d		1 of <u>1</u>	gonaa iteiii#
Tarious fullus allu in the rade	Valanmant authoriti	1 .			
Derian of the lax incremen	of Doingoods and T	ור			
[\ '''\23) pursuant to their Tri-	Party Agroomonto	3			1
1 10 iv. (Department or other no	int of origin).	Oninia			4
Alialew F. ICKEN	<u> </u>	Origination	1 Date		Agenda Date
Chief Development Officer		5/23	/12		1
DIRECTOR'S SIGNATURE:					MAY 3 0 2012
	/ ,	Council Dis	stricts affecte	ed:	
For additional information conta					
a dualitional information conta	ct:	Date and id	entification o	of prior author	orizing Council
Ralph De Leon	Phone: (832) 393-0985	I TOUGHT. OIG.	NO ISSENTANCE	1//17/06 O-1 N	100-
Jennifer Curley	(832) 393-0981	04/22/98, Ord 1	Vo. 1998-0681 o	9/10/00 0 12/17	/9/, Ord. No. 1998-0301,
	(002) 090-0901	No. 1999-0923,	08/25/99, Ord. N	lo. 1999-1341, 12	. 1999-0486, 05/19/99, Ord 2/15/99, Ord. No. 1999-138
		No. 2000-0358	05/10/00 Ord N	0/0//00, Ora. No	. 2000-0240, 04/05/00, Ord
		07/19/00, Ord N	10 2000-1110 1	0. 2000-0597, Ut	5/28/00, Ord. No. 2000-066;
		12/17/01, Ord, N	lo 2002-0406 04	2/12/02 0 1 1	1/23/U1, Ord. No. 2001-1176
		No. 2002-1145	12/11/02 Ord No	7 12/02, Old. No.	2002-0709, 07/31/02, Ord.
RECOMMENDATION: (Summary)		***************************************	U. 2000 02 12, U.	VIIVUS UM NA	2000 1271 12/00/00
City Council approve an ordinance authorizing the transfer of tax incre	e appropriating \$67,192.7	791.64 in tax	increment re	Nonue -	
authorizing the transfer of tax incre TIRZs pursuant to their Tri-Party Agi	ement revenues to various	funds and to	the redevelo	nment autho	rived by the City and
Paradam to their Thi-Farty Agi	reements.			provide addition	andes on benan of the
Amount of Funding: \$67,192,79	1 64				
COURCE OF THE					
	General Fund [] G	rant Fund	[] Ente	rprise Fund	
SPECIFIC EXPLANATION:	(Specific) \$67,192,791.6	4 from variou	us TIRZ fund	ls (see attac	hed spreadsheet)
The appropriation of \$67,192,791 for various TIRZs. As set forth	64 results from tour in a				
for various TIRZs. As set forth Affordable Housing Fund pursua	in the attached care	rement rever	nues receive	d in Tax Ye	ar 2011 by the City
Affordable Housing Fund purgua	nt to the Oill Time	$\varphi_{z,0}$	55,010.04 W	III de transt	erred to the City's
authorities: \$3,114,250,63 will	ho transformed to	, rigi comen	s with the i	IKZS and t	heir redevelonment
authorities; \$3,114,250.63 will \$61,123,524.97 will be paid to the TIRZ Fund for approved project co	e various redevelonmer	General Fi	und for lif	RZ Adminis	trative costs; and
TIRZ Fund for approved project co	ests.	it authornies	on benair d	of the TIRZs	or retained in the
				÷	
					1
cc: Marta Crinejo, Agenda Direc	nto				
Anna Russell, City Secretary	JUI ,				
David Feldman, City Attorne	W				
Deborah McAbee, Senior As	y Sistant City Attornov				
	REQUIRED AUTH	ODIZATION			
Other Authorization:	Other Authorization:	URIZATION	04.		
	/ MUNONZALION:		Other Auth	orization:	
					1

Π		Т												
-	# TIRZ Name		Jurisdictio Code	- 1	nd#	City Increment		Affordable Housing Transfer to Fund 240	9	City Admin. Fee Tra			mount	
ŀ	Torrace		577	75	512	\$ 1,275,431	86	\$ 425,143.9	5	1.		Due to Redev. A		Payee
ŀ					550	\$ 6,211,814	80	N/A	-		771.59	7 50,0	16.32	St. George Place RA
- 1	Original	- 1	581&582	1		5, 200, 449	.23			1,	90.74	\$ 5,901,2	24.06	Midtown RA
	Annexed	- 1	593		- 1	1,012,942				1	022.46	4,940,4	426.77	
⊢	Annexed		312	\bot		(1,576.				50,6	647.12	962,2	295.27	
-	3. Main St./Market Sc	quare		75	51	\$ 7,534,506.		N/A			(78.84)	(1,4	197.98)	
	Original		575			402,865.		N/A		\$ 376,72	25.32	\$ 7,157,78	81.03	Special Pay Instructions #1
- 1	Annexed	- 1	576			6,341,407.	i			20,1	43.30	382,7	22.65	7
- 1	Annexed	- 1	260	1		790,232	- 1			317,0	70.40	6,024,3	37.51	
L	Annexed		936			790,232.	,,			39, 5	11.62	750,7		
1	Village Enclave	T		755	2 \$	5 204 000 0	. +	_			·		- 1	
- [Original		579	1	- 1	7,020.2		\$ 1,763,676.40		\$	-]	\$ 3,527,35	281	Special Country III
L	Annexed	- 1	578	1		466,350.7	- 1	155,450.24			.]	310,90		Special Pay Instructions #2
5	Memorial Heights			1 700	+	4,824,678.4		1,608,226.16			.		- 1	
	Original		600	755	3 \$	1,771,187.4	<u>' </u>	N/A		\$ 88,559	9 37	3,216,45 \$ 1,682,628		
-	Annexed	- 1	583			1,663,447.1	9			\$ 83,17		- 1,002,020		Memorial Heights RA
1	Annexed	- 1	935			78,490.9	5				- 1	,,000,27		
1	Annexed		307			29,249.20	,		- 1	5 1,46	- 1	, ,,,,,,	- 1	
	Eastside	$-\!$	309		\bot	_			- 1	1,40. \$	2.46	27,786	5.80	
			584	7554	5	-	T	N/A	1		- 1	<u> </u>	-	
14	OST/Almeda			7555	\$	4,796,625.26	\top	N/A	_		- 3		- N	o payment.
	Original		586			3, 169, 262, 50				239,831	.27 \$	4,556,793	99 0	ST Almeda RA
	Annexed	- 1	587			1,627,362.76				158,463	- 1	3,010,799	.37	
H	Annexed		573				- 1			81,368	14	1,545,994	.62	
8.	Gulfgate			7556		\$383,574.05	_		+		-		.	
	Original		588		1		+-	N/A	- \$	19,178.	70 \$	364,395.3	35 G	ulfgate RA
\sqcup	Annexed	- 1	595		1	144,949.46				\$7,247.	47	\$137,701.		
9.5	South Post Oak		589	7557	s	238,624.59	-			\$11,931.	23	\$226,693.	- 1	
10. L	ake Houston		+		+	303,442.30	-	N/A	\$	15,172.1	12 5			
П	Original		585	7558	\$	3,284,813.41	-	N/A	S	164,240.6				uth Post Oak RA
	Annexed	ı	- 1		1	2,362,245.68				118,112.2		3,120,572.7		ecial Pay Instructions #3
П	Annexed (2011)	1	580			922,567.73				46, 128.3	- 1	2,244,133.4	- 1	
11. G			926			-				40,720.3	"	876,439.3	14	
	reater Greenspoint			7559	\$	2,884,929.68		N/A	s	144 246 4	1-	-	+-	
_		1 5	91	7560	\$	269,773.79		N/A	S	144,246.4		2,740,683.20	-	ater Greenspoint RA
_	ld Sixth Ward	5	92	7561	\$	893,095.00	s	297,698.33	5	13,488.69		256,285.10	City	Park RA
14.150	ourth Ward			7562	\$	1,298,068.60	\$	373,626.36 (1	_	44,654.75		550,741.92	Old	Sixth Ward RA
	Original	5	99			\$1,298,068.60	1	373,626,36	-	84,065.93	_	840,376.31	Fou	rth Ward RA
-	Annexed	9:	37		\$			373,020,30		84,065.93	3	\$840,376.31		
15. Ea	st Downtown			7563		\$1,181,494.09	_		┼			•		
	Original	59	96		\$	720,501.89	1-	N/A	\$	59,074.70	_	1,122,419.39	East	Downtown RA
4	Annexed	93	38		\$	460,992,20	1			36,025.09		684,476.80		
6 Up	town		7	7564	·	\$11,613,609,80	 			23,049.61		437,942.59	1	
1	Original	59			\$		├	N/A	\$	580,680.49	\$	11,032,929.31	1	AD Development A. W. W.
\perp	Annexed	29	1	- 1	\$	11,514,549.96	l		\$	575,727.50	\$	10,938,822.46	1000	wn Development Authority
7. Mei	morial City	1			•	99,059.84	<u> </u>		\$	4,952.99	s	94,106.85		
- 1	Original	97		565		\$7,208,392.99	<u> </u>	N/A	_	\$360,419.65				2100
1	Annexed (2011)	!	ı	1:	•	7,208,392.99			\$	360,419.65		\$6,847,973.34	wemo	onal City RA
	Ward	92			\$	-			\$,.,5.05	s	6,847,973.34	1	
1	Original	594		566 \$		231,390.32			\$	11,569.52	-	340.000 ==		
	Annexed	572		3		231,360.42				11,568.02	•	219,820.80	Fifth V	Vard RA
	er Kirby			5		29.90				1.50		219,792.40		
	thwest Houston	598		67 \$		6,247,372.81		N/A	\$	312,368.64		28.40		
	ty/Near Northside	994		68 \$		4,260,929.10			; ;			5,935,004.17	Upper	Kirby RA
		794		69 \$		236,005.61	\$	-	<u>. </u>		\$	4,047,882.64	Southy	vest Houston RA
	nd Woods	795	75	70 \$		15,305.20			<u>. </u>	11,800.28		129,334.33	lardy	Place RA
ınami	sburg (2011)	925		5		. 1		N/A		765.26		14,539.94 L	eland	Woods RA
	Total			\$		67,192,791.64					\$			

Special Pay Instructions #1
Payment to HHFC for Rice Hotel (original zone)
Payment to Main Street/Market Square RA 382,722.65 Total to Main Street/Market Square 6,775,058.38 7,157,781.03

Special Pay Instructions #2
Payment to HISD for West Side HS
Witholding for TIRZ Admin costs

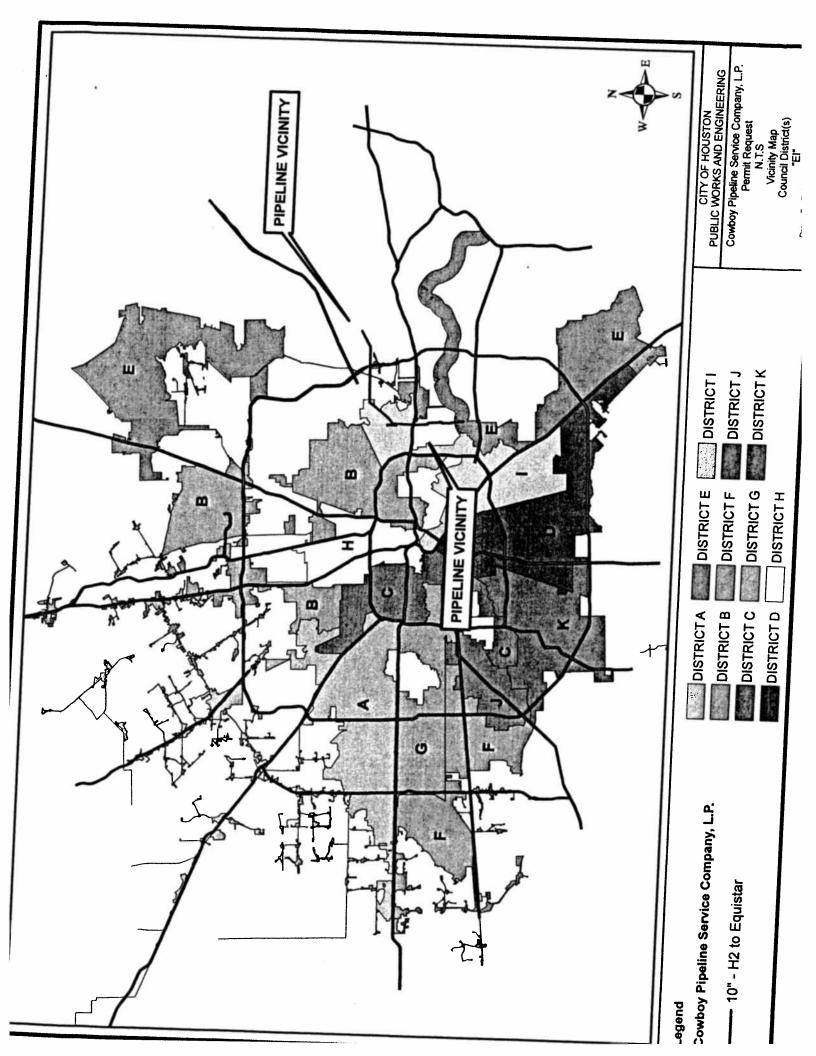
3,527,352.81

Special Pay Instructions #3
Payments are for project costs, developer reimbursements, and debt service; invoices submitted at a later date and paid by Economic Development (in house)

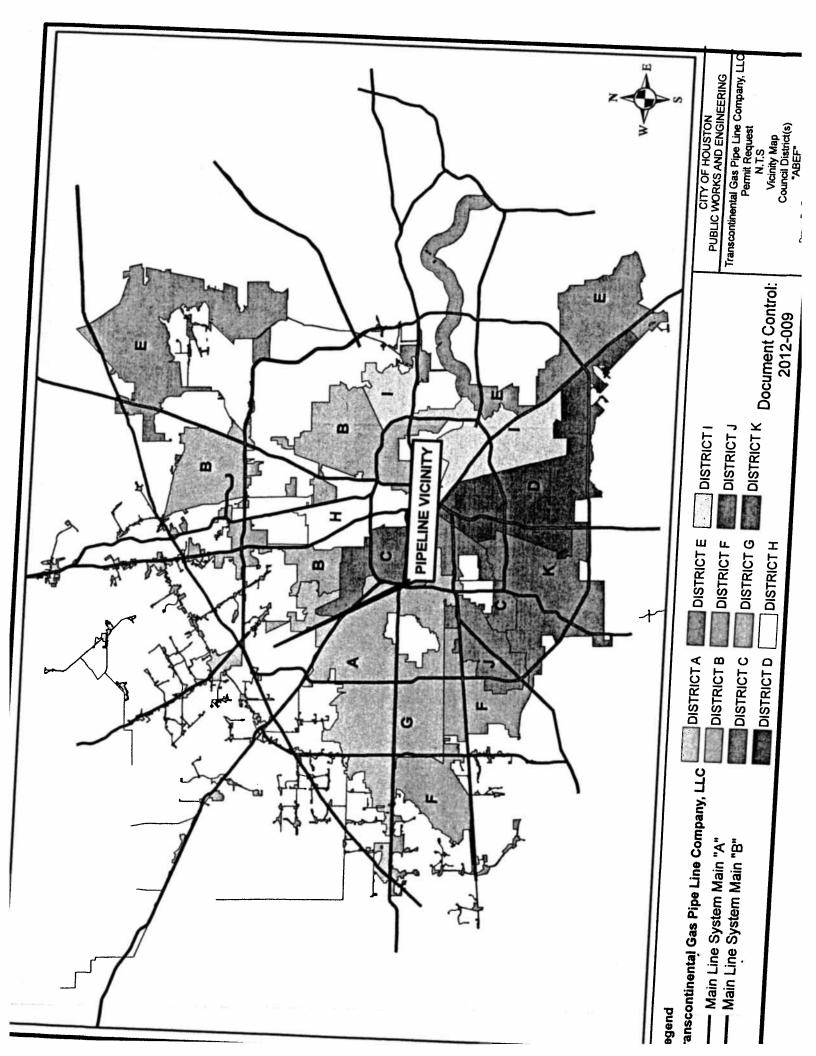
1) 2/3rds of Fourth Ward's affordable housing setaside is retained by Fund 2409; 1/3rd of the zone's affordable housing setaside is transferred to the Redevelopment Authority for the zone's affordable housing program.

TO: N	/layor via	City Secretary	DEST FOR CO	JNCIL ACTION		DCA #20000
SUBJ		e'r		Category #	Page	RCA #20RPS1
Ordina	ance to is	sue a pipeline permit to	Cowboy Pipeline	e Juicgory #	raye	Agenda Item#
Service	e Compa	ny. LP for one existing r	ineline for the		1 of 1	
underg	ground tra	ansportation of materials	within portions		1011	
or cent	ain City s	treet rights of way.				1/5
FROM	: (Depar	tment or other point of	origin):	Origination	Date	Agenda Date
Public	Works ar	nd Engineering		5/23/	12	MAY 3 0 2012
DIREC	TOR'S S	IGNATURE:		Council Dist	ricts affec	1
	1	Plak		E, 1	Mest	,,,,,,,,,,,,,,,,,,,,,,,,,,,,,,,,,,,,,,,
Daniel '	W. Kruec	er, P.E. Director				
For add	litional in	formation contact:		Date and ide	ntification	
Richard	l Smith, F	P.E., PTOE		Council Action	nuncation	of prior authorizing
		394-9137 PJ		Soundi Action)II.	
RECON	IMENDA	TION: (Summary)		<u>L</u>		δ.
Approve	e an ordir	nance granting a nermit	to Cowboy Pinel	ine Senico Co	mnanı I D	N = 1 2 4 4 5 = 1
				isting ningling	inpany, LP	' a Limited Partnership,
			rights of way	ismig bibeline i	or underg	round transportation of
SPECIF	IC EXPL	ANATION:				
It is reco	ommende	ed that City Council ann	rove a nineline r	ormit nursussit		
Chapter	40 of th	ne Code of Ordinances, operate, maintain im	authorizina Co	whoy Pingline	to the pro	visions of Article IX of
Partners 4 8 1	ship, to	operate, maintain, in materials under portion	nrove repair	ono evietine	Service Co	ompany, LP a Limited
transpor	tation of	materials under portion	s of certain strai	one existing	pipeline	for the underground
more sp	ecifically	materials under portions detailed in the permit or	qinanco.	et rights of way	in the Cit	y, as listed below and
		ma parrint of	anianoc.			
		Pipeline Name	Diameter S	ize	<u>Material</u>	le
	10	0" H2 to Equistar	10-inch			
		1			Hydroge	
Cowboy	Pipeline	Service Company, LP service Company, LP services	ubmitted the init	ol roquinod		•
olus \$1,0	00.00 pe	er pipeline for a total of	43 000 000 A fo	al required app	olication pe	∍rmit fee of \$2,000.00
ach yea	r during i	er pipeline for a total of the term of this permit or	dinance. The ne	e or \$1,032.30	due and	payable January 1 of
.OCATIC	JIV: The	pipeline is located in Ke	y Map grid(s) 45	6RUYV, 457Q,	496BF	
)WK:ML	L:CWS:r _l	os				
c: NA	arta Crim	_:_				:
	arta Crin					
IVI	ark L. Lo	ethen, P.E., PTOE, CFM	1			
	eborah M					1
K	obert R.					
	· · · · · ·	REQUI	RED AUTHORIZ	ATION		CUIC ID 20RPS14
inance D	rector:	Other Authorization:		ther Authorizat	ion:	13 201(1314
				141 12	[]	
				1, milks	- TP	
	i		l M	ark L. Loethen, F	PF PTOE	CEM
11.A Rev. 5	/11/00		P	anning & Develo	pment Serv	rices
· · · / ` · ` \ CV. 3	# 1 1/3 /0					

F&A 011.A Rev. 5/11/98



SUBJECT:						
	via City Secretary		Catamamid	T.		# 20 RP
Ordinance t	o issue a pipeline permit to	Transcontinental	Category #	Page	Agenda Ite	em#
Gas Pipe Li	ne Company. LLC for two i	existing ninelines		4 -5 4		
I for the unde	rground transportation of r	naterials within		1 of 1		
L portions of c	ertain City street rights of t	wav				1
FROM: (De	partment or other point o	f origin):	Origination	Date	Amounds D	_ 7
				•	Agenda Da	
Public Work	s and Engineering		0/23 //	2	MAY 3	0 2012
DIRECTOR'	S SIGNATURE:		Council Dist			
I	I) I \downarrow I \downarrow I		A, B, E	E. F //W		
20	W OU h		, _, _	-, · · · · · · · · · · · · · · · · · · ·		
Daniel W. Kr	ueger, P.E. Director			•		
Pichard Cari	I information contact:		Date and ide	ntification	of prior aut	horizin
Phone: (93	h, P.E., PTOE		Council Actio	on:	. Or prior aut	110112111
Phone: (83				- -		
KECOMMEN	IDATION: (Summary)					
Approve and	ordinance granting a permility Company, to operate	it to Transcontine	ntal Gas Pipe	Line Com	npany IIC a	Delawa
Limited Liabi	lity Company, to operate, transportation of materials	maintain, improve	e, repair and r	eplace tw	O existing nin	elinee 1
		under portions of	certain street i	ights of w	av.	
<u> </u>	VELANA FICIN:					
Charter 40	ended that City Council app	prove a pipeline p	ermit pursuant	to the pro	ovisions of An	ticle IV
Chapter 40 c	of the Code of Ordinances wited Liability Company to	, authorizing Tran	scontinental (Gas Pine	Line Compan	
Delaware Lim	nited Liability Company, to transportation of materials	operate, maintain	, improve, rep	air two ex	risting nineling	y, LLU
underground	transportation of materials are specifically detailed in the	under portions of	oomoin stris st		admig pipcilile	
below and mo		arradi portionis of	certain street r	iahts of w	av in the City	ae liete
	ne specifically detailed in the	ne permit ordinanc	certain street r e:	ights of w	ay in the City,	as liste
	, actual of the	To permit ordinand	e. 	ights of w	ay in the City,	as liste
	Pipeline Name	Diameter Si	e. 	ights of wateria	ay in the City,	as liste
Ma	Pipeline Name ain Line System Main "A"	To permit ordinand	e. 	ights of w	ay in the City,	as liste
Ma	Pipeline Name	Diameter Si	e. 	Materia Natural (ay in the City, Is Gas	as liste
Ma Ma	Pipeline Name ain Line System Main "A" ain Line System Main "B"	Diameter Si 30-inch 30-inch	<u>ze</u>	Materia Natural C	ay in the City, Is Gas Gas	as liste
Ma Ma	Pipeline Name ain Line System Main "A" ain Line System Main "B"	Diameter Si 30-inch 30-inch	ze	Materia Natural C	ay in the City, Is Gas Gas	as liste
Ma Ma Franscontinen 52,064.60 plus	Pipeline Name ain Line System Main "A" ain Line System Main "B" tal Gas Pipe Line Compa	Diameter Si 30-inch 30-inch ny, LLC submitted	ze d the initial rec	Materia Natural C Natural C	ay in the City, Is Gas Gas Olication perm	as liste
Ma Ma Franscontinen 52,064.60 plus	Pipeline Name ain Line System Main "A" ain Line System Main "B" tal Gas Pipe Line Compa	Diameter Si 30-inch 30-inch ny, LLC submitted	ze d the initial rec	Materia Natural C Natural C	ay in the City, Is Gas Gas Olication perm	as liste
Ma Ma Franscontinen 52,064.60 plud January 1 of e	Pipeline Name ain Line System Main "A" ain Line System Main "B" tal Gas Pipe Line Compa s \$1,032.30 per pipeline tal ach year during the term of	Diameter Si 30-inch 30-inch ny, LLC submitted for a total of \$4,1 f this permit ordinal	the initial rec 29.20. A fee	Materia Natural C Natural C quired app of \$1,032 nit is for 30	ls Gas Gas Clication perm 30 due and O years.	as liste
Ma Ma Franscontinen 52,064.60 plud lanuary 1 of e	Pipeline Name ain Line System Main "A" ain Line System Main "B" tal Gas Pipe Line Compa s \$1,032.30 per pipeline to ach year during the term of	Diameter Si 30-inch 30-inch ny, LLC submitted for a total of \$4,1 f this permit ordina	the initial rec 29.20. A fee	Materia Natural C Natural C quired app of \$1,032 nit is for 30	ls Gas Gas Clication perm 30 due and O years.	as liste
Ma Ma Franscontinen \$2,064.60 plus lanuary 1 of e COCATION:	Pipeline Name ain Line System Main "A" ain Line System Main "B" tal Gas Pipe Line Compa s \$1,032.30 per pipeline of ach year during the term of The pipeline is located in X, 408JN, 409B, 445RUX	Diameter Si 30-inch 30-inch ny, LLC submitted for a total of \$4,1 f this permit ordina	the initial rec 29.20. A fee	Materia Natural C Natural C quired app of \$1,032 nit is for 30	ls Gas Gas Clication perm 30 due and O years.	as liste
Ma Ma Transcontinen 52,064.60 plui anuary 1 of e COCATION: 71F, 407RTU	Pipeline Name ain Line System Main "A" ain Line System Main "B" tal Gas Pipe Line Compa s \$1,032.30 per pipeline of ach year during the term of The pipeline is located in X, 408JN, 409B, 445RUX	Diameter Si 30-inch 30-inch ny, LLC submitted for a total of \$4,1 f this permit ordina	the initial rec 29.20. A fee	Materia Natural C Natural C quired app of \$1,032 nit is for 30	ls Gas Gas Clication perm 30 due and O years.	as liste
ranscontinen 2,064.60 plus anuary 1 of e OCATION: 71F, 407RTU	Pipeline Name ain Line System Main "A" ain Line System Main "B" tal Gas Pipe Line Compa s \$1,032.30 per pipeline is ach year during the term of The pipeline is located in X, 408JN, 409B, 445RUXY S:rps	Diameter Si 30-inch 30-inch ny, LLC submitted for a total of \$4,1 f this permit ordina	the initial rec 29.20. A fee	Materia Natural C Natural C quired app of \$1,032 nit is for 30	ls Gas Gas Clication perm 30 due and O years.	as liste
Ma Ma Transcontinen 52,064.60 pludanuary 1 of e COCATION: 71F, 407RTU	Pipeline Name ain Line System Main "A" ain Line System Main "B" tal Gas Pipe Line Compa s \$1,032.30 per pipeline if ach year during the term of The pipeline is located in X, 408JN, 409B, 445RUXY S:rps	Diameter Si 30-inch 30-inch ny, LLC submitted for a total of \$4,1 f this permit ordina Key Map grid(s) 2 7, 485BE	the initial rec 29.20. A fee	Materia Natural C Natural C quired app of \$1,032 nit is for 30	ls Gas Gas Clication perm 30 due and O years.	as liste
Ma Ma Franscontinen 52,064.60 plus January 1 of e COCATION: 571F, 407RTU DWK:MLL:CW C: Marta C Mark L.	Pipeline Name ain Line System Main "A" ain Line System Main "B" tal Gas Pipe Line Compa s \$1,032.30 per pipeline is ach year during the term of The pipeline is located in X, 408JN, 409B, 445RUXY S:rps crinejo Loethen, P.E., PTOE, CFR	Diameter Si 30-inch 30-inch ny, LLC submitted for a total of \$4,1 f this permit ordina Key Map grid(s) 2 7, 485BE	the initial rec 29.20. A fee	Materia Natural C Natural C quired app of \$1,032 nit is for 30	ls Gas Gas Clication perm 30 due and O years.	as liste
Ma Ma Franscontinen 52,064.60 pludanuary 1 of e COCATION: 571F, 407RTU WK:MLL:CW C: Marta C Mark L. Deboral	Pipeline Name ain Line System Main "A" ain Line System Main "B" tal Gas Pipe Line Compa s \$1,032.30 per pipeline is ach year during the term of The pipeline is located in X, 408JN, 409B, 445RUXY S:rps Crinejo Loethen, P.E., PTOE, CFM n McAbee	Diameter Si 30-inch 30-inch ny, LLC submitted for a total of \$4,1 f this permit ordina Key Map grid(s) 2 7, 485BE	the initial rec 29.20. A fee	Materia Natural C Natural C quired app of \$1,032 nit is for 30	ls Gas Gas Clication perm 30 due and O years.	as liste
Ma Ma Franscontinen 52,064.60 plus January 1 of e COCATION: 571F, 407RTU OWK:MLL:CW C: Marta C Mark L. Deboral	Pipeline Name ain Line System Main "A" ain Line System Main "B" tal Gas Pipe Line Compa s \$1,032.30 per pipeline if ach year during the term of The pipeline is located in X, 408JN, 409B, 445RUXY S:rps Crinejo Loethen, P.E., PTOE, CFM h McAbee R. Johnson	Diameter Si 30-inch 30-inch ny, LLC submitted for a total of \$4,1 f this permit ordina Key Map grid(s) 2 f, 485BE	the initial rec 29.20. A fee ince. The perm 295Z, 296S, 2	Materia Natural C Natural C quired app of \$1,032 nit is for 30	ls Gas Gas Clication perm 30 due and O years.	as liste
Ma Ma Transcontinen 52,064.60 plu- lanuary 1 of e .OCATION: 71F, 407RTU OWK:MLL:CW C: Marta C Mark L. Deboral Robert	Pipeline Name ain Line System Main "A" ain Line System Main "B" tal Gas Pipe Line Compa s \$1,032.30 per pipeline is ach year during the term of The pipeline is located in X, 408JN, 409B, 445RUXY S:rps trinejo Loethen, P.E., PTOE, CFM n McAbee R. Johnson REQUI	Diameter Si 30-inch 30-inch ny, LLC submitted for a total of \$4,1 f this permit ordina Key Map grid(s) 2 7, 485BE	the initial rec 29.20. A fee ince. The perm 295Z, 296S, 2	Materia Natural C Natural C quired app of \$1,032 nit is for 30	ls Gas Gas Dication perm 30 due and years. 32RU, 333KN	as liste payabl
Ma Ma Transcontinen \$2,064.60 plus January 1 of e -OCATION: 871F, 407RTU OWK:MLL:CW	Pipeline Name ain Line System Main "A" ain Line System Main "B" tal Gas Pipe Line Compa s \$1,032.30 per pipeline if ach year during the term of The pipeline is located in X, 408JN, 409B, 445RUXY S:rps crinejo Loethen, P.E., PTOE, CFM h McAbee R. Johnson	Diameter Si 30-inch 30-inch ny, LLC submitted for a total of \$4,1 f this permit ordina Key Map grid(s) : /, 485BE	the initial rec 29.20. A fee ince. The perm 295Z, 296S, 2	Materia Natural C	ls Gas Gas Clication perm 30 due and O years.	as liste payabl
Ma Ma Transcontinen 52,064.60 plu- lanuary 1 of e .OCATION: 71F, 407RTU OWK:MLL:CW C: Marta C Mark L. Deboral Robert	Pipeline Name ain Line System Main "A" ain Line System Main "B" tal Gas Pipe Line Compa s \$1,032.30 per pipeline is ach year during the term of The pipeline is located in X, 408JN, 409B, 445RUXY S:rps trinejo Loethen, P.E., PTOE, CFM n McAbee R. Johnson REQUI	Diameter Si 30-inch 30-inch ny, LLC submitted for a total of \$4,1 f this permit ordina Key Map grid(s) 2 f, 485BE	the initial receive. The permitted the initial received ance. The permitted and the permitted that the permi	Materia Natural C Natural C Quired apport \$1,032 nit is for 30 97KLN, 3	Is Gas Gas Gas Gas Gas Gas Gas Gas Gas Ga	as liste payabl
Ma Ma Transcontinen 52,064.60 plus January 1 of e CCATION: 571F, 407RTU DWK:MLL:CW C: Marta C Mark L. Deboral Robert	Pipeline Name ain Line System Main "A" ain Line System Main "B" tal Gas Pipe Line Compa s \$1,032.30 per pipeline is ach year during the term of The pipeline is located in X, 408JN, 409B, 445RUXY S:rps trinejo Loethen, P.E., PTOE, CFM n McAbee R. Johnson REQUI	Diameter Si 30-inch 30-inch ny, LLC submitted for a total of \$4,1 f this permit ordina Key Map grid(s) : /, 485BE	the initial receive. The permitage 29.52, 296S, 295Z, 296Z,	Materia Natural C Natural C Natural C Quired appof \$1,032 nit is for 30 97KLN, 3	Is Gas Gas Gas Gas Gas Gas Gas Gas Gas Ga	as liste payabl



TO: Mayor via City Secretary REQUEST FOR COUNCIL ACTION SUBJECT: Award Construction Contract J.E. Dunn Construction Company Page Agenda Bethel Park 1 of 2 WBS No. F-000730-0002-4 Item FROM (Department or other point of origin): General Services Department Origination Date Agenda Date MAY 3 0 2012 **DIRECTOR'S SIGNATURE:** 5/16/12 Council District(s) affected: Scott Minnix For additional information contact: Date and identification of prior authorizing Jacquelyn L. Nisby) Phone: 832-393-8023 Council action: RECOMMENDATION: Award construction contract and appropriate funds for the project. Amount and Source of Funding: **\$2,766,868.00** Parks Special Fund (4012) Finance Budget: SPECIFIC EXPLANATION: The General Services Department (GSD) recommends that City Council award a construction contract to J.E. Dunn Construction Company on the proposal amount of \$2,561,000.00 to provide construction services for Bethel Park for the Parks and Recreation Department. This project is being funded through TIRZ #14, Fourth Ward Redevelopment Authority. On May 2, 2012, Ordinance 2012-0361, City Council approved the Fiscal Year 2013 Operating Budget and the 2013-2017 Capital Improvement Budget for TIRZ # 14, which included funding for Bethel Park. PROJECT LOCATION: 801 Andrews (493P) PROJECT DESCRIPTION: The project is converting the former historical Bethel Missionary Baptist Church building and property located in the Fourth Ward into Bethel Park. The church interior was completely destroyed by fire in 2005. Through a separate contract, the debris was removed and temporary wall bracing was installed in June 2010. Today all that remains are three exterior walls and the interior concrete floor. The project will restore three walls and convert both the interior of the church and the remaining property into a passive use park for the neighborhood. The scope of work includes restoration of the brick walls and window openings; removal of the exterior temporary stabilization bracing and installation of the interior permanent bracing; installation of new metal panels and poly-resin glass panels in the window openings; installation of new metal panels and poly-resin glass panels for the south wall; concrete and brick walkways; installation of an artificial turf interior courtyard; and site amenities including raised water fountains, seat walls, benches, lighting, drinking fountain, fencing, landscaping, turf and irrigation. The contract duration for this project is 273 days. James Patterson Associates, Inc. dba White Oak Studio is the design consultant and GSD is the construction manager for the project. PROPOSALS: J.E. Dunn Construction Company was selected through a two-step Competitive Sealed Proposals process. The project was advertised in accordance with the requirements of Chapter 271 - Subchapter H of the Texas Local Government Code and contained selection criteria that ranked the respondents on building construction experience, references, contractor representatives, subcontractors and suppliers, safety, and claim history. Four firms responded. A selection committee comprised of GSD project management ranked the respondents. Two of the four firms received sufficient points and were requested to submit proposals. Both firms submitted proposals. J.E. Dunn Construction Company submitted the lowest proposal and offers the best value for the City. REQUIRED AUTHORIZATION CUIC ID # 25PARK174 **General Services Department:** Parks and Recreation Department: 1um Richard A. Vella Chief of Design & Construction Division Joe Turner Director

LXX

Date	SUBJECT: Award Construction Contract		
	J.E. Dunn Construction Company Bethel Park	Originator's Initials	Page 2 of 2
PPOPOS	WBS No. F-000730-0002-4	CFP	2012

PROPOSALS CONT: The two firms are ranked as follows:

PROPOSER PRICE

1. J.E. Dunn Construction Company \$2,561,000.00 2. Gilbane Building Company \$2,925,000.00

It is recommended that City Council award the construction contract to J.E. Dunn Construction Company and appropriate funds for the project, including an additional appropriation of \$33,000.50 for engineering and materials testing services under the existing contract with Paradigm Consultants, Inc.

FUNDING SUMMARY:

\$ 2, 561,000.00 **Construction Contract Services** \$ 172,867.50 6.75% Contingency \$ 2,733,867.50 **Total Contract Services** ____33,000.50 Engineering and Materials Testing \$ 2,766,868.00 **Total Funding**

CONSTRUCTION GOALS: The contract was advertised with a 14% MBE goal and 10% SBE goal. Due to the project requiring highly specialized sub-contractors to repair and stabilize the historical church walls, the contractor was unable to secure sufficient qualified subcontractors to achieve the goals. The contractor submitted a Good Faith Efforts Package to the Mayor's Office of Business Opportunity (MOBO). As described in the attached correspondence, MOBO reviewed the documentation and determined that the contractor made a Good Faith Effort to meet the established goals and revised the participation goals to a 4.59% MBE goal and 12.18% SBE goal. The contractor has submitted the following certified firms to achieve the revised goals:

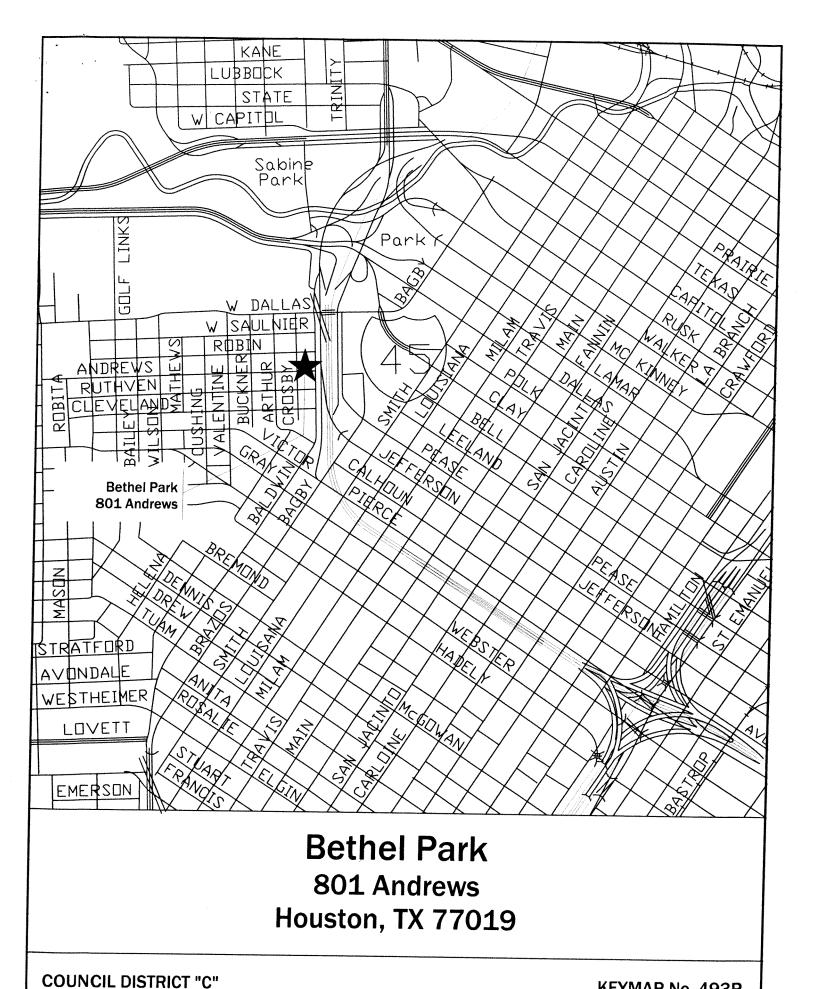
P.W. 25 24 4	TOTAL	\$311,913.00	12.18%
Construction EcoServices II, Inc. dba Construction EcoServices	Erosion Control	1,300.00	.05%
FIRM (SBE) Epoxy Design System, Inc. Burns and Burns Inc. dba Astro Fence Company	SCOPE Concrete Repair Wood Fence	AMOUNT \$300,763.00 9,850.00	% OF CONTRACT 11.74% .39%
FIRM (MBE) Medisco Imaging, Inc.	SCOPE Concrete	AMOUNT \$117,450.00	% OF CONTRACT 4.59%

PAY OR PLAY PROGRAM: The proposed contract requires compliance with the City's "Pay or Play" Ordinance regarding health benefits for employees of City contractors. In this case, the contractor provides benefits for some employees but will pay into the Contractor Responsibility Fund for others, in compliance with City policy.

HIRE HOUSTON FIRST: This procurement was advertised prior to the inception of Hire Houston First.

SM:JLN:RAV:LJ:CFP:bo

c: Marta Crinejo, Jacquelyn L. Nisby, Mark Ross, Calvin Curtis, Morris Scott, Gabriel Mussio, Chris Gonzales, Martha Leyva,



KEYMAP No. 493P



Interoffice CORRESPONDENCE

To:

Marsha Murray **Assistant Director**

From:

LaTanja Bolden

Procurement Specialist

Date:

May 3, 2012

cc:

Subject: Good Faith Effort Request

For: City of Houston Bethal Park Project

For: WBS #F-000730-0002-4

I reviewed and evaluated the Good Faith Efforts request submitted by J E Dunn Construction regarding the project listed above. This solicitation is the preservation of a historic church in the Fourth Ward that was acquired by the City of Houston after the church burned and fell into disrepair. This project will preserve much of the church building walls as the central feature for a new 0.4 acre neighborhood

At the Pre-Proposal meeting for the project both general contractors expressed a concern about reaching the 24% MWBE goal. GSD told each contractor that the project required a GFE. J E Dunn has attached an achievable MBE/SBE Participation Plan with a revised goal of 16.77%:

Cambia	osed Subcontractors and Suppliers Part A MBE/SBE Ac	nievable Participation Plan	
MBE	Subcontractor/Supplier Medisco Imaging, Inc.	sow	% of TPP
SBE	Epoxy Design Systems, Inc	Concrete	4.59
BE	Burns & Burns, Inc. d.b.a. Astro Fonce Co.	Concrete Repair	11.74
88	Construction EcoServices II d.b.a. Construction EcoServices	Wood Fence	0.39
		Erosion Control	0.05
		, Revised Percentage:	16.77



Statement of Qualifications restricting what the sub-contractors and the general contractor were allowed to use is as follows:

F. Tabbed Section V:

Proposed Subcontractors/Suppliers (28 points). Provide proposer's list of one to three Subcontractors/Suppliers for each category with whom proposer has done projects in the past and/or proposes to be used on this Project. For the purpose of this selection criterion, the proposer will provide the proposed subcontractor's in the following areas of work.

- Historical Exterior Brick Restoration and Preservation-Provide masonry contractor/s experience and five examples of historic brick exterior restoration and preservation projects for existing houses/buildings.
- Ornamental Metal Show supplier's who is City of Houston certified. List
 experience and show five examples of similar projects completed with the last five
 years. Identify at least one project that proves ability to identify and overcome
 design inconsistencies and potential problems in the field. Show what technical
 capabilities are available to prepare detailed shop drawings including any registered
 design professionals including years of experience.
- Structural Steel Fabricator Show supplier's experience and show similar project examples completed within the last five years. Supplier Identify at least one project that prove ability to identify and overcome design inconsistencies and potential problems with erection. Show what technical capabilities are available to prepare detailed shop drawings including number of registered professional engineers on staff.

In the end only four (4) general contractors' submitted qualifications due to the scope of work and only two (2) general contractors' qualified.

Based on the Proposal Qualifications and the Proposal Organization for the Bethal Park Project that requires highly specialized sub-contractors to repair and stabilize the historical church walls it is my recommendation to approve J E Dunn's Good Faith Efforts.

Reviewed and Accepted

Carlecia D. Wright

OBO Director

TO: Mayor via City Secretary REQUEST FOR COUNCIL ACTION

SUBJECT: Appropriate Additional Funds for the Professional Environmental

Consulting Services Task Order Program for FY 12

WBS No. L-000052-0006-4, H-000011-0003-4

Page 1 of 2 Agenda Item,

FROM (Department or other point of origin):

General Services Department

Origination Date

Agenda Date

MAV Q

Finance Budget:

DIRECTOR'S SIGNATURE

Scott Minnix

Scott Minn 5/7/12

Council District(s) affected:

For additional information contact:

Jacquelyn L. Nisby

Phone: 832-393-8023

Date and identification of prior authorizing

Council action:

Ordinance No. 2011-756; August 31, 2011

RECOMMENDATION: Appropriate additional funds for the Professional Environmental Consulting Services (Environmental) Task Order Program for FY 12.

Amount and Source of Funding:

Maximum contract amount for each contract: \$800,000.00

\$90,000.00 Solid Waste Consolidated Construction Fund (4503)

\$40,000.00 Public Health Consolidated Construction Fund (4508)

\$130,000.00 Total Appropriation

Previous Funding for FY 2012:

\$550,000.00 General Improvement Consolidated Construction Fund (4509)

\$300,000.00 Parks Consolidated Construction Fund (4502)

\$100,000.00 Solid Waste Consolidated Construction Fund (4503)

\$950,000.00 Total Appropriation

SPECIFIC EXPLANATION: The General Services Department (GSD) recommends that City Council appropriate an additional \$130,000.00 for the Environmental Task Order Program for comprehensive environmental consulting services for the Solid Waste Management and Health and Human Services Departments. Currently, the environmental task order program utilizes 13 environmental consulting firms: SKA Consulting, L.P; Brown and Caldwell, Inc; ERC-Environmental Consultants, Inc.; Malcolm Pirnie, Inc; Environmental Consulting Services, Inc; Technology Serving People, Inc; Terracon Consultants, Inc; Honesty Environmental Services, Inc; Environmental Solutions, Inc; Garner & Associates, Inc; Professional Service Industries, Inc; Weston Solutions, Inc; and EFI Global, Inc. The environmental task order program is funded through supplemental allocations from various departmental budgets or appropriations from various bond funds as departments identify projects and specific funding for each project. The funds will be allocated to the contracts as work orders are issued.

PROJECT LOCATIONS: Citywide

PREVIOUS HISTORY AND PROJECT SCOPE: On November 28, 2007, Ordinance Nos. 2007-1325-2007-1328, Council approved four environmental consulting services task order contracts with SKA Consulting, L.P.; Brown and Caldwell; ERC-Environmental Consultants, Inc; and Malcolm Pirnie, Inc. On June 3, 2009, Ordinance No. 2009-0492, Council approved nine professional environmental consulting services task order contracts. On July 14, 2010, Council consolidated all 13 contracts under a Environmental Task Order Program.

REQUIRED AUTHORIZATION

CUIC # 25GM271

General Services Department:

Humberto Bautista, P.E.

Assistant Director

Houston Department of Health and Human Services:

Director

Department:

Solid Waste Management

Director

	-Date	Appropriate Additional Funds for the Professional Environmental Consulting Services Task Order Program for FY 12 WBS No. L-000052-0006-4, H-000011-0003-4	Originator's Initials GM	Page 2 of 2
-		7755 775. 2 000052-0000-4, 11-0000 11-0005-4		

The scope of work under the Environmental Task Order Program consists of project planning and site studies for asbestos, lead, mold, and indoor air quality; pre-acquisition environmental site assessments; preparation of construction documents; construction administration and inspection; evaluation and remediation of contaminants; environmental compliance consulting tasks; system design; preparation of reports; and environmental testing work required for replacement of leaking petroleum storage tanks on City properties.

M/WBE PARTICIPATION: A 24% M/WBE goal has been established for each contract. To date, each consultant has achieved the following M/WBE participation:

Firm	M/WBE Participation
Brown & Caldwell	17.5%
EFI Global, Inc.	28.2%
Environmental Consulting Services, Inc.	4.6%
Environmental Solutions, Inc.	18.9%
ERC Environmental Resource Consultants	7.54%
Garner & Associates, Inc.	2.7%
Honesty Environmental Services, Inc.	31.53%
Malcolm Pirnie, Inc.	29.6%
Professional Service Industries, Inc. (PSI)	28.4%
SKA Consulting, LP	18.5%
Technology Serving People, Inc. (TSP)	24.9%
Terracon Consultants, Inc.	0.06%
Weston Solutions, Inc.	26.9%

The Office of Business Opportunity and GSD contacted Environmental Consulting Services, Inc.; ERC Environmental Resource Consultants; Garner & Associates, Inc.; and Terracon Consultants, Inc. and requested a corrective plan of action to increase their M/WBE participation levels. These companies have M/WBE participation that has not been invoiced to the City of Houston and will continue to look for opportunities for M/WBEs to assume more work on the work orders issued.

SM:HB:JLN:GM:FK:fk

c: Marta Crinejo, Jacquelyn L. Nisby, Carlecia Wright, Calvin R. Curtis, Gabriel Mussio, File

TO: Mayor via City Secretary		COUNCIL ACTION		
SUBJECT: License Agreement w Control Division of the Department	with SMG at Reliant Bark for	the Diego	Page 1 of 1	Agenda Item
FROM (Department or other poir General Services Department	nt of origin):	Origination Date	Agenda	Date /
DIRECTOR'S SIGNATURE: Scott Minnix	4/16/12 4 Marsan	Council District affected:	D	II O V ZUIZ
For additional information contaction L. Nisby Phone: 83		Date and identification of p		
RECOMMENDATION: Approve ar (Licensee), for use of Reliant Park, Department of Health and Human S	nd authorize a License Agree located at One Reliant Park Services.	ment between SMG (Licenson, for the Disease Prevention a	r), and the and Contro	City of Houston I Division of the
Amount and Source of Funding:		Finance Budget	·	
\$78,547.43 HIV Prevention Pr (Fed Grant)	ojects (5000)			
License Agreement with SMG, for Control Division of the Department Awareness Campaign (Campaign). The Campaign has a goal of testing "best practice intervention" and is the provide health screenings for HIV a classes, and will culminate in a free health intervention. DHHS is working Texas Department of State Health Straining, educational support, testing The proposed License Agreement paugust 10, 2012. The City shall parfollows: \$ 21,600.00 Exhibit Halls and Meeting \$ 56,947.43 Operational Costs \$ 78,547.43 Total Cost of Event SMG will provide all maintenance, utility and the provide all maintenance and the provide and the provide and the provide all maintenance and the provide all maintenance and the provide and th	8,000 youth and young adule largest single testing event and other sexually transmitted concert featuring well-knowing in partnership with the AIE Services, Planned Parenthoo and awareness services, as a rovides for a two-day licensity a one-time license fee of a Rooms	Its for HIV. The Campaign is in the United States each year diseases, onsite treatment in hip hop artists for those who S Foundation of Houston, KI d Houston, St. Hope, and Criwell as intervention and treatmeter term to commence August \$78,547.43 for the entire every	nationally a ar. The one ar, as well a o fully part BXX-FM "9 icket Wirela nent progra	acclaimed as a -day event will as educational icipated in the 17.9 The Box", ess to provide ms.
SM:HB:JLN:RB:npb xc: Marta Crinejo, Anna Russell, Jac 		_		
General Services Department:	REQUIRED AUTHORIZA	TION	CUIC ID#	25 RB 131
Donath		Department of Head Services:	ith and Hu	man
lumberto Bautista, P.E. ssistant Director		Stephen L. Williams,	M.Ed., M.F	۶ ۲

F &A 011.A Rev. 3/940

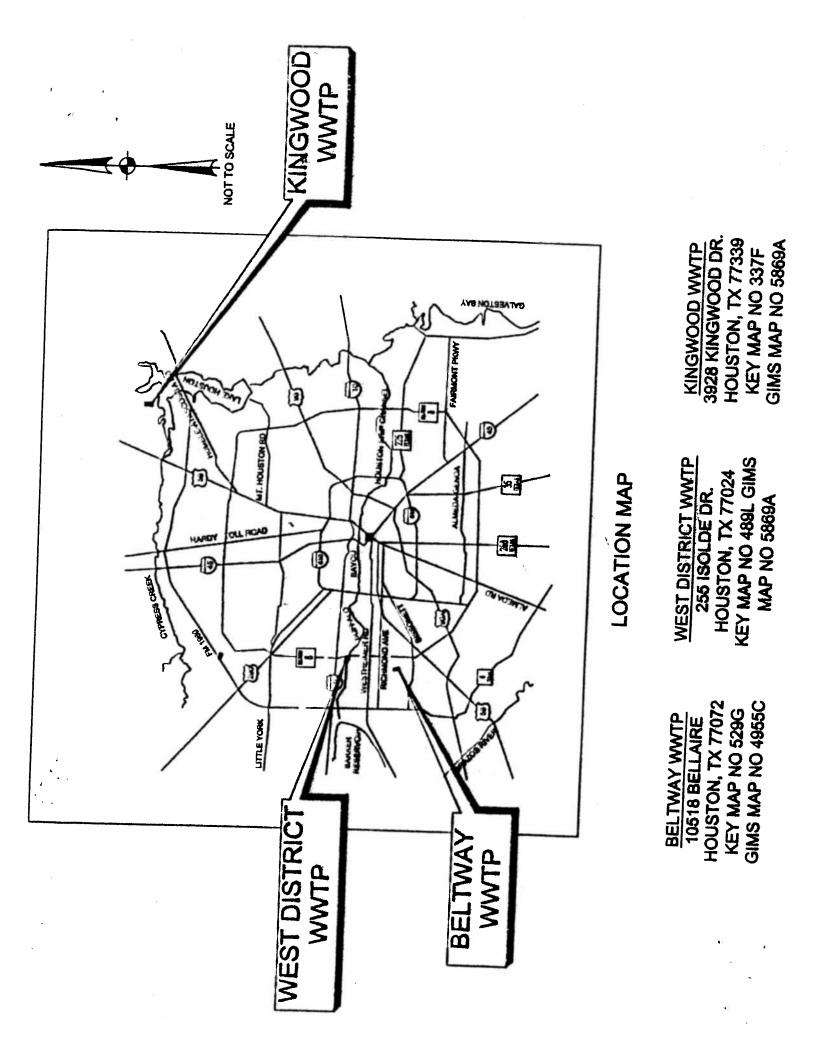
TO: Mayor via City Secretary REQUEST FOR COUNCIL ACTION SUBJECT: Appropriate Funds Page Agenda Item BL Technology, Inc. 1 of 1 Kingwood, Beltway and West District Wastewater Treatment Plants (WWTP) Safety and Security Improvements WBS No. R-000302-0010-4 FROM (Department or other point of origin): **Origination Date Agenda Date** General Services Department MAY 3 0 2012 **DIRECTOR'S SIGNATURE** 5/4/12 Council District(s) affected: E, F, G Scott Minnix Scott Man For additional information contact: Date and identification of prior authorizing Council action: Jacquelyn L. Nisby Phone: (832) 393-8023 Ordinance No. 2007-972; August 29, 2007 RECOMMENDATION: Appropriate funds for the projects. **Amount and Source Of Funding:** Finance Budget: \$519,361.00 PWE - W&S System Consolidated Construction Fund (8500) SPECIFIC DESCRIPTION: The General Services Department recommends that City Council appropriate \$519,361.00 to the existing citywide contract with BL Technology, Inc. to furnish and install CCTV and access control security equipment at wastewater facilities for the Department of Public Works and Engineering. PROJECT LOCATIONS: **Facility Address** Key Map Council District 1. Kingwood WWTP 3928 Kingwood Dr. 337F 2. Beltway WWTP 10518 Bellaire 529G 3. West District WWTP 255 Isolde Dr. 489L PREVIOUS HISTORY AND PROJECT SCOPE: On August 29, 2007, by Ordinance No. 2007-972, City Council awarded a five-year work-order contract to BL Technology, Inc., in an amount not to exceed \$16,259,339.00, for the installation and repair of security systems citywide. The contract is funded through various appropriations/allocations for security system installation and repair services. To date, \$8,164,033 has been expended on the contract. M/WBE INFORMATION: The contract contains an 11% M/WBE goal. Currently, BL Technology, Inc. has achieved 20.36% M/WBE participation. SM:JLN:TLE:pa c: Marta Crinejo, Webb Mitchell, Thomas L. Edwards, Jacquelyn L. Nisby, Daniel W. Krueger, Iraj M. Ranjbar, File REQUIRED AUTHORIZATION CUIC #25GSDSEC001 **General Services Department:** Department of Public Works and Engineering: Thomas L. Edwards Daniel W. Krueger, P.E.

Director

Chief of Security Management Division

F&A 011.A Rev. 3/94

7530-0100403-0



TO: Mayor via City Secretary	REQUEST FOR (COUNCIL ACTION		
SUBJECT: First Amendment to dba Trafton Academy, at 10500 Department of Public Works and I	Lease Agreement with Cliffwood for the Pub.	Toltophik Apadama	, Page 1 of 1	Agenda Item
General Services Department	nt of origin):	Origination Date 5/23//2	Agenda MAY	Date 3 0 2012
DIRECTOR'S SIGNATURE: Scott Minnix	5/16/12	Council District affects		0 0 2012
For additional information conta Jacquelyn L. Nisby Phone: 8	oct:	Date and identification Council action: Ordinance No. 2007-146		
RECOMMENDATION: Approve Academy, Inc., dba Trafton Acade for the Public Utilities Division of the			ement with	n the Teltschik 0500 Cliffwood
Amount and Source of Funding:	Revenue	Finance	Budget:	
specific explanation: The Country to Lease Agreement with Teltschik 1.066 acres of land located at 105 Works and Engineering. Trafton preparatory education for the benefithe original lease is for a five-year rate. The base term expires Dece Amendment provides for a rental commencing on December 28, 2012.	Academy, inc., dba 11 500 Cliffwood for the P Academy has leased it of the City and its citiz base term with three five ember 27, 2012, at a rate increase of \$3,0	ration Academy, a Texas ublic Utilities Division of the premises for use tens since 1995. e-year renewal options at monthly rental of \$2,740,14.55 per month during	corporation he Departr as a priva the current 00. The p the first r	m, (Tenant) for ment of Public ate school for market rental proposed First renewal term,
All other terms and conditions of the Lease, without cause, upon 150 day	original Lease Agreem s advance written notic	ent remain the same. The e to Trafton Academy.	City may	terminate this
The revenue will be directed to the F	PWE-W&S System Ope	rating Fund.		
SM:HB:JLN:RB:npb				
xc: Marta Crinejo, Anna Russell, Jacqu	uelyn L. Nisby			
	REQUIRED AUTHOR	RIZATION	CUIC ID:	# 25 RB 132
General Services Department: Authority Humberto Bautista, P.E. Assistant Director				
F &A 011.A Rev. 3/940		L		



TO: Mayor via City Secretary REQUEST FOR COUNCIL ACTION **SUBJECT:** Award Construction Contract Progressive Commercial Aquatics, Inc. Page Agenda Swimming Pool Improvements - Chairlifts 1 of 2 WBS No. F-000703-0003-4 FROM (Department or other point of origin): Agenda Date MAY 3 0 2012 Origination Date General Services Department 5/23/12 DIRECTOR'S SIGNATURE: Council Districts affected: Scott Minnix San Minnis For additional information contact: Date and identification of prior authorizing Jacquelyn L. Nisby Phone: 832-393-8023 Council action: RECOMMENDATION: Award construction contract and appropriate funds for the project. Amount and Source of Funding: \$226,275.00 —Parks Consolidated Construction Fund (4502) **Finance Budget:** SPECIFIC EXPLANATION: The General Services Department (GSD) recommends that City Council award a construction contract to Progressive Commercial Aquatics, Inc. on its low bid amount of \$215,500.00 to provide construction services for Swimming Pool Improvements - Chairlifts for the Parks and Recreation Department. PROJECT DESCRIPTION: The scope of work consists of purchasing and installing accessible chairlifts at the swimming pool sites listed below, as well as purchasing pool furniture for Glenbrook Park Pool. The installation of the accessible chairlifts is in response to revisions to Title II and III of the Americans with Disabilities Act, which require that accessible lifts be operable by the user from the pool deck and the water. These regulations were effective on March 15, 2012, but the compliance date has been extended to January 31, 2013. The contract duration for this project is 60 calendar days. James Patterson Associates, Inc. dba White Oak Studio is the design consultant for this project. PROJECT LOCATIONS: Park Name **Address** Key Map Alief Park Dist 11903 Bellaire Blvd 529-E Beverly Hills Park 10201 Kingspoint 576-S Cloverland Park D 11800 Scott 573-L Denver Harbor Park D 6402 Market 494-H DeZavala Park Н 7520 Avenue J/907 76th St. 495-S Eastwood Park 1 5020 Harrisburg 494-T **Emancipation Park** Н 3018 Dowling 493-U D Finnigan Park Providence 4900 494-G В Glenbrook Park North Bayou Drive 8201 535-Q Greenwood Park 602 Beresford 497-A Ε Hobart Taylor Park 8100 Kenton 455-P Lansdale Park В 8201 Roos 530-K Lincoln Park Grenshaw 979 412-Q В Love Park 1000 West 12th St 452-Z *Pool furniture only C REQUIRED AUTHORIZATION CUIC ID # 25PARK175 General Services Department: Parks and Recreation Department: Joe Turner Direct

Richard #/

Chief of Design & Construction Division

Director

Date

SUBJECT: Award Construction Contract
Progressive Commercial Aquatics, Inc.
Swimming Pool Improvements - Chairlifts
WBS No. F-000703-0003-4

Page
2 of 2
DE

PROJECT LOCATIONS CONT...

Park Name MacGregor Park Mason Park Memorial Park Moffitt (Agnes) Park Moody Park Northline Park Reveille Park Robinson (Judson Sr.) Park Sagemont Park Schwartz Park Schwartz Park Stude Park Stude Park TC Jester Park Tidwell Park Tuffly Park Westbury Park Wilson Memorial Park Windsor Village Park	Address 5225 Calhoun 541 South 75th St/Tipps 6501 Memorial Dr 10645 Hammerly 3725 Fulton 6902 Nordling 7700 Oak Vista 1422 Ledwicke 11507 Hughes 8203 Vogue 6600 Harbor Town 1031 Stude 3502 Bellfort 4201 TC Jester, West 9720 Spaulding 3200 Russell 5635 Willowbend 100 Gilpin 14441 Croquet	Key Map 534-E 535-A 492-K 449-R 453-Y 413-W 535-S 495-L 576-Y 451-N 530-F 493-B 533-X 451-M 454-D 494-B 531-W 576-G 571-P	<u>Dist</u> D - C,A H H - B D A J H D C B B K E K
---	--	--	---

BIDS: The project was advertised in accordance with the requirements of the State of Texas bid laws. One contractor attended the pre-bid meeting. The following single bid was received on April 12, 2012:

	<u>Bidder</u>	Bid Amount
1.	Progressive Commercial Aquatics, Inc.	\$215,500.00

GSD reviewed the bid amount and scope of work and determined that the contractor can perform the specified work for the price bid, which is in line with the pool consultant's construction cost estimate.

AWARD: It is recommended that City Council award the construction contract to Progressive Commercial Aquatics, Inc. and appropriate funds for the project.

FU	NDING SUMMA	RY:
\$ \$	215,500.00 10,775.00	Construction Contract Services 5% Contingency

PAY OR PLAY PROGRAM: The proposed contract requires compliance with the City's 'Pay or Play' Ordinance regarding health benefits for employees of City contractors. In this case, the contractor provides benefits to eligible employees in compliance with City policy.

HIRE HOUSTON FIRST: The proposed contract requires compliance with the City's 'Hire Houston First" Ordinance that promotes economic opportunity for Houston businesses and supports job creation. In this case, the proposed contractor meets the requirements for Hire Houston First.

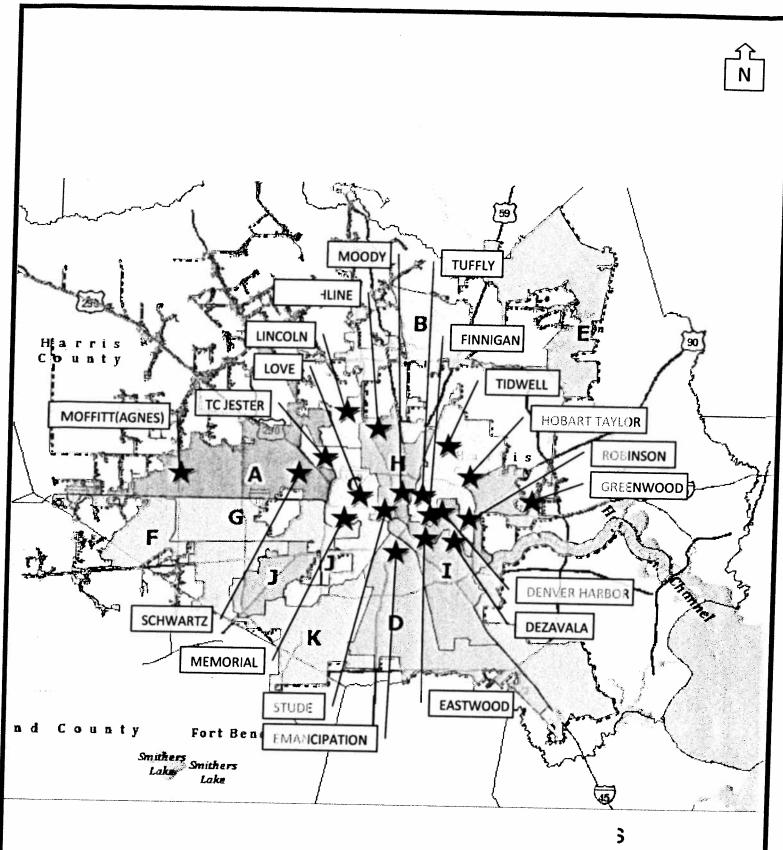
AT

226,275.00

Total Funding

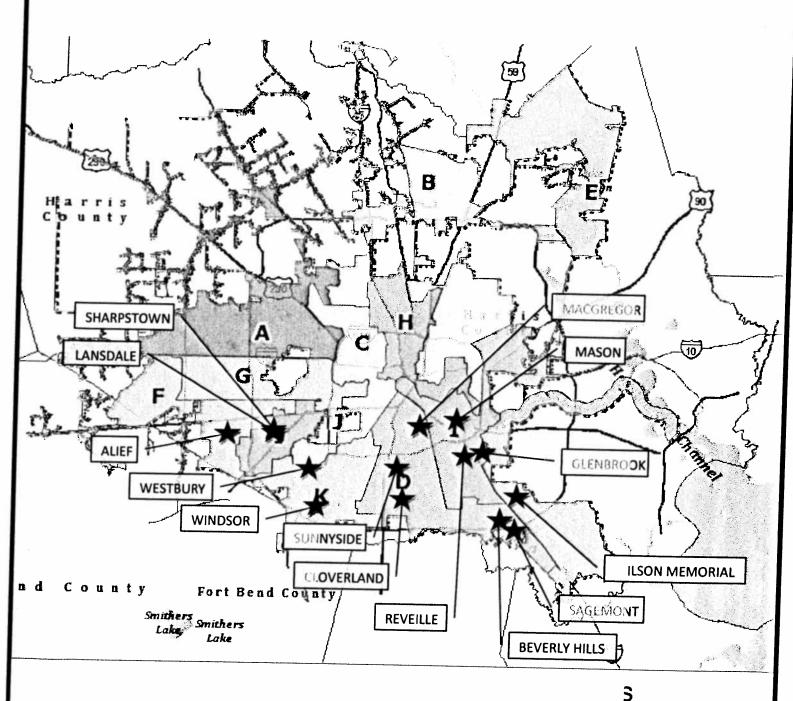
SM:JLN:LJ:DE:de

c: Marta Crinejo, Jacquelyn L. Nisby, Mark Ross, Morris Scott, Christopher Gonzales, Luci Correa, Lisa Johnson, Calvin Curtis, Martha Leyva, File 712



Parks: Denver Harbor (494H), DeZavala (495S), Eastwood (494T), Emancipation (493U), Finnigan (494G), Greenwood (497A), Hobart Taylor (455P), Tidwell (454D), Moody (453Y), Memorial (492K), Moffitt (Agnes) (449R), TC Jester (451M), Stude (493B), Schwartz (451N), Tuffly (494B), Robinson (495L), Lincoln (412Q), Love (452Z), Northline (413W)





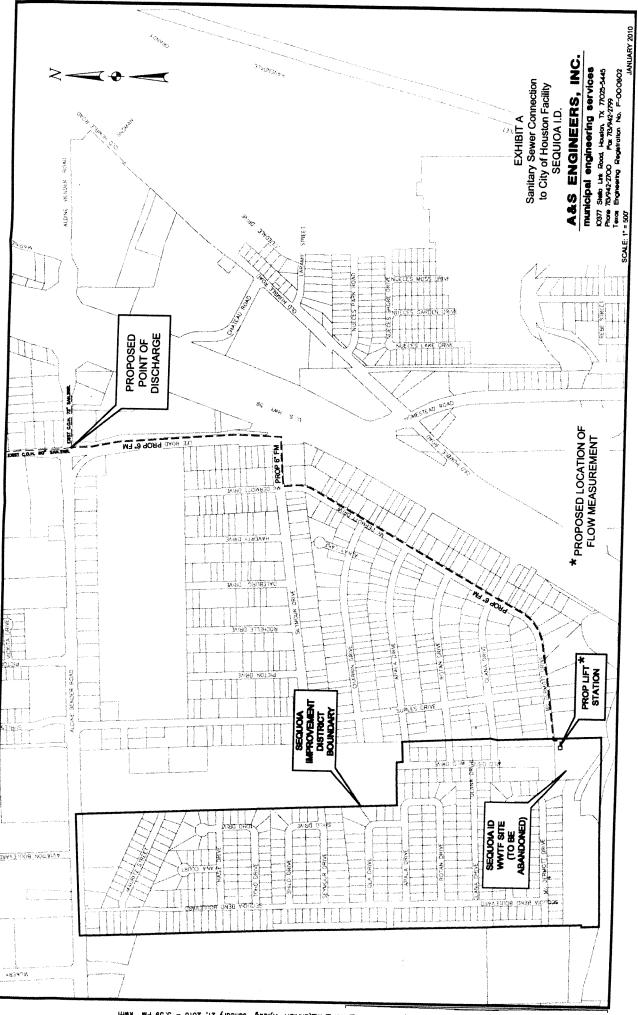
Parks: Alief (529E), Beverly Hills (576S), Cloverland Park (573L), Glenbrook (535Q), Westbury (531W), Mason (535A), MacGregor (534E), Windsor Village (571P), Lansdale (530K), Sharpstown (530F), Sagemont (576Y), Reveille (535S), Sunnyside (533X)

Sewer Service Agreement between the City of Houston Improvement District. FROM (Department or other point of origin):	UNCIL ACTION a Sanitary and Sequoia	Page 1 of 1	Agenda Item #
•	Origin	ation Date	Agenda Date
Department of Public Works and Engineering QURECTOR'S SIGNATURE			MAY 3 0 2012
Dante W. Krueger, P.	Counc	il District affe "ET	cted:
or additional information contact:	Date ar	nd identificati	Carr
Mark L. Loether, P.E., CEM, PTOE Deputy Director, (832) 395-2705	Counci	l action:	on of prior authorizing
RECOMMENDATION: (Summary)			
PECIFIC EXPLANATION:			
Request that City Council approve a Sanitary Sewer (the "City") and Sequoia Improvement District (the located in the vicinity of Aldine Bender Road, Lau District is outside the corporate limits of the City, ("ETJ").	der Road, J.F.I but within the	K. Boulevard City's extra-	nsists of 509.9 acres and Lee Road. The territorial jurisdiction
Request that City Council approve a Sanitary Sewer (the "City") and Sequoia Improvement District (the located in the vicinity of Alding Part 1	der Road, J.F.I but within the	K. Boulevard City's extra-	nsists of 509.9 acres and Lee Road. The territorial jurisdiction
Request that City Council approve a Sanitary Sewer (the "City") and Sequoia Improvement District (the located in the vicinity of Aldine Bender Road, Laudistrict is outside the corporate limits of the City, ("ETJ"). The City will provide a maximum of 120,015 gallons District. The District's wholesale wastowater consistent to the city of th	der Road, J.F.I but within the per 24-hour d	K. Boulevard City's extra- ay of wastev	nsists of 509.9 acres and Lee Road. The territorial jurisdiction water capacity to the
Request that City Council approve a Sanitary Sewer (the "City") and Sequoia Improvement District (the located in the vicinity of Aldine Bender Road, Lau District is outside the corporate limits of the City, ("ETJ"). The City will provide a maximum of 120,015 gallons District.	der Road, J.F., but within the per 24-hour d accordance wit 3 per 1,000 gal	K. Boulevard City's extra- ay of wastev Ch Chapter 47 lons.	nsists of 509.9 acres and Lee Road. The territorial jurisdiction vater capacity to the -140(c) of the City of

Finance Department

Other Authorization:

Mark L. Loethen, P.E., CFM, PTOE
Deputy Director
Planning & Development Services Div.



FILE: H: \025102 - Sequolo LIff Station\dwg\Exhibita\HCAD_EXHIBIT_PROP_FM_(EXHIBIT_A).dwg Jonuary 21, 2010 - 3:59 PM kw

	To: Mayor via City Secretary REOUEST FOR COUNTY		
	SUBJECT: Approve an ordinance appropriating funds, and approving and authorizing payments for land acquisition costs, appraisal fees, relocation expenses and other services for various street and storm drainage projects in connection with the construction of facilities financed by the Street & Traffic Control and Storm Drainage DDSRF Fund.	CIL ACTION Page 1 of	Agenda Item #
	WBS N-000663-00RE-2-02		54
	FROM: (Department or other point of origin): Department of Public Works and Engineering	Origination Date 5/24/12.	Agenda Date
3	DIRECTOR'S SIGNATURE Daniel W. Krueger, P.E., Director, PW&E	Council District affected:	MAY 3 0 2012
	Nancy P. Collins Phone: (832) 395-3130 Senior Assistant Director	Date and identification of Council Action:	prior authorizing
	RECOMMENDATION: (Summary) Approve an ordinance appropriation for land acquisition costs, appraisal fees, relocation expenses and other sering connection with the construction of facilities financed by the Street & Transport and	vices for various street and saffic Control and Storm Drain	storm drainage project nage DDSRF Fund
	Source of Funding: \$ 3,000,000.00 Fund 4042- Street & Traffic Control SPECIFIC EXPLANATION:	and Storm Drainage DDSRF	U.P. 5/17/2019
	The Department of Public Works and Engineering (PWE) utilizes an a acquisition process associated with the construction of street and drainage PWE periodically brings an action before City Council adding appropriatio land acquisition costs, appraisal fees, relocation expenses and other servi These construction projects include, but are not limited to, those described in	ppropriation allocation to exe projects in the Capital Impost to this allocation. These to	spedite the real estate provement Plan (CIP).
	PWE has instituted a process to ensure that real estate acquisitions are paid Dedicated Drainage and Street Renewal Fund. Given the nature of most real be paid for out of ad valorem taxes. While most of the routine expenses	for from the appropriate fund	ding source within the rity of these costs will

PWE has instituted a process to ensure that real estate acquisitions are paid for from the appropriate funding source within the Dedicated Drainage and Street Renewal Fund. Given the nature of most real estate acquisitions, the majority of these costs will be paid for out of ad valorem taxes. While most of the routine expenses are paid against this allocation with no additional action required, payments for the acquisition of parcels with a consideration of \$50,000.00 or greater (purchases as they are negotiated or condemnation awards to be deposited) require further Council action and approval. The same appropriation ordinance will apply to all acquisitions made using these funds.

A separate blanket ordinance authorizing condemnation of parcels that cannot be negotiated as purchases may also be submitted for Council approval for each project as needed at a later time. This action is required for compliance with Chapter 21 of the Texas Property Code.

Therefore, it is recommended that a blanket appropriation ordinance be passed appropriating \$3,000,000.00 for the various street and storm drainage projects, finding a public necessity for the projects and approving and authorizing payments for land acquisition costs, appraisal fees, relocation expenses, title policy/services in connection with negotiations to settle purchases, recording fees, and court costs and expert witness fees associated with condemnations for the projects and other services for various street and storm drainage projects in connection with the construction of facilities financed by the Street and Traffic Control and Storm Drainage DDSRF Fund. This action will add \$3 million to the Street & Traffic Control and Storm Drainage DDSRF Fund 4042 real estate allocation for use in related projects in the CIP. Additional appropriations will be made as needed until all parcels have been acquired. This action will expedite the process of acquiring land in support of the capital improvements projects.

DWK:NPC:mcs cc: Marta Crineio

	DECLIDED AUTHORY		Ę.
Financial Donaster aut.	REQUIRED AUTHORIZA	TION	CUIC #20MCS07B
Financial Department:	Other Authorization:	Other Authorization:	
	general.	W. Fin	
	Daniel R. Menendez, P.E.	Mark L. Loethen, P.E., CFM, PTC	VE.
	Deputy Director	Deputy Director	Æ
A011.A Rev.3/94	Engineering and Construction Division	Planning and Development Service	es Division

530-0100403-00

EXHIBIT "A"

	Council District Key Map		T		A 449C, D, 450A	A 450 B		H 452D, 412Z	D, K 572C D.G.H	A 449L.O	В,Н 454Р		B,H 494C, D, 495A,B,C		B 373R, 374N.P	A,B 411X,Y,Z 412 W X	H 413S, W	H 453T	В,Н	S	В	ad K	В,Н		H 495E, F	мау G 488G,H , 489E	494 K, L,	453N,S			ALL ALL	1 1 2 4007	489A,B,E,F
PROJECT	- 1	Ella (Wheatley) Paving and Draingge: W. 1995	Fulton Paving and Drainage: F Tidwell to E Dail.	Tanner Road Paving and Drainage: Hommelton 11	Tanner Road Daving (Homostod High	Holmes Road Daving and	Yale Paving and Drainage: Tidurall 6, 18, 5	Kirby Paying and Draingte. Howell to W. Parker	Rrittmoore Daving and Diamage. Fannin to Airport	Hirsch Dood Donies 15		Wallisville Paving and Drainge. In-610 to Wallisville	Long Point Paving and Drainage: Lockwood to Wayside	Greens Rd Paving and Draingge. Fecti to Hollister	W. Little York Paving and Drainede. Jr. Blvd. to Aldine Westfield	Northline Paying and Project Paris	Airline Paving and Drainage. Parker to Canino	Parker Road Paving and Orging 11		Haves Street Paving and Design of De	Buffalo Speedway Daving and Drainage: Briar Forest to Wilcrest	Clinton Dr. Paving and Project. B. Clinton Dr. Paving and Project. B. Clinton Dr. Paving and Project.	Manchester and Japhet Daving	Market Street Paying and Praises: M.O.	Memorial Drive Paving and Draingge. McCarty to Wayside	Clinton Drive Paving and Drainage: Nirwood to N. Eldridge Parkway G		Fulton Paving and Drainage: Onitman to Hoose to North Loop 610 C,H	Fondren Road Paving and Drainage: Hillcroft to Melland /res occ.	Miscellaneous Land Acquisition	Nottingham and Yorkshire Drainage and Davies of 1		Montrose Area and Midtown Prairage and B.
WBS	N-000475-0002-2-01	N-000533-0002-2-01	N-000542-0003-2-01	N-000589-0001-2-01	N-000589-0002-2-01	N-000590-0001-2-01	N-000592-0001-2-01	N-000594-0003-2-01	N-000597-0001-2-01	N-000617-0001-2-01	N-000623-0001-2-01	N-000626-0001-2-01	N-000674-0003-2-01	N-000686-0002-2-01	N-000687-0002-2-01	N-000696-0001-2-01	N-000697-0001-2-01	N-000708-0001-2-01	N-000751-0001-2-01	N-000780-0002-2-01	N-000784-0001-2-01	N-000787-0001-2-01	N-000796-0001-2-01	N-000797-0001-2-01	N-000798-0001-2-01	N-000804-0001-2-01	N-000816-0001-2-01	N-000818-0001-2-01	N-000821-0001-2-01	N-00663A-00RE-2-01	M-000247-0002-2-01	M-000290-0002 2 24	0-7-7000-067000-11

^{*}Project list is subject to change

REQUEST FOR COUNCIL ACTION

	**************************************	TR COUNCIL ACTION		
Street to N	Appropriation to Professional Engine he City of Houston and IDCUS, Inc. f lorth Shepherd Drive. N-000475-0002-3	eering Services Contract or Pinemont Drive: Ella	Page 1 of <u>2</u>	Agenda Item
FROM (Department or	other point of origin):	Origination Date	Accorde D	
Department of Public \	Norks and Engineering	5/24/12	Agenda Da	AY 3 0 2012
DIRECTOR'S SIGNATU	RE:	Council District affected:	L	. 0 0 2012
Daniel W. Krueger, P.E	£ 1	С	Op	•
For additional informati Ravi Kaleyatodi, P.E., (Senior Assistant Directo	CPM Phone: (832)/2016/2325	Date and identification of Council action: Ordinance No. 2011-0264		
RECOMMENDATION: (S Approve an Ordinance a Inc.	Summary) appropriating additional funds for Pro			
Amount and Source of F \$917,875.38 from Fund Appropriation of \$288,38	unding: No. 4042 Street & Traffic Control and 51.00 from Fund No. 4506 Street and	d Storm Drainage DDSRF.	5/11/20 Original (prev	/2 / vious)
DESCRIPTION/SCOPE: To major thoroughfare standard the curbs, a detention position po	FICATION: This project is part of the test of the design of the design of andards. The proposed project improposed and an underground drainage sywater mains and two traffic signals.	f approximately 7,660 linear	r feet of road	harar midanin
OCATION: The project	area is generally bound by West Tidv the east and Ella Street on the west	vell Road on the north, Wes . The project is located in h	st 43 rd Street Key Map Grid	on the south, ds 452 F, G &
REVIOUS HISTORY AND 011-0264. The scope of lesign, Phase III - Conshase I was funded. Urervices.	SCOPE City Council approved the construction Phase Services and Addition of the Contract, the consultant in the Contract in th	original Contract on April 13 d the Phase I - Preliminary nal Services. However, on nas completed Phase I –	3, 2011 by O Design, Ph ly Basic Ser Preliminary	rdinance No. ase II - Final vices fee for Engineering
	Services Fees are possible to	, wanto la Servicie		t t
	· , ····			
	REQUIRED AUTHORIZATION	ON	CUIC ID #	20.IFM19
ance Department:	Other Authorization:	Other Authorization	•	Ma
		Daniel R. Menendez Engineering and Co	z. P.E. Denu	ity Director vision

Date	
	SUBJECT: Additional appropriation to Professional
į ·	Linguiteering Services Contract between the City of Havet
1 ,	and 10003, Inc. for Pinemont Drive: Ella Stroot to Name
	Shepherd Drive. WBS No. N-000475-0002-3

Originator's Initials

JFM

Page 2 of 2

The Contract also includes certain Additional Services to be paid as lump sum or on a reimbursable basis. The Additional Services include Topographic Survey, Parcel Maps, Environmental Site Assessments, and Traffic Control Plans, Signalization, Tree Protection, SWPPP, and Street Lighting. The total Additional Services appropriation is \$336,420.39.

The total requested appropriation is \$917,875.38 to be appropriated as follows: \$798,152.50 for Contract services and \$119,722.88 for CIP Cost Recovery.

PAY OR PLAY PROGRAM:

The proposed contract requires compliance with the City's 'Pay or Play' ordinance regarding health benefits for employees of City contractors. In this case, the contractor provides health benefits to eligible employees in compliance with City policy.

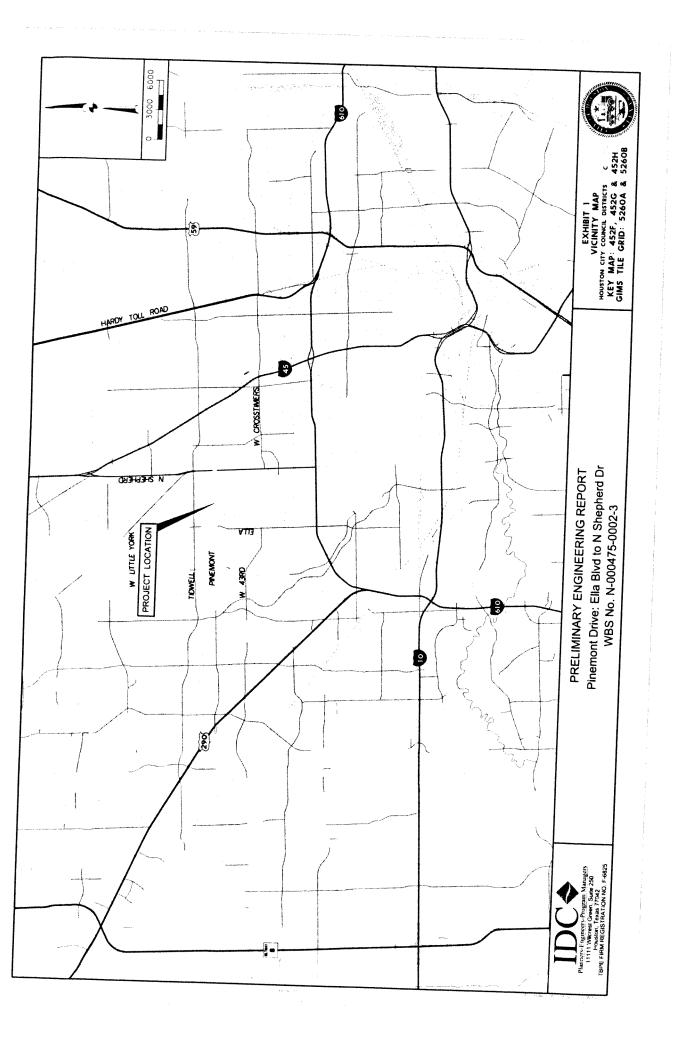
<u>M/WBE PARTICIPATION</u>: The M/WBE Participation for this project is set at 24%. The current contract amount for Pinemont Drive: Ella Street to North Shepherd Drive is \$250,739.58. The consultant has been paid \$167,101.25 (66.64%) to date. Of this amount, \$16,267.50 (9.73%) has been paid to M/WBE sub-consultants to date. Assuming the approval of this requested additional appropriation, the contract amount will be increased to \$1,048,892.08. The consultant has proposed the following firms to achieve this goal.

Name of Firms 1. Previous M/WBE Work 2. HVJ Associates, Inc.	Work Description Environmental Site Assessment Phase II, Geotechnical Investigation	Amount \$16,267.50 \$31,556.00	% of Total Contract 1.55% 3.01%
3. JAG Engineering, Inc.	Topographical Survey, Right-of-way Mapping	\$136,800.00	13.04%
EPIC Transportation Group, LP.	Traffic Signal Design	\$45,518.50	4.34%
5. Accessibility Check	TDLR	\$730.00	0.07%
6. B & E Reprographics, Inc.	Reproduction	<u>\$20,991.35</u>	2.00%
	TOTAL	\$251,863.35	24.01%

DWK:DRM:RK:JHK:JFM:aj

Z:\constr\A-SB-DIV\PGAL\Projects\N-0475-2 Pinemont\RCA\RCA - Design-04-30-2012.docx

ec: WBS No. N-000475-0002-3 (1.2 DSGN RCA PH II & III)



Agenda Date: Page 1 of 2 Agenda Date:	TO: Mayor via Cit		REQUEST FOR COU	NCII ACT	TION.
Department of Public Works and Engineering DIRECTOR'SIGNATURE Daniel W. Kruege Director Council District affected: Daniel W. Kruege Director Daniel W. Kruege Director For additional information contact: For Additional information contact: Carry Date and Identification of prior authorizing Council action: Ordinance No. 2008-0816; Date 09/10/2008 RECOMMENDATION: (Summary) Approve an Ordinance authorizing an Amendment to the Engineering Services Contract with Othon, Inc. appropriating additional funds. Amount and Source of Funding: \$684,600.87 from Fund 4042 - Street and Traffic Control and Storm Drainage DDSRF. Original (previous) appropriation of \$677,263.00 from Street & Bridge Consolidated Construction Fund No. 4506 PROJECT NOTICE/JUSTIFICATION: This project is part of the Street and Traffic Capitol Improvement Project (Cli service area. DESCRIPTION/SCOPE: This project consists of the design of approximately 7,200 linear feet of roadway vieto to major thoroughfare standards. The proposed project improvements include a four lane divided roadway with flooding. LOCATION: The project on Hughes Road is generally bounded by Beltway 8 on the north and Sage Canyon (the Original contract included Phase I – Preliminary Design, Phase II – Final Design, Phase II – Construction Planding Project in Services on July 29, 2011, the Fulton Street project was suspended due to a change Scruces in Services on July 29, 2011, the Fulton Street project was suspended due to a change Construction Services and Additional Services. On July 29, 2011, the Fulton Street project was suspended due to a change Construction Services and Additional Services. The negotiated maximum fee for Phase II and Phase II – Final Design, Phase II –	SUBJECT: Amend City of I Limits. V	ment to Professional Engineering Servi Houston and Othon, Inc. for Hughes Ro VBS No. N-000705-0001-3		Page	Agenda Item :
Department of Public Works and Engineering DIRECTOR'S IGNATURB Daniel W. Kruege E. Director For additional information contact: Council District affected: Daniel W. Kruege E. Director For additional information contact: Council District affected: Date and identification of prior authorizing Council action: Ordinance No.2008-0816; Date 09/10/2008 RECOMMENDATION: (Summary) Approve an Ordinance authorizing an Amendment to the Engineering Services Contract with Othon, Inc. Amount and Source of Funding: \$684,600.87 from Fund 4042 - Street and Traffic Control and Storm Drainage DDSRF. Original (previous) appropriation of \$677,263.00 from Street & Bridge Consolidated Construction Fund No. 4506 PROJECT NOTICEJUSTIFICATION: This project is part of the Street and Traffic Capitol Improvement Project (Cli service area. DESCRIPTIONISCOPE: This project consists of the design of approximately 7,200 linear feet of roadway reconstruction major thoroughfare standards. The proposed project improvements include a four lane divided roadway with flooding, LOCATION: The project on Hughes Road is generally bounded by Beltway 8 on the north and Sage Canyon (the Limit) on the south. The project is located on Key Map Grids 576Y, 616B, and 616C. PREVIOUS HISTORY AND SCOPE: The original contract with Othon, Inc. was approved on September 10, 20C Ordinance No. 2008-0816, for the Fulton Street project, from Quitman to Hogan Street. The scope of services uservices, and Additional Services. On July 29, 2011, the Fulton Street project was suspended due to a change Services, and Additional Services. On July 29, 2011, the Fulton Street project was suspended due to a change Construction Project and will perform Phase I – Preliminary Design, Phase II – Final Design, Phase II is pergitated and will perform Phase I – Preliminary Design, Phase II – Final Design, Phase II is pergitated and	FROM: (Department of	or other point of origin):	Origination Date:		
Date and identification of prior authorizing Ravi Kaleyatodi, P.E., CPM Phone: (832) 395-2326 Bate and identification of prior authorizing Council action: Ordinance No.2008-0816; Date 09/10/2008 RECOMMENDATION: (Summary) Approve an Ordinance authorizing an Amendment to the Engineering Services Contract with Othon, Inc. Amount and Source of Funding: \$684,600.87 from Fund 4042 - Street and Traffic Control and Storm Drainaged DDSRF. Original (previous) appropriation of \$677,263.00 from Street & Bridge Consolidated Construction Fund No. 4506 PROJECT NOTICE/JUSTIFICATION: This project is part of the Street and Traffic Capitol Improvement Project (Cli service area. DESCRIPTION/SCOPE: This project consists of the design of approximately 7,200 linear feet of roadway reconstruction are include a four lane divided roadway with to major thoroughfare standards. The proposed project improvements include a four lane divided roadway with flooding, LOCATION: The project on Hughes Road is generally bounded by Beltway 8 on the north and Sage Canyon (the Originance No. 2008-0816, for the Fulton Street project, from Quitman to Hogan Street. The scope of services used to Construction of Project in Project in Project in Project in Hughes Road is generally bounded by Beltway 8 on the north and Sage Canyon (the Originance No. 2008-0816, for the Fulton Street project, from Quitman to Hogan Street. The scope of services used in Preliminary Design, Phase II – Final Design, Phase II – Construction Profunding priority. Under the consultant has completed Phase I – Preliminary Design, Phase II – Final Design, Phase II –	Department of Public	: Works and Engineering	5/23/12	l	
Daniel W. Krueger E. Director For additional information contact: Ravi Kaleyatodi, P.E., CPM Phone: (832) 395-2326 Senior Assistant Director RECOMMENDATION: (Summary) Approve an Ordinance authorizing an Amendment to the Engineering Services Contract with Othon, Inc. appropriating additional funds. Amount and Source of Funding: \$684,600.87 from Fund 4042 - Street and Traffic Control and Storm Drainage DDSRF. Original (previous) appropriation of \$677,263.00 from Street & Bridge Consolidated Construction Fund No. 45006 PROJECT NOTICE/JUSTIFICATION: This project is part of the Street and Traffic Capitol Improvement Project (Cli is necessary to meet City of Houston Standards as well as improve traffic circulation, mobility, and drainage service area. DESCRIPTION/SCOPE: This project consists of the design of approximately 7,200 linear feet of roadway reconstrustion major thoroughfare standards. The proposed project improvements include a four lane divided roadway with of flooding. DESCRIPTION/SCOPE: The project consists of the design of approximately 7,200 linear feet of roadway reconstrustion and the project of the project o	DIRECTOR'S SIGNAT	URB (1)	Council District affordada	1917	11 3 0 2012
For additional information contact: Ravi Kaleyatodi, P.E., CPM Phone: (832) 395-2326 Reavi Kaleyatodi, P.E., CPM Phone: (832) 395-2326 Recommendation: Reco	Daniel W. Krueger	A Director	1		
Ravi Kaleyatodi, P.E., CPM Phone: (832) 395-2326 Revi Kaleyatodi, P.E., CPM Phone: (832) 395-2326 Recommendation: Ordinance No. 2008-0816; Date 09/10/2008 RECOMMENDATION: (Summary) Approve an Ordinance authorizing an Amendment to the Engineering Services Contract with Othon, Inc. appropriating additional funds. Amount and Source of Funding: \$684,600.87 from Fund 4042 - Street and Traffic Control and Storm Drainage DDSRF. Original (previous) appropriation of \$677,263.00 from Street & Bridge Consolidated Construction Fund No. 4506 PROJECT NOTICE/JUSTIFICATION: This project is part of the Street and Traffic Capitol Improvement Project (Cli service area. DESCRIPTION/SCOPE: This project consists of the design of approximately 7,200 linear feet of roadway reconstruction from the proposed project improvements include a four lane divided roadway with or the summary of the street lighting, necessary underground utilities, and a new underground drainage system to mitigate in the south. The project on Hughes Road is generally bounded by Beltway 8 on the north and Sage Canyon (the Limit) on the south. The project is located on Key Map Grids 576Y, 616B, and 616C. PREVIOUS HISTORY AND SCOPE: The original contract with Othon, Inc. was approved on September 10, 200 Cordinance No. 2008-0816, for the Fulton Street project, from Quitman to Hogan Street. The scope of services used on Cost of the Construction Project, ground for the Fulton Street project, from Quitman to Hogan Street. The scope of services usefunding priority. Under the contract, the consultant has completed Phase II – Final Design, Phase III – Construction Profunding priority. Under the contract, the consultant has completed Phase II – Preliminary Design Services. SCOPE OF AMENDMENT AND FEE: Under the scope of this amendment, the consultant, Othon, Inc., was reassigned to the scope of time and materials. The Basic Services fees for Phase III and Phase III – Final Design, Phase III – Final Design, Phase III – Final Design, Phase III – Final Design Phase II			1 75		
Approve an Ordinance authorizing an Amendment to the Engineering Services Contract with Othon, Inc. Approve an Ordinance authorizing an Amendment to the Engineering Services Contract with Othon, Inc. Amount and Source of Funding: \$684,600.87 from Fund 4042 - Street and Traffic Control and Storm Drainage DDSRF. Original (previous) appropriation of \$677,263.00 from Street & Bridge Consolidated Construction Fund No. 4506 PROJECT NOTICE/JUSTIFICATION: This project is part of the Street and Traffic Capitol Improvement Project (Cliservice area. DESCRIPTION/SCOPE: This project consists of the design of approximately 7,200 linear feet of roadway reconstruction from a four lane divided roadway with a flooding, in the project on Hughes Road is generally bounded by Beltway 8 on the north and Sage Canyon (the Limit) on the south. The project is located on Key Map Grids 576Y, 616B, and 616C. PREVIOUS HISTORY AND SCOPE: The original contract with Othon, Inc. was approved on September 10, 200 Ordinance No. 2008-0816, for the Fulton Street project, from Quitman to Hogan Street. The scope of Services us Services, and Additional Services. On July 29, 2011, the Fulton Street project was suspended due to a change for the Hughes Road project and will perform Phase II – Final Design, Phase III – Construction Please II – Preliminary Design, Phase III – Final Design,	Ravi Kaleyatodi, P.E.	CPM Phone: (832) 205 7227	Council action:		
Approve an Ordinance authorizing an Amendment to the Engineering Services Contract with Othon, Inc. Amount and Source of Funding: \$684,600.87 from Fund 4042 - Street and Traffic Control and Storm Drainage DDSRF. Original (previous) appropriation of \$677,263.00 from Street & Bridge Consolidated Construction Fund No. 4506 PROJECT NOTICE/JUSTIFICATION: This project is part of the Street and Traffic Capitol Improvement Project (Clision accessary to meet City of Houston Standards as well as improve traffic circulation, mobility, and drainage service area. DESCRIPTION/SCOPE: This project consists of the design of approximately 7,200 linear feet of roadway reconstruction major thoroughfare standards. The proposed project improvements include a four lane divided roadway with of the street lighting, necessary underground utilities, and a new underground drainage system to mitigate flooding. LOCATION: The project on Hughes Road is generally bounded by Beltway 8 on the north and Sage Canyon (the Limit) on the south. The project is located on Key Map Grids 576Y, 616B, and 616C. PREVIOUS HISTORY AND SCOPE: The original contract with Othon, Inc. was approved on September 10, 200 Ordinance No. 2008-0816, for the Fulton Street project, from Quitman to Hogan Street. The scope of services us Services, and Additional Services. On July 29, 2011, the Fulton Street project was suspended due to a change funding priority. Under the contract, the consultant has completed Phase I – Preliminary Design, Phase III – Final Design, Phase III – Final Design, Phase Or the Hughes Road project and will perform Phase I – Preliminary Design, Phase III – Final			Ordinance No.2008-0816; Dat	e 09/10/20	08
Amount and Source of Funding: \$684,600.87 from Fund 4042 - Street and Traffic Control and Storm Drainage DDSRF. Original (previous) appropriation of \$677,263.00 from Street & Bridge Consolidated Construction Fund No. 4506 PROJECT NOTICE/JUSTIFICATION: This project is part of the Street and Traffic Capitol Improvement Project (CII is necessary to meet City of Houston Standards as well as improve traffic circulation, mobility, and drainage service area. DESCRIPTION/SCOPE: This project consists of the design of approximately 7,200 linear feet of roadway reconstruction major thoroughfare standards. The proposed project improvements include a four lane divided roadway with original standards, and a new underground drainage system to mitigate flooding. LOCATION: The project on Hughes Road is generally bounded by Beltway 8 on the north and Sage Canyon (the Limit) on the south. The project is located on Key Map Grids 576Y, 616B, and 616C. PREVIOUS HISTORY AND SCOPE: The original contract with Othon, Inc. was approved on September 10, 200 Ordinance No.2008-0816, for the Fulton Street project, from Quitman to Hogan Street. The scope of services used the Original contract included Phase I – Preliminary Design, Phase III – Final Design, Phase III – Construction Profunding priority. Under the contract, the consultant has completed Phase I - Preliminary Design Services. SCOPE OF AMENDMENT AND FEE: Under the scope of this amendment, the consultant, Othon, Inc., was reassig for the Hughes Road project and will perform Phase I – Preliminary Design, Phase II – Final Design, Phase II of the Hughes Road project and will perform Phase I – Preliminary Design, Phase II is proprieted as a last Services fees for Phase II and Phase III is preprieted as a last Service of the amount of \$48.14 for the scope of the services fees for Phase III and Phase III is preprieted as a last Service of the services as a last Service of the services of t		• •			
Amount and Source of Funding: \$684,600.87 from Fund 4042 - Street and Traffic Control and Storm Drainage DDSRF. Original (previous) appropriation of \$677,263.00 from Street & Bridge Consolidated Construction Fund No. 4506 PROJECT NOTICE/JUSTIFICATION: This project is part of the Street and Traffic Capitol Improvement Project (CII is necessary to meet City of Houston Standards as well as improve traffic circulation, mobility, and drainage service area. DESCRIPTION/SCOPE: This project consists of the design of approximately 7,200 linear feet of roadway reconstruction for major thoroughfare standards. The proposed project improvements include a four lane divided roadway with original sidewalks, street lighting, necessary underground utilities, and a new underground drainage system to mitigate flooding. LOCATION: The project on Hughes Road is generally bounded by Beltway 8 on the north and Sage Canyon (the Limit) on the south. The project is located on Key Map Grids 576Y, 616B, and 616C. PREVIOUS HISTORY AND SCOPE: The original contract with Othon, Inc. was approved on September 10, 200 Ordinance No.2008-0816, for the Fulton Street project, from Quitman to Hogan Street. The scope of services us Services, and Additional Services. On July 29, 2011, the Fulton Street project was suspended due to a change funding priority. Under the contract, the consultant has completed Phase I - Preliminary Design, Phase III - Construction Professional Project and will perform Phase I - Preliminary Design, Phase II - Final Design, Phase II	approve an Ordinance appropriating additional	e authorizing an Amendment to the al funds.	Engineering Services Contr	act with (Othon, Inc., and
is necessary to meet City of Houston Standards as well as improve traffic circulation, mobility, and drainage service area. DESCRIPTION/SCOPE: This project consists of the design of approximately 7,200 linear feet of roadway reconstruction major thoroughfare standards. The proposed project improvements include a four lane divided roadway with of to major thoroughfare standards. The proposed project improvements include a four lane divided roadway with of sidewalks, street lighting, necessary underground utilities, and a new underground drainage system to mitigate flooding. LOCATION: The project on Hughes Road is generally bounded by Beltway 8 on the north and Sage Canyon (the Limit) on the south. The project is located on Key Map Grids 576Y, 616B, and 616C. PREVIOUS HISTORY AND SCOPE: The original contract with Othon, Inc. was approved on September 10, 200 Ordinance No.2008-0816, for the Fulton Street project, from Quitman to Hogan Street. The scope of services used to recommend the Original contract included Phase I – Preliminary Design, Phase III – Construction Project, the Construction Project was suspended due to a change funding priority. Under the contract, the consultant has completed Phase I - Preliminary Design Services. SCOPE OF AMENDMENT AND FEE: Under the scope of this amendment, the consultant, Othon, Inc., was reassign Construction Services and Additional Services. The negotiated maximum fee for Phase III is penditored as a basis for the amount of \$481,548.00 in the Additional Phase III is penditored as a basis for the amount of \$481,548.00 in the Additional Project of the Hughes Road project and will perform Phase II and Phase III is penditored as a basis for the amount of \$481,548.00 in the Additional Phase III is penditored as a basis for the amount of \$481,548.00 in the Additional Project of the Hughes Road project and will perform Phase II and Phase III in the Phase III is penditored as a basis for the amount of \$481,548.00 in the Additional Project III in the Plane III in the Phase III i	Amount and Source of \$684,600.87 from Fundappropriation of \$677,2	Funding: d 4042 - Street and Traffic Control and 263.00 from Street & Bridge Consolida	Storm Drainage DDSRF. Of	ر Priginal (pr	evious)
LOCATION: The project on Hughes Road is generally bounded by Beltway 8 on the north and Sage Canyon (the Limit) on the south. The project is located on Key Map Grids 576Y, 616B, and 616C. PREVIOUS HISTORY AND SCOPE: The original contract with Othon, Inc. was approved on September 10, 200 ordinance No.2008-0816, for the Fulton Street project, from Quitman to Hogan Street. The scope of services uservices, and Additional Services. On July 29, 2011, the Fulton Street project was suspended due to a change funding priority. Under the contract, the consultant has completed Phase I - Preliminary Design Services. SCOPE OF AMENDMENT AND FEE: Under the scope of this amendment, the consultant, Othon, Inc., was reassing for the Hughes Road project and will perform Phase I - Preliminary Design, Phase II - Final Design, Phase based on cost of time and materials. The Basic Services fees for Phase II and Phase III is negotiated as a basic Service of the services are presented as a basic Service of the services are presented as a basic Service of the services is \$35,328 basis for the amount of \$481,548,00 and \$481,54	DESCRIPTION/SCOPE: to major thoroughfare st	This project consists of the design of ap	proximately 7,200 linear feet	of roadway	drainage in the
PREVIOUS HISTORY AND SCOPE: The original contract with Othon, Inc. was approved on September 10, 2000 Ordinance No.2008-0816, for the Fulton Street project, from Quitman to Hogan Street. The scope of services us the Original contract included Phase I – Preliminary Design, Phase II – Final Design, Phase III – Construction Preservices, and Additional Services. On July 29, 2011, the Fulton Street project was suspended due to a change funding priority. Under the contract, the consultant has completed Phase I – Preliminary Design Services. SCOPE OF AMENDMENT AND FEE: Under the scope of this amendment, the consultant, Othon, Inc., was reassigned for the Hughes Road project and will perform Phase I – Preliminary Design, Phase III – Final Design, Phase Design on cost of time and materials. The Basic Services fees for Phase II and Phase III is pegatiated as a basis for the amount of \$481,548,00 and \$441,548.	LOCATION: The project Limit) on the south. The	on Hughes Road is generally bounded project is located on Key Map Grids 5	by Beltway 8 on the north and 76Y, 616B, and 616C	d Sage Ca	anyon (the City
for the Hughes Road project and will perform Phase I – Preliminary Design, Phase II – Final Design, Phase Construction Services and Additional Services. The negotiated maximum fee for Phase I Basic Services is \$35,328 basis for the amount of \$481,548,00 and \$4445.	PREVIOUS HISTORY AND DISTORY AND DISTORMAND PROPERTY OF THE PR	D SCOPE: The original contract with O 6, for the Fulton Street project, from Qu uded Phase I – Preliminary Design, Pha Services. On July 29, 2011, the Fulto ne contract, the consultant has comple	othon, Inc. was approved on itman to Hogan Street. The sase II – Final Design, Phase In Street project was suspended Phase I - Preliminary Design.	scope of s II – Consti ded due to	ruction Phase o a change of
basis for the amount of \$481,548.00 and \$115,417.00, respectively. The amendment also includes certain Addition investigations, environmental site assessment, traffic control, drainage study, storm water pollution prevention pland Technical Review presentation. The negotiated maximum fee for total additional services will be \$421,427.	or the Hughes Road process and assed on cost of time and asis for the amount of \$4 ervices to be paid eith vestigations, environment	AND FEE: Under the scope of this ame pject and will perform Phase I – Prelim Additional Services. The negotiated materials. The Basic Services fees for 81,548.00 and \$115,417.00, respective er as lump sum or on a reimbursal	ndment, the consultant, Otho ninary Design, Phase II – Fir naximum fee for Phase I Basic r Phase II and Phase III is neg ely. The amendment also incl ple basis which includes su	n, Inc., wanal Desigr Services i gotiated or udes certa	is reassigned in, Phase III – is \$35,328.00 in a lump sum ain Additional
REQUIRED AUTHORIZATION CUIC#20C 1700		REQUIRED AUTHORIZA	ATION		
Finance Department Other Authorization: CUIC#20CJZ09 Other Authorization:	rance Department	Other Authorization:	Other Authorization:	C.OHZU	MP)
Daniel R. Menendez, P.E., Deputy Director Engineering and Construction Division	2/07/11	·	Daniel R. Menendez, P.E., [Engineering and Construction	Deputy Dir	ector

REV. 02/07/11

Date	Subject:	Amendment to Professional Engineering Services Contract between the City of Houston and Othon, Inc. for Hughes Road from Beltway 8 to City Limits.	Originator's Initials	Page 2 of <u>2</u>
		WBS No. N-000705-0001-3		

The total negotiated contract services amount for Hughes Road is \$1,053,720.00. The amount remaining from the Fulton Street project is \$458,414.90. Therefore, an additional amount of \$595,305.10 will be needed for the Hughes Road contract services.

The total requested appropriation is \$684,600.87 to be appropriated as follows: \$595,305.10 for contract services and \$89,295.77 for CIP cost recovery.

PAY OR PLAY PROGRAM:

The proposed contract requires compliance with the City's 'Pay or Play' ordinance regarding health benefits for employees of City contractors. In this case, the contractor provides health insurance benefits to eligible employees in compliance with City policy.

M/WBE PARTICIPATION: The M/WBE goal established for the overall project is set at 24%. The original contact approved by Ordinance No.2008-816 totals \$615,693.00. The consultant has been paid \$157,278.10 (25.54% to date). Of this amount, \$27,025.00 (17.18%) has been paid to MWBE consultants to date. Assuming approval of this Amendment, the total contract amount will be increased to \$1,210,998.10. The consultant has proposed the following firms to achieve this goal:

Prior MWBE work Kuo & Associates, Inc. HVJ Associates, Inc. Amani Engineering, Inc. B & E Reprographics, Inc	Survey & Engineering Geotechnical Engineering Reproduction TOTAL	Amount \$27,025.00 \$141,673.00 \$29,800.00 \$82,000.00 \$15,500.00 \$295,998.00	% of Contract 2.23% 11.70% 2.46% 6.77% 1.28% 24.44%
MBE - Name of Firms	Work Description	<u>Amount</u>	% of Contract
	Prior MWBE work Kuo & Associates, Inc. HVJ Associates, Inc. Amani Engineering, Inc.	Prior MWBE work Kuo & Associates, Inc. HVJ Associates, Inc. Amani Engineering, Inc. B & E Reprographics, Inc Survey & Engineering Geotechnical Engineering Reproduction	Prior MWBE work Kuo & Associates, Inc. HVJ Associates, Inc. Amount \$27,025.00 Survey & Engineering \$141,673.00 Geotechnical \$29,800.00 Amani Engineering, Inc. Engineering \$82,000.00 B & E Reprographics, Inc Reproduction \$15,500.00

DWK:DRM:RK:JK:CJZ

cc: File No. N-000705-0001-3

10:	May	or via City S	Secretary REQUEST FOR COUNCIL ACTION					
SUBJ		Almeda Road Almeda Bridg	Reconstruction Replacement	Professional En	gineeri loore a o Old S	ng Services Contract nd Associates, Inc. for panish Trail (OST) and	Page 1 of <u>2</u>	Agenda Item #
į	l (Depa	rtment or oth	er point of origin	n):	Origin	nation Date 5/24/12	Agenda M∆	Date Y 3 0 2012
DIREC	TOR'S	AIGNATURE	. And Enginee	ering	 	cil District affected:	111/	
10 > <		ueger, R.E.)-			JK 11	R	
KO	mi	I information	Yalódi.	5/14/12	Date a Counc	nd identification of prior il action:	authorizi	ng
Senior	Assist	odi, P.E. , CP ant Director	J	2) ['] 395-2326	Ordin	ance No. 2011-0295; Da	ite 04/27	/2011
Approv	e an C ates, Ir		propriating addit			Services Contract with \		
Fund No	o. 450 CT NC	6. DTICE/JUSTI	FICATION: Thi	5. \$500,747.00 O	Street	eet & Traffic Control and and Bridge Consolidated P. et & Traffic Capital Improand storm drainage.	d Constru	uction
roadway necessa techniqu replacen utilities. conjuncti LOCATIO south, So Grids 533 PREVIOU No.2011- II – Final	with riry und res (LII nent al The drion with Figure 1) (Contract 1) (medians, bike erground util. D). The Almend widening, ainage improh the Brays Ethe projects areeway 288 oand J.for Almend The scope of D. Phase III -	e trails, sidewalk ities. Almeda Paeda Bridge Repletive-lane undividuements include Bayou Channel I are generally bound the east and Saeda Paving and Scope: The of services under Construction Phenoments in the Paeda Paving and Scope: The of services under Construction Phenoments in the east and Saeda Paving and Scope: The of services under Construction Phenoments in the east and Scoperation Phenoments in	s, improved intersectiving is a pilot project will ded concrete roadway raising the bridge many overments by Haund by South MacGouth Braeswood of Key Map Grids 533 riginal Contract was the original contract.	ctions, rections, rections, rections, rections, rections, reconstructions, rections, r	oximately 6,000 linear ferovements include a six-linew inlets and undergroundesigned using Low Imput of approximately 850 limits to a proximately 850 limits above the 100 year flow Imput Flood Control Distributed on the north, Old Spatest. The projects are located on April 27, 2011 by sted of Phase I - Preliminated	ane dividual dividual storm pact Develor devel	ded concrete n sewer and elopment of roadway, id necessary in CD). ail on the Key Map ent. ce ign, Phase
paid eithe	er as lu	mp sum or o	ime and materian a reimbursable ditional Services	hasis I Indos this	eed agr contract	idditional services. Basioned upon amount. Additional the consultant has com	tional Se pleted 10	rvices were 00% Phase
			1	REQUIRED AUTHOR	RIZATIO	N CUIC ID #201	MR82	Ma
Finance D	epartm	ent:	Other Authoriz	ation:	:	Other Authorization:		1414
						home	1	
						Daniel R. Menendez, P Deputy Director	.E.,	

Engineering and Construction Division

Date

SUBJECT: Additional Appropriation to Professional Engineering Services Contract between the City of Houston and Walter P. Moore and Associates, Inc. for Almeda Road Reconstruction from MacGregor to Old Spanish Trail (OST) and Almeda Bridge Replacement over Brays Bayou. WBS No. N-000806-0001-3 and WBS No. N-000806-0002-3

Originator's Initials

Page 2 of 2

SCOPE OF THIS SUPPLEMENT AND FEE:

The additional funds are necessary to complete Phase II - Final Design, Phase III - Construction Phase services and various additional services. The Basic Services fees for Phase II and Phase III is negotiated on a lump sum amount. This supplement also includes certain additional services to be paid either as lump sum or on a reimbursable basis. The negotiated maximum amounts are noted in the following table.

<u>Services</u>	Almeda Paving FY12	Almeda Bridge Replacement FY12
Phase II	0.5.5.5.000	
Phase III	\$557,229.00	\$286,700.00
	\$135,388.00	\$51,380.00
Total Basic Services	\$692,617.00	
Additional Services		\$338,080.00
Total Contract Services	\$504,333.00	\$123,285.00
	\$1,196,950.00	\$461,365.00
CIP Cost Recovery	\$179,543.00	
Total Appropriation		\$69,205.00
	\$1,376,493.00	\$530,570.00

The Additional Services will include geotechnical investigation, storm water pollution prevention plans (SWPPP). street lighting, updating the Categorical Exclusion to a full Environmental Assessment report, public meetings, to meet TxDot requirements, reproduction, Hydraulics and Low Impact development design, traffic control plans, traffic signal design, traffic warrant studies at Old Spanish Trail and Almeda, tree mitigation, landscaping, and project coordination with TxDot, Texas Medical Center, Veteran Affairs Medical Center and Hermann Park Conservancy for the paving project and HCFCD for the Almeda Bridge Replacement.

The total cost for the Almeda Paving project is \$1,376,493.00 to be appropriated as follows: \$1,196,950.00 for contract services and \$179,543.00 for CIP Cost Recovery. The Almeda Bridge Replacement total cost is \$530,570.00, appropriated as follows: \$461,365.00 for contract services and \$69,205.00 for CIP Cost Recovery. Total cost for both projects is \$1,907,063.00.

PAY OR PLAY PROGRAM: The proposed contract requires compliance with the City's 'Pay or Play' ordinance regarding health benefits for employees of City contractors. In this case, the contractor provides health benefits to eligible employees in compliance with City policy.

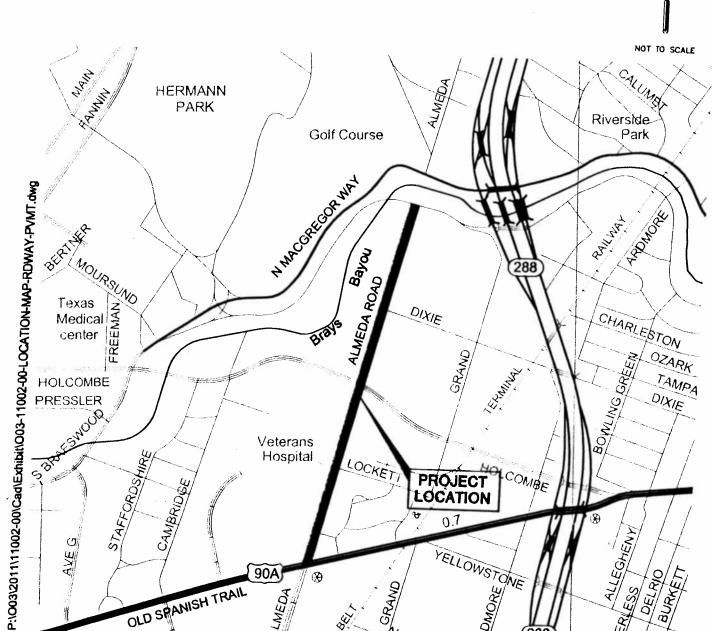
M/WBE INFORMATION: M/WBE goal established for the project is 24%. The original contract amount approved was a total of \$529,339.46. The consultant has been paid \$439,995.57(83.12%) to date. Of this amount \$213,090.06 (48.43%) has been paid to M/WBE sub-consultants to date. Assuming approval of the requested Additional Appropriation, the contract amount will be increased to \$2,187,654.46.

Name of Firms	Work Description	<u>Amount</u>	% of Contract
 Prior MWBE Work Kuo & Associates, Inc. Berg-Oliver Associates, Inc. CivilTech Engineering, Inc. B & E Reprographics, Inc. ISANI Consultants, LLP HVJ Associates, Inc. Asakura Robinson Company LLC DWK:DRM:RK:JHK:MR 	Various Services Survey and Row Mapping Environmental Services Hydraulics and Bridge Scour Analysis Reproduction Street Lighting and SWPPP Geotechnical Investigation Tree Mitigation and LID TOTAL	\$213,090.06 \$3,870.00 \$138,820.00 \$236,020.00 \$15,000.00 \$84,188.00 \$54,106.00 \$47,400.00 \$792,494.06	4

Z:\design\A-sw-div\WPDATA\MR\N-000806-0001 Almeda Road Rec\RCA 2010\Additional Appro\Almeda Paving. AddApprcombine.docx

C: WBS No. N-0000806-0001-3 (1.2 AA RCA_20MR82); WBS No. N-0000806-0002-3 (1.2 AA RCA_20MR82);





GRAND

ALICE

ALMEDA ROAD PAVING AND DRAINAGE

OLD SPANISH TRAIL

90A

FROM OLD SPANISH TRAIL TO S MacGREGOR WAY WBS No N-000806-0001-3 VICINITY MAP

COUNCIL DISTRICT D KEY MAP 533E,F & J

288

BURKETT

WALTER P. MOORE AND ASSOCIATES, INC. 1301 McKINNEY, SUITE 1100 HOUSTON, TEXAS 77010

PHONE: 713.630.7300 FAX: 713.630.7396

10:	Mayor via City Secretary	REQUEST FOR C	OUNCIL ACTION		
SUBJ	ECT: Contract Award for Neighbor WBS No. N-000383-0001-4,	rhood Street Reconstru R-000500-0121-4 and	uction Project 451. S-000500-0121-4.	Page 1 of 2	Agenda Item #
FROM	(Department or other point of origi	n):	Origination Date	Agenda Da	1 5 X
ı	ment of Public Works and Enginee	ering	5/24/12	MAY	3 0 201 2
Daniel	W. Krueger, P.E.		Council District affected	ı: K Mu	
Ravi Ka	itional information/contact: Duri kelleyleibde leyatodi, P.E., CPM Phone: (832)	= 5/1 HIL	Date and identification o Council action:	f prior autho	rizing
RECOM	MENDATION: (Summary) Accept I	low bid, award constru	ction Contract and appr	opriate funds	S.
\$4,591,9	and Source of Funding: \$5,543,58	35.58			

\$4,591,933.85 from the Street & Traffic Control and Storm Drainage DDSRF Fund No. 4042 \$951,651.73 from the Water and Sewer System Consolidated Construction Fund No. 8500

U.P. 5/17/2019 PROJECT NOTICE/JUSTIFICATION: This project is part of the Neighborhood Street Reconstruction Program and is required to improve the condition of residential streets and drainage in addition to enhancing the quality of life in the neighborhood.

<u>DESCRIPTION/SCOPE</u>: This project consists of the complete reconstruction of numerous neighborhood streets. The proposed improvements consist of concrete roadways with curb and gutter, sidewalks, drainage improvements along with underground utilities. The Contract duration for this project is 320 calendar days. This

LOCATION: The proposed streets, limits and Key Map grid locations are as follows:

Finance Department:

Other Authorization

CUIC# 20MKW25 Other Authorization:

Sung Chang, P.E., D.WRE, Deputy Director Public Utilities Division

Daniel R Menendez, P.E., Deputy Director Engineering and Construction Division

Date								
		SUBJECT: Contract Award for Neighborhood Street Reconstruction Project 451. WBS No. N-000383-0001-4, Initials	Page 2 of 2					
BIDS:	Bids were re	eceived on April 19, 2012. The four (4) hids are as follows:						

BIDS: Bids were received on April 19, 2012. The four (4) bids are as follows:

	(-1101)
Bidder 1. JFT Construction, Inc. 2. SER Construction Partners, LLC. 3. Conrad Construction Company, LTD 4. Total Contracting Limited	Bid Amount \$4,806,772.58 \$5,065,326.30 \$5,588,188.75 \$5,768,420.45
3. Conrad Construction Company LTD	\$5,065,326.30

AWARD: It is recommended that this construction Contract be awarded to JFT Construction, Inc. with a low bid of \$4,806,772.58 and that Addendum Number 1 be made a part of this contract.

PROJECT COST: The total cost of this project is \$5,543,585.58 to be appropriated as follows:

•	Bid Amount		appropriated
•	Contingencies Engineering and Testing Services CIP Cost Recovery	\$ \$	4,806,772.58 240,338.00 160,000.00 336,475.00

Engineering and Testing Services will be provided by The Geotest Engineering, Inc. under a previously approved

HIRE HOUSTON FIRST: The proposed contract requires compliance with the City's 'Hire Houston First' ordinance that promotes economic opportunity for Houston businesses and supports job creation. In this case the proposed contractor does not meet the requirements of Hire Houston First; no Hire Houston First firms were within three

PAY OR PLAY PROGRAM: The proposed contract requires compliance with the City's 'Pay or Play' ordinance regarding health benefits for employees of City contractors. In this case, the contractor provides health benefits to

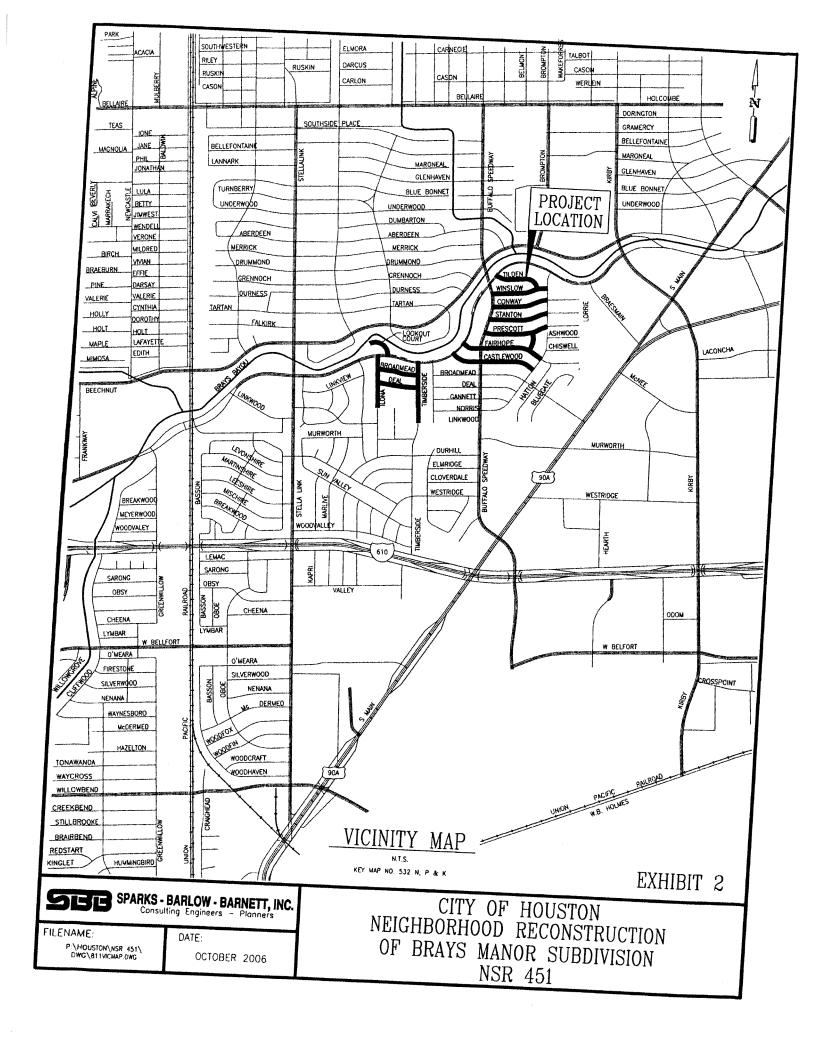
MBE/SBE INFORMATION: The low bidder has submitted the following program to satisfy the 9% MBE goal and the

- 1	·			go
	MBE - Name of Firms 1. C. Sanchez Trucking 2. Curb Planet, Inc. 3. Martinez, Guy & Maybik, Inc. 1. Professional Traffic Control TOTAL	Work Description Trucking Concrete Curbs Engineering Consulting Traffic Devices, Flagging	Amount \$195,000.00 \$ 20,000.00 \$ 25,000.00 \$192,609.00 \$432,609.00	% of Contract 4.06% 0.42% 0.52% 4.00% 9.00%
3	SBE - Name of Firms Access Data Supply, Inc. Atieh Engineering Fabrication, Inc. Castaneda Trucking Boring Tunneling Mickie Service Company, Inc. Traffic Systems Construction, Inc. TOTAL	Work Description Concrete Products Metal Fabrication Boring and Tunneling Water Hot Taps Traffic Signals	Amount \$144,578.00 \$ 13,500.00 \$ 57,840.00 \$ 23,300.00 \$ 97,257.00	9.00% % of Contract 3.01% 0.28% 1.21% 0.48% 2.02%
Α	Il known right-of-way, assemble to		\$336,475.00	7.00%

All known right-of-way, easements and/or right-of-entry required for the project have been acquired.

DWK:DRM:RK:MS:MKW

Z:\design\A-NP-DIV\NSR\Warrad\NSR-451 N-000383-0001-3\3.0 Final Design (Phase II)\3.7 Advertisement-Bid-Award\RCA\NSR 451 RCA docx



Mayor via City Secretary REQUEST FOR COUNCIL ACTION SUBJECT: Contract Award for Ella (Wheatley) Paving and Drainage, W. Little York to W. Gulf Bank. WBS N-000533-0002-4, R-000500-0114-4, Page Agenda Item # S-000500-0114-4 1 of 2 FROM: (Department or other point of origin): Origination Date: Agenda Date: Department of Public Works and Engineering MAY 3 0 2012 DIRECTOR'S SIGNATURE: Council District affected: Daniel W. Krueger, P.E., Director В 3K For additional information contact en laly dod Date and identification of prior authorizing Ravi Kaleyatodi, P.E., CPM/ Phone: (832) 395-2326 Council action: Senior Assistant Director RECOMMENDATION: (Summary) Accept low bid, award construction Contract and appropriate funds. Amount and Source of Funding: \$5,652,802.58 Fund 4040-METRO Projects Construction DDSRF. UP-\$2,482,076.52 Fund 8500-Water and Sewer System Consolidated Construction \$1,738,120.90 Fund 4042-Street & Traffic Control and Storm Drainage DDSRF \$9,873,000.00 Total Cost PROJECT NOTICE/JUSTIFICATION: This project is part of the Street and Traffic Capital Improvement Project (CIP) and is necessary to meet City of Houston Standards as well as improve traffic circulation, mobility, and drainage in the service area. Deterioration of existing pavement and future traffic volume requires that the roadway be reconstructed. **DESCRIPTION/SCOPE**: This project consists of right-of-way acquisition, design and construction of a half boulevard section within new Right-of-Way from De Walt Street to HCFCD P118-32-00 and construct four lane divided boulevard section from Harris County Flood Control District (HCFCD) P118-32-00 to W. Gulf Bank, along with storm drainage to eliminate localized surface ponding, improved sheet flow, heavy storm flow conveyance, accessible sidewalks, driveways, street lighting, traffic control and necessary underground utilities. Project includes crossings The Contract duration for this project is 540 calendar days. This project was designed by RS&H Inc. (Reynolds, LOCATION: The project is generally bound by W. Gulf Bank on the North, W. Little York on the South, IH- 45 on the East, and W. Montgomery on the West. The project is located in Key Map Grids 412P, 412T, 412X. BIDS: Bids were received on April 12, 2012. The six (6) bids are as follows: <u>Bidder</u> Bid Amount <u>Bidder</u> **Bid Amount** 1. Angel Brothers Enterprises, Ltd. \$8,546,950.10 4. Reytec Construction Resources, Inc. 2. Triple B Services, L.L.P. \$8,933,848.80 \$8,570,872.37 5. Conrad Construction Co., LTD 3. SER Construction Partners, LLC \$8,993,260,30 \$8,691,263.90 6. Total Contracting Limited \$9,130,391.50 REQUIRED AUTHORIZATION Finance Department 20MAC70 Other Authorization: Other Authorization: Daniel R. Menendez, P.E., Deputy Director Engineering and Construction Division

Date Subject: Contract Award for Ella (Wheatley) Paving and Drainage, W. Little York to W. Gulf Bank. WBS N-000533-0002-4, Originator's Page R-000500-0114-4, S-000500-0114-4 Initials 2 of 2

AWARD: It is recommended that this construction Contract be awarded to Angel Brothers Enterprises, Ltd. with a low bid of \$8,546,950.10 and that Addendum Number 1 be made a part of this Contract.

PROJECT COST: The total cost of this project is \$9,873,000.00 to be appropriated as follows:

## Standard ## \$8,546,950.10 Contingencies	_	D	•
• Engineering and Testing Services \$428,000.00 \$300,000.00	•	Bid Amount	\$8 546 050 40
• Engineering and Testing Services \$300,000.00	•	Contingencies	\$0,5 4 0,950.10
• CIP Cost Recovery \$300,000.00			\$428,000.00
CIP Cost Recovery		Engineering and Testing Services	
\$598,049.90	•	CIP Cost Recovery	
		- Cost Necovery	\$598,049.90

Engineering and Testing Services will be provided by Aviles Engineering Corporation under a previously approved

HIRE HOUSTON FIRST:

The proposed contract requires compliance with the City's 'Hire Houston First' ordinance that promotes economic opportunity for Houston business and supports job creation. In this case the proposed contractor meets the

PAY OR PLAY PROGRAM:

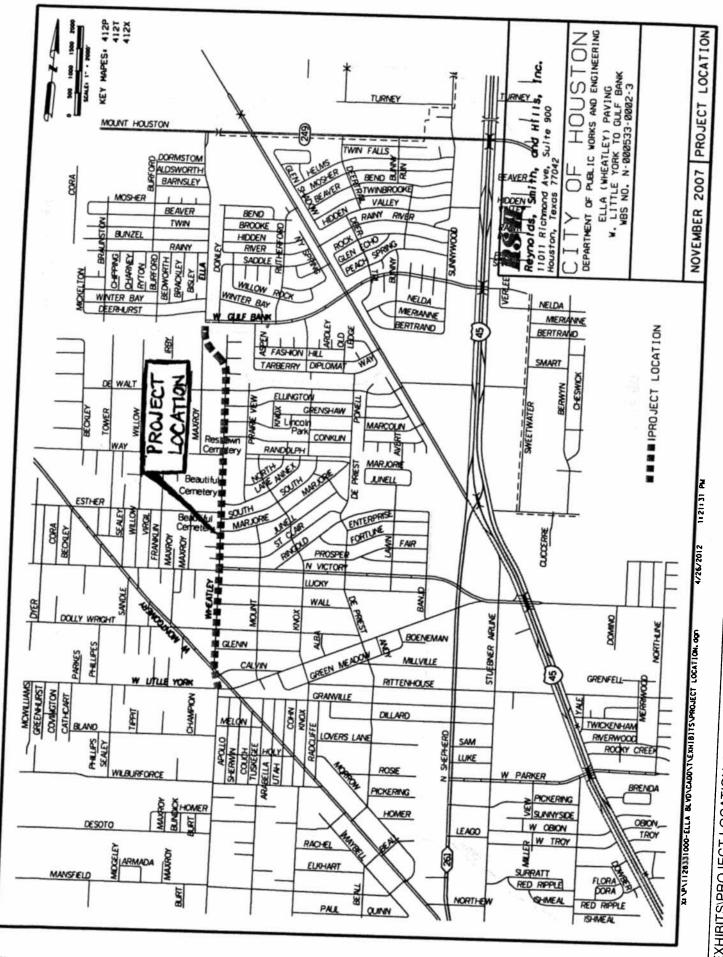
The proposed contract requires compliance with the City's 'Pay or Play' ordinance regarding health benefits for employees of City contractors. In this case, the contractor has elected to pay into the Contractor Responsibility Fund in compliance with City policy.

M/WBE PARTICIPATION: The low bidder has submitted the following proposed program to satisfy the 7% MBE goal and 10% SBE goal for this project.

MBE - Name of Firms 1 Curb Planet, Inc. 2 Professional Traffic Control 3 Reliable Signal & Lighting Solutions, LLC 4 Rosales R. Trucking	Work Description Curb & Gutter Service Flagmen Services Traffic Signal Services Dump Truck Services TOTAL	Amount \$60,059.25 \$30,000.00 \$396,696.00 \$112,000.00 \$598,755.25	% of Contract 0.70% 0.35% 4.64% 1.31% 7.00%
SBE - Name of Firms	Work Description	<u>Amount</u>	% of Contract
Contractors Paving Supply, LLP	Paving Materials	\$41,382.50	0.48%
2. Ideal Contracting Services, L.L.C.	Concrete Services	\$382,849.50	4.48%
/ Solvice Company, Inc.	Tapping Sleeve & Valve Services	\$76,950.00	0.90%
4. Regional Traffic Services, LLC	Pavement Marking Services	\$106,545.95	1.25%
5. Semarck Landscape Services Inc.	Landscaping Services	\$218,778.00	2.56%
6. Willow City Sign & Rail, Inc.	Pedestrian Rail Services TOTAL	\$29,700.00	0.35%
All known rights-of-way, easemonts and/and	JIAL	\$856,205.95	10.02%

All known rights-of-way, easements and/or right-of-entry required for the project have been acquired.

DWK:DRM:RK:JR:SAB:MC Z:\ecreshare\PROJECTS\STREETBRIDGE\N-000533-0001-4\POSTBID\RCA.doc



...\EXHIBITS\PROJECT LOCATION.dgn 4/26/2012 1:21:31 PM

SUBJECT:	r via City Secretary Contract Award for Citywide Traffic Sig WBS No. N-000650-0060-4.	nal Rebuild Package #1.	Page 1 of	Agenda Item #
FROM: (Den	artment or other point of origin):		2	40
Department	of Public Works and Engineering	Origination Date:	Agenda	
DIRECTOR'S	SIGNATURE: ueger, P.E., Director	Council District affected: A, C, D, E, I, J, K		MAY 3 0 2012
NA	Jinformation contact: Lawy alicel. 4 19 112 Didi, P.E., CPM Phone: (832) 395-2326 ant Director	Date and identification of Council action:	JK prior autho	orizing
Accept low bid	ATION: (Summary) d, award construction Contract and appropource of Funding: \$2.802.277.00 From	riate funds. Fund 4040 – METRO Proje		,

necessary to meet the standards for traffic signals at selected intersections and enhance safety and traffic mobility.

DESCRIPTION/SCOPE: This project consists of rebuilding traffic signals, curb-ramps, pavement markings, signing and other work as detailed on the plans. This project will improve the flow of traffic and reduce accidents at these locations. Duration of the project is 530 days. This project was designed by TEDSI Infrastructure Group, Inc.

LOCATION: The project area is in 14 locations.

No	Locations	Key Maps	Council Districts
1	Antoine at Victory	411U	A
2	34th at Mangum	451R	
3	W. 19th at Durham	452U	A
4	19th at Shepherd	452V	C
5	Blodgett at Scott		C
6	Calhoun at Griggs	533D	D
7		534J	D
	S. MacGregor at Scott	533H	D

No	Locations	Key Maps	Council Districts
8	Bay Area Blvd at Feathercraft		
9	75th at Navigation	618T	E
10		495S	1
	Navigation at S/SGT Macario Garcia	494V	1
11	Beechnut at Fondren	530L	<u> </u>
12	Gulfton at Rinwick		J
13	Creekbend at Fondren	531A	J
-		530Y	K
14	Fondren at Orem	570R	
		J J/UK	K

BIDS: Bids were received on March 15, 2012. The Four (4) bids are as follows:

Bide		() side die as follows:
 Tra Tra Rep 	ffic Systems Construction, Inc. f-Tex, Inc. public ITS, Inc. ffer & Son, LTD	Bid Amount \$2,464,125.30 \$2,840,532.05 \$3,012,024.50 \$3,128,269.70
FOLUDED		Ψ0,120,209.70

NEWUIKHI) AIITUODIZATION	i i
REQUIRED AUTHORIZATION CUIC#20KBH04	
Finance Department Other Authorization: Other Authorization: Daniel R. Menendez, P.E., D Engineering and Construction	Poputy Director

Date	Subject:	Contract Award for O'		
	1	Contract Award for Citywide Traffic Signal Rebuild Package #1.	Originator's Initials	Page
		WBS No. N-000650-0060-4.	initials	2 of <u>2</u>
AWARD: It is red	Commended	that this construction of		

AWARD: It is recommended that this construction Contract be awarded to Traffic Systems Construction, Inc. with a low bid of \$2,464,125.30 and that Addendum Number One be made a part of this Contract.

PROJECT COST: The total cost of this project is \$2,802,277.00 to be appropriated as follows:

•	Dial America	•
•	Bid Amount	\$2,464,125.30
•	Contingencies	\$122,200,00
•	Engineering and Testing Services CIP Cost Recovery	+ 10,000,00
	on Cost Necovery	\$174,945.70

Engineering and Testing Services will be provided by JRB Engineering, LLC under a previously approved contract.

HIRE HOUSTON FIRST: The proposed contract requires compliance with the City's 'Hire Houston First' ordinance that promotes economic opportunity for Houston businesses and supports job creation. The proposed contractor meets the requirements of Hire Houston First.

PAY OR PLAY PROGRAM: The proposed contract requires compliance with the City's "Pay or Play" ordinance regarding health benefits for employees of City contractors. In this case, the contractor has elected to pay into the Contractor Responsibility Fund in compliance with City policy.

M/WBE PARTICIPATION: The low bidder has submitted the following proposed program to satisfy the 7% M/WBE goal and 10% SBE goal for this project.

	1				•
¥	1.	MWBE - Name of Firms Energy Electric Supply, Inc.	Work Description Wholesale Distributor	<u>Amount</u> \$86,245.00	% of Contract 3.5%
	2	David Tomas	Electrical Equipment		3.5%
1	2.	Royal Traffic Sign Co.	Installation of Permanent	\$86,240.00	3.5%
			Traffic Control Signs and		3.3%
			Striping		
		CDF No.	TOTAL	\$172,485.00	7.0%
1	1.	SBE - Name of Firms Ideal Contracting Services, L.L.C.	Work Description Concrete Services	<u>Amount</u> \$296,556.00	% of Contract 12.03%
			Including Sidewalks,	,	12.03%
-			Paving and Piping.		
			TOTAL	\$296,556.00	12.03%
	A 11 1	Onem riable of			. 2.00/0

All known rights-of-way, easements and/or right-of-entry required for the project have been acquired.

cc: File No. N-000650-0060-4

IV. 02/07/11

SUBJECT: Cor	ntract Award for 2012 Intersection F	KEQUE	ST FOR CO	UNCIL ACT	TION
	S No. N-000662-0040-4.	Redesign.		Page 1 of <u>2</u>	Agenda Iter
FROM: (Departme	ent or other point of origin):				6
	blic Works and Engineering	Origination	Date:	Agenda	Date:
DIRECTOR'S SIGN	IATURE 1	9/23/	12	MA	Y 3 0 2012
	1176	Council Dist	rict affected:		- 2016
Daniel W Kraege	r.P.E., Director	A, F			
For additional info		C8 2K			
K VX.	E. CPM Phone: (822) 205 222	Date and idea	ntification of p n:	orior author	izing
RECOMMENDATION Accept low bid, awa	N: (Summary) ard construction Contract and appro	Onriato funda			·
Amount and Source	of Funding: \$1,445,226.00 from	priate funds.			
		m Fund 4040 METR	O Projects Co	nstruction	DDSRF.
ROJECT NOTICE/J	USTIFICATION: This project is part standards for intersection safety, tra	of the Interestic	$ \lambda$	1:4.5/1	11/2012
required to meet	standards for intersection safety, tra	of the intersection R	edesign and	Street Safe	ty program ar
ESCRIPTION/SCOR	•	and ac	vess manage	mank	
)C: T(:				
ays, improved curb	E: This project includes safety and	d capacity improvem	ente at inter-		-1
ays, improved curb he Contract duration	E: This project includes safety and	d capacity improvem	ente at inter-		ch as new tur
and danage	PE: This project includes safety and radius, medians work, new pavemen for this project is 365 calendar date.	d capacity improvem	ente at inter-		ch as new tur
and darage)C: T(:	d capacity improvem	ente at inter-		ch as new tur
and adjage	PE: This project includes safety and radius, medians work, new pavemen for this project is 365 calendar date.	d capacity improvem	ents at inters nent, traffic si s designed by		ch as new tur
DCATION: The pro	PE: This project includes safety and radius, medians work, new pavement for this project is 365 calendar datect area is in 3 locations: Locations	d capacity improvem ent markings, paven ays. This project wa	ents at inters nent, traffic si s designed by Council		ch as new tur
DCATION: The pro	PE: This project includes safety and radius, medians work, new pavement for this project is 365 calendar dated area is in 3 locations: Locations Gessner at Clarewood	d capacity improvem	ents at inters nent, traffic si s designed by		ch as new tur
DCATION: The pro	PE: This project includes safety and radius, medians work, new pavement for this project is 365 calendar datect area is in 3 locations: Locations Gessner at Clarewood Eldridge at Patterson	d capacity improvement markings, pavenays. This project wa	ents at inters nent, traffic si s designed by Council Districts F		ch as new tur
DCATION: The pro	PE: This project includes safety and radius, medians work, new pavement for this project is 365 calendar dated area is in 3 locations: Locations Gessner at Clarewood	d capacity improvement markings, pavenays. This project wa	ents at inters nent, traffic si s designed by Council Districts		ch as new tur
DCATION: The pro	PE: This project includes safety and radius, medians work, new pavement for this project is 365 calendar date area is in 3 locations: Locations Gessner at Clarewood Eldridge at Patterson North Houston Rosslyn at Breen	Key Maps 530E 448Q 411E	ents at inters nent, traffic si s designed by Council Districts F A		ch as new tur
OCATION: The pro	PE: This project includes safety and radius, medians work, new pavement for this project is 365 calendar date area is in 3 locations: Locations Gessner at Clarewood Eldridge at Patterson North Houston Rosslyn at Breen	Key Maps 530E 448Q 411E	ents at inters nent, traffic si s designed by Council Districts F A		ch as new tur
OCATION: The pro	PE: This project includes safety and radius, medians work, new pavement on for this project is 365 calendar date of the form of this project is 365 calendar date of the form of this project is 365 calendar date of the form of this project is 365 calendar date of the form of the for	Key Maps 530E 448Q 411E s are as follows:	ents at inters nent, traffic si s designed by Council Districts F A A		ch as new tur
OCATION: The pro	PE: This project includes safety and radius, medians work, new pavement for this project is 365 calendar date area is in 3 locations: Locations Gessner at Clarewood Eldridge at Patterson North Houston Rosslyn at Breen eived on April 5, 2012. The two bid	Key Maps 530E 448Q 411E s are as follows:	ents at inters nent, traffic si s designed by Council Districts F A A		ch as new tur
OCATION: The pro	PE: This project includes safety and radius, medians work, new pavement for this project is 365 calendar date area is in 3 locations: Locations Gessner at Clarewood Eldridge at Patterson North Houston Rosslyn at Breen eived on April 5, 2012. The two bid	Key Maps 530E 448Q 411E s are as follows:	ents at inters nent, traffic si s designed by Council Districts F A A Sid Amount ,259,129.85		ch as new tur
DCATION: The pro 1 2 3 DS: Bids were rece Bidder 1. Traffic Systems	PE: This project includes safety and radius, medians work, new pavement for this project is 365 calendar date area is in 3 locations: Locations Gessner at Clarewood Eldridge at Patterson North Houston Rosslyn at Breen eived on April 5, 2012. The two bid	Key Maps 530E 448Q 411E s are as follows:	ents at inters nent, traffic si s designed by Council Districts F A A		ch as new tur
DCATION: The pro 1 2 3 DS: Bids were rece Bidder 1. Traffic Systems	PE: This project includes safety and radius, medians work, new pavement for this project is 365 calendar date of this proj	Key Maps 530E 448Q 411E s are as follows:	ents at inters nent, traffic si s designed by Council Districts F A A Sid Amount ,259,129.85		ch as new tur
DCATION: The property of the p	PE: This project includes safety and radius, medians work, new pavement on for this project is 365 calendar date of the form of this project is 365 calendar date of the form of this project is 365 calendar date of the form of this project is 365 calendar date of the form of the for	Key Maps 530E 448Q 411E s are as follows: ENTIRE STATION	ents at inters nent, traffic si s designed by Council Districts F A A Bid Amount ,259,129.85 ,426,992.89		
DS: Bids were recently and the property of the	PE: This project includes safety and radius, medians work, new pavement for this project is 365 calendar date of this proj	Key Maps 530E 448Q 411E s are as follows:	ents at inters nent, traffic si s designed by Council Districts F A A Bid Amount ,259,129.85 ,426,992.89	ections, surgnals, etc.	
OCATION: The product of the product	PE: This project includes safety and radius, medians work, new pavement on for this project is 365 calendar date of the form of this project is 365 calendar date of the form of this project is 365 calendar date of the form of this project is 365 calendar date of the form of the for	Key Maps 530E 448Q 411E s are as follows:	council Districts A A Bid Amount ,259,129.85 ,426,992.89	ections, sugnals, etc. y RS&H.	SJZ08
OCATION: The pro	PE: This project includes safety and radius, medians work, new pavement on for this project is 365 calendar date of the form of this project is 365 calendar date of the form of this project is 365 calendar date of the form of this project is 365 calendar date of the form of the for	Key Maps 530E 448Q 411E s are as follows:	Council Districts A A Sid Amount ,259,129.85 ,426,992.89	ections, surgnals, etc. y RS&H.	CJZ08 M

Date	Subject:	Control 1		
	Subject.	Contract Award for 2012 Intersection Redesign. WBS No. N-000662-0040-4.	Originator's Initials	Page
AWARD: It is rec	ommended	that this are the same of the		2 of <u>2</u>

AWARD: It is recommended that this construction Contract be awarded to Traffic Systems Construction, Inc. with a low bid of \$1,259,129.85 and that Addendum Number 1 be made a part of this Contract.

PROJECT COST: The total cost of this project is \$1,445,226.00 to be appropriated as follows:

•	Bid Amount Contingencies Engineering and Testing Services CIP Cost Recovery	\$1,259,129.85 \$62,957.00 \$35,000.00
	- Cool Necovery	\$88,139.15

Engineering and Testing Services will be provided by Aviles Engineering Corporation under a previously approved

HIRE HOUSTON FIRST:

The proposed contract requires compliance with the City's 'Hire Houston First' ordinance that promotes economic opportunity for Houston business and supports job creation. The proposed contractor meets the requirements of

PAY OR PLAY PROGRAM:

The proposed contract requires compliance with the City's 'Pay or Play' ordinance regarding health benefits for employees of City contractors. In this case, the contractor has elected to pay into the Contractor Responsibility Fund

M/WBE PARTICIPATION: The low bidder has submitted the following proposed program to satisfy the 7% MBE goal and 10% SBE goal for this project.

- 1	*			•
	MBE - Name of Firms 1. Energy Electric Supply, Inc.	Work Description Wholesale Distributor	Amount \$43,822.00	% of Contract 3.48%
		Electrical Equipment	, ====	J.40 / ₀
	2. Royal Traffic Sign Co.	Install of Permanent	\$34,317.40	2.73%
۱.		Traffic Signs & Striping		2.7576
	3. TLC Trucking & Contracting	Hauling Dirt, Sand, Gravel TOTAL	\$10,000.00 \$88,139.40	<u>0.79%</u> 7.0%
١.	SBE - Name of Firms AAA Asphalt Paving, Inc.	Work Description Asphalt Paving	<u>Amount</u> \$50,105.00	% of Contract 3.98%
2	. Contractors Paving Supply, LLP	Construction Material	\$7,555.00	0.60%
		Supplier		0.0076
3	The Contracting Services, LLC	Concrete Services	\$19,275.00	1 520/
4.	Elec-Net Supply	Electrical Supplier TOTAL	\$49,980.00 \$126,915.00	1.53% <u>3.97%</u>
A	I known rights-of-way easements and	d/amilities .	7	10.08%

All known rights-of-way, easements and/or right-of-entry required for the project have been acquired except for 3 parcels at the intersection of North Houston Rosslyn at Breen, which are in the final stages of acquisition.

DWK:DRM:RK:JK:CJZ

cc: File No. N-000662-0040-4

REQUEST FOR COUNCIL ACTION

. [
SUBJECT: Contract across HCFCD #106- WBS Nos. N-00445N-		Bridge at Shawnee Street	Page 1 of <u>2</u>	Agenda Iter
FROM (Department or	other point of origin):	Origination Date	1	Agenda Dat
Department of Public	Works and Engineering		M	Y 3 0 20
DIRECTOR'S SIGNATURE Daniel W. Krueger, P.		Council District affected:		1. 00 20
Ravi Kaleyatodi, P.E., Senior Assistant Direc	CPN Phone: (832) 395-2326	Date and identification of processing action:	ior authorizi	ng
RECOMMENDATION: (Accept low bid, award	Summary) construction contract and appropriate	funds,		
Amount and Source of			180121	
DESCRIPTION/SCOPE Street with a new colbeams, deck slab, apple	this project is part of the project is part of the project and replace existing damages. This project consists of removing a nearest bridge of 35-feet span includ roach slabs, bridge railing and sidew or this project is 120 calendar days.	and replacing of existing old ting concrete drill shafts, pre alk.	nber bridge -stressed c	at Shawnee oncrete slab
	ect area is generally bounded by Co and IH45 on the west. The project is lo	ocated in Key Map Grid 576E	dgebrook [Orive on the
BIDS: Bids were receive	ed on March 1, 2012. Five (5) bids are	e as follows:		
<u>Bidder</u>	•	Bid Amount		
 Mar-Con Service Tom- Mac, Inc. ISI Contracting, Inc. Gin-Spen, Inc. Aranda Brothers 		\$270,211.26 \$315,514.15 \$317,463.15 \$338,096.45 \$430,219.15		
	REQUIRED AUTHORIZATIO	N	CUIC ID #20	OSG10 NDT
inance Department:	Other Authorization:	Other Authorization:		
		Daniel R. Menendez, Engineering and Cons	P.E., Deputy	y Director

	Subject: Contract Award for Replacement of Timber Bridge at Shawnee Street across HCFCD #106-03-00	Originator's Initials	Page 2 of <u>2</u>
L	WBS Nos. N-00445N-0030-4		

AWARD: It is recommended that this construction contract be awarded to Mar-Con Services, LLC with low bid of \$270,211.26 and that Addendum number 1 be made part of this contract.

PROJECT COST: The total cost of this project is \$313,000.00 to be appropriated as follows:

•	Bid Amount	\$270,211.26
•	Contingencies	\$13,520.00
•	Engineering and Testing Services	\$10,000.00
•	CIP Cost Recovery	\$19,268.74

Engineering and Testing Services will be provided by Associated Testing Laboratories, Inc. under a previously approved contract.

HIRE HOUSTON FIRST: The proposed contract requires compliance with the City's 'Hire Houston First' ordinance that promotes economic opportunity for Houston business and supports job creation. In this case the proposed contractor meets the requirements of Hire Houston First.

<u>PAY OR PLAY PROGRAM:</u> The proposed contract requires compliance with the City's 'Pay or Play' ordinance regarding health benefits for employees of City contractors. In this case, the contractor has elected to pay into the Contractor Responsibility Fund in compliance with City policy.

<u>M/WBE PARTICIPATION:</u> No City M/WSBE participation goal has been established for this project as the contract will not be a goal oriented contract per Section 15-82 of the Code of Ordinance.

All known rights-of-way, easements and/or right-of-entry required for the project have been acquired.

DWK:DRM:RK:JHK:TC:SO

Z:\design\A-SB-DIV\WPDATA\TC-SG\Project\On Call New Contract 445N-27-3 ENTECH\Shawnee timber Bridge\Post Bid\Construction RCA.docx

File: N-00445N-0030-4 (3.7 Construction RCA)

TO: Mayor via City Secretary REQUEST FOR COUNCIL ACTION SUBJECT: Contract Award for Wastewater System/Substitute Service Support -Page Peden, Bomar, Agenda Item # WBS No. R-002011-0081-4 1 of 2 FROM: (Department or other point of origin): Origination Date: Agenda Date: Department of Public Works and Engineering MAY 3 0 2012 Director's Signature: Council District affected: KCM Daniel W. Krueger, P.E. Director For additional information contact; Date and identification of prior authorizing Council action: Ravi Kaleyatodi, P.E., CPM Phone: (832) 395-2326 Senior Assistant Director RECOMMENDATION: (Summary) Accept low bid, award construction Contract and appropriate funds. Amount and Source of Funding: \$229,000.00 from the Water and Sewer System Consolidated Construction Fund M.P. 5/9/2012 PROJECT NOTICE/JUSTIFICATION: This project is part of the Neighborhood Back Lot Wastewater Substitute Service Program and is required to provide the relocation of sanitary sewer service lines from back lots to front lots. **DESCRIPTION/SCOPE**: This project consists of the relocation of sanitary sewer service lines for 66 properties on Peden, Bomar and Waugh Drive. The relocations include the connection of new sewer laterals to sewer service The Contract duration for this project is 210 calendar days. This project was designed by CivilTech Engineering, LOCATION: The project area is generally bound by W. Gray on the north, Willard on the south, Waugh on the west and Montrose on the east. The project is located in Key Map Grid 493N. BIDS: Bids were received on March 22, 2012. The three (3) bids are as follows: <u>Bidder</u> **Bid Amount** 1. Congo LLC \$199,096,96 2. Desert Eagle, LLC. \$259,460.75 3. T Construction L.L.C. \$524,371.00 REQUIRED AUTHORIZATION CUIC ID #20RCM15 NDT Finance Department: Other Authorization: Other Authorization: Jun Chang, P.E., D.WKE, Deputy Director Daniel R. Menendez, P.E., Deputy Director Public Utilities Division

Engineering and Construction Division

Date Subject: Contract Award for Wastewater System/Substitute Service Support - Peden, Bomar. Originator's Page WBS No. R-002011-0081-4. Initials 2 of 2 RCM

AWARD: It is recommended that this construction contract be awarded to Congo LLC with a low bid of \$199,096.96 and that Addendum Number 1 be made a part of this Contract.

PROJECT COST: The total cost of this project is \$229,000.00 to be appropriated as follows:

Bid Amount \$199,096.96 Contingencies 9.954.85 Engineering and Testing Services 6,000.00 **CIP Cost Recovery** \$ 13,948.19

Engineering and Testing Services will be provided by Bandy & Associates, Inc. under a previously approved contract.

The Utility Maintenance Branch of the Public Works and Engineering Department, Public Utilities Division will manage the construction for this project.

HIRE HOUSTON FIRST:

The proposed contract requires compliance with the City's 'Hire Houston First' ordinance that promotes economic opportunity for Houston business and supports job creation. In this case, the proposed contractor does not meet the requirements of Hire Houston First; no Hire Houston First firms were within three percent.

PAY OR PLAY PROGRAM:

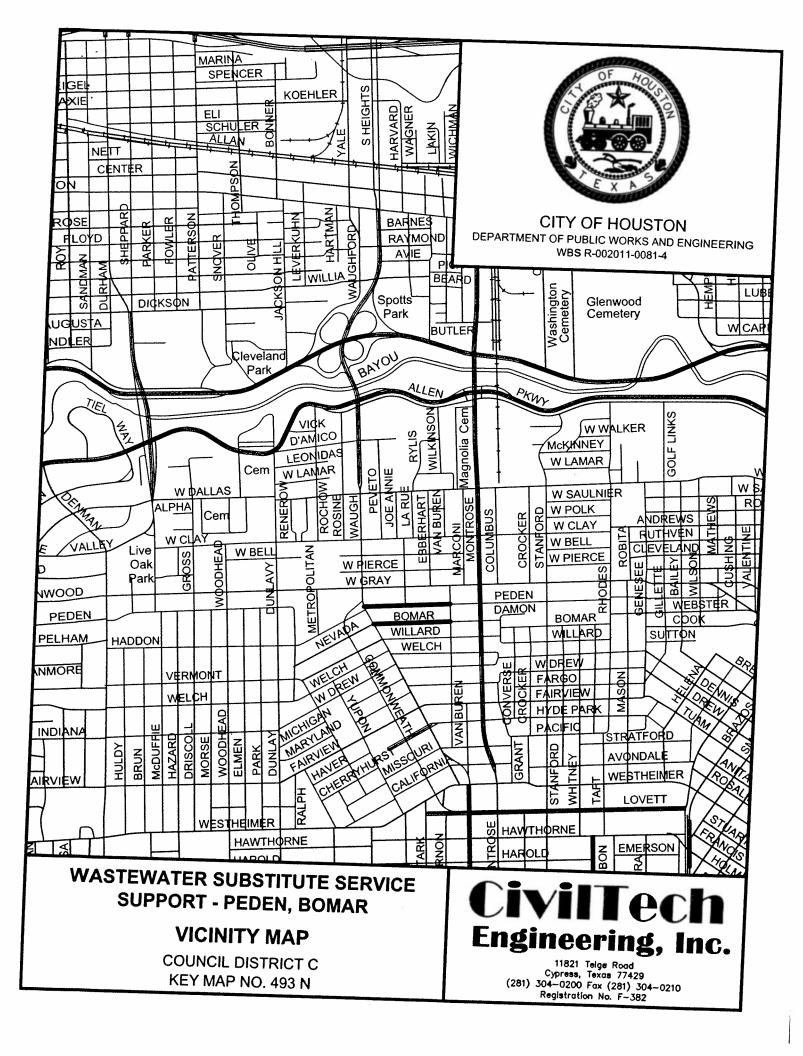
The proposed contract requires compliance with the City's 'Pay or Play' ordinance regarding health benefits for employees of City contractors. In this case, the contractor has elected to pay into the Contractor Responsibility Fund

M/WBE PARTICIPATION: No City M/WSBE participation goal has been established for this project, as the contract will not be a goal oriented contract per Section 15-82 of the Code of Ordinances.

All known rights-of-way, easements and/or right-of-entry required for the project have been acquired. TAROMR BCM

DWK:DRM:RK:EN:IMR:RCM:pa

c: File No. R-002011-0081-4



Mayor via City Secretary REQUEST FOR COUNCIL ACTION SUBJECT: Contract Award for Wastewater System/Substitute Service Support -Peden and Bomar, Package 2. Page Agenda Item # WBS No. R-002011-0083-4 1 of 2 FROM: (Department or other point of origin): Origination Date: Agenda Date: Department of Public Works and Engineering MAY 3 0 2012 Director's Signature: Council District affected: Daniel W. Kruegel, P.E., Director For additional information contact: Date and identification of prior authorizing Council action: Ravi Kaleyatodi, P.E., CPM Phone: (832) 395-2326 Senior Assistant Director RECOMMENDATION: (Summary) Accept low bid, award construction Contract and appropriate funds. Amount and Source of Funding: \$254,400.00 Water and Sewer System Consolidated Construction Fund No. 8500. PROJECT NOTICE/JUSTIFICATION: This project is part of the Neighborhood Back Lot Wastewater Substitute Service Program and is required to provide the relocation of sanitary sewer service lines from back lots to front lots. DESCRIPTION/SCOPE: This project consists of the relocation of sanitary sewer service lines for 84 properties on Peden and Bomar from Montrose Blvd. to Stanford, Damon Court from Grant to Crocker, Welch and Willard from Stanford to Hopkins, and Stanford from Bomar to Peden. The relocations include the connection of new sewer laterals to sewer service leads within the street right-of-way. The Contract duration for this project is 270 calendar days. This project was designed by CivilTech Engineering, LOCATION: The project area is generally bound by W. Gray on the north, W. Drew on the south, Montrose on the west and Taft on the east. The project is located in Key Map Grid 493N. BIDS: Bids were received on April 19, 2012. The four (4) bids are as follows: <u>Bidder</u> **Bid Amount** 1. Congo LLC \$222,684.00 Desert Eagle, LLC dba Panorama 2. \$379,111.86 D G Medina Construction, LLC \$562,932.20 T Construction L.L.C. \$689,947.20 REQUIRED AUTHORIZATION CUIC ID #20RCM17 **Finance Department:** NDT Other Authorization: Other Authorization: Jan Chang, P.E., D.WRE, Deputy Director Daniel R. Menendez, P.E., Deputy Director Public Utilities Division **Engineering and Construction Division**

Date	Subject: Contract Award 6			
٠	Subject: Contract Award for Wastewater System/Substitute Service Support – Peden and Bomar, Package 2. WBS No. R-002011-0083-4.	Originator's Initials	Page 2 of 2	
,		Rem	_	
AMADD. ILI.				

AWARD: It is recommended that this construction contract be awarded to Congo LLC with a low bid of \$222,684.00.

PROJECT COST: The total cost of this project is \$254,400.00 to be appropriated as follows:

•	Bid Amount	
•		\$222,684.00
•	Contingencies	\$ 11,134.20
•	Engineering and Testing Services	\$ 5,000.00
•	CIP Cost Recovery	\$ 15,581.80

Engineering and Testing Services will be provided by Coastal Testing Laboratories, Inc. under a previously approved

The Utility Maintenance Branch of the Public Works and Engineering Department, Public Utilities Division will manage the construction for this project. **HIRE HOUSTON FIRST:**

The proposed contract requires compliance with the City's 'Hire Houston First' ordinance that promotes economic opportunity for Houston business and supports job creation. In this case the proposed contractor does not meet the requirements of Hire Houston First; no Hire Houston First firms were within three percent. PAY OR PLAY PROGRAM:

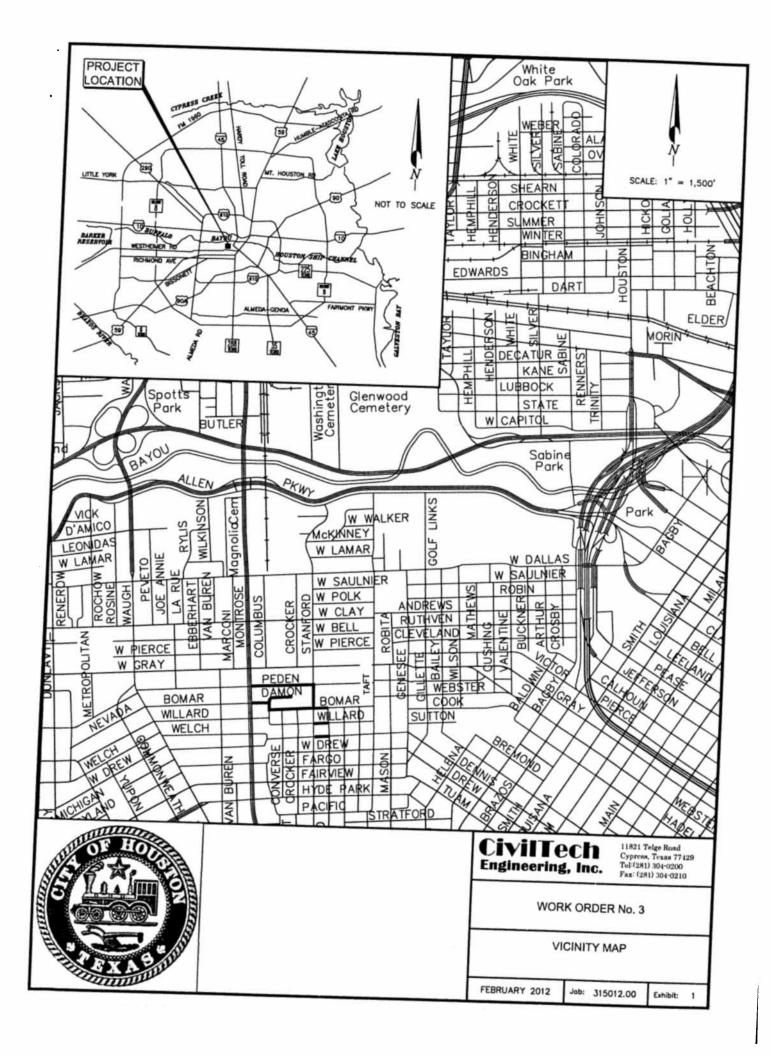
The proposed contract requires compliance with the City's 'Pay or Play' ordinance regarding health benefits for employees of City contractors. In this case, the contractor has elected to pay into the Contractor Responsibility Fund in compliance with City policy.

M/WBE PARTICIPATION: No City M/WSBE participation goal has been established for this project, as the contract will not be a goal oriented contract per Section 15-82 of the Code of Ordinances.

All known rights-of-way, easements and/or right-of-entry required for the project have been acquired.

DWK:DRM:RK:EN:IMR:RCM:pa

c: File No. R-002011-0083-4



TO: Mayor via City Secretary REQUEST FOR COUNCIL ACTION SUBJECT: Contract Award for Water Line Replacement in Forest West II Area. Page Agenda Item # 1 of 2 WBS No. S-000035-0121-4 FROM: (Department or other point of origin): **Origination Date:** Agenda Date: Department of Public Works and Engineering MAY 3 0 2012 DIRECTOR'S SIGNATURE: Council District affected: Danie W. Kniegel A. C For additional information contact: Date and identification of prior authorizing lalyand Council action: Ravi Kaleyatodi, P.E., CPM Phone: (832) 395-2326 Senior Assistant Director RECOMMENDATION: (Summary) Accept low bid, award construction contract and appropriate funds. Amount and Source of Funding: \$3,250,000.00 from Water and Sewer System Consolidated Construction Fund No. 8500. PROJECT NOTICE/JUSTIFICATION: This project is part of the City's Water Line Replacement Program and is required to replace and upgrade water lines within the City to increase availability of water, improve circulation and fire protection. **DESCRIPTION/SCOPE**: This project consists of approximately 33,343 linear feet of 4-inch, 6-inch and 8-inch diameter water lines, valves and appurtenances in Area 1 and Area 2. The contract duration for this project is 260 calendar days. This project was designed by Isani Consultants, L.P. **LOCATION:** These project areas are located in the following key map grids: **Project** Bounded By Key Map Grid Council District 1. Area 1: W. Tidwell on the north, Pinemont Drive 451 B & F C on the south, Lost Forest Drive on the east and Bingle Road on the west. 2. Area 2: W. Tidwell on the north, Cole Creek on 451C Α the south, White Oak Bayou on the east and Oak Haven Lane on the west. BIDS: Bids were received on January 12, 2012. The five (5) bids are as follows: Bidder Bid Amount 1. D. L. Elliott Enterprises, Inc. \$2,777,257.00 2. DCE Construction, Inc. \$2,784,880.00 Collins Construction, LLC. 3. \$3,013,668.50 4. Resicom, Inc. \$3,070,078.00 Metro City Construction, L.P. \$3,216,838.00 **REQUIRED AUTHORIZATION CUIC ID # 20MHC11 Finance Department** Other Authorization: Other Authorization: Jun Charle, P.E., D.V Daniel R. Menendez, P.E. **Deputy Director Deputy Director Public Utilities Division Engineering and Construction Division**

Date

Subject: Contract Award for Water Line Replacement in Forest West II Area. WBS No. S-000035-0121-4.

Originator's Initials Page 2 of <u>2</u>

AWARD: It is recommended that this construction contract be awarded to D. L. Elliott Enterprises, Inc. with a low bid of \$2,777,257.00 and that no Addendum be made a part of this contract.

PROJECT COST: The total cost of this project is \$3,250,000.00 to be appropriated as follows:

•	Bid Amount	\$2,777,257.00
•	Contingencies	\$138,863.00
•	Engineering and Testing Services	\$60,000.00
•	CIP Cost Recovery	\$83,380.00
•	Construction Management	\$190,500.00

Engineering and Testing Services will be provided by Geoscience Engineering & Testing, Inc. under a previously approved contract.

Construction Management will be provided by HDR Engineering, Inc. under a previously approved contract.

<u>HIRE HOUSTON FIRST:</u> The proposed contract requires compliance with the City's 'Hire Houston First' ordinance that promotes economic opportunity for Houston businesses and supports job creation. In this case, the proposed contractor meets the requirements of Hire Houston First.

<u>PAY OR PLAY PROGRAM</u>: The proposed contract requires compliance with the City's 'Pay or Play' ordinance regarding health benefits for employees of City contractors. In this case, the contractor provides benefits for some employees but will pay into the Contractor Responsibility Fund for others, in compliance with City policy.

MWBE/SBE PARTICIPATION: The low bidder has submitted the following proposed program to satisfy the 11% MBE goal and 9% SBE goal for this project.

	MBE - Name of Firms	Work Description	<u>Amount</u>	% of Contract
1	. Barron Contractors	Underground Utilities Services	\$198,500.00	7.15%
2	. Ramon's Trucking	Haul by Dump Truck	<u>\$107,451.40</u>	<u>3.87%</u>
		MBE Subtotal	\$305,951.40	11.02%
	SBE - Name of Firms	Work Description	<u>Amount</u>	% of Contract
1.	Gama Contracting Services	Supplier of PVC Pipes and Gate Valves	\$190,000.00	6.84%
2.	Mickie Service Company, Inc.	Installation of Hot Taps	\$60,000.00	<u>2.16%</u>
		SBE Subtotal	\$250,000.00	9.00%
		TOTAL	\$555,951.40	20.02%

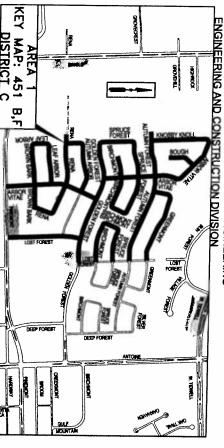
All known rights-of-way, easements and/or right-of-entry required for the project have been required.

DWK:DRM:RK:HH:MHC:SS:ss

Z:\design\A-WS-DIV\WPDATA\MHC\4600009938 SpringShadows-ForestWest\0121\Postbid\RCA PACKAGE\RCA_0121_051012.doc

c: File No. S-000035-0121-3 (3.7)

WBS NO. S-000035-0121-4
DEPARTMENT OF PUBLIC WORKS AND ENGINEERING WATER LINE REPLACEMENT IN FOREST WEST II AREA



AUTUMN FOREST ARBOR VITAE

CREENWONT

LOST FOREST ARBOR VITAE AUTUMN FOREST AUTUMN FOREST

KNOBBY KNOLL

ARBOR WITHE

MONDER ADMINISTRATION NAMED IN COLUMN NAMED IN

œ

1,220

\$

o

ARBOR VITAE **S** 1

STREET NAME:

FROM

ಕ

₹

(FEET) DISTRICT

SIZE

LENGTH COUNCIL

AUTUMN ARBOR

ARBOR VITAE

8

BROWN BARK

927 1,107 1,279 1,530

> ဂ ဂ ဂ

OST FOREST ABOR VITAE

COLDEN FOREST

PINEMONT

œ

2,071

ဂ ဂ ဂ ဂ ဂ ဂ ဂ ဂ

-1,000

PINEMONT LOST FOREST 5

OOLDEN FOREST

SPRUCE FOREST ARBOR VITAE

COLDEN FOREST

BRCHMONT (W) BIRCHMONT (W)

SPRUCE FOREST (W) BIRCHMONT (W)

SPRUCE FOREST (W) ARBOR VITAE

PRIJOZ FOREST (E) LOST FOREST

GOLDEN FOREST LOST FOREST

AUTUMN FOREST

DND (WEST) AUTUMN FOREST **500**P

2,138 1,367

83

1,007

CHMONT (E)

LOST FOREST

SPRUCE FOREST

GOLDEN FOREST BIRCHMONT (E)

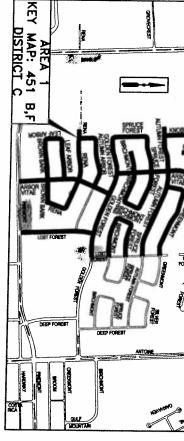
0

1,788

781

8

199



				B GOLDSH FOREST	CHERON	COLDEN FOREST	DAY SHOOMS	S STEP OWS	Programme and the second		l'a	14	.este	NOINCI A	ZET MAT: 401 C	AKEA Z
_																
	BAYOU VISTA CHR	COETTE CUR	ONK HAVEN	OMK TRAIL	OMK TRAIL	BOLWA	DEED CHEEK	RANDON	SWOOMS MO	FALLEN OWCS	FALLEN ONCS	BAYOU VISTA	AREA 2	RE¥	BROWN BARK	LEAF ARBOR
	BAYOU VISTA	BAYOU VISTA	LOOP (NORTH)	FALLEN OMS	W. TIDWELL	W. TIOWELL	SMODMIS AND	OW SHADOWS	BAYOU VISTA	OMK TRME (LOOP)	BAYOU VISTA	BOLMA		BROWN BARK	ROW	ARBOR VITAE

W. TOWELL

BAYOU VISTA **BOUM** OWN HAMEN (LOOP) OAK THAI END (MEST)

00

1,627

2,624

1,279

DAD (WEST)

œ 0 0 0

1.709 1,078

ဂ

AUTUMN POREST BROWNT ST NAME ROEST

100

PAGNONT



(HLNOS) ONE

0 œ 0

8

OTAL 33,343

EMD (SOUTH)

HUOS (SOUTH) FALLEN OWCS

587

38 8

500

œ 0

8

>

1,028

> >

812

ŧ **8**02

WATER LINE REPLACEMENT IN FOREST WEST II AREA WBS NO. S-000035-0121-4

	SCALE: NTS	BID READY VICINITY MAP
One constituting	DATE:	VICINITY
SUMME	DATE: 02/20/12	MAP



TO: Mayor	r via City s	Secretary	REQUEST	FOR COUNCIL ACTION			
1	Contract A – Sedimer WBS No. 3	on Plant Improvements cement.	Page 1 of <u>2</u>	Age	nda Item		
FROM: (Dep	artment o	or other point of origin):		Origination Date:	Agenda	Date:	- V
Department of	of Public W	orks and Engineering			I		2012
Daniel W. Kr	21	(2/2		Council District affected:			
Ravi Kaleyato Senior Assista	odi, P.E., C	Olivate (b. S.) PM Phone: (832) 395-2	1 7/6 -	Date and identification of Council action:	f prior au	thoriz	ing
RECOMMEN	DATION:	(Summary)					
Accept low bid	d, award co	onstruction contract and a	ppropriate	funds.			
Amount and	Source of	Funding:					41
\$3,445,200.00	from Wat	er and Sewer System Co	nsolidated (Construction Fund No. 8500	0. 15/2015	L	
the City in me Commission of DESCRIPTION Including drives Decessary com	eeting exists a Environment of Envir	sting and proposed requiremental Quality regulations This project consists of local controls panels st	ed to impro irements of and to me various im	the City's rehabilitation and we operability, maintainability of the Surface Water Treated immediate and future was provements to sedimental tion piping, sludge valves a duration for this project is	ity, reliabil atment Ru ater demai	lity and ules a nds. ction e	d to assis
OCATION:	This projed	ct is located at 12121 Nor	th Sam Hou	uston Parkway East in Hum	nble, key r	nap gr	id 377W
BIDS: Bids we	re receive	d on May 3, 2012. The fo	our (4) bids	are as follows:			
Bidder Bid Amount 1. Industrial TX Corp. \$3,031,422.65 2. LEM Construction Co., Inc. \$3,129,052.50 3. Pepper-Lawson Waterworks, \$3,167,000.00 4. Boyer, Inc \$4,095,672.50							
EQUIRED AU	THORIZA	TION		CHIC II	D# 20RS1	14	NOT
inance Depart	ment	Other Authorization?	1	Other Authorization:	er Luito I	1**	1201
	C			12	L		
ė	4	dun Chang, P.E., D.WR	Ē	Daniel R. Menendez, P.E			
The survey of th		Deputy Director		Deputy Director			
		Public Utilities Division		Engineering and Constru	ction Divis	sion	

Revision: 1/07/2010

Subject: Contract Award for Northeast Water Purification Plant Improvements – Sedimentation Basin Sludge Collector Replacement. WBS No. S-000066-0013-4.

Originator's Initials

Page 2 of <u>2</u>

AWARD: It is recommended that this construction contract be awarded to Industrial TX Corp. with a low bid of \$3,031,422.65 and that addendum No.1, 2 and 3 be made a part of this contract.

PROJECT COST: The total cost of this project is \$3,445,200.00 to be appropriated as follows:

•	Bid Amount	\$3,031,422.65
•	Contingencies	\$151,571.13
•	Engineering and Testing Services	\$50,000.00
•	CIP Cost Recovery	\$212,206.22

Engineering and Testing Services will be provided by ATSER, L.P. under a previously approved contract.

<u>HIRE HOUSTON FIRST:</u> The proposed contract requires compliance with the City's 'Hire Houston First' ordinance that promotes economic opportunity for Houston businesses and supports job creation. In this case, the proposed contractor does not meet the requirements of Hire Houston First; no Hire Houston First firms were within three percent.

<u>PAY OR PLAY PROGRAM</u>: The proposed contract requires compliance with the City's 'Pay or Play' ordinance regarding health benefits for employees of City contractors. In this case, the contractor provides health benefits to eligible employees in compliance with City Policy.

MBE/SBE PARTICIPATION: The low bidder has submitted the following proposed program to satisfy the 12% MBE goal and 6% SBE goal for this project.

MBE - Name of Firms	Work Description	<u>Amount</u>	% of Contract
 Medcalf Fabrication, Inc. Magna-Flow Environmental, Inc. Energy Electric Supply, Inc. 	Structure Fabrication Sludge Transportation Electrical Equipment	\$167,212.00 \$140,000.00 <u>\$57,000.00</u>	5.5% 4.6% <u>1.9%</u>
		Total \$364,212.00	12.0%

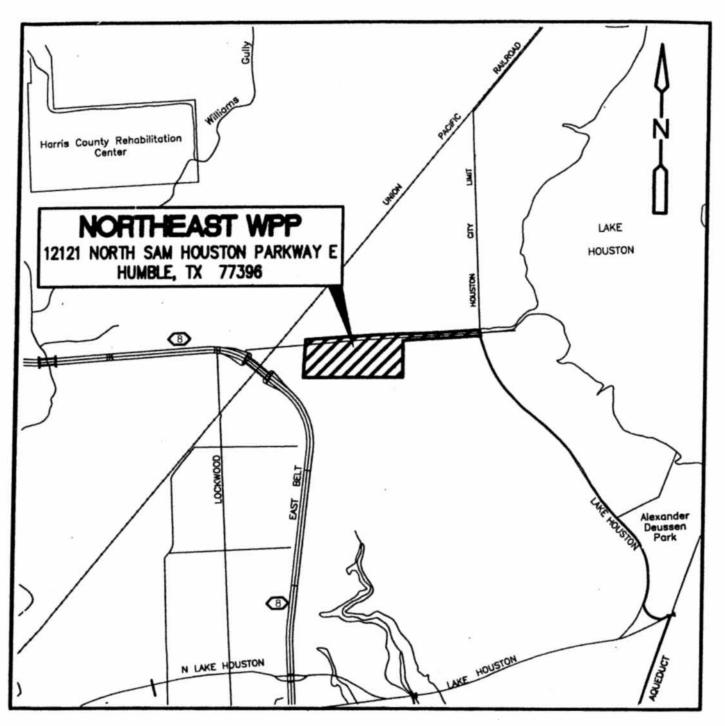
SBE - Name of Firms	Work Description	<u>Amount</u>	% of Contract
 Escalante Construction, Inc. Teague Industrial Sales & Services, DBA Teague Industrial Sales & Services 	Concrete Construction Pipeline Products	\$88,540.00 <u>\$93,348.00</u>	2.9% <u>3.1%</u>
		Total \$181,888.00	6.0%

All known rights-of-way, easements and/or right-of-entry required for the project have been acquired.

DWK:DRM:RK:HH:SD:rs

::\design\A-WS-DIV\WPDATA\RS\S-0066-13-3\Construction RCA.docx

File No. S-000066-0013-4 (3.7)



VICINITY MAP

NOT TO SCALE

TO: Mayor via City Secretary REQUEST FOR COUNCIL	ACTION					
SUBJECT: Ordinances granting Commercial Solid Waste Operator Franchises	Category #	Page 1 of 1	RCA# Agenda Item#			
FROM: (Department or other point of origin): Alfred J. Moran, Director Administration & Regulatory Affairs	Origination D	ate M_{AY}	Agenda Date			
DIRECTOR'S SIGNATURE:	Council Districts affected:					
For additional information contact: Juan Olguin The Phone: (713) 837- 9623 Naelah Yahya Phone: (713) 837- 9889	Date and ident Council Action	ification of pr	ior authorizing			
RECOMMENDATION: (Summary) Approve ordinances granting Commercial Solid Waste Operator F	ranchisas	***************************************				
Amount of Funding: REVENUE	ranomses	FIN Budget:				
SOURCE OF FUNDING: [] General Fund [] Grant Fund	[] Enterpris	e Fund [Other (Specify)			
2. PAMELA BUSSEY DBA 1ST CHOICE GREASE SERVIO	CE					
The proposed ordinances grant the Franchisees the right to use collecting, hauling or transporting solid or industrial waste from community to the company of their annual gross revenue, payable quarterly, franchise, the City has the right to inspect, and the company has records during regular business hours. The franchise contains the default and termination, liquidated damages and force majeure perspire on December 31, 2013.	nmercial prope to pay to the (To verify Fra- as the duty to City's standard provisions. Th	rties located City an annu nchisee con maintain, re	within the City of all Franchise Fee appliance with the equired customer			
The Pay or Play Program does not apply to the solid waste franchise	es .					
REQUIRED AUTHORIZATI	ON					
Finance Director: F&A 011.A Rev. 5/11/98						

REQUEST FOR COUNCIL ACTION RCA #						
TO: Mayor via City Secretary SUBJECT:	Category #	Page 1 of 1	Agenda Item#			
Ordinance granting a Commercial Solid Waste Operator						
Franchise '	0	1 7	1 45			
FROM: (Department or other point of origin):	Origination Da	té	Agenda Date			
Alfred J. Moran, Director	4/23/2012 MAY	3 0 2012	MAY 0 9 2012			
Administration & Regulatory Affairs DIRECTOR'S SIGNATURE:	Council Distric		MANAGE TO SERVICE THE SERVICE			
/ WITH		ALL				
For additional information contact:	Date and identi	fication of prior	r authorizing			
Juan Olquin 750 Phone: (713) 837- 9623	Council Action	: Ord. # 2011-7	81 – June 29, 2011			
Naelah Yahya Phone: (713) 837- 9636						
RECOMMENDATION: (Summary)						
Approve an ordinance granting a Commercial Solid Waste Operation	tor Franchise					
Amount of Funding:		FIN Budget:				
REVENUE						
SOURCE OF FUNDING: [] General Fund [] Grant Fund	[] Enterpri	se Fund [Other (Specify)			
SPECIFIC EXPLANATION:						
It is recommended that City Council approve an ordinance g	ranting a Com	nmercial Solid	Waste Operator			
Franchise to the following solid waste operator pursuant to Article	VI, Chapter 39	3. The propos	sed Franchisee is:			
Magna Flow International DBA Magna Flow Environmental						
-		audia waya f	or the number of			
The proposed ordinance grants the Franchisee the right to us collecting, hauling or transporting solid or industrial waste from c	ommercial bro	Dellies Iocale	G AAICHIIL CHO OILE OF E			
I I IIIIII far this groot the Franchisee 20199	S IN DAV 10 IIIE	TORV all alli	uai i lallollioo i oo i			
l	i io veniv r	Talluliace Co	ilibilatios mai ale			
franchise, the City has the right to inspect, and the company	he Citv's stand	ard release a	nd indemnification,			
default and termination, liquidated damages and force majeur	e provisions.	The propose	ed franchise terms			
expire on December 31, 2013.						
The Pay or Play Program does not apply to the Commercial Solid	l Waste Opera	tor Franchise.				
	ZATION!					
REQUIRED AUTHORIZ	ZATIUN					
Finance Director: F&A 011.A Rev. 5/11/98						

. 10



CITY OF HOUSTON

Office of the Mayor

70 Interoffice

MAY 3 0 2012

To:

Anna Russell City Secretary

From:

Jenn Char-

Director of External Affairs

Date:

May 16, 2012

Subject:

Houston Center for Literacy

(Formerly Houston READ Commission) Council

Appointments

NON-CONSENT AGENDA MISCELLANEOUS

Motion to set a date not less than seven (7) days from May 30, 2012, to receive nominations for appointments or reappointments to Positions 19 and 22 on the Houston Center for Literacy (Formerly Houston READ Commission) for three-year staggered terms from the date of appointment.

Position 19 Position 22 Adriana Tamez Philip Fraissinet CM Rodriguez CM Lawrence Expiration Date 1/1/2012 1/1/2012

JC/jsk

CC:

Ms. Marta S. Crinejo, Agenda Director



REQUEST FOR COUNCIL ACTION

TO: Mayor via City Secretary

SUBJECT:	Categor	rv #	Page	Ι Δ.		1
Amendments to Article XII of Chapter 40 of the Code of	Jaicgoi	y m	raye	\\	enda Item#	
Ordinances, Houston, Texas relating to Monitoring Well and			1 of 1		^ 1	
Soil Boring Program and approval of the initial schedule of			1011		'//	
fees.						
FROM: (Department or other point of origin):	Originati	ion [Pate	Ac	enda Date	
D. I. F. M. J		l	1 :			1
Public Works and Engineering	5	10	[12		MAY 1 8	TITE!
DIRECTOR'S SIGNATURE:	Council	Dietr	icts affecte	ط.	MAV A	Advan
Λ	Oddiloii	Disti	icis anecie	u.	MAY 30	2012
1 2 11 1 -		All	1			
Daniel W. Krueger, P.E. Director		ΛII	l			
For additional information contact	Data and	. حام: ا	-4:6:4:			
Richard Smith, P.E., PTOE COL	Council (ı idei	nuitication o	of pr	ior authorizing	
Phone: (832) 394-9137	Council A		n: Ordinanası			1

RECOMMENDATION: Adopt an Ordinance approving amendments to Article XII of Chapter 40 of the Code of Ordinances, Houston, Texas relating to Monitoring Well and Soil Boring Program. Adopt a Motion approving the initial schedule of fees.

SPECIFIC EXPLANATION:

Administrated by the Public Works and Engineering Department's Office of the City Engineer, the Monitoring Well and Soil Boring Permit Program permits and tracks the installation and/or closure of monitoring wells installed in the right-of-way and those installed on behalf of the Texas Commission on Environmental Quality or the U.S. Environmental Protection Agency. The program employees accept and review applications, make site visits during drilling or other activities, and visit wells during and after closure to ascertain the well was properly closed.

During FY11, the program issued 781 permits and performed 2,323 site inspections. These activities protect the environment and water supply from poorly installed, abandoned, and/or uncapped monitoring wells which could potentially place a substantial financial and public health burden onto the City.

A comparative study has been completed to evaluate the Monitoring Well and Soil Boring Permit program and fee schedule in relation to other U.S. cities of a similar size and evaluate the cost of services. The ordinance has not been updated since Ordinance No. 91-1157 passed in 1991. The study concluded the program was not self supporting. The proposed amendments reflect current operational processes and conditions, will allow the City to offset the actual expenses of administrating the program, bring the program more in line with cities of comparable size, and enhance the enforcement processes.

PROPOSED AMENDMENTS

- Increase the original Application Fee defined in the current ordinance from \$200.00 to \$350.00.
- Increase the processing fee for multiple well facilities from \$25.00 to \$75.00 per well.
- Increase monitoring well renewal fees from \$25.00 to \$75.00 per well.
- Requires applicants to provide 48 hour notice before any well activity is performed.
- Adds an enforcement clause to the ordinance that defines penalties or remedies for drilling without a license and/or other violations.
- Provides for inclusion of enhanced GIMS compatible GIS location data in permit applications.

The top three permit holders, representing approximately 85% of the permits issued, were included in the comparative study and have been informed of the intention to raise the current rate schedule.

The ordinance was presented to and moved through the Transportation, Technology & Infrastructure (TTI) committee on April 11, 2012.

H		REQUIRED A	NUTHORIZATION	CUIC ID 20RPS10			
	Finance Director:	nance Director: Other Authorization: Other Authorization:					
ı		Other Authorization.	Other Authorization:	. 1			
ı			Other Authorization:	1 V.			
	,						
ı			Mark L. Lbethen, R. E.,	PTOF CEM			
			Planning Povelenme				
늣	.011 A Rev. 5/11/98		Planning & Developme	ent Services			
~	ULLA REV 5/11/9X						

Chapter 40

/5 MAY 1 6 2012

STREETS AND SIDEWALKS

ARTICLE XII. MONITORING WELLS AND ENVIRONMENTAL TEST BORING FACILITIES

Sec. 40-281. Definitions.

As used in this article, the following terms shall have the meanings ascribed to them in this section unless the context clearly indicates a different meaning:

Applicant means an applicant for a permit under this article.

Bond means a financial assurance mechanism in a form acceptable to the director, which may include, but is not limited to eash deposit with the city, or a letter of credit, a line of credit, pollution liability insurance or a bond executed by the permittee, as principal, and—with a corporate surety authorized to transact business, as such, in Texas. on condition that the permittee will promptly and fully comply with all provisions of this article and will reimburse the city or any utility company for all costs associated with the removal of the facility and the restoration of the facility site if removed by the city or a utility company pursuant to this article. A surety bond must be in a form approved by the director and be accompanied by a power of attorney or other convincing evidence of the issuing agent's authority to act for the surety company. A surety bond issued by a company that is not listed on the then current listing of accepted sureties on federal bonds as published by the United States Treasury Department must also be accompanied by a certificate of qualification as a surety from the Texas Board of Insurance Commissioners.

Director means the director of the public works and engineering department or any person designated by the director to perform his responsibilities under this article.

Facility means any mechanical device or monitoring well and its associated apparatus, placed within a public street, and designed and constructed to measure or monitor the quality or movement of foreign substances, elements, chemicals, fluids, or pollutants below the surface of the ground; or any mechanical device, method, or apparatus, placed in a public street and designed and constructed to obtain a sample soil core boring from a depth of greater than one foot below the surface of the ground, for the purpose of removing soil for environmental quality testing.

Parks official means the director of the parks and recreation department or any person designated by that director to perform his responsibilities under this article.

Permit means a current and valid permit issued pursuant to this article.

Permittee means a person who holds a permit issued pursuant to this article.

Public street means the entire width between the boundary lines of every way which that is held by the city in fee or by easement or dedication when any part thereof has been accepted by the city, or has been opened to the use of the public for purposes of vehicular travel, and specifically; the term "public street" shall include any designated state or federal highway or road or any designated county road which that is under the administrative control of the city for maintenance, repair, or vehicular traffic control purposes.

Roadway means that portion of a public street which is improved, designed, or ordinarily used for vehicular travel, exclusive of the curb, berm, or shoulder. In the event that a public street includes two or more separate roadways, "roadway" means each such roadway separately.

Sidewalk means that portion of a public street which is between the curb lines, or the lateral lines of a roadway, and the adjacent property lines and is improved and designed for, or is ordinarily used for, pedestrian travel.

Utility means the city or any other person, whether franchised as a public utility or not, who is lawfully authorized to construct, install, or maintain any pipes for transportation of gas, liquids, or other materials, or any electrical distribution system, or any telephone or intelligence distribution systems, or any cable television transmission system, in, on, under, or over a public street.

Sec. 40-282. Permit required; offense; penal and judicial remedies for nongovernmental use.

- (a) By authority of a permit issued by the director under the provisions of this article, a permittee may install and maintain a facility at a designated location upon a public street. A separate limit permit is required for each separate facility to be installed.
- (b) It shall be unlawful for any person to install or maintain a facility unless there is a permit for the facility has been issued by the director.
- (c) It shall be unlawful to fail to remove a facility within the time periods provided for in this article. The city may remove each noncomplying facility after the passage of ten days following the date of noncompliance and may institute a civil suit for damages, costs of removal and restoration, and attorney fees against the owner or

the operator of the noncomplying facility. The existence of any penalty and costs levied against an owner or an operator of a facility shall serve as a bar to the future issuance, to the owner or the operator, of a permit provided by this article until all such penalties and costs are paid in full.

- (de) A single application for permits for multiple facilities may be filed with the director provided that the physical location of each proposed facility logically arises out of, and reasonably pertains to, the scheme and plan of a single environmental testing project. A separate permit is required for each separate facility to be installed. The requirements of this article governing the issuance of a permit must be fulfilled for each separate facility. Any person who violates any provision of this article shall be guilty of an offense and upon conviction, shall be punished by a fine of not less than \$250.00 nor more than \$2,000.00 for each violation. Each day in which any violation shall occur shall constitute a separate offense. Prosecution or conviction under this subsection shall not preclude any civil remedy or relief for a violation of this article.
- (ed) The city, acting through the city attorney or any other attorney representing the city, is hereby authorized to file an action in a court of competent jurisdiction to:
 - (1) Enjoin any person from violating or threatening to violate the terms, conditions and restrictions of any permit issued under this article;
 - (2) Enjoin the violation or threatened violation of the provisions of this article;
 - (3) Recover civil penalties for violation of the terms, conditions and restrictions of any permit issued under this article;
 - (4) Recover civil penalties for violation for the provisions of this article; or
- (5) Recover damages from the owner of a parcel in an amount adequate for the city to undertake any construction or other activity necessary to bring about compliance with this chapter.
- (f) The city, acting through the city attorney or any other attorney representing the city, is hereby authorized to enter into agreements in lieu of litigation to achieve compliance with the terms, conditions and restrictions of any permit issued under this article or the provisions of this article.

The permit required under the provisions of this article shall not apply to the city, Harris County, the State of Texas, or any of their respective departments, employees, agents, or contractors acting upon the orders of an appropriate official for the purpose of obtaining immediate information for the alleviation or prevention of imminent danger or harm to the public health or the environment; for the purposes of responding to a trial or appellate court order or injunction; or for the purpose of the preparation of, or in response to, pre-trial discovery for civil and criminal actions. This exception to the

permit required by this article shall specifically not be available to non-governmental persons or entities operating under an administrative or court order or directive issued by the Texas Water Commission, the Environmental Protection Agency, or their respective successor or subsidiary agencies, for the purpose of identification and remediation of toxic waste sites or for voluntary and independent exploratory or preventative environmental investigations not subject to such orders or directives.

Sec. 40-283. Location on publicstreet.

- (a) Facilities shall be designed, constructed, and maintained in such a manner as to comply with the provisions of this section.
- (b) A facility may not be located on, extend on to, nor intrude upon any portion of a roadway or a sidewalk unless the director determines that no reasonable alternative site exists. In any instance in which a facility must be situated on a sidewalk or roadway, it shall be installed entirely below the surface and covered in such a manner as to allow normal use of the roadway or sidewalk.
- (c) A facility may not create any hazardous condition or obstruction of vehicular or pedestrian travel upon a public street.
- (d) The design and location of a facility shall include all reasonable planning to minimize potential harm, injury, or interference to the public in the use of the public streets.
- (e) Upon its removal a facility shall be properly closed by cementing or other sound engineering practice to prevent injuries to persons at the surface and underground contamination.

Sec. 40-284. Design standards, plans.

- (a) The director, the city engineer, the utility official, and the parks official may jointly approve and promulgate design, construction, and maintenance standards for facilities. Such standards shall be so drafted as to ensure that facilities do not impose a significant risk of personal injury or property damage.
- (b) Consistent with this article and the standards promulgated under subsection (a), above, the officials named therein may adopt and promulgate standardized plans and specifications that permittees may utilize for facilities. Each applicant shall either adopt an approved plan or submit his own detailed plans prepared under the seal of a professional engineer registered as such in Texas with his application. Each set of plans shall show the design, dimension, and depth of the facility, the manner in which it will be placed, and the process that will be used for its removal and closure.

(c) The director, the city engineer, the utility official, and the parks official, or any one of them, may require the revision of any applicant's plans to conform to the standards promulgated or adopted in this article as a condition of granting a permit.

Sec. 40-285. Other permits.

The granting of a permit shall neither excuse the permittee from obtaining nor obligate the city to grant any other permit or license that may be required by law for the installation or construction of the facility.

Sec. 40-286. Intent of article.

It is the intent of the city council by the enactment of this article to regulate the surface and subsurface use and occupancy of public streets and rights of way by permittees and to establish a permitting mechanism and fee in accordance with the city's general power of control and regulation of public streets and highways as provided by law. However, this article shall not be construed as an assertion by the city of any property rights in derogation of abutting land owner's fee simple title and rights incident therein, in those cases where the city does not own fee simple title. It shall be the duty of permittees hereunder to notify all abutting landowners, whether title is held in fee or easement, of the permittee's receipt of the permit provided for in this article and to obtain any requisite permission to access said land.

Sec. 40-287. Transfer; assignment; termination.

A permit shall apply only to the designated location specified thereon, and no deviation from the plans for the facility as approved by the director may be made without the prior written consent of the director. Permits issued shall be personal to the permittee and his agents and employees. No assignment by any permittee of any obligation assumed or right granted under this article shall be effective unless and until expressly consented to in writing by the director. A permittee may terminate a permit prior to its designated expiration date by giving 30 days' written notice to the city, removing the facility, and restoring the site as provided in this article. Such tTermination shall not release or excuse the permittee or his insurers from any obligation which arose in any manner by virtue of the acceptance or enjoyment of the permit.

Sec. 40-288. Street repairs; utilities.

- (a) The permittee shall upon five days' prior written notice from the city or any utility company and at the sole expense of the permittee, temporarily remove his facility for such period of time as may be reasonably specified in the notice to accomplish any street or utility installation, repairs, replacement, or expansion.
- (b) In the event of any emergency condition in which the notice required in subsection (a) may not be given without creating an inconvenience to the public or in the event that the permittee fails to comply with a notice given pursuant to subsection

- (a), then the city or the utility company may remove the facility and close the bore site at the sole risk and expense of the permittee by utilizing whatever reasonable force or means are necessary therefor.
- (c) Each permittee shall bear all costs associated with the relocation of lines and other improvements belonging to the city or any utility that may require relocation for the installation or maintenance of the permittee's facilities. The city or the utility, as applicable, may require a deposit for the estimated cost of the work prior to the commencement of the relocation work.

Sec. 40-289. Maintenance; inspection.

- (a) The permittee shall maintain his facility in a good and safe condition and repair at all times. The permittee shall assume all risk of loss or damage to the facility, and neither the city nor any other person shall have any obligation to replace or repair the same under any circumstances.
- (b) The director, the city engineer, the health officer, the utility official, the parks official, or any other inspector designated by the city shall have the right to inspect any facility at any time without the necessity of prior notice. Upon at least one hour's notice given during regular hours (8:00 a.m. to 5:00 p.m., Monday through Friday, holidays excepted) the permittee shall open the facility and make a sample of the well contents available to the health officer.
- (c) The director may notify the permittee in writing of any deficiency under this article in the physical condition of any facility and shall afford the permittee a reasonable period of time to correct the same. In determining the length of time to be allowed the director shall consider the danger, if any, which is posed by the deficiencies and the nature of the changes or repairs required. In the event that the director is of the opinion that the continued existence of the facility will constitute a significant threat to the safety of the public pending its repair, he may order it removed at once.

Sec. 40-290. Notice before commencing work; sSite work; restoration.

(a) Permittee shall provide notice to the director no less than 48 hours notice to the director-before commencing work to install or remove a facility. At all times during the installation of any facility within the public street, the roadway(s) shall be kept open by the permittee for vehicular traffic in a reasonable manner, and no obstruction of the sidewalks shall be permitted so as to prevent the use thereof by pedestrians for an unreasonable period of time. Dirt and other material removed during the installation of the facility within the public street shall not be permitted to remain on the public street, and said dirt and other material from the site shall be removed at the risk, liability, and expense of the permittee. All excavations or obstructions of any kind which are permitted during the period of permittee's construction shall be properly barricaded and shall also be well illuminated during the night time.

(b) Upon the revocation or expiration of the permit, if not renewed, the permittee shall remove the facility, close the bore site, and restore the public street to its previous condition at his sole expense. Any facility which has not been removed by the tenth day next following the revocation or expiration of the permit shall be deemed abandoned, and it may be removed by the city without notice to the permittee. Removal of the facility by the city shall be at the sole expense of the permittee and shall be recorded as a charge against the permittee's restoration bond.

Sec. 40-291. Notices.

- (a) Any notice required or permitted to be given to the city under this article may be given by <u>e-mail or by</u> certified United States Mail, return receipt requested, postage prepaid, addressed to the director at <u>his-the then-current mailing address</u>.
- (b) Any notice required or permitted to be given to a permittee under this article may be given by <u>e-mail</u>, <u>by</u> certified United States Mail, return receipt requested, postage prepaid, addressed to the permittee at the mailing address designated in the permit application. A permittee may amend the mailing address specified in his application from time to time, upon written notice to the director given in the manner specified in this section.
- (c) Notices mailed as provided in this section shall be deemed given upon their deposit in the United States Mail.

Sec. 40-292. Indemnity.

By the acceptance of a permit the permittee, his assigns, successors, and representatives agree, obligate, and bind themselves to indemnify, defend and hold and save forever harmless the city, its officers, agents, and employees from all liability, costs, or damages arising in any manner on account of the installation, maintenance, or removal of the permittee's facility on the public streets.

Sec. 40-293. Insurance; bond.

(a) Each permittee shall as a condition of the permit hereunder furnish to the director written evidence that he has in effect a policy of public liability insurance in the amount of not less than \$100,000.00 per occurrence for property damage and \$300,000.00 per occurrence for bodily injuries or death occurring in relation to, or arising in any manner out of, the permittee's installation, maintenance operation, or removal of the facilities covered thereby in the public streets. The policy shall be issued by a carrier authorized to do business in the state, shall designate the city as an additional insured, and shall include a cross-liability endorsement. Permittee shall maintain in effect certain insurance coverage and shall furnish certificates of insurance, in duplicate form, before beginning its performance under it permit. All policies except Professional Liability and Worker's Compensation must name the city as an additional insured. All liability policies must be issued by a company with a Certificate of Authority

from the State Department of Insurance to conduct insurance business in Texas or a rating of at least B+ and a financial size of Class VI or better according to the current year's Best's Key Rating Guide, Property-Casualty United States. Permittee shall maintain the following insurance coverage in the following amounts:

- (1) Commercial General Liability insurance including Contractual Liability insurance: \$500,000 per occurrence; \$10,000,000 aggregate;
- (2) Worker's Compensation including Broad Form All States endorsement: Statutory amount;
- (3) Professional Liability: \$1,000,000 per claim; \$1,000,000 aggregate; and
- (4) Automobile Liability insurance: \$1,000,000 combined single limit per occurrence.

Aggregate limits are per 12-month policy period unless otherwise indicated. All insurance policies must require on their face, or by endorsement, that the insurance carrier waives any rights of subrogation against the city. Permittee shall give 30 days written notice to the city before a policy may be canceled or non-renewed. Within the 30-day period, Permittee shall provide other suitable policies in lieu of those about to be canceled or non-renewed so as to maintain in effect the required coverage. The director of the department of administration and regulatory affairs, or its successor department, may adjust the above liability limits as reasonably necessary.

- (b) Each permittee shall furnish the <u>a</u> bond in an amount and form determined by the director to be adequate to cover the cost of removal of his facilities, closure of the well bore, and restoration of the public street to its condition prior to the installation.
- (c) The bond and evidence of the insurance need not be furnished with the application; however, they shall be furnished to the director prior to the issuance of the permit. The proof of insurance shall include a covenant extending through the term of the permit that the insurer will provide the director ten days' prior written notice in the event of cancellation or nonrenewal thereof.

Sec. 40-294. Application.

- (a) Applications for permits shall be in the form prescribed by the director, who may provide for the filing and processing of applications by electronic means. Any person who desires a permit shall make application therefor to the director. Each application shall set forth and include the following:
 - (1) The name of the applicant. If the applicant is a corporation, partnership, or association, then the applicant shall provide evidence of its existence, of its authority to maintain the facility, and of the authority of the persons signing the application to act on behalf of the entity.

- (2) The applicant's mailing address (and street address, if different), telephone number (including relevant mobile phone numbers), and e-mail address for any written notice required or permitted to be given under this article.
- (3) An acknowledgment that the applicant is aware of the terms and provisions of this article and will by acceptance of a permit, if awarded approved, agree to be bound thereby and by all amendments adopted thereto—in all respects in the exercise of the rights granted under the permit.
- (4) The name, home and business street addresses, and home, and business and mobile telephone number of two persons who may be contacted by the city, any utility, or other person in the event of any emergency regarding the facility.
- (5) The names, addresses, and telephone numbers of any agents who will perform any work for the permittee regarding the installation, monitoring, or removal of the facility.
- (6) A copy of the driller's license issued by the State of Texas.
- (67) The accurate location of the proposed facility, which shall include a description provided by the Global Position Satellite x, y coordinates for mapping by Geographic Information System and shall be depicted on a diagram prepared by a registered professional surveyor or engineer.
- (78) Any other information specified pursuant to the terms of this article or reasonably required by the director to review and act upon the application.
- (b) <u>Such The</u> application shall be sworn to be true and correct by the applicant and shall be submitted in any reasonable number of copies that the director may specify.
- (c) A single application for permits for multiple facilities may be filed with the director provided that the physical location of each proposed facility logically arises out of, and reasonably pertains to, the scheme and plan of a single environmental testing project. The requirements of this article governing the issuance of a permit must be fulfilled for each facility.
- _____(d) _Applications for renewal permits shall be submitted in the same form and manner as original applications, provided that any information furnished in a prior application which has not changed may be adopted by reference.

(e) The director shall, from time to time, prepare and submit for approval by motion of the city council a schedule of fees that shall be paid by an applicant for a facility. Payment of any applicable fees when due is a condition of the processing of any application under this article, and no refund of the application fee shall be made. The director may waive the application fee but not other costs if the director finds that the applicant is the city, Harris County, the state or any of its departments, employees, agents or contractors, or that payment of the application fee would result in a substantial financial hardship to the applicant.

Sec. 40-295. Issuance; review.

- (a) The director shall forward copies of the application to the city engineer, the utility official, and the parks official for their review pursuant to subsections (b) and (c) prior to his acting on the application. Upon its approval under subsections (b) and (c) the director shall review and approve the application for the facility unless he finds:
 - (1) That the application or required information furnished therewith is incomplete;
 - (2) That any statement on the application or information furnished therewith is false in any material respect; or
 - (3) That the applicant's proposed facility does not comply in any manner with the requirements of this article and regulations adopted hereunder.
- (b) Each application shall also be referred by the director to the utility official and the city engineer who shall review the proposed facility to determine whether its installation or maintenance will interfere with any existing or planned improvement of the city or any existing or planned improvement by a utility that is known by the city. The director, as a condition for award approval of the permit, may require an applicant to furnish, from utilities that are not owned, operated, or maintained by the city, letters of release; or leases, licenses, or other instruments that have been duly recorded in the office of the county clerk where the facility is to be situated, evidencing the applicant's right to utilize the site. The city engineer may, by his own action, refer copies of the application to utilities for comment or may require the applicant to do so. The city engineer and utility official shall approve the application unless they find that the proposed facility will interfere with existing or planned lines or improvements of the city or any utility. The approval of the application by the city engineer and utility official shall not be deemed to excuse any obligation of a permittee to pay relocation fees as provided in section 40-288(c) of this Code.
- (c) Each application shall also be referred to the parks official who shall review the same to determine whether the facility would cause any significant damage to trees or landscaping. The parks official shall approve the application if he finds that all reasonable precautions have been taken to avoid permanent damage to trees and landscaping.

- (d) The director may condition his award the approval upon any revisions that he, the city engineer, the utility official, or the parks official determine to be necessary in the design of the proposed facility to meet the standards specified in this article. Additionally, the director shall condition his award the approval upon the furnishing of any requirement of this article which was not submitted with the application. The amount of the bond shall be specified by the director.
- (e) If an application is not approved, the director shall notify the applicant thereof and of the reasons therefor in writing.

Sec. 40-296. Fees.

- (a) A<u>The applicable</u> nonrefundable fees of \$200.00 stated for this provision in the city fee schedule is are hereby imposed for each original permit applications and renewals.
- (b) The nonrefundable fee provided for in subsection (a) of this section, plus an additional nonrefundable processing fee of \$25.00 levied on the second and each additional proposed facility is hereby imposed for each original application for permits for multiple facilities.
- (c) A nonrefundable fee of \$25.00 is hereby imposed for each renewal permit.
- (db) All fees shall be tendered to the director with the application by certified or cashier's check on a bank that is authorized to transact business in the State of Texas.

Sec. 40-297, Term.

The term of each permit, whether original or renewal, that is issued hereunder shall be one year from the date of its issuance.

Sec. 40-298. Revocation.

- (a) Any permit issued under this article may be revoked in accordance with the provisions of this section if it is found that:
- (1) Any material statement made or information furnished with or in connection with the review of the application was false;
- (2) Conditions have changed such that the use of the permittee's facility no longer meets all applicable requirements of this article or such that the permittee's use interferes with the public's use of the public streets or creates any hazardous condition thereon:
 - (3) The permittee has failed to comply with any provision of this article; or

- (4) The facility has not been installed in compliance with the permit within 90 days after its issuance, unless an extension is granted for good cause by the director.
- (b) Whenever the director receives reliable information that grounds for revocation of a permit exist, he shall investigate the facts. If he finds that there are grounds for revocation of a permit, he shall give a written notice to the permittee setting forth:
 - (1) The specific grounds upon which the permit in question may be revoked;
- (2) That there will be a hearing before a hearing official designated by the director in which the city will seek the revocation of the permit;
 - (3) The date, time, and place of such hearing; and
- (4) That the permittee may appear in person and be represented by an attorney.
- (c) After completion of the presentation of evidence by all parties, the hearing official shall make written findings and render an order as to whether or not there are grounds for revocation of the permit. If there are such grounds, then he shall order the permit to be revoked.
 - (d) The decision of the hearing official shall be final.
- (e) Notwithstanding the foregoing grounds and procedures, the director may revoke any permit in whole or in part upon ten days' notice to the permittee and without a hearing thereon if he determines that the facility should be removed or relocated to accommodate any widening, realignment, or extension of the public streets or other public improvements or utility improvements. The director may also revoke a permit for which the insurance or bond has been cancelled or has expired without renewal, without a hearing, after five days' written notice and failure of the permittee to replace the insurance or bond.
- (f) The revocation of a permit under this section shall not release or excuse the permittee or his insurers or sureties from their duty to remove the facility or any other obligation which arose by virtue of the acceptance or enjoyment of the permit.

Sec. 40-299. Other appeals.

Except as provided in subsection (e) of section 40-298, any decision of the director, the city engineer, the utility official, or the parks official under this article may be appealed, by a permittee or applicant, to a hearing official designated by the director upon written notice of appeal given to the director within ten days after the permittee receives notice of the decision complained of from the director. The hearing official shall

conduct a hearing thereupon in the manner contemplated by the foregoing section for revocations.

Sec. 40-300. Existing facilities.

Any and all existing facilities currently operating, either by previous permit or permission issued by the city, shall automatically be governed by the terms and provisions of this article as of [August 19, 1991,] the effective date of this article. All owners or operators of existing and operating facilities shall, within 90 days of [August 19, 1991,] the effective date of this article, file with the director a registration form for each facility listing the name and address of the owner or the operator, the location, type and proposed life span of the facility, and any other information the director shall find pertinent. All owners or operators of said facilities shall, within one year from the date of registration of the facility, obtain a permit for said facility or shall have removed said facility from the street and restored said site. Failure to register each existing and operating facility, to obtain a permit for each facility or to remove each facility, within the time periods provided for herein, shall be unlawful and shall subject the owner or the operator of said facility to a penalty of \$200.00 per day during the continuance of the violation. The city shall have the right to remove each noncomplying facility after the passage of ten days following the date of noncompliance and shall have the right to institute a civil suit for damages, costs of removal and restoration, and attorney fees against the owner or the operator of said noncomplying facility. The existence of any penalty and costs levied against an owner or an operator of a facility shall serve as a bar to the future issuance, to the owner or the operator, of a permit provided by this article until all such penalties and costs are paid in full.

wayor via City Secretary REQUEST FOR COUNCIL ACTION Professional Engineering Services Contract between the City of Houston SUBJECT: and FCM Engineers, P.C. for S. Post Oak Paving & Drainage from genda Item # Beltway 8 to FM 2234 WBS No. N-000819-0001-3 FROM (Department or other point of origin): **Origination Date** Department of Public Works and Engineering 10 DIRECTOR'S SIGNATURE: Council District affected: Daniel W. Krueger, P.E. **2**K For additional information contact: Date and identification of prior authorizing Council action: Ravi Kaleyatodi, P.E., CPM Phone: (832) 395-2326 Ordinance No. 2009-0512; Date: 06/10/2009 Senior Assistant Director **RECOMMENDATION:** (Summary) An ordinance approving a Professional Engineering Services Contract with FCM Engineers, P.C. and appropriate funds. Amount and Source of Funding: Total of \$568,810.00 to be appropriated as follows: \$284,405.00 from Fund 4040 - Metro Projects Construction DDSRF \$284,405.00 from Fund 4510 - Contribution for Capital Projects PROJECT NOTICE/JUSTIFICATION: This project is part of the Street & Traffic Capital Improvement Project and is necessary for road improvement in accordance with the inter-local agreement between the City of Houston and Fort Bend County as approved by Ordinance No. 2009-0512 on June 10, 2009. **DESCRIPTION/SCOPE**: This project consists of the design of approximately 6,800 linear feet of two additional lanes within the median of an existing four-lane concrete roadway with curbs, traffic control signals and necessary storm sewer laterals on S. Post Oak from Beltway 8 to FM 2234 (McHard Road). LOCATION: The project is generally bounded by Beltway 8 on the north, FM 2234 (McHard Road) on the south, Chimney Rock on the west and Hiram Clarke on the east. The project is located in Key Map Grids 571Y, 611B & C. SCOPE OF CONTRACT AND FEE: Under the scope of the contract, the consultant will perform Phase I - Preliminary Design, Phase II - Final Design, Phase III - Construction Phase Services and Additional Services. Basic Services fees for Phase I is based on cost of time and materials with a not-to-exceed agreed upon amount. The Basic services fee for Phase II and Phase III will be negotiated and appropriated on a lump sum amount or reimbursable basis after the completion of Phase I. The negotiated maximum Basic Services appropriation is \$281,738.00. The Contract also includes certain Additional Services to be paid either as a lump sum or reimbursable basis. These Additional Services include topographic survey, geotechnical investigation, traffic control plans, environmental site assessment, storm water pollution prevention, tree protection, and Technical Review Committee presentation. The

negotiated maximum Additional Services appropriation is \$212,874.00.

	REQUIRED AUT	REQUIRED AUTHORIZATION	
Finance Department:	Other Authorization:	Daniel R.	horization: Menendez, P.E., Deputy Director ng and Construction Division

10-4- 1	· ·		
	SUBJECT: Professional Engineering Services Contract between the City of Houston and FCM Engineers, P.C. for S. Post Oak Paving & Drainage from Beltway 8 to FM 2234	Originator's Initials	Page 2 of <u>2</u>
	WBS No. N-000819-0001-3	SAB	

The total requested appropriation is \$568,810.00 to be appropriated as follows: \$494,612.00 for Contract services and \$74,198.00 for CIP Cost Recovery.

Services	S. Post Oak Road	
	FY-2012	
Phase I (Basic)	\$64,980.00	
Phase II & III (Basic)	\$216,758.00	
Total Basic Services	\$281,738.00	
Additional Services (Ph. I)	\$124,237.80	
Additional Services (Ph. II)	\$88,636.20	
Total Contract Services	\$494,612.00	
CIP Cost Recovery	\$74,198.00	
Total Appropriation	\$568,810.00	

<u>PAY OR PLAY</u>: The proposed contract requires compliance with the City's Pay or Play' ordinance regarding health benefits for employees of City contractors. In this case, the contractor provides benefits for some but will pay into the Contractor Responsibility Fund for others, in compliance with City policy.

<u>M/WBE INFORMATION</u>: The M/WBE goal established for the overall project is set at 24%. The consultant has proposed the following firms to achieve this goal:

Name of Firms	Work Description	<u>Amount</u>	% of Total Contract
 United Engineers, Inc. HVJ Associates, Inc. Nedu Engineering Services Apex Consulting Group, Inc. B&E Reprographics, Inc. 	Topographic Survey Geotechnical / Environmental Serv. Hydrology / Hydraulics Analysis Engineering Services Reproduction Services	\$61,800.00 \$28,872.00 \$24,000.00 \$24,000.00 \$6,000.00	12.50% 5.84% 4.85% 4.85% 1.21%
	TOTAL	\$144,672.00	29.25%

DWK:DRM:RK:JHK:SAB

Z:\constr\A-SB-DIV\KS\Engineers\Sam\RCA\S. Post Oak Professional Services Contract_RCA_N-000819-0001-3.doc

ec: WBS No. N-000819-0001-3 (1.2_DSGN_RCA_CONTRACT)

