



The purpose of this ordinance is to preserve city-owned natural areas for the protection of ecological communities and native wildlife and for the ecosystem services they provide to the City of Houston.




NATURE PRESERVE ORDINANCE OVERVIEW

26 parks contain nature preserves of 7,423 acres which were selected by the HPARD Natural Resources Management Program based on significant natural resources:

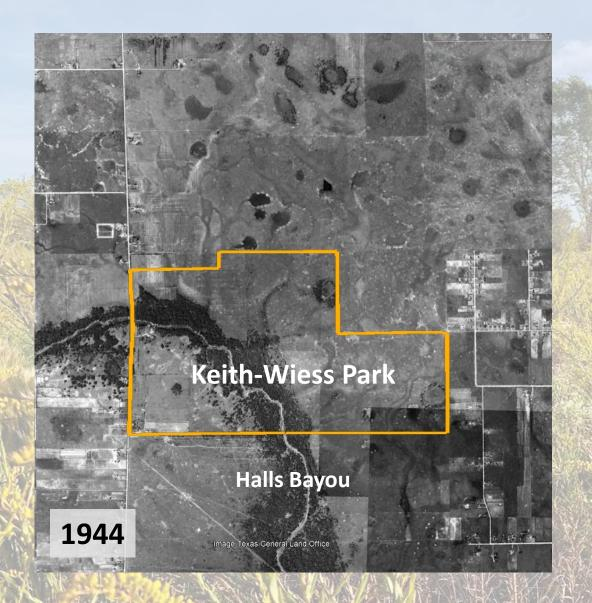
- Threatened ecosystems
- Important water resources
- Locally rare plant and wildlife populations

Resilient Houston: "51.1 Lead by example by conserving city park land as nature preserves."

Houston Climate Action Plan: Energy Transition Goal 3- "Restore, Protect, and Enhance Houston's Natural Ability to Capture and Store Carbon."



HOUSTON'S HABITATS





MANAGEMENT OBJECTIVES

- Preserve the local plants, wildlife, and natural resources, to maintain the biological diversity and long-term sustainability of the area's ecology.
- Preserve the aesthetic values of the area for all to enjoy and to contribute to the quality of life of the community.
- Provide a variety of opportunities for passive recreation.
- Support tourism in the community by providing public outdoor educational opportunities for visitors.
- Restore habitat in degraded areas of the preserve to as close to its undisturbed condition as possible by reestablishing diverse plant species and native ecosystem processes.



REGULATIONS

Development is limited to:

- Designated trails
- Benches
- Signage
- Trash cans
- Bird-friendly lighting
- Stormwater wetlands

Additional rules:

- Visitors must stay on trails
- Mountain biking prohibited
- No easements



NATURE PRESERVE USES











NATURE PRESERVE BENEFITS

- Flood prevention
- Educational opportunities
- Increased quality of life for residents
- Improved water quality
- Wildlife habitat
- Preserved natural heritage
- Carbon storage and air quality improvement
- Reduction of the urban heat island effect

Resilient Houston Action 26.3: Promote natural infiltration and treatment of stormwater by wetlands, prairies, and woodlands.

".... Wetlands, prairies, and woodlands provide critical flood risk reduction by retaining stormwater on site and encouraging infiltration through the soil for plant absorption or groundwater recharge."



COST BENEFIT ANALYSIS

Financial- Capital Expenditure, Operations and Maintenance, Replacement Cost

Social- Property Value, Heat Island, Recreational Value, Education, Flood Risk, Public Health

Environmental- Carbon Reduction, Air Pollution Reduction, Biodiversity, Water Quality



COST BENEFIT ANALYSIS - EXAMPLE

West Mount Houston Park

Triple Bottom Line - Financial, Social and Environmental

(\$27.2M)

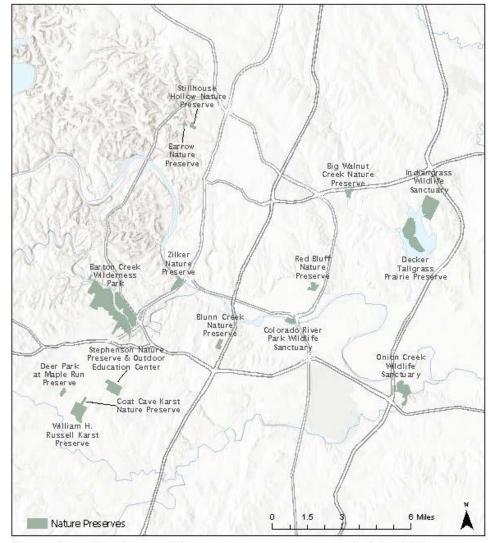


\$1.7M



EXAMPLE OF OTHER CITIES

- Austin, TX
 - Began in 1935
 - Preserves of 2,200 acres
 - Ordinance: "NATURE PRESERVE means a parcel of land or place designated for the protection and preservation of wildlife, including a wildlife sanctuary, and unique ecological and scenic features." (§ 8-1-1)
- Miami, FL
 - 98 preserves
 - 26,000 acres
- New York City, NY
 - 135 Parks
 - 12,300 acres
- Chicago, IL/Cook County
 - 70,000 acres



Austin Nature Preserves

The Austin Nature Preserve Systems are a special set of environmental areas. Due to these sensitive areas, PARD manages these spaces with care by excluding dogs and cycling. Please enjoy these spaces as natural areas where one can connect with nature. September 30, 2019

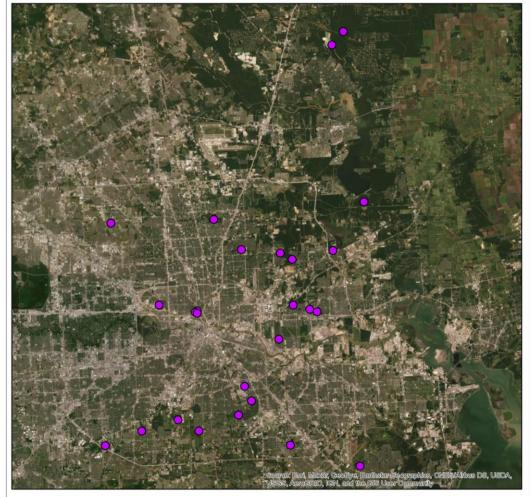
This map has been produced by the Parks and Recreation Department for the sole purpose of geographic reference. No warranty is made by the City of Austin regarding specific accuracy or completeness.

PROPOSED LOCATIONS FOR THE CITY OF HOUSTON

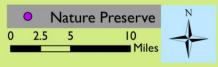
- 1. Blackhawk Park
- 2. Brock Park
- 3. Cambridge Village Park
- 4. Clinton Park
- 5. Crooker/Moody Park
- 6. Cullinan (J.S. & L.H.) Park
- 7. East Tidwell Park
- 8. Eisenhower Park
- 9. Farnsworth Park
- 10. FM Law Park
- 11. Freed Art & Nature Park
- 12. Furman Street Greenspace
- 13. Herman Brown Park

- 14. Keith-Wiess Park
- 15. Lake Houston Wilderness Park
- 16. Maxey Park
- 17. Robert C. Stuart Park
- 18. Sheldon Park
- 19. South Main Estates
- 20. Sylvan Rodriguez Park
- 21. Taylor (E.R. And Ann) Park
- 22. The Lorraine Cherry Nature Preserve
- 23. Tidwell Park
- 24. West Mount Houston Park
- 25. White Oak Parkway
- 26. Woodland Park

HOUSTON PARKS AND RECREATION DEPARTMENT NATURE PRESERVE SYSTEM

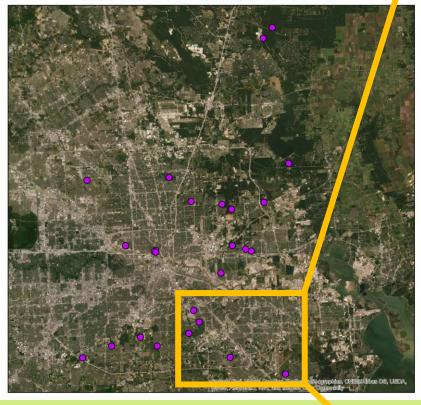




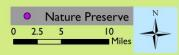




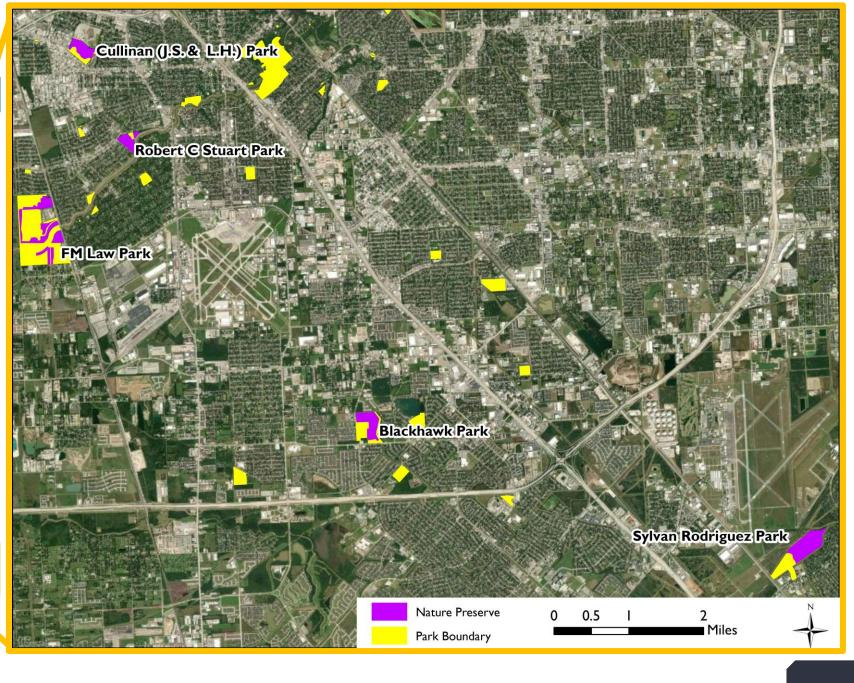
HOUSTON PARKS AND RECREATION DEPARTMENT NATURE PRESERVE SYSTEM







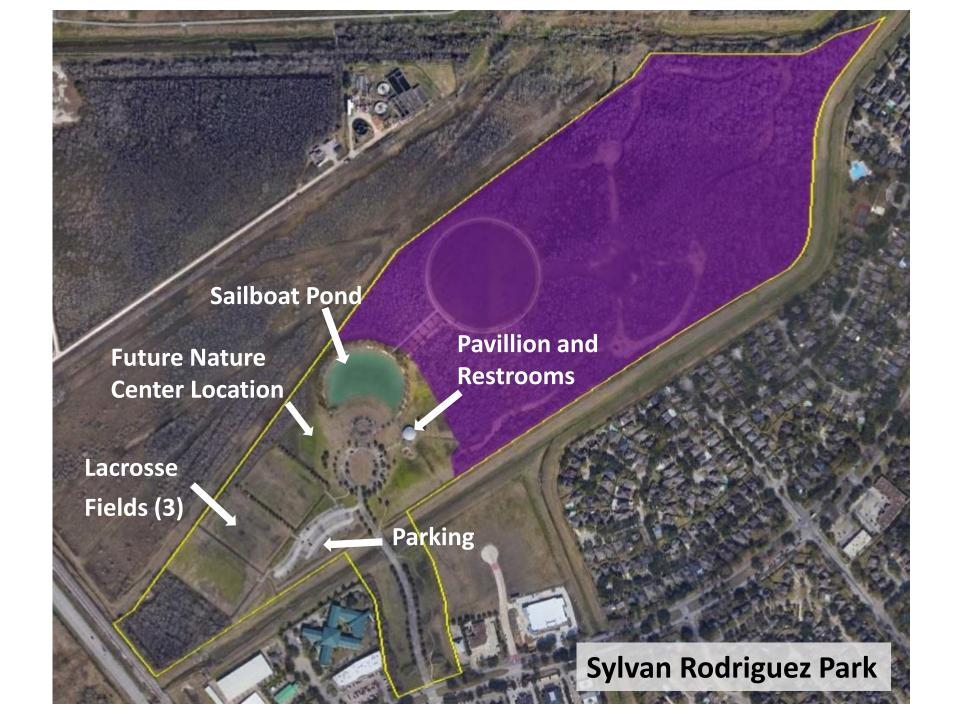




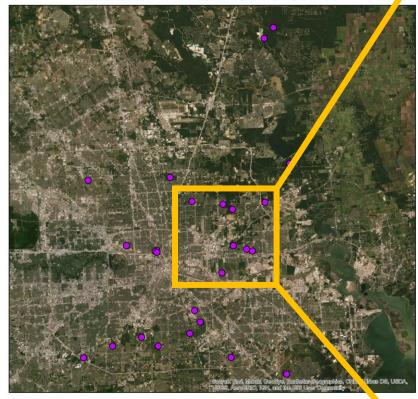
Sylvan Rodriguez Park



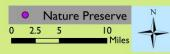




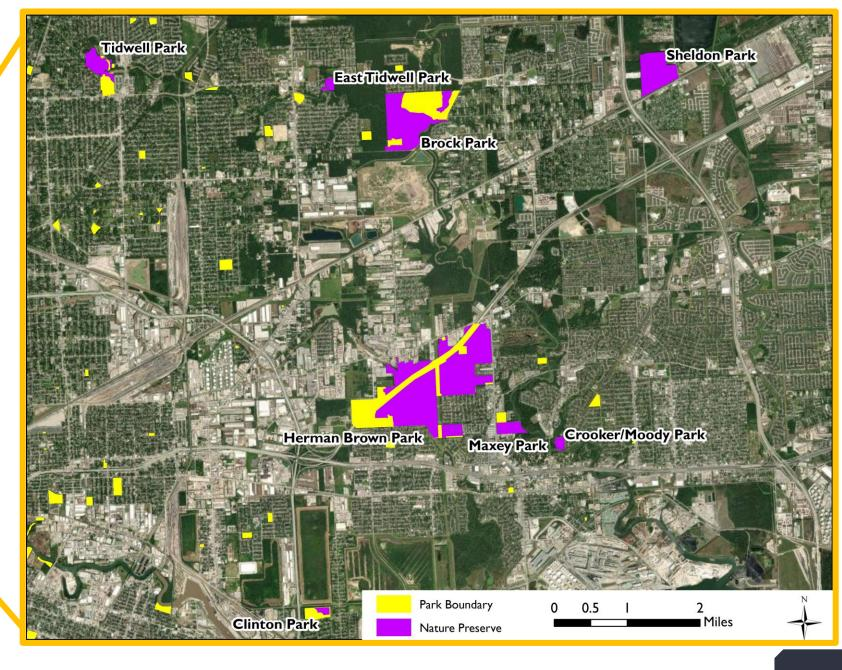
HOUSTON PARKS AND RECREATION DEPARTMENT NATURE PRESERVE SYSTEM



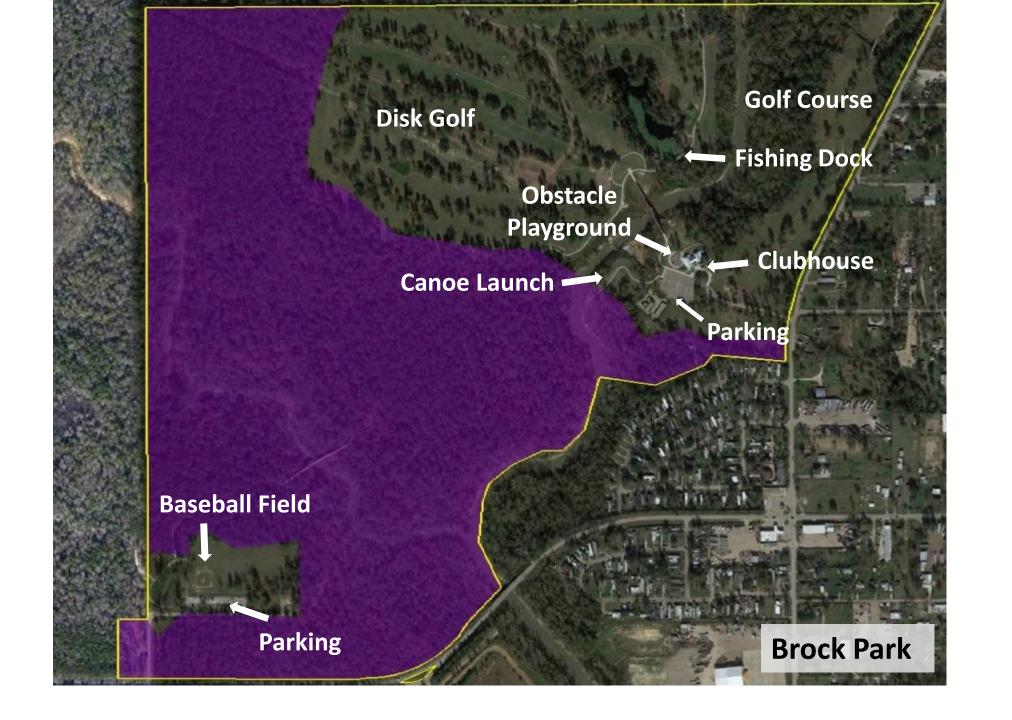




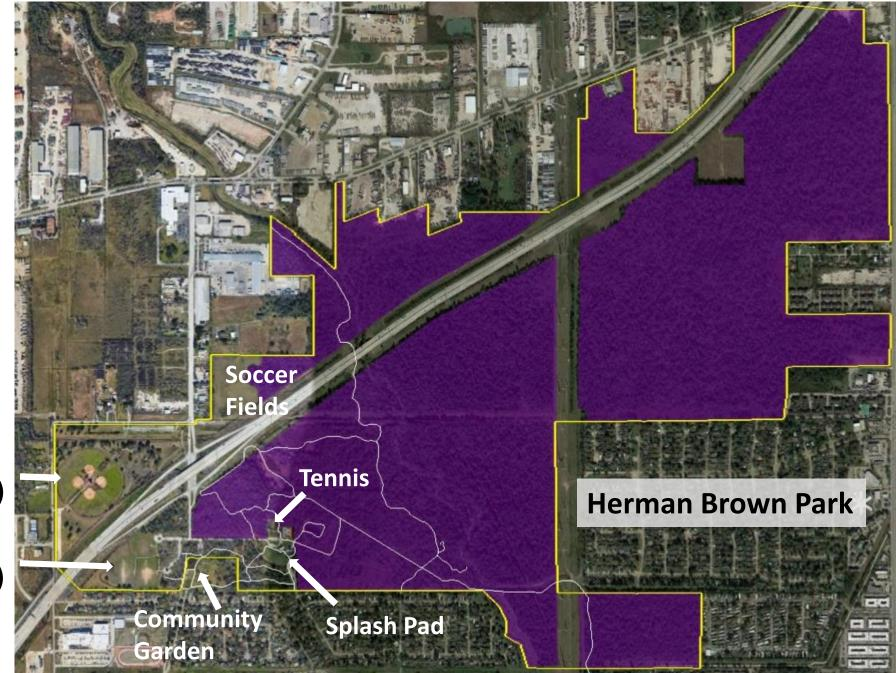








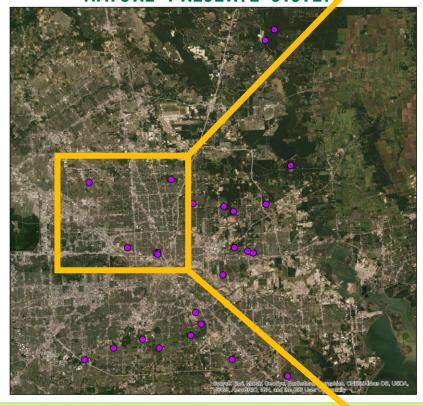




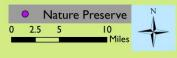
Baseball Fields (4)

Soccer Fields (3)

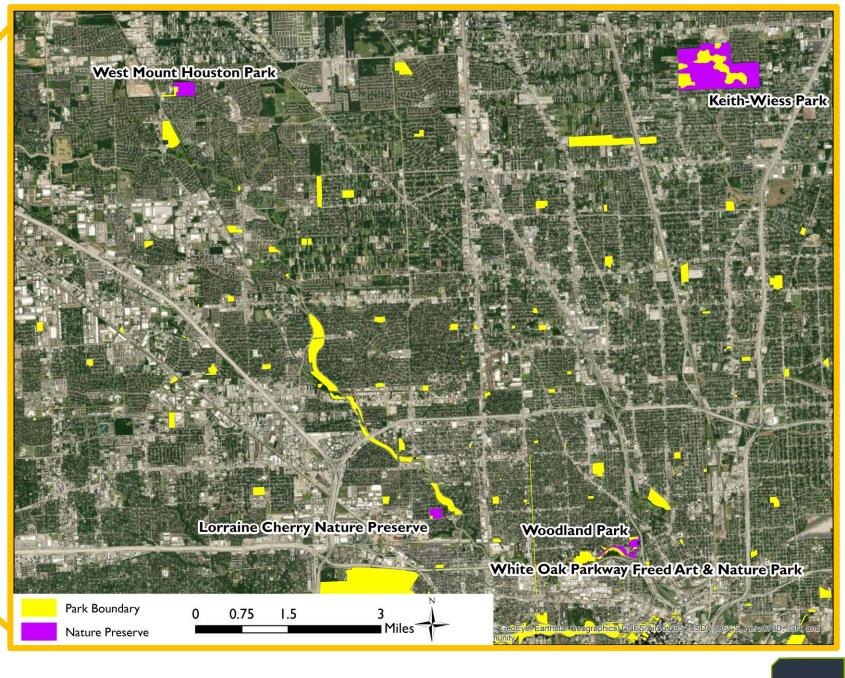
HOUSTON PARKS AND RECREATION DEPARTMENT NATURE PRESERVE SYSTEM





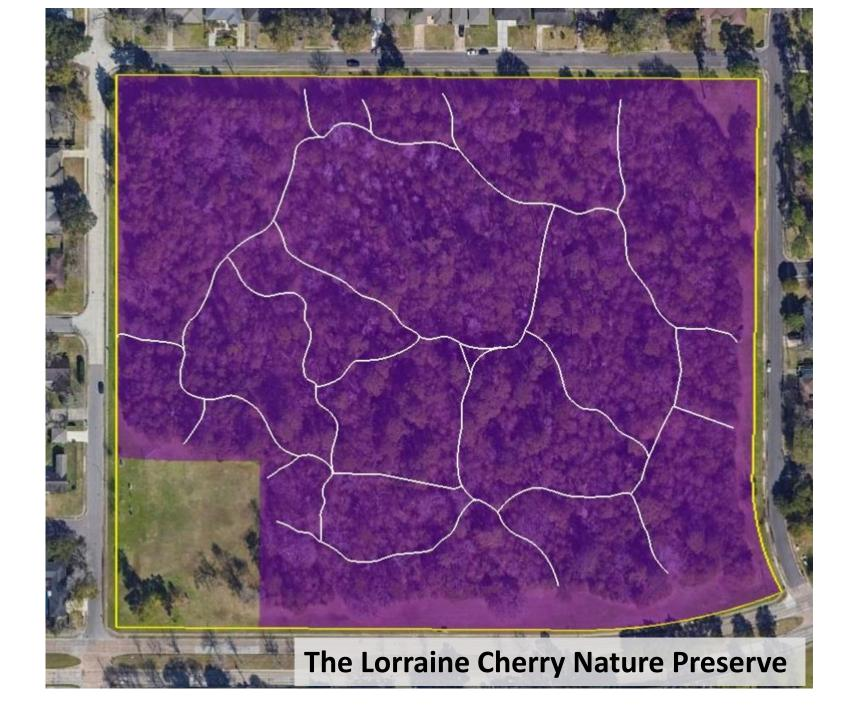




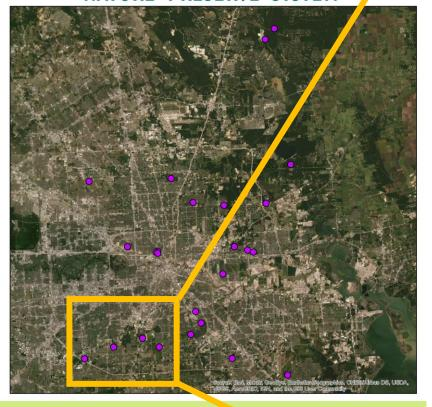


White Oak Parkway

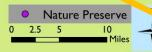




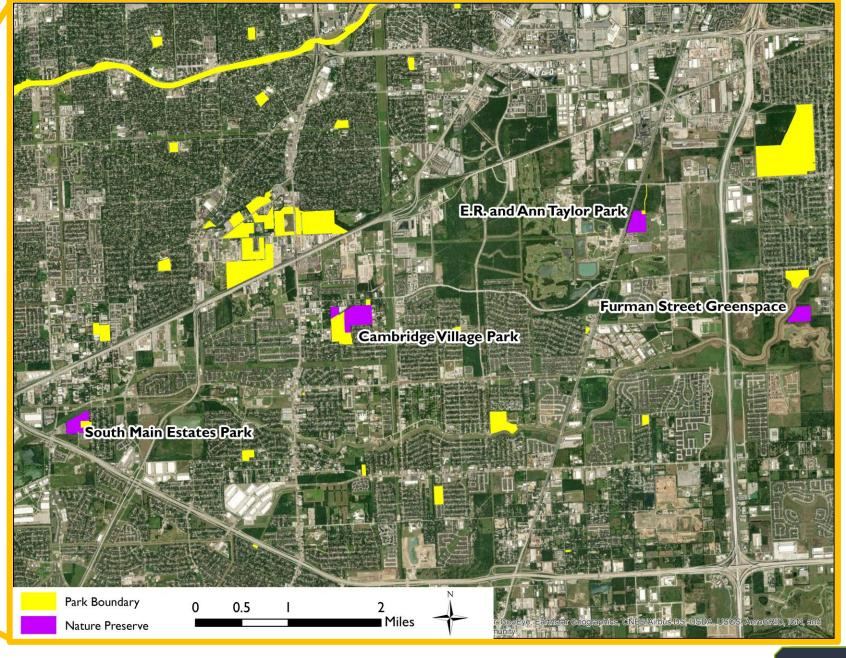
HOUSTON PARKS AND RECREATION DEPARTMENT NATURE PRESERVE SYSTEM











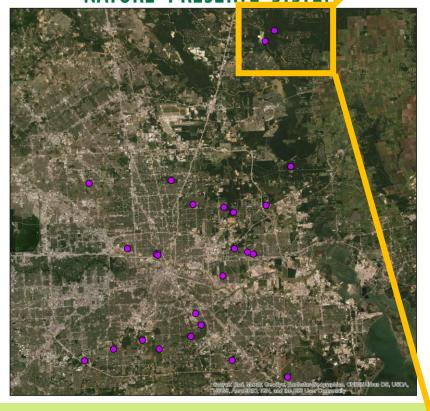


Police Station

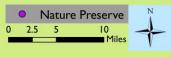
Parking

Future multiuse detention pilot project

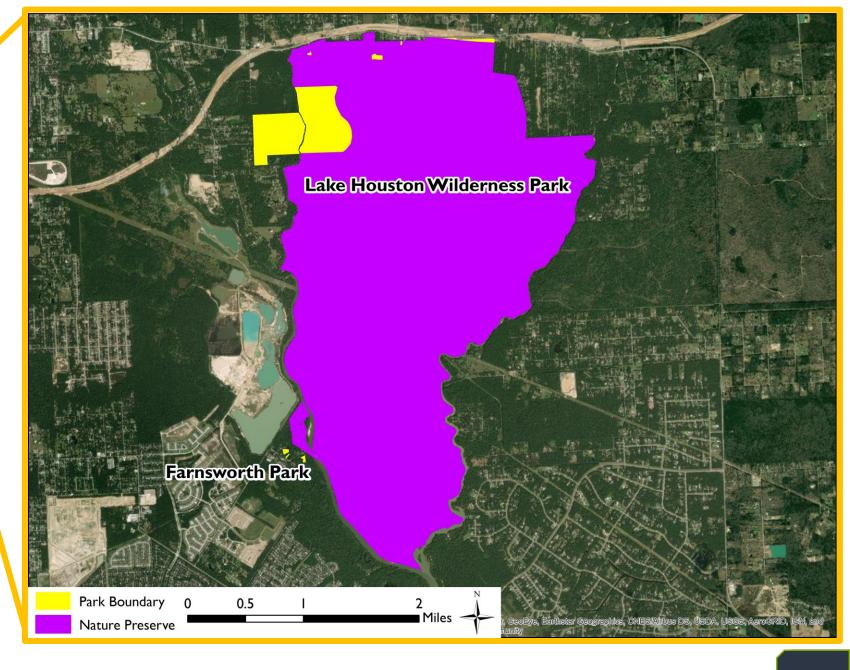
HOUSTON PARKS AND RECREATION DEPARTMENT NATURE PRESERVE SYSTEM













Lake Houston Wilderness Park





HOUSTON PARKS AND RECREATION DEPARTMENT NATURE PRESERVE SYSTEM

