### **Municipal Setting Designations**



Ann Marie Stone Sheridan, P.E. Supervising Engineer



#### What is an MSD?

- A <u>voluntary</u> deed restriction that prohibits the use of impaired groundwater as potable water
  - A tool property owners can use to address environmental impairments to groundwater
  - Allows reinvestment and redevelopment of impaired properties
- A public health protection



## **MSD** Depiction



**Groundwater Zone 3** 



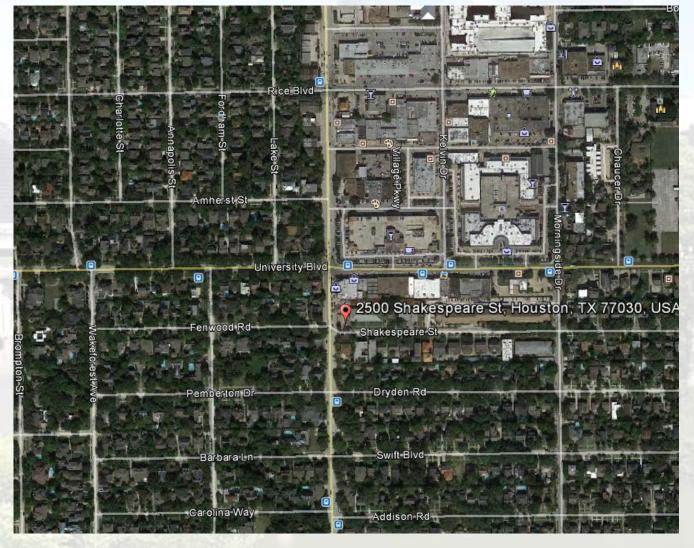
## What is an MSD?

- It is a State Program
  - Administered by the Texas
     Commission on
     Environmental Quality
     (TCEQ)
  - Requires Local Support
- Article 13 of Chapter 47
  - Public Hearing Required





# 2500 Shakespeare





## Dutch Line Properties II, Ltd.

#### Site History

- Historic property uses include:
  - a dry cleaner (circa 1950s)
  - a gasoline station (circa 1940s) and
  - a parking lot from mid-1950s forward.
- Property use unchanged since then.
- Anticipated use
  - Remain as current commercial use.




## **Groundwater Impacts**



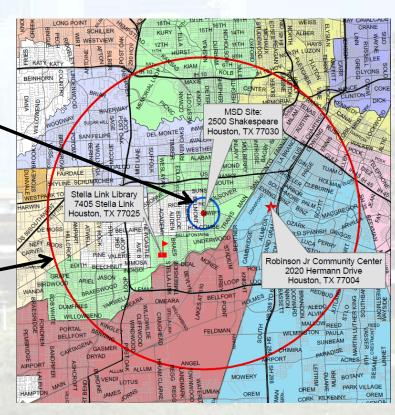


### **MSD Notice Letters**



Property Owners
First-Class Mail
½-Mile Radius
City Requirement

Water Well Owners
Certified Mail
5-Mile Radius
State Requirement



If you received a notice through certified mail that means you have a water well according to the State's records



## **Contact Information**

Ann Marie Stone Sheridan, P.E. Supervising Engineer

Public Works & Engineering City of Houston, 1002 Washington, 3rd Floor Houston, Texas 77002

THE PARTY OF HOUSE

msd@houstontx.gov (832) 394-9005



