PAST AND PROPOSED INFRASTRUCTURE & INVESMENT JOBS ACT (IIJA) GRANT SUBMITTALS



VERONICA O. DAVIS, P.E. & KATHERINE SUMMERLIN, MPA TRANSPORTATION & DRAINAGE OPERATIONS





PURPOSE

together we create a strong foundation for Houston to thrive

5 TO THRIVE VALUES

respect ownership communication integrity teamwork

integrity teamwork





DISTINGUISHING FEDERAL GRANTS

VERONICA O. DAVIS, P.E.





FORMULA VERSUS DISCRETIONARY

FORMULA

Allocated to the State based on formula set by Congress

Funds flow through the State

Funding decision made by the State or Metropolitan Planning Organization (H-GAC)

DISCRETIONARY

Competitive grants based on rules established by USDOT

Funds [typically] flow to applicants

Funding decision made by USDOT (Secretary or agencies)



SOURCES OF LOCAL MATCH - BUILD HOUSTON FORWARD FUNDING

DDSR Fund









METRO / TXDOT

street & drainage projects traffic signals pedestrian & bike projects operations & maintenance

PROPERTY TAXES

pay off old debt first*
street & drainage projects
traffic signals
sidewalk projects
operations & maintenance
*after paying pre-rebuild debt

DRAINAGE CHARGE

street & drainage projects
(including property acquisition,
planning, design, survey &
construction)
operations & maintenance
(including personnel,
equipment and facilities)

PERMIT PROCESS

street & drainage for future development





STRATEGIC DECISION MAKING: IIJA GRANTS

- ☐ Prioritize Safety, Equity, and Resilience
- □ Projects must be competitive, align with merit criteria, and be regionally significant
- ☐ Ability to fund local match
- □ Projects must have completed some analysis and undertaken community engagement
- □ Projects must reflect the City's priorities and geographic equity
- ☐ We assess our internal capacity to deliver

*NOTE: HPW recently made two professional services selections, contracts forthcoming




PAST & PROPOSED IIJA / IRA PROJECTS

U.S. DEPARTMENT OF TRANSPORTATION GRANTS KATHERINE SUMMERLIN, MPA




GOAL SETTING, MAPPING, & COMMUNITY ENGAGEMENT
















City of Houston, Texas, Ordinance No. 2020 - 684

AN ORDINANCE AMENDING CHAPTER 1, CHAPTER 19, CHAPTER 1


WHEREAS, the City of Houseon, Texas, (the "City") in the evendor of its lands!

authority may enact police power ordinances to promote and protect the health, safety, and welfare of the outplic, and

WHEREAS, the City is a municipal corporation and thomeruseothy organized under the Constitution and the general and special lines of the State of Tesse, and thereby

Walkable Places Rules

Learn how you can create a Walkable Place





SIDEWALK PROGRAM GUIDELINES

Houston Public Works Sidewalk Program constructs new sidewalks and ramps along streets leading to schools, major thoroughfams and improves accessibility for people with disabilities."

*The Pedestrian Accessibility Review process is managed through the Mayor's Office for People with Deab

The Sidewalk Program is governed by Code of Ordinances Article III. Sections 40-52 & 54

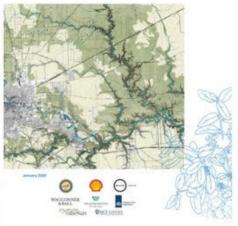
PROGRAMS

PROGRAM REQUEST	SIDEWALK UP TO	ELIGIBILITY
Pedestrian Accessibility Review	1.500 feet	Person with disability has no sale path to travel to
School Sidewalk	4 blocks	Used by students to walk to school Not around school perimeter Not on dead-end street
Major Thoroughfare	4 blocks	Along designated thoroughfare No existing sidewalk. Evidence of pedestrian traffic no future reconstruction or improvements, planned within the next 5 years.

Pedestrian Accessibility Review

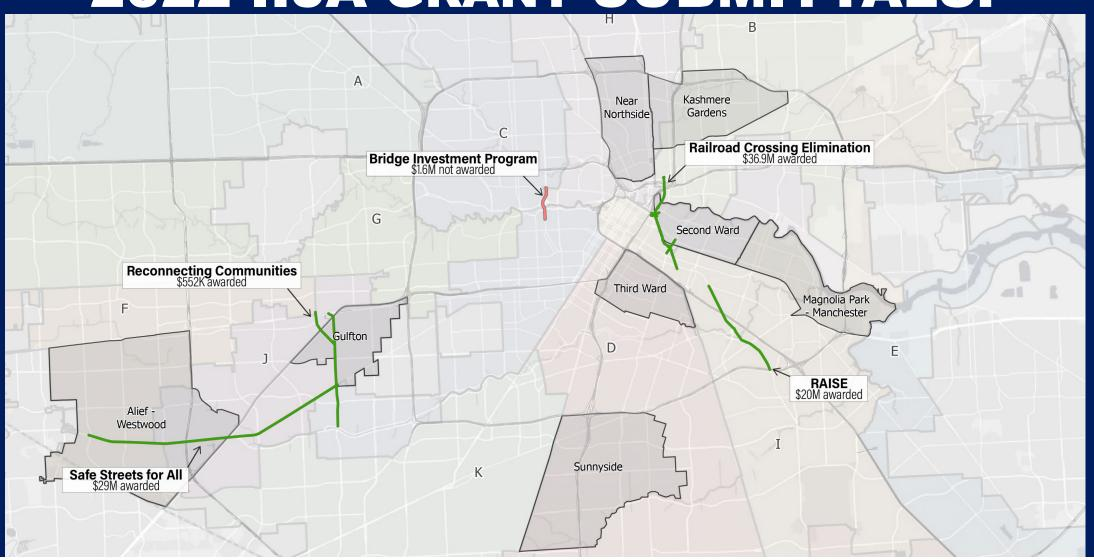
The highest priority projects come from the Mayor's Office for Propin with Disabilities Redestrian Accessibility Reviews process. The requised provides Office for Dool test of improved sidewals accessibility for propin with disabilities to early travel to the bank, but stop, educational facility.

Living With Water Houston





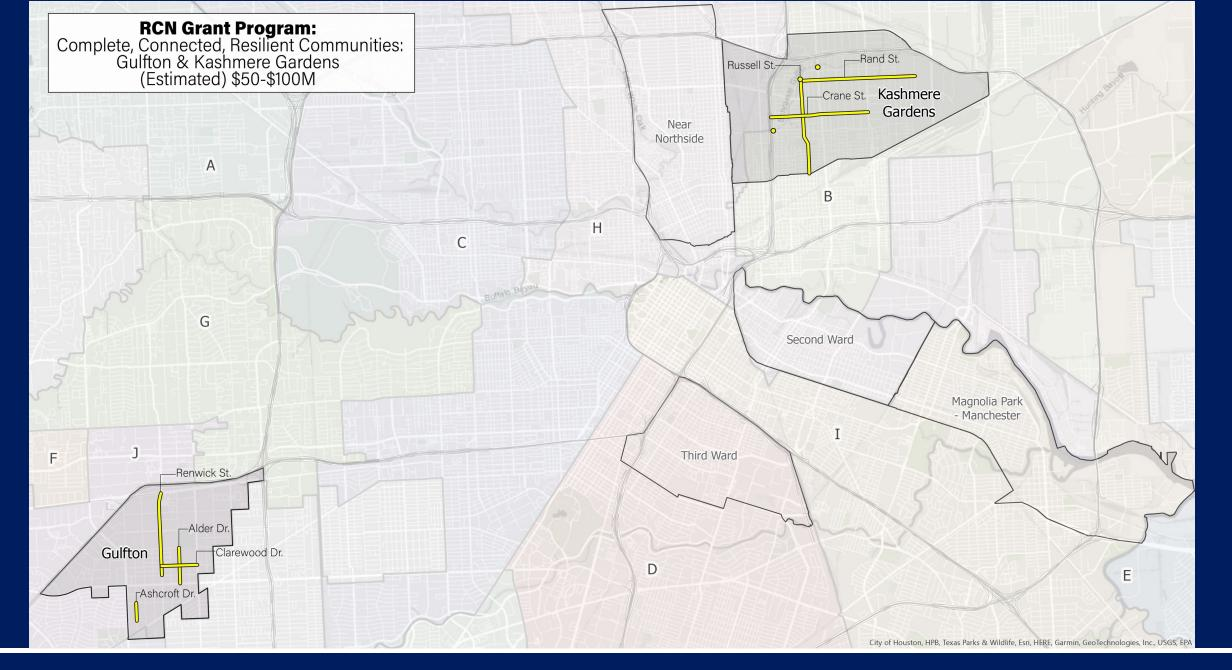
2022 IIJA GRANT SUBMITTALS:



INFLATION REDUCTION ACT (IRA) + INFRASTRUCTURE & INVESTMENT JOBS ACT (IIJA)



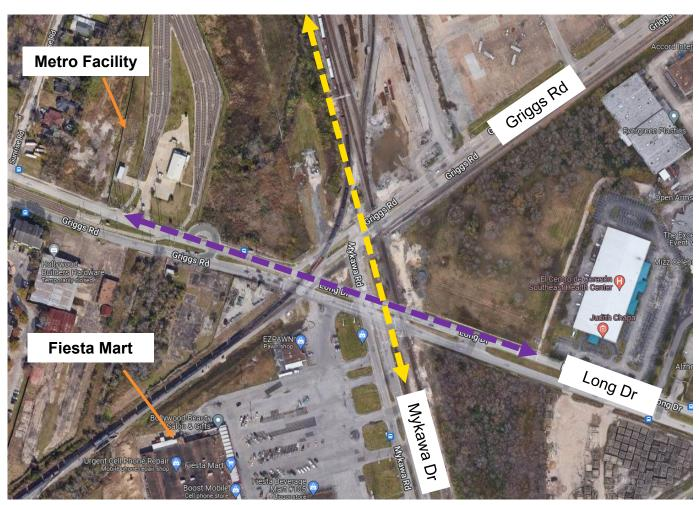
- \$3.2B IRA Investment
- For context-sensitive projects to:
 - improve walkability
 - Provide affordable transportation access
 - Mitigate or remediate negative impacts on human/natural environment in disadvantaged communities from transportation facility
 - Planning/Capacity building in underserved/disadvantaged communities





RCN Grant Program: NHHIP Highway Bridges & Caps (Estimated) \$60M

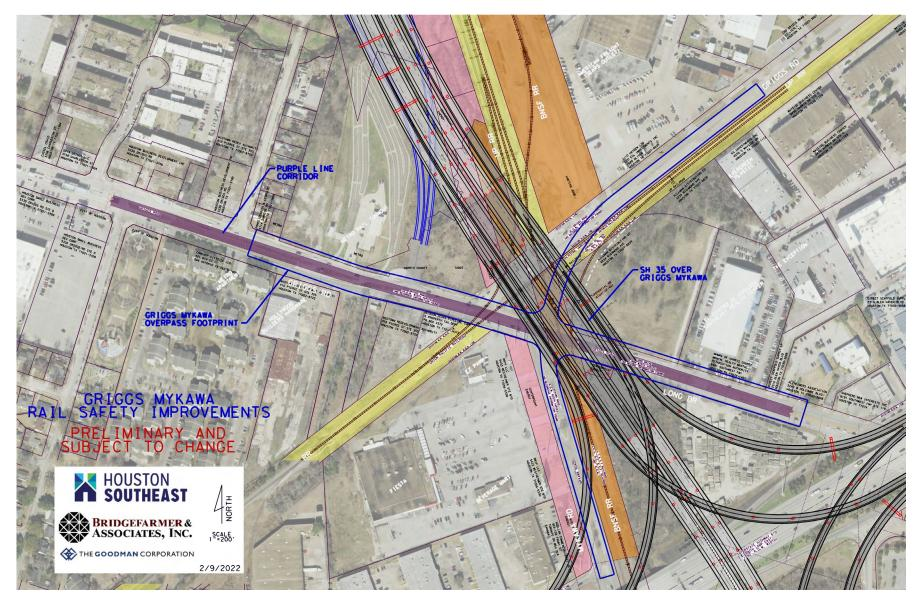
2023 PROPOSED CONSOLIDATED RAIL INFRASTRUCTURE & SAFETY IMPROVEMENT (CRISI) PLANNING GRANT SUBMITTAL



- Metro Purple Line coming through intersection, towards Hobby Airport on Long Dr
- TxDOT SH 35 coming through, overhead on Mykawa alignment
- Elevated grade-separated intersection proposed for Griggs/Long /Mykawa



PROPOSED CONCEPT: CRISI PLANNING GRANT



- Three-Tiered Intersection
- At Grade: Freight Rail (UPRR & BNSF)
- Level 2: Griggs, Long Mykawa elevated intersection; Metro Purple Line; Pedestrian & bike access
- <u>Level 3:</u> SH 35 Main Lanes



2023 PROPOSED BRIDGE INVESTMENT PROGRAM PLANNING GRANT

§ 11118

[NEW] Bridge Investment Program (discretionary)

Purpose	Improve bridge (and culvert) condition, safety, efficiency, and reliability	
Funding	 \$12.5 B (FY 22-26), including— \$3.3 B (FY 22-26) in Contract Authority from the HTF; and \$9.2 B (FY 22-26) in advance appropriations from the GF 	
Eligible entities	 State (including Puerto Rico) MPO (w/ pop. >200K) Local government Special purpose district or public authority with a transportation function Federal land management agency Tribal government 	
Eligible projects	 Project to replace, rehabilitate, preserve or protect one or more bridges on the National Bridge Inventory Project to replace or rehabilitate culverts to improve flood control and improve habitat connectivity for aquatic species 	
Other key provisions	 At least 50% of funding reserved for certain large projects; option for multi-year funding agreements Different process for funding projects ≤\$100 M cost Sets aside average of \$40M per FY for Tribal transportation bridges, to be administered under the tribal transportation program 	



2023 PARTNERSHIP SUPPORT

SAFE STREETS AND ROADS FOR ALL

 International Management District and Greater Northside Management District Safety Projects

PROTECT DISCRETIONARY GRANT

- Harris County filed two grants:
 - Countywide Stormwater Drainage Study
 - Emergency Routes Study



The Lifecycle of Grants OMB's UNIFORM GUIDANCE 2 CFR 200



- NOFO Publication
- Technical Assistance/ Webinars
- Application Intake
 Evaluation
- Briefings
- Project Selection

- Notification
- · Terms and Conditions
- Budget and SOW Development
- Environmental Clearances *
- · Engineering Review *
- Performance Measures *
- Stakeholder Agreements *
- Creating Grant Award in Grant Solutions

- · Grant Administration
- · Annual Monitoring
- Project Management
- · Review Project Deliverables
- · Provide Technical Assistance
- Enforcement and Compliance

- Grantee Notification
- Final Invoice
- Final Performance Report
- Tracking Project Benefit Agreements



U.S. Department of Transportation Federal Railroad Administration

^{*} Dependent on grant program and/or project type

Learn more at EngageHouston.org: https://shorturl.at/mwES1

thank you!



