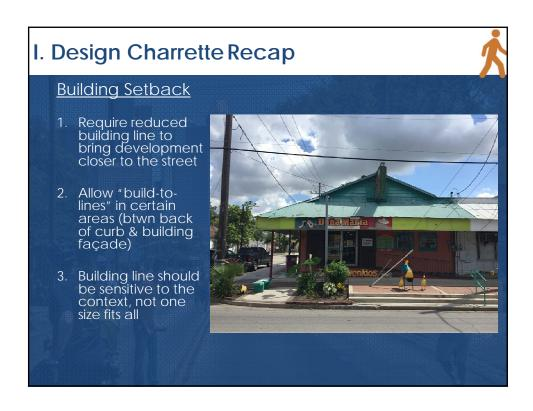


I. Design Charrette Recap II. Guiding Principles for Encouraging Walkable Places III. Project Schedule IV. Potential Location Criteria V. Potential Application Process VI. Public Comments



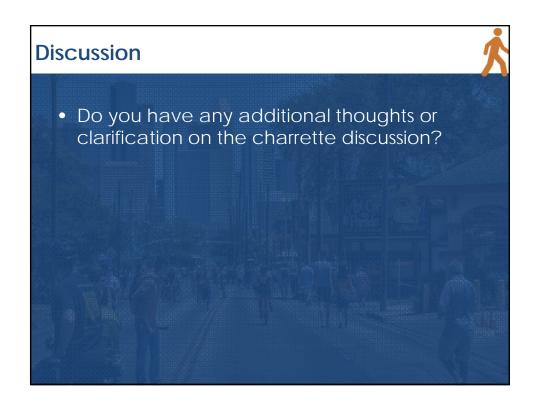




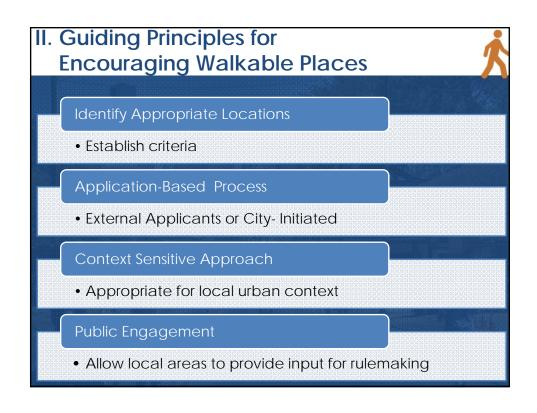




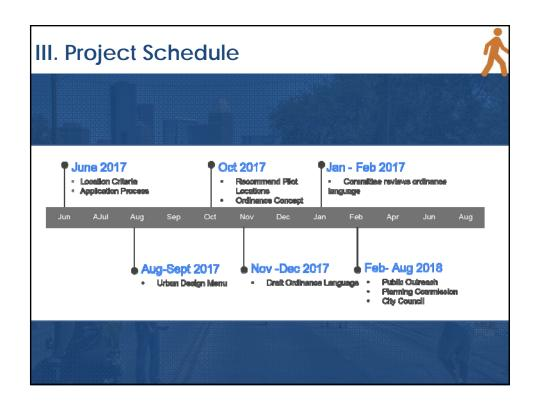


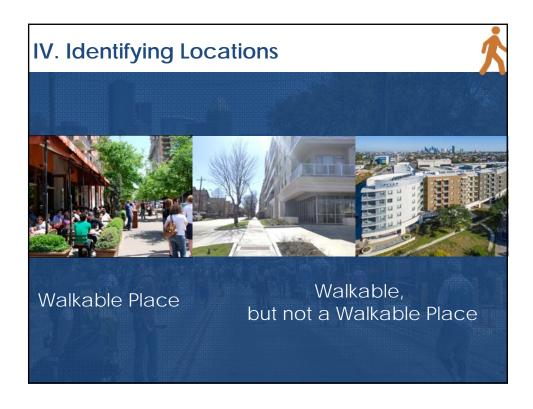








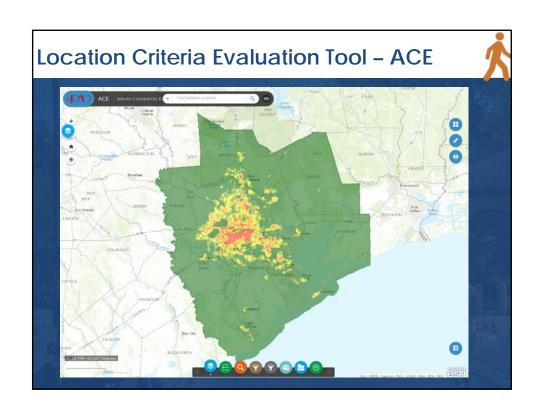


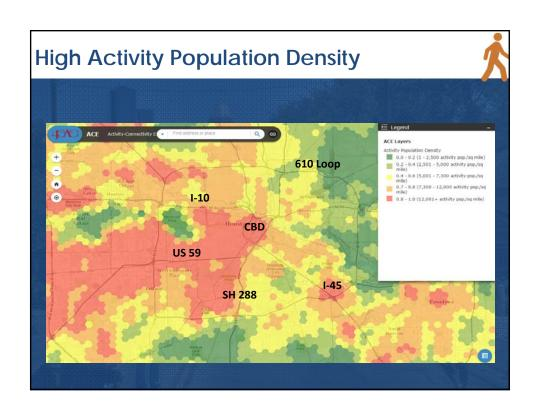


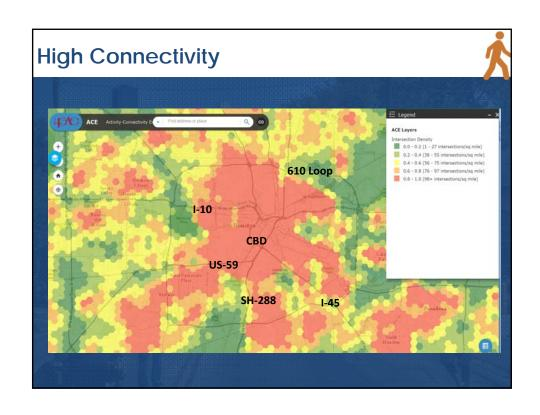
Urban Houston Framework: Major characteristics of walkable places Essential Population Density Diverse Land Use High Street Connectivity & Density High Transit Quality High Bicycle and Pedestrian Accessibility

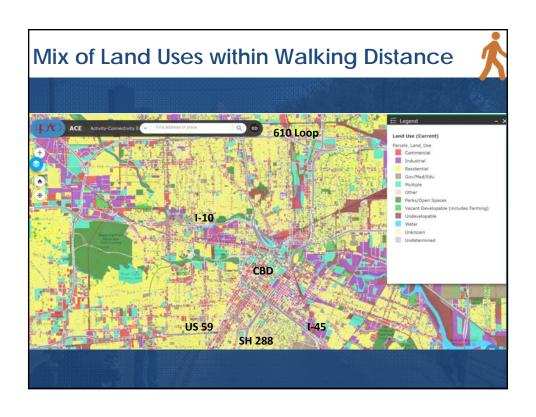
















Do these criteria work?



- Areas meeting <u>all</u> the criteria:
 - Midtown
 - Montrose
 - Museum District
 - EADO
 - Washington Avenue Area
 - Rice Village Area

- Areas meeting <u>most</u> of the criteria:
 - Palm Center Area
 - Navigation Blvd
 - Harrisburg Blvd
 - Lyons Ave
 - Airline Blvd
 - North Main St

Discussion



- Are these the right criteria to determine locations for walkable places?
- Should all the criteria be met? Should some flexibility be allowed?

I. Design Charrette Recap II. Guiding Principles for Encouraging Walkable Places III. Project Schedule IV. Potential Location Criteria V. Potential Application Process VI. Public Comments

