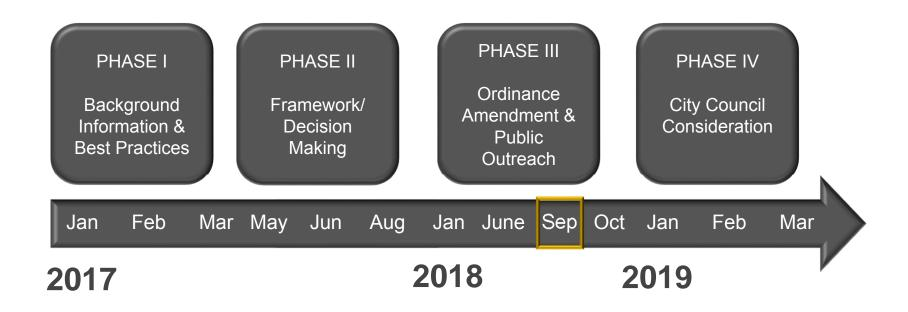
### **Walkable Places**

Planning and Development Department City of Houston

Walkable Places Committee September 19, 2018

### **Project Schedule**



### **Agenda**

- Walkable Place Pilot Area Update
- Draft Walkable Place District Ordinance
- Transit Corridor Map Amendment Update
- Market Based Parking Area Update
- Public Comment

Research & Analysis

- Existing condition analysis:
- 1. Rights-of-way
- 2. Building line and pedestrian realm
- 3. Park and open space
- 4. Existing community plans
- Land use analysis
- Mobility analysis
- CIP project analysis
- Platting activity analysis



Pilot area community meetings:

# Emancipation Ave

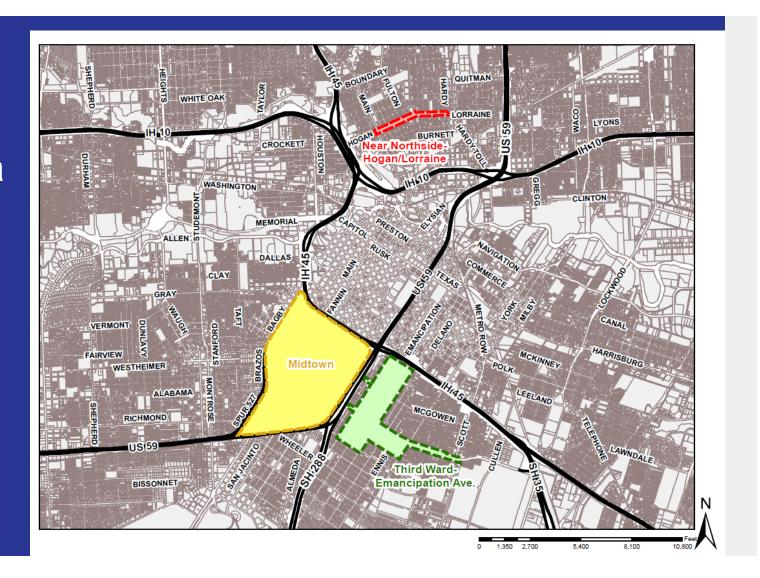
- Meeting 1: June 9,
- Meeting 2: July 14
- **Meeting 3:** Oct 20

#### Hogan Street

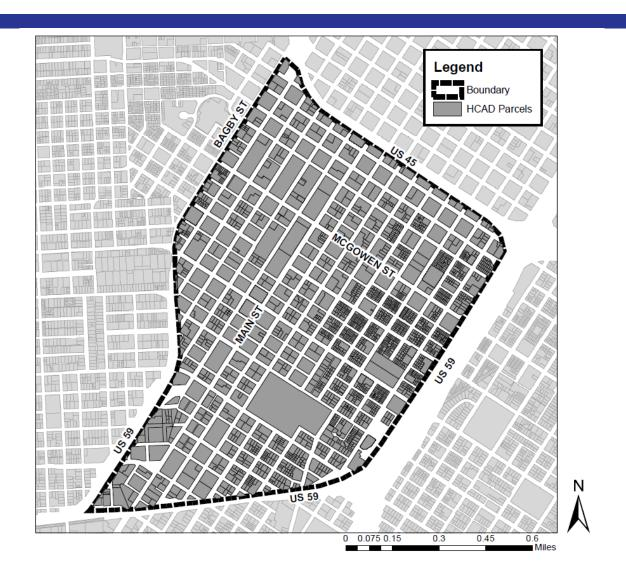
- Meeting 1: June 11
- Meeting 2: July 23
- Meeting 3: Oct15

#### Midtown

- Meeting 1: June 14
- Meeting 2: July 24
- **Meeting 3:** Oct 17

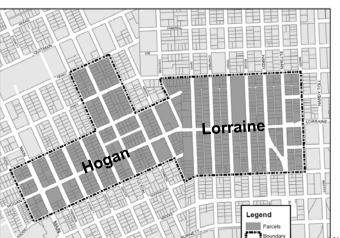


Midtown

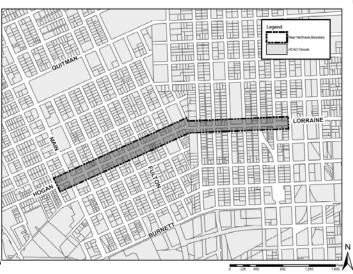


Near
Northside –
Hogan/
Lorraine
Street

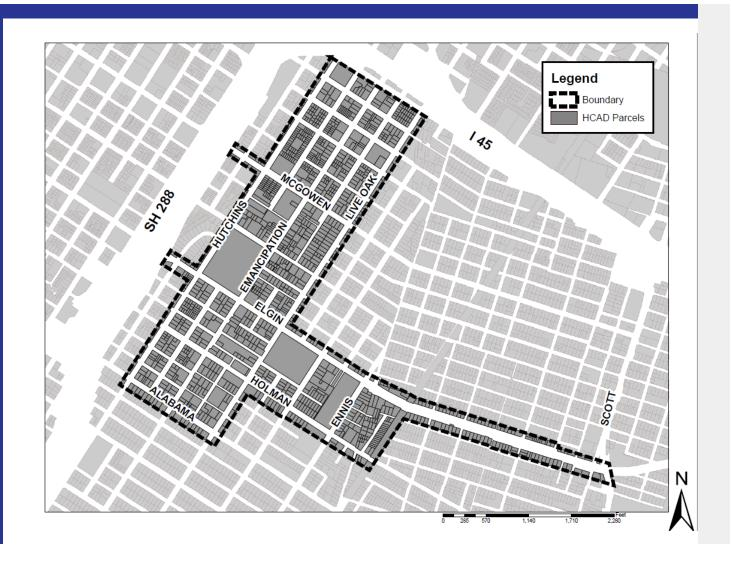
#### **Previous Proposed Boundary**




#### **Current Proposed Boundary**



Third Ward-Emancipation Avenue Area





Proposed pilot area rules

o Pedestrian realm



Building & site design



Parking/ mobility



Next Steps

- Finalize community recommendations
- Coordinate with other agencies/departments
- Identify property owner support
- Planning Commission public hearing
- City Council action

# Discussion



### Agenda

- Walkable Place Pilot Area Update
- Draft Walkable Place District Ordinance
- Transit Corridor Map Amendment Update
- Market Based Parking Area Update
- Public Comment

# Draft Walkable Place District Ordinance

- 1. General intent
- 2. Walkable place districts
- 3. Application requirements
- 4. Designation procedures
- 5. Commission action
- 6. City Council action
- 7. District modification
- 8. Compliance
- 9. Conflicting provisions

# Discussion



# Draft Walkable Place District Ordinance

Email your feedback to:

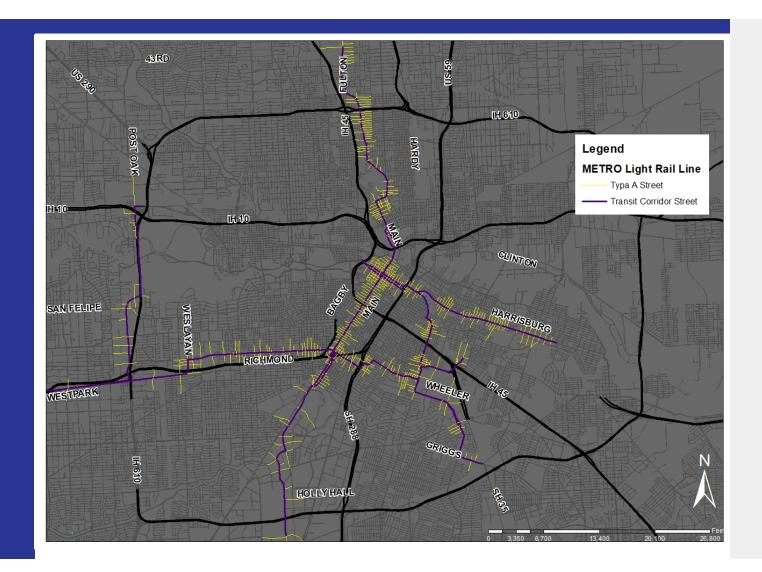
Muxian Fang (<u>Muxian.Fang@Houstontx.gov</u>)

by the end of Friday, September 28, 2018

### **Agenda**

- Walkable Place Pilot Area Update
- Draft Walkable Place District Ordinance
- Transit Corridor Map Amendment Update
- Market Based Parking Area Update
- Public Comment

# Existing Transit Corridor Map



#### Proposed amendments to the Transit Corridor Map:

#### **Current Transit Corridor Map**

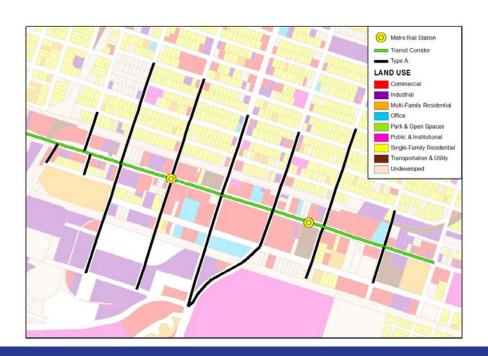
## **Proposed Transit Corridor Map w/ Required Compliance Boundary**





Proposed amendments to the Transit Corridor Map:

**Current Designated Type A Streets** 

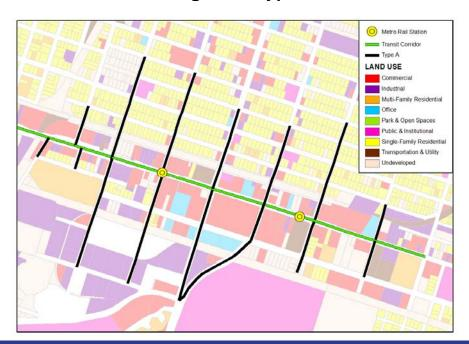


### Proposed Revised Type A Street Boundary Sensitive to Local Context



Proposed amendments to the Transit Corridor Map:

**Current Designated Type A Streets** 

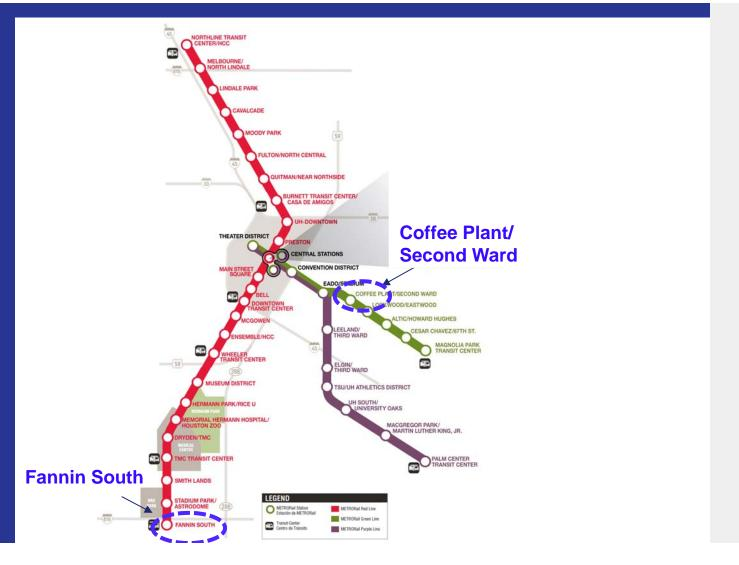


# Proposed Designating More Streets w/ Appropriate Context



# Transit Corridor Map Amendment Update

Transit
Station
Analysis



# Transit Corridor Map Amendment Update

Research & Analysis

- Existing conditions:
- 1. Rights-of-way
- 2. Adjacent development characteristics
- Land use
- Permitting and platting activities
- CIP projects
- Various restrictions:
- 1. Deed restrictions
- 2. Minimum lot size/ building line
- 3. Historic preservation

#### Street Grid Analysis – Fannin South Station



#### Adjacent Development Characteristic Analysis – Fannin South Station



Common, low density, industrial warehouse

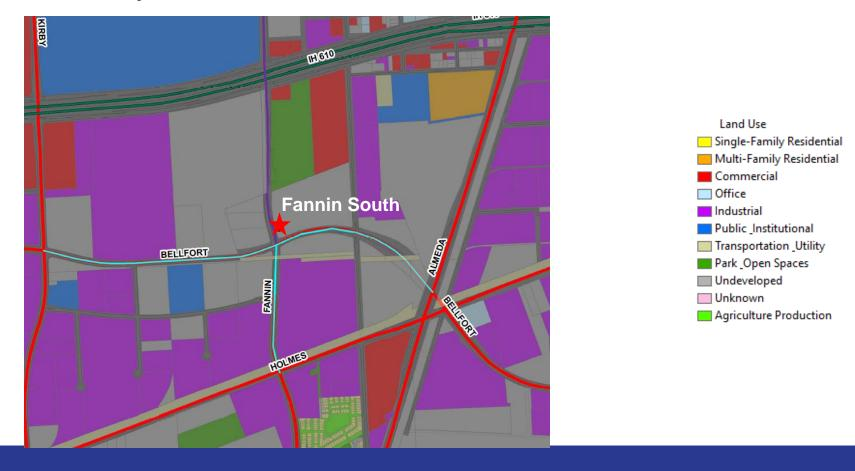


End station – park n' ride, undeveloped

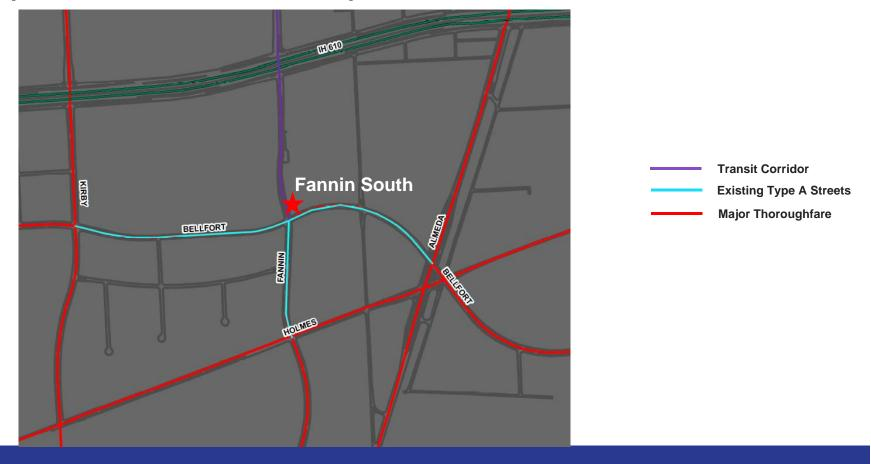


Thoroughfares designed to move traffic at high rates of speed

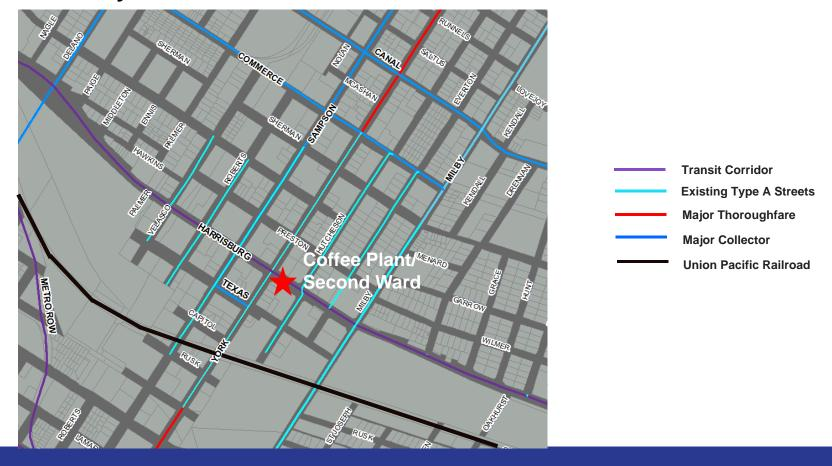
#### Land Use Analysis – Fannin South Station



Proposed No Transit Corridor Map Amendments – Fannin South Station



Street Grid Analysis – Coffee Plant/ Second Ward Station



### Adjacent Development Characteristic Analysis

#### Coffee Plant/ Second Ward Station



Adaptive reuse of old warehouses



Traditional single family residential



Higher density townhomes



Coffee Plant closing

– potential redevelopment opportunity



Commercial redevelopment with TC enhanced pedestrian realm

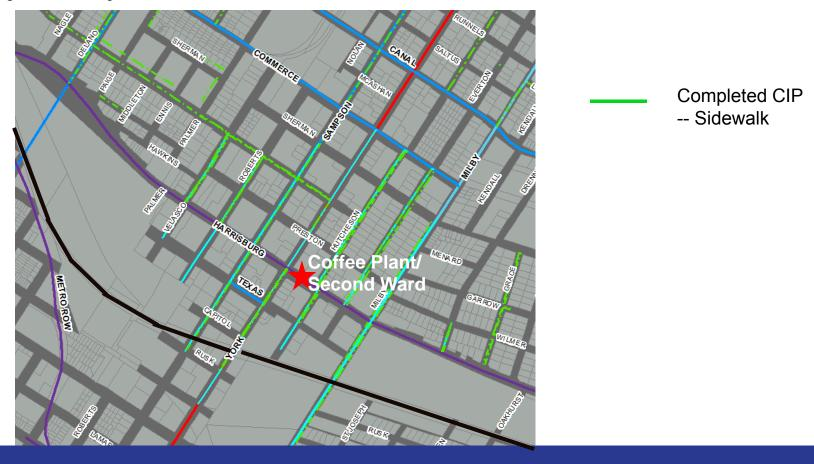
#### Land Use Analysis – Coffee Plant/ Second Ward Station



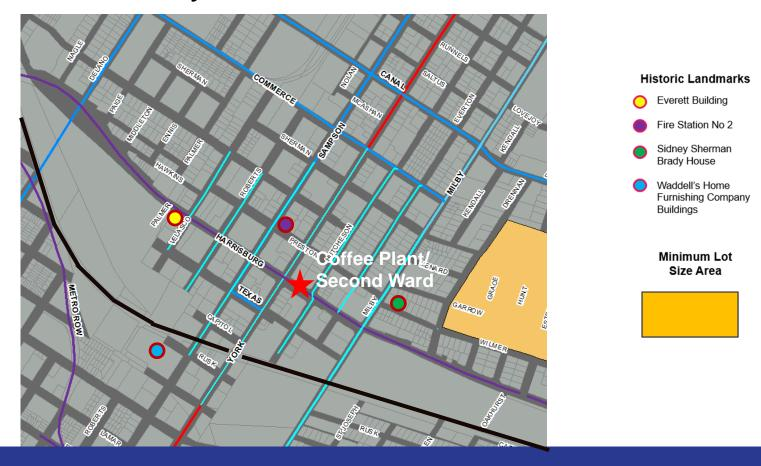
Permitting and Platting Activity Analysis – Coffee Plant/ Second Ward Station



#### CIP Project Analysis – Coffee Plant/ Second Ward Station



#### Other Restriction Analysis – Coffee Plant/ Second Ward Station

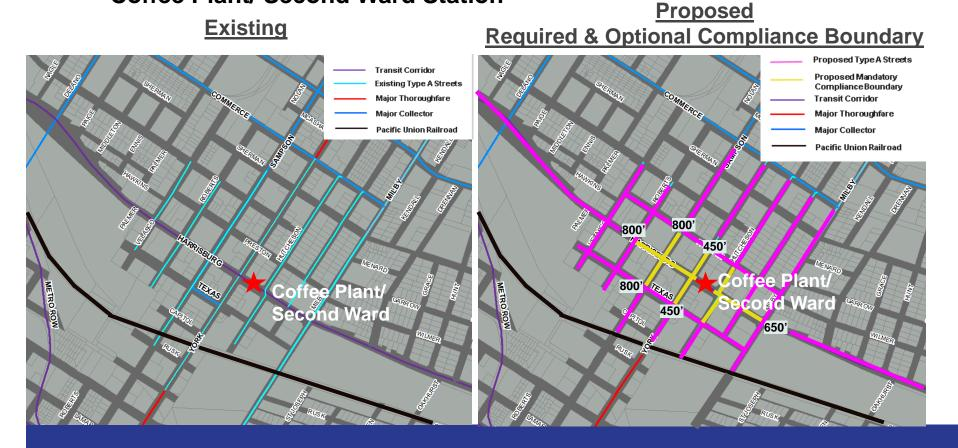


- Proposed Transit Corridor Map Amendments
  - Coffee Plant/ Second Ward Station



Proposed Transit Corridor Map Amendments

- Coffee Plant/ Second Ward Station



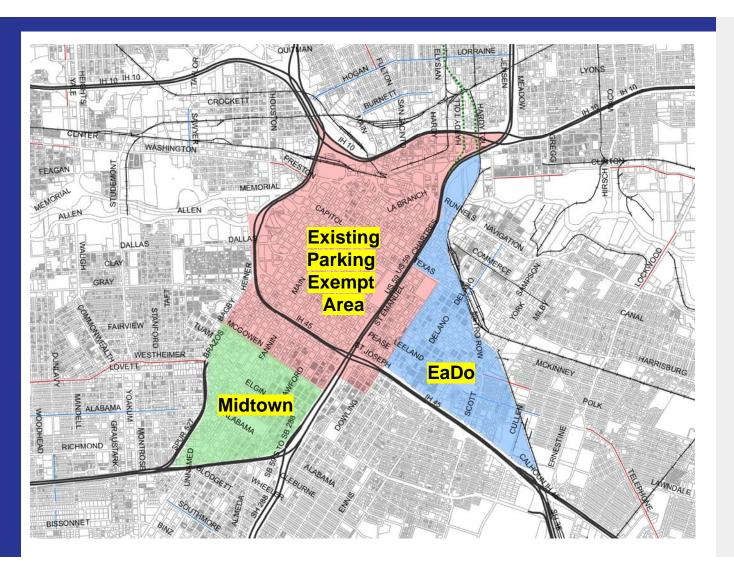
# Discussion



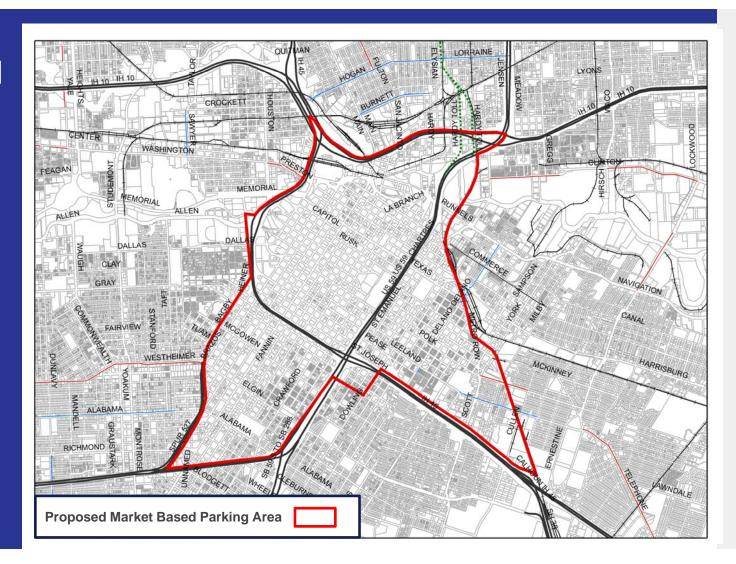
### Agenda

- Walkable Place Pilot Area Update
- Draft Walkable Place District Ordinance
- Transit Corridor Map Amendment Update
- Market Based Parking Area Update
- Public Comment

### Market Based Parking Area Update



### Market Based Parking Area Update



# Discussion



### Agenda

- Walkable Place Pilot Area Update
- Draft Walkable Place District Ordinance
- Transit Corridor Map Amendment Update
- Market Based Parking Area Update
- Public Comment