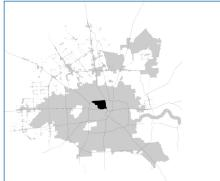
NO. 15

GREATER HEIGHTS





	Super Neighborhood		Hou	Houston	
Pop. characteristics	2000	2015	2000	2015	
Total population	41,486	41,362	1,953,631	2,217,706	
Persons per sq. mile	, 5,667	5,654	3,166	3,314	
Age of Population					
Under 5 years	7%	7%	8%	8%	
5-17 years	16%	10%	19%	17%	
18- 64 years	68%	73%	64%	65%	
65 and over	9%	10%	9%	10%	
Ethnicity					
Non Hispanic Whites	42%	58%	31%	26%	
Non Hispanic Blacks	4%	3%	25%	22%	
Hispanics	53%	34%	37%	44%	
Non Hispanic Asians	1%	4%	6%	7%	
Non Hispanic Others	1%	2%	1%	1%	
Income					
Under \$25,000	30%	14%	33%	27%	
\$25,001 to \$50,000	30%	14%	31%	25%	
\$50,001 to \$100,000	28%	28%	24%	25%	
Over \$100,001	12%	42%	12%	20%	
0/61 \$100,001	1270	4270	1270	2270	
Median Household Inco	me \$41,576	\$80,048	\$36,616	\$46,187	
Educational Status					
No Diploma	34%	12%	30%	23%	
High School Diploma	17%	14%	20%	23%	
Some College	21%	19%	23%	24%	
Bachelor's or Higher	28%	56%	27%	31%	
Housing and Household	c				
Total housing units	18,547	21,293	782,378	909,336	
Occupied	91%	89%	92%	88%	
Vacant	9%	11%	8%	12%	
Total households	16,891	19,046	717,945	799,714	
Family households	8,765	9,435	457,549	491,778	
Median Housing Value	\$118,758	\$315,793	\$79,300	\$131,700	
median nousing value	Υ <u>ττ</u> υ,/ 50	,,,,,,,,,,,,,,,,,,,,,,,,,,,,,,,,,,,,,,	<i>,5</i> ,500	Ŷ±3±,700	

Description

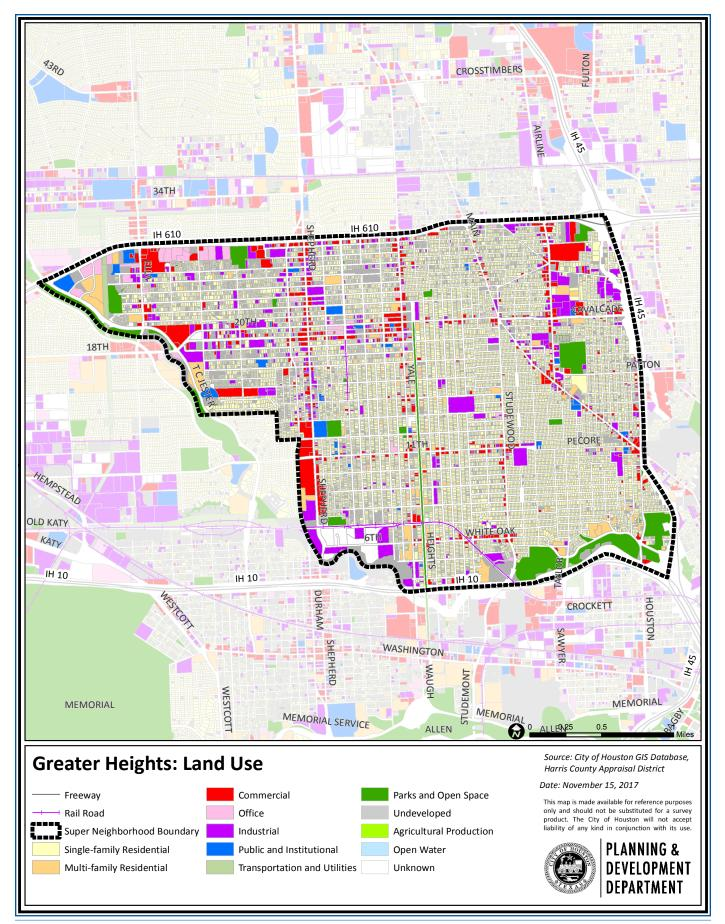
Greater Heights centers on the old suburban town of Houston Heights which consolidated with Houston In 1919. It still retains its ban on the sale of alcoholic beverages. This has always been a community of stately mansions, comfortable bungalows and modest frame homes. Only a small number of apartment complexes replaced homes after World War II, and area construction has been of expensive townhouses and Victorian style mansions. The old commercial areas have had only a modest revival, but the many bungalows have become some of the most sought after in the city. Few of the community's oak lined streets is without a lovingly restored seventy-five-year old home, or a brand new home in a compatible style.

Highlights

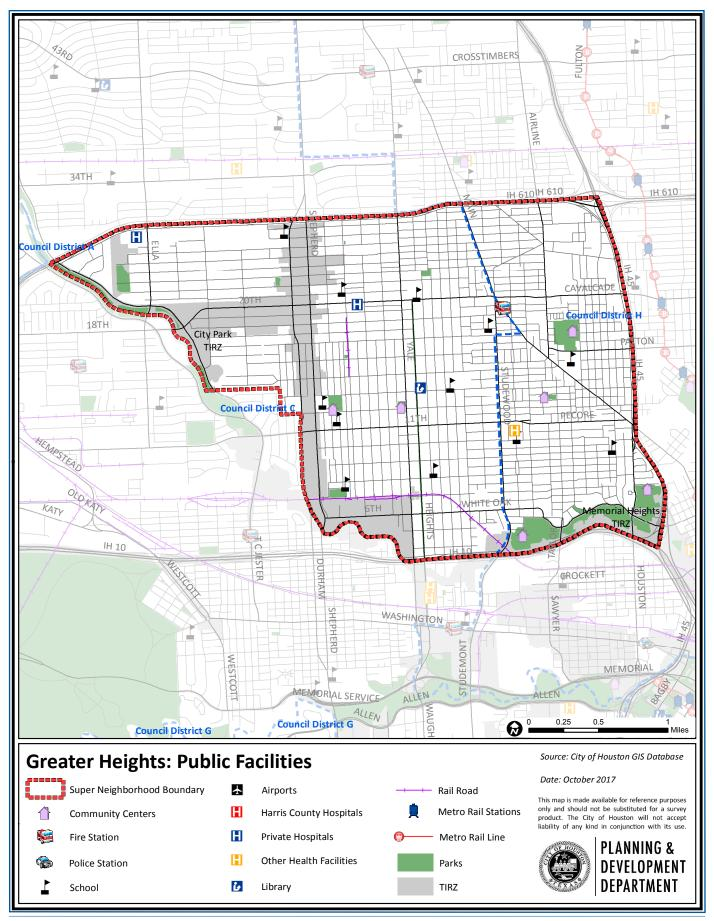
- Houston City Council Districts C & H
- / Houston Independent School District
- 10 Police beats (includes bordering beats)
- 4,682 acres (7.32 sq. miles)



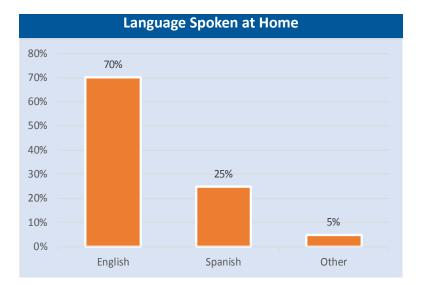




Page 2, November 2017

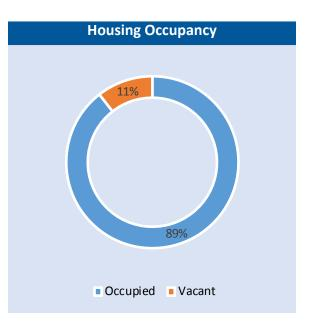


Page 3, November 2017





Housing Units by Year Built 45% 38% 40% 35% 30% 25% 20% 20% 15% 9% 7% 10% 6% 6% 5% 4% 4% 5% 0% 2010 2000 1990 1980 1970 1960 1950 1940 1939 Or Later to to to to to to to or 2009 1999 1989 1949 earlier 1979 1969 1959





Source: U.S. Census Bureau, 2000 American Community Survey, 2011-2015 Estimates