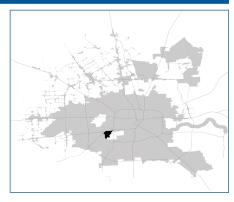
NO. 27 GULFTON





S	Super Neighborhood		Hou	Houston	
Pop. characteristics	2000	2015	2000	2015	
Total population	46,369	41,089	1,953,631	2,217,706	
Persons per sq. mile	16,327	14,508	3,166	3,314	
Age of Population					
Under 5 years	11%	9%	8%	8%	
5- 17 years	19%	23%	19%	17%	
18- 64 years	68%	64%	64%	65%	
65 and over	2%	4%	9%	10%	
Ethnicity					
Non Hispanic Whites	11%	7%	31%	26%	
Non Hispanic Blacks	9%	12%	25%	22%	
Hispanics	74%	73%	37%	44%	
Non Hispanic Asians	5%	6%	6%	7%	
Non Hispanic Others	2%	2%	1%	1%	
Income					
Under \$25,000	51%	48%	33%	27%	
\$25,001 to \$50,000	34%	32%	31%	25%	
\$50,001 to \$100,000	13%	16%	24%	26%	
Over \$100,001	3%	4%	12%	22%	
Median Household Incom	1e \$25,069	\$52,037	\$36,616	\$46,187	
Educational Status					
No Diploma	56%	39%	30%	23%	
High School Diploma	16%	29%	20%	23%	
Some College	13%	17%	23%	24%	
Bachelor's or Higher	16%	15%	27%	31%	
Dachelol 3 of Fligher	1070	1370	2770	31/0	
Housing and Households					
Total housing units	17,467	17,467	782,378	909,336	
Occupied	90%	85%	92%	88%	
Vacant	10%	15%	8%	12%	
Total households	15,659	14,812	717,945	799,714	
Family households	9,930	8,854	457,549	491,778	
Median Housing Value	\$64,959	\$135,999	\$79,300	\$131,700	

Description

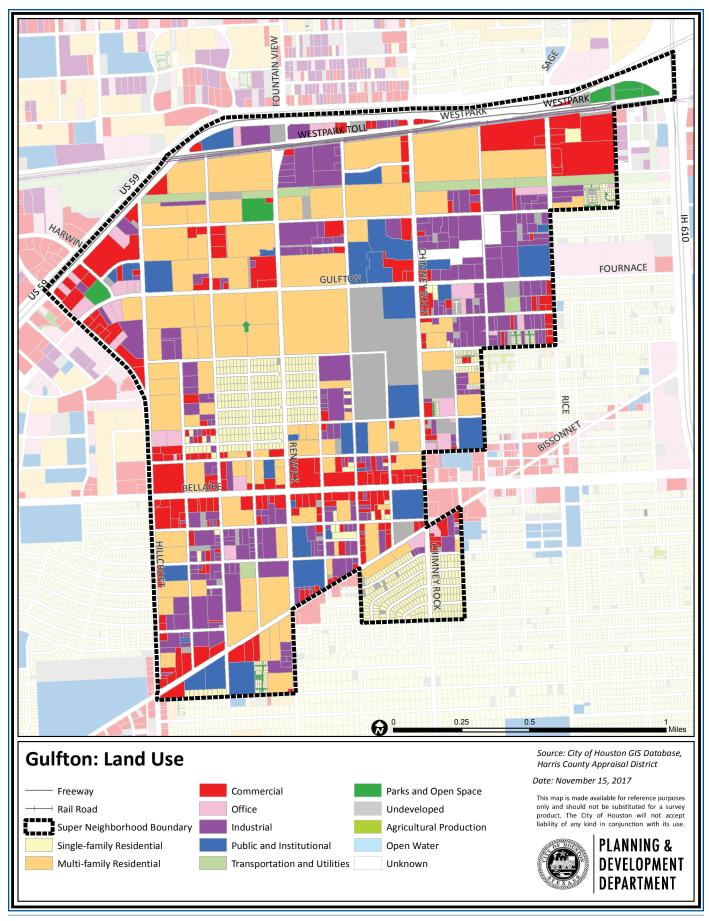
Gulfton is located just outside of Loop 610, in southwest Houston, south of US 59. Although it includes two small areas of single-family homes, its large apartment complexes dominate the area's landscape along with scattered commercial and light industrial uses. Most of Gulfton was originally developed as a rural subdivision called Westmoreland Farms. The large acreage parcels and widely-spaced grid pattern of roads made it possible for very large apartment complexes to be built in the area starting in the 1960s, many of which were restricted to adults. Gulfton is home to many recent immigrants from Mexico and Latin America.

Highlights

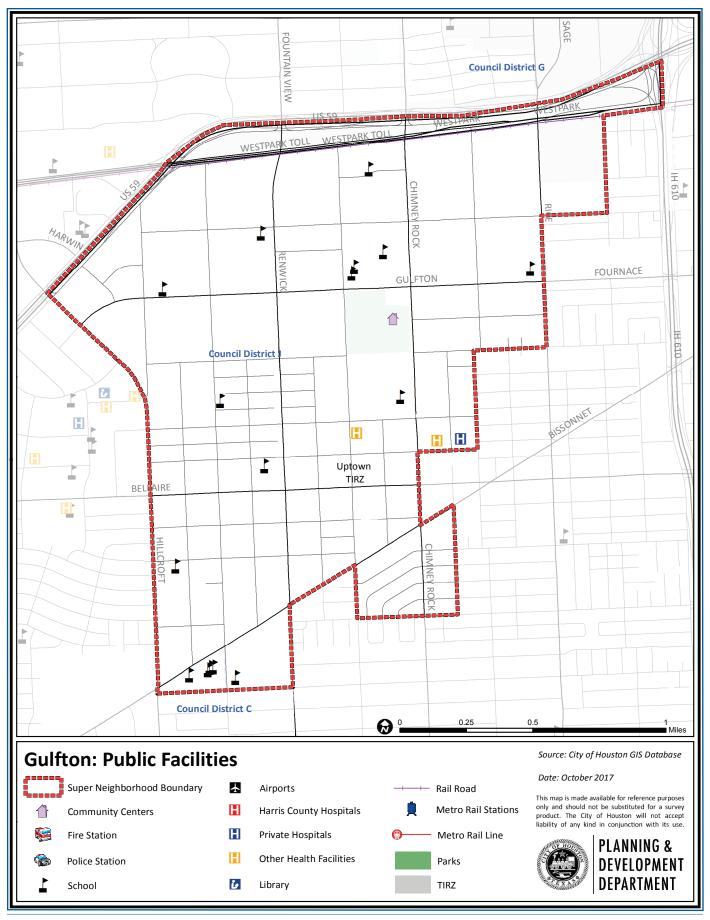
- ✓ Houston City Council District J
- ✓ Houston Independent School District
- 5 Police beats (includes bordering beats)
- √ 1,815 acres (2.84 sq. miles)



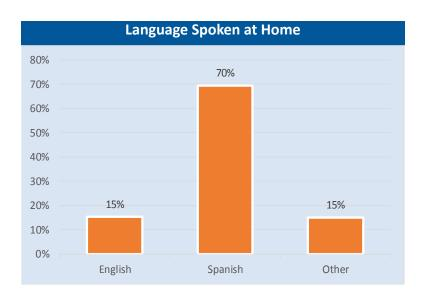
Page 1, November 2017 Gulfton



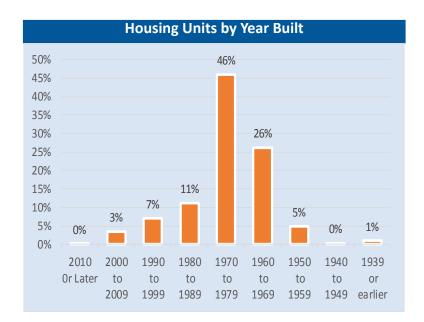
Page 2, November 2017 Gulfton

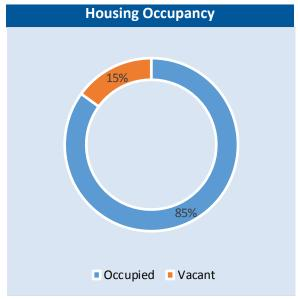


Page 3, November 2017 Gulfton









Source: U.S. Census Bureau, 2000 American Community Survey, 2011-2015 Estimates



Page 4, November 2017 Gulfton