
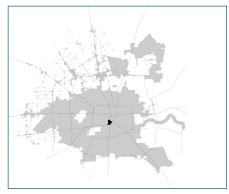
NO. 62 MIDTOWN





\$	Super Neighborhood		l Hou	Houston	
Pop. characteristics	2000	2015	2000	2015	
Total population	5,311	8,597	1,953,631	2,217,706	
Persons per sq. mile	4,283	6,909	3,166	3,314	
Age of Population					
Under 5 years	5%	3%	8%	8%	
5- 17 years	10%	4%	19%	17%	
18- 64 years	82%	88%	64%	65%	
65 and over	4%	5%	9%	10%	
Ethnicity					
Non Hispanic Whites	46%	63%	31%	26%	
Non Hispanic Blacks	18%	16%	25%	22%	
Hispanics	28%	13%	37%	44%	
Non Hispanic Asians	6%	6%	6%	7%	
Non Hispanic Others	2%	1%	1%	1%	
Income					
Under \$25,000	25%	17%	33%	27%	
\$25,001 to \$50,000	27%	17%	31%	25%	
\$50,001 to \$100,000	30%	27%	24%	26%	
Over \$100,001	17%	45%	12%	22%	
ονο. φ100/001	1,70	.0,0	12/0	22,0	
Median Household Incor	ne \$40,383	\$77,261	\$36,616	\$46,187	
Educational Status					
No Diploma	25%	7%	30%	23%	
High School Diploma	13%	9%	20%	23%	
Some College	18%	19%	23%	24%	
Bachelor's or Higher	44%	64%	27%	31%	
Housing and Households	6				
Total housing units	2,856	5,717	782,378	909,336	
Occupied	81%	84%	92%	88%	
Vacant	19%	16%	8%	12%	
Total households	2,326	4,824	717,945	799,714	
Family households	674	1,253	457,549	491,778	
Median Housing Value	\$97,937	\$242,909	\$79,300	\$131,700	

Description

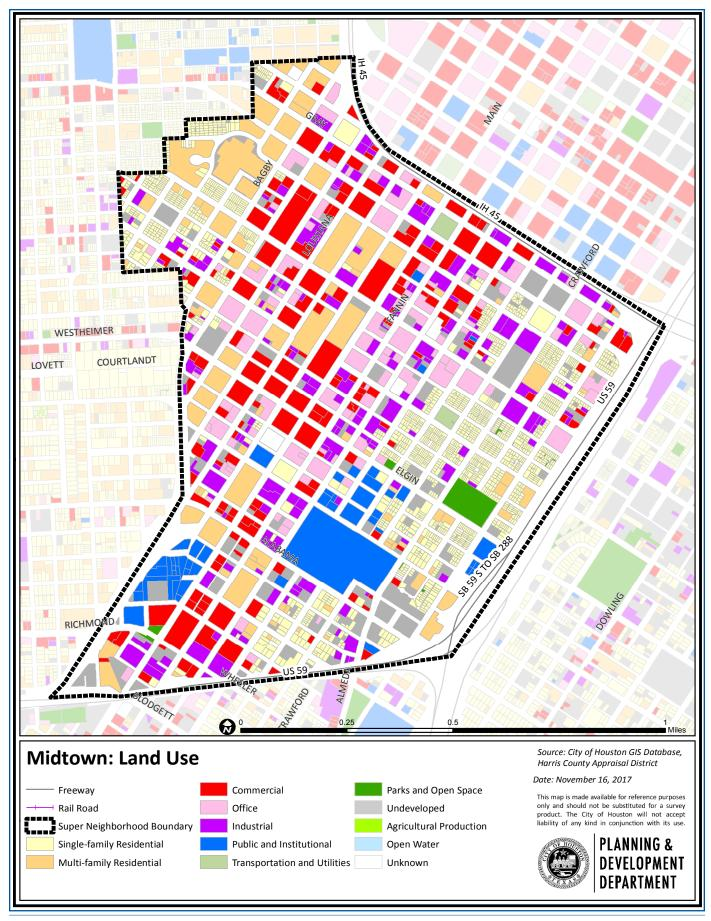
Midtown was a fashionable residential district before World War I. However, encroaching commercial development and heavy traffic sent high-income homeowners in search of quieter neighborhoods. The area became a mix of old homes, small apartment buildings and low-rise commercial buildings. For many years, the only stability in the community was a number of surviving churches and the Houston Community College campus in the old San Jacinto High School building. A Vietnamese business district has arisen along Milam, Webster, Fannin and San Jacinto. Spurred by the Midtown TIRZ, luxury apartment/ townhome construction has begun in the western edge of the community and in areas close to Baldwin Park.

Highlights

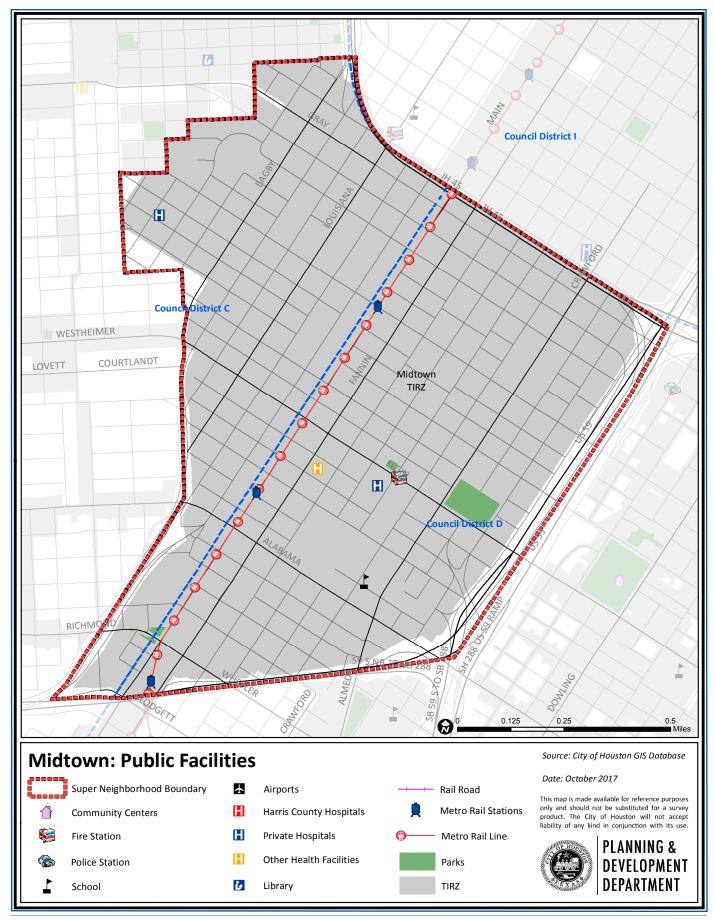
- ✓ Houston City Council Districts D & C
- ✓ Houston Independent School District
- ✓ 3 Police beats (includes bordering beats)
- ✓ 796 acres (1.24 sq. miles)



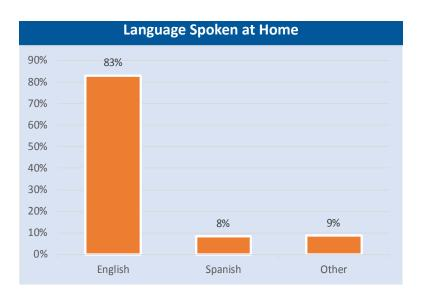
Page 1, November 2017 Midtown



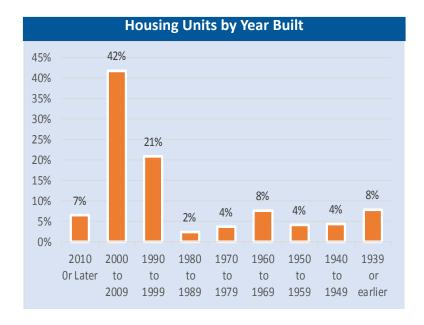
Page 2, November 2017 Midtown

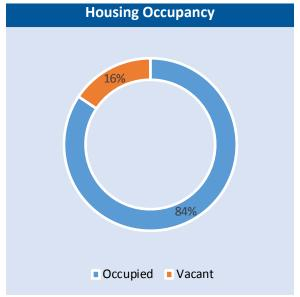


Page 3, November 2017 Midtown









Source: U.S. Census Bureau, 2000 American Community Survey, 2011-2015 Estimates



Page 4, November 2017 Midtown