
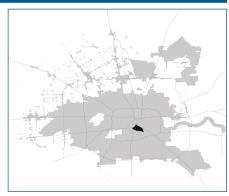
NO. 67 GREATER THIRD WARD





S	uper Neighborhood		Hou	Houston	
Pop. characteristics	2000	2015	2000	2015	
Total population	15,463	14,295	1,953,631	2,217,706	
Persons per sq. mile	5,351	4,941	3,166	3,314	
	,	,	,	,	
Age of Population					
Under 5 years	7%	4%	8%	8%	
5- 17 years	18%	12%	19%	17%	
18- 64 years	64%	76%	64%	65%	
65 and over	11%	8%	9%	10%	
Ethnicity					
Non Hispanic Whites	7%	13%	31%	26%	
Non Hispanic Blacks	79%	67%	25%	22%	
Hispanics	10%	14%	37%	44%	
Non Hispanic Asians	2%	5%	6%	7%	
Non Hispanic Others	2%	1%	1%	1%	
Income					
Under \$25,000	69%	51%	33%	27%	
\$25,001 to \$50,000	20%	22%	31%	25%	
\$50,001 to \$100,000	9%	17%	24%	26%	
Over \$100,001	2%	10%	12%	22%	
Over 9100,001	270	1070	12/0	2270	
Median Household Incom	<b>1e</b> \$14,493	\$40,523	\$36,616	\$46,187	
<b>Educational Status</b>					
No Diploma	44%	22%	30%	23%	
High School Diploma	27%	25%	20%	23%	
Some College	17%	30%	23%	24%	
Bachelor's or Higher	12%	23%	27%	31%	
Housing and Households					
Total housing units	6,350	6,024	782,378	909,336	
Occupied	82%	74%	782,378 92%	88%	
Vacant	18%	26%	8%	12%	
Total households	5,231	4,458	717,945	799,714	
Family households	2,782	2,119	457,549	491,778	
Median Housing Value	\$49,037	\$148,074	\$79,300	\$131,700	
	ψ .5,007	+ ± .0,0, 1	Ţ, J, J J J	Ψ±0±,700	

## **Description**

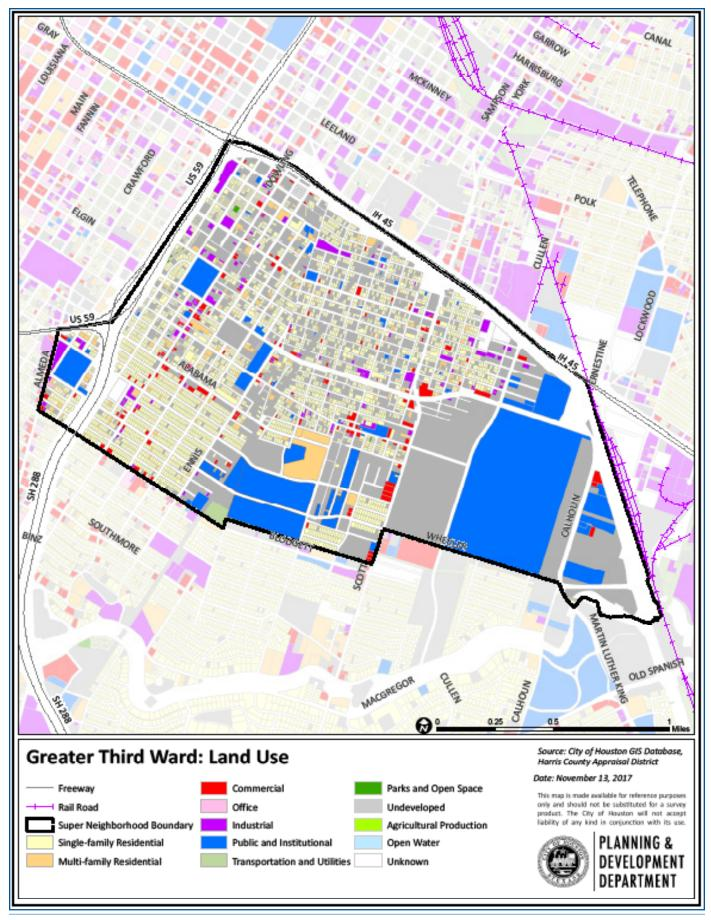
Greater Third Ward is the home of some of the most important institutions in Houston's African-American community, including Texas Southern University, Riverside Hospital, and dozens of prominent churches. Originally a small community of shotgun style houses and modest frame homes, over time the area called Third Ward expanded to the south into neighborhoods such as Washington Terrace. By the mid 1950s, the growing African-American middle class found more substantial brick homes and duplexes in areas formerly reserved for Whites. Neighborhood household income has not kept pace with the rest of the City; however, recently there has been some revival along Scott.

## **Highlights**

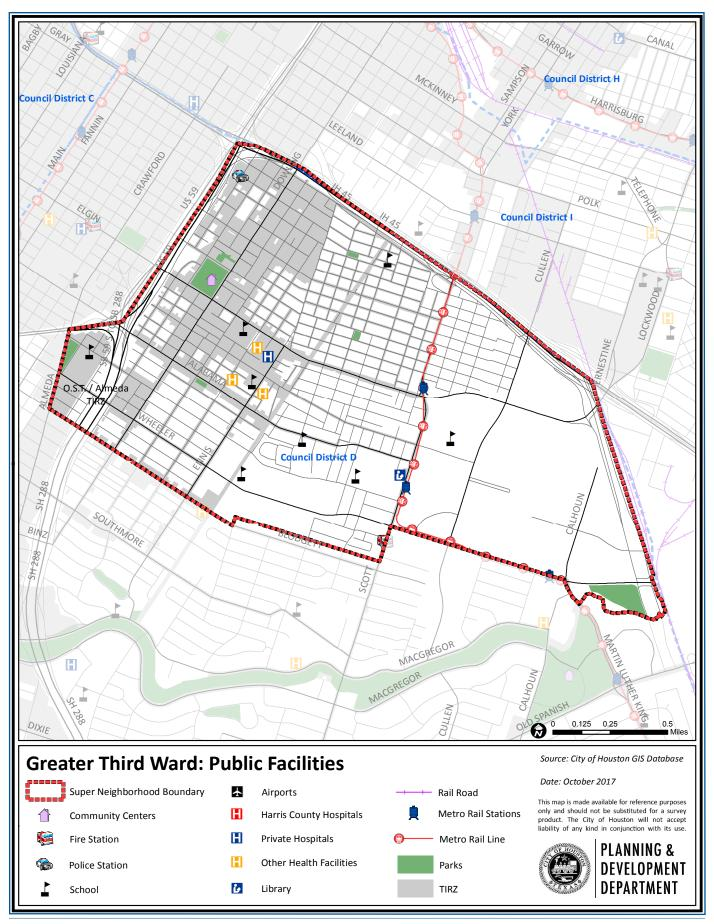
- ✓ Houston City Council District D
- ✓ Houston Independent School District
- 8 Police beats (includes bordering beats)
- √ 1,851 acres (2.89 sq. miles)



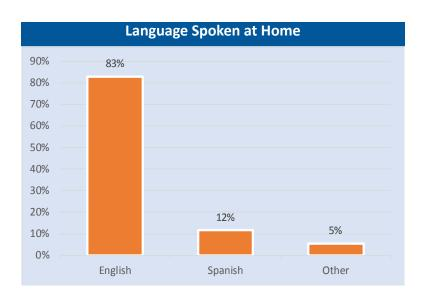
Page 1, November 2017 Greater Third Ward



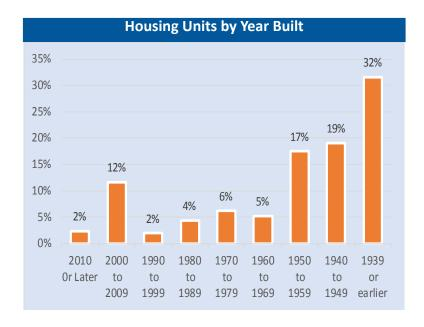
Page 2, November 2017 Greater Third Ward

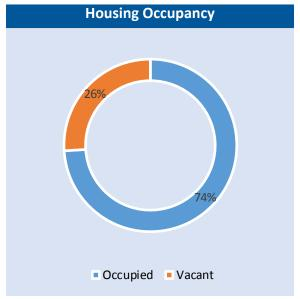


Page 3, November 2017 Greater Third Ward









Source: U.S. Census Bureau, 2000 American Community Survey, 2011-2015 Estimates



Page 4, November 2017 Greater Third Ward