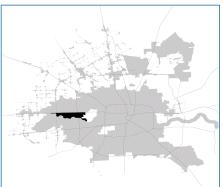
NO. 16

MEMORIAL





	Super Neighborhood		Hou	Houston	
Pop. characteristics	2000	2015	2000	2015	
Total population	44,957	47,604	1,953,631	2,217,706	
Persons per sq. mile	4,182	4,820	3,166	3,314	
	,	,	,	,	
Age of Population					
Under 5 years	5%	6%	8%	8%	
5- 17 years	20%	21%	19%	17%	
18- 64 years	59%	57%	64%	65%	
65 and over	2%	16%	9%	10%	
Ethnicity					
Non Hispanic Whites	78%	67%	31%	26%	
Non Hispanic Blacks	2%	5%	25%	22%	
Hispanics	9%	14%	37%	44%	
Non Hispanic Asians	10%	11%	6%	7%	
Non Hispanic Others	2%	3%	1%	1%	
Income					
Under \$25,000	32%	10%	33%	27%	
\$25,001 to \$50,000	28%	14%	31%	25%	
\$50,001 to \$100,000	26%	24%	24%	26%	
Over \$100,001	14%	51%	12%	22%	
Median Household Inco	me \$53.582	\$94,927	\$36,616	\$46,187	
	<i> </i>	+/- = .	+/	+ · - / ·	
Educational Status					
No Diploma	11%	5%	30%	23%	
High School Diploma	12%	10%	20%	23%	
Some College	14%	17%	23%	24%	
Bachelor's or Higher	63%	68%	27%	31%	
<u> </u>					
Housing and Household	S				
Total housing units	19,421	20,598	782,378	909,336	
Occupied	95%	91%	92%	88%	
Vacant	5%	9%	8%	12%	
Total households	18,367	18,671	717,945	799,714	
Family households	12,968	12,671	457,549	491,778	
Median Housing Value	\$189,176	\$366,629	\$79,300	\$131,700	

Description

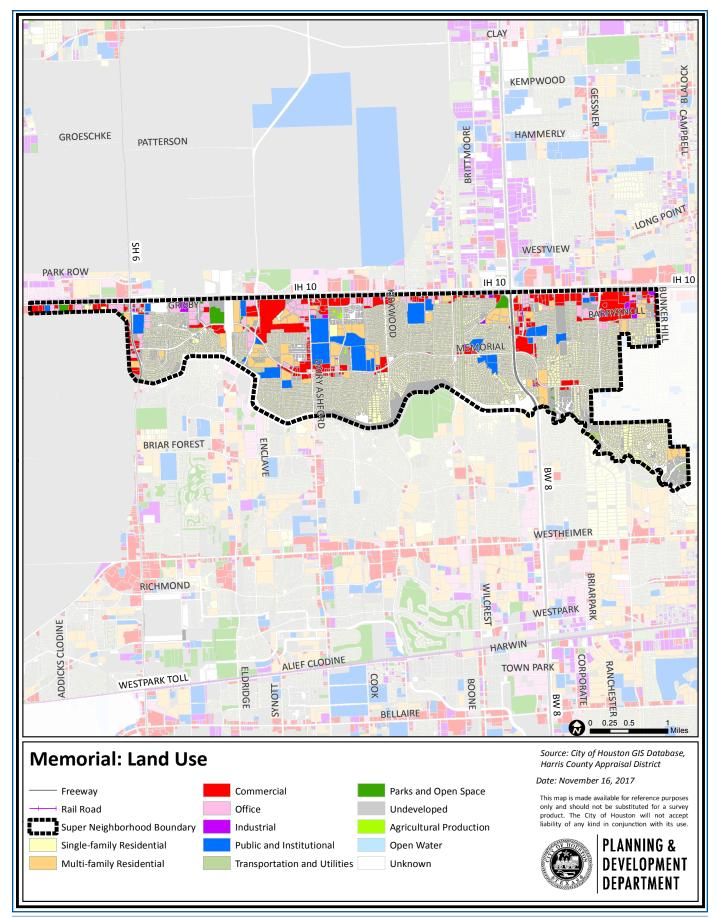
Memorial is one of Houston's most prestigious neighborhoods. Situated between Buffalo Bayou and I-10, west of several incorporated villages, the community takes its name from the main thoroughfare, Memorial Drive. The first significant residential development in this area began in the 1950s. Above-average income homebuyers were attracted to this heavily wooded area and to Spring Branch ISD and Katy ISD schools. Subdivisions range from comfortable massproduced homes to million dollar estates. Development along I-10 on the northern portion of the area includes important office centers and massive retail districts at Town and Country and Memorial City.

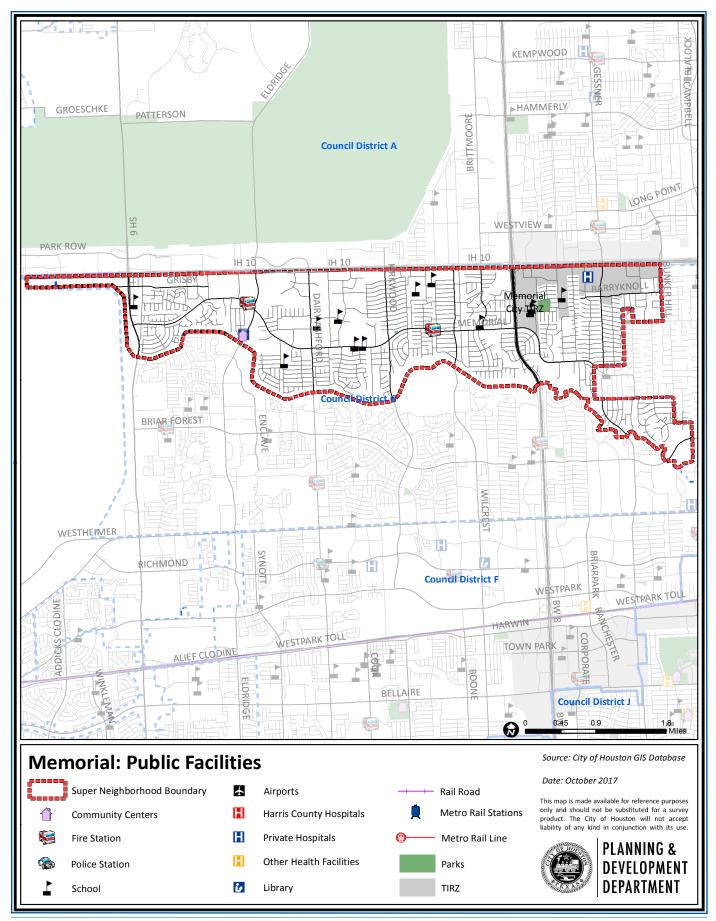
Highlights

- Houston City Council District G
- Houston Independent School District
- Katy Independent School District
- Spring Branch Independent School District
- ✓ 6 Police beats (includes bordering beats)
- 6,878 acres (10.75 sq. miles)

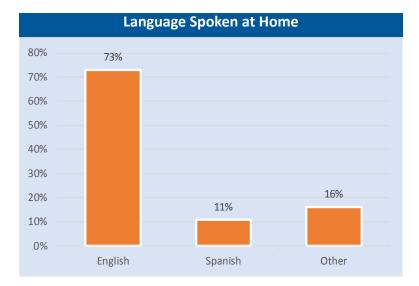




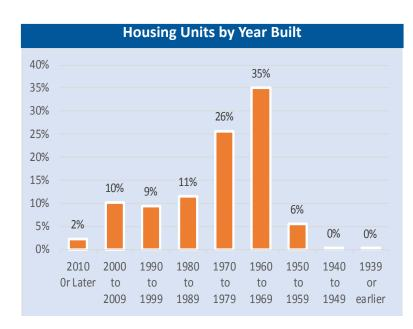


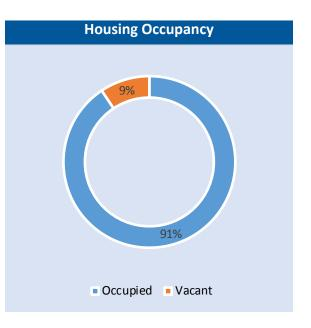


Page 3, November 2017











Source: U.S. Census Bureau, 2000 American Community Survey, 2011-2015 Estimates